Vision and Mission

BPS Planning Work Plan FY 2024-25

Budget Advisory Committee December 5, 2023

Comp Plan Vision: Portland is a prosperous, healthy, equitable and resilient city where everyone has access to opportunity and is engaged in shaping decisions that affect their lives.

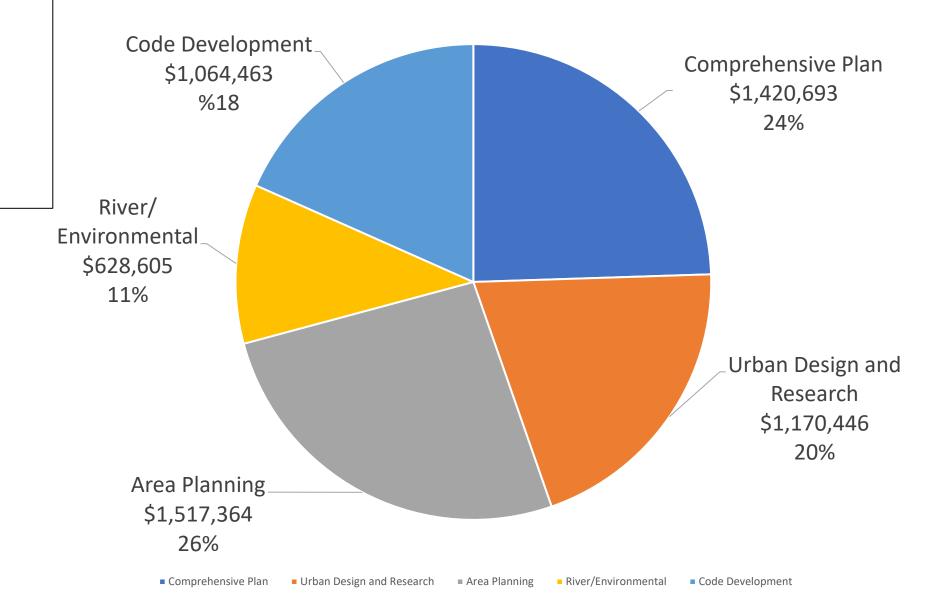
BPS Mission: BPS takes action to shape the future of Portland and advance climate justice for a more equitable, healthy, prosperous, and resilient city.

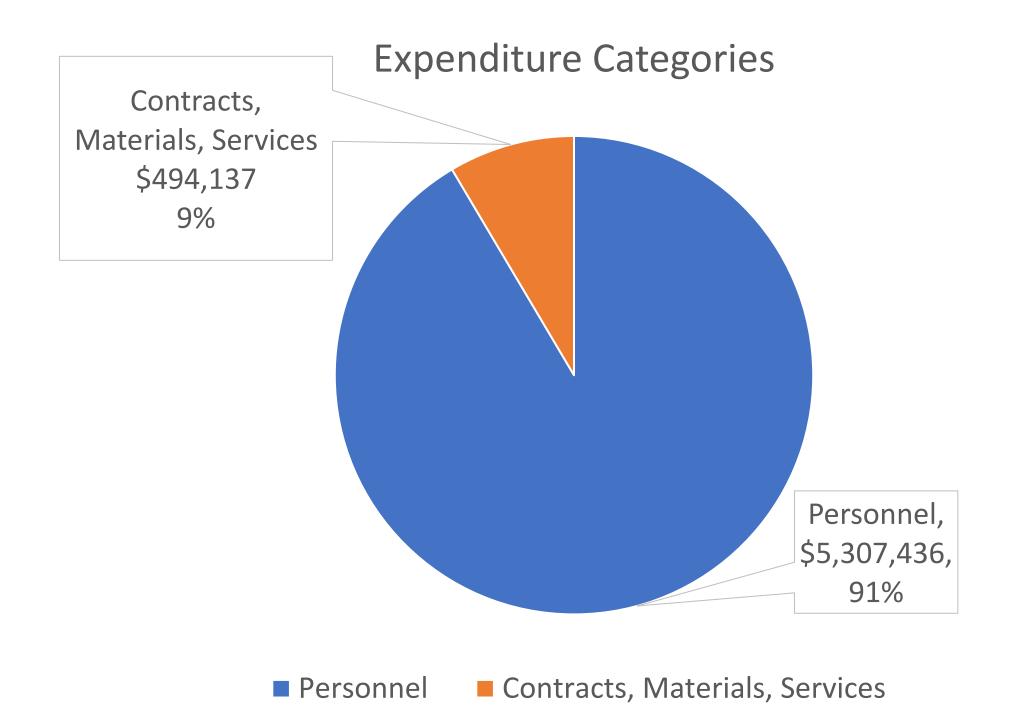
AT A GLANCE:

Total Budget: Approx. \$5.8M

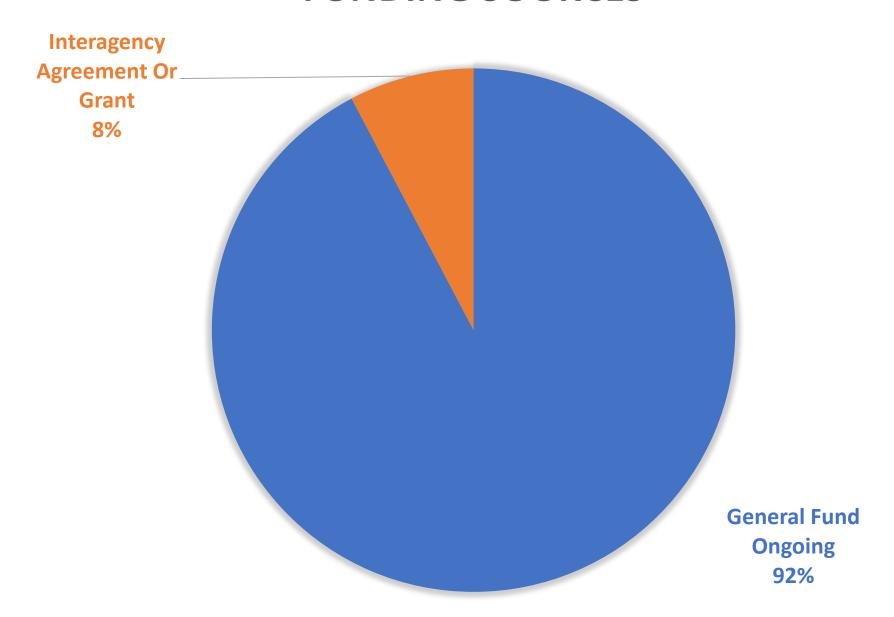
Total FTEs: Approx. 35

Five Planning Budget Programs





FUNDING SOURCES

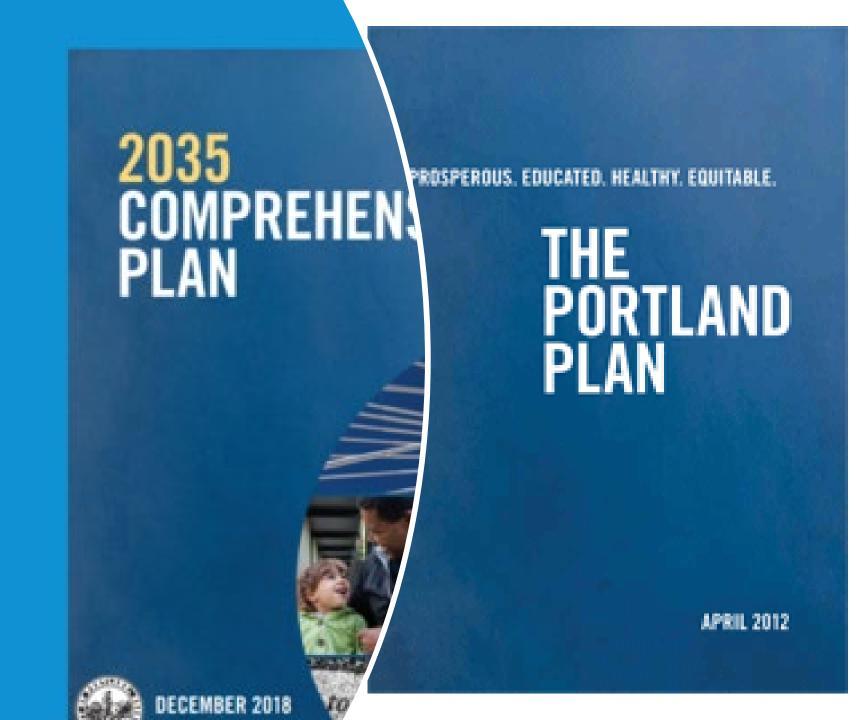


Ongoing Program Work

- Commissions
 - Planning Commission , Community Involvement Committee
- Comprehensive Planning Maintaining the Comp Plan
 - Annexations
 - Land Use/Transportation Coordination + Equitable TOD
 - Infrastructure Coordination, Citywide Systems Plan
- Code Development Maintaining the Zoning Code
- Housing and Economic Policy and Interventions
 - Housing Needs Analysis/Housing Production Strategy
 - Economic Opportunities Analysis
 - Equitable Development, Anti-displacement and Spatial Justice
- River/Environmental
 - Environmental Zones, Endangered Species Act, Floodplains, Climate Resiliency
- Urban Design, Historic Preservation
 - Urban Design Support Area Planning and Capital Projects
 - Historic Landmarks Nominations, Historic Context Statements
- Area Planning
 - Central City / District liaisons
 - Area Planning / Spatial Justice
- Tech Services GIS Services and Support

Themes of Planning Projects

- Equitable Community Development
- Housing and Economic Opportunities
- Healthy Connected City
- Resilience



Equitable Community Development

East Portland

Albina Vision Trust

 I-5 Rose Quarter Transit Project/ Reconnecting Communities

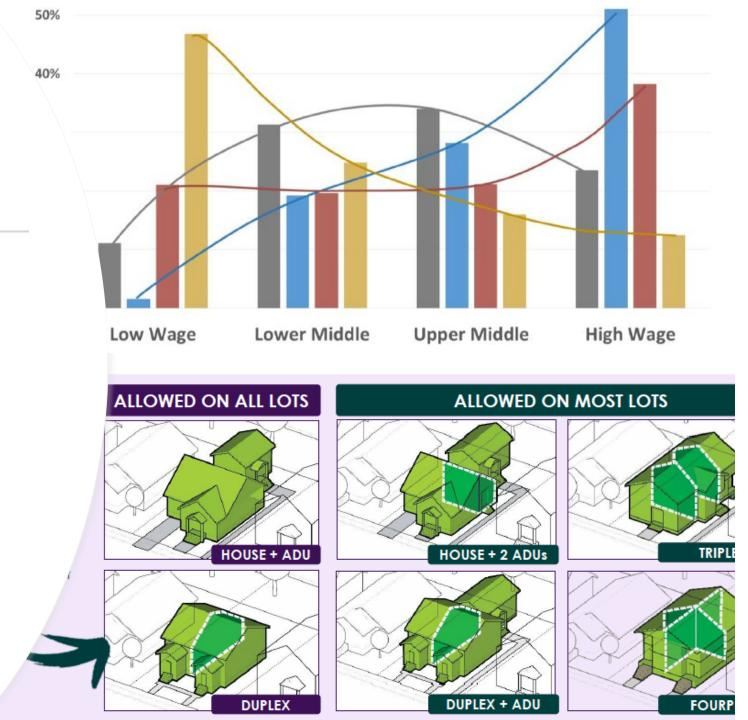
Anti-Displacement

• Spatial Justice



Housing and Economic Opportunity

- Buildable Lands Inventory 2022/23
- Housing Needs Analysis 2023
- Housing Production Strategy 2024
- Economic Opportunities Analysis 2024





- NW Streetcar (MP2H) 2024
- Lower Southeast Rising 2024
- 82nd Avenue 2023-24 (ongoing multi-Bureau planning)
- Zoning Code Amendments 2023-24





ted by Title 24.50 Flood Hazards Areas and

a is near a stream or wetland, or contains

so protected by environmental overlay zones.

Resiliency

2023-24

- Floodplains
- Columbia Corridor/Industrial land Environmental Zone Project
- East Portland Heat Island Strategy
- Last Mile Freight Solutions + Central City Loading Zones

 Rivers and streams provide habitat for wildlife an water from upland areas to the Willamette River typically protected by environmental overlay rone

Portions of houses, driveways and other structur

environmental overlay zones can be maintained, r in most cases, replaced. New or expanded structu

Wetlands are marshy snees that stone water in th spring and support a vest diversity of plants, like o like red legged frogs. Wetlands are typically prote

to meet regulations.

environmental overlay zones. ~

Trees on private property with trunks more than diameter at breast height (4.5°) require a permit p. Trees near streams or wetlands, on steep slopes of are typically also protected by emirronmental over

PROJECT WEBSITE: www.portlandoregon.gov/bps

FY 2022-23 Budget Packages – 2 Year Work Program

(Supporting Approx. 12+ Positions and Consultant Funds)

| Budget Package | Project | Timeline |
|--|--|-----------------------|
| Resilience • General Fund One Time (2-year Program) - \$955,000 • Fall BMP - \$200,000 | Floodplain Resilience East Portland Heat Island Strategy Dark Skies Regulations Transportation Decarbonization | Complete in 2023-2024 |
| Zoning Code General Fund One Time (2-year program) - \$967,500 Intergovernmental Agreements (various) | Code Amendments and Urban Design Standards Regulatory Improvement Code Amendment Package (RICAP) Central City Code Amendments Food Carts I-5 Rose Quarter Coordination | Complete in 2024-25 |

Thank You

Questions?

