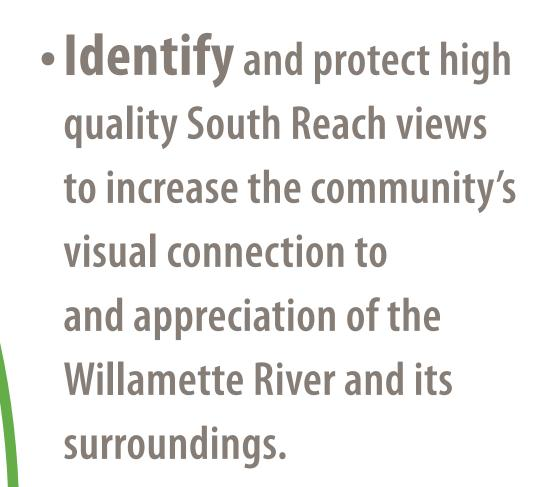
River Plan / South Reach

ASPIRATIONS


THE RIVER PLAN

- Minimize the impact of future development on natural resources and expand options for mitigating new development.
- Protect and enhance in-river, riverbank and upland habitat to improve conditions for native species and strengthen habitat corridors to the Willamette River.



 Create a diversity of land- and waterbased recreational experiences through a variety of facilities and programs.

- Prepare for the effects of climate change by taking steps to reduce the future flood, landslide and wildfire.
- Identify priority areas and support future efforts to restore in-river and upland habitat.

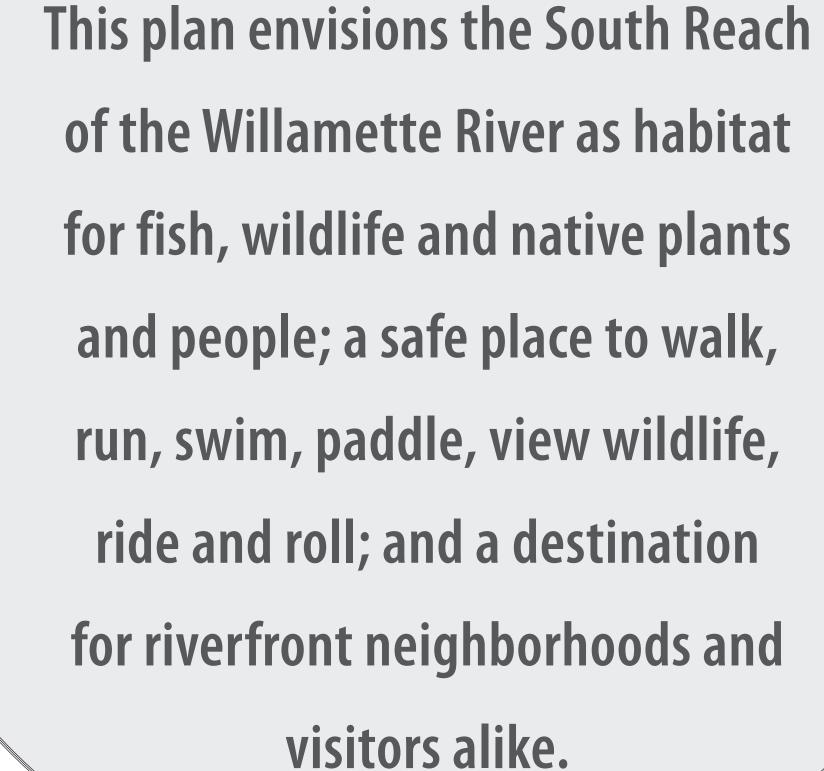


Minimize conflicts

RECREATION & SCENIC RESOURCES

between recreational uses and activities.

• **Ensure** safe and seamless pedestrian and bicycle connections to and along the riverfront.





• Continue to strengthen the relationship between tribal governments and the City of Portland.

TRIBAL AND URBAN NATIVE **COMMUNITY ENGAGEMENT**

• Recognize the cultural and historical importance of the South Reach for tribal nations and the urban native community. • Continue the City's compliance with Statewide Planning Goal 15 by protecting, conserving, enhancing and maintaining the natural, scenic, historical, economic and recreational qualities of lands along the river.

RIVERFRONT COMMUNITIES

- Develop and implement up-to-date design standards and guidelines for riverfront development.
- Improve the multimodal transportation system to facilitate safe and convenient access to the riverfront area.

