The Bureau of Planning and Sustainability is committed to providing meaningful access. For accommodations, modifications, translation, interpretation or other services, please contact at 503-823-7700 or use the City's TTY at 503-823-6868, or Oregon Relay Service at 711. 翻译或传译 Письменный или устный перевод Traducere sau Interpretare Traducción o interpretación Chuyển Ngữ hoặc Phiên Dịch الترجمة النحريرية أو الشفيية 翻訳または通訳 Turjumida ama Fasiraadda ການແປພາສາ ຫຼື ການອະທິບາຍ Письмовий або усний переклад www.portland.gov/bps/translation-interpretation-and-accommodation Bureau of Planning and Sustainability www.portland.gov/bps U.S. POSTAGE >> PITNEY BOWES City of Portland, Oregon Bureau of Planning and Sustainability 1900 SW 4th Avenue, Suite 7100 ZIP 97204 \$ 000.3 íΨ Portland, Oregon 97201-5380 P514 0001392854 OCT. 09. 2020 **RIVER PLAN / SOUTH REACH RETURN SERVICE REQUESTED** ROD MONROE 2215 NW CRESTVIEW WAY DODULT AND OD 07000 971 NFE 126082010010/11/20 RETURN TO SENDER MONROE 26063 NE BUTTEVILLE RO AURORA OR 97002-8543 RETURN TO SENDER 126 村民內創地理社、專了客家早 RIVER PLAN / SOUTH REACH **Portland City Council Hearing** November 4, 2020 at 2 p.m. Due the COVID-19 pandemic, this City Council meeting is being held virtually.

Watch City Council sessions live: portlandoregon.gov/video

a a tha an

Why am I receiving this notice?

You are receiving this notice because you responded in writing to the matter, testified at a previous related hearing, or have requested notice of this hearing.

What is this project about?

This project is an update to the *Willamette Greenway Plan* (1987) for an area along the Willamette River generally south of the Ross Island Bridge to the Portland city limits and the Riverdale/Dunthorpe neighborhood of unincorporated Multnomah County. This 20-year plan includes a future vision, policies, objectives and recommendations, including: Comprehensive Plan policy and map amendments, Zoning Map and Zoning Code changes, and an action plan. The plan also contains Scenic Resources and Natural Resources protection plans to support plan direction.

How can I review this proposal?

The River Plan/South Reach Recommended Draft includes the following:

- Volume 1: Policies, Objectives and Recommendations
- Volume 2: Scenic Resources Protection Plan
- Volume 3: Natural Resources Protection Plan
- Volume 4: Background Documents

To access the *River Plan / South Reach* documents, please visit the project website at <u>www.portland.gov/bps/river-plan/south-reach</u>. If you are unable to access these documents, please contact Jeff Caudill at the Bureau of Planning and Sustainability at 503-823-4572 or email bpsriverplan@portlandoregon.gov.

How can I participate?

- 1. Watch the public hearing (live stream and recorded). Access City Council's videos: portlandoregon.gov/video
- 2. Submit written testimony. Because this meeting will be held virtually, we strongly encourage electronic written testimony. Written testimony must be received by the time of the hearing and must include your name and address.

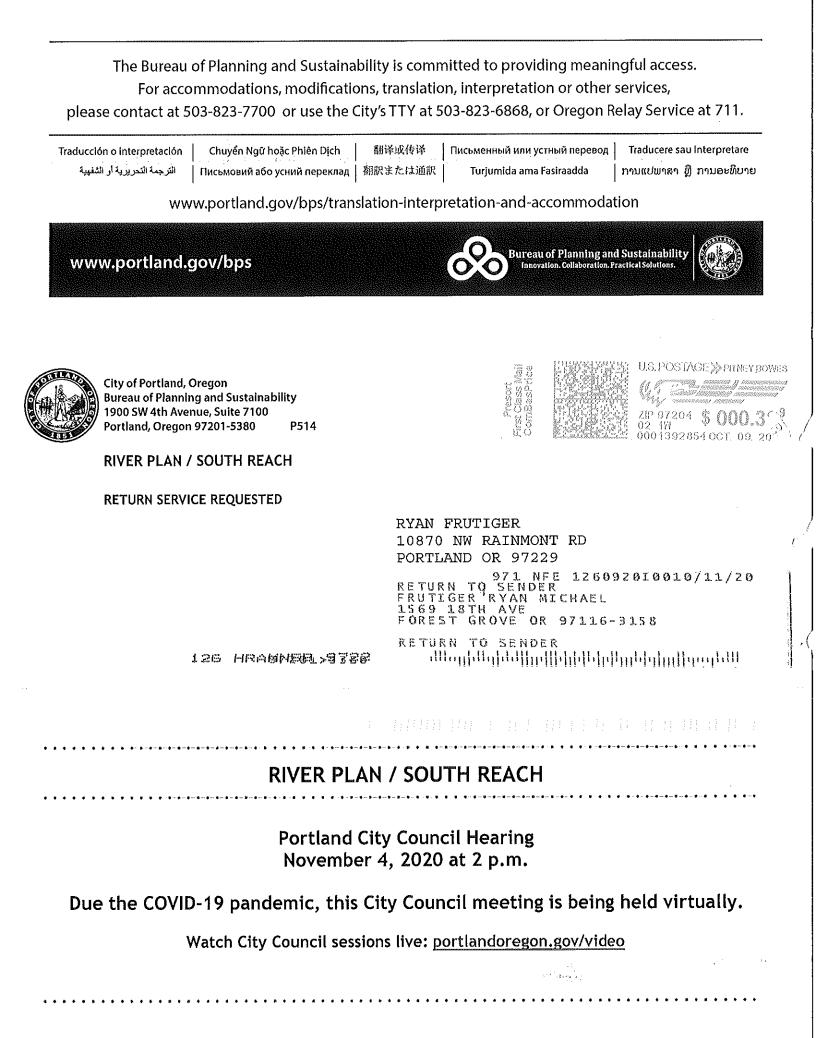
Use the Map App:	Use U.S. Mail:
portlandmaps.com/bps/mapapp	City Council
Click on "River Plan/South Reach" then click the "Testify"	River Plan/South Reach Testimony
button.	1221 SW Fourth Avenue, Room 130
Testifying in the Map App is as easy as sending an email.	Portland, OR 97204

3. Testify at the City Council hearing. The hearing, on November 4, 2020 at 2 p.m., will be held virtually. You can use a computer, mobile device or telephone to testify during the hearing. To testify during the hearing, please register at the following link: www.portland.gov/bps/river-plan/south-reach. After registering, you will receive a confirmation email containing information about joining the virtual hearing. The deadline to sign up for the November 4, 2020, Council hearing is Tuesday, November 3, 2020, at 4 p.m. Individuals have three minutes to testify unless stated otherwise at the hearing. Email the Council Clerk at ccestimony@portlandoregon.gov with questions.

For more information

Contact Jeff Caudill of the Bureau of Planning and Sustainability at 503-823-4572 or via email at <u>bpsriverplan@portlandoregon.gov</u> or visit the project website: <u>www.portland.gov/bps/river-plan/south-reach</u>.

(12)



Why am I receiving this notice?

You are receiving this notice because you responded in writing to the matter, testified at a previous related hearing, or have requested notice of this hearing.

What is this project about?

This project is an update to the *Willamette Greenway Plan* (1987) for an area along the Willamette River generally south of the Ross Island Bridge to the Portland city limits and the Riverdale/Dunthorpe neighborhood of unincorporated Multnomah County. This 20-year plan includes a future vision, policies, objectives and recommendations, including: Comprehensive Plan policy and map amendments, Zoning Map and Zoning Code changes, and an action plan. The plan also contains Scenic Resources and Natural Resources protection plans to support plan direction.

How can I review this proposal?

The River Plan/South Reach Recommended Draft includes the following:

- Volume 1: Policies, Objectives and Recommendations
- Volume 2: Scenic Resources Protection Plan
- Volume 3: Natural Resources Protection Plan
- Volume 4: Background Documents

To access the *River Plan / South Reach* documents, please visit the project website at <u>www.portland.gov/bps/river-plan/south-reach</u>. If you are unable to access these documents, please contact Jeff Caudill at the Bureau of Planning and Sustainability at 503-823-4572 or email bpsriverplan@portlandoregon.gov.

How can I participate?

- 1. Watch the public hearing (live stream and recorded). Access City Council's videos: portlandoregon.gov/video
- 2. Submit written testimony. Because this meeting will be held virtually, we strongly encourage electronic written testimony. Written testimony must be received by the time of the hearing and must include your name and address.

Use the Map App:	Use U.S. Mail:
button.	City Council River Plan/South Reach Testimony 1221 SW Fourth Avenue, Room 130 Portland, OR 97204

3. Testify at the City Council hearing. The hearing, on November 4, 2020 at 2 p.m., will be held virtually. You can use a computer, mobile device or telephone to testify during the hearing. To testify during the hearing, please register at the following link: www.portland.gov/bps/river-plan/south-reach. After registering, you will receive a confirmation email containing information about joining the virtual hearing. The deadline to sign up for the November 4, 2020, Council hearing is Tuesday, November 3, 2020, at 4 p.m. Individuals have three minutes to testify unless stated otherwise at the hearing. Email the Council Clerk at ccestimony@portlandoregon.gov with questions.

For more information

The Bureau of Planning and Sustainability is committed to providing meaningful access. For accommodations, modifications, translation, interpretation or other services, please contact at 503-823-7700 or use the City's TTY at 503-823-6868, or Oregon Relay Service at 711. Chuyển Ngữ hoặc Phiên Dịch 翻译或传译 Traducere sau Interpretare Письменный или устный перевод Traducción o interpretación Письмовий або усний переклад | 翻訳または通訳 ການແປພາສາ ຫຼື ການອະທິບາຍ الترجمة التحريرية أر الشفهية Turjumida ama Fasiraadda www.portland.gov/bps/translation-interpretation-and-accommodation **Bureau of Planning and Sustainability** www.portland.gov/bps Innovation, Collaboration, Practical Solutions U.S. POSTAGE >> PITNEY BOWES City of Portland, Oregon Bureau of Planning and Sustainability 1900 SW 4th Avenue, Suite 7100 ZP 97204 \$ 000.384 02 IW Portland, Oregon 97201-5380 P514 0001392790 OCT. 09. 2020 **RIVER PLAN / SOUTH REACH RETURN SERVICE REQUESTED** ORIANA MAGNERA VERDE ARAG NE COLIMRIA RIVD STE À 971 NFE 126061910010/12/20 TIME EXP RTN TO SEND FORWARD VERDE :VERDE 7001 NE COLUMBIA BLVD PORTLAND OR 97218-3344 RETURN TO SENDER 115 日回时周州至图了过度多年 **RIVER PLAN / SOUTH REACH Portland City Council Hearing** November 4, 2020 at 2 p.m. Due the COVID-19 pandemic, this City Council meeting is being held virtually.

Watch City Council sessions live: portlandoregon.gov/video

Why am I receiving this notice?

You are receiving this notice because you responded in writing to the matter, testified at a previous related hearing, or have requested notice of this hearing.

What is this project about?

This project is an update to the *Willamette Greenway Plan* (1987) for an area along the Willamette River generally south of the Ross Island Bridge to the Portland city limits and the Riverdale/Dunthorpe neighborhood of unincorporated Multnomah County. This 20-year plan includes a future vision, policies, objectives and recommendations, including: Comprehensive Plan policy and map amendments, Zoning Map and Zoning Code changes, and an action plan. The plan also contains Scenic Resources and Natural Resources protection plans to support plan direction.

How can I review this proposal?

The River Plan/South Reach Recommended Draft includes the following:

- Volume 1: Policies, Objectives and Recommendations
- Volume 2: Scenic Resources Protection Plan
- Volume 3: Natural Resources Protection Plan
- Volume 4: Background Documents

To access the *River Plan / South Reach* documents, please visit the project website at <u>www.portland.gov/bps/river-plan/south-reach</u>. If you are unable to access these documents, please contact Jeff Caudill at the Bureau of Planning and Sustainability at 503-823-4572 or email bpsriverplan@portlandoregon.gov.

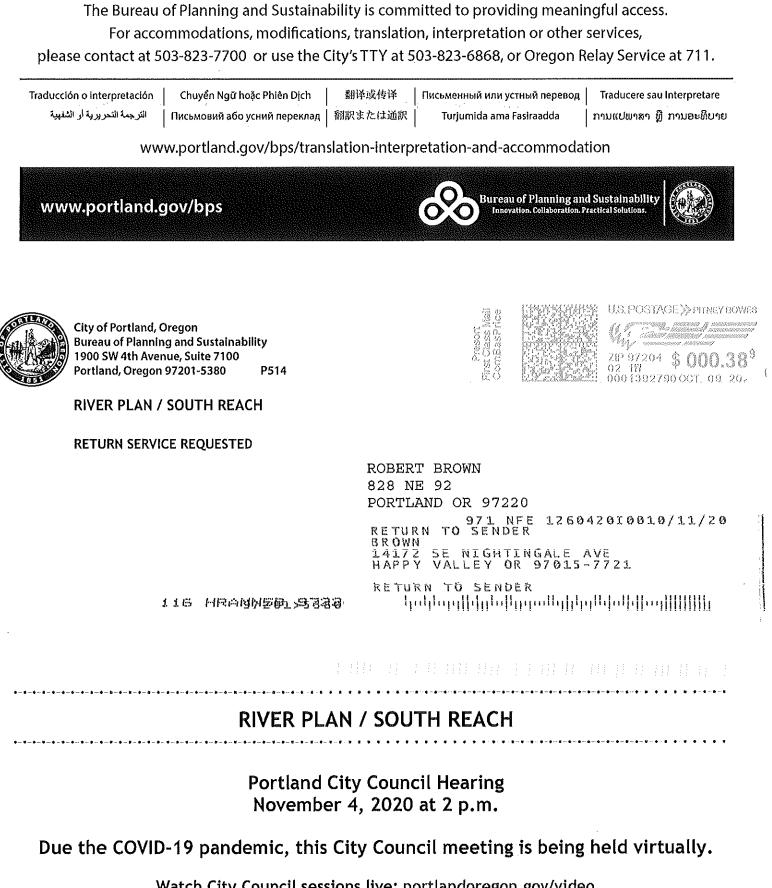
How can I participate?

- 1. Watch the public hearing (live stream and recorded). Access City Council's videos: portlandoregon.gov/video
- 2. Submit written testimony. Because this meeting will be held virtually, we strongly encourage electronic written testimony. Written testimony must be received by the time of the hearing and must include your name and address.

Use the Map App:	Use U.S. Mail:
portlandmaps.com/bps/mapapp	City Council
Click on "River Plan/South Reach" then click the "Testify"	River Plan/South Reach Testimony
button.	1221 SW Fourth Avenue, Room 130
Testifying in the Map App is as easy as sending an email.	Portland, OR 97204

3. Testify at the City Council hearing. The hearing, on November 4, 2020 at 2 p.m., will be held virtually. You can use a computer, mobile device or telephone to testify during the hearing. To testify during the hearing, please register at the following link: www.portland.gov/bps/river-plan/south-reach. After registering, you will receive a confirmation email containing information about joining the virtual hearing. The deadline to sign up for the November 4, 2020, Council hearing is Tuesday, November 3, 2020, at 4 p.m. Individuals have three minutes to testify unless stated otherwise at the hearing. Email the Council Clerk at cctestimony@portlandoregon.gov with questions.

For more information



Watch City Council sessions live: portlandoregon.gov/video

Why am I receiving this notice?

You are receiving this notice because you responded in writing to the matter, testified at a previous related hearing, or have requested notice of this hearing.

What is this project about?

This project is an update to the *Willamette Greenway Plan* (1987) for an area along the Willamette River generally south of the Ross Island Bridge to the Portland city limits and the Riverdale/Dunthorpe neighborhood of unincorporated Multnomah County. This 20-year plan includes a future vision, policies, objectives and recommendations, including: Comprehensive Plan policy and map amendments, Zoning Map and Zoning Code changes, and an action plan. The plan also contains Scenic Resources and Natural Resources protection plans to support plan direction.

How can I review this proposal?

The River Plan/South Reach Recommended Draft includes the following:

- Volume 1: Policies, Objectives and Recommendations
- Volume 2: Scenic Resources Protection Plan
- Volume 3: Natural Resources Protection Plan
- Volume 4: Background Documents

To access the *River Plan / South Reach* documents, please visit the project website at <u>www.portland.gov/bps/river-plan/south-reach</u>. If you are unable to access these documents, please contact Jeff Caudill at the Bureau of Planning and Sustainability at 503-823-4572 or email bpsriverplan@portlandoregon.gov.

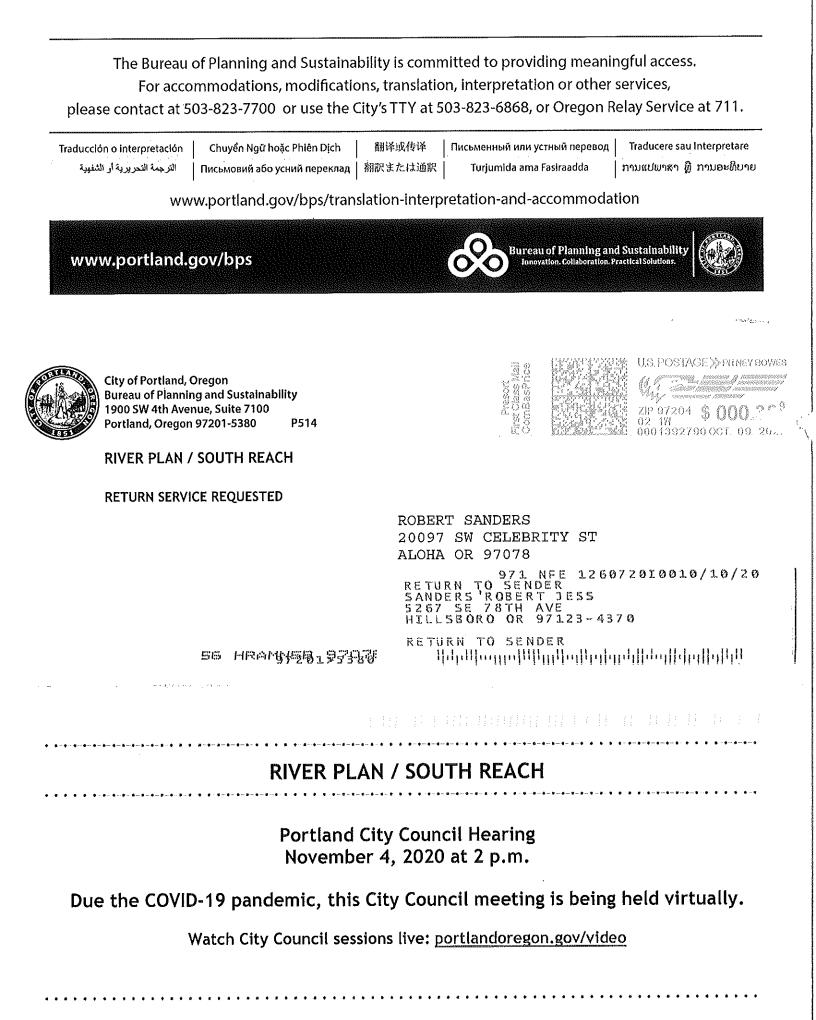
How can I participate?

- 1. Watch the public hearing (live stream and recorded). Access City Council's videos: portlandoregon.gov/video
- 2. Submit written testimony. Because this meeting will be held virtually, we strongly encourage electronic written testimony. Written testimony must be received by the time of the hearing and must include your name and address.

Use the Map App:	Use U.S. Mail:
portlandmaps.com/bps/mapapp	City Council
Click on "River Plan/South Reach" then click the "Testify"	River Plan/South Reach Testimony
button.	1221 SW Fourth Avenue, Room 130
Testifying in the Map App is as easy as sending an email.	Portland, OR 97204

3. Testify at the City Council hearing. The hearing, on November 4, 2020 at 2 p.m., will be held virtually. You can use a computer, mobile device or telephone to testify during the hearing. To testify during the hearing, please register at the following link: www.portland.gov/bps/river-plan/south-reach. After registering, you will receive a confirmation email containing information about joining the virtual hearing. The deadline to sign up for the November 4, 2020, Council hearing is Tuesday, November 3, 2020, at 4 p.m. Individuals have three minutes to testify unless stated otherwise at the hearing. Email the Council Clerk at cctestimony@portlandoregon.gov with questions.

For more information



Why am I receiving this notice?

You are receiving this notice because you responded in writing to the matter, testified at a previous related hearing, or have requested notice of this hearing.

What is this project about?

This project is an update to the *Willamette Greenway Plan* (1987) for an area along the Willamette River generally south of the Ross Island Bridge to the Portland city limits and the Riverdale/Dunthorpe neighborhood of unincorporated Multnomah County. This 20-year plan includes a future vision, policies, objectives and recommendations, including: Comprehensive Plan policy and map amendments, Zoning Map and Zoning Code changes, and an action plan. The plan also contains Scenic Resources and Natural Resources protection plans to support plan direction.

How can I review this proposal?

The River Plan/South Reach Recommended Draft includes the following:

- Volume 1: Policies, Objectives and Recommendations
- Volume 2: Scenic Resources Protection Plan
- Volume 3: Natural Resources Protection Plan
- Volume 4: Background Documents

To access the *River Plan / South Reach* documents, please visit the project website at <u>www.portland.gov/bps/river-plan/south-reach</u>. If you are unable to access these documents, please contact Jeff Caudill at the Bureau of Planning and Sustainability at 503-823-4572 or email bpsriverplan@portlandoregon.gov.

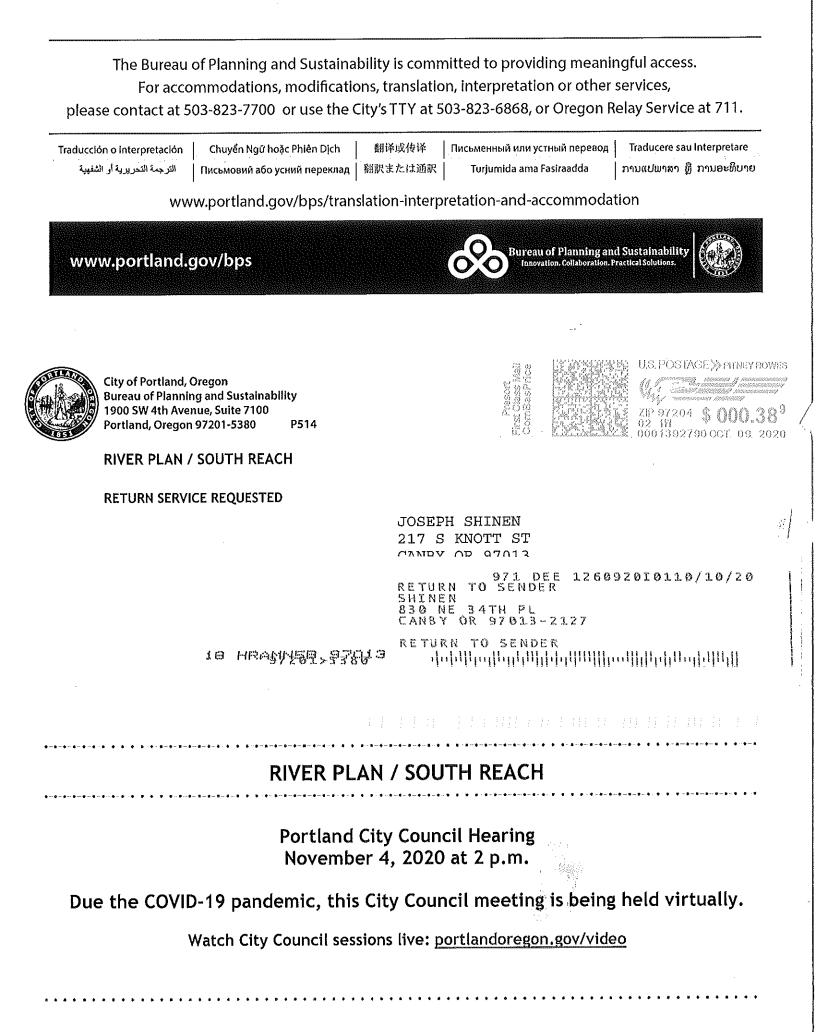
How can I participate?

- 1. Watch the public hearing (live stream and recorded). Access City Council's videos: portlandoregon.gov/video
- 2. Submit written testimony. Because this meeting will be held virtually, we strongly encourage electronic written testimony. Written testimony must be received by the time of the hearing and must include your name and address.

Use the Map App:	Use U.S. Mail:
portlandmaps.com/bps/mapapp Click on "River Plan/South Reach" then cli button. Testifying in the Map App is as easy as ser	1221 SW Fourth Avenue, Room 130

3. Testify at the City Council hearing. The hearing, on November 4, 2020 at 2 p.m., will be held virtually. You can use a computer, mobile device or telephone to testify during the hearing. To testify during the hearing, please register at the following link: www.portland.gov/bps/river-plan/south-reach. After registering, you will receive a confirmation email containing information about joining the virtual hearing. The deadline to sign up for the November 4, 2020, Council hearing is Tuesday, November 3, 2020, at 4 p.m. Individuals have three minutes to testify unless stated otherwise at the hearing. Email the Council Clerk at cctestimony@portlandoregon.gov with questions.

For more information



Why am I receiving this notice?

You are receiving this notice because you responded in writing to the matter, testified at a previous related hearing, or have requested notice of this hearing.

What is this project about?

This project is an update to the *Willamette Greenway Plan* (1987) for an area along the Willamette River generally south of the Ross Island Bridge to the Portland city limits and the Riverdale/Dunthorpe neighborhood of unincorporated Multnomah County. This 20-year plan includes a future vision, policies, objectives and recommendations, including: Comprehensive Plan policy and map amendments, Zoning Map and Zoning Code changes, and an action plan. The plan also contains Scenic Resources and Natural Resources protection plans to support plan direction.

How can I review this proposal?

The River Plan/South Reach Recommended Draft includes the following:

- Volume 1: Policies, Objectives and Recommendations
- Volume 2: Scenic Resources Protection Plan
- Volume 3: Natural Resources Protection Plan
- Volume 4: Background Documents

To access the *River Plan / South Reach* documents, please visit the project website at <u>www.portland.gov/bps/river-plan/south-reach</u>. If you are unable to access these documents, please contact Jeff Caudill at the Bureau of Planning and Sustainability at 503-823-4572 or email bpsriverplan@portlandoregon.gov.

How can I participate?

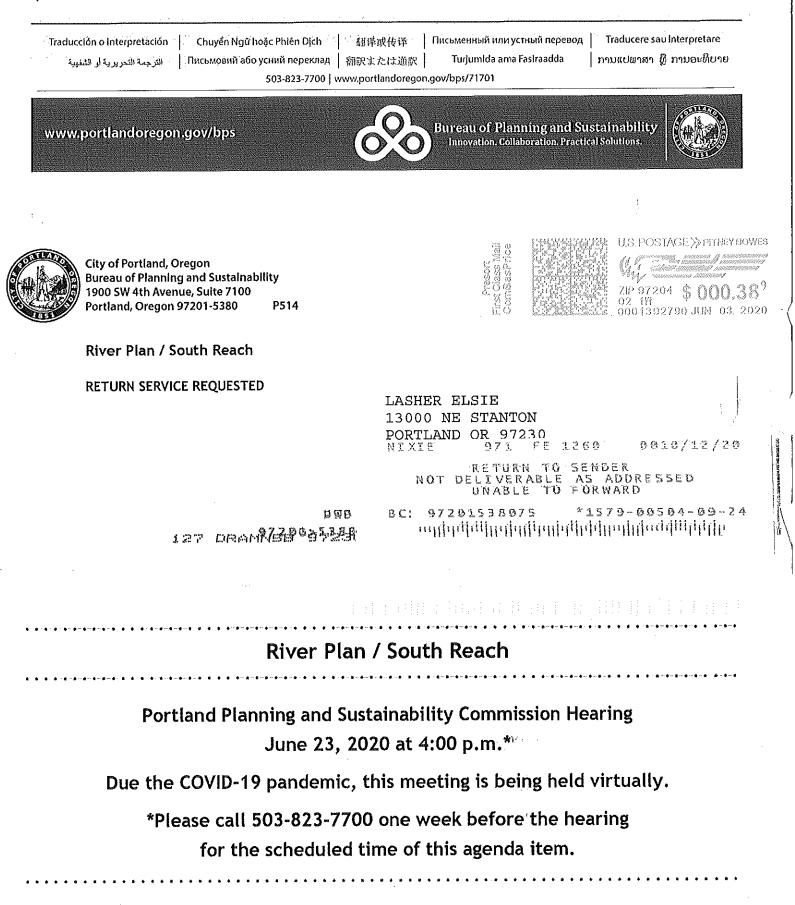
- 1. Watch the public hearing (live stream and recorded). Access City Council's videos: portlandoregon.gov/video
- 2. Submit written testimony. Because this meeting will be held virtually, we strongly encourage electronic written testimony. Written testimony must be received by the time of the hearing and must include your name and address.

Use the Map App:	Use U.S. Mail:
button.	City Council River Plan/South Reach Testimony 1221 SW Fourth Avenue, Room 130 Portland, OR 97204

3. Testify at the City Council hearing. The hearing, on November 4, 2020 at 2 p.m., will be held virtually. You can use a computer, mobile device or telephone to testify during the hearing. To testify during the hearing, please register at the following link: www.portland.gov/bps/river-plan/south-reach. After registering, you will receive a confirmation email containing information about joining the virtual hearing. The deadline to sign up for the November 4, 2020, Council hearing is Tuesday, November 3, 2020, at 4 p.m. Individuals have three minutes to testify unless stated otherwise at the hearing. Email the Council Clerk at ccestimony@portlandoregon.gov with questions.

For more information

The Bureau of Planning and Sustainability is committed to providing meaningful access. For accommodations, modifications, translation, interpretation or other services, please contact at 503-823-7700 or use the City's TTY at 503-823-6868, or Oregon Relay Service at 711.



Planning and Sustainability Commission Hearing on: River Plan / South Reach

Why am I receiving this notice?

You are receiving this notice because you requested notification of Bureau of Planning & Sustainability projects, you testified at the February 25, 2020 River Plan/South Reach hearing, or have an interest in this project.

What is this project about?

This project is an update to the *Willamette Greenway Plan* (1987) for an area along the Willamette River from the Ross Island Bridge to the Portland city limits and the Riverdale/Dunthorpe neighborhood of unincorporated Multnomah County. This 20-year plan includes policies, Zoning Code and Map changes, and an action plan, among other things.

The Planning and Sustainability Commission (PSC) held a public hearing and received testimony on the Proposed Draft on February 25, 2020, with follow-up work sessions on March 10, May 12 and May 26. The June 23 public hearing is to receive testimony about recreational boating issues that were not fully addressed and to clarify the roles of City and other government agencies related to recreational boating. The hearing will also highlight how river recreation is addressed in *River Plan/South Reach Proposed Draft*. Those interested in this topic may testify before the PSC.

How can I review this topic?

A memo on river recreation/boating will be available at least one week prior to the hearing. It will be available on the BPS website under River Plan/South Reach June 23 PSC meeting at: <u>https://portland.gov/bps/psc/events</u>

How can I participate?

- 1. Watch the public hearing (live stream and recorded). Access the Commission's YouTube channel: portland.gov/bps/psc
- 2. Submit written testimony. Because this meeting will be held virtually, we strongly encourage electronic written testimony. Written testimony must be received by the time of the hearing and must include your name and address.

Use the Map App:	Use U.S. Mail:
www.portlandmaps.com/bps/mapapp/maps.html#mapTheme=rpsr Click on the "Testify" button. Testifying in the Map App is as easy as sending an email.	Portland Planning and Sustainability Commission River Plan / South Reach Testimony 1900 SW 4th Avenue, Suite 7100 Portland, OR 97201

3. Testify at the hearing. The PSC meeting on June 23, 2020 begins at 4:00 p.m. and will be held virtually. Check the PSC calendar to confirm the specific time for this hearing one week in advance . You can use a computer, mobile device or telephone to testify during the hearing. To testify during the hearing, please register at https://zoom.us/webinar/register/WN_0Wwdm60VRbqzPM2r3kT6WA. After registering, you will receive a confirmation email containing information about joining the virtual hearing. The deadline to sign up for the June 23 hearing is Monday, June 22 at 5:00 p.m. Individuals have two minutes to testify, unless stated otherwise at the hearing.

What happens next?

The Planning and Sustainability Commission will consider public comments from the hearing, discuss final changes to the *River Plan/South Reach Proposed Draft* and vote. The PSC will then forward the *River Plan/South Reach* as amended, to Portland City Council for consideration at a public hearing later in 2020. For more information, contact Debbie Bischoff, at the Bureau of Planning and Sustainability 503-823-6946 or Debbie.Bischoff@portlandoregon.gov.

The Bureau of Planning and Sustainability is committed to providing meaningful access. For accommodations, modifications, translation, interpretation or other services, please contact at 503-823-7700 or use the City's TTY at 503-823-6868, or Oregon Relay Service at 711. Traducere sau Interpretare 翻译或传译 Письменный или устный перевод Chuyển Ngữ hoặc Phiên Dịch Traducción o interpretación ການແປພາສາ ຫຼື ການອະທິບາຍ Письмовий або усний переклад | 翻訳または通訳 Turjumida ama Fasiraadda الترجمة التحريرية أو الشفهية www.portland.gov/bps/translation-interpretation-and-accommodation Bureau of Planning and Sustainability www.portland.gov/bps ation. Collaboration. Practical Solutions. U.S. POSTAGE >> PITNEY BOWES City of Portland, Oregon **Bureau of Planning and Sustainability** ZIP 97204 \$ 000.389 1900 SW 4th Avenue, Suite 7100 1Portland, Oregon 97201-5380 P514 0001392854 OCT. 09. 2020 **RIVER PLAN / SOUTH REACH RETURN SERVICE REQUESTED** JOHN NUTT 3820 SW MOUNT ADAMS DRIVE PORTLAND OR 97239 RETURN TO SENDER 1116962626616/11/26 17555 GLEASON DR UNIT 307 LARE OSWEGO DR 57034-5204 RETURN TO SENDER **RIVER PLAN / SOUTH REACH** Portland City Council Hearing November 4, 2020 at 2 p.m. Due the COVID-19 pandemic, this City Council meeting is being held virtually.

Watch City Council sessions live: portlandoregon.gov/video

7

Why am I receiving this notice?

You are receiving this notice because you responded in writing to the matter, testified at a previous related hearing, or have requested notice of this hearing.

What is this project about?

This project is an update to the *Willamette Greenway Plan* (1987) for an area along the Willamette River generally south of the Ross Island Bridge to the Portland city limits and the Riverdale/Dunthorpe neighborhood of unincorporated Multnomah County. This 20-year plan includes a future vision, policies, objectives and recommendations, including: Comprehensive Plan policy and map amendments, Zoning Map and Zoning Code changes, and an action plan. The plan also contains Scenic Resources and Natural Resources protection plans to support plan direction.

How can I review this proposal?

The River Plan/South Reach Recommended Draft includes the following:

- Volume 1: Policies, Objectives and Recommendations
- Volume 2: Scenic Resources Protection Plan
- Volume 3: Natural Resources Protection Plan
- Volume 4: Background Documents

To access the *River Plan / South Reach* documents, please visit the project website at <u>www.portland.gov/bps/river-plan/south-reach</u>. If you are unable to access these documents, please contact Jeff Caudill at the Bureau of Planning and Sustainability at 503-823-4572 or email bpsriverplan@portlandoregon.gov.

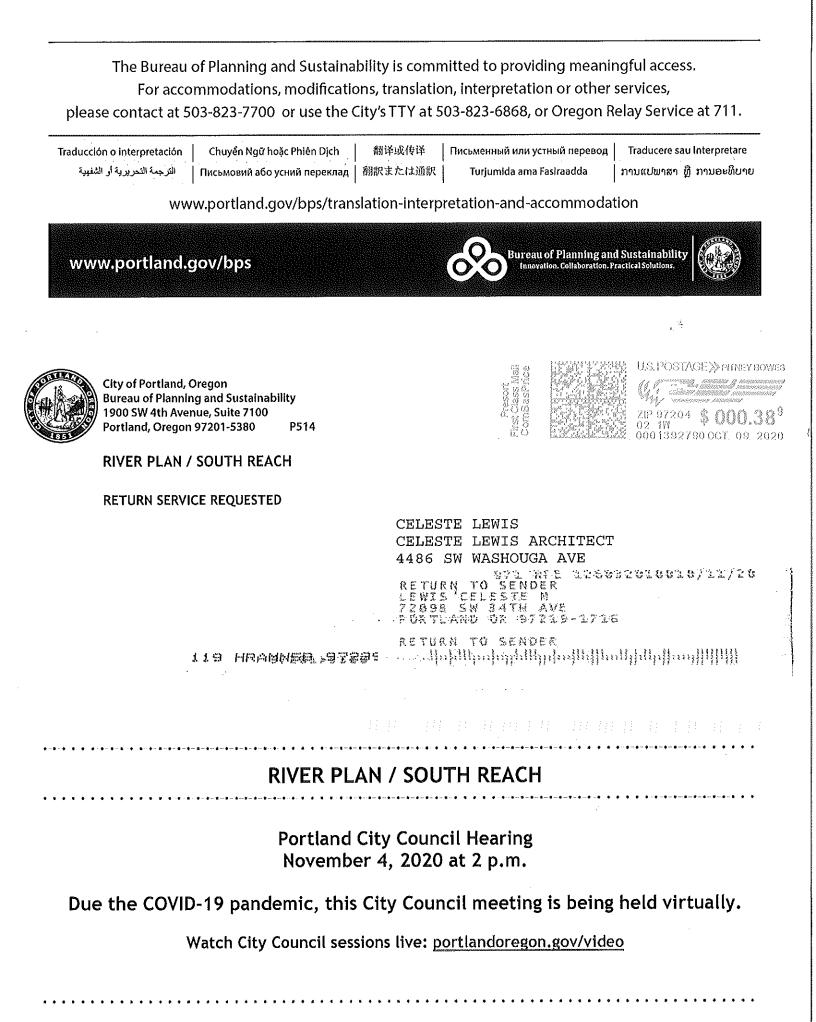
How can I participate?

- 1. Watch the public hearing (live stream and recorded). Access City Council's videos: portlandoregon.gov/video
- 2. Submit written testimony. Because this meeting will be held virtually, we strongly encourage electronic written testimony. Written testimony must be received by the time of the hearing and must include your name and address.

Use the Map App:	Use U.S. Mail:
<u>portlandmaps.com/bps/mapapp</u>	City Council
Click on "River Plan/South Reach" then click the "Testify"	River Plan/South Reach Testimony
button.	1221 SW Fourth Avenue, Room 130
Testifying in the Map App is as easy as sending an email.	Portland, OR 97204

3. Testify at the City Council hearing. The hearing, on November 4, 2020 at 2 p.m., will be held virtually. You can use a computer, mobile device or telephone to testify during the hearing. To testify during the hearing, please register at the following link: www.portland.gov/bps/river-plan/south-reach. After registering, you will receive a confirmation email containing information about joining the virtual hearing. The deadline to sign up for the November 4, 2020, Council hearing is Tuesday, November 3, 2020, at 4 p.m. Individuals have three minutes to testify unless stated otherwise at the hearing. Email the Council Clerk at ccestimony@portlandoregon.gov with questions.

For more information



Why am I receiving this notice?

You are receiving this notice because you responded in writing to the matter, testified at a previous related hearing, or have requested notice of this hearing.

What is this project about?

This project is an update to the *Willamette Greenway Plan* (1987) for an area along the Willamette River generally south of the Ross Island Bridge to the Portland city limits and the Riverdale/Dunthorpe neighborhood of unincorporated Multnomah County. This 20-year plan includes a future vision, policies, objectives and recommendations, including: Comprehensive Plan policy and map amendments, Zoning Map and Zoning Code changes, and an action plan. The plan also contains Scenic Resources and Natural Resources protection plans to support plan direction.

How can I review this proposal?

The River Plan/South Reach Recommended Draft includes the following:

- Volume 1: Policies, Objectives and Recommendations
- Volume 2: Scenic Resources Protection Plan
- Volume 3: Natural Resources Protection Plan
- Volume 4: Background Documents

To access the *River Plan / South Reach* documents, please visit the project website at <u>www.portland.gov/bps/river-plan/south-reach</u>. If you are unable to access these documents, please contact Jeff Caudill at the Bureau of Planning and Sustainability at 503-823-4572 or email bpsriverplan@portlandoregon.gov.

How can I participate?

- 1. Watch the public hearing (live stream and recorded). Access City Council's videos: portlandoregon.gov/video
- 2. Submit written testimony. Because this meeting will be held virtually, we strongly encourage electronic written testimony. Written testimony must be received by the time of the hearing and must include your name and address.

Use the Map App:	Use U.S. Mail:
portlandmaps.com/bps/mapapp	City Council
Click on "River Plan/South Reach" then click the "Testify"	River Plan/South Reach Testimony
button.	1221 SW Fourth Avenue, Room 130
Testifying in the Map App is as easy as sending an email.	Portland, OR 97204

3. Testify at the City Council hearing. The hearing, on November 4, 2020 at 2 p.m., will be held virtually. You can use a computer, mobile device or telephone to testify during the hearing. To testify during the hearing, please register at the following link: www.portland.gov/bps/river-plan/south-reach. After registering, you will receive a confirmation email containing information about joining the virtual hearing. The deadline to sign up for the November 4, 2020, Council hearing is Tuesday, November 3, 2020, at 4 p.m. Individuals have three minutes to testify unless stated otherwise at the hearing. Email the Council Clerk at ccestimony@portlandoregon.gov with questions.

For more information

The Bureau of Planning and Sustainability is committed to providing meaningful access. For accommodations, modifications, translation, interpretation or other services, please contact at 503-823-7700 or use the City's TTY at 503-823-6868, or Oregon Relay Service at 711. 翻译或传译 Traducere sau Interpretare Chuyển Ngữ hoặc Phiên Dịch Письменный или устный перевод Traducción o interpretación الترجمة التحريرية أر الشفهية Письмовий або усний переклад | 翻訳または通訳 ການແປພາສາ ຫຼື ການອະທິບາຍ Turjumida ama Fasiraadda www.portland.gov/bps/translation-interpretation-and-accommodation Bureau of Planning and Sustainability www.portland.gov/bps vation. Collaboration. Practical Solutions U.S. POSTAGE >>> PITNEY BOWES City of Portland, Oregon Bureau of Planning and Sustainability 1900 SW 4th Avenue, Suite 7100 97204 \$ 000 Portland, Oregon 97201-5380 P514 0001392854 OCT. 09. 2020 **RIVER PLAN / SOUTH REACH RETURN SERVICE REQUESTED** MORGAN STEELE 1900 SW 4TH AVENUE PORTLAND OR 97201 քիշիսկոսկությունների հետեկրելը (ինչդորումներության) թուրը[ել լեկ [00 HRAMNSB 97201 **RIVER PLAN / SOUTH REACH Portland City Council Hearing** November 4, 2020 at 2 p.m.

Due the COVID-19 pandemic, this City Council meeting is being held virtually.

Watch City Council sessions live: portlandoregon.gov/video

Why am I receiving this notice?

You are receiving this notice because you responded in writing to the matter, testified at a previous related hearing, or have requested notice of this hearing.

What is this project about?

This project is an update to the *Willamette Greenway Plan* (1987) for an area along the Willamette River generally south of the Ross Island Bridge to the Portland city limits and the Riverdale/Dunthorpe neighborhood of unincorporated Multnomah County. This 20-year plan includes a future vision, policies, objectives and recommendations, including: Comprehensive Plan policy and map amendments, Zoning Map and Zoning Code changes, and an action plan. The plan also contains Scenic Resources and Natural Resources protection plans to support plan direction.

How can I review this proposal?

The River Plan/South Reach Recommended Draft includes the following:

- Volume 1: Policies, Objectives and Recommendations
- Volume 2: Scenic Resources Protection Plan
- Volume 3: Natural Resources Protection Plan
- Volume 4: Background Documents

To access the *River Plan / South Reach* documents, please visit the project website at <u>www.portland.gov/bps/river-plan/south-reach</u>. If you are unable to access these documents, please contact Jeff Caudill at the Bureau of Planning and Sustainability at 503-823-4572 or email bpsriverplan@portlandoregon.gov.

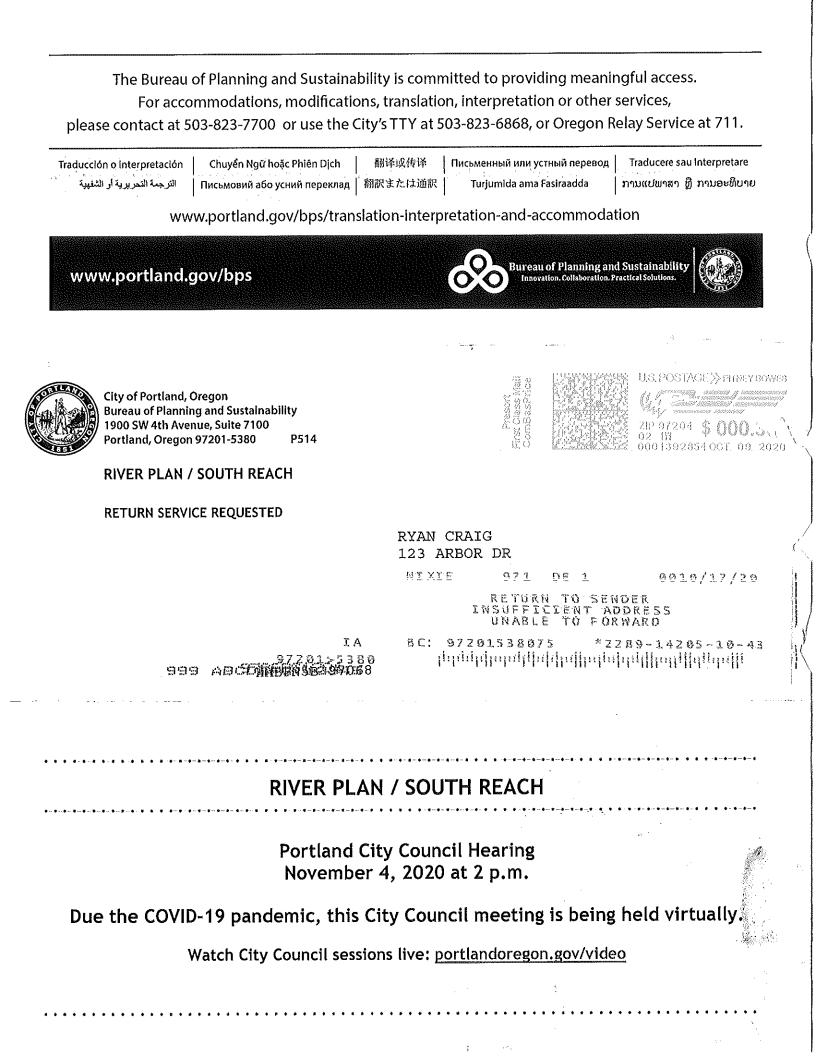
How can I participate?

- 1. Watch the public hearing (live stream and recorded). Access City Council's videos: portlandoregon.gov/video
- 2. Submit written testimony. Because this meeting will be held virtually, we strongly encourage electronic written testimony. Written testimony must be received by the time of the hearing and must include your name and address.

Use the Map App:	Use U.S. Mail:	
<u>portlandmaps.com/bps/mapapp</u> Click on "River Plan/South Reach" then click the "Testify" button. Testifying in the Map App is as easy as sending an email.	City Council River Plan/South Reach Testimony 1221 SW Fourth Avenue, Room 130 Portland, OR 97204	

3. Testify at the City Council hearing. The hearing, on November 4, 2020 at 2 p.m., will be held virtually. You can use a computer, mobile device or telephone to testify during the hearing. To testify during the hearing, please register at the following link: www.portland.gov/bps/river-plan/south-reach. After registering, you will receive a confirmation email containing information about joining the virtual hearing. The deadline to sign up for the November 4, 2020, Council hearing is Tuesday, November 3, 2020, at 4 p.m. Individuals have three minutes to testify unless stated otherwise at the hearing. Email the Council Clerk at ccestimony@portlandoregon.gov with questions.

For more information



Why am I receiving this notice?

You are receiving this notice because you responded in writing to the matter, testified at a previous related hearing, or have requested notice of this hearing.

What is this project about?

This project is an update to the *Willamette Greenway Plan* (1987) for an area along the Willamette River generally south of the Ross Island Bridge to the Portland city limits and the Riverdale/Dunthorpe neighborhood of unincorporated Multnomah County. This 20-year plan includes a future vision, policies, objectives and recommendations, including: Comprehensive Plan policy and map amendments, Zoning Map and Zoning Code changes, and an action plan. The plan also contains Scenic Resources and Natural Resources protection plans to support plan direction.

How can I review this proposal?

The River Plan/South Reach Recommended Draft includes the following:

- Volume 1: Policies, Objectives and Recommendations
- Volume 2: Scenic Resources Protection Plan
- Volume 3: Natural Resources Protection Plan
- Volume 4: Background Documents

To access the *River Plan / South Reach* documents, please visit the project website at <u>www.portland.gov/bps/river-plan/south-reach</u>. If you are unable to access these documents, please contact Jeff Caudill at the Bureau of Planning and Sustainability at 503-823-4572 or email bpsriverplan@portlandoregon.gov.

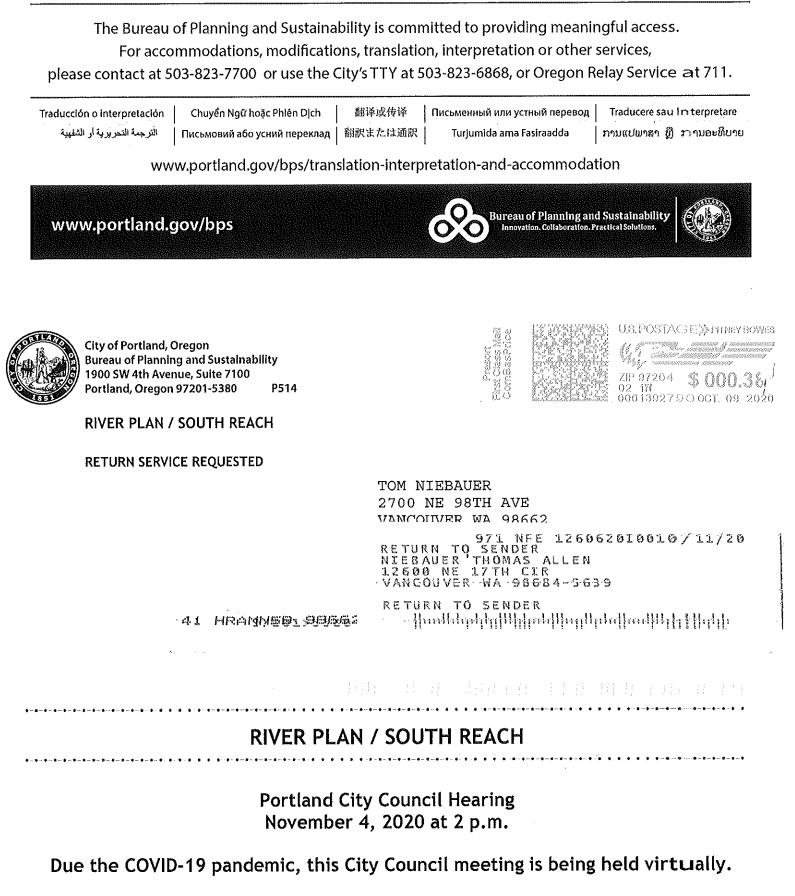
How can I participate?

- 1. Watch the public hearing (live stream and recorded). Access City Council's videos: portlandoregon.gov/video
- 2. Submit written testimony. Because this meeting will be held virtually, we strongly encourage electronic written testimony. Written testimony must be received by the time of the hearing and must include your name and address.

Use the Map App:	Use U.S. Mail:
portlandmaps.com/bps/mapapp	City Council
Click on "River Plan/South Reach" then click the "Testify"	River Plan/South Reach Testimony
button.	1221 SW Fourth Avenue, Room 130
Testifying in the Map App is as easy as sending an email.	Portland, OR 97204

3. Testify at the City Council hearing. The hearing, on November 4, 2020 at 2 p.m., will be held virtually. You can use a computer, mobile device or telephone to testify during the hearing. To testify during the hearing, please register at the following link: www.portland.gov/bps/river-plan/south-reach. After registering, you will receive a confirmation email containing information about joining the virtual hearing. The deadline to sign up for the November 4, 2020, Council hearing is Tuesday, November 3, 2020, at 4 p.m. Individuals have three minutes to testify unless stated otherwise at the hearing. Email the Council Clerk at ccestimony@portlandoregon.gov with questions.

For more information



Watch City Council sessions live: portlandoregon.gov/video

Why am I receiving this notice?

You are receiving this notice because you responded in writing to the matter, testified at a previous related hearing, or have requested notice of this hearing.

What is this project about?

This project is an update to the *Willamette Greenway Plan* (1987) for an area along the Willamette River generally south of the Ross Island Bridge to the Portland city limits and the Riverdale/Dunthorpe neighborhood of unincorporated Multnomah County. This 20-year plan includes a future vision, policies, objectives and recommendations, including: Comprehensive Plan policy and map amendments, Zoning Map and Zoning Code changes, and an action plan. The plan also contains Scenic Resources and Natural Resources protection plans to support plan direction.

How can I review this proposal?

The River Plan/South Reach Recommended Draft includes the following:

- Volume 1: Policies, Objectives and Recommendations
- Volume 2: Scenic Resources Protection Plan
- Volume 3: Natural Resources Protection Plan
- Volume 4: Background Documents

To access the *River Plan / South Reach* documents, please visit the project website at <u>www.portland.gov/bps/river-plan/south-reach</u>. If you are unable to access these documents, please contact Jeff Caudill at the Bureau of Planning and Sustainability at 503-823-4572 or email bpsriverplan@portlandoregon.gov.

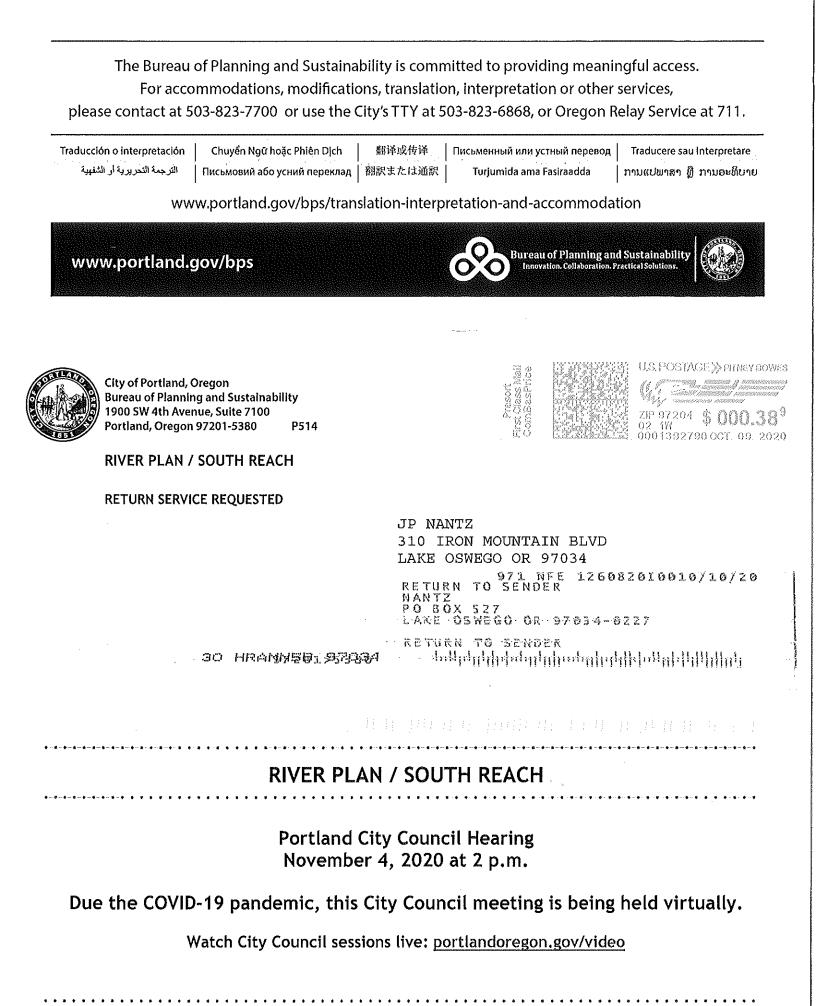
How can I participate?

- 1. Watch the public hearing (live stream and recorded). Access City Council's videos: portlandoregon.gov/video
- 2. Submit written testimony. Because this meeting will be held virtually, we strongly encourage electronic written testimony. Written testimony must be received by the time of the hearing and must include your name and address.

Use the Map App:	Use U.S. Mail:
portlandmaps.com/bps/mapapp	City Council
Click on "River Plan/South Reach" then click the "Testify"	River Plan/South Reach Testimony
button.	1221 SW Fourth Avenue, Room 130
Testifying in the Map App is as easy as sending an email.	Portland, OR 97204

3. Testify at the City Council hearing. The hearing, on November 4, 2020 at 2 p.m., will be held virtually. You can use a computer, mobile device or telephone to testify during the hearing. To testify during the hearing, please register at the following link: www.portland.gov/bps/river-plan/south-reach. After registering, you will receive a confirmation email containing information about joining the virtual hearing. The deadline to sign up for the November 4, 2020, Council hearing is Tuesday, November 3, 2020, at 4 p.m. Individuals have three minutes to testify unless stated otherwise at the hearing. Email the Council Clerk at cctestimony@portlandoregon.gov with questions.

For more information



Why am I receiving this notice?

You are receiving this notice because you responded in writing to the matter, testified at a previous related hearing, or have requested notice of this hearing.

What is this project about?

This project is an update to the *Willamette Greenway Plan* (1987) for an area along the Willamette River generally south of the Ross Island Bridge to the Portland city limits and the Riverdale/Dunthorpe neighborhood of unincorporated Multnomah County. This 20-year plan includes a future vision, policies, objectives and recommendations, including: Comprehensive Plan policy and map amendments, Zoning Map and Zoning Code changes, and an action plan. The plan also contains Scenic Resources and Natural Resources protection plans to support plan direction.

How can I review this proposal?

The River Plan/South Reach Recommended Draft includes the following:

- Volume 1: Policies, Objectives and Recommendations
- Volume 2: Scenic Resources Protection Plan
- Volume 3: Natural Resources Protection Plan
- Volume 4: Background Documents

To access the *River Plan / South Reach* documents, please visit the project website at <u>www.portland.gov/bps/river-plan/south-reach</u>. If you are unable to access these documents, please contact Jeff Caudill at the Bureau of Planning and Sustainability at 503-823-4572 or email bpsriverplan@portlandoregon.gov.

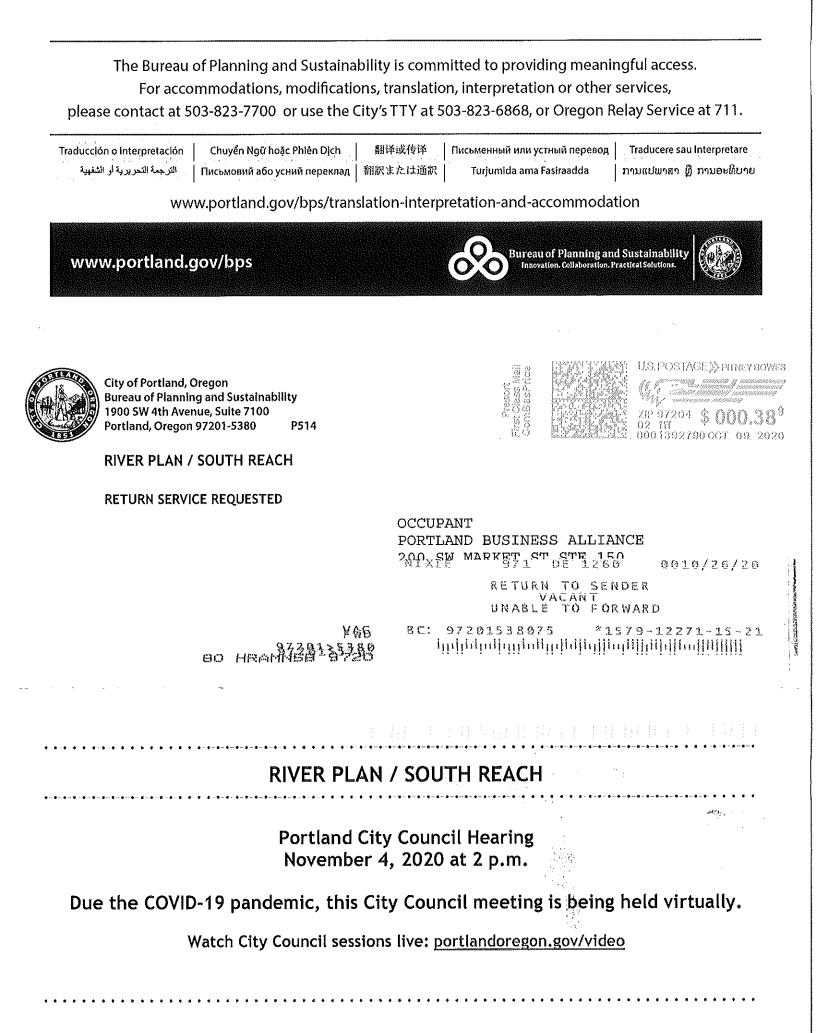
How can I participate?

- 1. Watch the public hearing (live stream and recorded). Access City Council's videos: portlandoregon.gov/video
- 2. Submit written testimony. Because this meeting will be held virtually, we strongly encourage electronic written testimony. Written testimony must be received by the time of the hearing and must include your name and address.

Use the Map App:	Use U.S. Mail:
portlandmaps.com/bps/mapapp	City Council
Click on "River Plan/South Reach" then click the "Testify"	River Plan/South Reach Testimony
button.	1221 SW Fourth Avenue, Room 130
Testifying in the Map App is as easy as sending an email.	Portland, OR 97204

3. Testify at the City Council hearing. The hearing, on November 4, 2020 at 2 p.m., will be held virtually. You can use a computer, mobile device or telephone to testify during the hearing. To testify during the hearing, please register at the following link: www.portland.gov/bps/river-plan/south-reach. After registering, you will receive a confirmation email containing information about joining the virtual hearing. The deadline to sign up for the November 4, 2020, Council hearing is Tuesday, November 3, 2020, at 4 p.m. Individuals have three minutes to testify unless stated otherwise at the hearing. Email the Council Clerk at ccestimony@portlandoregon.gov with questions.

For more information



Why am I receiving this notice?

You are receiving this notice because you responded in writing to the matter, testified at a previous related hearing, or have requested notice of this hearing.

What is this project about?

This project is an update to the *Willamette Greenway Plan* (1987) for an area along the Willamette River generally south of the Ross Island Bridge to the Portland city limits and the Riverdale/Dunthorpe neighborhood of unincorporated Multnomah County. This 20-year plan includes a future vision, policies, objectives and recommendations, including: Comprehensive Plan policy and map amendments, Zoning Map and Zoning Code changes, and an action plan. The plan also contains Scenic Resources and Natural Resources protection plans to support plan direction.

How can I review this proposal?

The River Plan/South Reach Recommended Draft includes the following:

- Volume 1: Policies, Objectives and Recommendations
- Volume 2: Scenic Resources Protection Plan
- Volume 3: Natural Resources Protection Plan
- Volume 4: Background Documents

To access the *River Plan / South Reach* documents, please visit the project website at <u>www.portland.gov/bps/river-plan/south-reach</u>. If you are unable to access these documents, please contact Jeff Caudill at the Bureau of Planning and Sustainability at 503-823-4572 or email bpsriverplan@portlandoregon.gov.

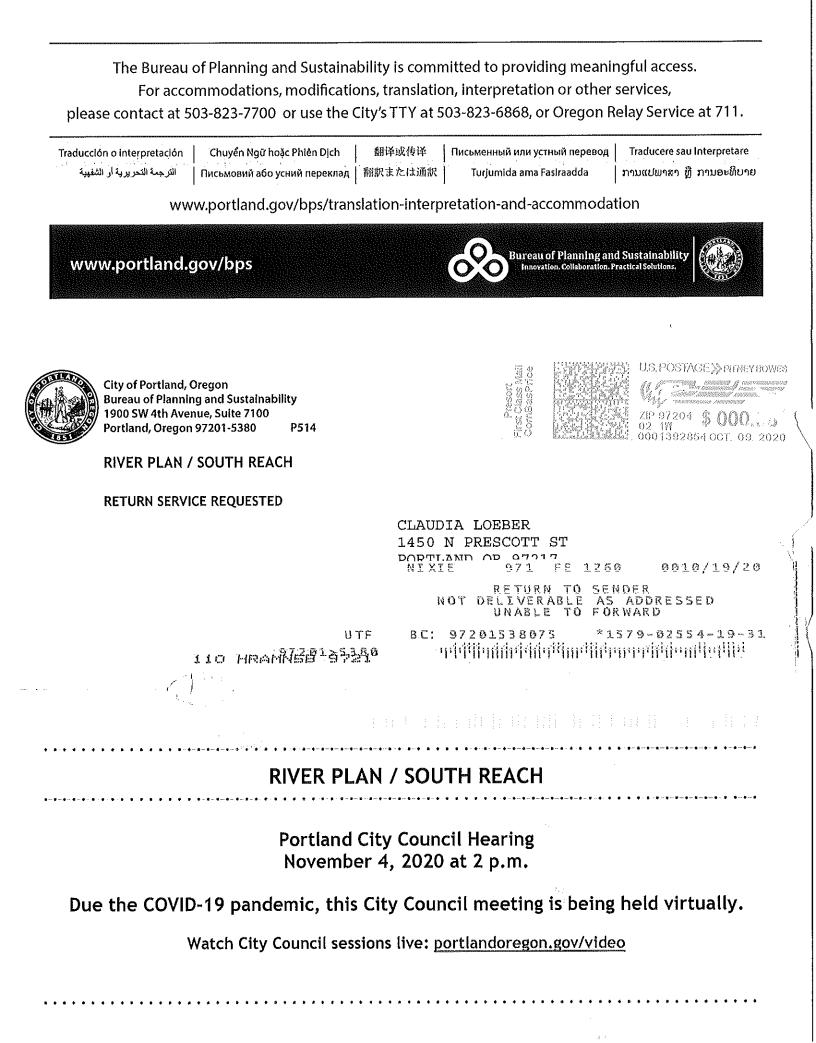
How can I participate?

- 1. Watch the public hearing (live stream and recorded). Access City Council's videos: portlandoregon.gov/video
- 2. Submit written testimony. Because this meeting will be held virtually, we strongly encourage electronic written testimony. Written testimony must be received by the time of the hearing and must include your name and address.

se the Map App:	Use U.S. Mail:
ortlandmaps.com/bps/mapapp	City Council
lick on "River Plan/South Reach" then click the "Testify"	River Plan/South Reach Testimony
utton.	1221 SW Fourth Avenue, Room 130
estifying in the Map App is as easy as sending an email.	Portland, OR 97204

3. Testify at the City Council hearing. The hearing, on November 4, 2020 at 2 p.m., will be held virtually. You can use a computer, mobile device or telephone to testify during the hearing. To testify during the hearing, please register at the following link: www.portland.gov/bps/river-plan/south-reach. After registering, you will receive a confirmation email containing information about joining the virtual hearing. The deadline to sign up for the November 4, 2020, Council hearing is Tuesday, November 3, 2020, at 4 p.m. Individuals have three minutes to testify unless stated otherwise at the hearing. Email the Council Clerk at cctestimony@portlandoregon.gov with questions.

For more information



Why am I receiving this notice?

You are receiving this notice because you responded in writing to the matter, testified at a previous related hearing, or have requested notice of this hearing.

What is this project about?

This project is an update to the *Willamette Greenway Plan* (1987) for an area along the Willamette River generally south of the Ross Island Bridge to the Portland city limits and the Riverdale/Dunthorpe neighborhood of unincorporated Multnomah County. This 20-year plan includes a future vision, policies, objectives and recommendations, including: Comprehensive Plan policy and map amendments, Zoning Map and Zoning Code changes, and an action plan. The plan also contains Scenic Resources and Natural Resources protection plans to support plan direction.

How can I review the proposal?

- Volume 1: Policies, Objectives and Recommendations
- Volume 2: Scenic Resources Protection Plan
- Volume 3: Natural Resources Protection Plan
- Volume 4: Background Documents

To access the *River Plan / South Reach* documents, please visit the project website at <u>www.portland.gov/bps/river-plan/south-reach</u>. If you are unable to access these documents, please contact Jeff Caudill at the Bureau of Planning and Sustainability at 503-823-4572 or email bpsriverplan@portlandoregon.gov.

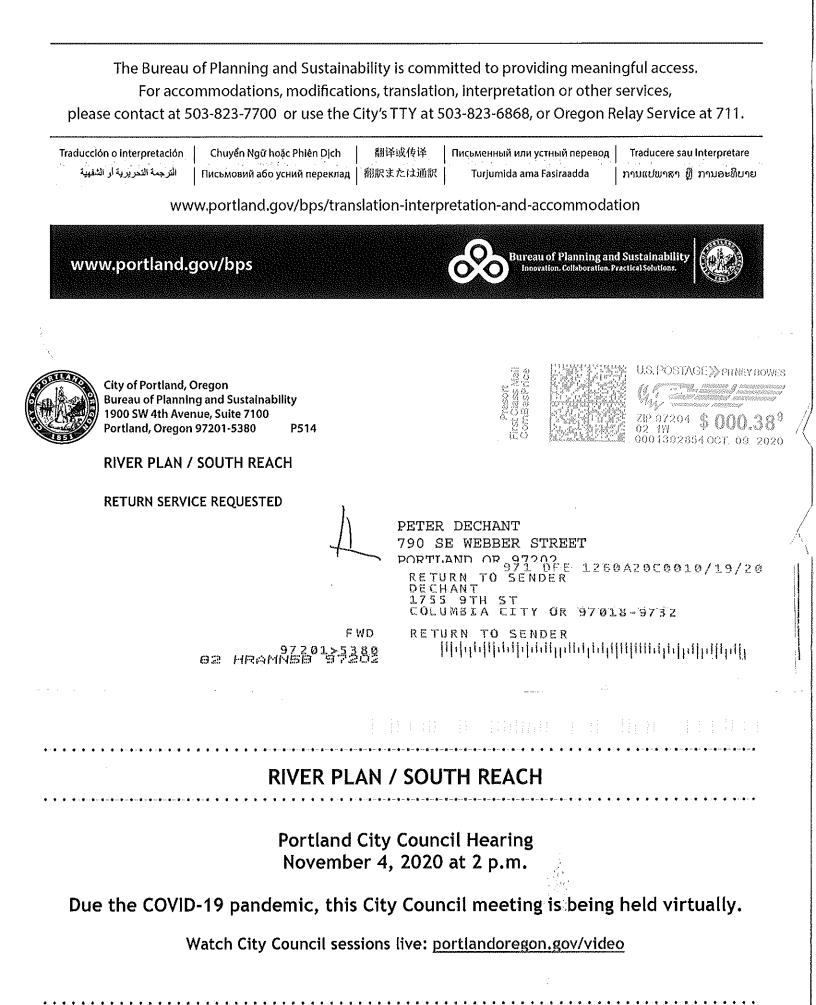
How can I participate?

- 1. Watch the public hearing (live stream and recorded). Access City Council's videos: portlandoregon.gov/video
- 2. Submit written testimony. Because this meeting will be held virtually, we strongly encourage electronic written testimony. Written testimony must be received by the time of the hearing and must include your name and address.

Use the Map App:	Use U.S. Mail:
<u>portlandmaps.com/bps/mapapp</u> Click on "River Plan/South Reach" then click the "Testify" button. Testifying in the Map App is as easy as sending an email.	City Council River Plan/South Reach Testimony 1221 SW Fourth Avenue, Room 130 Portland, OR 97204

3. Testify at the City Council hearing. The hearing, on November 4, 2020 at 2 p.m., will be held virtually. You can use a computer, mobile device or telephone to testify during the hearing. To testify during the hearing, please register at the following link: www.portland.gov/bps/river-plan/south-reach. After registering, you will receive a confirmation email containing information about joining the virtual hearing. The deadline to sign up for the November 4, 2020, Council hearing is Tuesday, November 3, 2020, at 4 p.m. Individuals have three minutes to testify unless stated otherwise at the hearing. Email the Council Clerk at ccestimony@portlandoregon.gov with questions.

For more information



-

Why am I receiving this notice?

You are receiving this notice because you responded in writing to the matter, testified at a previous related hearing, or have requested notice of this hearing.

What is this project about?

This project is an update to the *Willamette Greenway Plan* (1987) for an area along the Willamette River generally south of the Ross Island Bridge to the Portland city limits and the Riverdale/Dunthorpe neighborhood of unincorporated Multnomah County. This 20-year plan includes a future vision, policies, objectives and recommendations, including: Comprehensive Plan policy and map amendments, Zoning Map and Zoning Code changes, and an action plan. The plan also contains Scenic Resources and Natural Resources protection plans to support plan direction.

How can I review this proposal?

The River Plan/South Reach Recommended Draft includes the following:

- Volume 1: Policies, Objectives and Recommendations
- Volume 2: Scenic Resources Protection Plan
- Volume 3: Natural Resources Protection Plan
- Volume 4: Background Documents

To access the *River Plan / South Reach* documents, please visit the project website at <u>www.portland.gov/bps/river-plan/south-reach</u>. If you are unable to access these documents, please contact Jeff Caudill at the Bureau of Planning and Sustainability at 503-823-4572 or email bpsriverplan@portlandoregon.gov.

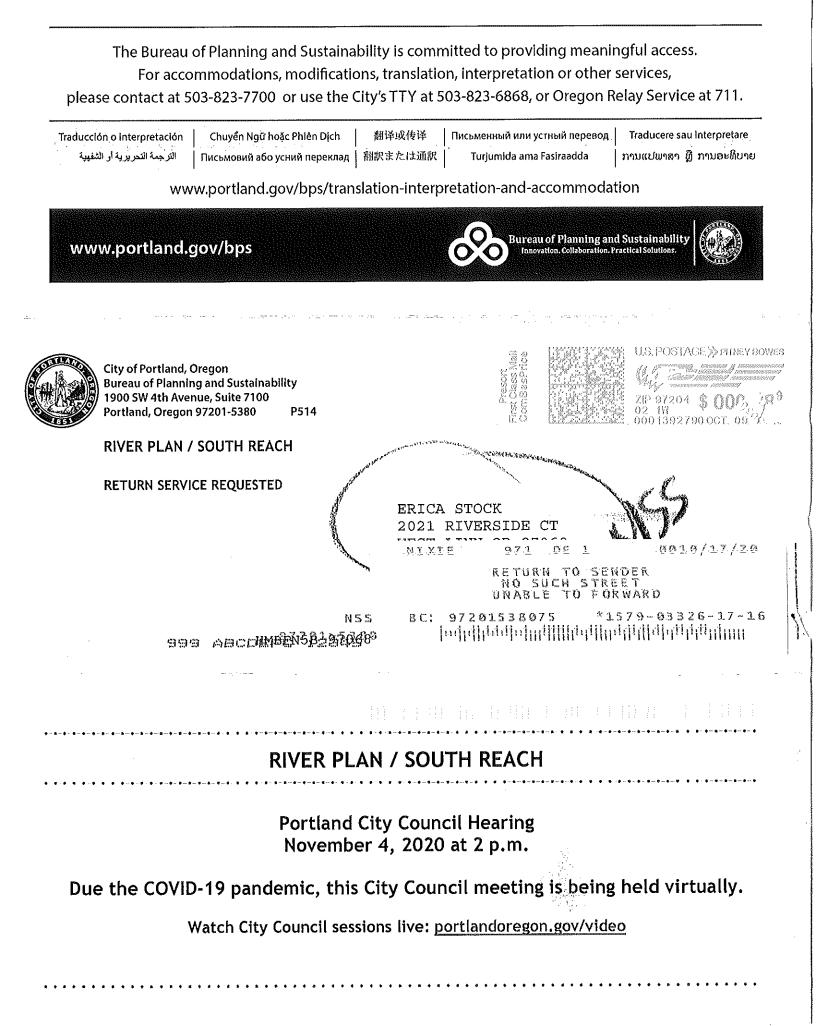
How can I participate?

- 1. Watch the public hearing (live stream and recorded). Access City Council's videos: portlandoregon.gov/video
- 2. Submit written testimony. Because this meeting will be held virtually, we strongly encourage electronic written testimony. Written testimony must be received by the time of the hearing and must include your name and address.

Use the Map App:	Use U.S. Mail:
<u>portlandmaps.com/bps/mapapp</u> Click on "River Plan/South Reach" then click the "Testify" button. Testifying in the Map App is as easy as sending an email.	City Council River Plan/South Reach Testimony 1221 SW Fourth Avenue, Room 130 Portland, OR 97204

3. Testify at the City Council hearing. The hearing, on November 4, 2020 at 2 p.m., will be held virtually. You can use a computer, mobile device or telephone to testify during the hearing. To testify during the hearing, please register at the following link: www.portland.gov/bps/river-plan/south-reach. After registering, you will receive a confirmation email containing information about joining the virtual hearing. The deadline to sign up for the November 4, 2020, Council hearing is Tuesday, November 3, 2020, at 4 p.m. Individuals have three minutes to testify unless stated otherwise at the hearing. Email the Council Clerk at cctestimony@portlandoregon.gov with questions.

For more information



Why am I receiving this notice?

You are receiving this notice because you responded in writing to the matter, testified at a previous related hearing, or have requested notice of this hearing.

What is this project about?

This project is an update to the *Willamette Greenway Plan* (1987) for an area along the Willamette River generally south of the Ross Island Bridge to the Portland city limits and the Riverdale/Dunthorpe neighborhood of unincorporated Multnomah County. This 20-year plan includes a future vision, policies, objectives and recommendations, including: Comprehensive Plan policy and map amendments, Zoning Map and Zoning Code changes, and an action plan. The plan also contains Scenic Resources and Natural Resources protection plans to support plan direction.

How can I review this proposal?

The River Plan/South Reach Recommended Draft includes the following:

- Volume 1: Policies, Objectives and Recommendations
- Volume 2: Scenic Resources Protection Plan
- Volume 3: Natural Resources Protection Plan
- Volume 4: Background Documents

To access the *River Plan / South Reach* documents, please visit the project website at <u>www.portland.gov/bps/river-plan/south-reach</u>. If you are unable to access these documents, please contact Jeff Caudill at the Bureau of Planning and Sustainability at 503-823-4572 or email bpsriverplan@portlandoregon.gov.

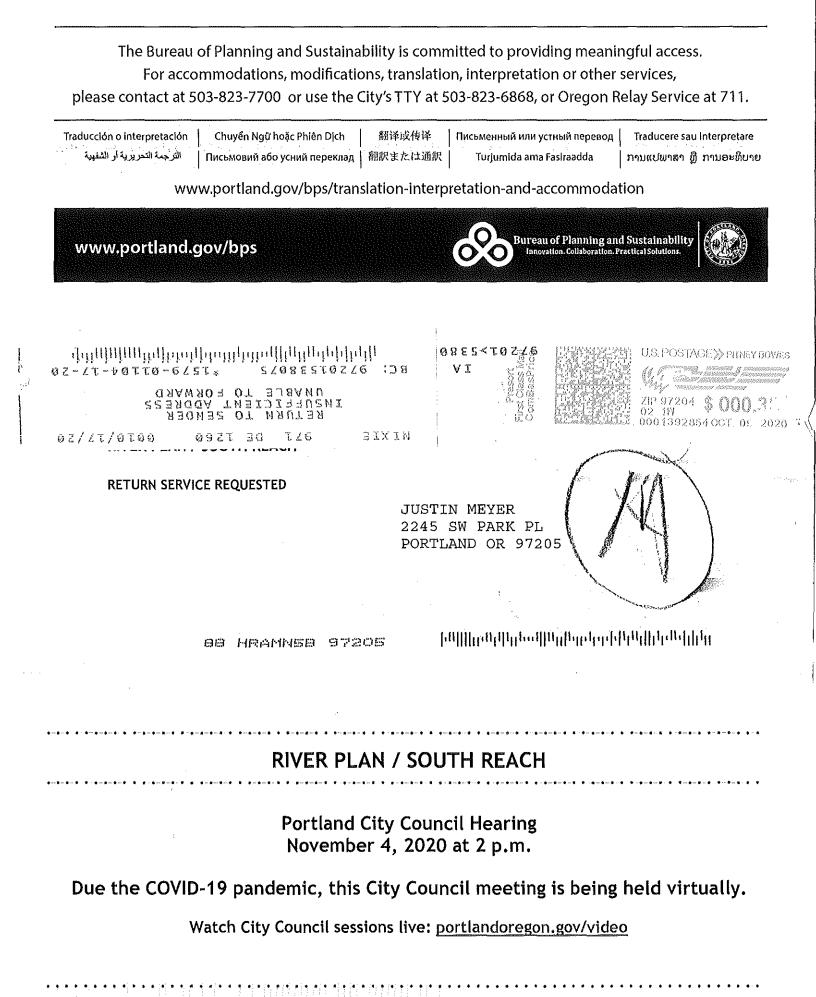
How can I participate?

- 1. Watch the public hearing (live stream and recorded). Access City Council's videos: portlandoregon.gov/video
- 2. Submit written testimony. Because this meeting will be held virtually, we strongly encourage electronic written testimony. Written testimony must be received by the time of the hearing and must include your name and address.

Use the Map App:	Use U.S. Mail:
<u>portlandmaps.com/bps/mapapp</u>	City Council
Click on "River Plan/South Reach" then click the "Testify"	River Plan/South Reach Testimony
button.	1221 SW Fourth Avenue, Room 130
Testifying in the Map App is as easy as sending an email.	Portland, OR 97204

3. Testify at the City Council hearing. The hearing, on November 4, 2020 at 2 p.m., will be held virtually. You can use a computer, mobile device or telephone to testify during the hearing. To testify during the hearing, please register at the following link: www.portland.gov/bps/river-plan/south-reach. After registering, you will receive a confirmation email containing information about joining the virtual hearing. The deadline to sign up for the November 4, 2020, Council hearing is Tuesday, November 3, 2020, at 4 p.m. Individuals have three minutes to testify unless stated otherwise at the hearing. Email the Council Clerk at ccestimony@portlandoregon.gov with questions.

For more information



Why am I receiving this notice?

You are receiving this notice because you responded in writing to the matter, testified at a previous related hearing, or have requested notice of this hearing.

What is this project about?

This project is an update to the *Willamette Greenway Plan* (1987) for an area along the Willamette River generally south of the Ross Island Bridge to the Portland city limits and the Riverdale/Dunthorpe neighborhood of unincorporated Multnomah County. This 20-year plan includes a future vision, policies, objectives and recommendations, including: Comprehensive Plan policy and map amendments, Zoning Map and Zoning Code changes, and an action plan. The plan also contains Scenic Resources and Natural Resources protection plans to support plan direction.

How can I review this proposal?

The River Plan/South Reach Recommended Draft includes the following:

- Volume 1: Policies, Objectives and Recommendations
- Volume 2: Scenic Resources Protection Plan
- Volume 3: Natural Resources Protection Plan
- Volume 4: Background Documents

To access the *River Plan / South Reach* documents, please visit the project website at <u>www.portland.gov/bps/river-plan/south-reach</u>. If you are unable to access these documents, please contact Jeff Caudill at the Bureau of Planning and Sustainability at 503-823-4572 or email bpsriverplan@portlandoregon.gov.

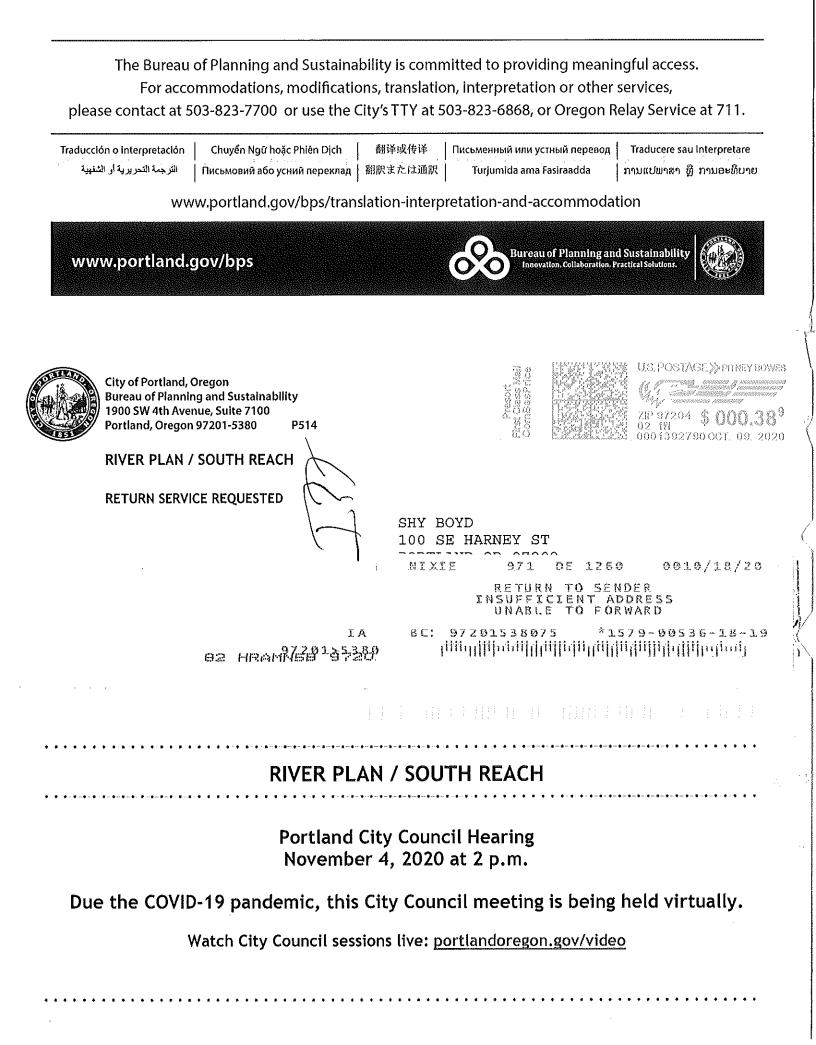
How can I participate?

- 1. Watch the public hearing (live stream and recorded). Access City Council's videos: portlandoregon.gov/video
- 2. Submit written testimony. Because this meeting will be held virtually, we strongly encourage electronic written testimony. Written testimony must be received by the time of the hearing and must include your name and address.

Use the Map App:	Use U.S. Mail:
<u>portlandmaps.com/bps/mapapp</u>	City Council
Click on "River Plan/South Reach" then click the "Testify"	River Plan/South Reach Testimony
button.	1221 SW Fourth Avenue, Room 130
Testifying in the Map App is as easy as sending an email.	Portland, OR 97204

3. Testify at the City Council hearing. The hearing, on November 4, 2020 at 2 p.m., will be held virtually. You can use a computer, mobile device or telephone to testify during the hearing. To testify during the hearing, please register at the following link: www.portland.gov/bps/river-plan/south-reach. After registering, you will receive a confirmation email containing information about joining the virtual hearing. The deadline to sign up for the November 4, 2020, Council hearing is Tuesday, November 3, 2020, at 4 p.m. Individuals have three minutes to testify unless stated otherwise at the hearing. Email the Council Clerk at ccestimony@portlandoregon.gov with questions.

For more information



Why am I receiving this notice?

You are receiving this notice because you responded in writing to the matter, testified at a previous related hearing, or have requested notice of this hearing.

What is this project about?

This project is an update to the *Willamette Greenway Plan* (1987) for an area along the Willamette River generally south of the Ross Island Bridge to the Portland city limits and the Riverdale/Dunthorpe neighborhood of unincorporated Multnomah County. This 20-year plan includes a future vision, policies, objectives and recommendations, including: Comprehensive Plan policy and map amendments, Zoning Map and Zoning Code changes, and an action plan. The plan also contains Scenic Resources and Natural Resources protection plans to support plan direction.

How can I review this proposal?

The River Plan/South Reach Recommended Draft includes the following:

- Volume 1: Policies, Objectives and Recommendations
- Volume 2: Scenic Resources Protection Plan
- Volume 3: Natural Resources Protection Plan
- Volume 4: Background Documents

To access the *River Plan / South Reach* documents, please visit the project website at <u>www.portland.gov/bps/river-plan/south-reach</u>. If you are unable to access these documents, please contact Jeff Caudill at the Bureau of Planning and Sustainability at 503-823-4572 or email bpsriverplan@portlandoregon.gov.

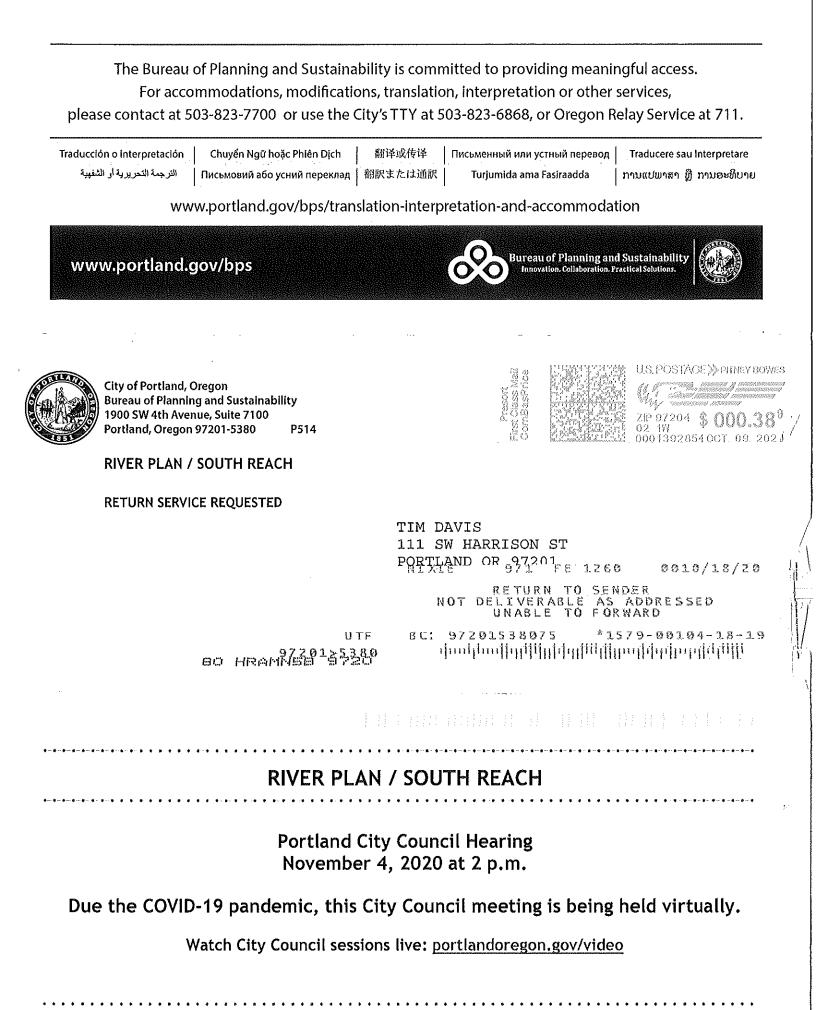
How can I participate?

- 1. Watch the public hearing (live stream and recorded). Access City Council's videos: portlandoregon.gov/video
- 2. Submit written testimony. Because this meeting will be held virtually, we strongly encourage electronic written testimony. Written testimony must be received by the time of the hearing and must include your name and address.

Use the Map App:	Use U.S. Mail:
portlandmaps.com/bps/mapapp	City Council
Click on "River Plan/South Reach" then click the "Testify"	River Plan/South Reach Testimony
button.	1221 SW Fourth Avenue, Room 130
Testifying in the Map App is as easy as sending an email.	Portland, OR 97204

3. Testify at the City Council hearing. The hearing, on November 4, 2020 at 2 p.m., will be held virtually. You can use a computer, mobile device or telephone to testify during the hearing. To testify during the hearing, please register at the following link: www.portland.gov/bps/river-plan/south-reach. After registering, you will receive a confirmation email containing information about joining the virtual hearing. The deadline to sign up for the November 4, 2020, Council hearing is Tuesday, November 3, 2020, at 4 p.m. Individuals have three minutes to testify unless stated otherwise at the hearing. Email the Council Clerk at cctestimony@portlandoregon.gov with questions.

For more information



Why am I receiving this notice?

You are receiving this notice because you responded in writing to the matter, testified at a previous related hearing, or have requested notice of this hearing.

What is this project about?

This project is an update to the *Willamette Greenway Plan* (1987) for an area along the Willamette River generally south of the Ross Island Bridge to the Portland city limits and the Riverdale/Dunthorpe neighborhood of unincorporated Multnomah County. This 20-year plan includes a future vision, policies, objectives and recommendations, including: Comprehensive Plan policy and map amendments, Zoning Map and Zoning Code changes, and an action plan. The plan also contains Scenic Resources and Natural Resources protection plans to support plan direction.

How can I review this proposal?

The *River Plan/South Reach Recommended Draft* includes the following:

- Volume 1: Policies, Objectives and Recommendations
- Volume 2: Scenic Resources Protection Plan
- Volume 3: Natural Resources Protection Plan
- Volume 4: Background Documents

To access the *River Plan / South Reach* documents, please visit the project website at <u>www.portland.gov/bps/river-plan/south-reach</u>. If you are unable to access these documents, please contact Jeff Caudill at the Bureau of Planning and Sustainability at 503-823-4572 or email bpsriverplan@portlandoregon.gov.

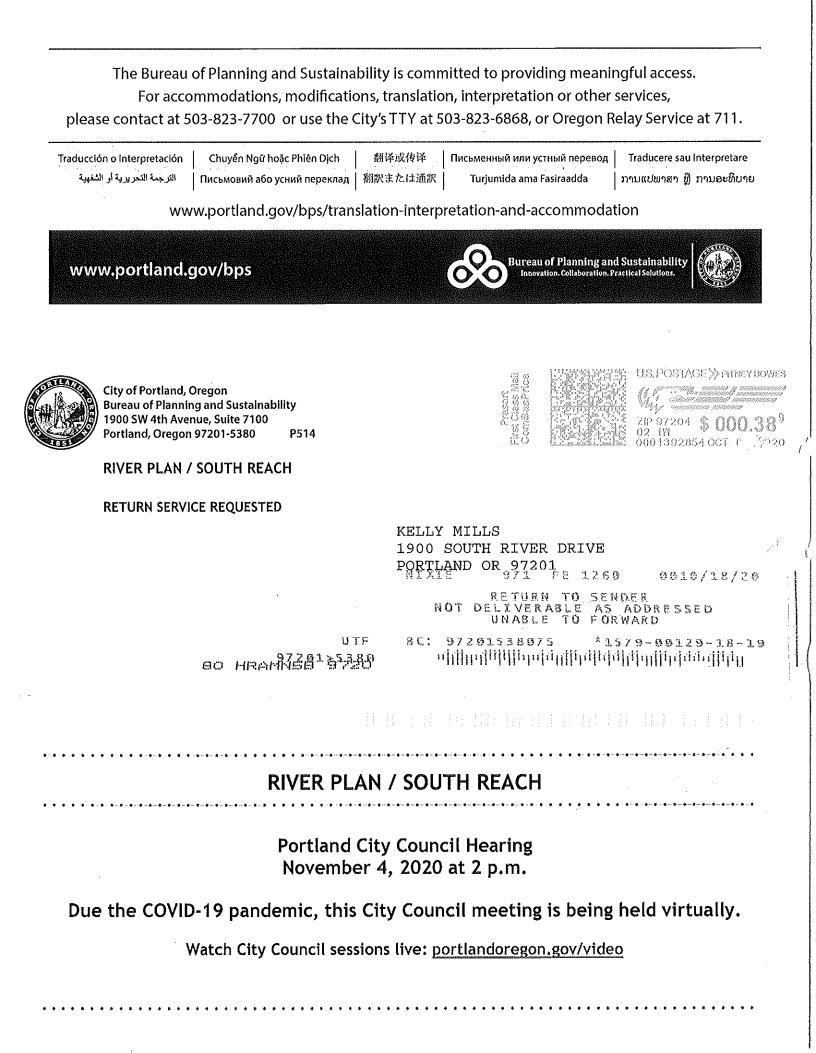
How can I participate?

- 1. Watch the public hearing (live stream and recorded). Access City Council's videos: portlandoregon.gov/video
- 2. Submit written testimony. Because this meeting will be held virtually, we strongly encourage electronic written testimony. Written testimony must be received by the time of the hearing and must include your name and address.

Use the Map App:	Use U.S. Mail:
portlandmaps.com/bps/mapapp	City Council
Click on "River Plan/South Reach" then click the "Testify"	River Plan/South Reach Testimony
button.	1221 SW Fourth Avenue, Room 130
Testifying in the Map App is as easy as sending an email.	Portland, OR 97204

3. Testify at the City Council hearing. The hearing, on November 4, 2020 at 2 p.m., will be held virtually. You can use a computer, mobile device or telephone to testify during the hearing. To testify during the hearing, please register at the following link: www.portland.gov/bps/river-plan/south-reach. After registering, you will receive a confirmation email containing information about joining the virtual hearing. The deadline to sign up for the November 4, 2020, Council hearing is Tuesday, November 3, 2020, at 4 p.m. Individuals have three minutes to testify unless stated otherwise at the hearing. Email the Council Clerk at ccestimony@portlandoregon.gov with questions.

For more information



Why am I receiving this notice?

You are receiving this notice because you responded in writing to the matter, testified at a previous related hearing, or have requested notice of this hearing.

What is this project about?

This project is an update to the *Willamette Greenway Plan* (1987) for an area along the Willamette River generally south of the Ross Island Bridge to the Portland city limits and the Riverdale/Dunthorpe neighborhood of unincorporated Multnomah County. This 20-year plan includes a future vision, policies, objectives and recommendations, including: Comprehensive Plan policy and map amendments, Zoning Map and Zoning Code changes, and an action plan. The plan also contains Scenic Resources and Natural Resources protection plans to support plan direction.

How can I review this proposal?

The River Plan/South Reach Recommended Draft includes the following:

- Volume 1: Policies, Objectives and Recommendations
- Volume 2: Scenic Resources Protection Plan
- Volume 3: Natural Resources Protection Plan
- Volume 4: Background Documents

To access the *River Plan / South Reach* documents, please visit the project website at <u>www.portland.gov/bps/river-plan/south-reach</u>. If you are unable to access these documents, please contact Jeff Caudill at the Bureau of Planning and Sustainability at 503-823-4572 or email bpsriverplan@portlandoregon.gov.

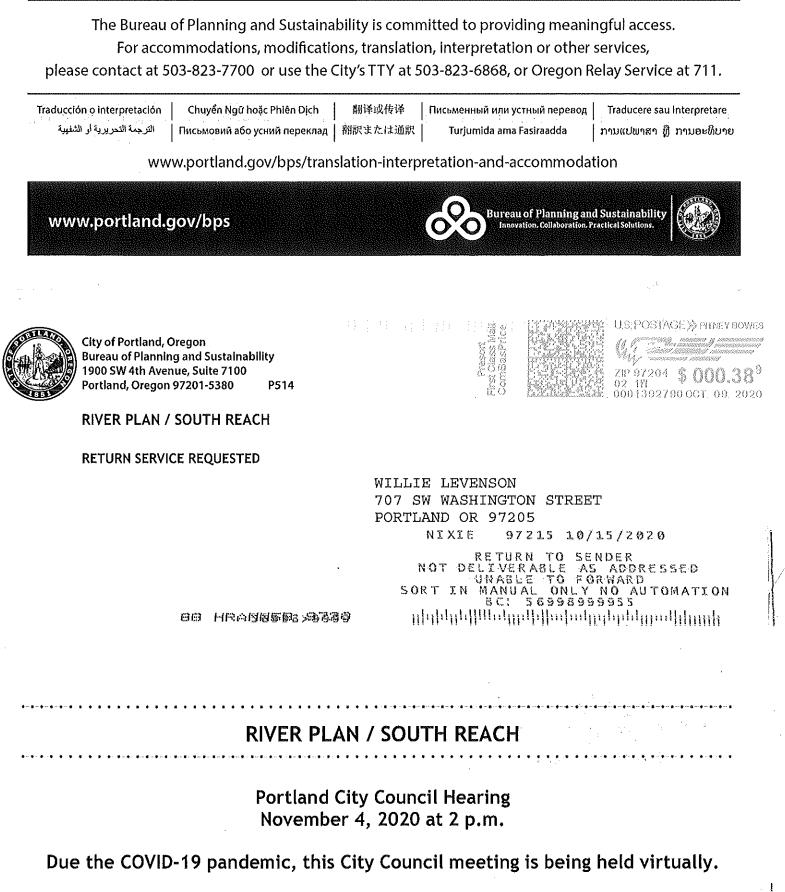
How can I participate?

- 1. Watch the public hearing (live stream and recorded). Access City Council's videos: portlandoregon.gov/video
- 2. Submit written testimony. Because this meeting will be held virtually, we strongly encourage electronic written testimony. Written testimony must be received by the time of the hearing and must include your name and address.

Use the Map App:	Use U.S. Mail:
button.	City Council River Plan/South Reach Testimony 1221 SW Fourth Avenue, Room 130 Portland, OR 97204

3. Testify at the City Council hearing. The hearing, on November 4, 2020 at 2 p.m., will be held virtually. You can use a computer, mobile device or telephone to testify during the hearing. To testify during the hearing, please register at the following link: www.portland.gov/bps/river-plan/south-reach. After registering, you will receive a confirmation email containing information about joining the virtual hearing. The deadline to sign up for the November 4, 2020, Council hearing is Tuesday, November 3, 2020, at 4 p.m. Individuals have three minutes to testify unless stated otherwise at the hearing. Email the Council Clerk at ccestimony@portlandoregon.gov with questions.

For more information



Watch City Council sessions live: portlandoregon.gov/video

Why am I receiving this notice?

You are receiving this notice because you responded in writing to the matter, testified at a previous related hearing, or have requested notice of this hearing.

What is this project about?

This project is an update to the *Willamette Greenway Plan* (1987) for an area along the Willamette River generally south of the Ross Island Bridge to the Portland city limits and the Riverdale/Dunthorpe neighborhood of unincorporated Multnomah County. This 20-year plan includes a future vision, policies, objectives and recommendations, including: Comprehensive Plan policy and map amendments, Zoning Map and Zoning Code changes, and an action plan. The plan also contains Scenic Resources and Natural Resources protection plans to support plan direction.

How can I review this proposal?

The *River Plan/South Reach Recommended Draft* includes the following:

- Volume 1: Policies, Objectives and Recommendations
- Volume 2: Scenic Resources Protection Plan
- Volume 3: Natural Resources Protection Plan
- Volume 4: Background Documents

To access the *River Plan / South Reach* documents, please visit the project website at <u>www.portland.gov/bps/river-plan/south-reach</u>. If you are unable to access these documents, please contact Jeff Caudill at the Bureau of Planning and Sustainability at 503-823-4572 or email bpsriverplan@portlandoregon.gov.

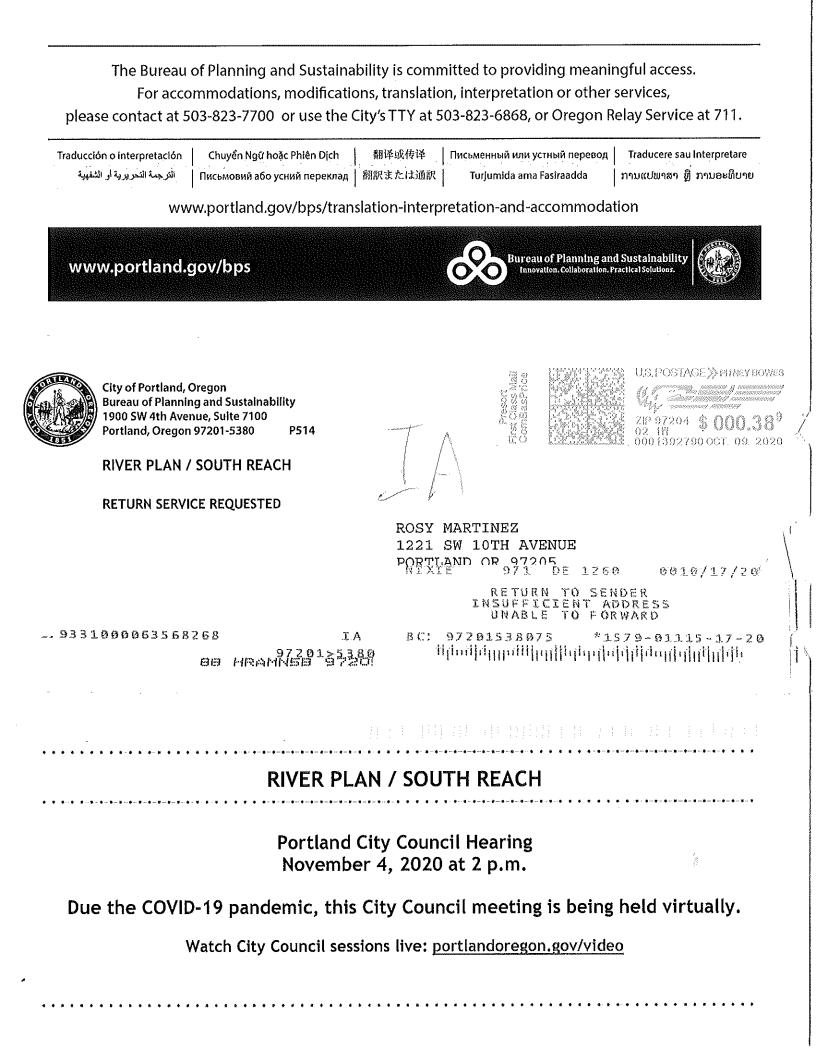
How can I participate?

- 1. Watch the public hearing (live stream and recorded). Access City Council's videos: portlandoregon.gov/video
- 2. Submit written testimony. Because this meeting will be held virtually, we strongly encourage electronic written testimony. Written testimony must be received by the time of the hearing and must include your name and address.

Use the Map App:	Use U.S. Mail:
portlandmaps.com/bps/mapapp	City Council
Click on "River Plan/South Reach" then click the "Testify"	River Plan/South Reach Testimony
button.	1221 SW Fourth Avenue, Room 130
Testifying in the Map App is as easy as sending an email.	Portland, OR 97204

3. Testify at the City Council hearing. The hearing, on November 4, 2020 at 2 p.m., will be held virtually. You can use a computer, mobile device or telephone to testify during the hearing. To testify during the hearing, please register at the following link: www.portland.gov/bps/river-plan/south-reach. After registering, you will receive a confirmation email containing information about joining the virtual hearing. The deadline to sign up for the November 4, 2020, Council hearing is Tuesday, November 3, 2020, at 4 p.m. Individuals have three minutes to testify unless stated otherwise at the hearing. Email the Council Clerk at cctestimony@portlandoregon.gov with questions.

For more information



Why am I receiving this notice?

You are receiving this notice because you responded in writing to the matter, testified at a previous related hearing, or have requested notice of this hearing.

What is this project about?

This project is an update to the *Willamette Greenway Plan* (1987) for an area along the Willamette River generally south of the Ross Island Bridge to the Portland city limits and the Riverdale/Dunthorpe neighborhood of unincorporated Multnomah County. This 20-year plan includes a future vision, policies, objectives and recommendations, including: Comprehensive Plan policy and map amendments, Zoning Map and Zoning Code changes, and an action plan. The plan also contains Scenic Resources and Natural Resources protection plans to support plan direction.

How can I review this proposal?

The River Plan/South Reach Recommended Draft includes the following:

- Volume 1: Policies, Objectives and Recommendations
- Volume 2: Scenic Resources Protection Plan
- Volume 3: Natural Resources Protection Plan
- Volume 4: Background Documents

To access the *River Plan / South Reach* documents, please visit the project website at <u>www.portland.gov/bps/river-plan/south-reach</u>. If you are unable to access these documents, please contact Jeff Caudill at the Bureau of Planning and Sustainability at 503-823-4572 or email bpsriverplan@portlandoregon.gov.

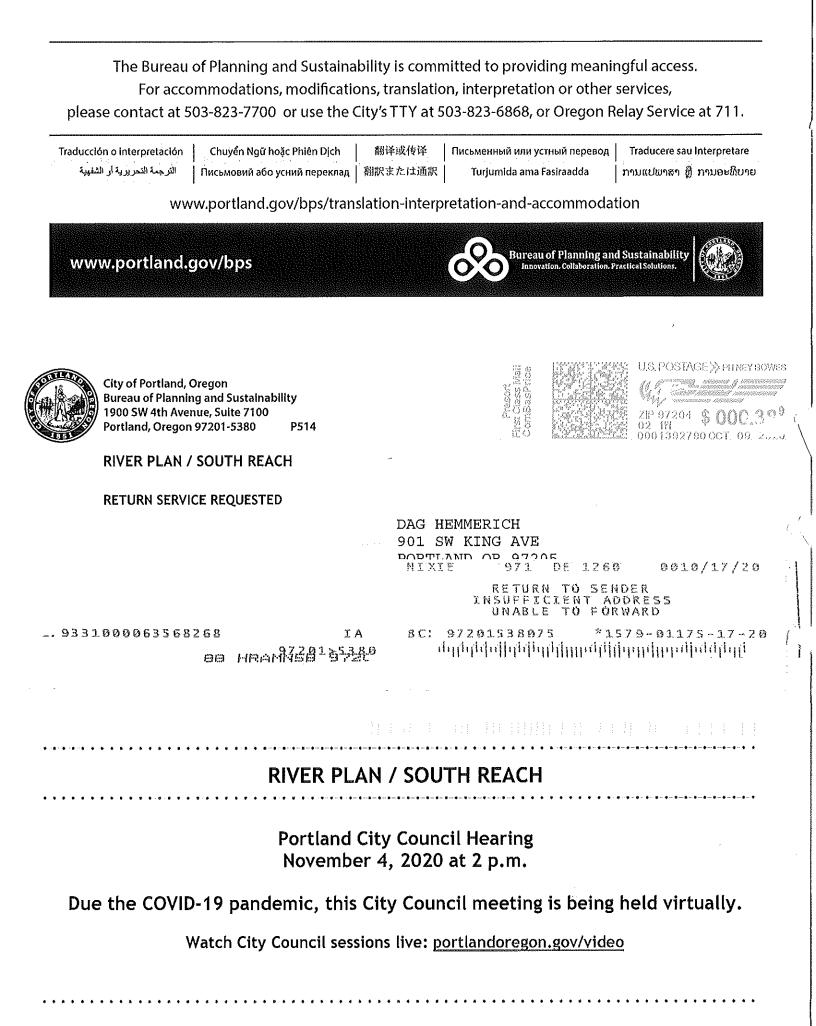
How can I participate?

- 1. Watch the public hearing (live stream and recorded). Access City Council's videos: portlandoregon.gov/video
- 2. Submit written testimony. Because this meeting will be held virtually, we strongly encourage electronic written testimony. Written testimony must be received by the time of the hearing and must include your name and address.

Use the Map App:	Use U.S. Mail:
<u>portlandmaps.com/bps/mapapp</u>	City Council
Click on "River Plan/South Reach" then click the "Testify"	River Plan/South Reach Testimony
button.	1221 SW Fourth Avenue, Room 130
Testifying in the Map App is as easy as sending an email.	Portland, OR 97204

3. Testify at the City Council hearing. The hearing, on November 4, 2020 at 2 p.m., will be held virtually. You can use a computer, mobile device or telephone to testify during the hearing. To testify during the hearing, please register at the following link: www.portland.gov/bps/river-plan/south-reach. After registering, you will receive a confirmation email containing information about joining the virtual hearing. The deadline to sign up for the November 4, 2020, Council hearing is Tuesday, November 3, 2020, at 4 p.m. Individuals have three minutes to testify unless stated otherwise at the hearing. Email the Council Clerk at ccestimony@portlandoregon.gov with questions.

For more information



Why am I receiving this notice?

You are receiving this notice because you responded in writing to the matter, testified at a previous related hearing, or have requested notice of this hearing.

What is this project about?

This project is an update to the *Willamette Greenway Plan* (1987) for an area along the Willamette River generally south of the Ross Island Bridge to the Portland city limits and the Riverdale/Dunthorpe neighborhood of unincorporated Multnomah County. This 20-year plan includes a future vision, policies, objectives and recommendations, including: Comprehensive Plan policy and map amendments, Zoning Map and Zoning Code changes, and an action plan. The plan also contains Scenic Resources and Natural Resources protection plans to support plan direction.

How can I review this proposal?

The River Plan/South Reach Recommended Draft includes the following:

- Volume 1: Policies, Objectives and Recommendations
- Volume 2: Scenic Resources Protection Plan
- Volume 3: Natural Resources Protection Plan
- Volume 4: Background Documents

To access the *River Plan / South Reach* documents, please visit the project website at <u>www.portland.gov/bps/river-plan/south-reach</u>. If you are unable to access these documents, please contact Jeff Caudill at the Bureau of Planning and Sustainability at 503-823-4572 or email bpsriverplan@portlandoregon.gov.

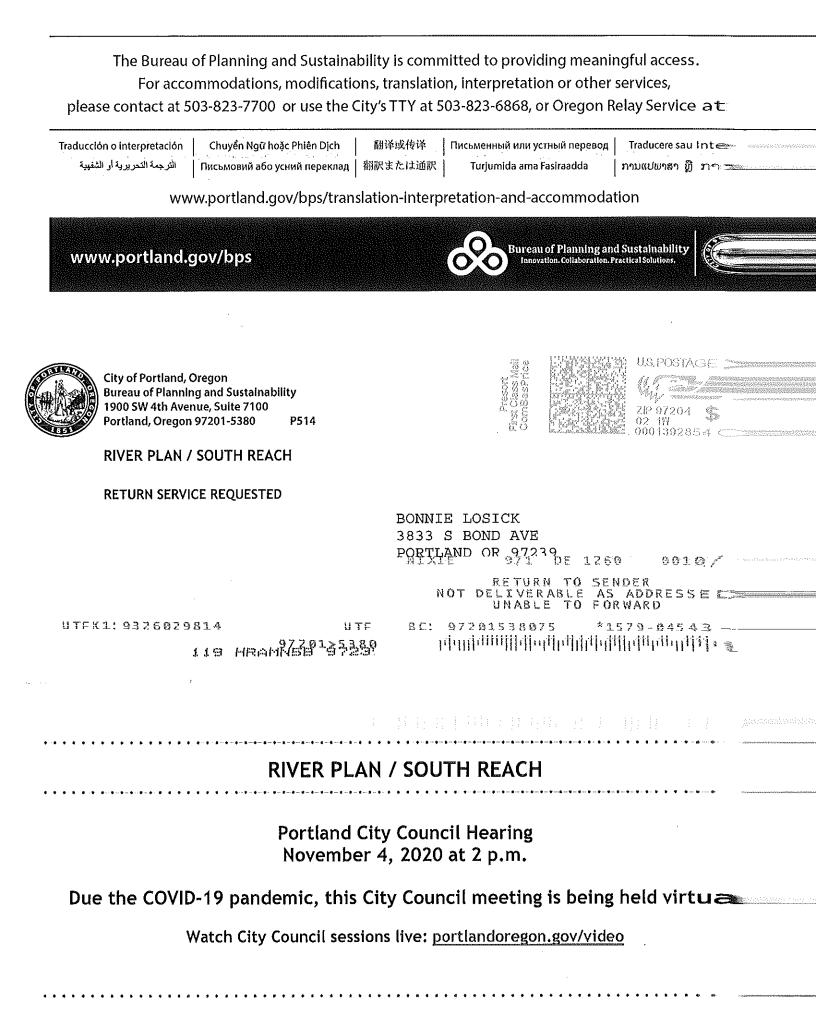
How can I participate?

- 1. Watch the public hearing (live stream and recorded). Access City Council's videos: portlandoregon.gov/video
- 2. Submit written testimony. Because this meeting will be held virtually, we strongly encourage electronic written testimony. Written testimony must be received by the time of the hearing and must include your name and address.

Use the Map App:	Use U.S. Mail:
button.	City Council River Plan/South Reach Testimony 1221 SW Fourth Avenue, Room 130 Portland, OR 97204

3. Testify at the City Council hearing. The hearing, on November 4, 2020 at 2 p.m., will be held virtually. You can use a computer, mobile device or telephone to testify during the hearing. To testify during the hearing, please register at the following link: www.portland.gov/bps/river-plan/south-reach. After registering, you will receive a confirmation email containing information about joining the virtual hearing. The deadline to sign up for the November 4, 2020, Council hearing is Tuesday, November 3, 2020, at 4 p.m. Individuals have three minutes to testify unless stated otherwise at the hearing. Email the Council Clerk at ccestimony@portlandoregon.gov with questions.

For more information



Why am I receiving this notice?

You are receiving this notice because you responded in writing to the matter, testified at a previous related hearing, or have requested notice of this hearing.

What is this project about?

This project is an update to the *Willamette Greenway Plan* (1987) for an area along the Willamette River generally south of the Ross Island Bridge to the Portland city limits and the Riverdale/Dunthorpe neighborhood of unincorporated Multnomah County. This 20-year plan includes a future vision, policies, objectives and recommendations, including: Comprehensive Plan policy and map amendments, Zoning Map and Zoning Code changes, and an action plan. The plan also contains Scenic Resources and Natural Resources protection plans to support plan direction.

How can I review this proposal?

The River Plan/South Reach Recommended Draft includes the following:

- Volume 1: Policies, Objectives and Recommendations
- Volume 2: Scenic Resources Protection Plan
- Volume 3: Natural Resources Protection Plan
- Volume 4: Background Documents

To access the *River Plan / South Reach* documents, please visit the project website at <u>www.portland.gov/bps/river-plan/south-reach</u>. If you are unable to access these documents, please contact Jeff Caudill at the Bureau of Planning and Sustainability at 503-823-4572 or email bpsriverplan@portlandoregon.gov.

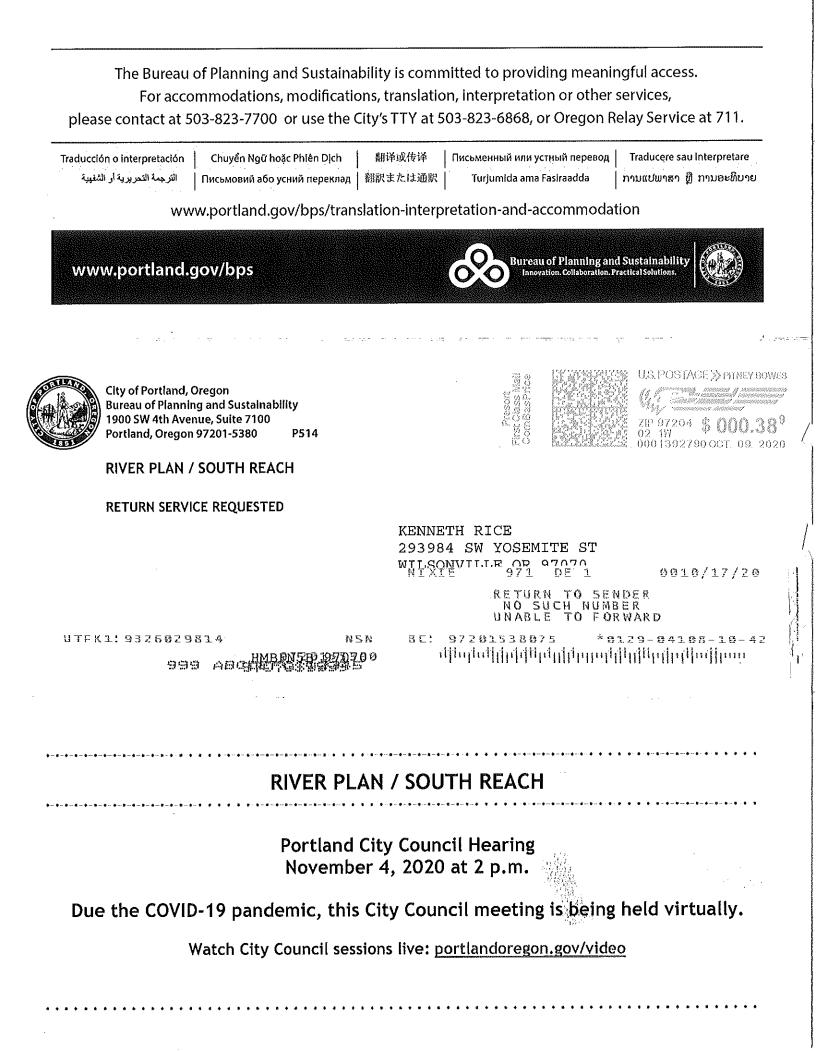
How can I participate?

- 1. Watch the public hearing (live stream and recorded). Access City Council's videos: portlandoregon.gov/video
- 2. Submit written testimony. Because this meeting will be held virtually, we strongly encourage electronic written testimony. Written testimony must be received by the time of the hearing and must include your name and address.

Use the Map App:	Use U.S. Mail:
portlandmaps.com/bps/mapapp	City Council
Click on "River Plan/South Reach" then click the "Testify"	River Plan/South Reach Testimony
button.	1221 SW Fourth Avenue, Room 130
Testifying in the Map App is as easy as sending an email.	Portland, OR 97204

3. Testify at the City Council hearing. The hearing, on November 4, 2020 at 2 p.m., will be held virtually. You can use a computer, mobile device or telephone to testify during the hearing. To testify during the hearing, please register at the following link: www.portland.gov/bps/river-plan/south-reach. After registering, you will receive a confirmation email containing information about joining the virtual hearing. The deadline to sign up for the November 4, 2020, Council hearing is Tuesday, November 3, 2020, at 4 p.m. Individuals have three minutes to testify unless stated otherwise at the hearing. Email the Council Clerk at ccestimony@portlandoregon.gov with questions.

For more information



Why am I receiving this notice?

You are receiving this notice because you responded in writing to the matter, testified at a previous related hearing, or have requested notice of this hearing.

What is this project about?

This project is an update to the *Willamette Greenway Plan* (1987) for an area along the Willamette River generally south of the Ross Island Bridge to the Portland city limits and the Riverdale/Dunthorpe neighborhood of unincorporated Multnomah County. This 20-year plan includes a future vision, policies, objectives and recommendations, including: Comprehensive Plan policy and map amendments, Zoning Map and Zoning Code changes, and an action plan. The plan also contains Scenic Resources and Natural Resources protection plans to support plan direction.

How can I review this proposal?

The River Plan/South Reach Recommended Draft includes the following:

- Volume 1: Policies, Objectives and Recommendations
- Volume 2: Scenic Resources Protection Plan
- Volume 3: Natural Resources Protection Plan
- Volume 4: Background Documents

To access the *River Plan / South Reach* documents, please visit the project website at <u>www.portland.gov/bps/river-plan/south-reach</u>. If you are unable to access these documents, please contact Jeff Caudill at the Bureau of Planning and Sustainability at 503-823-4572 or email bpsriverplan@portlandoregon.gov.

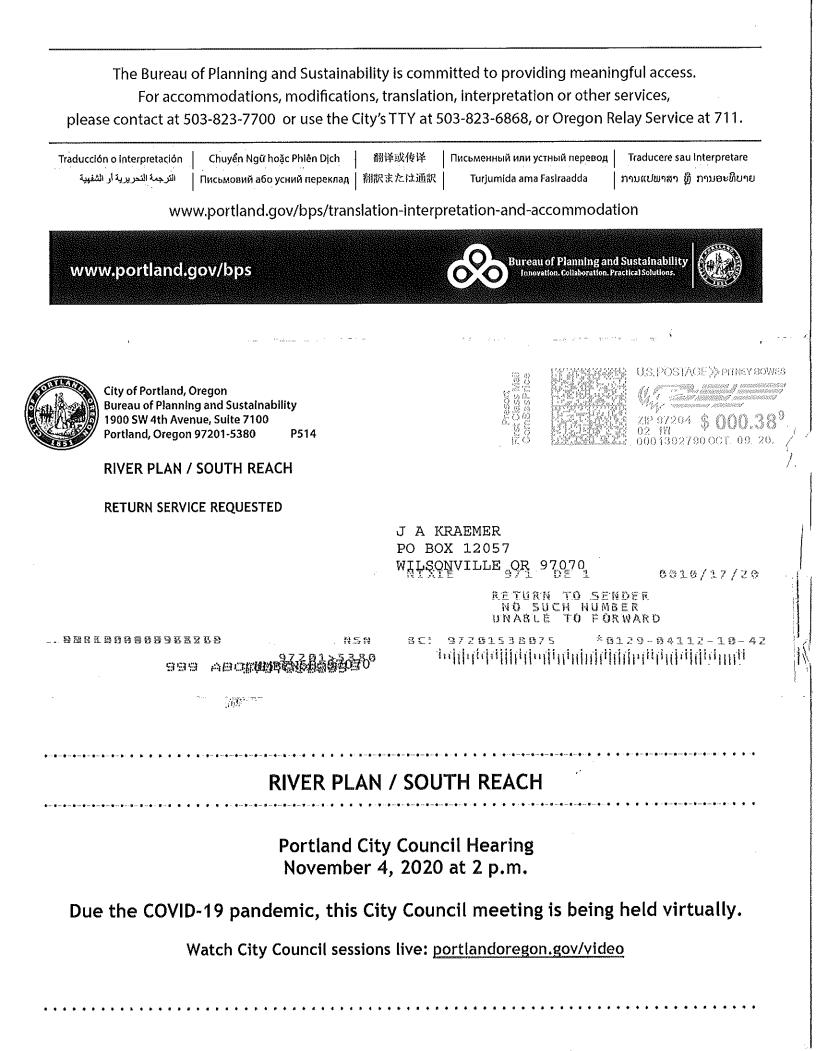
How can I participate?

- 1. Watch the public hearing (live stream and recorded). Access City Council's videos: portlandoregon.gov/video
- 2. Submit written testimony. Because this meeting will be held virtually, we strongly encourage electronic written testimony. Written testimony must be received by the time of the hearing and must include your name and address.

Use the Map App:	Use U.S. Mail:
portlandmaps.com/bps/mapapp	City Council
Click on "River Plan/South Reach" then click the "Testify"	River Plan/South Reach Testimony
button.	1221 SW Fourth Avenue, Room 130
Testifying in the Map App is as easy as sending an email.	Portland, OR 97204

3. Testify at the City Council hearing. The hearing, on November 4, 2020 at 2 p.m., will be held virtually. You can use a computer, mobile device or telephone to testify during the hearing. To testify during the hearing, please register at the following link: www.portland.gov/bps/river-plan/south-reach. After registering, you will receive a confirmation email containing information about joining the virtual hearing. The deadline to sign up for the November 4, 2020, Council hearing is Tuesday, November 3, 2020, at 4 p.m. Individuals have three minutes to testify unless stated otherwise at the hearing. Email the Council Clerk at cctestimony@portlandoregon.gov with questions.

For more information



Why am I receiving this notice?

You are receiving this notice because you responded in writing to the matter, testified at a previous related hearing, or have requested notice of this hearing.

What is this project about?

This project is an update to the *Willamette Greenway Plan* (1987) for an area along the Willamette River generally south of the Ross Island Bridge to the Portland city limits and the Riverdale/Dunthorpe neighborhood of unincorporated Multnomah County. This 20-year plan includes a future vision, policies, objectives and recommendations, including: Comprehensive Plan policy and map amendments, Zoning Map and Zoning Code changes, and an action plan. The plan also contains Scenic Resources and Natural Resources protection plans to support plan direction.

How can I review this proposal?

The River Plan/South Reach Recommended Draft includes the following:

- Volume 1: Policies, Objectives and Recommendations
- Volume 2: Scenic Resources Protection Plan
- Volume 3: Natural Resources Protection Plan
- Volume 4: Background Documents

To access the *River Plan / South Reach* documents, please visit the project website at <u>www.portland.gov/bps/river-plan/south-reach</u>. If you are unable to access these documents, please contact Jeff Caudill at the Bureau of Planning and Sustainability at 503-823-4572 or email bpsriverplan@portlandoregon.gov.

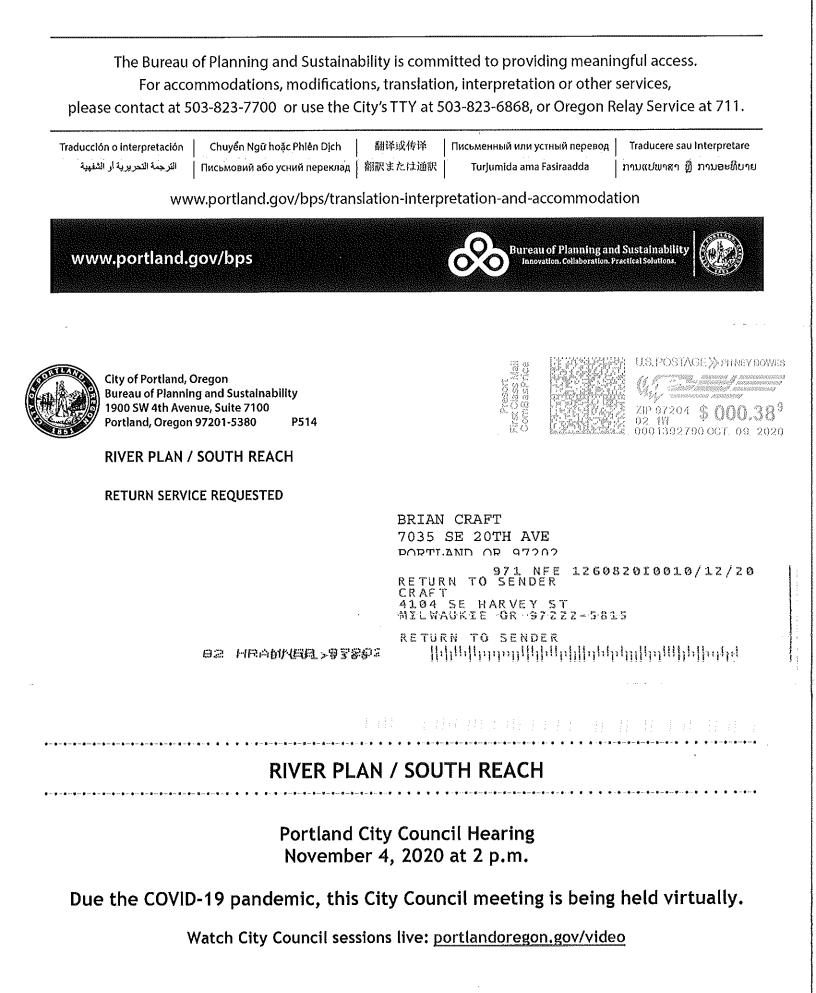
How can I participate?

- 1. Watch the public hearing (live stream and recorded). Access City Council's videos: portlandoregon.gov/video
- 2. Submit written testimony. Because this meeting will be held virtually, we strongly encourage electronic written testimony. Written testimony must be received by the time of the hearing and must include your name and address.

Use the Map App:	Use U.S. Mail:
portlandmaps.com/bps/mapapp	City Council
Click on "River Plan/South Reach" then click the "Testify"	River Plan/South Reach Testimony
button.	1221 SW Fourth Avenue, Room 130
Testifying in the Map App is as easy as sending an email.	Portland, OR 97204

3. Testify at the City Council hearing. The hearing, on November 4, 2020 at 2 p.m., will be held virtually. You can use a computer, mobile device or telephone to testify during the hearing. To testify during the hearing, please register at the following link: www.portland.gov/bps/river-plan/south-reach. After registering, you will receive a confirmation email containing information about joining the virtual hearing. The deadline to sign up for the November 4, 2020, Council hearing is Tuesday, November 3, 2020, at 4 p.m. Individuals have three minutes to testify unless stated otherwise at the hearing. Email the Council Clerk at cottestimony@portlandoregon.gov with questions.

For more information



Why am I receiving this notice?

You are receiving this notice because you responded in writing to the matter, testified at a previous related hearing, or have requested notice of this hearing.

What is this project about?

This project is an update to the *Willamette Greenway Plan* (1987) for an area along the Willamette River generally south of the Ross Island Bridge to the Portland city limits and the Riverdale/Dunthorpe neighborhood of unincorporated Multnomah County. This 20-year plan includes a future vision, policies, objectives and recommendations, including: Comprehensive Plan policy and map amendments, Zoning Map and Zoning Code changes, and an action plan. The plan also contains Scenic Resources and Natural Resources protection plans to support plan direction.

How can I review this proposal?

The River Plan/South Reach Recommended Draft includes the following:

- Volume 1: Policies, Objectives and Recommendations
- Volume 2: Scenic Resources Protection Plan
- Volume 3: Natural Resources Protection Plan
- Volume 4: Background Documents

To access the *River Plan / South Reach* documents, please visit the project website at <u>www.portland.gov/bps/river-plan/south-reach</u>. If you are unable to access these documents, please contact Jeff Caudill at the Bureau of Planning and Sustainability at 503-823-4572 or email bpsriverplan@portlandoregon.gov.

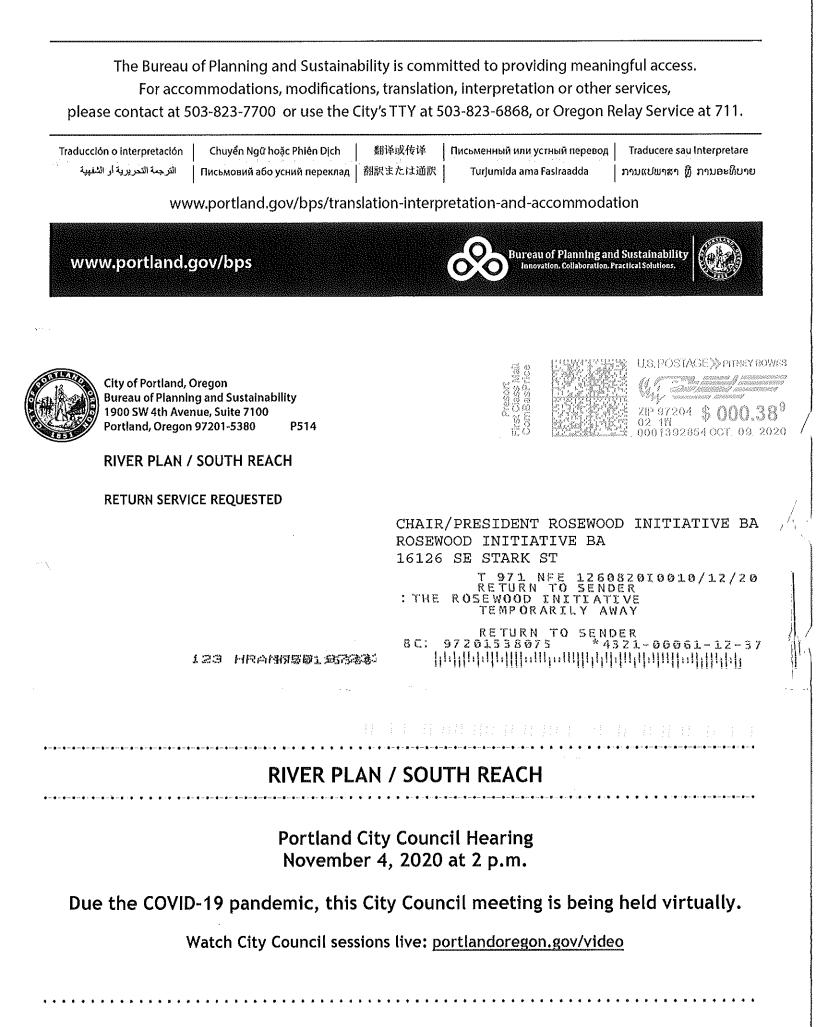
How can I participate?

- 1. Watch the public hearing (live stream and recorded). Access City Council's videos: portlandoregon.gov/video
- 2. Submit written testimony. Because this meeting will be held virtually, we strongly encourage electronic written testimony. Written testimony must be received by the time of the hearing and must include your name and address.

Use the Map App:	Use U.S. Mail:
<u>portlandmaps.com/bps/mapapp</u> Click on "River Plan/South Reach" then click the "Testify" button. Testifying in the Map App is as easy as sending an email.	City Council River Plan/South Reach Testimony 1221 SW Fourth Avenue, Room 130 Portland, OR 97204

3. Testify at the City Council hearing. The hearing, on November 4, 2020 at 2 p.m., will be held virtually. You can use a computer, mobile device or telephone to testify during the hearing. To testify during the hearing, please register at the following link: www.portland.gov/bps/river-plan/south-reach. After registering, you will receive a confirmation email containing information about joining the virtual hearing. The deadline to sign up for the November 4, 2020, Council hearing is Tuesday, November 3, 2020, at 4 p.m. Individuals have three minutes to testify unless stated otherwise at the hearing. Email the Council Clerk at ccestimony@portlandoregon.gov with questions.

For more information



Why am I receiving this notice?

You are receiving this notice because you responded in writing to the matter, testified at a previous related hearing, or have requested notice of this hearing.

What is this project about?

This project is an update to the *Willamette Greenway Plan* (1987) for an area along the Willamette River generally south of the Ross Island Bridge to the Portland city limits and the Riverdale/Dunthorpe neighborhood of unincorporated Multnomah County. This 20-year plan includes a future vision, policies, objectives and recommendations, including: Comprehensive Plan policy and map amendments, Zoning Map and Zoning Code changes, and an action plan. The plan also contains Scenic Resources and Natural Resources protection plans to support plan direction.

How can I review this proposal?

The River Plan/South Reach Recommended Draft includes the following:

- Volume 1: Policies, Objectives and Recommendations
- Volume 2: Scenic Resources Protection Plan
- Volume 3: Natural Resources Protection Plan
- Volume 4: Background Documents

To access the *River Plan / South Reach* documents, please visit the project website at <u>www.portland.gov/bps/river-plan/south-reach</u>. If you are unable to access these documents, please contact Jeff Caudill at the Bureau of Planning and Sustainability at 503-823-4572 or email bpsriverplan@portlandoregon.gov.

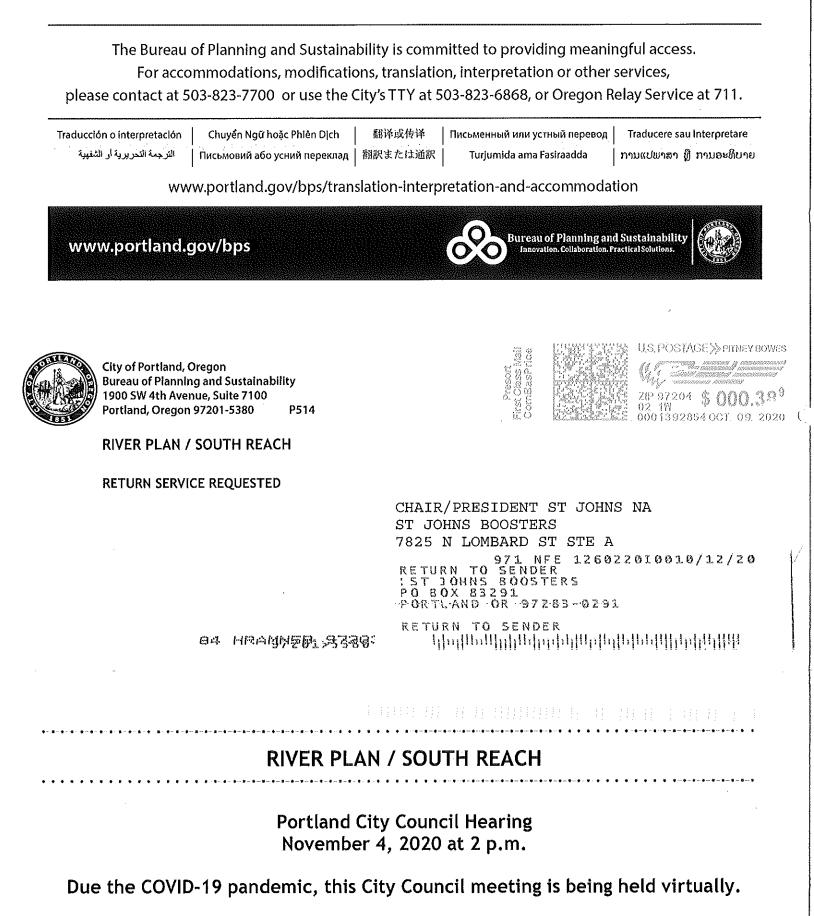
How can I participate?

- 1. Watch the public hearing (live stream and recorded). Access City Council's videos: portlandoregon.gov/video
- 2. Submit written testimony. Because this meeting will be held virtually, we strongly encourage electronic written testimony. Written testimony must be received by the time of the hearing and must include your name and address.

Use the Map App:	Use U.S. Mail:
portlandmaps.com/bps/mapapp	City Council
Click on "River Plan/South Reach" then click the "Testify"	River Plan/South Reach Testimony
button.	1221 SW Fourth Avenue, Room 130
Testifying in the Map App is as easy as sending an email.	Portland, OR 97204

3. Testify at the City Council hearing. The hearing, on November 4, 2020 at 2 p.m., will be held virtually. You can use a computer, mobile device or telephone to testify during the hearing. To testify during the hearing, please register at the following link: www.portland.gov/bps/river-plan/south-reach. After registering, you will receive a confirmation email containing information about joining the virtual hearing. The deadline to sign up for the November 4, 2020, Council hearing is Tuesday, November 3, 2020, at 4 p.m. Individuals have three minutes to testify unless stated otherwise at the hearing. Email the Council Clerk at ccestimony@portlandoregon.gov with questions.

For more information



Watch City Council sessions live: portlandoregon.gov/video

Why am I receiving this notice?

You are receiving this notice because you responded in writing to the matter, testified at a previous related hearing, or have requested notice of this hearing.

What is this project about?

This project is an update to the *Willamette Greenway Plan* (1987) for an area along the Willamette River generally south of the Ross Island Bridge to the Portland city limits and the Riverdale/Dunthorpe neighborhood of unincorporated Multnomah County. This 20-year plan includes a future vision, policies, objectives and recommendations, including: Comprehensive Plan policy and map amendments, Zoning Map and Zoning Code changes, and an action plan. The plan also contains Scenic Resources and Natural Resources protection plans to support plan direction.

How can I review this proposal?

The River Plan/South Reach Recommended Draft includes the following:

- Volume 1: Policies, Objectives and Recommendations
- Volume 2: Scenic Resources Protection Plan
- Volume 3: Natural Resources Protection Plan
- Volume 4: Background Documents

To access the *River Plan / South Reach* documents, please visit the project website at <u>www.portland.gov/bps/river-plan/south-reach</u>. If you are unable to access these documents, please contact Jeff Caudill at the Bureau of Planning and Sustainability at 503-823-4572 or email bpsriverplan@portlandoregon.gov.

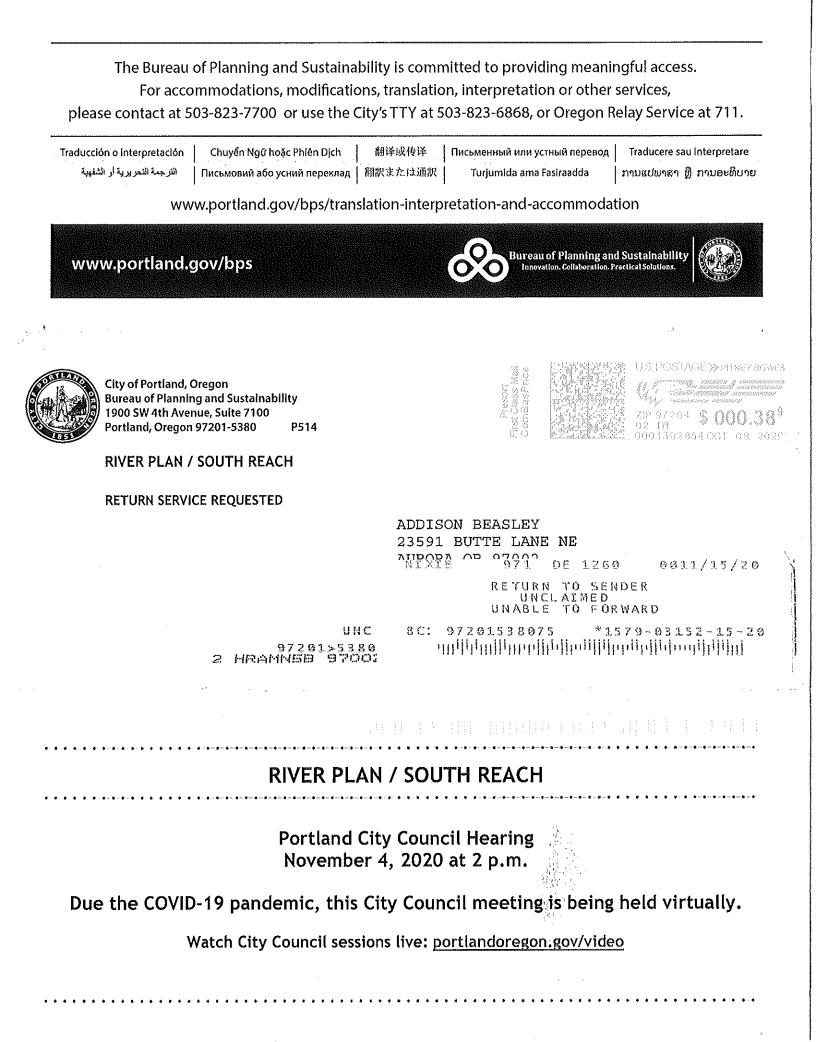
How can I participate?

- 1. Watch the public hearing (live stream and recorded). Access City Council's videos: portlandoregon.gov/video
- 2. Submit written testimony. Because this meeting will be held virtually, we strongly encourage electronic written testimony. Written testimony must be received by the time of the hearing and must include your name and address.

Use the Map App:	Use U.S. Mail:
<u>portlandmaps.com/bps/mapapp</u> Click on "River Plan/South Reach" then click the "Testify" button.	City Council River Plan/South Reach Testimony 1221 SW Fourth Avenue, Room 130 Portland, OR 97204

3. Testify at the City Council hearing. The hearing, on November 4, 2020 at 2 p.m., will be held virtually. You can use a computer, mobile device or telephone to testify during the hearing. To testify during the hearing, please register at the following link: www.portland.gov/bps/river-plan/south-reach. After registering, you will receive a confirmation email containing information about joining the virtual hearing. The deadline to sign up for the November 4, 2020, Council hearing is Tuesday, November 3, 2020, at 4 p.m. Individuals have three minutes to testify unless stated otherwise at the hearing. Email the Council Clerk at ccestimony@portlandoregon.gov with questions.

For more information



Why am I receiving this notice?

You are receiving this notice because you responded in writing to the matter, testified at a previous related hearing, or have requested notice of this hearing.

What is this project about?

This project is an update to the *Willamette Greenway Plan* (1987) for an area along the Willamette River generally south of the Ross Island Bridge to the Portland city limits and the Riverdale/Dunthorpe neighborhood of unincorporated Multnomah County. This 20-year plan includes a future vision, policies, objectives and recommendations, including: Comprehensive Plan policy and map amendments, Zoning Map and Zoning Code changes, and an action plan. The plan also contains Scenic Resources and Natural Resources protection plans to support plan direction.

How can I review this proposal?

The River Plan/South Reach Recommended Draft includes the following:

- Volume 1: Policies, Objectives and Recommendations
- Volume 2: Scenic Resources Protection Plan
- Volume 3: Natural Resources Protection Plan
- Volume 4: Background Documents

To access the *River Plan / South Reach* documents, please visit the project website at <u>www.portland.gov/bps/river-plan/south-reach</u>. If you are unable to access these documents, please contact Jeff Caudill at the Bureau of Planning and Sustainability at 503-823-4572 or email bpsriverplan@portlandoregon.gov.

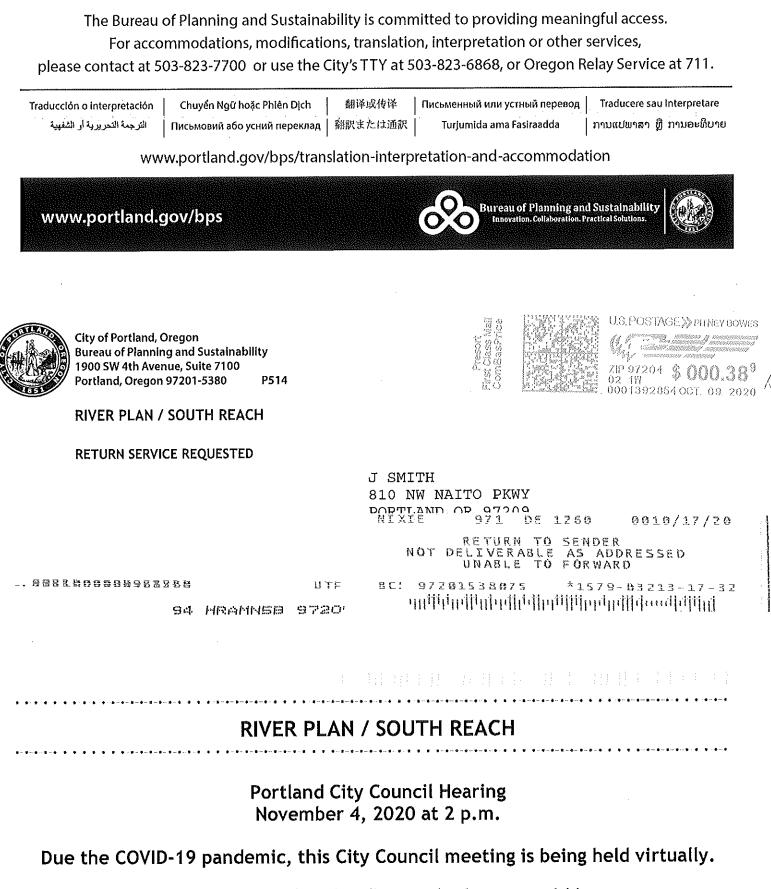
How can I participate?

- 1. Watch the public hearing (live stream and recorded). Access City Council's videos: portlandoregon.gov/video
- 2. Submit written testimony. Because this meeting will be held virtually, we strongly encourage electronic written testimony. Written testimony must be received by the time of the hearing and must include your name and address.

ļ	Use the Map App:	Use U.S. Mail:
	portlandmaps.com/bps/mapapp Click on "River Plan/South Reach" then click the "Testify" button. Testifying in the Map App is as easy as sending an email.	City Council River Plan/South Reach Testimony 1221 SW Fourth Avenue, Room 130 Portland, OR 97204

3. Testify at the City Council hearing. The hearing, on November 4, 2020 at 2 p.m., will be held virtually. You can use a computer, mobile device or telephone to testify during the hearing. To testify during the hearing, please register at the following link: www.portland.gov/bps/river-plan/south-reach. After registering, you will receive a confirmation email containing information about joining the virtual hearing. The deadline to sign up for the November 4, 2020, Council hearing is Tuesday, November 3, 2020, at 4 p.m. Individuals have three minutes to testify unless stated otherwise at the hearing. Email the Council Clerk at ccestimony@portlandoregon.gov with questions.

For more information



Watch City Council sessions live: portlandoregon.gov/video

Why am I receiving this notice?

You are receiving this notice because you responded in writing to the matter, testified at a previous related hearing, or have requested notice of this hearing.

What is this project about?

This project is an update to the *Willamette Greenway Plan* (1987) for an area along the Willamette River generally south of the Ross Island Bridge to the Portland city limits and the Riverdale/Dunthorpe neighborhood of unincorporated Multnomah County. This 20-year plan includes a future vision, policies, objectives and recommendations, including: Comprehensive Plan policy and map amendments, Zoning Map and Zoning Code changes, and an action plan. The plan also contains Scenic Resources and Natural Resources protection plans to support plan direction.

How can I review this proposal?

The River Plan/South Reach Recommended Draft includes the following:

- Volume 1: Policies, Objectives and Recommendations
- Volume 2: Scenic Resources Protection Plan
- Volume 3: Natural Resources Protection Plan
- Volume 4: Background Documents

To access the *River Plan / South Reach* documents, please visit the project website at <u>www.portland.gov/bps/river-plan/south-reach</u>. If you are unable to access these documents, please contact Jeff Caudill at the Bureau of Planning and Sustainability at 503-823-4572 or email bpsriverplan@portlandoregon.gov.

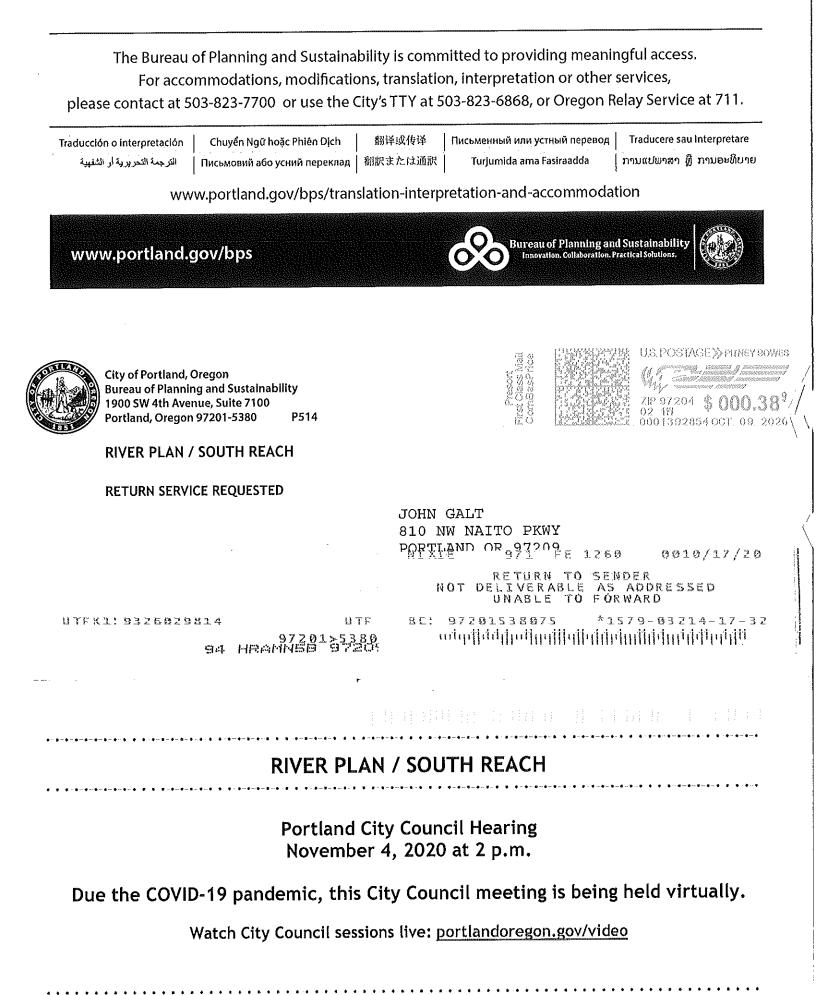
How can I participate?

- 1. Watch the public hearing (live stream and recorded). Access City Council's videos: portlandoregon.gov/video
- 2. Submit written testimony. Because this meeting will be held virtually, we strongly encourage electronic written testimony. Written testimony must be received by the time of the hearing and must include your name and address.

Use the Map App:		Use U.S. Mail:
portlandmaps.com/bps/mapapp Click on "River Plan/South Reach button. Testifying in the Map App is as e	" then click the "Testify"	City Council River Plan/South Reach Testimony 1221 SW Fourth Avenue, Room 130 Portland, OR 97204

3. Testify at the City Council hearing. The hearing, on November 4, 2020 at 2 p.m., will be held virtually. You can use a computer, mobile device or telephone to testify during the hearing. To testify during the hearing, please register at the following link: www.portland.gov/bps/river-plan/south-reach. After registering, you will receive a confirmation email containing information about joining the virtual hearing. The deadline to sign up for the November 4, 2020, Council hearing is Tuesday, November 3, 2020, at 4 p.m. Individuals have three minutes to testify unless stated otherwise at the hearing. Email the Council Clerk at ccestimony@portlandoregon.gov with questions.

For more information



Why am I receiving this notice?

You are receiving this notice because you responded in writing to the matter, testified at a previous related hearing, or have requested notice of this hearing.

What is this project about?

This project is an update to the *Willamette Greenway Plan* (1987) for an area along the Willamette River generally south of the Ross Island Bridge to the Portland city limits and the Riverdale/Dunthorpe neighborhood of unincorporated Multnomah County. This 20-year plan includes a future vision, policies, objectives and recommendations, including: Comprehensive Plan policy and map amendments, Zoning Map and Zoning Code changes, and an action plan. The plan also contains Scenic Resources and Natural Resources protection plans to support plan direction.

How can I review this proposal?

The River Plan/South Reach Recommended Draft includes the following:

- Volume 1: Policies, Objectives and Recommendations
- Volume 2: Scenic Resources Protection Plan
- Volume 3: Natural Resources Protection Plan
- Volume 4: Background Documents

To access the *River Plan / South Reach* documents, please visit the project website at <u>www.portland.gov/bps/river-plan/south-reach</u>. If you are unable to access these documents, please contact Jeff Caudill at the Bureau of Planning and Sustainability at 503-823-4572 or email bpsriverplan@portlandoregon.gov.

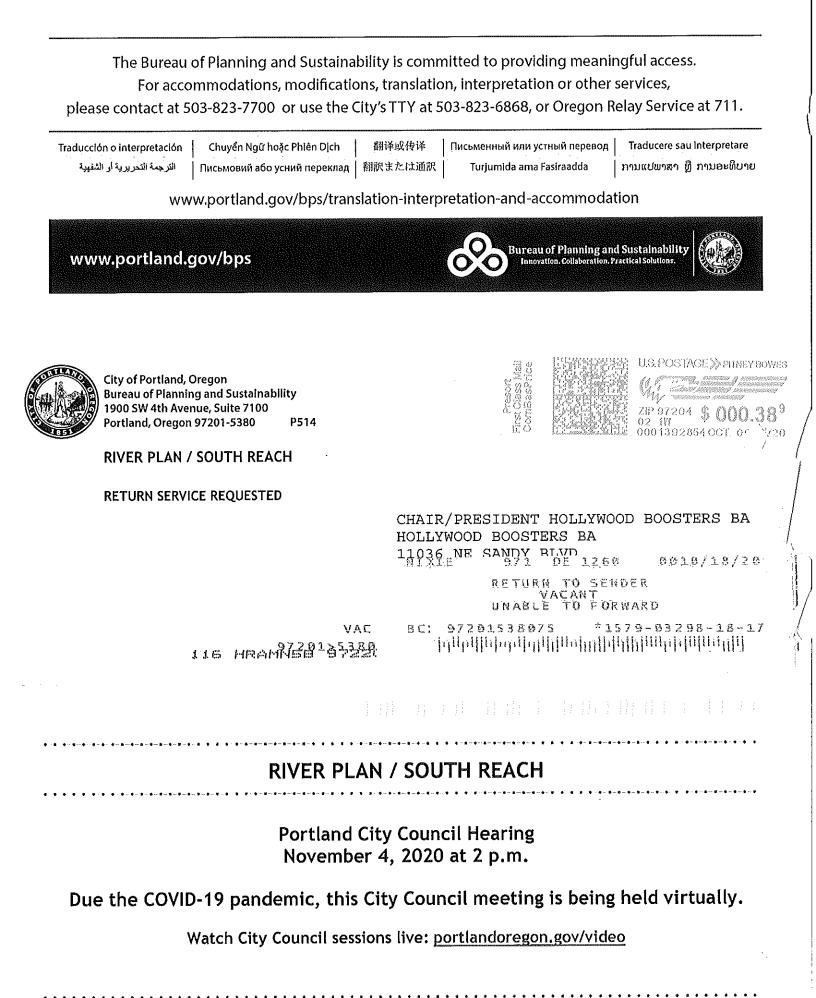
How can I participate?

- 1. Watch the public hearing (live stream and recorded). Access City Council's videos: portlandoregon.gov/video
- 2. Submit written testimony. Because this meeting will be held virtually, we strongly encourage electronic written testimony. Written testimony must be received by the time of the hearing and must include your name and address.

Use the Map App:	Use U.S. Mail:
portlandmaps.com/bps/mapapp	City Council
Click on "River Plan/South Reach" then click the "Testify"	River Plan/South Reach Testimony
button.	1221 SW Fourth Avenue, Room 130
Testifying in the Map App is as easy as sending an email.	Portland, OR 97204

3. Testify at the City Council hearing. The hearing, on November 4, 2020 at 2 p.m., will be held virtually. You can use a computer, mobile device or telephone to testify during the hearing. To testify during the hearing, please register at the following link: www.portland.gov/bps/river-plan/south-reach. After registering, you will receive a confirmation email containing information about joining the virtual hearing. The deadline to sign up for the November 4, 2020, Council hearing is Tuesday, November 3, 2020, at 4 p.m. Individuals have three minutes to testify unless stated otherwise at the hearing. Email the Council Clerk at cctestimony@portlandoregon.gov with questions.

For more information



Why am I receiving this notice?

You are receiving this notice because you responded in writing to the matter, testified at a previous related hearing, or have requested notice of this hearing.

What is this project about?

This project is an update to the *Willamette Greenway Plan* (1987) for an area along the Willamette River generally south of the Ross Island Bridge to the Portland city limits and the Riverdale/Dunthorpe neighborhood of unincorporated Multnomah County. This 20-year plan includes a future vision, policies, objectives and recommendations, including: Comprehensive Plan policy and map amendments, Zoning Map and Zoning Code changes, and an action plan. The plan also contains Scenic Resources and Natural Resources protection plans to support plan direction.

How can I review this proposal?

The River Plan/South Reach Recommended Draft includes the following:

- Volume 1: Policies, Objectives and Recommendations
- Volume 2: Scenic Resources Protection Plan
- Volume 3: Natural Resources Protection Plan
- Volume 4: Background Documents

To access the *River Plan / South Reach* documents, please visit the project website at <u>www.portland.gov/bps/river-plan/south-reach</u>. If you are unable to access these documents, please contact Jeff Caudill at the Bureau of Planning and Sustainability at 503-823-4572 or email bpsriverplan@portlandoregon.gov.

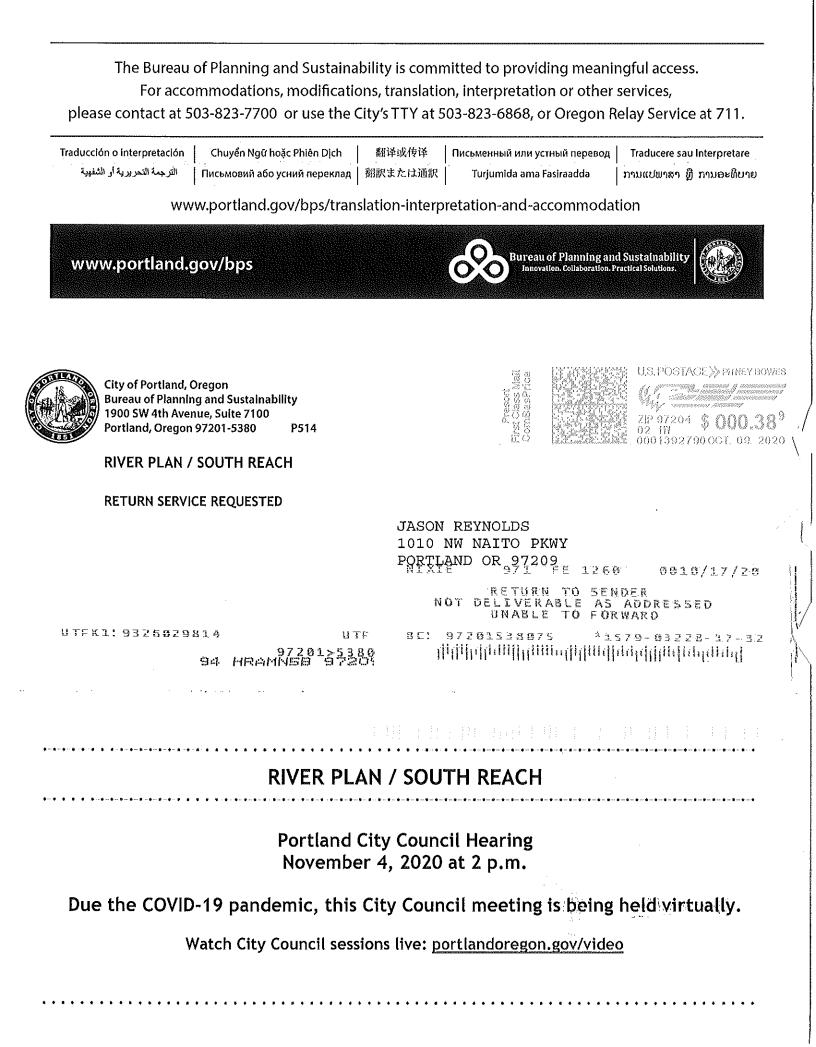
How can I participate?

- 1. Watch the public hearing (live stream and recorded). Access City Council's videos: portlandoregon.gov/video
- 2. Submit written testimony. Because this meeting will be held virtually, we strongly encourage electronic written testimony. Written testimony must be received by the time of the hearing and must include your name and address.

Use the Map App:	Use U.S. Mail:
portlandmaps.com/bps/mapapp	City Council
Click on "River Plan/South Reach" then click the "Testify"	River Plan/South Reach Testimony
button.	1221 SW Fourth Avenue, Room 130
Testifying in the Map App is as easy as sending an email.	Portland, OR 97204

3. Testify at the City Council hearing. The hearing, on November 4, 2020 at 2 p.m., will be held virtually. You can use a computer, mobile device or telephone to testify during the hearing. To testify during the hearing, please register at the following link: www.portland.gov/bps/river-plan/south-reach. After registering, you will receive a confirmation email containing information about joining the virtual hearing. The deadline to sign up for the November 4, 2020, Council hearing is Tuesday, November 3, 2020, at 4 p.m. Individuals have three minutes to testify unless stated otherwise at the hearing. Email the Council Clerk at ccestimony@portlandoregon.gov with questions.

For more information



Why am I receiving this notice?

You are receiving this notice because you responded in writing to the matter, testified at a previous related hearing, or have requested notice of this hearing.

What is this project about?

This project is an update to the *Willamette Greenway Plan* (1987) for an area along the Willamette River generally south of the Ross Island Bridge to the Portland city limits and the Riverdale/Dunthorpe neighborhood of unincorporated Multnomah County. This 20-year plan includes a future vision, policies, objectives and recommendations, including: Comprehensive Plan policy and map amendments, Zoning Map and Zoning Code changes, and an action plan. The plan also contains Scenic Resources and Natural Resources protection plans to support plan direction.

How can I review this proposal?

The River Plan/South Reach Recommended Draft includes the following:

- Volume 1: Policies, Objectives and Recommendations
- Volume 2: Scenic Resources Protection Plan
- Volume 3: Natural Resources Protection Plan
- Volume 4: Background Documents

To access the *River Plan / South Reach* documents, please visit the project website at <u>www.portland.gov/bps/river-plan/south-reach</u>. If you are unable to access these documents, please contact Jeff Caudill at the Bureau of Planning and Sustainability at 503-823-4572 or email bpsriverplan@portlandoregon.gov.

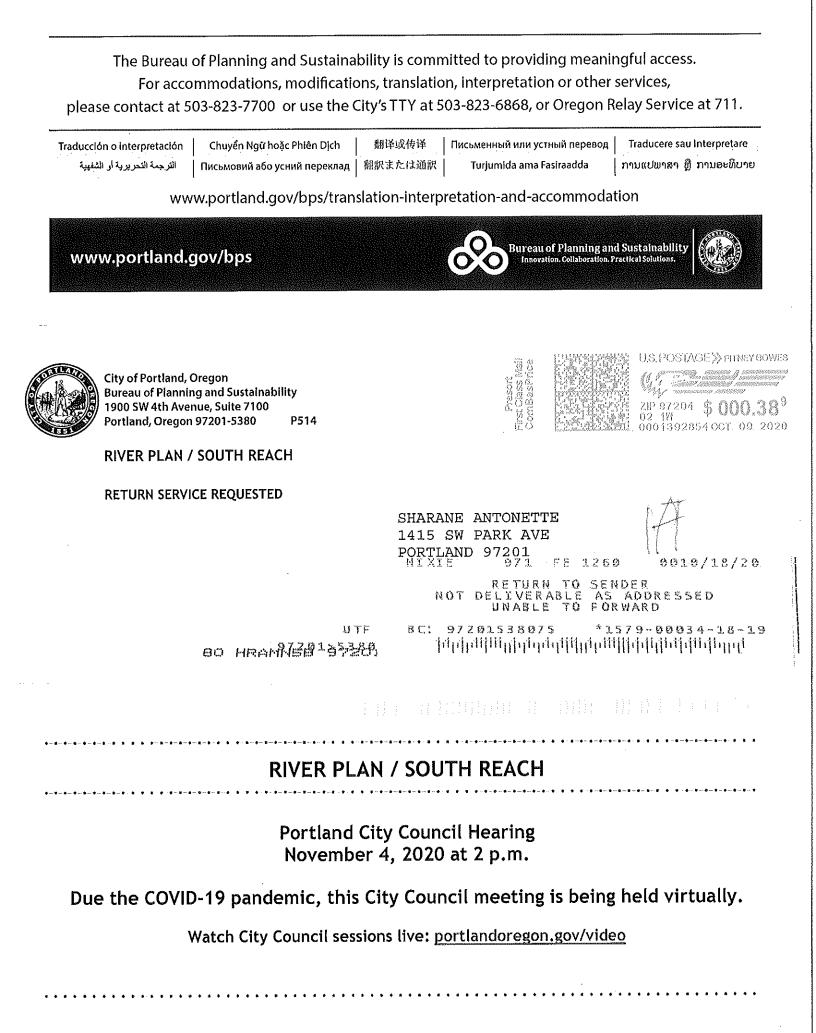
How can I participate?

- 1. Watch the public hearing (live stream and recorded). Access City Council's videos: portlandoregon.gov/video
- 2. Submit written testimony. Because this meeting will be held virtually, we strongly encourage electronic written testimony. Written testimony must be received by the time of the hearing and must include your name and address.

Use the Map App:	Use U.S. Mail:
portlandmaps.com/bps/mapapp	City Council
Click on "River Plan/South Reach" then click the "Testify"	River Plan/South Reach Testimony
button.	1221 SW Fourth Avenue, Room 130
Testifying in the Map App is as easy as sending an email.	Portland, OR 97204

3. Testify at the City Council hearing. The hearing, on November 4, 2020 at 2 p.m., will be held virtually. You can use a computer, mobile device or telephone to testify during the hearing. To testify during the hearing, please register at the following link: www.portland.gov/bps/river-plan/south-reach. After registering, you will receive a confirmation email containing information about joining the virtual hearing. The deadline to sign up for the November 4, 2020, Council hearing is Tuesday, November 3, 2020, at 4 p.m. Individuals have three minutes to testify unless stated otherwise at the hearing. Email the Council Clerk at ccestimony@portlandoregon.gov with questions.

For more information



Why am I receiving this notice?

You are receiving this notice because you responded in writing to the matter, testified at a previous related hearing, or have requested notice of this hearing.

What is this project about?

This project is an update to the *Willamette Greenway Plan* (1987) for an area along the Willamette River generally south of the Ross Island Bridge to the Portland city limits and the Riverdale/Dunthorpe neighborhood of unincorporated Multnomah County. This 20-year plan includes a future vision, policies, objectives and recommendations, including: Comprehensive Plan policy and map amendments, Zoning Map and Zoning Code changes, and an action plan. The plan also contains Scenic Resources and Natural Resources protection plans to support plan direction.

How can I review this proposal?

The River Plan/South Reach Recommended Draft includes the following:

- Volume 1: Policies, Objectives and Recommendations
- Volume 2: Scenic Resources Protection Plan
- Volume 3: Natural Resources Protection Plan
- Volume 4: Background Documents

To access the *River Plan / South Reach* documents, please visit the project website at <u>www.portland.gov/bps/river-plan/south-reach</u>. If you are unable to access these documents, please contact Jeff Caudill at the Bureau of Planning and Sustainability at 503-823-4572 or email bpsriverplan@portlandoregon.gov.

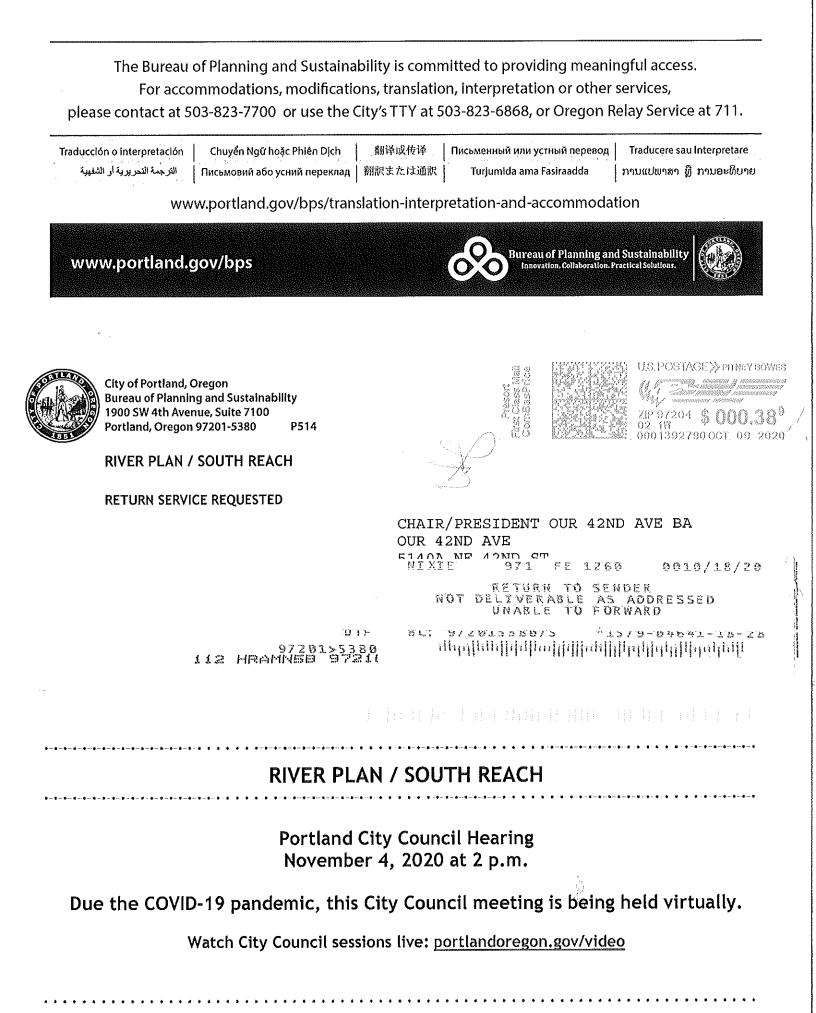
How can I participate?

- 1. Watch the public hearing (live stream and recorded). Access City Council's videos: portlandoregon.gov/video
- 2. Submit written testimony. Because this meeting will be held virtually, we strongly encourage electronic written testimony. Written testimony must be received by the time of the hearing and must include your name and address.

Use the Map App:	Use U.S. Mail:
portlandmaps.com/bps/mapapp	City Council
Click on "River Plan/South Reach" then click the "Testify"	River Plan/South Reach Testimony
button.	1221 SW Fourth Avenue, Room 130
Testifying in the Map App is as easy as sending an email.	Portland, OR 97204

3. Testify at the City Council hearing. The hearing, on November 4, 2020 at 2 p.m., will be held virtually. You can use a computer, mobile device or telephone to testify during the hearing. To testify during the hearing, please register at the following link: www.portland.gov/bps/river-plan/south-reach. After registering, you will receive a confirmation email containing information about joining the virtual hearing. The deadline to sign up for the November 4, 2020, Council hearing is Tuesday, November 3, 2020, at 4 p.m. Individuals have three minutes to testify unless stated otherwise at the hearing. Email the Council Clerk at ccestimony@portlandoregon.gov with questions.

For more information



Why am I receiving this notice?

You are receiving this notice because you responded in writing to the matter, testified at a previous related hearing, or have requested notice of this hearing.

What is this project about?

This project is an update to the *Willamette Greenway Plan* (1987) for an area along the Willamette River generally south of the Ross Island Bridge to the Portland city limits and the Riverdale/Dunthorpe neighborhood of unincorporated Multnomah County. This 20-year plan includes a future vision, policies, objectives and recommendations, including: Comprehensive Plan policy and map amendments, Zoning Map and Zoning Code changes, and an action plan. The plan also contains Scenic Resources and Natural Resources protection plans to support plan direction.

How can I review this proposal?

The River Plan/South Reach Recommended Draft includes the following:

- Volume 1: Policies, Objectives and Recommendations
- Volume 2: Scenic Resources Protection Plan
- Volume 3: Natural Resources Protection Plan
- Volume 4: Background Documents

To access the *River Plan / South Reach* documents, please visit the project website at <u>www.portland.gov/bps/river-plan/south-reach</u>. If you are unable to access these documents, please contact Jeff Caudill at the Bureau of Planning and Sustainability at 503-823-4572 or email bpsriverplan@portlandoregon.gov.

How can I participate?

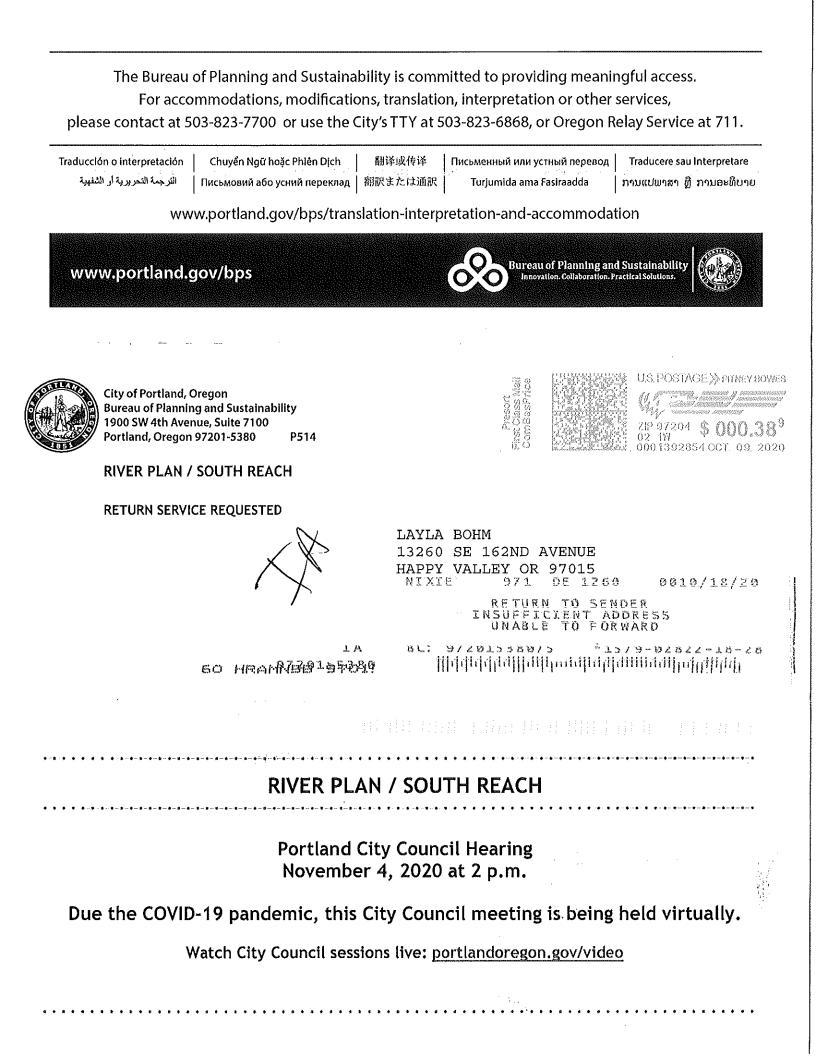
- 1. Watch the public hearing (live stream and recorded). Access City Council's videos: portlandoregon.gov/video
- 2. Submit written testimony. Because this meeting will be held virtually, we strongly encourage electronic written testimony. Written testimony must be received by the time of the hearing and must include your name and address.

Use the Map App:	Use U.S. Mail:
portlandmaps.com/bps/mapapp Click on "River Plan/South Reach" then click the "Testify" button. Testifying in the Map App is as easy as sending an email.	City Council River Plan/South Reach Testimony 1221 SW Fourth Avenue, Room 130 Portland, OR 97204

3. Testify at the City Council hearing. The hearing, on November 4, 2020 at 2 p.m., will be held virtually. You can use a computer, mobile device or telephone to testify during the hearing. To testify during the hearing, please register at the following link: www.portland.gov/bps/river-plan/south-reach. After registering, you will receive a confirmation email containing information about joining the virtual hearing. The deadline to sign up for the November 4, 2020, Council hearing is Tuesday, November 3, 2020, at 4 p.m. Individuals have three minutes to testify unless stated otherwise at the hearing. Email the Council Clerk at cctestimony@portlandoregon.gov with questions.

For more information

Contact Jeff Caudill of the Bureau of Planning and Sustainability at 503-823-4572 or via email at bpsriverplan@portlandoregon.gov or visit the project website: www.portlan@portlandoregon.gov or visit the project website: www.portlan@portlandoregon.gov or visit the project website: www.portland.gov/bps/river-plan/south-reach.



Why am I receiving this notice?

You are receiving this notice because you responded in writing to the matter, testified at a previous related hearing, or have requested notice of this hearing.

What is this project about?

This project is an update to the *Willamette Greenway Plan* (1987) for an area along the Willamette River generally south of the Ross Island Bridge to the Portland city limits and the Riverdale/Dunthorpe neighborhood of unincorporated Multnomah County. This 20-year plan includes a future vision, policies, objectives and recommendations, including: Comprehensive Plan policy and map amendments, Zoning Map and Zoning Code changes, and an action plan. The plan also contains Scenic Resources and Natural Resources protection plans to support plan direction.

How can I review this proposal?

The River Plan/South Reach Recommended Draft includes the following:

- Volume 1: Policies, Objectives and Recommendations
- Volume 2: Scenic Resources Protection Plan
- Volume 3: Natural Resources Protection Plan
- Volume 4: Background Documents

To access the *River Plan / South Reach* documents, please visit the project website at <u>www.portland.gov/bps/river-plan/south-reach</u>. If you are unable to access these documents, please contact Jeff Caudill at the Bureau of Planning and Sustainability at 503-823-4572 or email bpsriverplan@portlandoregon.gov.

How can I participate?

- 1. Watch the public hearing (live stream and recorded). Access City Council's videos: portlandoregon.gov/video
- 2. Submit written testimony. Because this meeting will be held virtually, we strongly encourage electronic written testimony. Written testimony must be received by the time of the hearing and must include your name and address.

Use the Map App:	Use U.S. Mail:
portlandmaps.com/bps/mapapp	City Council
Click on "River Plan/South Reach" then click the "Testify"	River Plan/South Reach Testimony
button.	1221 SW Fourth Avenue, Room 130
Testifying in the Map App is as easy as sending an email.	Portland, OR 97204

3. Testify at the City Council hearing. The hearing, on November 4, 2020 at 2 p.m., will be held virtually. You can use a computer, mobile device or telephone to testify during the hearing. To testify during the hearing, please register at the following link: www.portland.gov/bps/river-plan/south-reach. After registering, you will receive a confirmation email containing information about joining the virtual hearing. The deadline to sign up for the November 4, 2020, Council hearing is Tuesday, November 3, 2020, at 4 p.m. Individuals have three minutes to testify unless stated otherwise at the hearing. Email the Council Clerk at ccestimony@portlandoregon.gov with questions.

For more information

The Bureau of Planning and Sustainability is committed to providing meaningful access. For accommodations, modifications, translation, interpretation or other services, please contact at 503-823-7700 or use the City's TTY at 503-823-6868, or Oregon Relay Service at 711. 翻译或传译 Письменный или устный перевод Traducere sau Interpretare Traducción o interpretación Chuyển Ngữ hoặc Phiên Dịch Письмовий або усний переклад | 翻訳または通訳 ການແປພາສາ ຫຼື ການອະທິບາຍ الترجمة التحريرية أو الشفهية Turjumida ama Fasiraadda www.portland.gov/bps/translation-interpretation-and-accommodation Bureau of Planning and Sustainability www.portland.gov/bps ovation. Collaboration. Practical Solutions. U.S. POSTAGE >> PITNEY BOWES City of Portland, Oregon Bureau of Planning and Sustainability ZIP 97204 \$ 000.38 1900 SW 4th Avenue, Suite 7100 1智 P514 Portland, Oregon 97201-5380 0001392854 OCT. 09. 20 **RIVER PLAN / SOUTH REACH RETURN SERVICE REQUESTED** CHAIR/PRESIDENT HISTORIC PARKROSE HISTORIC PARKROSE BA 11036 NE SANDY BLVD NTXTE 971 DF 1255 6010/38/20 RETURN TO SENDER VACANT E TO FORWARD UNABLE BC: 97201538075 *1579-01364-18-25 VAC 116 HRAMPERS **RIVER PLAN / SOUTH REACH** Portland City Council Hearing November 4, 2020 at 2 p.m. Due the COVID-19 pandemic, this City Council meeting is being held virtually. Watch City Council sessions live: portlandoregon.gov/video

Why am I receiving this notice?

You are receiving this notice because you responded in writing to the matter, testified at a previous related hearing, or have requested notice of this hearing.

What is this project about?

This project is an update to the *Willamette Greenway Plan* (1987) for an area along the Willamette River generally south of the Ross Island Bridge to the Portland city limits and the Riverdale/Dunthorpe neighborhood of unincorporated Multnomah County. This 20-year plan includes a future vision, policies, objectives and recommendations, including: Comprehensive Plan policy and map amendments, Zoning Map and Zoning Code changes, and an action plan. The plan also contains Scenic Resources and Natural Resources protection plans to support plan direction.

How can I review this proposal?

The River Plan/South Reach Recommended Draft includes the following:

- Volume 1: Policies, Objectives and Recommendations
- Volume 2: Scenic Resources Protection Plan
- Volume 3: Natural Resources Protection Plan
- Volume 4: Background Documents

To access the *River Plan / South Reach* documents, please visit the project website at <u>www.portland.gov/bps/river-plan/south-reach</u>. If you are unable to access these documents, please contact Jeff Caudill at the Bureau of Planning and Sustainability at 503-823-4572 or email bpsriverplan@portlandoregon.gov.

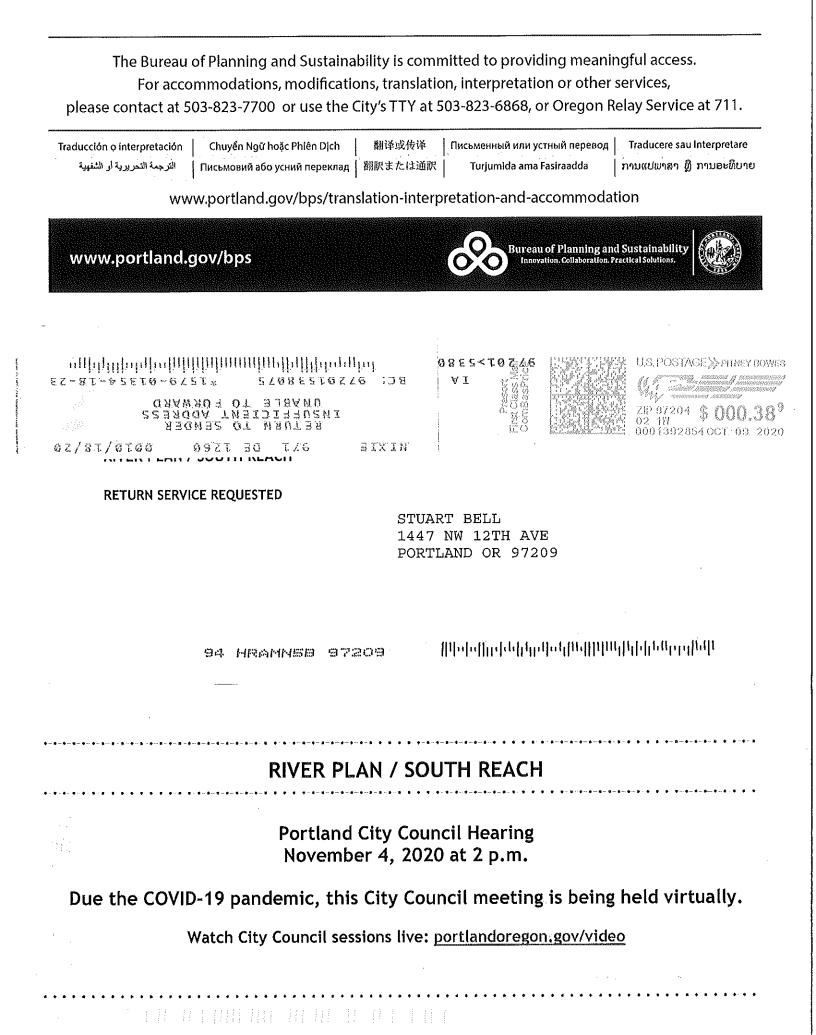
How can I participate?

- 1. Watch the public hearing (live stream and recorded). Access City Council's videos: portlandoregon.gov/video
- 2. Submit written testimony. Because this meeting will be held virtually, we strongly encourage electronic written testimony. Written testimony must be received by the time of the hearing and must include your name and address.

Use the Map App:	Use U.S. Mail:
button.	City Council River Plan/South Reach Testimony 1221 SW Fourth Avenue, Room 130 Portland, OR 97204

3. Testify at the City Council hearing. The hearing, on November 4, 2020 at 2 p.m., will be held virtually. You can use a computer, mobile device or telephone to testify during the hearing. To testify during the hearing, please register at the following link: www.portland.gov/bps/river-plan/south-reach. After registering, you will receive a confirmation email containing information about joining the virtual hearing. The deadline to sign up for the November 4, 2020, Council hearing is Tuesday, November 3, 2020, at 4 p.m. Individuals have three minutes to testify unless stated otherwise at the hearing. Email the Council Clerk at ccestimony@portlandoregon.gov with questions.

For more information



Why am I receiving this notice?

You are receiving this notice because you responded in writing to the matter, testified at a previous related hearing, or have requested notice of this hearing.

What is this project about?

This project is an update to the *Willamette Greenway Plan* (1987) for an area along the Willamette River generally south of the Ross Island Bridge to the Portland city limits and the Riverdale/Dunthorpe neighborhood of unincorporated Multnomah County. This 20-year plan includes a future vision, policies, objectives and recommendations, including: Comprehensive Plan policy and map amendments, Zoning Map and Zoning Code changes, and an action plan. The plan also contains Scenic Resources and Natural Resources protection plans to support plan direction.

How can I review this proposal?

The River Plan/South Reach Recommended Draft includes the following:

- Volume 1: Policies, Objectives and Recommendations
- Volume 2: Scenic Resources Protection Plan
- Volume 3: Natural Resources Protection Plan
- Volume 4: Background Documents

To access the *River Plan / South Reach* documents, please visit the project website at <u>www.portland.gov/bps/river-plan/south-reach</u>. If you are unable to access these documents, please contact Jeff Caudill at the Bureau of Planning and Sustainability at 503-823-4572 or email bpsriverplan@portlandoregon.gov.

How can I participate?

- 1. Watch the public hearing (live stream and recorded). Access City Council's videos: portlandoregon.gov/video
- 2. Submit written testimony. Because this meeting will be held virtually, we strongly encourage electronic written testimony. Written testimony must be received by the time of the hearing and must include your name and address.

Use the Map App:	Use U.S. Mail:
button.	City Council River Plan/South Reach Testimony 1221 SW Fourth Avenue, Room 130 Portland, OR 97204

3. Testify at the City Council hearing. The hearing, on November 4, 2020 at 2 p.m., will be held virtually. You can use a computer, mobile device or telephone to testify during the hearing. To testify during the hearing, please register at the following link: www.portland.gov/bps/river-plan/south-reach. After registering, you will receive a confirmation email containing information about joining the virtual hearing. The deadline to sign up for the November 4, 2020, Council hearing is Tuesday, November 3, 2020, at 4 p.m. Individuals have three minutes to testify unless stated otherwise at the hearing. Email the Council Clerk at ccestimony@portlandoregon.gov with questions.

For more information

The Bureau of Planning and Sustainability is committed to providing meaningful access. For accommodations, modifications, translation, interpretation or other services, please contact at 503-823-7700 or use the City's TTY at 503-823-6868, or Oregon Relay Service at 711. Traducción o interpretación Chuyển Ngữ hoặc Phiên Dịch 翻译或传译 Письменный или устный перевод Traducere sau Interpretare Traducción o Interpretación Сhuyển Ngữ hoặc Phiên Dịch 翻译或传译 Письменный или устный перевод Traducere sau Interpretare Письмовий або усний переклад 翻訳または通訳 Turjumida ama Fasiraadda กามแปนกลา இ ภามอะติบาย Www.portland.gov/bps/translation-interpretation-and-accommodation

www.portland.gov/bps

Bureau of Planning and Sustainability

ovation, Collaboration, Practical Solutions



Why am I receiving this notice?

You are receiving this notice because you responded in writing to the matter, testified at a previous related hearing, or have requested notice of this hearing.

What is this project about?

This project is an update to the *Willamette Greenway Plan* (1987) for an area along the Willamette River generally south of the Ross Island Bridge to the Portland city limits and the Riverdale/Dunthorpe neighborhood of unincorporated Multnomah County. This 20-year plan includes a future vision, policies, objectives and recommendations, including: Comprehensive Plan policy and map amendments, Zoning Map and Zoning Code changes, and an action plan. The plan also contains Scenic Resources and Natural Resources protection plans to support plan direction.

How can I review this proposal?

The River Plan/South Reach Recommended Draft includes the following:

- Volume 1: Policies, Objectives and Recommendations
- Volume 2: Scenic Resources Protection Plan
- Volume 3: Natural Resources Protection Plan
- Volume 4: Background Documents

To access the *River Plan / South Reach* documents, please visit the project website at <u>www.portland.gov/bps/river-plan/south-reach</u>. If you are unable to access these documents, please contact Jeff Caudill at the Bureau of Planning and Sustainability at 503-823-4572 or email bpsriverplan@portlandoregon.gov.

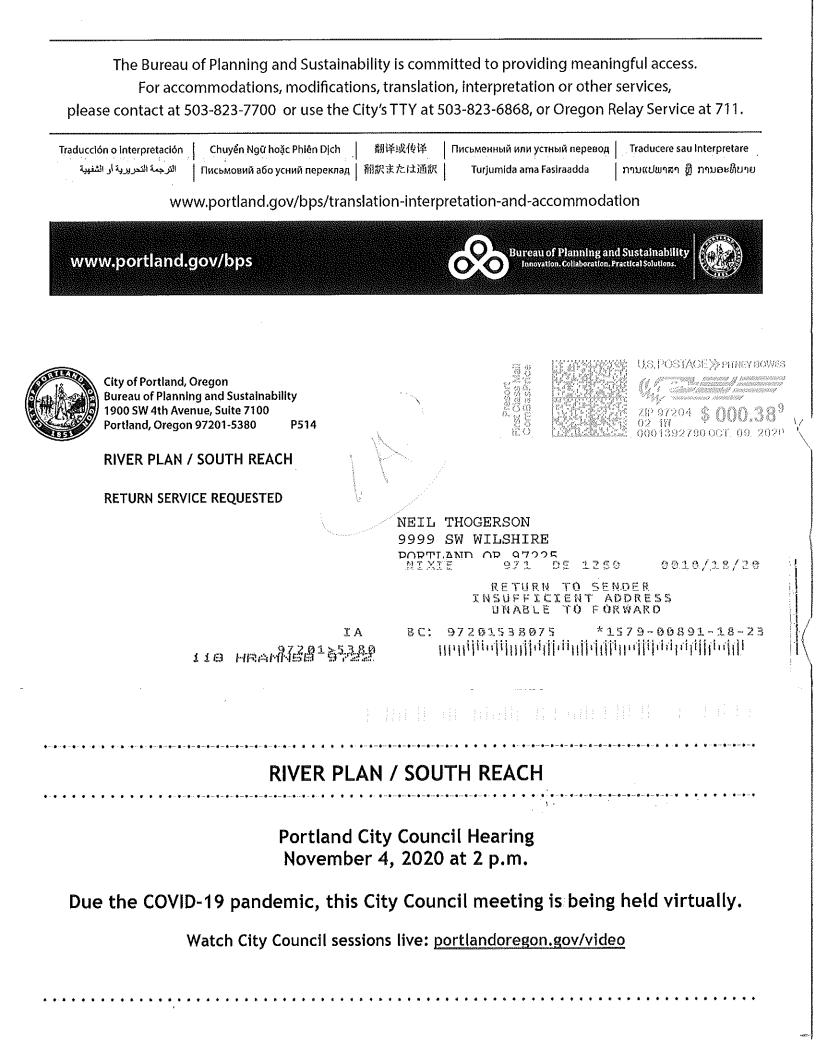
How can I participate?

- 1. Watch the public hearing (live stream and recorded). Access City Council's videos: portlandoregon.gov/video
- 2. Submit written testimony. Because this meeting will be held virtually, we strongly encourage electronic written testimony. Written testimony must be received by the time of the hearing and must include your name and address.

Use the Map App:	Use U.S. Mail:
<u>portlandmaps.com/bps/mapapp</u>	City Council
Click on "River Plan/South Reach" then click the "Testify"	River Plan/South Reach Testimony
button.	1221 SW Fourth Avenue, Room 130
Testifying in the Map App is as easy as sending an email.	Portland, OR 97204

3. Testify at the City Council hearing. The hearing, on November 4, 2020 at 2 p.m., will be held virtually. You can use a computer, mobile device or telephone to testify during the hearing. To testify during the hearing, please register at the following link: www.portland.gov/bps/river-plan/south-reach. After registering, you will receive a confirmation email containing information about joining the virtual hearing. The deadline to sign up for the November 4, 2020, Council hearing is Tuesday, November 3, 2020, at 4 p.m. Individuals have three minutes to testify unless stated otherwise at the hearing. Email the Council Clerk at with questions.

For more information



Why am I receiving this notice?

You are receiving this notice because you responded in writing to the matter, testified at a previous related hearing, or have requested notice of this hearing.

What is this project about?

This project is an update to the *Willamette Greenway Plan* (1987) for an area along the Willamette River generally south of the Ross Island Bridge to the Portland city limits and the Riverdale/Dunthorpe neighborhood of unincorporated Multnomah County. This 20-year plan includes a future vision, policies, objectives and recommendations, including: Comprehensive Plan policy and map amendments, Zoning Map and Zoning Code changes, and an action plan. The plan also contains Scenic Resources and Natural Resources protection plans to support plan direction.

How can I review this proposal?

The River Plan/South Reach Recommended Draft includes the following:

- Volume 1: Policies, Objectives and Recommendations
- Volume 2: Scenic Resources Protection Plan
- Volume 3: Natural Resources Protection Plan
- Volume 4: Background Documents

To access the *River Plan / South Reach* documents, please visit the project website at <u>www.portland.gov/bps/river-plan/south-reach</u>. If you are unable to access these documents, please contact Jeff Caudill at the Bureau of Planning and Sustainability at 503-823-4572 or email bpsriverplan@portlandoregon.gov.

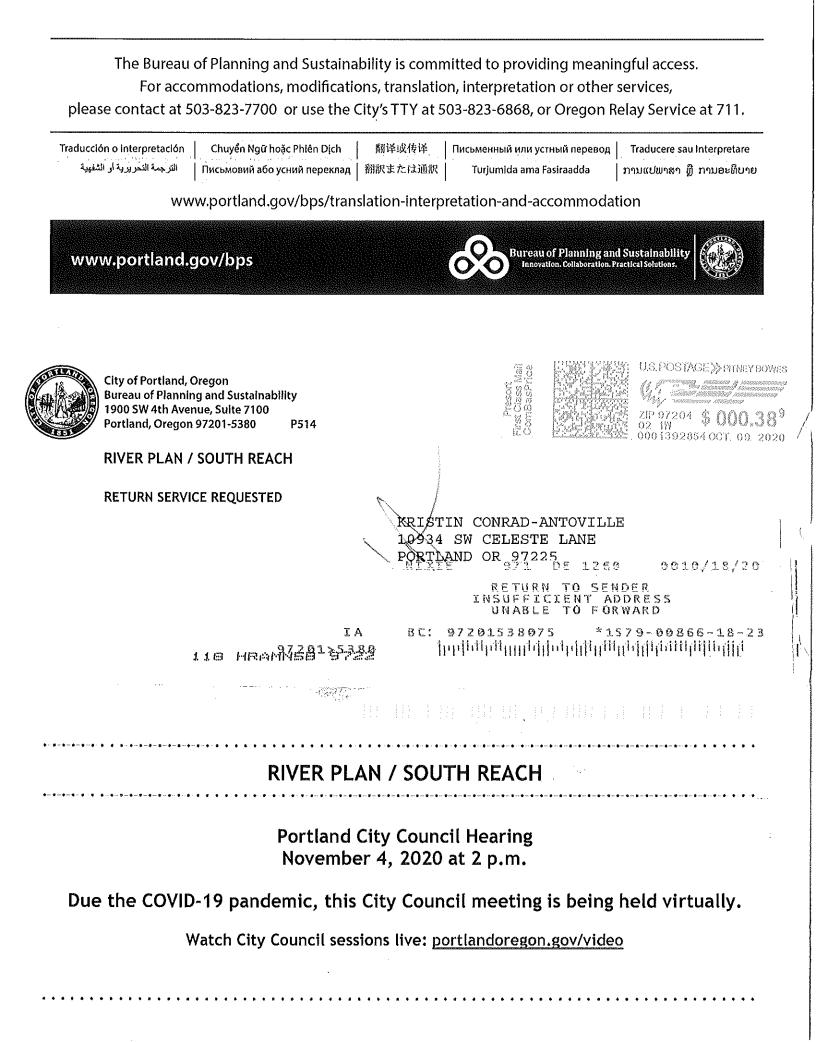
How can I participate?

- 1. Watch the public hearing (live stream and recorded). Access City Council's videos: portlandoregon.gov/video
- 2. Submit written testimony. Because this meeting will be held virtually, we strongly encourage electronic written testimony. Written testimony must be received by the time of the hearing and must include your name and address.

Use the Map App:	Use U.S. Mail:
	City Council River Plan/South Reach Testimony 1221 SW Fourth Avenue, Room 130 Portland, OR 97204

3. Testify at the City Council hearing. The hearing, on November 4, 2020 at 2 p.m., will be held virtually. You can use a computer, mobile device or telephone to testify during the hearing. To testify during the hearing, please register at the following link: www.portland.gov/bps/river-plan/south-reach. After registering, you will receive a confirmation email containing information about joining the virtual hearing. The deadline to sign up for the November 4, 2020, Council hearing is Tuesday, November 3, 2020, at 4 p.m. Individuals have three minutes to testify unless stated otherwise at the hearing. Email the Council Clerk at cctestimony@portlandoregon.gov with questions.

For more information



Why am I receiving this notice?

You are receiving this notice because you responded in writing to the matter, testified at a previous related hearing, or have requested notice of this hearing.

What is this project about?

This project is an update to the *Willamette Greenway Plan* (1987) for an area along the Willamette River generally south of the Ross Island Bridge to the Portland city limits and the Riverdale/Dunthorpe neighborhood of unincorporated Multnomah County. This 20-year plan includes a future vision, policies, objectives and recommendations, including: Comprehensive Plan policy and map amendments, Zoning Map and Zoning Code changes, and an action plan. The plan also contains Scenic Resources and Natural Resources protection plans to support plan direction.

How can I review this proposal?

The River Plan/South Reach Recommended Draft includes the following:

- Volume 1: Policies, Objectives and Recommendations
- Volume 2: Scenic Resources Protection Plan
- Volume 3: Natural Resources Protection Plan
- Volume 4: Background Documents

To access the *River Plan / South Reach* documents, please visit the project website at <u>www.portland.gov/bps/river-plan/south-reach</u>. If you are unable to access these documents, please contact Jeff Caudill at the Bureau of Planning and Sustainability at 503-823-4572 or email bpsriverplan@portlandoregon.gov.

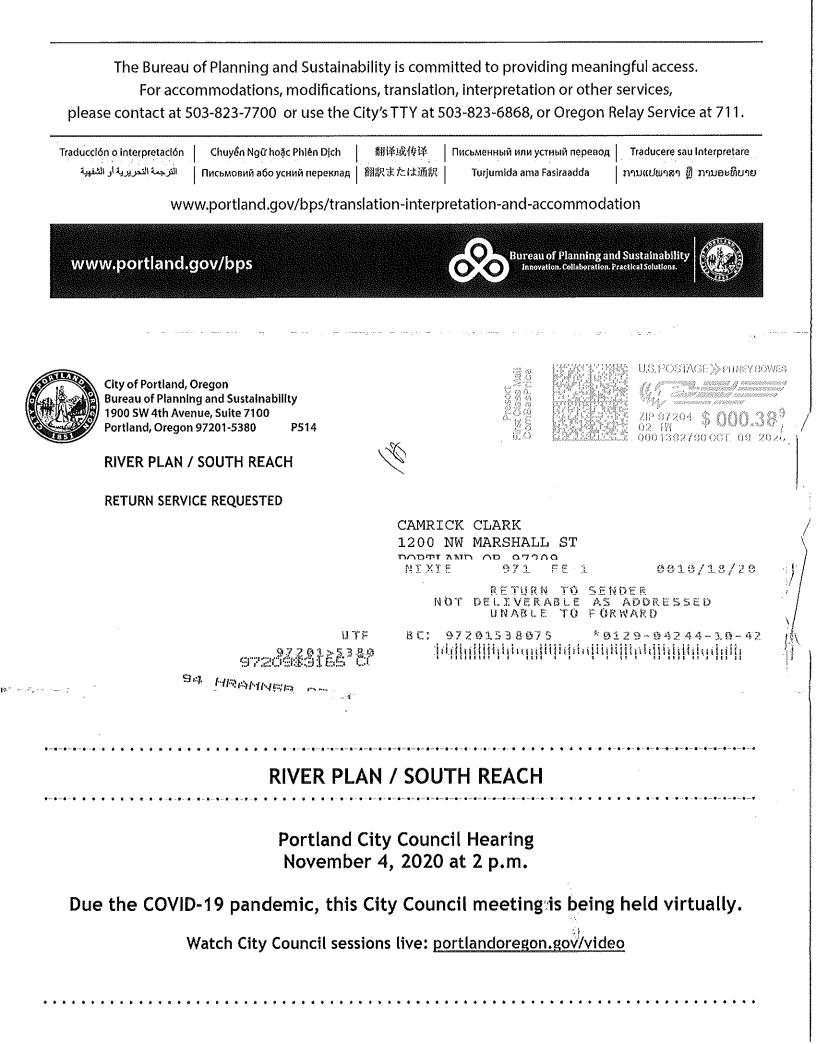
How can I participate?

- 1. Watch the public hearing (live stream and recorded). Access City Council's videos: portlandoregon.gov/video
- 2. Submit written testimony. Because this meeting will be held virtually, we strongly encourage electronic written testimony. Written testimony must be received by the time of the hearing and must include your name and address.

Use the Map App:	Use U.S. Mail:
<u>portlandmaps.com/bps/mapapp</u> Click on "River Plan/South Reach" then click the "Testify" button. Testifying in the Map App is as easy as sending an email.	City Council River Plan/South Reach Testimony 1221 SW Fourth Avenue, Room 130 Portland, OR 97204

3. Testify at the City Council hearing. The hearing, on November 4, 2020 at 2 p.m., will be held virtually. You can use a computer, mobile device or telephone to testify during the hearing. To testify during the hearing, please register at the following link: www.portland.gov/bps/river-plan/south-reach. After registering, you will receive a confirmation email containing information about joining the virtual hearing. The deadline to sign up for the November 4, 2020, Council hearing is Tuesday, November 3, 2020, at 4 p.m. Individuals have three minutes to testify unless stated otherwise at the hearing. Email the Council Clerk at ccestimony@portlandoregon.gov with questions.

For more information



Why am I receiving this notice?

You are receiving this notice because you responded in writing to the matter, testified at a previous related hearing, or have requested notice of this hearing.

What is this project about?

This project is an update to the *Willamette Greenway Plan* (1987) for an area along the Willamette River generally south of the Ross Island Bridge to the Portland city limits and the Riverdale/Dunthorpe neighborhood of unincorporated Multnomah County. This 20-year plan includes a future vision, policies, objectives and recommendations, including: Comprehensive Plan policy and map amendments, Zoning Map and Zoning Code changes, and an action plan. The plan also contains Scenic Resources and Natural Resources protection plans to support plan direction.

How can I review this proposal?

The River Plan/South Reach Recommended Draft includes the following:

- Volume 1: Policies, Objectives and Recommendations
- Volume 2: Scenic Resources Protection Plan
- Volume 3: Natural Resources Protection Plan
- Volume 4: Background Documents

To access the *River Plan / South Reach* documents, please visit the project website at <u>www.portland.gov/bps/river-plan/south-reach</u>. If you are unable to access these documents, please contact Jeff Caudill at the Bureau of Planning and Sustainability at 503-823-4572 or email bpsriverplan@portlandoregon.gov.

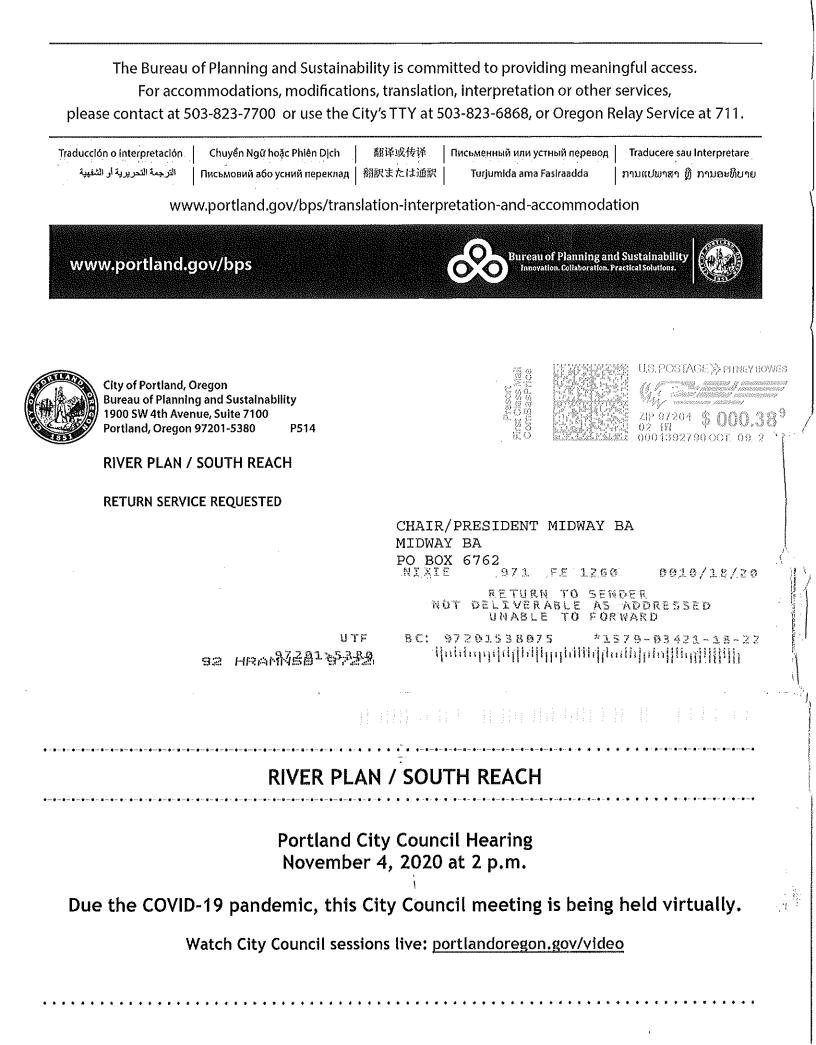
How can I participate?

- 1. Watch the public hearing (live stream and recorded). Access City Council's videos: portlandoregon.gov/video
- 2. Submit written testimony. Because this meeting will be held virtually, we strongly encourage electronic written testimony. Written testimony must be received by the time of the hearing and must include your name and address.

Use the Map App:	Use U.S. Mail:
<u>portlandmaps.com/bps/mapapp</u>	City Council
Click on "River Plan/South Reach" then click the "Testify"	River Plan/South Reach Testimony
button.	1221 SW Fourth Avenue, Room 130
Testifying in the Map App is as easy as sending an email.	Portland, OR 97204

3. Testify at the City Council hearing. The hearing, on November 4, 2020 at 2 p.m., will be held virtually. You can use a computer, mobile device or telephone to testify during the hearing. To testify during the hearing, please register at the following link: www.portland.gov/bps/river-plan/south-reach. After registering, you will receive a confirmation email containing information about joining the virtual hearing. The deadline to sign up for the November 4, 2020, Council hearing is Tuesday, November 3, 2020, at 4 p.m. Individuals have three minutes to testify unless stated otherwise at the hearing. Email the Council Clerk at ccestimony@portlandoregon.gov with questions.

For more information



Why am I receiving this notice?

You are receiving this notice because you responded in writing to the matter, testified at a previous related hearing, or have requested notice of this hearing.

What is this project about?

This project is an update to the *Willamette Greenway Plan* (1987) for an area along the Willamette River generally south of the Ross Island Bridge to the Portland city limits and the Riverdale/Dunthorpe neighborhood of unincorporated Multnomah County. This 20-year plan includes a future vision, policies, objectives and recommendations, including: Comprehensive Plan policy and map amendments, Zoning Map and Zoning Code changes, and an action plan. The plan also contains Scenic Resources and Natural Resources protection plans to support plan direction.

How can I review this proposal?

The River Plan/South Reach Recommended Draft includes the following:

- Volume 1: Policies, Objectives and Recommendations
- Volume 2: Scenic Resources Protection Plan
- Volume 3: Natural Resources Protection Plan
- Volume 4: Background Documents

To access the *River Plan / South Reach* documents, please visit the project website at <u>www.portland.gov/bps/river-plan/south-reach</u>. If you are unable to access these documents, please contact Jeff Caudill at the Bureau of Planning and Sustainability at 503-823-4572 or email bpsriverplan@portlandoregon.gov.

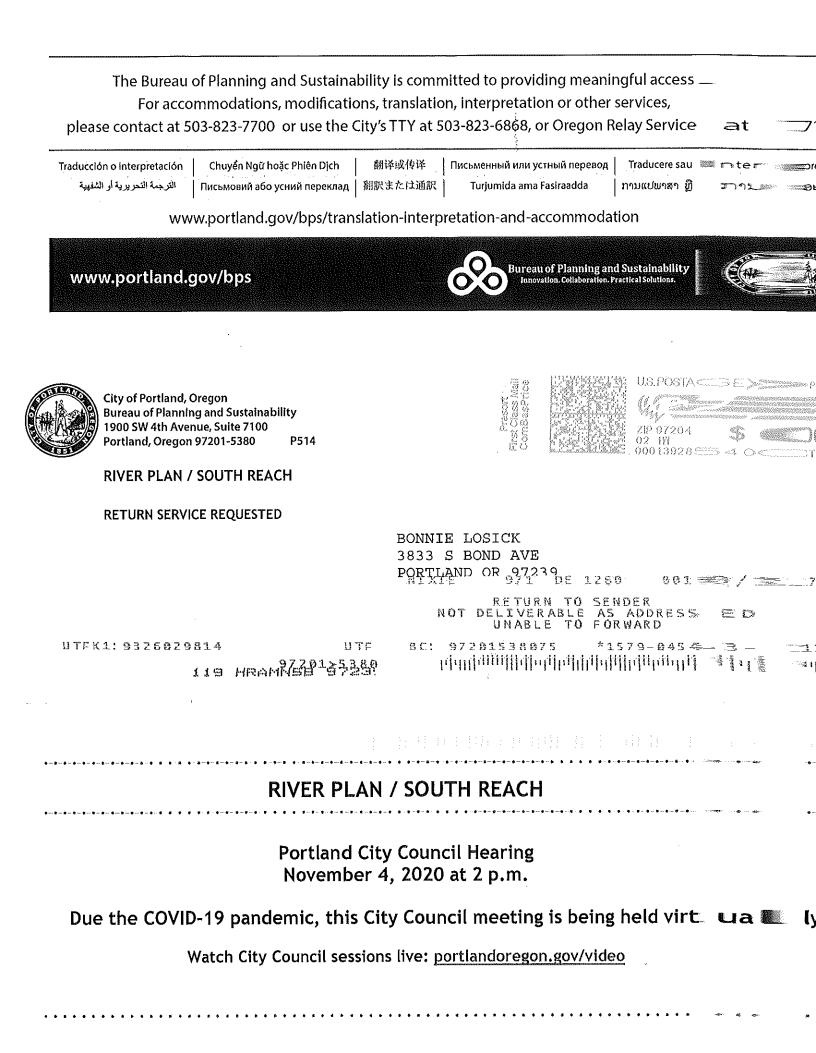
How can I participate?

- 1. Watch the public hearing (live stream and recorded). Access City Council's videos: portlandoregon.gov/video
- 2. Submit written testimony. Because this meeting will be held virtually, we strongly encourage electronic written testimony. Written testimony must be received by the time of the hearing and must include your name and address.

Use the Map App:	Use U.S. Mail:
<u>portlandmaps.com/bps/mapapp</u>	City Council
Click on "River Plan/South Reach" then click the "Testify"	River Plan/South Reach Testimony
button.	1221 SW Fourth Avenue, Room 130
Testifying in the Map App is as easy as sending an email.	Portland, OR 97204

3. Testify at the City Council hearing. The hearing, on November 4, 2020 at 2 p.m., will be held virtually. You can use a computer, mobile device or telephone to testify during the hearing. To testify during the hearing, please register at the following link: www.portland.gov/bps/river-plan/south-reach. After registering, you will receive a confirmation email containing information about joining the virtual hearing. The deadline to sign up for the November 4, 2020, Council hearing is Tuesday, November 3, 2020, at 4 p.m. Individuals have three minutes to testify unless stated otherwise at the hearing. Email the Council Clerk at cottestimony@portlandoregon.gov with questions.

For more information



Why am I receiving this notice?

You are receiving this notice because you responded in writing to the matter, testified at a previous related hearing, or have requested notice of this hearing.

What is this project about?

This project is an update to the *Willamette Greenway Plan* (1987) for an area along the Willamette River generally south of the Ross Island Bridge to the Portland city limits and the Riverdale/Dunthorpe neighborhood of unincorporated Multnomah County. This 20-year plan includes a future vision, policies, objectives and recommendations, including: Comprehensive Plan policy and map amendments, Zoning Map and Zoning Code changes, and an action plan. The plan also contains Scenic Resources and Natural Resources protection plans to support plan direction.

How can I review this proposal?

The River Plan/South Reach Recommended Draft includes the following:

- Volume 1: Policies, Objectives and Recommendations
- Volume 2: Scenic Resources Protection Plan
- Volume 3: Natural Resources Protection Plan
- Volume 4: Background Documents

To access the *River Plan / South Reach* documents, please visit the project website at <u>www.portland.gov/bps/river-plan/south-reach</u>. If you are unable to access these documents, please contact Jeff Caudill at the Bureau of Planning and Sustainability at 503-823-4572 or email bpsriverplan@portlandoregon.gov.

How can I participate?

- 1. Watch the public hearing (live stream and recorded). Access City Council's videos: portlandoregon.gov/video
- 2. Submit written testimony. Because this meeting will be held virtually, we strongly encourage electronic written testimony. Written testimony must be received by the time of the hearing and must include your name and address.

Use the Map App:	Use U.S. Mail:
<u>portlandmaps.com/bps/mapapp</u>	City Council
Click on "River Plan/South Reach" then click the "Testify"	River Plan/South Reach Testimony
button.	1221 SW Fourth Avenue, Room 130
Testifying in the Map App is as easy as sending an email.	Portland, OR 97204

3. Testify at the City Council hearing. The hearing, on November 4, 2020 at 2 p.m., will be held virtually. You can use a computer, mobile device or telephone to testify during the hearing. To testify during the hearing, please register at the following link: www.portland.gov/bps/river-plan/south-reach. After registering, you will receive a confirmation email containing information about joining the virtual hearing. The deadline to sign up for the November 4, 2020, Council hearing is Tuesday, November 3, 2020, at 4 p.m. Individuals have three minutes to testify unless stated otherwise at the hearing. Email the Council Clerk at cctestimony@portlandoregon.gov with questions.

For more information

The Bureau of Planning and Sustainability is committed to providing meaningful access. For accommodations, modifications, translation, interpretation or other services, please contact at 503-823-7700 or use the City's TTY at 503-823-6868, or Oregon Relay Service at 711. 翻译或传译 Traducere sau Interpretare Chuyển Ngữ hoặc Phiên Dịch Письменный или устный перевод Traducción o interpretación ການແປພາສາ ຫຼື ການອະທິບາຍ Письмовий або усний переклад | 翻訳または通訳 الترجمة التحريرية أو الشفيية Turjumida ama Fasiraadda www.portland.gov/bps/translation-interpretation-and-accommodation Bureau of Planning and Sustainability www.portland.gov/bps Practical Solutions U.S. POSTAGE ≫ PITNEY BOWES City of Portland, Oregon **Bureau of Planning and Sustainability** ZIP 97204 \$ 000.3 1900 SW 4th Avenue, Suite 7100 02 1智 Portland, Oregon 97201-5380 P514 0001392854 OCT. 09. 2020 **RIVER PLAN / SOUTH REACH RETURN SERVICE REQUESTED** DON ZABUDSKY 760 SW 9TH AVE PORTIAND OF 97205 BIXTE 971 DE 1260 8010/14/20 RETURN TO SENDER INSUFFICIENT ADDRESS UNABLE TO FORWARD *1579-00017-14-25 ΙA 8C: 97201538075 **RIVER PLAN / SOUTH REACH** Portland City Council Hearing November 4, 2020 at 2 p.m. Due the COVID-19 pandemic, this City Council meeting is being held virtually.

Watch City Council sessions live: portlandoregon.gov/video

Why am I receiving this notice?

You are receiving this notice because you responded in writing to the matter, testified at a previous related hearing, or have requested notice of this hearing.

What is this project about?

This project is an update to the *Willamette Greenway Plan* (1987) for an area along the Willamette River generally south of the Ross Island Bridge to the Portland city limits and the Riverdale/Dunthorpe neighborhood of unincorporated Multnomah County. This 20-year plan includes a future vision, policies, objectives and recommendations, including: Comprehensive Plan policy and map amendments, Zoning Map and Zoning Code changes, and an action plan. The plan also contains Scenic Resources and Natural Resources protection plans to support plan direction.

How can I review this proposal?

The River Plan/South Reach Recommended Draft includes the following:

- Volume 1: Policies, Objectives and Recommendations
- Volume 2: Scenic Resources Protection Plan
- Volume 3: Natural Resources Protection Plan
- Volume 4: Background Documents

To access the *River Plan / South Reach* documents, please visit the project website at <u>www.portland.gov/bps/river-plan/south-reach</u>. If you are unable to access these documents, please contact Jeff Caudill at the Bureau of Planning and Sustainability at 503-823-4572 or email bpsriverplan@portlandoregon.gov.

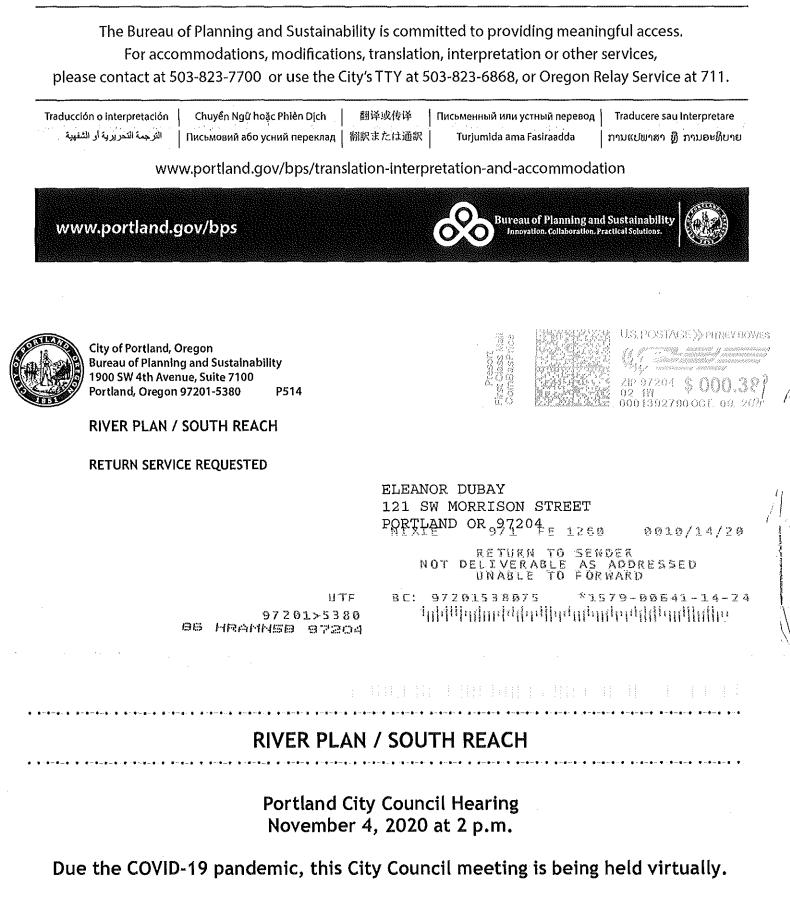
How can I participate?

- 1. Watch the public hearing (live stream and recorded). Access City Council's videos: portlandoregon.gov/video
- 2. Submit written testimony. Because this meeting will be held virtually, we strongly encourage electronic written testimony. Written testimony must be received by the time of the hearing and must include your name and address.

Use the Map App:	Use U.S. Mail:
portlandmaps.com/bps/mapapp	City Council
Click on "River Plan/South Reach" then click the "Testify"	River Plan/South Reach Testimony
button.	1221 SW Fourth Avenue, Room 130
Testifying in the Map App is as easy as sending an email.	Portland, OR 97204

3. Testify at the City Council hearing. The hearing, on November 4, 2020 at 2 p.m., will be held virtually. You can use a computer, mobile device or telephone to testify during the hearing. To testify during the hearing, please register at the following link: www.portland.gov/bps/river-plan/south-reach. After registering, you will receive a confirmation email containing information about joining the virtual hearing. The deadline to sign up for the November 4, 2020, Council hearing is Tuesday, November 3, 2020, at 4 p.m. Individuals have three minutes to testify unless stated otherwise at the hearing. Email the Council Clerk at ccestimony@portlandoregon.gov with questions.

For more information



Watch City Council sessions live: portlandoregon.gov/video

Why am I receiving this notice?

You are receiving this notice because you responded in writing to the matter, testified at a previous related hearing, or have requested notice of this hearing.

What is this project about?

This project is an update to the *Willamette Greenway Plan* (1987) for an area along the Willamette River generally south of the Ross Island Bridge to the Portland city limits and the Riverdale/Dunthorpe neighborhood of unincorporated Multnomah County. This 20-year plan includes a future vision, policies, objectives and recommendations, including: Comprehensive Plan policy and map amendments, Zoning Map and Zoning Code changes, and an action plan. The plan also contains Scenic Resources and Natural Resources protection plans to support plan direction.

How can I review this proposal?

The River Plan/South Reach Recommended Draft includes the following:

- Volume 1: Policies, Objectives and Recommendations
- Volume 2: Scenic Resources Protection Plan
- Volume 3: Natural Resources Protection Plan
- Volume 4: Background Documents

To access the *River Plan / South Reach* documents, please visit the project website at <u>www.portland.gov/bps/river-plan/south-reach</u>. If you are unable to access these documents, please contact Jeff Caudill at the Bureau of Planning and Sustainability at 503-823-4572 or email bpsriverplan@portlandoregon.gov.

How can I participate?

- 1. Watch the public hearing (live stream and recorded). Access City Council's videos: portlandoregon.gov/video
- 2. Submit written testimony. Because this meeting will be held virtually, we strongly encourage electronic written testimony. Written testimony must be received by the time of the hearing and must include your name and address.

Use the Map App:	Use U.S. Mail:
<u>portlandmaps.com/bps/mapapp</u>	City Council
Click on "River Plan/South Reach" then click the "Testify"	River Plan/South Reach Testimony
button.	1221 SW Fourth Avenue, Room 130
Testifying in the Map App is as easy as sending an email.	Portland, OR 97204

3. Testify at the City Council hearing. The hearing, on November 4, 2020 at 2 p.m., will be held virtually. You can use a computer, mobile device or telephone to testify during the hearing. To testify during the hearing, please register at the following link: www.portland.gov/bps/river-plan/south-reach. After registering, you will receive a confirmation email containing information about joining the virtual hearing. The deadline to sign up for the November 4, 2020, Council hearing is Tuesday, November 3, 2020, at 4 p.m. Individuals have three minutes to testify unless stated otherwise at the hearing. Email the Council Clerk at ccestimony@portlandoregon.gov with questions.

For more information

The Bureau of Planning and Sustainability is committed to providing meaningful access. For accommodations, modifications, translation, interpretation or other services, please contact at 503-823-7700 or use the City's TTY at 503-823-6868, or Oregon Relay Service at 711. 翻译或传译 Письменный или устный перевод Traducere sau Interpretare Chuyển Ngữ hoặc Phiên Dịch Traducción o interpretación Письмовий або усний переклад | 翻訳または通訳 ການແປພາສາ ຫຼື ການອະທິບາຍ الترجمة التحريرية أو الشفهية Turjumida ama Fasiraadda www.portland.gov/bps/translation-interpretation-and-accommodation **Bureau of Planning and Sustainability** www.portland.gov/bps ation, Collaboration, Practical Solutions U.S. POSTAGE >> PITNEY BOWES City of Portland, Oregon **Bureau of Planning and Sustainability** 1900 SW 4th Avenue, Suite 7100 97204 \$ 000 督 Portland, Oregon 97201-5380 P514 0001392790 OCT. 09. 2020 **RIVER PLAN / SOUTH REACH RETURN SERVICE REQUESTED** KAITLIN LOVELL 888 SW FIFTH AVE PORTLAND OF 971 FE 1260 0010/14/20 RETURN TO SENDER NOT DELIVERABLE AS ADDRESSED UNABLE TO FORWARD *1579-00612-14-24 BC: 97201538075 UTF UFK1: 9333189925 97201>5380 **RIVER PLAN / SOUTH REACH** Portland City Council Hearing November 4, 2020 at 2 p.m. Due the COVID-19 pandemic, this City Council meeting is being held virtually.

Watch City Council sessions live: portlandoregon.gov/video

Why am I receiving this notice?

You are receiving this notice because you responded in writing to the matter, testified at a previous related hearing, or have requested notice of this hearing.

What is this project about?

This project is an update to the *Willamette Greenway Plan* (1987) for an area along the Willamette River generally south of the Ross Island Bridge to the Portland city limits and the Riverdale/Dunthorpe neighborhood of unincorporated Multnomah County. This 20-year plan includes a future vision, policies, objectives and recommendations, including: Comprehensive Plan policy and map amendments, Zoning Map and Zoning Code changes, and an action plan. The plan also contains Scenic Resources and Natural Resources protection plans to support plan direction.

How can I review this proposal?

The River Plan/South Reach Recommended Draft includes the following:

- Volume 1: Policies, Objectives and Recommendations
- Volume 2: Scenic Resources Protection Plan
- Volume 3: Natural Resources Protection Plan
- Volume 4: Background Documents

To access the *River Plan / South Reach* documents, please visit the project website at <u>www.portland.gov/bps/river-plan/south-reach</u>. If you are unable to access these documents, please contact Jeff Caudill at the Bureau of Planning and Sustainability at 503-823-4572 or email bpsriverplan@portlandoregon.gov.

How can I participate?

- 1. Watch the public hearing (live stream and recorded). Access City Council's videos: portlandoregon.gov/video
- 2. Submit written testimony. Because this meeting will be held virtually, we strongly encourage electronic written testimony. Written testimony must be received by the time of the hearing and must include your name and address.

Use the Map App:	Use U.S. Mail:
portlandmaps.com/bps/mapapp	City Council
Click on "River Plan/South Reach" then click the "Testify"	River Plan/South Reach Testimony
button.	1221 SW Fourth Avenue, Room 130
Testifying in the Map App is as easy as sending an email.	Portland, OR 97204

3. Testify at the City Council hearing. The hearing, on November 4, 2020 at 2 p.m., will be held virtually. You can use a computer, mobile device or telephone to testify during the hearing. To testify during the hearing, please register at the following link: www.portland.gov/bps/river-plan/south-reach. After registering, you will receive a confirmation email containing information about joining the virtual hearing. The deadline to sign up for the November 4, 2020, Council hearing is Tuesday, November 3, 2020, at 4 p.m. Individuals have three minutes to testify unless stated otherwise at the hearing. Email the Council Clerk at ccestimony@portlandoregon.gov with questions.

For more information

The Bureau of Planning and Sustainability is committed to providing meaningful access. For accommodations, modifications, translation, interpretation or other services, please contact at 503-823-7700 or use the City's TTY at 503-823-6868, or Oregon Relay Service at 711. 翻译或传译 Письменный или устный перевод Chuyển Ngữ hoặc Phiên Dịch Traducere sau Interpretare Traducción o interpretación Письмовий або усний переклад | 翻訳または通訳 | Turjumida ama Fasiraadda ການແປພາສາ ຫຼື ການອະທິບາຍ الترجمة التحريرية أو الشفهية www.portland.gov/bps/translation-interpretation-and-accommodation Bureau of Planning and Sustainability www.portland.gov/bps U.S. POSTAGE 🏷 PITNEY BOWES City of Portland, Oregon Bureau of Planning and Sustainability 1900 SW 4th Avenue, Suite 7100 212.97.204 \$ 000.38⁴ Portland, Oregon 97201-5380 P514 - 175 0001392790 OCT. 09. 2020 **RIVER PLAN / SOUTH REACH RETURN SERVICE REQUESTED** STEVEN ZWIERZYNSKI 121 SW MORRISON PORTLAND OR 97204 NIXIE 971 FE 1260 0010/14/20 RETURN TO SENDER NOT DELIVERABLE AS ADDRESSED UNABLE TO FORWARD BC: 97201538075 *1579-00540-14-24 UFK1: 9333189925 HTF 97201>5380 PHP-HRAMNSB 97204 **RIVER PLAN / SOUTH REACH Portland City Council Hearing** November 4, 2020 at 2 p.m. Due the COVID-19 pandemic, this City Council meeting is being held virtually.

Watch City Council sessions live: <u>portlandoregon.gov/video</u>

Why am I receiving this notice?

You are receiving this notice because you responded in writing to the matter, testified at a previous related hearing, or have requested notice of this hearing.

What is this project about?

This project is an update to the *Willamette Greenway Plan* (1987) for an area along the Willamette River generally south of the Ross Island Bridge to the Portland city limits and the Riverdale/Dunthorpe neighborhood of unincorporated Multnomah County. This 20-year plan includes a future vision, policies, objectives and recommendations, including: Comprehensive Plan policy and map amendments, Zoning Map and Zoning Code changes, and an action plan. The plan also contains Scenic Resources and Natural Resources protection plans to support plan direction.

How can I review this proposal?

The River Plan/South Reach Recommended Draft includes the following:

- Volume 1: Policies, Objectives and Recommendations
- Volume 2: Scenic Resources Protection Plan
- Volume 3: Natural Resources Protection Plan
- Volume 4: Background Documents

To access the *River Plan / South Reach* documents, please visit the project website at <u>www.portland.gov/bps/river-plan/south-reach</u>. If you are unable to access these documents, please contact Jeff Caudill at the Bureau of Planning and Sustainability at 503-823-4572 or email bpsriverplan@portlandoregon.gov.

How can I participate?

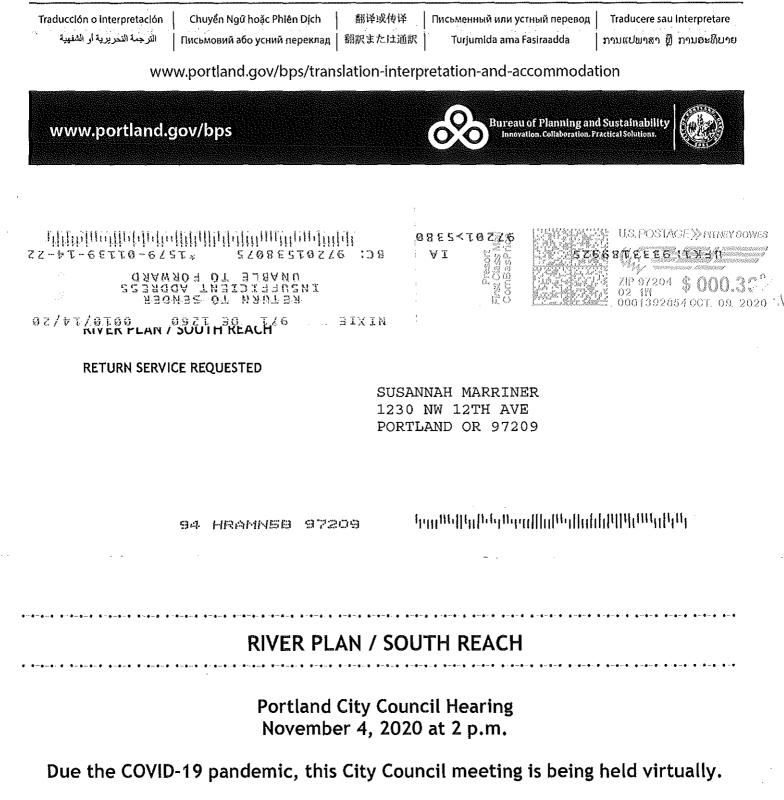
- 1. Watch the public hearing (live stream and recorded). Access City Council's videos: portlandoregon.gov/video
- 2. Submit written testimony. Because this meeting will be held virtually, we strongly encourage electronic written testimony. Written testimony must be received by the time of the hearing and must include your name and address.

Use the Map App:	Use U.S. Mail:
<u>portlandmaps.com/bps/mapapp</u>	City Council
Click on "River Plan/South Reach" then click the "Testify"	River Plan/South Reach Testimony
button.	1221 SW Fourth Avenue, Room 130
Testifying in the Map App is as easy as sending an email.	Portland, OR 97204

3. Testify at the City Council hearing. The hearing, on November 4, 2020 at 2 p.m., will be held virtually. You can use a computer, mobile device or telephone to testify during the hearing. To testify during the hearing, please register at the following link: www.portland.gov/bps/river-plan/south-reach. After registering, you will receive a confirmation email containing information about joining the virtual hearing. The deadline to sign up for the November 4, 2020, Council hearing is Tuesday, November 3, 2020, at 4 p.m. Individuals have three minutes to testify unless stated otherwise at the hearing. Email the Council Clerk at ccestimony@portlandoregon.gov with questions.

For more information

The Bureau of Planning and Sustainability is committed to providing meaningful access. For accommodations, modifications, translation, interpretation or other services, please contact at 503-823-7700 or use the City's TTY at 503-823-6868, or Oregon Relay Service at 711.



Watch City Council sessions live: portlandoregon.gov/video

Why am I receiving this notice?

You are receiving this notice because you responded in writing to the matter, testified at a previous related hearing, or have requested notice of this hearing.

What is this project about?

This project is an update to the *Willamette Greenway Plan* (1987) for an area along the Willamette River generally south of the Ross Island Bridge to the Portland city limits and the Riverdale/Dunthorpe neighborhood of unincorporated Multnomah County. This 20-year plan includes a future vision, policies, objectives and recommendations, including: Comprehensive Plan policy and map amendments, Zoning Map and Zoning Code changes, and an action plan. The plan also contains Scenic Resources and Natural Resources protection plans to support plan direction.

How can I review this proposal?

The River Plan/South Reach Recommended Draft includes the following:

- Volume 1: Policies, Objectives and Recommendations
- Volume 2: Scenic Resources Protection Plan
- Volume 3: Natural Resources Protection Plan
- Volume 4: Background Documents

To access the *River Plan / South Reach* documents, please visit the project website at <u>www.portland.gov/bps/river-plan/south-reach</u>. If you are unable to access these documents, please contact Jeff Caudill at the Bureau of Planning and Sustainability at 503-823-4572 or email bpsriverplan@portlandoregon.gov.

How can I participate?

- 1. Watch the public hearing (live stream and recorded). Access City Council's videos: portlandoregon.gov/video
- 2. Submit written testimony. Because this meeting will be held virtually, we strongly encourage electronic written testimony. Written testimony must be received by the time of the hearing and must include your name and address.

Use the Map App:	Use U.S. Mail:
<u>portlandmaps.com/bps/mapapp</u>	City Council
Click on "River Plan/South Reach" then click the "Testify"	River Plan/South Reach Testimony
button.	1221 SW Fourth Avenue, Room 130
Testifying in the Map App is as easy as sending an email.	Portland, OR 97204

3. Testify at the City Council hearing. The hearing, on November 4, 2020 at 2 p.m., will be held virtually. You can use a computer, mobile device or telephone to testify during the hearing. To testify during the hearing, please register at the following link: www.portland.gov/bps/river-plan/south-reach. After registering, you will receive a confirmation email containing information about joining the virtual hearing. The deadline to sign up for the November 4, 2020, Council hearing is Tuesday, November 3, 2020, at 4 p.m. Individuals have three minutes to testify unless stated otherwise at the hearing. Email the Council Clerk at ccestimony@portlandoregon.gov with questions.

For more information

The Bureau of Planning and Sustainability is committed to providing meaningful access. For accommodations, modifications, translation, interpretation or other services, please contact at 503-823-7700 or use the City's TTY at 503-823-6868, or Oregon Relay Service at 711. 翻译或传译 Traducción o interpretación Chuyển Ngữ hoặc Phiên Dịch Письменный или устный перевод Traducere sau Interpretare الترجمة التحريرية أو الشفهية Письмовий або усний переклад | 翻訳または通訳 Turiumida ama Fasiraadda ການແປພາສາ ຫຼື ການອະທິບາຍ www.portland.gov/bps/translation-interpretation-and-accommodation Bureau of Planning and Sustainability www.portland.gov/bps U.S. POSTAGE >> PHINEY BOWES City of Portland, Oregon **Bureau of Planning and Sustainability** 1900 SW 4th Avenue, Suite 7100 ZP 97204 \$ 000.3 1001 MI 80 Portland, Oregon 97201-5380 P514 0001392790 OCT. 09. 2020 **RIVER PLAN / SOUTH REACH RETURN SERVICE REQUESTED** JUSTIN FISHER 70 NW COUCH STREET PORTIAND OR 97209 NIXIE 971 DE 1260 0010/14/20 RETURN TO SENDER INSUFFICIENT ADDRESS UNABLE TO FORWARD BC: 97201538075 *1579-11835-14-21 ΤA **RIVER PLAN / SOUTH REACH** Portland City Council Hearing November 4, 2020 at 2 p.m. Due the COVID-19 pandemic, this City Council meeting is being held virtually. Watch City Council sessions live: portlandoregon.gov/video

Why am I receiving this notice?

You are receiving this notice because you responded in writing to the matter, testified at a previous related hearing, or have requested notice of this hearing.

What is this project about?

This project is an update to the *Willamette Greenway Plan* (1987) for an area along the Willamette River generally south of the Ross Island Bridge to the Portland city limits and the Riverdale/Dunthorpe neighborhood of unincorporated Multnomah County. This 20-year plan includes a future vision, policies, objectives and recommendations, including: Comprehensive Plan policy and map amendments, Zoning Map and Zoning Code changes, and an action plan. The plan also contains Scenic Resources and Natural Resources protection plans to support plan direction.

How can I review this proposal?

The River Plan/South Reach Recommended Draft includes the following:

- Volume 1: Policies, Objectives and Recommendations
- Volume 2: Scenic Resources Protection Plan
- Volume 3: Natural Resources Protection Plan
- Volume 4: Background Documents

To access the *River Plan / South Reach* documents, please visit the project website at <u>www.portland.gov/bps/river-plan/south-reach</u>. If you are unable to access these documents, please contact Jeff Caudill at the Bureau of Planning and Sustainability at 503-823-4572 or email bpsriverplan@portlandoregon.gov.

How can I participate?

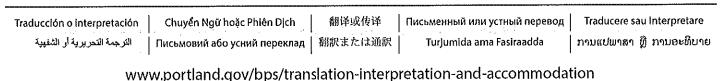
- 1. Watch the public hearing (live stream and recorded). Access City Council's videos: portlandoregon.gov/video
- 2. Submit written testimony. Because this meeting will be held virtually, we strongly encourage electronic written testimony. Written testimony must be received by the time of the hearing and must include your name and address.

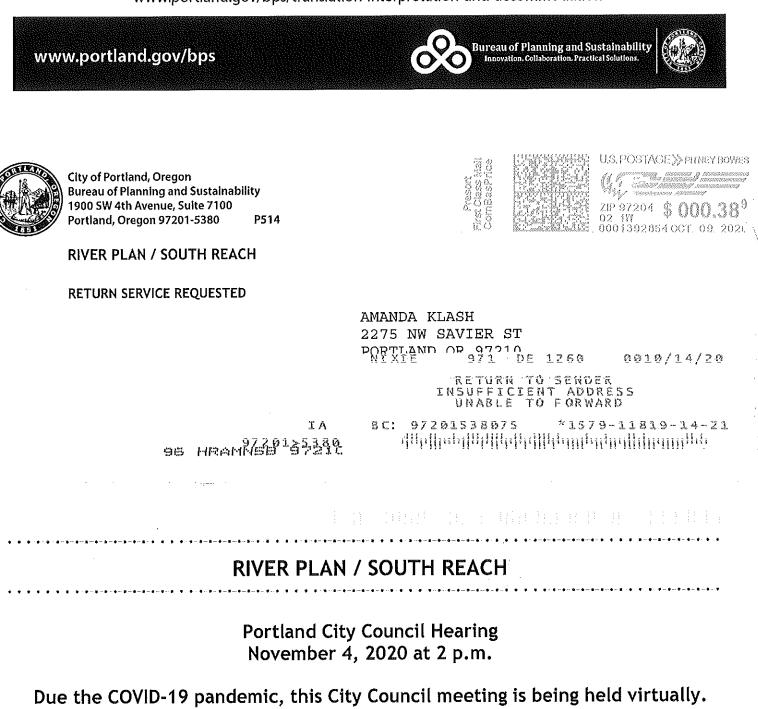
Use the Map App:	Use U.S. Mail:
<u>portlandmaps.com/bps/mapapp</u>	City Council
Click on "River Plan/South Reach" then click the "Testify"	River Plan/South Reach Testimony
button.	1221 SW Fourth Avenue, Room 130
Testifying in the Map App is as easy as sending an email.	Portland, OR 97204

3. Testify at the City Council hearing. The hearing, on November 4, 2020 at 2 p.m., will be held virtually. You can use a computer, mobile device or telephone to testify during the hearing. To testify during the hearing, please register at the following link: www.portland.gov/bps/river-plan/south-reach. After registering, you will receive a confirmation email containing information about joining the virtual hearing. The deadline to sign up for the November 4, 2020, Council hearing is Tuesday, November 3, 2020, at 4 p.m. Individuals have three minutes to testify unless stated otherwise at the hearing. Email the Council Clerk at ccestimony@portlandoregon.gov with questions.

For more information

The Bureau of Planning and Sustainability is committed to providing meaningful access. For accommodations, modifications, translation, interpretation or other services, please contact at 503-823-7700 or use the City's TTY at 503-823-6868, or Oregon Relay Service at 711.





Watch City Council sessions live: portlandoregon.gov/video

Why am I receiving this notice?

You are receiving this notice because you responded in writing to the matter, testified at a previous related hearing, or have requested notice of this hearing.

What is this project about?

This project is an update to the *Willamette Greenway Plan* (1987) for an area along the Willamette River generally south of the Ross Island Bridge to the Portland city limits and the Riverdale/Dunthorpe neighborhood of unincorporated Multnomah County. This 20-year plan includes a future vision, policies, objectives and recommendations, including: Comprehensive Plan policy and map amendments, Zoning Map and Zoning Code changes, and an action plan. The plan also contains Scenic Resources and Natural Resources protection plans to support plan direction.

How can I review this proposal?

The River Plan/South Reach Recommended Draft includes the following:

- Volume 1: Policies, Objectives and Recommendations
- Volume 2: Scenic Resources Protection Plan
- Volume 3: Natural Resources Protection Plan
- Volume 4: Background Documents

To access the *River Plan / South Reach* documents, please visit the project website at <u>www.portland.gov/bps/river-plan/south-reach</u>. If you are unable to access these documents, please contact Jeff Caudill at the Bureau of Planning and Sustainability at 503-823-4572 or email bpsriverplan@portlandoregon.gov.

How can I participate?


- 1. Watch the public hearing (live stream and recorded). Access City Council's videos: portlandoregon.gov/video
- 2. Submit written testimony. Because this meeting will be held virtually, we strongly encourage electronic written testimony. Written testimony must be received by the time of the hearing and must include your name and address.

Use the Map App:	Use U.S. Mail:
portlandmaps.com/bps/mapapp	City Council
Click on "River Plan/South Reach" then click the "Testify"	River Plan/South Reach Testimony
button.	1221 SW Fourth Avenue, Room 130
Testifying in the Map App is as easy as sending an email.	Portland, OR 97204

3. Testify at the City Council hearing. The hearing, on November 4, 2020 at 2 p.m., will be held virtually. You can use a computer, mobile device or telephone to testify during the hearing. To testify during the hearing, please register at the following link: www.portland.gov/bps/river-plan/south-reach. After registering, you will receive a confirmation email containing information about joining the virtual hearing. The deadline to sign up for the November 4, 2020, Council hearing is Tuesday, November 3, 2020, at 4 p.m. Individuals have three minutes to testify unless stated otherwise at the hearing. Email the Council Clerk at ccestimony@portlandoregon.gov with questions.

For more information

The Bureau of Planning and Sustainability is committed to providing meaningful access. For accommodations, modifications, translation, interpretation or other services, please contact at 503-823-7700 or use the City's TTY at 503-823-6868, or Oregon Relay Service at 711.



Due the COVID-19 pandemic, this City Council meeting is being held virtually.

Watch City Council sessions live: portlandoregon.gov/video

Why am I receiving this notice?

You are receiving this notice because you responded in writing to the matter, testified at a previous related hearing, or have requested notice of this hearing.

What is this project about?

This project is an update to the *Willamette Greenway Plan* (1987) for an area along the Willamette River generally south of the Ross Island Bridge to the Portland city limits and the Riverdale/Dunthorpe neighborhood of unincorporated Multnomah County. This 20-year plan includes a future vision, policies, objectives and recommendations, including: Comprehensive Plan policy and map amendments, Zoning Map and Zoning Code changes, and an action plan. The plan also contains Scenic Resources and Natural Resources protection plans to support plan direction.

How can I review this proposal?

The River Plan/South Reach Recommended Draft includes the following:

- Volume 1: Policies, Objectives and Recommendations
- Volume 2: Scenic Resources Protection Plan
- Volume 3: Natural Resources Protection Plan
- Volume 4: Background Documents

To access the *River Plan / South Reach* documents, please visit the project website at <u>www.portland.gov/bps/river-plan/south-reach</u>. If you are unable to access these documents, please contact Jeff Caudill at the Bureau of Planning and Sustainability at 503-823-4572 or email bpsriverplan@portlandoregon.gov.

How can I participate?

- 1. Watch the public hearing (live stream and recorded). Access City Council's videos: portlandoregon.gov/video
- 2. Submit written testimony. Because this meeting will be held virtually, we strongly encourage electronic written testimony. Written testimony must be received by the time of the hearing and must include your name and address.

Use the Map App:	Use U.S. Mail:
<u>portlandmaps.com/bps/mapapp</u>	City Council
Click on "River Plan/South Reach" then click the "Testify"	River Plan/South Reach Testimony
button.	1221 SW Fourth Avenue, Room 130
Testifying in the Map App is as easy as sending an email.	Portland, OR 97204

3. Testify at the City Council hearing. The hearing, on November 4, 2020 at 2 p.m., will be held virtually. You can use a computer, mobile device or telephone to testify during the hearing. To testify during the hearing, please register at the following link: www.portland.gov/bps/river-plan/south-reach. After registering, you will receive a confirmation email containing information about joining the virtual hearing. The deadline to sign up for the November 4, 2020, Council hearing is Tuesday, November 3, 2020, at 4 p.m. Individuals have three minutes to testify unless stated otherwise at the hearing. Email the Council Clerk at ccestimony@portlandoregon.gov with questions.

For more information

The Bureau of Planning and Sustainability is committed to providing meaningful access. For accommodations, modifications, translation, interpretation or other services, please contact at 503-823-7700 or use the City's TTY at 503-823-6868, or Oregon Relay Service at 711. Traducere sau Interpretare 翻译或传译 Письменный или устный перевод Chuyển Ngữ hoặc Phiên Dịch Traducción o interpretación Письмовий або усний переклад | 翻訳または通訳 ການແປພາສາ ຫຼື ການອະທິບາຍ Turjumida ama Fasiraadda الترجمة النحريرية أو الشفهية www.portland.gov/bps/translation-interpretation-and-accommodation Bureau of Planning and Sustainability www.portland.gov/bps Innovation, Collaboration, Practical Solutions U.S. POSTAGE >> PITNEY BOWES City of Portland, Oregon Bureau of Planning and Sustainability ZIP 97204 \$ 000 1900 SW 4th Avenue, Suite 7100 02 111 Portland, Oregon 97201-5380 P514 0001392790 OCT. 09. 2020 **RIVER PLAN / SOUTH REACH** RETURN SERVICE REQUESTED JILLIAN DETWEILLER 618 NW GILSAN ST BOBLITO UN 33150 DE 1560 0010/14/20 RETURN TO SENDER INSUFFICIENT ADDRESS UNABLE TO FORWARD *1579-11751-14-21 BC: 97201538075 ΙÁ 94 HRANGEB1 3728. **RIVER PLAN / SOUTH REACH** Portland City Council Hearing November 4, 2020 at 2 p.m. Due the COVID-19 pandemic, this City Council meeting is being held virtually. Watch City Council sessions live: portlandoregon.gov/video

Why am I receiving this notice?

You are receiving this notice because you responded in writing to the matter, testified at a previous related hearing, or have requested notice of this hearing.

What is this project about?

This project is an update to the *Willamette Greenway Plan* (1987) for an area along the Willamette River generally south of the Ross Island Bridge to the Portland city limits and the Riverdale/Dunthorpe neighborhood of unincorporated Multnomah County. This 20-year plan includes a future vision, policies, objectives and recommendations, including: Comprehensive Plan policy and map amendments, Zoning Map and Zoning Code changes, and an action plan. The plan also contains Scenic Resources and Natural Resources protection plans to support plan direction.

How can I review this proposal?

The River Plan/South Reach Recommended Draft includes the following:

- Volume 1: Policies, Objectives and Recommendations
- Volume 2: Scenic Resources Protection Plan
- Volume 3: Natural Resources Protection Plan
- Volume 4: Background Documents

To access the *River Plan / South Reach* documents, please visit the project website at <u>www.portland.gov/bps/river-plan/south-reach</u>. If you are unable to access these documents, please contact Jeff Caudill at the Bureau of Planning and Sustainability at 503-823-4572 or email bpsriverplan@portlandoregon.gov.

How can I participate?

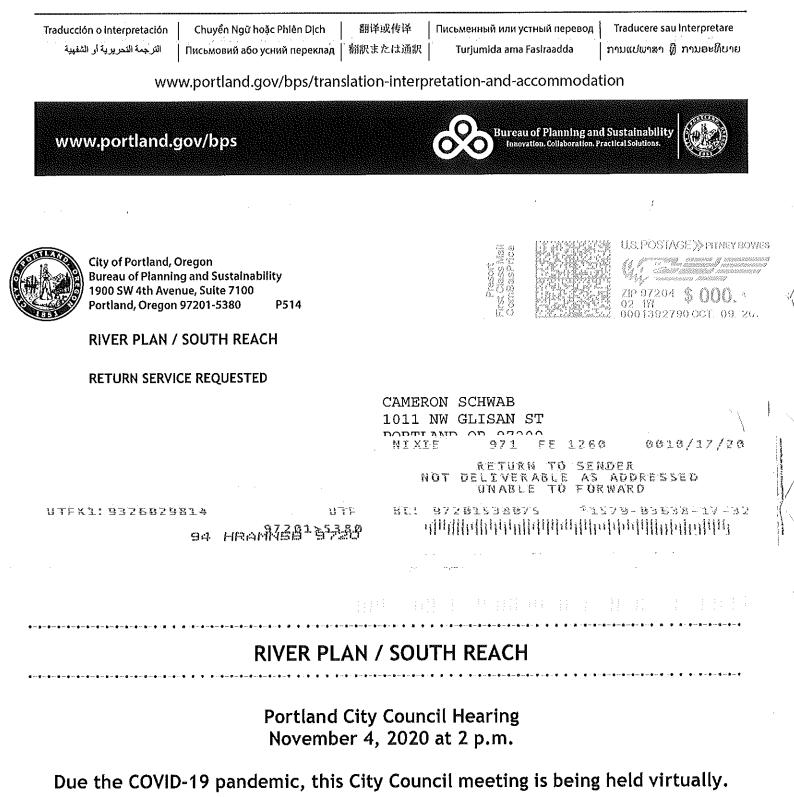
- 1. Watch the public hearing (live stream and recorded). Access City Council's videos: portlandoregon.gov/video
- 2. Submit written testimony. Because this meeting will be held virtually, we strongly encourage electronic written testimony. Written testimony must be received by the time of the hearing and must include your name and address.

Use the Map App:	Use U.S. Mail:
<u>portlandmaps.com/bps/mapapp</u>	City Council
Click on "River Plan/South Reach" then click the "Testify"	River Plan/South Reach Testimony
button.	1221 SW Fourth Avenue, Room 130
Testifying in the Map App is as easy as sending an email.	Portland, OR 97204

3. Testify at the City Council hearing. The hearing, on November 4, 2020 at 2 p.m., will be held virtually. You can use a computer, mobile device or telephone to testify during the hearing. To testify during the hearing, please register at the following link: www.portland.gov/bps/river-plan/south-reach. After registering, you will receive a confirmation email containing information about joining the virtual hearing. The deadline to sign up for the November 4, 2020, Council hearing is Tuesday, November 3, 2020, at 4 p.m. Individuals have three minutes to testify unless stated otherwise at the hearing. Email the Council Clerk at cctestimony@portlandoregon.gov with questions.

For more information

The Bureau of Planning and Sustainability is committed to providing meaningful access. For accommodations, modifications, translation, interpretation or other services, please contact at 503-823-7700 or use the City's TTY at 503-823-6868, or Oregon Relay Service at 711.



Watch City Council sessions live: portlandoregon.gov/video

Why am I receiving this notice?

You are receiving this notice because you responded in writing to the matter, testified at a previous related hearing, or have requested notice of this hearing.

What is this project about?

This project is an update to the *Willamette Greenway Plan* (1987) for an area along the Willamette River generally south of the Ross Island Bridge to the Portland city limits and the Riverdale/Dunthorpe neighborhood of unincorporated Multnomah County. This 20-year plan includes a future vision, policies, objectives and recommendations, including: Comprehensive Plan policy and map amendments, Zoning Map and Zoning Code changes, and an action plan. The plan also contains Scenic Resources and Natural Resources protection plans to support plan direction.

How can I review this proposal?

The River Plan/South Reach Recommended Draft includes the following:

- Volume 1: Policies, Objectives and Recommendations
- Volume 2: Scenic Resources Protection Plan
- Volume 3: Natural Resources Protection Plan
- Volume 4: Background Documents

To access the *River Plan / South Reach* documents, please visit the project website at <u>www.portland.gov/bps/river-plan/south-reach</u>. If you are unable to access these documents, please contact Jeff Caudill at the Bureau of Planning and Sustainability at 503-823-4572 or email bpsriverplan@portlandoregon.gov.

How can I participate?

- 1. Watch the public hearing (live stream and recorded). Access City Council's videos: portlandoregon.gov/video
- 2. Submit written testimony. Because this meeting will be held virtually, we strongly encourage electronic written testimony. Written testimony must be received by the time of the hearing and must include your name and address.

Use the Map App:	Use U.S. Mail:
button.	City Council River Plan/South Reach Testimony 1221 SW Fourth Avenue, Room 130 Portland, OR 97204

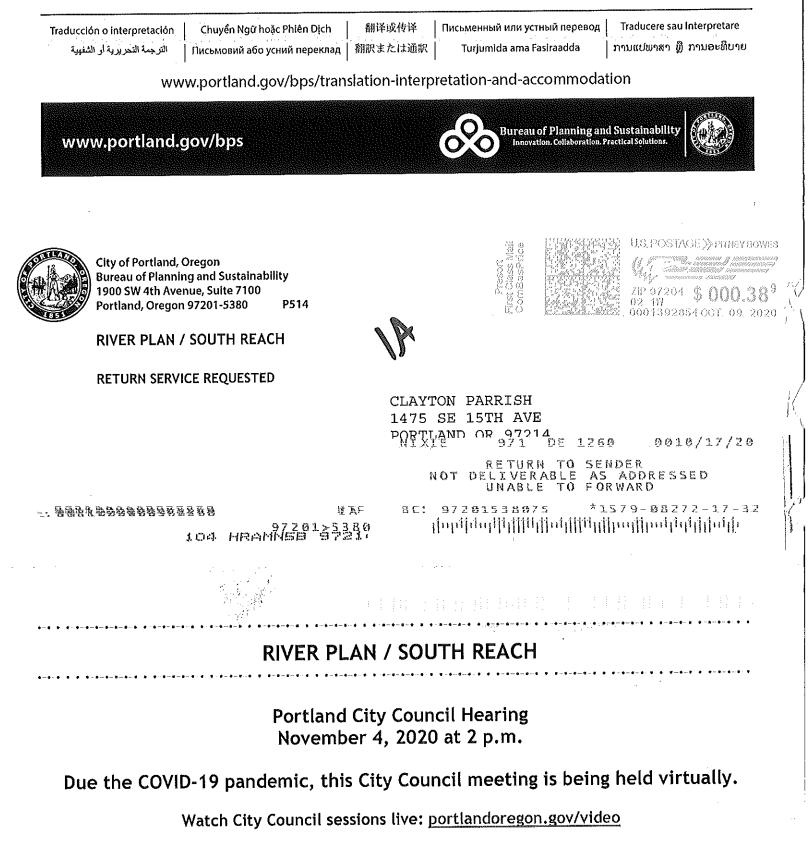
3. Testify at the City Council hearing. The hearing, on November 4, 2020 at 2 p.m., will be held virtually. You can use a computer, mobile device or telephone to testify during the hearing. To testify during the hearing, please register at the following link: www.portland.gov/bps/river-plan/south-reach. After registering, you will receive a confirmation email containing information about joining the virtual hearing. The deadline to sign up for the November 4, 2020, Council hearing is Tuesday, November 3, 2020, at 4 p.m. Individuals have three minutes to testify unless stated otherwise at the hearing. Email the Council Clerk at cctestimony@portlandoregon.gov with questions.

For more information

Contact Jeff Caudill of the Bureau of Planning and Sustainability at 503-823-4572 or via email at bpsriverplan@portlandoregon.gov or visit the project website: www.portlan@portlandoregon.gov or visit the project website: www.portlan@portlandoregon.gov or visit the project website: www.portland.gov/bps/river-plan/south-reach.

 $i_{1} \langle$

The Bureau of Planning and Sustainability is committed to providing meaningful access. For accommodations, modifications, translation, interpretation or other services, please contact at 503-823-7700 or use the City's TTY at 503-823-6868, or Oregon Relay Service at 711.



Why am I receiving this notice?

You are receiving this notice because you responded in writing to the matter, testified at a previous related hearing, or have requested notice of this hearing.

What is this project about?

This project is an update to the *Willamette Greenway Plan* (1987) for an area along the Willamette River generally south of the Ross Island Bridge to the Portland city limits and the Riverdale/Dunthorpe neighborhood of unincorporated Multnomah County. This 20-year plan includes a future vision, policies, objectives and recommendations, including: Comprehensive Plan policy and map amendments, Zoning Map and Zoning Code changes, and an action plan. The plan also contains Scenic Resources and Natural Resources protection plans to support plan direction.

How can I review this proposal?

The River Plan/South Reach Recommended Draft includes the following:

- Volume 1: Policies, Objectives and Recommendations
- Volume 2: Scenic Resources Protection Plan
- Volume 3: Natural Resources Protection Plan
- Volume 4: Background Documents

To access the *River Plan / South Reach* documents, please visit the project website at <u>www.portland.gov/bps/river-plan/south-reach</u>. If you are unable to access these documents, please contact Jeff Caudill at the Bureau of Planning and Sustainability at 503-823-4572 or email bpsriverplan@portlandoregon.gov.

How can I participate?

- 1. Watch the public hearing (live stream and recorded). Access City Council's videos: portlandoregon.gov/video
- 2. Submit written testimony. Because this meeting will be held virtually, we strongly encourage electronic written testimony. Written testimony must be received by the time of the hearing and must include your name and address.


Use the Map App:	Use U.S. Mail:
<u>portlandmaps.com/bps/mapapp</u>	City Council
Click on "River Plan/South Reach" then click the "Testify"	River Plan/South Reach Testimony
button.	1221 SW Fourth Avenue, Room 130
Testifying in the Map App is as easy as sending an email.	Portland, OR 97204

3. Testify at the City Council hearing. The hearing, on November 4, 2020 at 2 p.m., will be held virtually. You can use a computer, mobile device or telephone to testify during the hearing. To testify during the hearing, please register at the following link: www.portland.gov/bps/river-plan/south-reach. After registering, you will receive a confirmation email containing information about joining the virtual hearing. The deadline to sign up for the November 4, 2020, Council hearing is Tuesday, November 3, 2020, at 4 p.m. Individuals have three minutes to testify unless stated otherwise at the hearing. Email the Council Clerk at ccestimony@portlandoregon.gov with questions.

For more information

Contact Jeff Caudill of the Bureau of Planning and Sustainability at 503-823-4572 or via email at bpsriverplan@portlandoregon.gov or visit the project website: www.portlan@portlandoregon.gov or visit the project website: www.portlan@portlandoregon.gov or visit the project website: www.portland.gov/bps/river-plan/south-reach.

The Bureau of Planning and Sustainability is committed to providing meaningful access. For accommodations, modifications, translation, interpretation or other services, please contact at 503-823-7700 or use the City's TTY at 503-823-6868, or Oregon Relay Service at 711.



Watch City Council sessions live: portlandoregon.gov/video

Why am I receiving this notice?

You are receiving this notice because you responded in writing to the matter, testified at a previous related hearing, or have requested notice of this hearing.

What is this project about?

This project is an update to the *Willamette Greenway Plan* (1987) for an area along the Willamette River generally south of the Ross Island Bridge to the Portland city limits and the Riverdale/Dunthorpe neighborhood of unincorporated Multnomah County. This 20-year plan includes a future vision, policies, objectives and recommendations, including: Comprehensive Plan policy and map amendments, Zoning Map and Zoning Code changes, and an action plan. The plan also contains Scenic Resources and Natural Resources protection plans to support plan direction.

How can I review this proposal?

The River Plan/South Reach Recommended Draft includes the following:

- Volume 1: Policies, Objectives and Recommendations
- Volume 2: Scenic Resources Protection Plan
- Volume 3: Natural Resources Protection Plan
- Volume 4: Background Documents

To access the *River Plan / South Reach* documents, please visit the project website at <u>www.portland.gov/bps/river-plan/south-reach</u>. If you are unable to access these documents, please contact Jeff Caudill at the Bureau of Planning and Sustainability at 503-823-4572 or email bpsriverplan@portlandoregon.gov.

How can I participate?

- 1. Watch the public hearing (live stream and recorded). Access City Council's videos: portlandoregon.gov/video
- 2. Submit written testimony. Because this meeting will be held virtually, we strongly encourage electronic written testimony. Written testimony must be received by the time of the hearing and must include your name and address.

Use the Map App:	Use U.S. Mail:
<u>portlandmaps.com/bps/mapapp</u>	City Council
Click on "River Plan/South Reach" then click the "Testify"	River Plan/South Reach Testimony
button.	1221 SW Fourth Avenue, Room 130
Testifying in the Map App is as easy as sending an email.	Portland, OR 97204

3. Testify at the City Council hearing. The hearing, on November 4, 2020 at 2 p.m., will be held virtually. You can use a computer, mobile device or telephone to testify during the hearing. To testify during the hearing, please register at the following link: www.portland.gov/bps/river-plan/south-reach. After registering, you will receive a confirmation email containing information about joining the virtual hearing. The deadline to sign up for the November 4, 2020, Council hearing is Tuesday, November 3, 2020, at 4 p.m. Individuals have three minutes to testify unless stated otherwise at the hearing. Email the Council Clerk at ccestimony@portlandoregon.gov with questions.

For more information

The Bureau of Planning and Sustainability is committed to providing meaningful access. For accommodations, modifications, translation, interpretation or other services, please contact at 503-823-7700 or use the City's TTY at 503-823-6868, or Oregon Relay Service at 711. Chuyển Ngữ hoặc Phiên Dịch 翻译或传译 Письменный или устный перевод Traducere sau Interpretare Traducción o interpretación Письмовий або усний переклад | 翻訳または通訳 | الترجمة التحريرية أو الشفهية Turjumida ama Fasiraadda ການແປພາສາ ຫຼື ການອະທິບາຍ www.portland.gov/bps/translation-interpretation-and-accommodation **Bureau of Planning and Sustainability** www.portland.gov/bps U.S. POSTAGE >> PHNEY BOWES City of Portland, Oregon **Bureau of Planning and Sustainability** 1900 SW 4th Avenue, Suite 7100 97204 \$ 000.38 Portland, Oregon 97201-5380 P514 0001392854 OCT. 09. 2020 **RIVER PLAN / SOUTH REACH RETURN SERVICE REQUESTED** STEVE SMITH 14300 SE BEVINGTON AVE PORTIAND OF 97910 NIXIE 971 DC 1 8818/28/28 RETURN TO SENDER NO SUCH NUMBER UNABLE TO FORWARD NSN *0129-04111-10-42 BC: 97201538075 999 ABOJHERS 身落朝り **RIVER PLAN / SOUTH REACH** Portland City Council Hearing November 4, 2020 at 2 p.m. Due the COVID-19 pandemic, this City Council meeting is being held virtually. Watch City Council sessions live: portlandoregon.gov/video

Why am I receiving this notice?

You are receiving this notice because you responded in writing to the matter, testified at a previous related hearing, or have requested notice of this hearing.

What is this project about?

This project is an update to the *Willamette Greenway Plan* (1987) for an area along the Willamette River generally south of the Ross Island Bridge to the Portland city limits and the Riverdale/Dunthorpe neighborhood of unincorporated Multnomah County. This 20-year plan includes a future vision, policies, objectives and recommendations, including: Comprehensive Plan policy and map amendments, Zoning Map and Zoning Code changes, and an action plan. The plan also contains Scenic Resources and Natural Resources protection plans to support plan direction.

How can I review this proposal?

The River Plan/South Reach Recommended Draft includes the following:

- Volume 1: Policies, Objectives and Recommendations
- Volume 2: Scenic Resources Protection Plan
- Volume 3: Natural Resources Protection Plan
- Volume 4: Background Documents

To access the *River Plan / South Reach* documents, please visit the project website at <u>www.portland.gov/bps/river-plan/south-reach</u>. If you are unable to access these documents, please contact Jeff Caudill at the Bureau of Planning and Sustainability at 503-823-4572 or email bpsriverplan@portlandoregon.gov.

How can I participate?

- 1. Watch the public hearing (live stream and recorded). Access City Council's videos: portlandoregon.gov/video
- 2. Submit written testimony. Because this meeting will be held virtually, we strongly encourage electronic written testimony. Written testimony must be received by the time of the hearing and must include your name and address.

Use the Map App:	Use U.S. Mail:
<u>portlandmaps.com/bps/mapapp</u>	City Council
Click on "River Plan/South Reach" then click the "Testify"	River Plan/South Reach Testimony
button.	1221 SW Fourth Avenue, Room 130
Testifying in the Map App is as easy as sending an email.	Portland, OR 97204

3. Testify at the City Council hearing. The hearing, on November 4, 2020 at 2 p.m., will be held virtually. You can use a computer, mobile device or telephone to testify during the hearing. To testify during the hearing, please register at the following link: www.portland.gov/bps/river-plan/south-reach. After registering, you will receive a confirmation email containing information about joining the virtual hearing. The deadline to sign up for the November 4, 2020, Council hearing is Tuesday, November 3, 2020, at 4 p.m. Individuals have three minutes to testify unless stated otherwise at the hearing. Email the Council Clerk at ccestimony@portlandoregon.gov with questions.

For more information

The Bureau of Planning and Sustainability is committed to providing meaningful access. For accommodations, modifications, translation, interpretation or other services, please contact at 503-823-7700 or use the City's TTY at 503-823-6868, or Oregon Relay Service at 711. Chuyển Ngữ hoặc Phiên Dịch 翻译或传译 Письменный или устный перевод Traducere sau Interpretare Traducción o interpretación النرجمة التحريرية أو الشفيية |Письмовий або усний переклад | 翻訳または通訳 | Turjumida ama Fasiraadda ການແປພາສາ ຫຼື ການອະທິບາຍ www.portland.gov/bps/translation-interpretation-and-accommodation Bureau of Planning and Sustainability www.portland.gov/bps n. Practical Solutions U.S. POSTAGE >> PHNEY BOWES City of Portland, Oregon **Bureau of Planning and Sustainability** 1900 SW 4th Avenue, Suite 7100 ZIP 97204 \$ 000 P514 111 Portland, Oregon 97201-5380 0001392790 OCT. 09. 20% **RIVER PLAN / SOUTH REACH RETURN SERVICE REQUESTED** THOMAS WHITLOW 11530 NE YACHT HARBOR DR 971 DE 1260 NIXIE 0010/19/25 RETURN TO SENDER NO SUCH NUMBER UNABLE TO FORWARD *1579-02701-19-31 BC: 97201538075 ANK 97201>5380 110 HRAMM58 9721 **RIVER PLAN / SOUTH REACH** Portland City Council Hearing November 4, 2020 at 2 p.m. Due the COVID-19 pandemic, this City Council meeting is being held virtually. Watch City Council sessions live: portlandoregon.gov/video

Why am I receiving this notice?

You are receiving this notice because you responded in writing to the matter, testified at a previous related hearing, or have requested notice of this hearing.

What is this project about?

This project is an update to the *Willamette Greenway Plan* (1987) for an area along the Willamette River generally south of the Ross island Bridge to the Portland city limits and the Riverdale/Dunthorpe neighborhood of unincorporated Multnomah County. This 20-year plan includes a future vision, policies, objectives and recommendations, including: Comprehensive Plan policy and map amendments, Zoning Map and Zoning Code changes, and an action plan. The plan also contains Scenic Resources and Natural Resources protection plans to support plan direction.

How can I review this proposal?

The River Plan/South Reach Recommended Draft includes the following:

- Volume 1: Policies, Objectives and Recommendations
- Volume 2: Scenic Resources Protection Plan
- Volume 3: Natural Resources Protection Plan
- Volume 4: Background Documents

To access the *River Plan / South Reach* documents, please visit the project website at <u>www.portland.gov/bps/river-plan/south-reach</u>. If you are unable to access these documents, please contact Jeff Caudill at the Bureau of Planning and Sustainability at 503-823-4572 or email bpsriverplan@portlandoregon.gov.

How can I participate?

- 1. Watch the public hearing (live stream and recorded). Access City Council's videos: portlandoregon.gov/video
- 2. Submit written testimony. Because this meeting will be held virtually, we strongly encourage electronic written testimony. Written testimony must be received by the time of the hearing and must include your name and address.

Use the Map App:	Use:U.S. Mail:
<u>portlandmaps.com/bps/mapapp</u>	City Council
Click on "River Plan/South Reach" then click the "Testify"	River Plan/South Reach Testimony
button.	1221 SW Fourth Avenue, Room 130
Testifying in the Map App is as easy as sending an email.	Portland, OR 97204

3. Testify at the City Council hearing. The hearing, on November 4, 2020 at 2 p.m., will be held virtually. You can use a computer, mobile device or telephone to testify during the hearing. To testify during the hearing, please register at the following link: www.portland.gov/bps/river-plan/south-reach. After registering, you will receive a confirmation email containing information about joining the virtual hearing. The deadline to sign up for the November 4, 2020, Council hearing is Tuesday, November 3, 2020, at 4 p.m. Individuals have three minutes to testify unless stated otherwise at the hearing. Email the Council Clerk at ccestimony@portlandoregon.gov with questions.

For more information

The Bureau of Planning and Sustainability is committed to providing meaningful acces ≤. For accommodations, modifications, translation, interpretation or other services, please contact at 503-823-7700 or use the City's TTY at 503-823-6868, or Oregon Relay Servic∈ at 711. 翻译或传译 Письменный или устный перевод Traducere sa lnterpretare Chuyển Ngữ hoặc Phiên Dịch Traducción o interpretación Письмовий або усний переклад | 翻訳または通訳 Turjumida ama Fasiraadda ການແປພາສາ 🔄 ການອະທິບາຍ الترجمة النحريرية أو الشفيية www.portland.gov/bps/translation-interpretation-and-accommodation Bureau of Planning and Sustainability www.portland.gov/bps U.S. POST-AGE >> PITNEY BOWES City of Portland, Oregon Bureau of Planning and Sustainability ZIP 9720 4 \$ 000.38 1900 SW 4th Avenue, Suite 7100 02 11 Portland, Oregon 97201-5380 P514 0001392 854 OCT. 09. 2020 **RIVER PLAN / SOUTH REACH** RETURN SERVICE REQUESTED NATE PATTO 3750 SW RIVER PKWY PORTLAND OR 97239 ant a/70/20 RETURN TO SENDER NOT DELIVERABLE AS ADDRES SED UNABLE TO FORWARD *1579-041 19-20-25 BC: 97201538075 UTF 119 HRAM 48 19 28 19 **RIVER PLAN / SOUTH REACH** Portland City Council Hearing November 4, 2020 at 2 p.m. Due the COVID-19 pandemic, this City Council meeting is being held vir tually. Watch City Council sessions live: portlandoregon.gov/video

Why am I receiving this notice?

You are receiving this notice because you responded in writing to the matter, testified at a previous related hearing, or have requested notice of this hearing.

What is this project about?

This project is an update to the *Willamette Greenway Plan* (1987) for an area along the Willamette River generally south of the Ross Island Bridge to the Portland city limits and the Riverdale/Dunthorpe neighborhood of unincorporated Multnomah County. This 20-year plan includes a future vision, policies, objectives and recommendations, including: Comprehensive Plan policy and map amendments, Zoning Map and Zoning Code changes, and an action plan. The plan also contains Scenic Resources and Natural Resources protection plans to support plan direction.

How can I review this proposal?

The River Plan/South Reach Recommended Draft includes the following:

- Volume 1: Policies, Objectives and Recommendations
- Volume 2: Scenic Resources Protection Plan
- Volume 3: Natural Resources Protection Plan
- Volume 4: Background Documents

To access the *River Plan / South Reach* documents, please visit the project website at <u>www.portland.gov/bps/river-plan/south-reach</u>. If you are unable to access these documents, please contact Jeff Caudill at the Bureau of Planning and Sustainability at 503-823-4572 or email bpsriverplan@portlandoregon.gov.

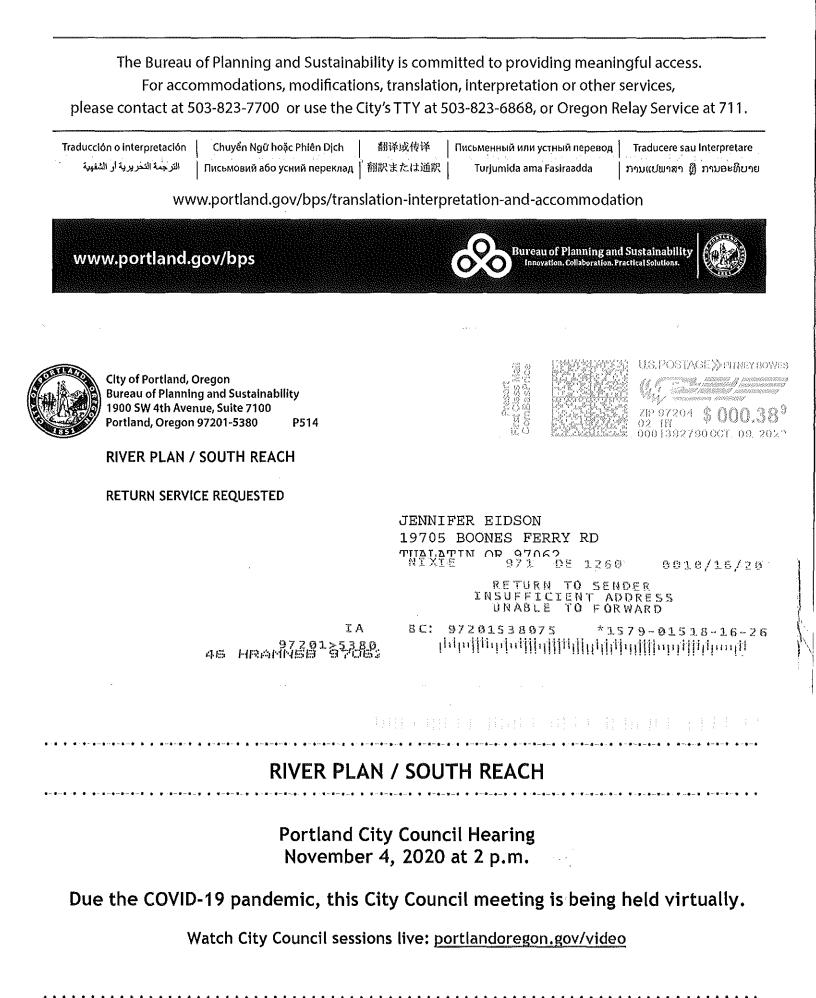
How can I participate?

- 1. Watch the public hearing (live stream and recorded). Access City Council's videos: portlandoregon.gov/video
- 2. Submit written testimony. Because this meeting will be held virtually, we strongly encourage electronic written testimony. Written testimony must be received by the time of the hearing and must include your name and address.

Use the Map App:	Use U.S. Mail:
portlandmaps.com/bps/mapapp	City Council
Click on "River Plan/South Reach" then click the "Testify"	River Plan/South Reach Testimony
button.	1221 SW Fourth Avenue, Room 130
Testifying in the Map App is as easy as sending an email.	Portland, OR 97204

3. Testify at the City Council hearing. The hearing, on November 4, 2020 at 2 p.m., will be held virtually. You can use a computer, mobile device or telephone to testify during the hearing. To testify during the hearing, please register at the following link: www.portland.gov/bps/river-plan/south-reach. After registering, you will receive a confirmation email containing information about joining the virtual hearing. The deadline to sign up for the November 4, 2020, Council hearing is Tuesday, November 3, 2020, at 4 p.m. Individuals have three minutes to testify unless stated otherwise at the hearing. Email the Council Clerk at ccestimony@portlandoregon.gov with questions.

For more information



Why am I receiving this notice?

You are receiving this notice because you responded in writing to the matter, testified at a previous related hearing, or have requested notice of this hearing.

What is this project about?

This project is an update to the *Willamette Greenway Plan* (1987) for an area along the Willamette River generally south of the Ross Island Bridge to the Portland city limits and the Riverdale/Dunthorpe neighborhood of unincorporated Multnomah County. This 20-year plan includes a future vision, policies, objectives and recommendations, including: Comprehensive Plan policy and map amendments, Zoning Map and Zoning Code changes, and an action plan. The plan also contains Scenic Resources and Natural Resources protection plans to support plan direction.

How can I review this proposal?

The River Plan/South Reach Recommended Draft includes the following:

- Volume 1: Policies, Objectives and Recommendations
- Volume 2: Scenic Resources Protection Plan
- Volume 3: Natural Resources Protection Plan
- Volume 4: Background Documents

To access the *River Plan / South Reach* documents, please visit the project website at <u>www.portland.gov/bps/river-plan/south-reach</u>. If you are unable to access these documents, please contact Jeff Caudill at the Bureau of Planning and Sustainability at 503-823-4572 or email bpsriverplan@portlandoregon.gov.

How can I participate?

- 1. Watch the public hearing (live stream and recorded). Access City Council's videos: portlandoregon.gov/video
- 2. Submit written testimony. Because this meeting will be held virtually, we strongly encourage electronic written testimony. Written testimony must be received by the time of the hearing and must include your name and address.

Use the Map App:	Use U.S. Mail:
portlandmaps.com/bps/mapapp	City Council
Click on "River Plan/South Reach" then click the "Testify"	River Plan/South Reach Testimony
button.	1221 SW Fourth Avenue, Room 130
Testifying in the Map App is as easy as sending an email.	Portland, OR 97204

3. Testify at the City Council hearing. The hearing, on November 4, 2020 at 2 p.m., will be held virtually. You can use a computer, mobile device or telephone to testify during the hearing. To testify during the hearing, please register at the following link: www.portland.gov/bps/river-plan/south-reach. After registering, you will receive a confirmation email containing information about joining the virtual hearing. The deadline to sign up for the November 4, 2020, Council hearing is Tuesday, November 3, 2020, at 4 p.m. Individuals have three minutes to testify unless stated otherwise at the hearing. Email the Council Clerk at ccestimony@portlandoregon.gov with questions.

For more information

The Bureau of Planning and Sustainability is committed to providing meaningful access. For accommodations, modifications, translation, interpretation or other services, please contact at 503-823-7700 or use the City's TTY at 503-823-6868, or Oregon Relay Service at 711. Chuyển Ngữ hoặc Phiên Dịch 翻译或传译 Письменный или устный перевод Traducere sau Interpretare Traducción o interpretación Письмовий або усний переклад | 翻訳または通訳 الترجمة التحريرية أو الشفهية Turjumida ama Fasiraadda ການແປພາສາ ຫຼື ການອະທິບາຍ www.portland.gov/bps/translation-interpretation-and-accommodation Bureau of Planning and Sustainability www.portland.gov/bps OSTACE >>> PITNEY BOWES City of Portland, Oregon **Bureau of Planning and Sustainability** 1900 SW 4th Avenue, Suite 7100 Portland, Oregon 97201-5380 P514 0001392790 OCT 0.9. **RIVER PLAN / SOUTH REACH RETURN SERVICE REQUESTED** PATRICK BECKER JR 1211 SW FIFTH AVE # 2185 TILATATIN OF 97069 MIXIE 971 DE 1 0010/16/20 RETURN TO SENDER NO SUCH STREET UNABLE TO FORWARD N55 8 C : 97201538075 *0129-04116-10-42 97201>5380 999 ABCPMMERLE999062 **RIVER PLAN / SOUTH REACH** Portland City Council Hearing November 4, 2020 at 2 p.m. Due the COVID-19 pandemic, this City Council meeting is being held virtually. Watch City Council sessions live: portlandoregon.gov/video

Why am I receiving this notice?

You are receiving this notice because you responded in writing to the matter, testified at a previous related hearing, or have requested notice of this hearing.

What is this project about?

This project is an update to the *Willamette Greenway Plan* (1987) for an area along the Willamette River generally south of the Ross Island Bridge to the Portland city limits and the Riverdale/Dunthorpe neighborhood of unincorporated Multnomah County. This 20-year plan includes a future vision, policies, objectives and recommendations, including: Comprehensive Plan policy and map amendments, Zoning Map and Zoning Code changes, and an action plan. The plan also contains Scenic Resources and Natural Resources protection plans to support plan direction.

How can I review this proposal?

The River Plan/South Reach Recommended Draft includes the following:

- Volume 1: Policies, Objectives and Recommendations
- Volume 2: Scenic Resources Protection Plan
- Volume 3: Natural Resources Protection Plan
- Volume 4: Background Documents

To access the *River Plan / South Reach* documents, please visit the project website at <u>www.portland.gov/bps/river-plan/south-reach</u>. If you are unable to access these documents, please contact Jeff Caudill at the Bureau of Planning and Sustainability at 503-823-4572 or email bpsriverplan@portlandoregon.gov.

How can I participate?

- 1. Watch the public hearing (live stream and recorded). Access City Council's videos: portlandoregon.gov/video
- 2. Submit written testimony. Because this meeting will be held virtually, we strongly encourage electronic written testimony. Written testimony must be received by the time of the hearing and must include your name and address.

Use the Map App:	Use U.S. Mail:
portlandmaps.com/bps/mapapp	City Council
Click on "River Plan/South Reach" then click the "Testify"	River Plan/South Reach Testimony
button.	1221 SW Fourth Avenue, Room 130
Testifying in the Map App is as easy as sending an email.	Portland, OR 97204

3. Testify at the City Council hearing. The hearing, on November 4, 2020 at 2 p.m., will be held virtually. You can use a computer, mobile device or telephone to testify during the hearing. To testify during the hearing, please register at the following link: www.portland.gov/bps/river-plan/south-reach. After registering, you will receive a confirmation email containing information about joining the virtual hearing. The deadline to sign up for the November 4, 2020, Council hearing is Tuesday, November 3, 2020, at 4 p.m. Individuals have three minutes to testify unless stated otherwise at the hearing. Email the Council Clerk at ccestimony@portlandoregon.gov with questions.

For more information

The Bureau of Planning and Sustainability is committed to providing meaningful access. For accommodations, modifications, translation, interpretation or other services, please contact at 503-823-7700 or use the City's TTY at 503-823-6868, or Oregon Relay Service at 711. 翻译或传译 Traducción o interpretación Chuyển Ngữ hoặc Phiên Dịch Письменный или устный перевод Traducere sau Interpretare الترجمة التحريرية أو الشفهية Письмовий або усний переклад | 翻訳または通訳 Turjumida ama Fasiraadda ການແປພາສາ ຫຼື ການອະທິບາຍ www.portland.gov/bps/translation-interpretation-and-accommodation **Bureau of Planning and Sustainability** www.portland.gov/bps U.S. POSTAGE >> PITNEY BOWES **City of Portland, Oregon** Bureau of Planning and Sustainability 1900 SW 4th Avenue, Suite 7100 97204 \$ 000.38 Portland, Oregon 97201-5380 P514 0001392790 OCT. 09. 2020 **RIVER PLAN / SOUTH REACH RETURN SERVICE REQUESTED** JOCELYN REAHL 9119 NW MCKENNA DRIVE RETURN TO SENDER REANL SOCELYN N NEE 1260520F0010/25/20 REAHL JOCELYN N 2291 SOLANO DR CAMARILLO CA 93012-8843 STE RETURN TO SENDER 126 HRAMMEB1 5788 **RIVER PLAN / SOUTH REACH** Portland City Council Hearing November 4, 2020 at 2 p.m. Due the COVID-19 pandemic, this City Council meeting is being held virtually. Watch City Council sessions live: portlandoregon.gov/video

Why am I receiving this notice?

You are receiving this notice because you responded in writing to the matter, testified at a previous related hearing, or have requested notice of this hearing.

What is this project about?

This project is an update to the *Willamette Greenway Plan* (1987) for an area along the Willamette River generally south of the Ross Island Bridge to the Portland city limits and the Riverdale/Dunthorpe neighborhood of unincorporated Multnomah County. This 20-year plan includes a future vision, policies, objectives and recommendations, including: Comprehensive Plan policy and map amendments, Zoning Map and Zoning Code changes, and an action plan. The plan also contains Scenic Resources and Natural Resources protection plans to support plan direction.

How can I review this proposal?

The River Plan/South Reach Recommended Draft includes the following:

- Volume 1: Policies, Objectives and Recommendations
- Volume 2: Scenic Resources Protection Plan
- Volume 3: Natural Resources Protection Plan
- Volume 4: Background Documents

To access the *River Plan / South Reach* documents, please visit the project website at <u>www.portland.gov/bps/river-plan/south-reach</u>. If you are unable to access these documents, please contact Jeff Caudill at the Bureau of Planning and Sustainability at 503-823-4572 or email bpsriverplan@portlandoregon.gov.

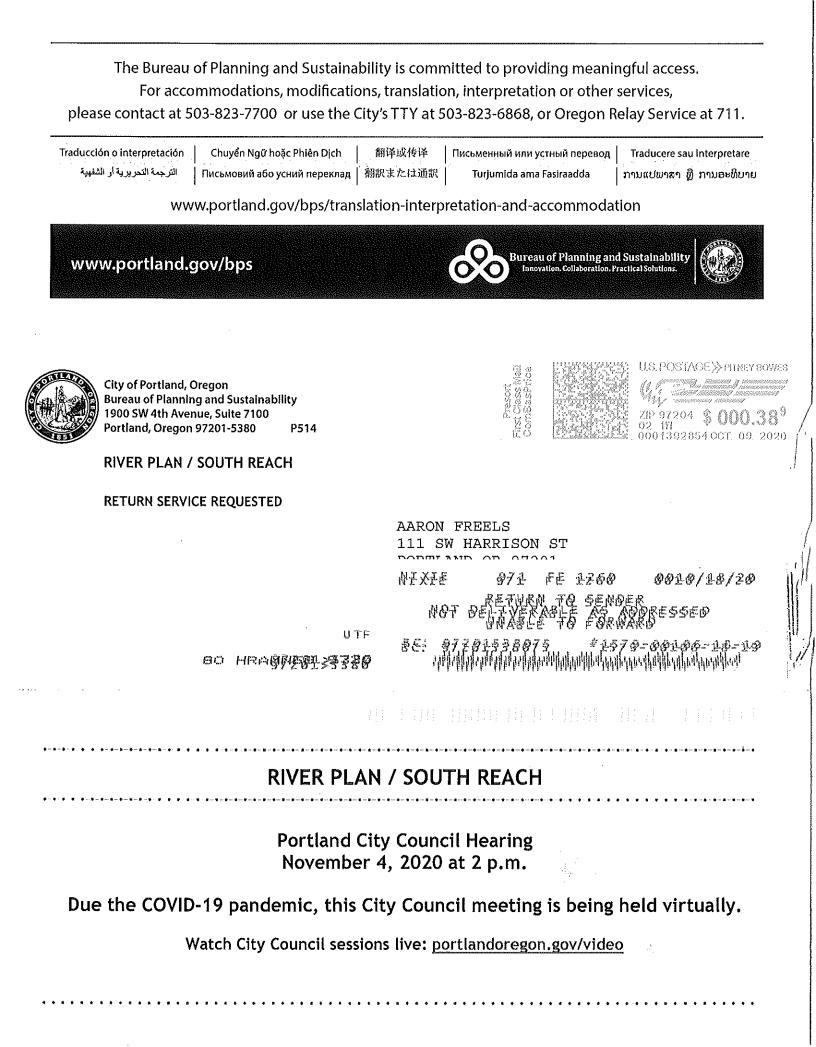
How can I participate?

- 1. Watch the public hearing (live stream and recorded). Access City Council's videos: portlandoregon.gov/video
- 2. Submit written testimony. Because this meeting will be held virtually, we strongly encourage electronic written testimony. Written testimony must be received by the time of the hearing and must include your name and address.

Use the Map App:	Use U.S. Mail:
<u>portlandmaps.com/bps/mapapp</u>	City Council
Click on "River Plan/South Reach" then click the "Testify"	River Plan/South Reach Testimony
button.	1221 SW Fourth Avenue, Room 130
Testifying in the Map App is as easy as sending an email.	Portland, OR 97204

3. Testify at the City Council hearing. The hearing, on November 4, 2020 at 2 p.m., will be held virtually. You can use a computer, mobile device or telephone to testify during the hearing. To testify during the hearing, please register at the following link: www.portland.gov/bps/river-plan/south-reach. After registering, you will receive a confirmation email containing information about joining the virtual hearing. The deadline to sign up for the November 4, 2020, Council hearing is Tuesday, November 3, 2020, at 4 p.m. Individuals have three minutes to testify unless stated otherwise at the hearing. Email the Council Clerk at ccestimony@portlandoregon.gov with questions.

For more information



Why am I receiving this notice?

You are receiving this notice because you responded in writing to the matter, testified at a previous related hearing, or have requested notice of this hearing.

What is this project about?

This project is an update to the *Willamette Greenway Plan* (1987) for an area along the Willamette River generally south of the Ross Island Bridge to the Portland city limits and the Riverdale/Dunthorpe neighborhood of unincorporated Multnomah County. This 20-year plan includes a future vision, policies, objectives and recommendations, including: Comprehensive Plan policy and map amendments, Zoning Map and Zoning Code changes, and an action plan. The plan also contains Scenic Resources and Natural Resources protection plans to support plan direction.

How can I review this proposal?

The River Plan/South Reach Recommended Draft includes the following:

- Volume 1: Policies, Objectives and Recommendations
- Volume 2: Scenic Resources Protection Plan
- Volume 3: Natural Resources Protection Plan
- Volume 4: Background Documents

To access the *River Plan / South Reach* documents, please visit the project website at <u>www.portland.gov/bps/river-plan/south-reach</u>. If you are unable to access these documents, please contact Jeff Caudill at the Bureau of Planning and Sustainability at 503-823-4572 or email bpsriverplan@portlandoregon.gov.

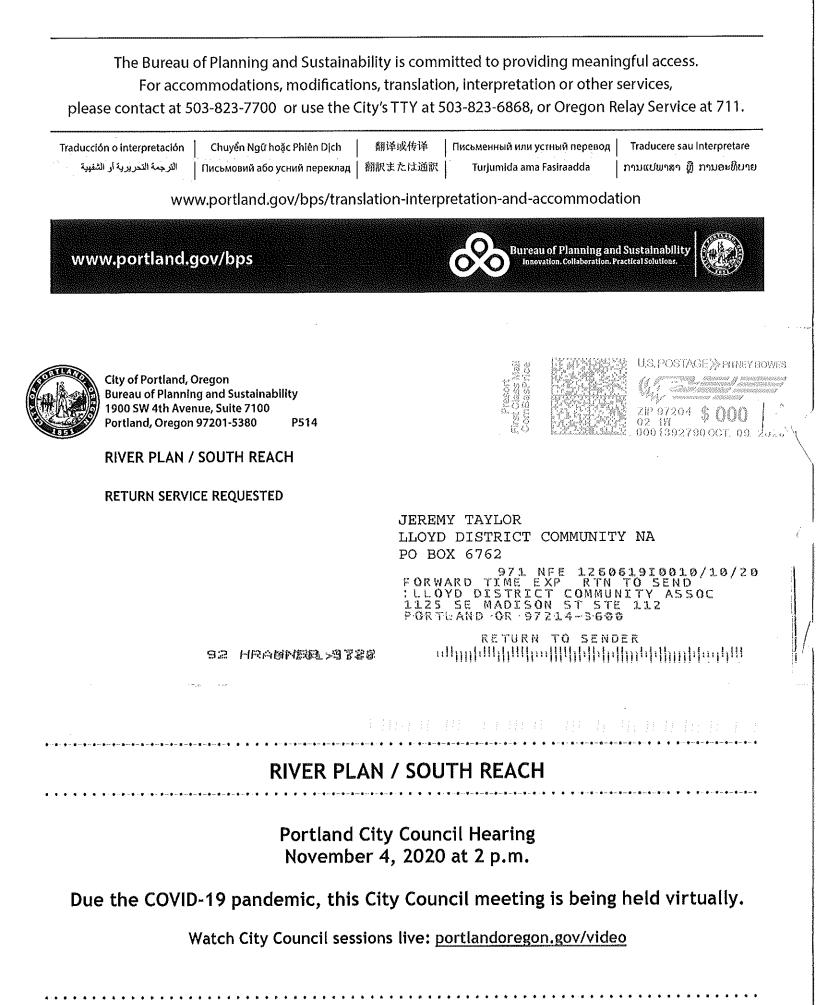
How can I participate?

- 1. Watch the public hearing (live stream and recorded). Access City Council's videos: portlandoregon.gov/video
- 2. Submit written testimony. Because this meeting will be held virtually, we strongly encourage electronic written testimony. Written testimony must be received by the time of the hearing and must include your name and address.

U	se the Map App:	Use U.S. Mail:
Cl bu	ortlandmaps.com/bps/mapapp .ick on "River Plan/South Reach" then click the "Testify" utton. estifying in the Map App is as easy as sending an email.	City Council River Plan/South Reach Testimony 1221 SW Fourth Avenue, Room 130 Portland, OR 97204

3. Testify at the City Council hearing. The hearing, on November 4, 2020 at 2 p.m., will be held virtually. You can use a computer, mobile device or telephone to testify during the hearing. To testify during the hearing, please register at the following link: www.portland.gov/bps/river-plan/south-reach. After registering, you will receive a confirmation email containing information about joining the virtual hearing. The deadline to sign up for the November 4, 2020, Council hearing is Tuesday, November 3, 2020, at 4 p.m. Individuals have three minutes to testify unless stated otherwise at the hearing. Email the Council Clerk at cctestimony@portlandoregon.gov with questions.

For more information



Why am I receiving this notice?

You are receiving this notice because you responded in writing to the matter, testified at a previous related hearing, or have requested notice of this hearing.

What is this project about?

This project is an update to the *Willamette Greenway Plan* (1987) for an area along the Willamette River generally south of the Ross Island Bridge to the Portland city limits and the Riverdale/Dunthorpe neighborhood of unincorporated Multnomah County. This 20-year plan includes a future vision, policies, objectives and recommendations, including: Comprehensive Plan policy and map amendments, Zoning Map and Zoning Code changes, and an action plan. The plan also contains Scenic Resources and Natural Resources protection plans to support plan direction.

How can I review this proposal?

The River Plan/South Reach Recommended Draft includes the following:

- Volume 1: Policies, Objectives and Recommendations
- Volume 2: Scenic Resources Protection Plan
- Volume 3: Natural Resources Protection Plan
- Volume 4: Background Documents

To access the *River Plan / South Reach* documents, please visit the project website at <u>www.portland.gov/bps/river-plan/south-reach</u>. If you are unable to access these documents, please contact Jeff Caudill at the Bureau of Planning and Sustainability at 503-823-4572 or email bpsriverplan@portlandoregon.gov.

How can I participate?

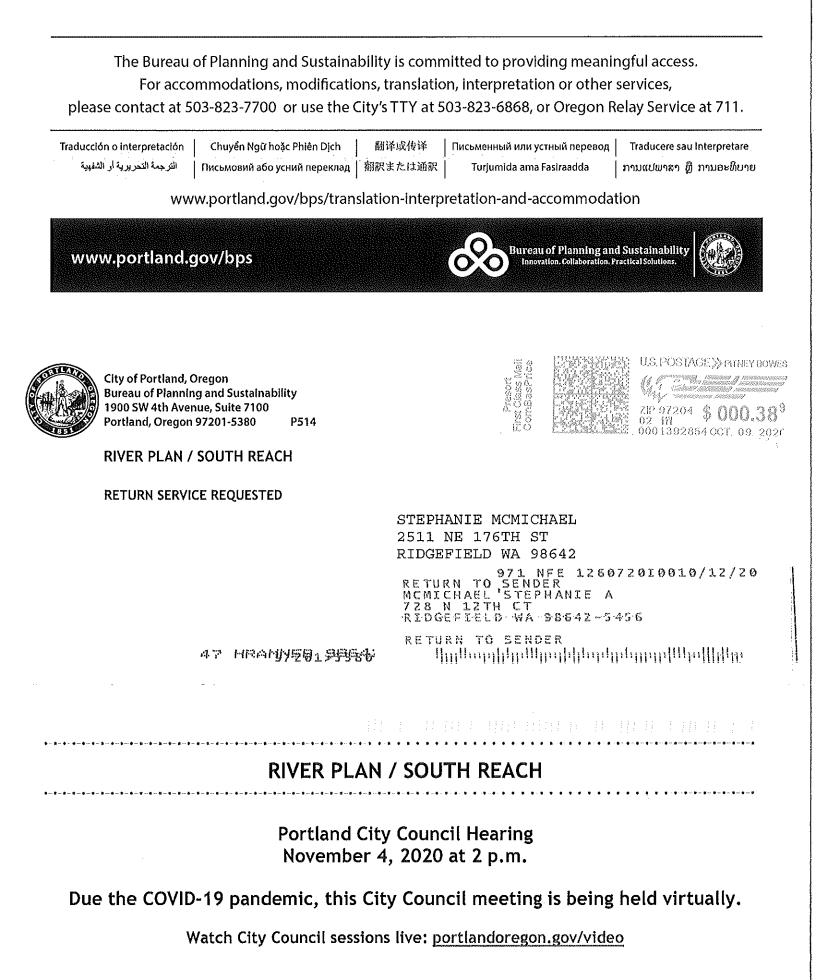
- 1. Watch the public hearing (live stream and recorded). Access City Council's videos: portlandoregon.gov/video
- 2. Submit written testimony. Because this meeting will be held virtually, we strongly encourage electronic written testimony. Written testimony must be received by the time of the hearing and must include your name and address.

Use the Map App:	Use U.S. Mail:
portlandmaps.com/bps/mapapp	City Council
Click on "River Plan/South Reach" then click the "Testify"	River Plan/South Reach Testimony
button.	1221 SW Fourth Avenue, Room 130
Testifying in the Map App is as easy as sending an email.	Portland, OR 97204

3. Testify at the City Council hearing. The hearing, on November 4, 2020 at 2 p.m., will be held virtually. You can use a computer, mobile device or telephone to testify during the hearing. To testify during the hearing, please register at the following link: www.portland.gov/bps/river-plan/south-reach. After registering, you will receive a confirmation email containing information about joining the virtual hearing. The deadline to sign up for the November 4, 2020, Council hearing is Tuesday, November 3, 2020, at 4 p.m. Individuals have three minutes to testify unless stated otherwise at the hearing. Email the Council Clerk at cctestimony@portlandoregon.gov with questions.

For more information

Contact Jeff Caudill of the Bureau of Planning and Sustainability at 503-823-4572 or via email at bpsriverplan@portlandoregon.gov or visit the project website: www.portland.gov/bps/river-plan/south-reach.



Why am I receiving this notice?

You are receiving this notice because you responded in writing to the matter, testified at a previous related hearing, or have requested notice of this hearing.

What is this project about?

This project is an update to the *Willamette Greenway Plan* (1987) for an area along the Willamette River generally south of the Ross Island Bridge to the Portland city limits and the Riverdale/Dunthorpe neighborhood of unincorporated Multnomah County. This 20-year plan includes a future vision, policies, objectives and recommendations, including: Comprehensive Plan policy and map amendments, Zoning Map and Zoning Code changes, and an action plan. The plan also contains Scenic Resources and Natural Resources protection plans to support plan direction.

How can I review this proposal?

The River Plan/South Reach Recommended Draft includes the following:

- Volume 1: Policies, Objectives and Recommendations
- Volume 2: Scenic Resources Protection Plan
- Volume 3: Natural Resources Protection Plan
- Volume 4: Background Documents

To access the *River Plan / South Reach* documents, please visit the project website at <u>www.portland.gov/bps/river-plan/south-reach</u>. If you are unable to access these documents, please contact Jeff Caudill at the Bureau of Planning and Sustainability at 503-823-4572 or email bpsriverplan@portlandoregon.gov.

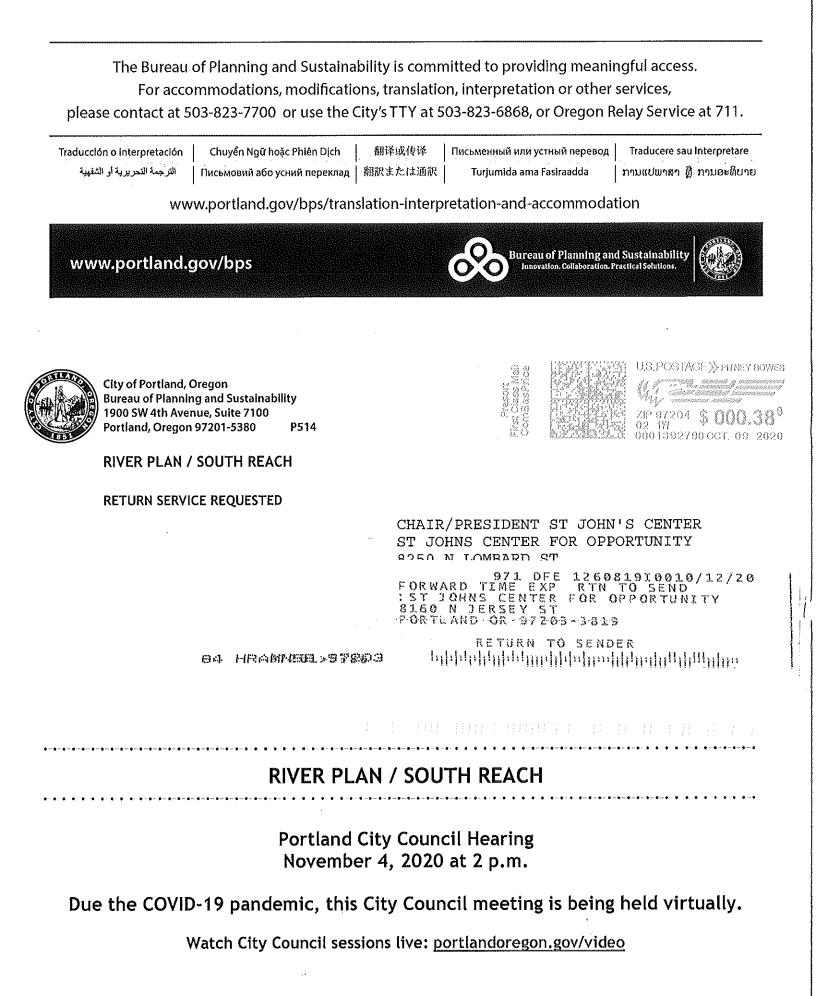
How can I participate?

- 1. Watch the public hearing (live stream and recorded). Access City Council's videos: portlandoregon.gov/video
- 2. Submit written testimony. Because this meeting will be held virtually, we strongly encourage electronic written testimony. Written testimony must be received by the time of the hearing and must include your name and address.

Use the Map App:	Use U.S. Mail:
portlandmaps.com/bps/mapapp	City Council
Click on "River Plan/South Reach" then click the "Testify"	River Plan/South Reach Testimony
button.	1221 SW Fourth Avenue, Room 130
Testifying in the Map App is as easy as sending an email.	Portland, OR 97204

3. Testify at the City Council hearing. The hearing, on November 4, 2020 at 2 p.m., will be held virtually. You can use a computer, mobile device or telephone to testify during the hearing. To testify during the hearing, please register at the following link: www.portland.gov/bps/river-plan/south-reach. After registering, you will receive a confirmation email containing information about joining the virtual hearing. The deadline to sign up for the November 4, 2020, Council hearing is Tuesday, November 3, 2020, at 4 p.m. Individuals have three minutes to testify unless stated otherwise at the hearing. Email the Council Clerk at ccestimony@portlandoregon.gov with questions.

For more information



Why am I receiving this notice?

You are receiving this notice because you responded in writing to the matter, testified at a previous related hearing, or have requested notice of this hearing.

What is this project about?

This project is an update to the *Willamette Greenway Plan* (1987) for an area along the Willamette River generally south of the Ross Island Bridge to the Portland city limits and the Riverdale/Dunthorpe neighborhood of unincorporated Multnomah County. This 20-year plan includes a future vision, policies, objectives and recommendations, including: Comprehensive Plan policy and map amendments, Zoning Map and Zoning Code changes, and an action plan. The plan also contains Scenic Resources and Natural Resources protection plans to support plan direction.

How can I review this proposal?

The River Plan/South Reach Recommended Draft includes the following:

- Volume 1: Policies, Objectives and Recommendations
- Volume 2: Scenic Resources Protection Plan
- Volume 3: Natural Resources Protection Plan
- Volume 4: Background Documents

To access the *River Plan / South Reach* documents, please visit the project website at <u>www.portland.gov/bps/river-plan/south-reach</u>. If you are unable to access these documents, please contact Jeff Caudill at the Bureau of Planning and Sustainability at 503-823-4572 or email bpsriverplan@portlandoregon.gov.

How can I participate?

- 1. Watch the public hearing (live stream and recorded). Access City Council's videos: portlandoregon.gov/video
- 2. Submit written testimony. Because this meeting will be held virtually, we strongly encourage electronic written testimony. Written testimony must be received by the time of the hearing and must include your name and address.

Use the Map App:	Use U.S. Mail:
portlandmaps.com/bps/mapapp	City Council
Click on "River Plan/South Reach" then click the "Testify"	River Plan/South Reach Testimony
button.	1221 SW Fourth Avenue, Room 130
Testifying in the Map App is as easy as sending an email.	Portland, OR 97204

3. Testify at the City Council hearing. The hearing, on November 4, 2020 at 2 p.m., will be held virtually. You can use a computer, mobile device or telephone to testify during the hearing. To testify during the hearing, please register at the following link: www.portland.gov/bps/river-plan/south-reach. After registering, you will receive a confirmation email containing information about joining the virtual hearing. The deadline to sign up for the November 4, 2020, Council hearing is Tuesday, November 3, 2020, at 4 p.m. Individuals have three minutes to testify unless stated otherwise at the hearing. Email the Council Clerk at ccestimony@portlandoregon.gov with questions.

For more information

The Bureau of Planning and Sustainability is committed to providing meaningful access. For accommodations, modifications, translation, interpretation or other services, please contact at 503-823-7700 or use the City's TTY at 503-823-6868, or Oregon Relay Service at 711. Письменный или устный перевод Traducere sau Interpretare Chuyển Ngữ hoặc Phiên Dịch 翻译或传译 Traducción o interpretación Письмовий або усний переклад | 翻訳または通訳 ການແປພາສາ ຫຼື ການອະທິບາຍ الترجمة التحريرية أو الشفهية Turjumida ama Fasiraadda www.portland.gov/bps/translation-interpretation-and-accommodation Bureau of Planning and Sustainability www.portland.gov/bps U.S. POSTAGE >> PITNEY BOWES City of Portland, Oregon **Bureau of Planning and Sustainability** 1900 SW 4th Avenue, Suite 7100 ZP 97204 \$ 000.3 02 1W 0001.302 Portland, Oregon 97201-5380 P514 **RIVER PLAN / SOUTH REACH RETURN SERVICE REQUESTED** CHAIR/PRESIDENT LLOYD DISTRICT COMMUNITY ASSOCIATION LLOYD DISTRICT COMMUNITY ASSOCIATION 971 NFE 126061910010/10/20 FORWARD TIME EXP RTN TO SEND :LLOYD COMMUNITY ASSOCIATION 1125 SE MADISON ST STE 112 FORTLAND-OR-97214-9600 RETURN TO SENDER 9.2 日間高層因影響、現著講算 Sec. Sec. **RIVER PLAN / SOUTH REACH** Portland City Council Hearing November 4, 2020 at 2 p.m. Due the COVID-19 pandemic, this City Council meeting is being held virtually. Watch City Council sessions live: portlandoregon.gov/video

Why am I receiving this notice?

You are receiving this notice because you responded in writing to the matter, testified at a previous related hearing, or have requested notice of this hearing.

What is this project about?

This project is an update to the *Willamette Greenway Plan* (1987) for an area along the Willamette River generally south of the Ross Island Bridge to the Portland city limits and the Riverdale/Dunthorpe neighborhood of unincorporated Multnomah County. This 20-year plan includes a future vision, policies, objectives and recommendations, including: Comprehensive Plan policy and map amendments, Zoning Map and Zoning Code changes, and an action plan. The plan also contains Scenic Resources and Natural Resources protection plans to support plan direction.

How can I review this proposal?

The River Plan/South Reach Recommended Draft includes the following:

- Volume 1: Policies, Objectives and Recommendations
- Volume 2: Scenic Resources Protection Plan
- Volume 3: Natural Resources Protection Plan
- Volume 4: Background Documents

To access the *River Plan / South Reach* documents, please visit the project website at <u>www.portland.gov/bps/river-plan/south-reach</u>. If you are unable to access these documents, please contact Jeff Caudill at the Bureau of Planning and Sustainability at 503-823-4572 or email bpsriverplan@portlandoregon.gov.

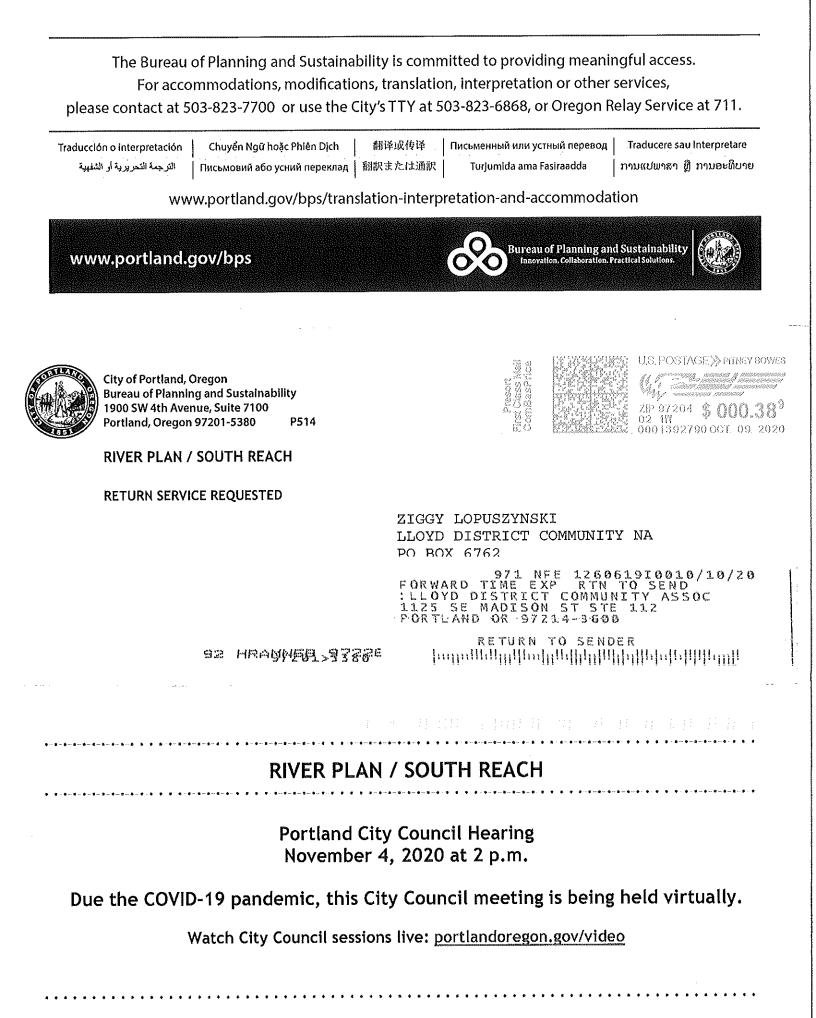
How can I participate?

- 1. Watch the public hearing (live stream and recorded). Access City Council's videos: portlandoregon.gov/video
- 2. Submit written testimony. Because this meeting will be held virtually, we strongly encourage electronic written testimony. Written testimony must be received by the time of the hearing and must include your name and address.

Use the Map App:	Use U.S. Mail:
<u>portlandmaps.com/bps/mapapp</u>	City Council
Click on "River Plan/South Reach" then click the "Testify"	River Plan/South Reach Testimony
button.	1221 SW Fourth Avenue, Room 130
Testifying in the Map App is as easy as sending an email.	Portland, OR 97204

3. Testify at the City Council hearing. The hearing, on November 4, 2020 at 2 p.m., will be held virtually. You can use a computer, mobile device or telephone to testify during the hearing. To testify during the hearing, please register at the following link: www.portland.gov/bps/river-plan/south-reach. After registering, you will receive a confirmation email containing information about joining the virtual hearing. The deadline to sign up for the November 4, 2020, Council hearing is Tuesday, November 3, 2020, at 4 p.m. Individuals have three minutes to testify unless stated otherwise at the hearing. Email the Council Clerk at cctestimony@portlandoregon.gov with questions.

For more information



Why am I receiving this notice?

You are receiving this notice because you responded in writing to the matter, testified at a previous related hearing, or have requested notice of this hearing.

What is this project about?

This project is an update to the *Willamette Greenway Plan* (1987) for an area along the Willamette River generally south of the Ross Island Bridge to the Portland city limits and the Riverdale/Dunthorpe neighborhood of unincorporated Multnomah County. This 20-year plan includes a future vision, policies, objectives and recommendations, including: Comprehensive Plan policy and map amendments, Zoning Map and Zoning Code changes, and an action plan. The plan also contains Scenic Resources and Natural Resources protection plans to support plan direction.

How can I review this proposal?

The River Plan/South Reach Recommended Draft includes the following:

- Volume 1: Policies, Objectives and Recommendations
- Volume 2: Scenic Resources Protection Plan
- Volume 3: Natural Resources Protection Plan
- Volume 4: Background Documents

To access the *River Plan / South Reach* documents, please visit the project website at <u>www.portland.gov/bps/river-plan/south-reach</u>. If you are unable to access these documents, please contact Jeff Caudill at the Bureau of Planning and Sustainability at 503-823-4572 or email bpsriverplan@portlandoregon.gov.

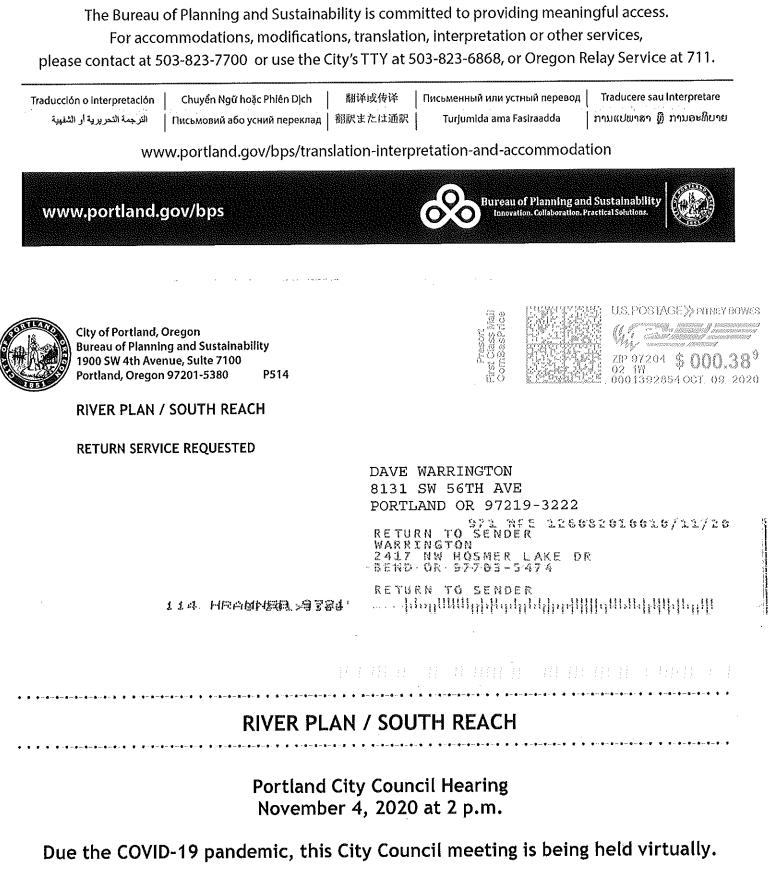
How can I participate?

- 1. Watch the public hearing (live stream and recorded). Access City Council's videos: portlandoregon.gov/video
- 2. Submit written testimony. Because this meeting will be held virtually, we strongly encourage electronic written testimony. Written testimony must be received by the time of the hearing and must include your name and address.

Use the Map App:	Use U.S. Mail:
portlandmaps.com/bps/mapapp	City Council
Click on "River Plan/South Reach" then click the "Testify"	River Plan/South Reach Testimony
button.	1221 SW Fourth Avenue, Room 130
Testifying in the Map App is as easy as sending an email.	Portland, OR 97204

3. Testify at the City Council hearing. The hearing, on November 4, 2020 at 2 p.m., will be held virtually. You can use a computer, mobile device or telephone to testify during the hearing. To testify during the hearing, please register at the following link: www.portland.gov/bps/river-plan/south-reach. After registering, you will receive a confirmation email containing information about joining the virtual hearing. The deadline to sign up for the November 4, 2020, Council hearing is Tuesday, November 3, 2020, at 4 p.m. Individuals have three minutes to testify unless stated otherwise at the hearing. Email the Council Clerk at cctestimony@portlandoregon.gov with questions.

For more information



Watch City Council sessions live: portlandoregon.gov/video

Why am I receiving this notice?

You are receiving this notice because you responded in writing to the matter, testified at a previous related hearing, or have requested notice of this hearing.

What is this project about?

This project is an update to the *Willamette Greenway Plan* (1987) for an area along the Willamette River generally south of the Ross Island Bridge to the Portland city limits and the Riverdale/Dunthorpe neighborhood of unincorporated Multnomah County. This 20-year plan includes a future vision, policies, objectives and recommendations, including: Comprehensive Plan policy and map amendments, Zoning Map and Zoning Code changes, and an action plan. The plan also contains Scenic Resources and Natural Resources protection plans to support plan direction.

How can I review this proposal?

The River Plan/South Reach Recommended Draft includes the following:

- Volume 1: Policies, Objectives and Recommendations
- Volume 2: Scenic Resources Protection Plan
- Volume 3: Natural Resources Protection Plan
- Volume 4: Background Documents

To access the *River Plan / South Reach* documents, please visit the project website at <u>www.portland.gov/bps/river-plan/south-reach</u>. If you are unable to access these documents, please contact Jeff Caudill at the Bureau of Planning and Sustainability at 503-823-4572 or email bpsriverplan@portlandoregon.gov.

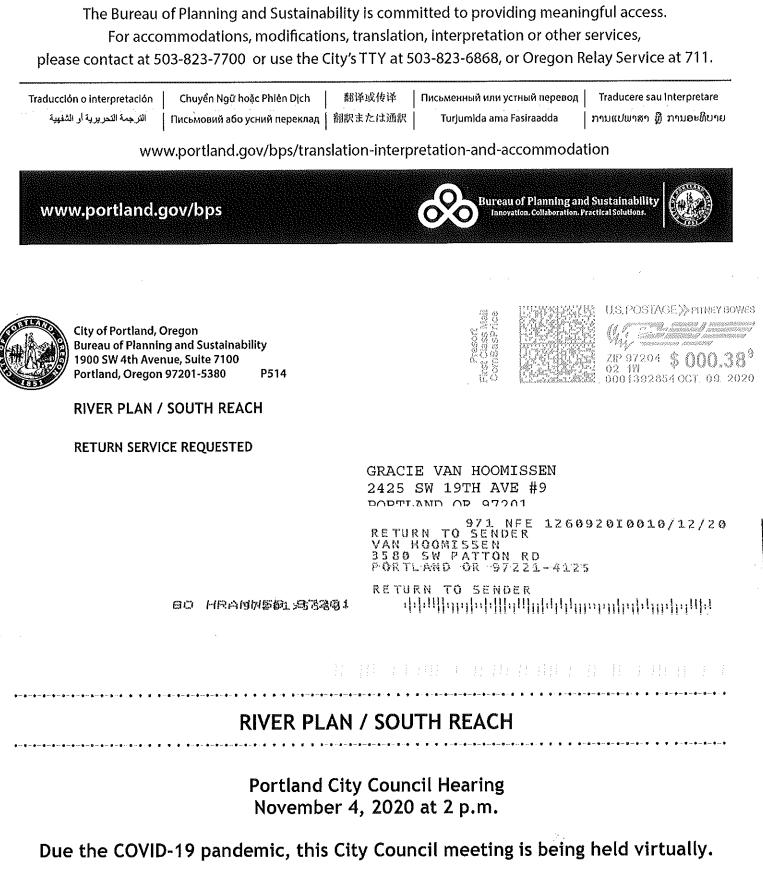
How can I participate?

- 1. Watch the public hearing (live stream and recorded). Access City Council's videos: portlandoregon.gov/video
- 2. Submit written testimony. Because this meeting will be held virtually, we strongly encourage electronic written testimony. Written testimony must be received by the time of the hearing and must include your name and address.

U	se the Map App:	Use U.S. Mail:
C b	ortlandmaps.com/bps/mapapp lick on "River Plan/South Reach" then click the "Testify" utton. estifying in the Map App is as easy as sending an email.	City Council River Plan/South Reach Testimony 1221 SW Fourth Avenue, Room 130 Portland, OR 97204

3. Testify at the City Council hearing. The hearing, on November 4, 2020 at 2 p.m., will be held virtually. You can use a computer, mobile device or telephone to testify during the hearing. To testify during the hearing, please register at the following link: www.portland.gov/bps/river-plan/south-reach. After registering, you will receive a confirmation email containing information about joining the virtual hearing. The deadline to sign up for the November 4, 2020, Council hearing is Tuesday, November 3, 2020, at 4 p.m. Individuals have three minutes to testify unless stated otherwise at the hearing. Email the Council Clerk at ccestimony@portlandoregon.gov with questions.

For more information



Watch City Council sessions live: portlandoregon.gov/video

Why am I receiving this notice?

You are receiving this notice because you responded in writing to the matter, testified at a previous related hearing, or have requested notice of this hearing.

What is this project about?

This project is an update to the *Willamette Greenway Plan* (1987) for an area along the Willamette River generally south of the Ross Island Bridge to the Portland city limits and the Riverdale/Dunthorpe neighborhood of unincorporated Multnomah County. This 20-year plan includes a future vision, policies, objectives and recommendations, including: Comprehensive Plan policy and map amendments, Zoning Map and Zoning Code changes, and an action plan. The plan also contains Scenic Resources and Natural Resources protection plans to support plan direction.

How can I review this proposal?

The River Plan/South Reach Recommended Draft includes the following:

- Volume 1: Policies, Objectives and Recommendations
- Volume 2: Scenic Resources Protection Plan
- Volume 3: Natural Resources Protection Plan
- Volume 4: Background Documents

To access the *River Plan / South Reach* documents, please visit the project website at <u>www.portland.gov/bps/river-plan/south-reach</u>. If you are unable to access these documents, please contact Jeff Caudill at the Bureau of Planning and Sustainability at 503-823-4572 or email bpsriverplan@portlandoregon.gov.

How can I participate?

- 1. Watch the public hearing (live stream and recorded). Access City Council's videos: portlandoregon.gov/video
- 2. Submit written testimony. Because this meeting will be held virtually, we strongly encourage electronic written testimony. Written testimony must be received by the time of the hearing and must include your name and address.

Use the Map App:	Use U.S. Mail:
<u>portlandmaps.com/bps/mapapp</u>	City Council
Click on "River Plan/South Reach" then click the "Testify"	River Plan/South Reach Testimony
button.	1221 SW Fourth Avenue, Room 130
Testifying in the Map App is as easy as sending an email.	Portland, OR 97204

3. Testify at the City Council hearing. The hearing, on November 4, 2020 at 2 p.m., will be held virtually. You can use a computer, mobile device or telephone to testify during the hearing. To testify during the hearing, please register at the following link: www.portland.gov/bps/river-plan/south-reach. After registering, you will receive a confirmation email containing information about joining the virtual hearing. The deadline to sign up for the November 4, 2020, Council hearing is Tuesday, November 3, 2020, at 4 p.m. Individuals have three minutes to testify unless stated otherwise at the hearing. Email the Council Clerk at cottestimony@portlandoregon.gov with questions.

For more information

The Bureau of Planning and Sustainability is committed to providing meaningful access. For accommodations, modifications, translation, interpretation or other services, please contact at 503-823-7700 or use the City's TTY at 503-823-6868, or Oregon Relay Service at 711. 翻译或传译 Chuyển Ngữ hoặc Phiên Dịch Письменный или устный перевод Traducere sau Interpretare Traducción o interpretación Письмовий або усний переклад | 翻訳または通訳 | Turjumida ama Fasiraadda ການແປພາສາ ຫຼື ການອະທິບາຍ الترجمة التحريرية أو الشفهية www.portland.gov/bps/translation-interpretation-and-accommodation **Bureau of Planning and Sustainability** www.portland.gov/bps innovation, Collaboration, Practical Solutions U.S. POSTAGE >> PITNEY BOWES City of Portland, Oregon Bureau of Planning and Sustainability ZIP 97204 \$ 000,38 1900 SW 4th Avenue, Suite 7100 02 1W Portland, Oregon 97201-5380 P514 0001392854 OCT. 09. 2026 **RIVER PLAN / SOUTH REACH RETURN SERVICE REQUESTED** WILLIAM RISSER MD 1331 SE 7TH AVE PORTLAND OR 97215 DE 1 6010/27/20 RETURN TO SENDER VACANT UNABLE TO FORWARD ...9326029814730623 97201538075 *1579-02003-27-28 VAC 8 C : and the second con **RIVER PLAN / SOUTH REACH Portland City Council Hearing** November 4, 2020 at 2 p.m. Due the COVID-19 pandemic, this City Council meeting is being held virtually. Watch City Council sessions live: portlandoregon.gov/video

Why am I receiving this notice?

You are receiving this notice because you responded in writing to the matter, testified at a previous related hearing, or have requested notice of this hearing.

What is this project about?

This project is an update to the *Willamette Greenway Plan* (1987) for an area along the Willamette River generally south of the Ross Island Bridge to the Portland city limits and the Riverdale/Dunthorpe neighborhood of unincorporated Multnomah County. This 20-year plan includes a future vision, policies, objectives and recommendations, including: Comprehensive Plan policy and map amendments, Zoning Map and Zoning Code changes, and an action plan. The plan also contains Scenic Resources and Natural Resources protection plans to support plan direction.

How can I review this proposal?

The River Plan/South Reach Recommended Draft includes the following:

- Volume 1: Policies, Objectives and Recommendations
- Volume 2: Scenic Resources Protection Plan
- Volume 3: Natural Resources Protection Plan
- Volume 4: Background Documents

To access the *River Plan / South Reach* documents, please visit the project website at <u>www.portland.gov/bps/river-plan/south-reach</u>. If you are unable to access these documents, please contact Jeff Caudill at the Bureau of Planning and Sustainability at 503-823-4572 or email bpsriverplan@portlandoregon.gov.

How can I participate?

- 1. Watch the public hearing (live stream and recorded). Access City Council's videos: portlandoregon.gov/video
- 2. Submit written testimony. Because this meeting will be held virtually, we strongly encourage electronic written testimony. Written testimony must be received by the time of the hearing and must include your name and address.

Use the Map App:	Use U.S. Mail:
portlandmaps.com/bps/mapapp Click on "River Plan/South Reach" then click the "Test button. Testifying in the Map App is as easy as sending an ema	1221 SW Fourth Avenue, Room 130

3. Testify at the City Council hearing. The hearing, on November 4, 2020 at 2 p.m., will be held virtually. You can use a computer, mobile device or telephone to testify during the hearing. To testify during the hearing, please register at the following link: www.portland.gov/bps/river-plan/south-reach. After registering, you will receive a confirmation email containing information about joining the virtual hearing. The deadline to sign up for the November 4, 2020, Council hearing is Tuesday, November 3, 2020, at 4 p.m. Individuals have three minutes to testify unless stated otherwise at the hearing. Email the Council Clerk at ccestimony@portlandoregon.gov with questions.

For more information

The Bureau of Planning and Sustainability is committed to providing meaningful access. For accommodations, modifications, translation, interpretation or other services, please contact at 503-823-7700 or use the City's TTY at 503-823-6868, or Oregon Relay Service at 711. Письменный или устный перевод Traducere sau Interpretare 翻译或传译 Chuyển Ngữ hoặc Phiên Dịch Traducción o Interpretación ການແປພາສາ ຫຼື ການອະທິບາຍ Письмовий або усний переклад | 翻訳または通訳 Turjumida ama Fasiraadda الترجمة التحريرية أر الشفهية www.portland.gov/bps/translation-interpretation-and-accommodation Bureau of Planning and Sustainability www.portland.gov/bps on. Practical Solutions U.S. POSTAGE >>> PITNEY BOWES **City of Portland, Oregon Bureau of Planning and Sustainability** ZIP 97204 \$ 000,38 1900 SW 4th Avenue, Suite 7100 02 1W Portland, Oregon 97201-5380 P514 0001392854 OCT. 09. 2020 **RIVER PLAN / SOUTH REACH RETURN SERVICE REQUESTED** DANNY CHENG 1235 NE HOGAN DR GRESHAM OF 9712 FE 1260 0010/17/20 RETURN TO SENDER NOT DELIVERABLE AS ADDRESSED UNABLE TO FORWARD *1579-82529-17-32 861 97281538875 HTF. . 필평문도문화단축단문구관공공한다 26 HRANNGB13588 **RIVER PLAN / SOUTH REACH** Portland City Council Hearing November 4, 2020 at 2 p.m. Due the COVID-19 pandemic, this City Council meeting is being held virtually.

Watch City Council sessions live: portlandoregon.gov/video

-

Why am I receiving this notice?

You are receiving this notice because you responded in writing to the matter, testified at a previous related hearing, or have requested notice of this hearing.

What is this project about?

This project is an update to the *Willamette Greenway Plan* (1987) for an area along the Willamette River generally south of the Ross Island Bridge to the Portland city limits and the Riverdale/Dunthorpe neighborhood of unincorporated Multnomah County. This 20-year plan includes a future vision, policies, objectives and recommendations, including: Comprehensive Plan policy and map amendments, Zoning Map and Zoning Code changes, and an action plan. The plan also contains Scenic Resources and Natural Resources protection plans to support plan direction.

How can I review this proposal?

The River Plan/South Reach Recommended Draft includes the following:

- Volume 1: Policies, Objectives and Recommendations
- Volume 2: Scenic Resources Protection Plan
- Volume 3: Natural Resources Protection Plan
- Volume 4: Background Documents

To access the *River Plan / South Reach* documents, please visit the project website at <u>www.portland.gov/bps/river-plan/south-reach</u>. If you are unable to access these documents, please contact Jeff Caudill at the Bureau of Planning and Sustainability at 503-823-4572 or email bpsriverplan@portlandoregon.gov.

How can I participate?

- 1. Watch the public hearing (live stream and recorded). Access City Council's videos: portlandoregon.gov/video
- 2. Submit written testimony. Because this meeting will be held virtually, we strongly encourage electronic written testimony. Written testimony must be received by the time of the hearing and must include your name and address.

Use the Map App:	Use U.S. Mail:
portlandmaps.com/bps/mapapp	City Council
Click on "River Plan/South Reach" then click the "Testify"	River Plan/South Reach Testimony
button.	1221 SW Fourth Avenue, Room 130
Testifying in the Map App is as easy as sending an email.	Portland, OR 97204

3. Testify at the City Council hearing. The hearing, on November 4, 2020 at 2 p.m., will be held virtually. You can use a computer, mobile device or telephone to testify during the hearing. To testify during the hearing, please register at the following link: www.portland.gov/bps/river-plan/south-reach. After registering, you will receive a confirmation email containing information about joining the virtual hearing. The deadline to sign up for the November 4, 2020, Council hearing is Tuesday, November 3, 2020, at 4 p.m. Individuals have three minutes to testify unless stated otherwise at the hearing. Email the Council Clerk at cctestimony@portlandoregon.gov with questions.

For more information

The Bureau of Planning and Sustainability is committed to providing meaningful access. For accommodations, modifications, translation, interpretation or other services, please contact at 503-823-7700 or use the City's TTY at 503-823-6868, or Oregon Relay Service at 711. Traducere sau Interpretare 翻译或传译 Письменный или устный перевод Chuyển Ngữ hoặc Phiên Dịch Traducción o interpretación ການແປພາສາ ຫຼື ການອະທິບາຍ Письмовий або усний переклад | 翻訳または通訳 Turjumida ama Fasiraadda الترجمة التحريرية أو الشفيية www.portland.gov/bps/translation-interpretation-and-accommodation Bureau of Planning and Sustainability www.portland.gov/bps Practical Solutions U.S. POSTAGE >> PITNEY BOWES City of Portland, Oregon **Bureau of Planning and Sustainability** ZIP 97204 \$ 000.3 1900 SW 4th Avenue, Suite 7100 Portland, Oregon 97201-5380 P514 000 (392790 OCT. 09. 2020 **RIVER PLAN / SOUTH REACH RETURN SERVICE REQUESTED** ELIZABETH SOUCIE 5885 SW MACADAM AVE MEE -<u>1260720C0010/15/20</u> RETURN TO SCHDER SOUCIE'LIZ 8441 SW 10TH AVE PORTLAND OR 97219-4519 FWD RETURN TO SENDER 119 HEAMAGB135380

RIVER PLAN / SOUTH REACH

Portland City Council Hearing November 4, 2020 at 2 p.m.

Due the COVID-19 pandemic, this City Council meeting is being held virtually.

Why am I receiving this notice?

You are receiving this notice because you responded in writing to the matter, testified at a previous related hearing, or have requested notice of this hearing.

What is this project about?

This project is an update to the *Willamette Greenway Plan* (1987) for an area along the Willamette River generally south of the Ross Island Bridge to the Portland city limits and the Riverdale/Dunthorpe neighborhood of unincorporated Multnomah County. This 20-year plan includes a future vision, policies, objectives and recommendations, including: Comprehensive Plan policy and map amendments, Zoning Map and Zoning Code changes, and an action plan. The plan also contains Scenic Resources and Natural Resources protection plans to support plan direction.

How can I review this proposal?

The River Plan/South Reach Recommended Draft includes the following:

- Volume 1: Policies, Objectives and Recommendations
- Volume 2: Scenic Resources Protection Plan
- Volume 3: Natural Resources Protection Plan
- Volume 4: Background Documents

To access the *River Plan / South Reach* documents, please visit the project website at <u>www.portland.gov/bps/river-plan/south-reach</u>. If you are unable to access these documents, please contact Jeff Caudill at the Bureau of Planning and Sustainability at 503-823-4572 or email bpsriverplan@portlandoregon.gov.

How can I participate?

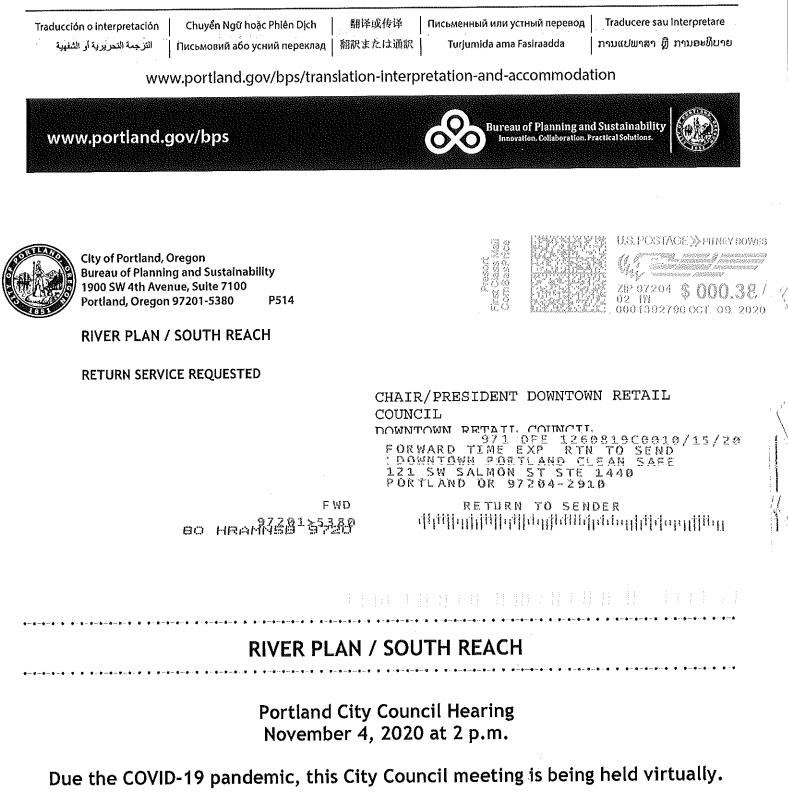
- 1. Watch the public hearing (live stream and recorded). Access City Council's videos: portlandoregon.gov/video
- 2. Submit written testimony. Because this meeting will be held virtually, we strongly encourage electronic written testimony. Written testimony must be received by the time of the hearing and must include your name and address.

Use the Map App:	Use U.S. Mail:
<u>portlandmaps.com/bps/mapapp</u>	City Council
Click on "River Plan/South Reach" then click the "Testify"	River Plan/South Reach Testimony
button.	1221 SW Fourth Avenue, Room 130
Testifying in the Map App is as easy as sending an email.	Portland, OR 97204

3. Testify at the City Council hearing. The hearing, on November 4, 2020 at 2 p.m., will be held virtually. You can use a computer, mobile device or telephone to testify during the hearing. To testify during the hearing, please register at the following link: www.portland.gov/bps/river-plan/south-reach. After registering, you will receive a confirmation email containing information about joining the virtual hearing. The deadline to sign up for the November 4, 2020, Council hearing is Tuesday, November 3, 2020, at 4 p.m. Individuals have three minutes to testify unless stated otherwise at the hearing. Email the Council Clerk at cctestimony@portlandoregon.gov with questions.

For more information

The Bureau of Planning and Sustainability is committed to providing meaningful access. For accommodations, modifications, translation, interpretation or other services, please contact at 503-823-7700 or use the City's TTY at 503-823-6868, or Oregon Relay Service at 711.



Why am I receiving this notice?

You are receiving this notice because you responded in writing to the matter, testified at a previous related hearing, or have requested notice of this hearing.

What is this project about?

This project is an update to the *Willamette Greenway Plan* (1987) for an area along the Willamette River generally south of the Ross Island Bridge to the Portland city limits and the Riverdale/Dunthorpe neighborhood of unincorporated Multnomah County. This 20-year plan includes a future vision, policies, objectives and recommendations, including: Comprehensive Plan policy and map amendments, Zoning Map and Zoning Code changes, and an action plan. The plan also contains Scenic Resources and Natural Resources protection plans to support plan direction.

How can I review this proposal?

The River Plan/South Reach Recommended Draft includes the following:

- Volume 1: Policies, Objectives and Recommendations
- Volume 2: Scenic Resources Protection Plan
- Volume 3: Natural Resources Protection Plan
- Volume 4: Background Documents

To access the *River Plan / South Reach* documents, please visit the project website at <u>www.portland.gov/bps/river-plan/south-reach</u>. If you are unable to access these documents, please contact Jeff Caudill at the Bureau of Planning and Sustainability at 503-823-4572 or email bpsriverplan@portlandoregon.gov.

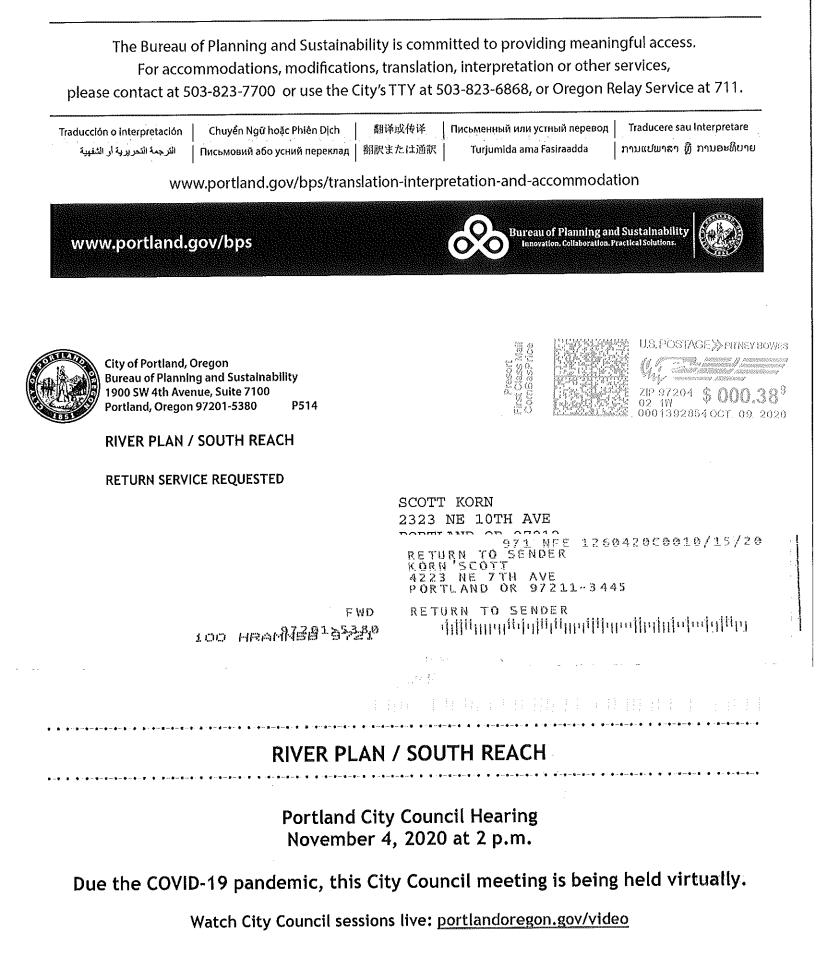
How can I participate?

- 1. Watch the public hearing (live stream and recorded). Access City Council's videos: portlandoregon.gov/video
- 2. Submit written testimony. Because this meeting will be held virtually, we strongly encourage electronic written testimony. Written testimony must be received by the time of the hearing and must include your name and address.

Use the Map App:	Use U.S. Mail:
<u>portlandmaps.com/bps/mapapp</u>	City Council
Click on "River Plan/South Reach" then click the "Testify"	River Plan/South Reach Testimony
button.	1221 SW Fourth Avenue, Room 130
Testifying in the Map App is as easy as sending an email.	Portland, OR 97204

3. Testify at the City Council hearing. The hearing, on November 4, 2020 at 2 p.m., will be held virtually. You can use a computer, mobile device or telephone to testify during the hearing. To testify during the hearing, please register at the following link: www.portland.gov/bps/river-plan/south-reach. After registering, you will receive a confirmation email containing information about joining the virtual hearing. The deadline to sign up for the November 4, 2020, Council hearing is Tuesday, November 3, 2020, at 4 p.m. Individuals have three minutes to testify unless stated otherwise at the hearing. Email the Council Clerk at ccestimony@portlandoregon.gov with questions.

For more information



Why am I receiving this notice?

You are receiving this notice because you responded in writing to the matter, testified at a previous related hearing, or have requested notice of this hearing.

What is this project about?

This project is an update to the *Willamette Greenway Plan* (1987) for an area along the Willamette River generally south of the Ross Island Bridge to the Portland city limits and the Riverdale/Dunthorpe neighborhood of unincorporated Multnomah County. This 20-year plan includes a future vision, policies, objectives and recommendations, including: Comprehensive Plan policy and map amendments, Zoning Map and Zoning Code changes, and an action plan. The plan also contains Scenic Resources and Natural Resources protection plans to support plan direction.

How can I review this proposal?

The River Plan/South Reach Recommended Draft includes the following:

- Volume 1: Policies, Objectives and Recommendations
- Volume 2: Scenic Resources Protection Plan
- Volume 3: Natural Resources Protection Plan
- Volume 4: Background Documents

To access the *River Plan / South Reach* documents, please visit the project website at <u>www.portland.gov/bps/river-plan/south-reach</u>. If you are unable to access these documents, please contact Jeff Caudill at the Bureau of Planning and Sustainability at 503-823-4572 or email bpsriverplan@portlandoregon.gov.

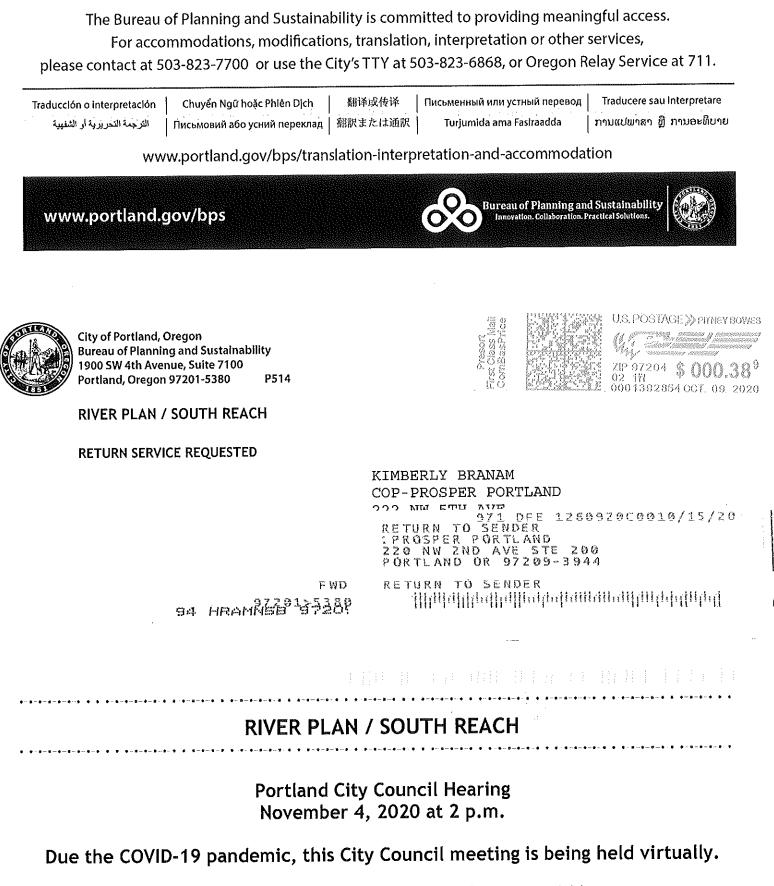
How can I participate?

- 1. Watch the public hearing (live stream and recorded). Access City Council's videos: portlandoregon.gov/video
- 2. Submit written testimony. Because this meeting will be held virtually, we strongly encourage electronic written testimony. Written testimony must be received by the time of the hearing and must include your name and address.

Use the Map App:	Use U.S. Mail:
portlandmaps.com/bps/mapapp	City Council
Click on "River Plan/South Reach" then click the "Testify"	River Plan/South Reach Testimony
button.	1221 SW Fourth Avenue, Room 130
Testifying in the Map App is as easy as sending an email.	Portland, OR 97204

3. Testify at the City Council hearing. The hearing, on November 4, 2020 at 2 p.m., will be held virtually. You can use a computer, mobile device or telephone to testify during the hearing. To testify during the hearing, please register at the following link: www.portland.gov/bps/river-plan/south-reach. After registering, you will receive a confirmation email containing information about joining the virtual hearing. The deadline to sign up for the November 4, 2020, Council hearing is Tuesday, November 3, 2020, at 4 p.m. Individuals have three minutes to testify unless stated otherwise at the hearing. Email the Council Clerk at ccestimony@portlandoregon.gov with questions.

For more information



Why am I receiving this notice?

You are receiving this notice because you responded in writing to the matter, testified at a previous related hearing, or have requested notice of this hearing.

What is this project about?

This project is an update to the *Willamette Greenway Plan* (1987) for an area along the Willamette River generally south of the Ross Island Bridge to the Portland city limits and the Riverdale/Dunthorpe neighborhood of unincorporated Multnomah County. This 20-year plan includes a future vision, policies, objectives and recommendations, including: Comprehensive Plan policy and map amendments, Zoning Map and Zoning Code changes, and an action plan. The plan also contains Scenic Resources and Natural Resources protection plans to support plan direction.

How can I review this proposal?

The River Plan/South Reach Recommended Draft includes the following:

- Volume 1: Policies, Objectives and Recommendations
- Volume 2: Scenic Resources Protection Plan
- Volume 3: Natural Resources Protection Plan
- Volume 4: Background Documents

To access the *River Plan / South Reach* documents, please visit the project website at <u>www.portland.gov/bps/river-plan/south-reach</u>. If you are unable to access these documents, please contact Jeff Caudill at the Bureau of Planning and Sustainability at 503-823-4572 or email bpsriverplan@portlandoregon.gov.

How can I participate?

- 1. Watch the public hearing (live stream and recorded). Access City Council's videos: portlandoregon.gov/video
- 2. Submit written testimony. Because this meeting will be held virtually, we strongly encourage electronic written testimony. Written testimony must be received by the time of the hearing and must include your name and address.

Use the Map App:	Use U.S. Mail:
button.	City Council River Plan/South Reach Testimony 1221 SW Fourth Avenue, Room 130 Portland, OR 97204

3. Testify at the City Council hearing. The hearing, on November 4, 2020 at 2 p.m., will be held virtually. You can use a computer, mobile device or telephone to testify during the hearing. To testify during the hearing, please register at the following link: www.portland.gov/bps/river-plan/south-reach. After registering, you will receive a confirmation email containing information about joining the virtual hearing. The deadline to sign up for the November 4, 2020, Council hearing is Tuesday, November 3, 2020, at 4 p.m. Individuals have three minutes to testify unless stated otherwise at the hearing. Email the Council Clerk at cctestimony@portlandoregon.gov with questions.

For more information

The Bureau of Planning and Sustainability is committed to providing meaningful access. For accommodations, modifications, translation, interpretation or other services, please contact at 503-823-7700 or use the City's TTY at 503-823-6868, or Oregon Relay Service at 711. 翻译或传译 Письменный или устный перевод Traducere sau Interpretare Chuyển Ngữ hoặc Phiên Dịch Traducción o interpretación Письмовий або усний переклад | 翻訳または通訳 | Turjumida ama Fasiraadda ການແປພາສາ ຫຼື ການອະທິບາຍ الترجمة التحريرية أو الشفهية www.portland.gov/bps/translation-interpretation-and-accommodation Bureau of Planning and Sustainability www.portland.gov/bps oration, Practical Solutions U.S. POSTAGE >> PILNEY BOWES City of Portland, Oregon **Bureau of Planning and Sustainability** 1900 SW 4th Avenue, Suite 7100 ZP 97204 \$ 000. Portland, Oregon 97201-5380 P514 02 17 0001392790 OCT. 09. 201 **RIVER PLAN / SOUTH REACH RETURN SERVICE REQUESTED** KALLE CRAFTON 1225 NW 25TH AVE חולדס סה הזאג.וידָסָהָס MEE <u> 971</u> 126092000010/15/20 RETURN TO SEN TRAFTON KALLE SENDER TRAFTOR KALLE GEORGE 3169 NE IRVING ST PORTLAND OR 97232-2506 E MD RETURN TO SENDER 97201>5380 HRAMNSA 972 9E RIVER PLAN / SOUTH REACH **Portland City Council Hearing** November 4, 2020 at 2 p.m.

Due the COVID-19 pandemic, this City Council meeting is being held virtually.

Why am I receiving this notice?

You are receiving this notice because you responded in writing to the matter, testified at a previous related hearing, or have requested notice of this hearing.

What is this project about?

This project is an update to the *Willamette Greenway Plan* (1987) for an area along the Willamette River generally south of the Ross Island Bridge to the Portland city limits and the Riverdale/Dunthorpe neighborhood of unincorporated Multnomah County. This 20-year plan includes a future vision, policies, objectives and recommendations, including: Comprehensive Plan policy and map amendments, Zoning Map and Zoning Code changes, and an action plan. The plan also contains Scenic Resources and Natural Resources protection plans to support plan direction.

How can I review this proposal?

The River Plan/South Reach Recommended Draft includes the following:

- Volume 1: Policies, Objectives and Recommendations
- Volume 2: Scenic Resources Protection Plan
- Volume 3: Natural Resources Protection Plan
- Volume 4: Background Documents

To access the *River Plan / South Reach* documents, please visit the project website at <u>www.portland.gov/bps/river-plan/south-reach</u>. If you are unable to access these documents, please contact Jeff Caudill at the Bureau of Planning and Sustainability at 503-823-4572 or email bpsriverplan@portlandoregon.gov.

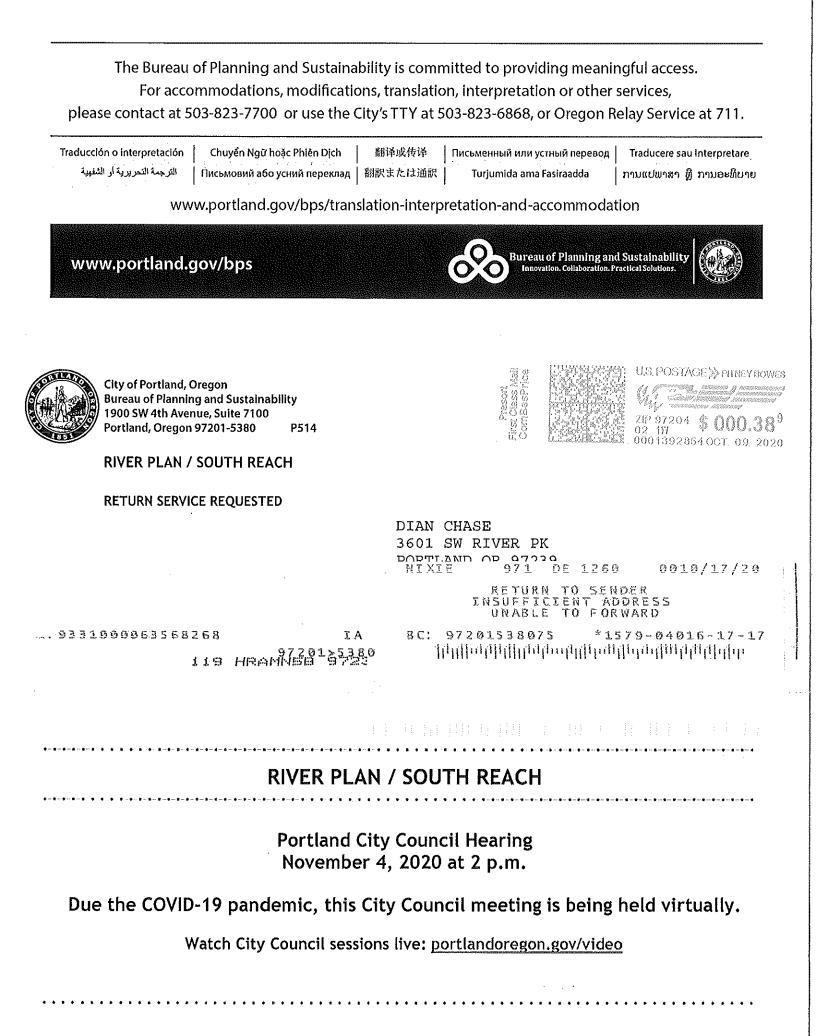
How can I participate?

- 1. Watch the public hearing (live stream and recorded). Access City Council's videos: portlandoregon.gov/video
- 2. Submit written testimony. Because this meeting will be held virtually, we strongly encourage electronic written testimony. Written testimony must be received by the time of the hearing and must include your name and address.

Use the Map App:	Use U.S. Mail:
portlandmaps.com/bps/mapapp	City Council
Click on "River Plan/South Reach" then click the "Testify"	River Plan/South Reach Testimony
button.	1221 SW Fourth Avenue, Room 130
Testifying in the Map App is as easy as sending an email.	Portland, OR 97204

3. Testify at the City Council hearing. The hearing, on November 4, 2020 at 2 p.m., will be held virtually. You can use a computer, mobile device or telephone to testify during the hearing. To testify during the hearing, please register at the following link: www.portland.gov/bps/river-plan/south-reach. After registering, you will receive a confirmation email containing information about joining the virtual hearing. The deadline to sign up for the November 4, 2020, Council hearing is Tuesday, November 3, 2020, at 4 p.m. Individuals have three minutes to testify unless stated otherwise at the hearing. Email the Council Clerk at ccestimony@portlandoregon.gov with questions.

For more information



Why am I receiving this notice?

You are receiving this notice because you responded in writing to the matter, testified at a previous related hearing, or have requested notice of this hearing.

What is this project about?

This project is an update to the *Willamette Greenway Plan* (1987) for an area along the Willamette River generally south of the Ross Island Bridge to the Portland city limits and the Riverdale/Dunthorpe neighborhood of unincorporated Multnomah County. This 20-year plan includes a future vision, policies, objectives and recommendations, including: Comprehensive Plan policy and map amendments, Zoning Map and Zoning Code changes, and an action plan. The plan also contains Scenic Resources and Natural Resources protection plans to support plan direction.

How can I review this proposal?

The River Plan/South Reach Recommended Draft includes the following:

- Volume 1: Policies, Objectives and Recommendations
- Volume 2: Scenic Resources Protection Plan
- Volume 3: Natural Resources Protection Plan
- Volume 4: Background Documents

To access the *River Plan / South Reach* documents, please visit the project website at <u>www.portland.gov/bps/river-plan/south-reach</u>. If you are unable to access these documents, please contact Jeff Caudill at the Bureau of Planning and Sustainability at 503-823-4572 or email bpsriverplan@portlandoregon.gov.

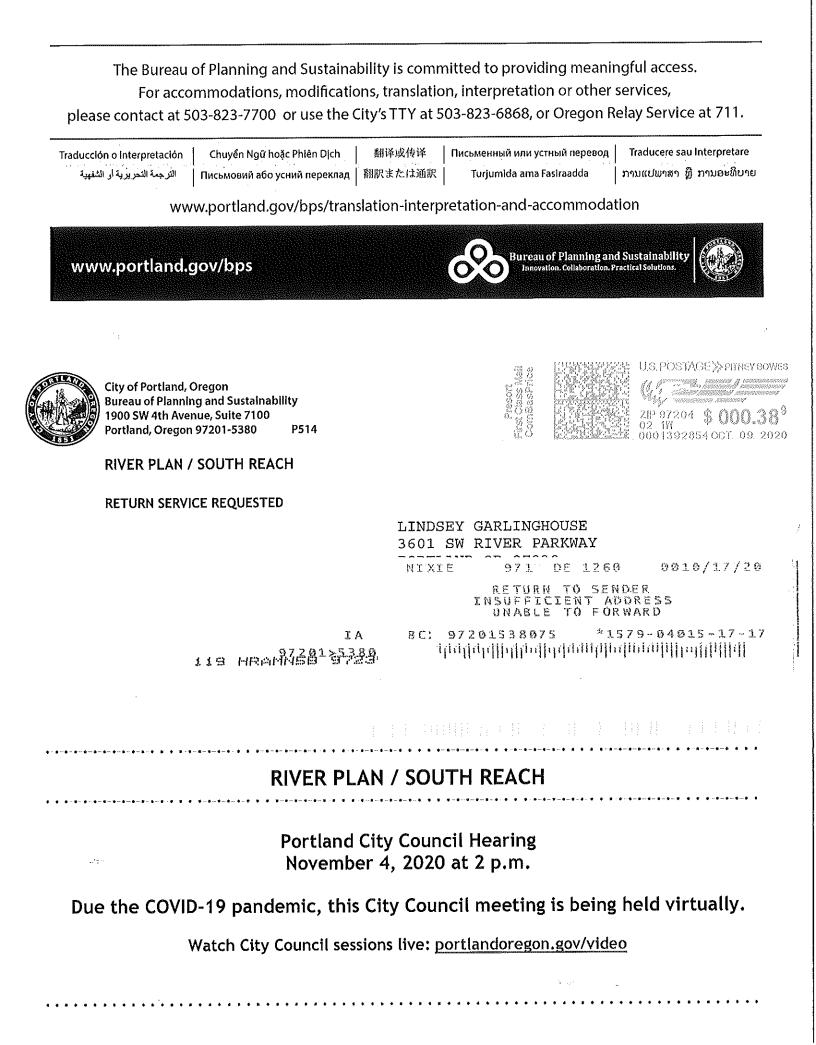
How can I participate?

- 1. Watch the public hearing (live stream and recorded). Access City Council's videos: portlandoregon.gov/video
- 2. Submit written testimony. Because this meeting will be held virtually, we strongly encourage electronic written testimony. Written testimony must be received by the time of the hearing and must include your name and address.

Use the Map App:	Use U.S. Mail:
portlandmaps.com/bps/mapapp	City Council
Click on "River Plan/South Reach" then click the "Testify"	River Plan/South Reach Testimony
button.	1221 SW Fourth Avenue, Room 130
Testifying in the Map App is as easy as sending an email.	Portland, OR 97204

3. Testify at the City Council hearing. The hearing, on November 4, 2020 at 2 p.m., will be held virtually. You can use a computer, mobile device or telephone to testify during the hearing. To testify during the hearing, please register at the following link: www.portland.gov/bps/river-plan/south-reach. After registering, you will receive a confirmation email containing information about joining the virtual hearing. The deadline to sign up for the November 4, 2020, Council hearing is Tuesday, November 3, 2020, at 4 p.m. Individuals have three minutes to testify unless stated otherwise at the hearing. Email the Council Clerk at cctestimony@portlandoregon.gov with questions.

For more information



Why am I receiving this notice?

You are receiving this notice because you responded in writing to the matter, testified at a previous related hearing, or have requested notice of this hearing.

What is this project about?

This project is an update to the *Willamette Greenway Plan* (1987) for an area along the Willamette River generally south of the Ross Island Bridge to the Portland city limits and the Riverdale/Dunthorpe neighborhood of unincorporated Multnomah County. This 20-year plan includes a future vision, policies, objectives and recommendations, including: Comprehensive Plan policy and map amendments, Zoning Map and Zoning Code changes, and an action plan. The plan also contains Scenic Resources and Natural Resources protection plans to support plan direction.

How can I review this proposal?

The River Plan/South Reach Recommended Draft includes the following:

- Volume 1: Policies, Objectives and Recommendations
- Volume 2: Scenic Resources Protection Plan
- Volume 3: Natural Resources Protection Plan
- Volume 4: Background Documents

To access the *River Plan / South Reach* documents, please visit the project website at <u>www.portland.gov/bps/river-plan/south-reach</u>. If you are unable to access these documents, please contact Jeff Caudill at the Bureau of Planning and Sustainability at 503-823-4572 or email bpsriverplan@portlandoregon.gov.

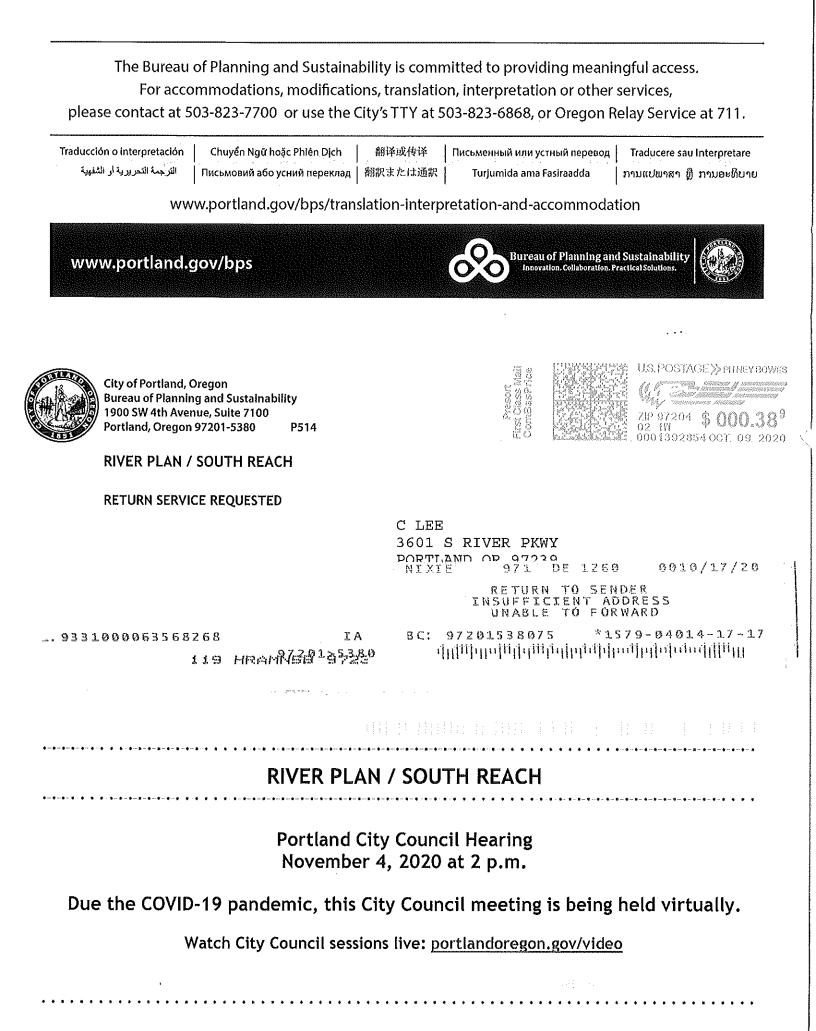
How can I participate?

- 1. Watch the public hearing (live stream and recorded). Access City Council's videos: portlandoregon.gov/video
- 2. Submit written testimony. Because this meeting will be held virtually, we strongly encourage electronic written testimony. Written testimony must be received by the time of the hearing and must include your name and address.

Use the Map App:	Use U.S. Mail:
portlandmaps.com/bps/mapapp	City Council
Click on "River Plan/South Reach" then click the "Testify"	River Plan/South Reach Testimony
button.	1221 SW Fourth Avenue, Room 130
Testifying in the Map App is as easy as sending an email.	Portland, OR 97204

3. Testify at the City Council hearing. The hearing, on November 4, 2020 at 2 p.m., will be held virtually. You can use a computer, mobile device or telephone to testify during the hearing. To testify during the hearing, please register at the following link: www.portland.gov/bps/river-plan/south-reach. After registering, you will receive a confirmation email containing information about joining the virtual hearing. The deadline to sign up for the November 4, 2020, Council hearing is Tuesday, November 3, 2020, at 4 p.m. Individuals have three minutes to testify unless stated otherwise at the hearing. Email the Council Clerk at ccestimony@portlandoregon.gov with questions.

For more information



Why am I receiving this notice?

You are receiving this notice because you responded in writing to the matter, testified at a previous related hearing, or have requested notice of this hearing.

What is this project about?

This project is an update to the *Willamette Greenway Plan* (1987) for an area along the Willamette River generally south of the Ross Island Bridge to the Portland city limits and the Riverdale/Dunthorpe neighborhood of unincorporated Multnomah County. This 20-year plan includes a future vision, policies, objectives and recommendations, including: Comprehensive Plan policy and map amendments, Zoning Map and Zoning Code changes, and an action plan. The plan also contains Scenic Resources and Natural Resources protection plans to support plan direction.

How can I review this proposal?

The River Plan/South Reach Recommended Draft includes the following:

- Volume 1: Policies, Objectives and Recommendations
- Volume 2: Scenic Resources Protection Plan
- Volume 3: Natural Resources Protection Plan
- Volume 4: Background Documents

To access the *River Plan / South Reach* documents, please visit the project website at <u>www.portland.gov/bps/river-plan/south-reach</u>. If you are unable to access these documents, please contact Jeff Caudill at the Bureau of Planning and Sustainability at 503-823-4572 or email bpsriverplan@portlandoregon.gov.

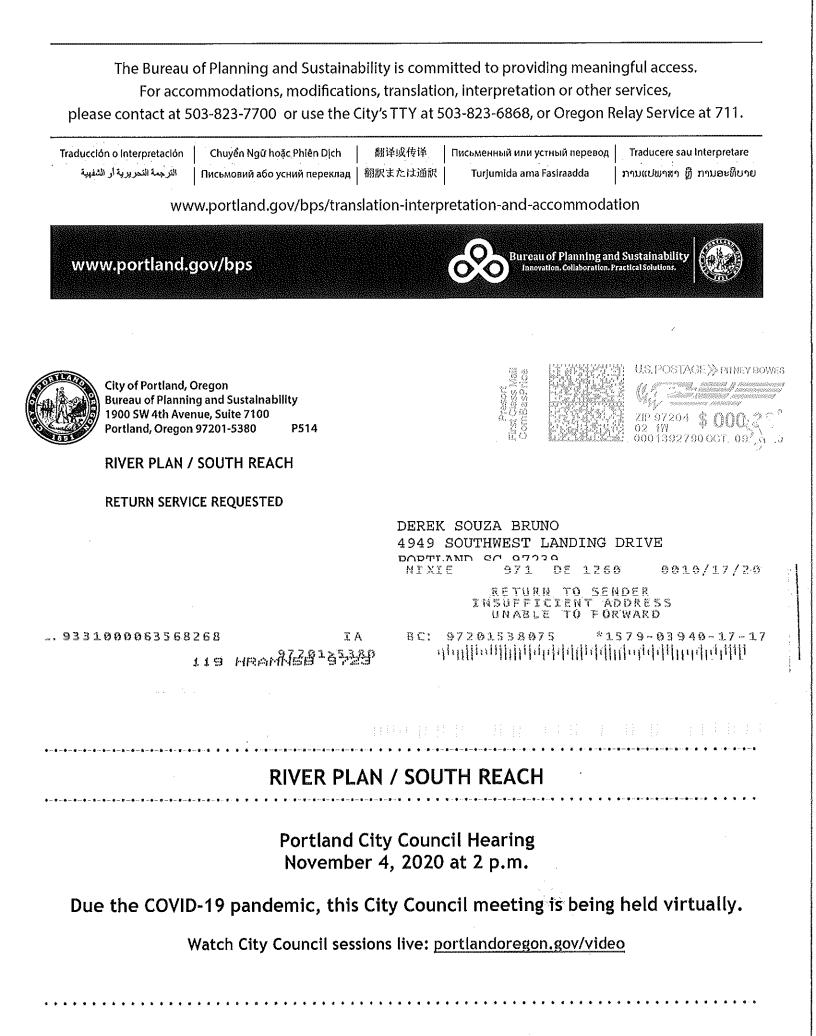
How can I participate?

- 1. Watch the public hearing (live stream and recorded). Access City Council's videos: portlandoregon.gov/video
- 2. Submit written testimony. Because this meeting will be held virtually, we strongly encourage electronic written testimony. Written testimony must be received by the time of the hearing and must include your name and address.

Use the Map App:	Use U.S. Mail:
<u>portlandmaps.com/bps/mapapp</u> Click on "River Plan/South Reach" then click the "Testify" button. Testifying in the Map App is as easy as sending an email.	City Council River Plan/South Reach Testimony 1221 SW Fourth Avenue, Room 130 Portland, OR 97204

3. Testify at the City Council hearing. The hearing, on November 4, 2020 at 2 p.m., will be held virtually. You can use a computer, mobile device or telephone to testify during the hearing. To testify during the hearing, please register at the following link: www.portland.gov/bps/river-plan/south-reach. After registering, you will receive a confirmation email containing information about joining the virtual hearing. The deadline to sign up for the November 4, 2020, Council hearing is Tuesday, November 3, 2020, at 4 p.m. Individuals have three minutes to testify unless stated otherwise at the hearing. Email the Council Clerk at cottestimony@portlandoregon.gov with questions.

For more information



Why am I receiving this notice?

You are receiving this notice because you responded in writing to the matter, testified at a previous related hearing, or have requested notice of this hearing.

What is this project about?

This project is an update to the Willamette Greenway Plan (1987) for an area along the Willamette River generally south of the Ross Island Bridge to the Portland city limits and the Riverdale/Dunthorpe neighborhood of unincorporated Multhomah County. This 20-year plan includes a future vision, policies, objectives and recommendations, including: Comprehensive Plan policy and map amendments, Zoning Map and Zoning Code changes, and an action plan. The plan also contains Scenic Resources and Natural Resources protection plans to support plan direction.

How can I review this proposal?

The River Plan/South Reach Recommended Draft includes the following:

- Volume 1: Policies, Objectives and Recommendations
- Volume 2: Scenic Resources Protection Plan
- Volume 3: Natural Resources Protection Plan
- Volume 4: Background Documents

To access the River Plan / South Reach documents, please visit the project website at www.portland.gov/bps/riverplan/south-reach. If you are unable to access these documents, please contact Jeff Caudill at the Bureau of Planning and Sustainability at 503-823-4572 or email bpsriverplan@portlandoregon.gov.

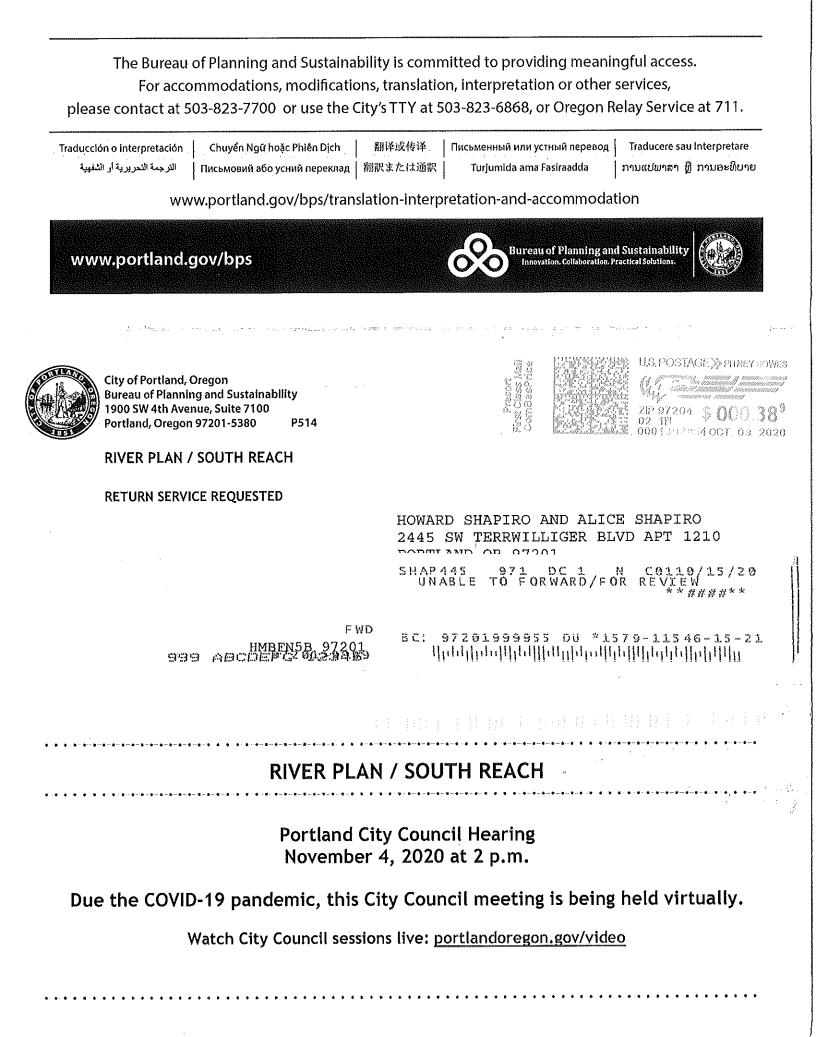
How can I participate?

- 1. Watch the public hearing (live stream and recorded). Access City Council's videos: portlandoregon.gov/video
- 2. Submit written testimony. Because this meeting will be held virtually, we strongly encourage electronic written testimony. Written testimony must be received by the time of the hearing and must include your name and address.

Use the Map App:	Use U.S. Mail:	
portlandmaps.com/bps/mapapp Click on "River Plan/South Reach" then click the "Testify" button. Testifying in the Map App is as easy as sending an email.	City Council River Plan/South Reach Testimony 1221 SW Fourth Avenue, Room 130 Portland, OR 97204	

3. Testify at the City Council hearing. The hearing, on November 4, 2020 at 2 p.m., will be held virtually. You can use a computer, mobile device or telephone to testify during the hearing. To testify during the hearing, please register at the following link: www.portland.gov/bps/river-plan/south-reach. After registering, you will receive a confirmation email containing information about joining the virtual hearing. The deadline to sign up for the November 4, 2020, Council hearing is Tuesday, November 3, 2020, at 4 p.m. Individuals have three minutes to testify unless stated otherwise at the hearing. Email the Council Clerk at cctestimony@portlandoregon.gov with questions.

For more information



Why am I receiving this notice?

You are receiving this notice because you responded in writing to the matter, testified at a previous related hearing, or have requested notice of this hearing.

What is this project about?

This project is an update to the *Willamette Greenway Plan* (1987) for an area along the Willamette River generally south of the Ross Island Bridge to the Portland city limits and the Riverdale/Dunthorpe neighborhood of unincorporated Multnomah County. This 20-year plan includes a future vision, policies, objectives and recommendations, including: Comprehensive Plan policy and map amendments, Zoning Map and Zoning Code changes, and an action plan. The plan also contains Scenic Resources and Natural Resources protection plans to support plan direction.

How can I review this proposal?

The River Plan/South Reach Recommended Draft includes the following:

- Volume 1: Policies, Objectives and Recommendations
- Volume 2: Scenic Resources Protection Plan
- Volume 3: Natural Resources Protection Plan
- Volume 4: Background Documents

To access the *River Plan / South Reach* documents, please visit the project website at <u>www.portland.gov/bps/river-plan/south-reach</u>. If you are unable to access these documents, please contact Jeff Caudill at the Bureau of Planning and Sustainability at 503-823-4572 or email bpsriverplan@portlandoregon.gov.

How can I participate?

- 1. Watch the public hearing (live stream and recorded). Access City Council's videos: portlandoregon.gov/video
- 2. Submit written testimony. Because this meeting will be held virtually, we strongly encourage electronic written testimony. Written testimony must be received by the time of the hearing and must include your name and address.

Use the Map App:	Use U.S. Mail:
<u>portlandmaps.com/bps/mapapp</u>	City Council
Click on "River Plan/South Reach" then click the "Testify"	River Plan/South Reach Testimony
button.	1221 SW Fourth Avenue, Room 130
Testifying in the Map App is as easy as sending an email.	Portland, OR 97204

3. Testify at the City Council hearing. The hearing, on November 4, 2020 at 2 p.m., will be held virtually. You can use a computer, mobile device or telephone to testify during the hearing. To testify during the hearing, please register at the following link: www.portland.gov/bps/river-plan/south-reach. After registering, you will receive a confirmation email containing information about joining the virtual hearing. The deadline to sign up for the November 4, 2020, Council hearing is Tuesday, November 3, 2020, at 4 p.m. Individuals have three minutes to testify unless stated otherwise at the hearing. Email the Council Clerk at cctestimony@portlandoregon.gov with questions.

For more information

The Bureau of Planning and Sustainability is committed to providing meaningful access. For accommodations, modifications, translation, interpretation or other services, please contact at 503-823-7700 or use the City's TTY at 503-823-6868, or Oregon Relay Service at 711. Chuyển Ngữ hoặc Phiên Dịch 翻译或传译 Traducción o interpretación Письменный или устный перевод Traducere sau Interpretare الترجمة التحريرية أو الشفيية Письмовий або усний переклад | 翻訳または通訳 Turjumida ama Fasiraadda ການແປພາສາ ຫຼື ການອະທິບາຍ www.portland.gov/bps/translation-interpretation-and-accommodation Bureau of Planning and Sustainability www.portland.gov/bps tion, Collaboration, Practical Solutions, U.S. POSTAGE SPIENEY BOWES City of Portland, Oregon **Bureau of Planning and Sustainability** 1900 SW 4th Avenue, Suite 7100 ZP 97204 \$ 000.389 Portland, Oregon 97201-5380 P514 02 12 0001392854 OCT. 09. 20/ **RIVER PLAN / SOUTH REACH RETURN SERVICE REQUESTED** KYENNE WILLIAMS 1620 NE BROADWAY ST NIXIE 971 DE 1260 0010/17/20 RETURN TO SENDER INSUFFICIENT ADDRESS UNABLE TO FORWARD UTFK1:9325829814 ΙA 80: 97291538975 *1528-57528-17-32 97201>5380 125 HRAMNED 9723 **RIVER PLAN / SOUTH REACH** Portland City Council Hearing November 4, 2020 at 2 p.m. Due the COVID-19 pandemic, this City Council meeting is being held virtually.

Why am I receiving this notice?

You are receiving this notice because you responded in writing to the matter, testified at a previous related hearing, or have requested notice of this hearing.

What is this project about?

This project is an update to the *Willamette Greenway Plan* (1987) for an area along the Willamette River generally south of the Ross Island Bridge to the Portland city limits and the Riverdale/Dunthorpe neighborhood of unincorporated Multnomah County. This 20-year plan includes a future vision, policies, objectives and recommendations, including: Comprehensive Plan policy and map amendments, Zoning Map and Zoning Code changes, and an action plan. The plan also contains Scenic Resources and Natural Resources protection plans to support plan direction.

How can I review this proposal?

The River Plan/South Reach Recommended Draft includes the following:

- Volume 1: Policies, Objectives and Recommendations
- Volume 2: Scenic Resources Protection Plan
- Volume 3: Natural Resources Protection Plan
- Volume 4: Background Documents

To access the *River Plan / South Reach* documents, please visit the project website at <u>www.portland.gov/bps/river-plan/south-reach</u>. If you are unable to access these documents, please contact Jeff Caudill at the Bureau of Planning and Sustainability at 503-823-4572 or email bpsriverplan@portlandoregon.gov.

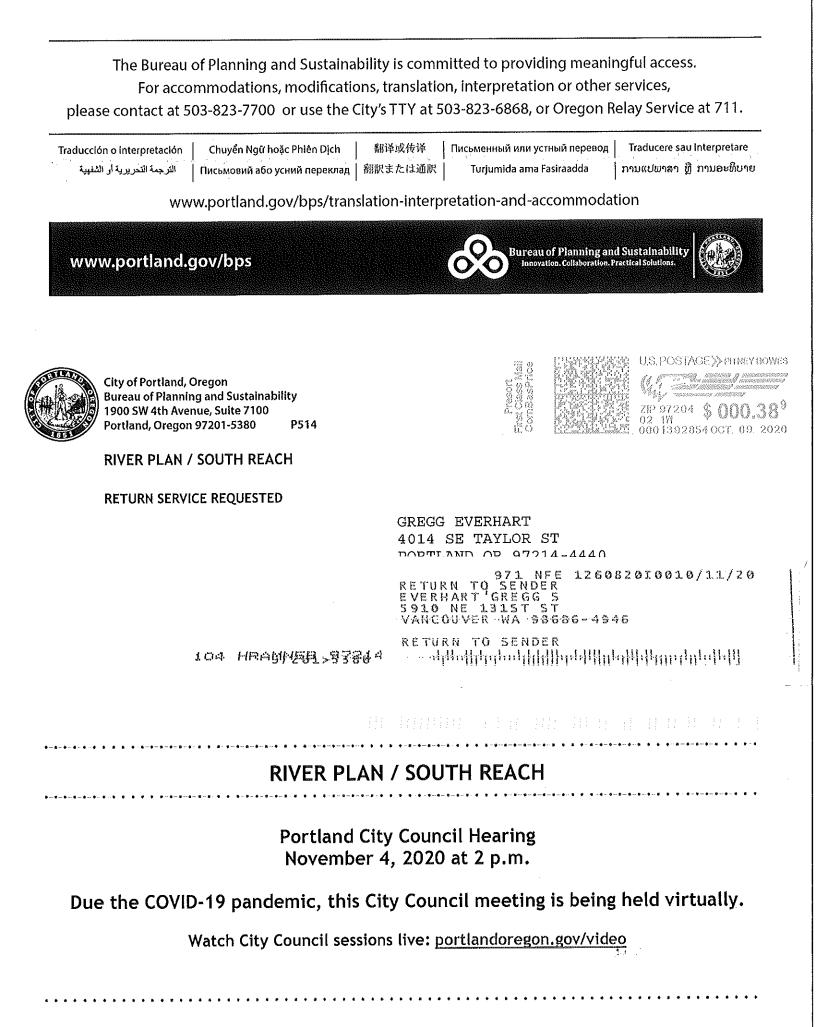
How can | participate?

- 1. Watch the public hearing (live stream and recorded). Access City Council's videos: portlandoregon.gov/video
- 2. Submit written testimony. Because this meeting will be held virtually, we strongly encourage electronic written testimony. Written testimony must be received by the time of the hearing and must include your name and address.

Use the Map App:	Use U.S. Mail:
<u>portlandmaps.com/bps/mapapp</u>	City Council
Click on "River Plan/South Reach" then click the "Testify"	River Plan/South Reach Testimony
button.	1221 SW Fourth Avenue, Room 130
Testifying in the Map App is as easy as sending an email.	Portland, OR 97204

3. Testify at the City Council hearing. The hearing, on November 4, 2020 at 2 p.m., will be held virtually. You can use a computer, mobile device or telephone to testify during the hearing. To testify during the hearing, please register at the following link: www.portland.gov/bps/river-plan/south-reach. After registering, you will receive a confirmation email containing information about joining the virtual hearing. The deadline to sign up for the November 4, 2020, Council hearing is Tuesday, November 3, 2020, at 4 p.m. Individuals have three minutes to testify unless stated otherwise at the hearing. Email the Council Clerk at ccestimony@portlandoregon.gov with questions.

For more information



Why am I receiving this notice?

You are receiving this notice because you responded in writing to the matter, testified at a previous related hearing, or have requested notice of this hearing.

What is this project about?

This project is an update to the *Willamette Greenway Plan* (1987) for an area along the Willamette River generally south of the Ross Island Bridge to the Portland city limits and the Riverdale/Dunthorpe neighborhood of unincorporated Multnomah County. This 20-year plan includes a future vision, policies, objectives and recommendations, including: Comprehensive Plan policy and map amendments, Zoning Map and Zoning Code changes, and an action plan. The plan also contains Scenic Resources and Natural Resources protection plans to support plan direction.

How can I review this proposal?

The River Plan/South Reach Recommended Draft includes the following:

- Volume 1: Policies, Objectives and Recommendations
- Volume 2: Scenic Resources Protection Plan
- Volume 3: Natural Resources Protection Plan
- Volume 4: Background Documents

To access the *River Plan / South Reach* documents, please visit the project website at <u>www.portland.gov/bps/river-plan/south-reach</u>. If you are unable to access these documents, please contact Jeff Caudill at the Bureau of Planning and Sustainability at 503-823-4572 or email bpsriverplan@portlandoregon.gov.

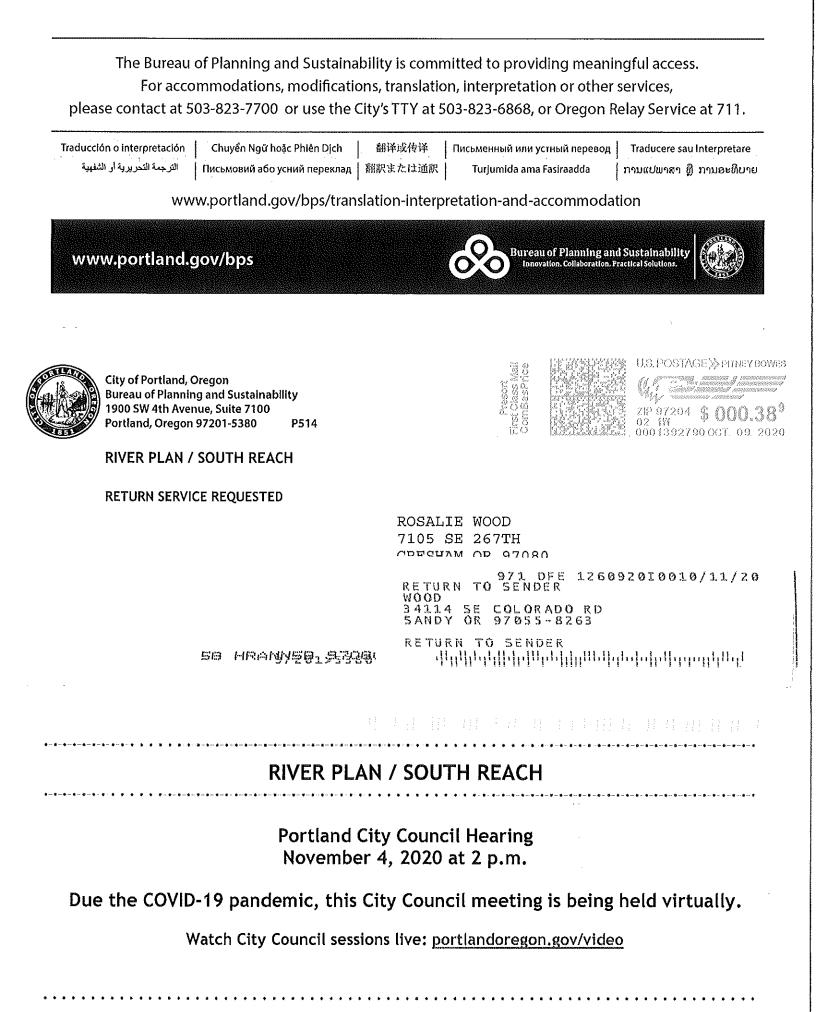
How can I participate?

- 1. Watch the public hearing (live stream and recorded). Access City Council's videos: portlandoregon.gov/video
- 2. Submit written testimony. Because this meeting will be held virtually, we strongly encourage electronic written testimony. Written testimony must be received by the time of the hearing and must include your name and address.

Use the Map App:	Use U.S. Mail:
<u>portlandmaps.com/bps/mapapp</u>	City Council
Click on "River Plan/South Reach" then click the "Testify"	River Plan/South Reach Testimony
button.	1221 SW Fourth Avenue, Room 130
Testifying in the Map App is as easy as sending an email.	Portland, OR 97204

3. Testify at the City Council hearing. The hearing, on November 4, 2020 at 2 p.m., will be held virtually. You can use a computer, mobile device or telephone to testify during the hearing. To testify during the hearing, please register at the following link: www.portland.gov/bps/river-plan/south-reach. After registering, you will receive a confirmation email containing information about joining the virtual hearing. The deadline to sign up for the November 4, 2020, Council hearing is Tuesday, November 3, 2020, at 4 p.m. Individuals have three minutes to testify unless stated otherwise at the hearing. Email the Council Clerk at cctestimony@portlandoregon.gov with questions.

For more information



Why am I receiving this notice?

You are receiving this notice because you responded in writing to the matter, testified at a previous related hearing, or have requested notice of this hearing.

What is this project about?

This project is an update to the *Willamette Greenway Plan* (1987) for an area along the Willamette River generally south of the Ross Island Bridge to the Portland city limits and the Riverdale/Dunthorpe neighborhood of unincorporated Multnomah County. This 20-year plan includes a future vision, policies, objectives and recommendations, including: Comprehensive Plan policy and map amendments, Zoning Map and Zoning Code changes, and an action plan. The plan also contains Scenic Resources and Natural Resources protection plans to support plan direction.

How can I review this proposal?

The River Plan/South Reach Recommended Draft includes the following:

- Volume 1: Policies, Objectives and Recommendations
- Volume 2: Scenic Resources Protection Plan
- Volume 3: Natural Resources Protection Plan
- Volume 4: Background Documents

To access the *River Plan / South Reach* documents, please visit the project website at <u>www.portland.gov/bps/river-plan/south-reach</u>. If you are unable to access these documents, please contact Jeff Caudill at the Bureau of Planning and Sustainability at 503-823-4572 or email bpsriverplan@portlandoregon.gov.

How can I participate?

- 1. Watch the public hearing (live stream and recorded). Access City Council's videos: portlandoregon.gov/video
- 2. Submit written testimony. Because this meeting will be held virtually, we strongly encourage electronic written testimony. Written testimony must be received by the time of the hearing and must include your name and address.

Use the Map App:	Use U.S. Mail:
portlandmaps.com/bps/mapapp Click on "River Plan/South Reach" then click the "Testify" button.	City Council River Plan/South Reach Testimony 1221 SW Fourth Avenue, Room 130 Portland, OR 97204

3. Testify at the City Council hearing. The hearing, on November 4, 2020 at 2 p.m., will be held virtually. You can use a computer, mobile device or telephone to testify during the hearing. To testify during the hearing, please register at the following link: www.portland.gov/bps/river-plan/south-reach. After registering, you will receive a confirmation email containing information about joining the virtual hearing. The deadline to sign up for the November 4, 2020, Council hearing is Tuesday, November 3, 2020, at 4 p.m. Individuals have three minutes to testify unless stated otherwise at the hearing. Email the Council Clerk at ccestimony@portlandoregon.gov with questions.

For more information