

Why am I receiving this notice?

You are receiving this notice because you have expressed interest in being notified of certain Bureau of Planning and Sustainability projects, you are on one of our advisory groups, or you are a member of a neighborhood or business association.

What is this project about?

This project is an update to the *Willamette Greenway Plan* (1987) for an area along the Willamette River generally south of the Ross Island Bridge to the Portland city limits and the Riverdale/Dunthorpe neighborhood of unincorporated Multnomah County. This 20-year plan includes a future vision, policies, objectives and recommendations, including: Comprehensive Plan policy and map amendments, Zoning Map and Zoning Code changes, and an action plan. The plan also contains Scenic Resources and Natural Resources protection plans to support plan direction.

How can I review this proposal?

The River Plan/South Reach Proposed Draft includes the following:

- Volume 1: Policies, Objectives and Recommendations
- Volume 2: Scenic Resources Protection Plan
- Volume 3: Natural Resources Protection Plan

These documents are available on the project website at <u>www.portland.gov/south-reach</u> Hard copies are available at our office at 1900 SW 4th Avenue, 7th Floor. Contact the bureau receptionist for a copy at 503-823-7700.

How can I comment on this proposal?

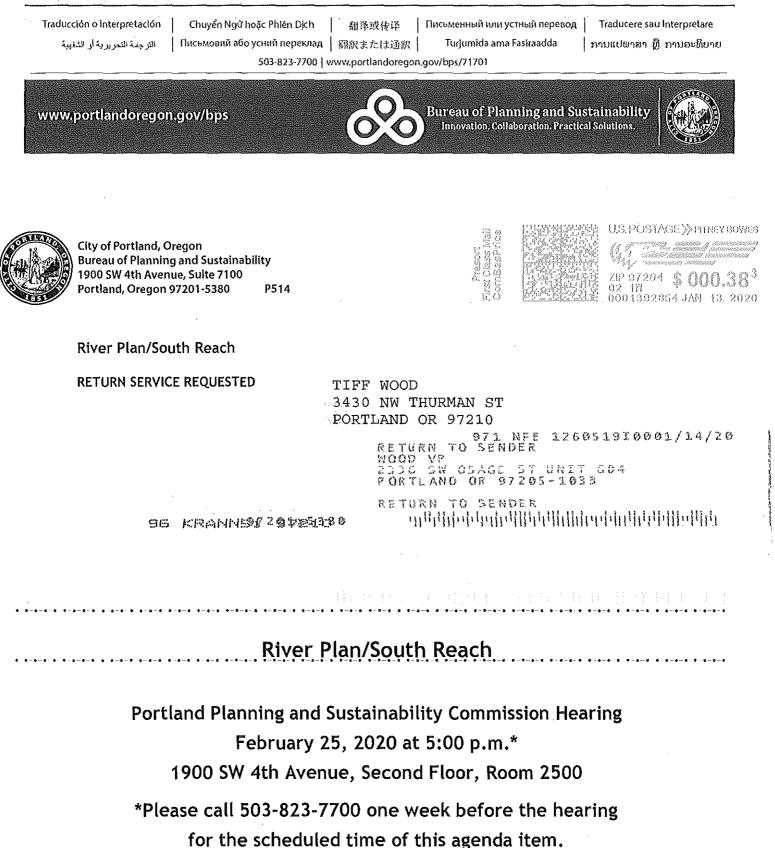
Testify at a Planning and Sustainability Commission hearing on February 25, 2020 at 5 p.m. at 1900 SW Fourth Avenue (SW 4th Avenue and Hall Street), Room 2500. Please call 503-823-7700 a week before the hearing for the specific scheduled time of this agenda item. Metered and pay parking is available in the vicinity. MAX, the Portland Streetcar and many buses serve this building; call Tri-Met at 503-238-7433 or go to their web site at <u>http://www.trimet.org</u> for routes and times.

Submit written testimony to the Planning and Sustainability Commission by Tuesday, February 25, 2020 at 5 p.m. Testimony must include your name and address.

Use the Map App:	Use U.S. Mail:
www.portland.gov/bps/riverplan/mapapp Click on the "Testify" button. Testifying in the Map App is as easy as sending an email.	Portland Planning and Sustainability Commission River Plan/South Reach Testimony 1900 SW 4th Avenue, Suite 7100 Portland, OR 97201

What happens next?

The Planning and Sustainability Commission will consider public comments on this proposal. Commissioners will then forward a recommendation to City Council for consideration and additional public review and comment.



Why am I receiving this notice?

You are receiving this notice because you have expressed interest in being notified of certain Bureau of Planning and Sustainability projects, you are on one of our advisory groups, or you are a member of a neighborhood or business association.

What is this project about?

This project is an update to the *Willamette Greenway Plan* (1987) for an area along the Willamette River generally south of the Ross Island Bridge to the Portland city limits and the Riverdale/Dunthorpe neighborhood of unincorporated Multnomah County. This 20-year plan includes a future vision, policies, objectives and recommendations, including: Comprehensive Plan policy and map amendments, Zoning Map and Zoning Code changes, and an action plan. The plan also contains Scenic Resources and Natural Resources protection plans to support plan direction.

How can I review this proposal?

The River Plan/South Reach Proposed Draft includes the following:

- Volume 1: Policies, Objectives and Recommendations
- Volume 2: Scenic Resources Protection Plan
- Volume 3: Natural Resources Protection Plan

These documents are available on the project website at <u>www.portland.gov/south-reach</u> Hard copies are available at our office at 1900 SW 4th Avenue, 7th Floor. Contact the bureau receptionist for a copy at 503-823-7700.

How can I comment on this proposal?

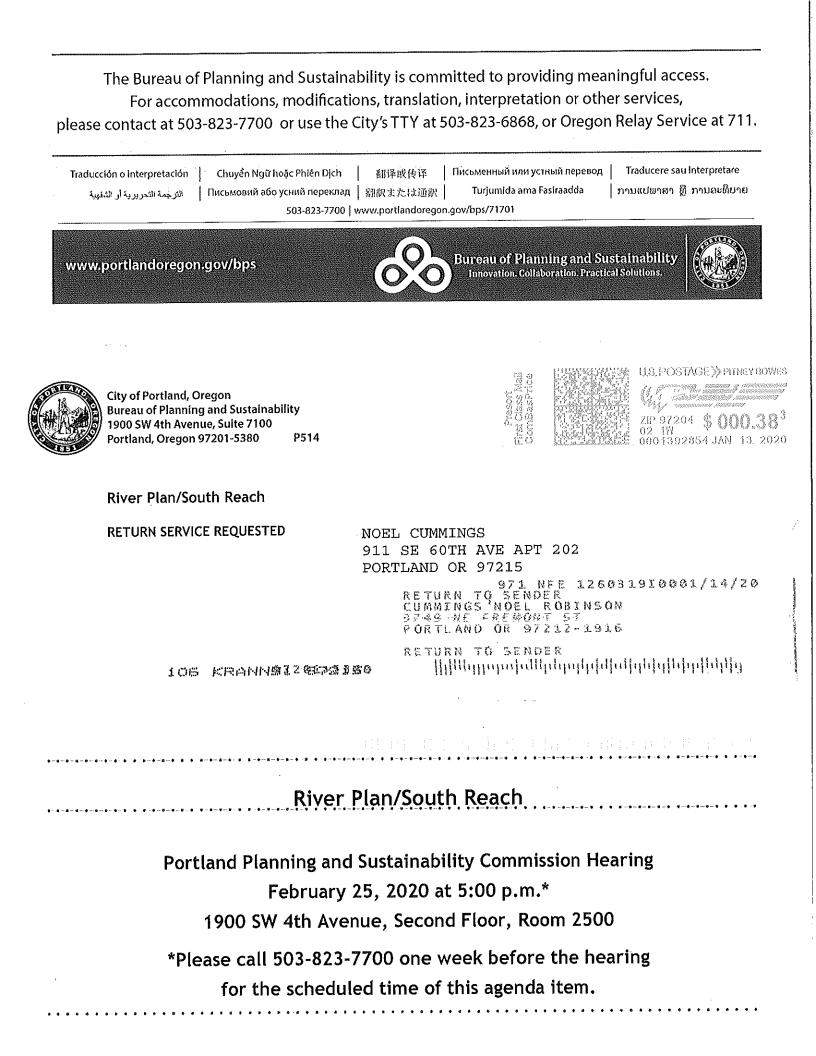
Testify at a Planning and Sustainability Commission hearing on February 25, 2020 at 5 p.m. at 1900 SW Fourth Avenue (SW 4th Avenue and Hall Street), Room 2500. Please call 503-823-7700 a week before the hearing for the specific scheduled time of this agenda item. Metered and pay parking is available in the vicinity. MAX, the Portland Streetcar and many buses serve this building; call Tri-Met at 503-238-7433 or go to their web site at <u>http://www.trimet.org</u> for routes and times.

Submit written testimony to the Planning and Sustainability Commission by Tuesday, February 25, 2020 at 5 p.m. Testimony must include your name and address.

Use the Map App:	Use U.S. Mail:
www.portland.gov/bps/riverplan/mapapp Click on the "Testify" button. Testifying in the Map App is as easy as sending an email.	Portland Planning and Sustainability Commission River Plan/South Reach Testimony 1900 SW 4th Avenue, Suite 7100 Portland, OR 97201

What happens next?

The Planning and Sustainability Commission will consider public comments on this proposal. Commissioners will then forward a recommendation to City Council for consideration and additional public review and comment.



Why am I receiving this notice?

You are receiving this notice because you have expressed interest in being notified of certain Bureau of Planning and Sustainability projects, you are on one of our advisory groups, or you are a member of a neighborhood or business association.

What is this project about?

This project is an update to the *Willamette Greenway Plan* (1987) for an area along the Willamette River generally south of the Ross Island Bridge to the Portland city limits and the Riverdale/Dunthorpe neighborhood of unincorporated Multnomah County. This 20-year plan includes a future vision, policies, objectives and recommendations, including: Comprehensive Plan policy and map amendments, Zoning Map and Zoning Code changes, and an action plan. The plan also contains Scenic Resources and Natural Resources protection plans to support plan direction.

How can I review this proposal?

The River Plan/South Reach Proposed Draft includes the following:

- Volume 1: Policies, Objectives and Recommendations
- Volume 2: Scenic Resources Protection Plan
- Volume 3: Natural Resources Protection Plan

These documents are available on the project website at <u>www.portland.gov/south-reach</u> Hard copies are available at our office at 1900 SW 4th Avenue, 7th Floor. Contact the bureau receptionist for a copy at 503-823-7700.

How can I comment on this proposal?

Testify at a Planning and Sustainability Commission hearing on February 25, 2020 at 5 p.m. at 1900 SW Fourth Avenue (SW 4th Avenue and Hall Street), Room 2500. Please call 503-823-7700 a week before the hearing for the specific scheduled time of this agenda item. Metered and pay parking is available in the vicinity. MAX, the Portland Streetcar and many buses serve this building; call Tri-Met at 503-238-7433 or go to their web site at http://www.trimet.org for routes and times.

Submit written testimony to the Planning and Sustainability Commission by Tuesday, February 25, 2020 at 5 p.m. Testimony must include your name and address.

Use the Map App:	Use U.S. Mail:
www.portland.gov/bps/riverplan/mapapp Click on the "Testify" button. Testifying in the Map App is as easy as sending an email.	Portland Planning and Sustainability Commission River Plan/South Reach Testimony 1900 SW 4th Avenue, Suite 7100 Portland, OR 97201

What happens next?

The Planning and Sustainability Commission will consider public comments on this proposal. Commissioners will then forward a recommendation to City Council for consideration and additional public review and comment.

Traducere sau Interpretare Traducción o Interpretación Chuyển Ngữ hoặc Phiên Dịch 翻译或传译 Письменный или устный перевод Письмовий або усний переклад 翻訳または通訳 Turjumida ama Fasiraadda ການແປພາສາ ຫຼື ການອະທິບາຍ الترجمة التحريرية أو الشقيبة 503-823-7700 | www.portlandoregon.gov/bps/71701 Bureau of Planning and Sustainability www.portlandoregon.gov/bps Innovation, Collaboration, Practical Solutions. U.S. POSTAGE >> PITNEY BOWES City of Portland, Oregon Bureau of Planning and Sustainability 1900 SW 4th Avenue, Suite 7100 97204 \$ 000 Portland, Oregon 97201-5380 P514 0001392854 JAN 13. 2020 **River Plan/South Reach** RETURN SERVICE REQUESTED MATTHEW SAKS 6913 N AMHERST ST PORTLAND OR 97203 971 NFE 126081910001/14/20 SENDER TORETURN SAKS MATTHEW SAMUEL BE25 N WOOLSEY AVE PORTLAND OR 97203-3654 RETORY TO SEMDER 日本 长民商时时经纪29中国纪建8 **River Plan/South Reach** Portland Planning and Sustainability Commission Hearing February 25, 2020 at 5:00 p.m.* 1900 SW 4th Avenue, Second Floor, Room 2500 *Please call 503-823-7700 one week before the hearing for the scheduled time of this agenda item.

Why am I receiving this notice?

You are receiving this notice because you have expressed interest in being notified of certain Bureau of Planning and Sustainability projects, you are on one of our advisory groups, or you are a member of a neighborhood or business association.

What is this project about?

This project is an update to the *Willamette Greenway Plan* (1987) for an area along the Willamette River generally south of the Ross Island Bridge to the Portland city limits and the Riverdale/Dunthorpe neighborhood of unincorporated Multnomah County. This 20-year plan includes a future vision, policies, objectives and recommendations, including: Comprehensive Plan policy and map amendments, Zoning Map and Zoning Code changes, and an action plan. The plan also contains Scenic Resources and Natural Resources protection plans to support plan direction.

How can I review this proposal?

The *River Plan/South Reach Proposed Draft* includes the following:

- Volume 1: Policies, Objectives and Recommendations
- Volume 2: Scenic Resources Protection Plan
- Volume 3: Natural Resources Protection Plan

These documents are available on the project website at <u>www.portland.gov/south-reach</u> Hard copies are available at our office at 1900 SW 4th Avenue, 7th Floor. Contact the bureau receptionist for a copy at 503-823-7700.

How can I comment on this proposal?

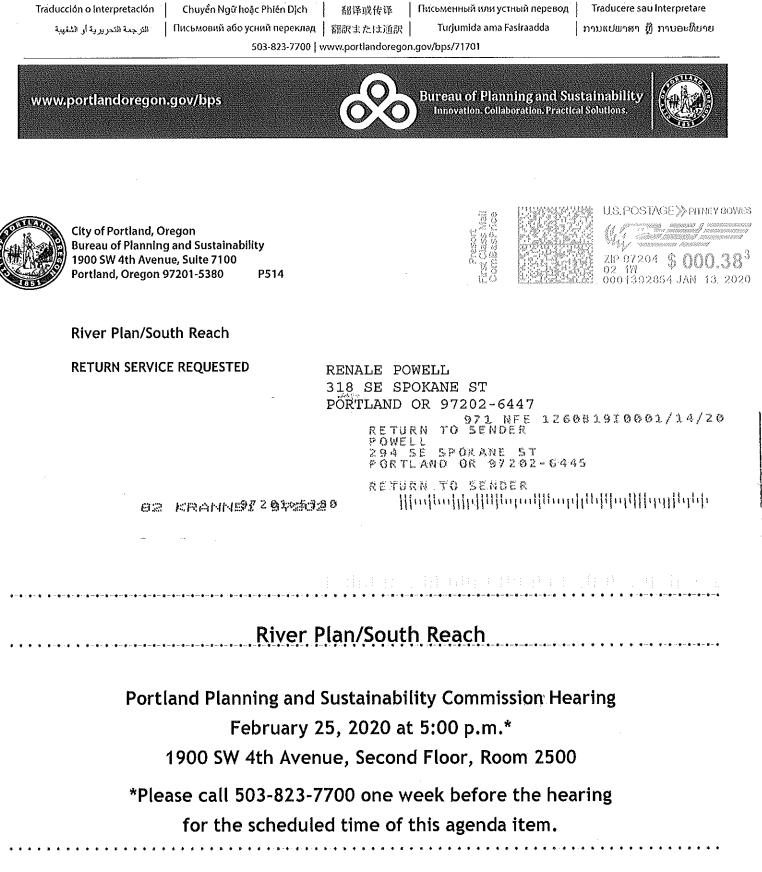
Testify at a Planning and Sustainability Commission hearing on February 25, 2020 at 5 p.m. at 1900 SW Fourth Avenue (SW 4th Avenue and Hall Street), Room 2500. Please call 503-823-7700 a week before the hearing for the specific scheduled time of this agenda item. Metered and pay parking is available in the vicinity. MAX, the Portland Streetcar and many buses serve this building; call Tri-Met at 503-238-7433 or go to their web site at http://www.trimet.org for routes and times.

Submit written testimony to the Planning and Sustainability Commission by Tuesday, February 25, 2020 at 5 p.m. Testimony must include your name and address.

Use the Map App:	Use U.S. Mail:
www.portland.gov/bps/riverplan/mapapp Click on the "Testify" button. Testifying in the Map App is as easy as sending an email.	Portland Planning and Sustainability Commission River Plan/South Reach Testimony 1900 SW 4th Avenue, Suite 7100 Portland, OR 97201

What happens next?

The Planning and Sustainability Commission will consider public comments on this proposal. Commissioners will then forward a recommendation to City Council for consideration and additional public review and comment.



 $\sqrt{2}$

Why am I receiving this notice?

You are receiving this notice because you have expressed interest in being notified of certain Bureau of Planning and Sustainability projects, you are on one of our advisory groups, or you are a member of a neighborhood or business association.

What is this project about?

This project is an update to the *Willamette Greenway Plan* (1987) for an area along the Willamette River generally south of the Ross Island Bridge to the Portland city limits and the Riverdale/Dunthorpe neighborhood of unincorporated Multnomah County. This 20-year plan includes a future vision, policies, objectives and recommendations, including: Comprehensive Plan policy and map amendments, Zoning Map and Zoning Code changes, and an action plan. The plan also contains Scenic Resources and Natural Resources protection plans to support plan direction.

How can I review this proposal?

The River Plan/South Reach Proposed Draft includes the following:

- Volume 1: Policies, Objectives and Recommendations
- Volume 2: Scenic Resources Protection Plan
- Volume 3: Natural Resources Protection Plan

These documents are available on the project website at <u>www.portland.gov/south-reach</u> Hard copies are available at our office at 1900 SW 4th Avenue, 7th Floor. Contact the bureau receptionist for a copy at 503-823-7700.

How can I comment on this proposal?

Testify at a Planning and Sustainability Commission hearing on February 25, 2020 at 5 p.m. at 1900 SW Fourth Avenue (SW 4th Avenue and Hall Street), Room 2500. Please call 503-823-7700 a week before the hearing for the specific scheduled time of this agenda item. Metered and pay parking is available in the vicinity. MAX, the Portland Streetcar and many buses serve this building; call Tri-Met at 503-238-7433 or go to their web site at http://www.trimet.org for routes and times.

Submit written testimony to the Planning and Sustainability Commission by Tuesday, February 25, 2020 at 5 p.m. Testimony must include your name and address.

Use the Map App:	Use U.S. Mail:
www.portland.gov/bps/riverplan/mapapp Click on the "Testify" button. Testifying in the Map App is as easy as sending an email.	Portland Planning and Sustainability Commission River Plan/South Reach Testimony 1900 SW 4th Avenue, Suite 7100 Portland, OR 97201

What happens next?

The Planning and Sustainability Commission will consider public comments on this proposal. Commissioners will then forward a recommendation to City Council for consideration and additional public review and comment.

Traducere sau Interpretare Traducción o Interpretación Chuyển Ngữ hoặc Phiên Dịch 翻译或传译 Письменный или устный перевод Письмовий або усний переклад 翻訳または通訳 Turjumida ama Fasiraadda ການແປພາສາ ຫຼື ການອະທິບາຍ الترجمة التحريرية أو الشقيبة 503-823-7700 | www.portlandoregon.gov/bps/71701 Bureau of Planning and Sustainability www.portlandoregon.gov/bps Innovation. Collaboration. Practical Solutions. U.S. POSTAGE >> PITNEY BOWES City of Portland, Oregon Bureau of Planning and Sustainability 1900 SW 4th Avenue, Suite 7100 ZP 97204 \$ 000 Portland, Oregon 97201-5380 P514 111 0001392854 JAN 13. 2020 **River Plan/South Reach RETURN SERVICE REQUESTED** JEANNE LONGLEY 10935 NW 2ND ST PORTLAND OR 97231-1005 971 NFE 126051910001/14/20 SENDER TO SEND JEANNE TURN LONGLEY 1926 NH 26TH AVE APT 188 PORTLAND OR 97210-2289 RETURN TO SENDER 64 KRANNS# 29780380 **River Plan/South Reach** Portland Planning and Sustainability Commission Hearing February 25, 2020 at 5:00 p.m.* 1900 SW 4th Avenue, Second Floor, Room 2500 *Please call 503-823-7700 one week before the hearing

Why am I receiving this notice?

You are receiving this notice because you have expressed interest in being notified of certain Bureau of Planning and Sustainability projects, you are on one of our advisory groups, or you are a member of a neighborhood or business association.

What is this project about?

This project is an update to the *Willamette Greenway Plan* (1987) for an area along the Willamette River generally south of the Ross Island Bridge to the Portland city limits and the Riverdale/Dunthorpe neighborhood of unincorporated Multnomah County. This 20-year plan includes a future vision, policies, objectives and recommendations, including: Comprehensive Plan policy and map amendments, Zoning Map and Zoning Code changes, and an action plan. The plan also contains Scenic Resources and Natural Resources protection plans to support plan direction.

How can I review this proposal?

The River Plan/South Reach Proposed Draft includes the following:

- Volume 1: Policies, Objectives and Recommendations
- Volume 2: Scenic Resources Protection Plan
- Volume 3: Natural Resources Protection Plan

These documents are available on the project website at <u>www.portland.gov/south-reach</u> Hard copies are available at our office at 1900 SW 4th Avenue, 7th Floor. Contact the bureau receptionist for a copy at 503-823-7700.

How can I comment on this proposal?

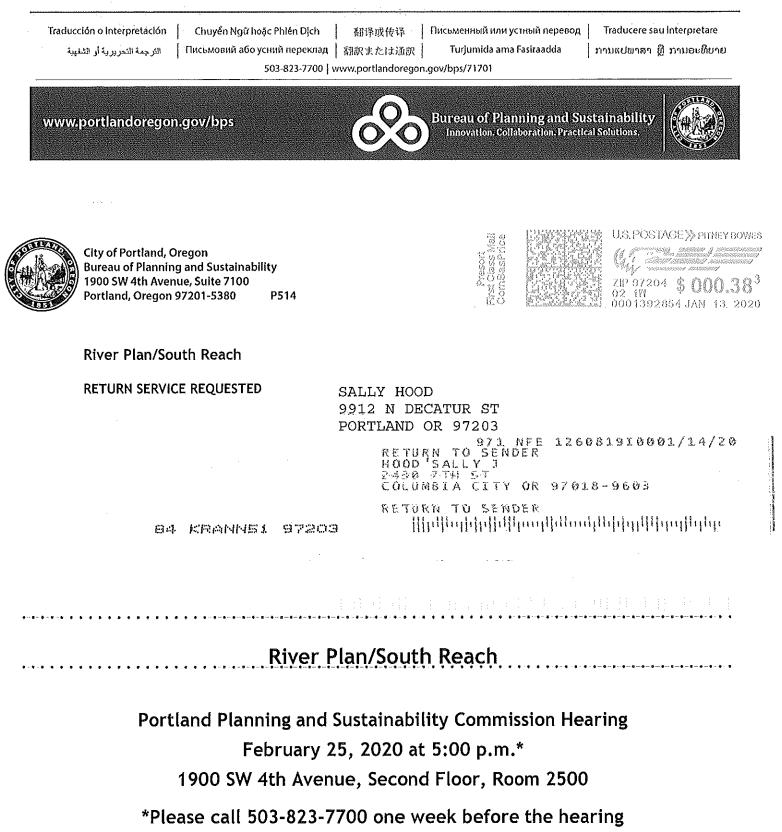
Testify at a Planning and Sustainability Commission hearing on February 25, 2020 at 5 p.m. at 1900 SW Fourth Avenue (SW 4th Avenue and Hall Street), Room 2500. Please call 503-823-7700 a week before the hearing for the specific scheduled time of this agenda item. Metered and pay parking is available in the vicinity. MAX, the Portland Streetcar and many buses serve this building; call Tri-Met at 503-238-7433 or go to their web site at <u>http://www.trimet.org</u> for routes and times.

Submit written testimony to the Planning and Sustainability Commission by Tuesday, February 25, 2020 at 5 p.m. Testimony must include your name and address.

Use the Map App:	Use U.S. Mail:
www.portland.gov/bps/riverplan/mapapp Click on the "Testify" button. Testifying in the Map App is as easy as sending an email.	Portland Planning and Sustainability Commission River Plan/South Reach Testimony 1900 SW 4th Avenue, Suite 7100 Portland, OR 97201

What happens next?

The Planning and Sustainability Commission will consider public comments on this proposal. Commissioners will then forward a recommendation to City Council for consideration and additional public review and comment.



Why am I receiving this notice?

You are receiving this notice because you have expressed interest in being notified of certain Bureau of Planning and Sustainability projects, you are on one of our advisory groups, or you are a member of a neighborhood or business association.

What is this project about?

This project is an update to the *Willamette Greenway Plan* (1987) for an area along the Willamette River generally south of the Ross Island Bridge to the Portland city limits and the Riverdale/Dunthorpe neighborhood of unincorporated Multnomah County. This 20-year plan includes a future vision, policies, objectives and recommendations, including: Comprehensive Plan policy and map amendments, Zoning Map and Zoning Code changes, and an action plan. The plan also contains Scenic Resources and Natural Resources protection plans to support plan direction.

How can I review this proposal?

The *River Plan/South Reach Proposed Draft* includes the following:

- Volume 1: Policies, Objectives and Recommendations
- Volume 2: Scenic Resources Protection Plan
- Volume 3: Natural Resources Protection Plan

These documents are available on the project website at <u>www.portland.gov/south-reach</u> Hard copies are available at our office at 1900 SW 4th Avenue, 7th Floor. Contact the bureau receptionist for a copy at 503-823-7700.

How can I comment on this proposal?

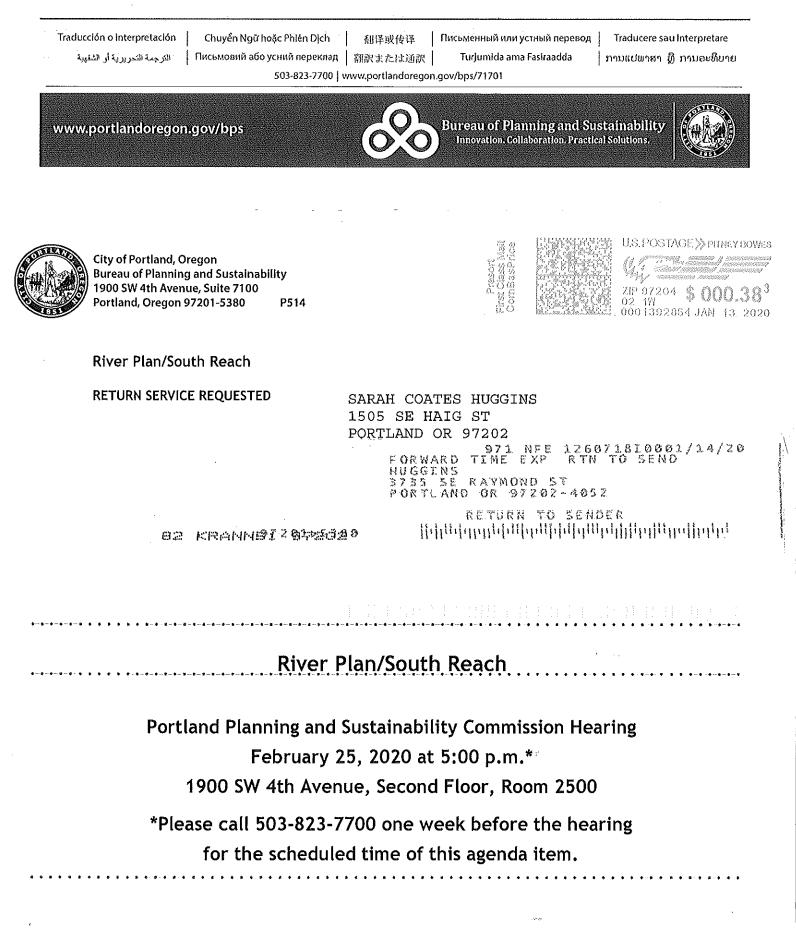
Testify at a Planning and Sustainability Commission hearing on February 25, 2020 at 5 p.m. at 1900 SW Fourth Avenue (SW 4th Avenue and Hall Street), Room 2500. Please call 503-823-7700 a week before the hearing for the specific scheduled time of this agenda item. Metered and pay parking is available in the vicinity. MAX, the Portland Streetcar and many buses serve this building; call Tri-Met at 503-238-7433 or go to their web site at <u>http://www.trimet.org</u> for routes and times.

Submit written testimony to the Planning and Sustainability Commission by Tuesday, February 25, 2020 at 5 p.m. Testimony must include your name and address.

Use the Map App:	Use U.S. Mail:
www.portland.gov/bps/riverplan/mapapp Click on the "Testify" button. Testifying in the Map App is as easy as sending an email.	Portland Planning and Sustainability Commission River Plan/South Reach Testimony 1900 SW 4th Avenue, Suite 7100 Portland, OR 97201

What happens next?

The Planning and Sustainability Commission will consider public comments on this proposal. Commissioners will then forward a recommendation to City Council for consideration and additional public review and comment.



Why am I receiving this notice?

You are receiving this notice because you have expressed interest in being notified of certain Bureau of Planning and Sustainability projects, you are on one of our advisory groups, or you are a member of a neighborhood or business association.

What is this project about?

This project is an update to the *Willamette Greenway Plan* (1987) for an area along the Willamette River generally south of the Ross Island Bridge to the Portland city limits and the Riverdale/Dunthorpe neighborhood of unincorporated Multnomah County. This 20-year plan includes a future vision, policies, objectives and recommendations, including: Comprehensive Plan policy and map amendments, Zoning Map and Zoning Code changes, and an action plan. The plan also contains Scenic Resources and Natural Resources protection plans to support plan direction.

How can I review this proposal?

The River Plan/South Reach Proposed Draft includes the following:

- Volume 1: Policies, Objectives and Recommendations
- Volume 2: Scenic Resources Protection Plan
- Volume 3: Natural Resources Protection Plan

These documents are available on the project website at <u>www.portland.gov/south-reach</u> Hard copies are available at our office at 1900 SW 4th Avenue, 7th Floor. Contact the bureau receptionist for a copy at 503-823-7700.

How can I comment on this proposal?

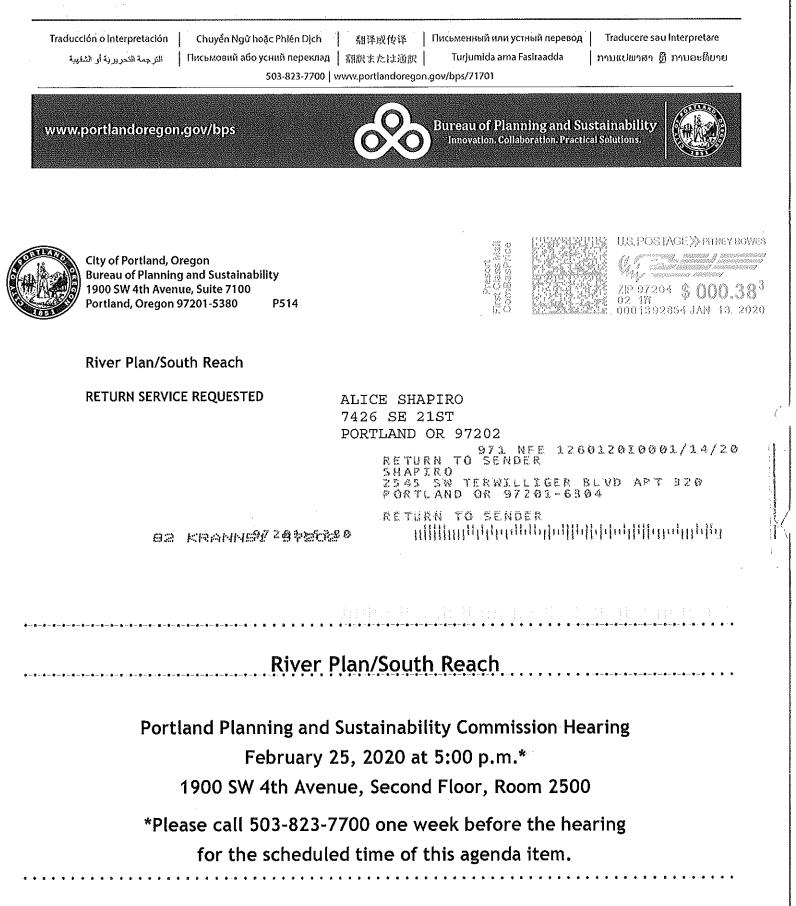
Testify at a Planning and Sustainability Commission hearing on February 25, 2020 at 5 p.m. at 1900 SW Fourth Avenue (SW 4th Avenue and Hall Street), Room 2500. Please call 503-823-7700 a week before the hearing for the specific scheduled time of this agenda item. Metered and pay parking is available in the vicinity. MAX, the Portland Streetcar and many buses serve this building; call Tri-Met at 503-238-7433 or go to their web site at <u>http://www.trimet.org</u> for routes and times.

Submit written testimony to the Planning and Sustainability Commission by Tuesday, February 25, 2020 at 5 p.m. Testimony must include your name and address.

Use the Map App:	Use U.S. Mail:
<u>www.portland.gov/bps/riverplan/mapapp</u> Click on the "Testify" button. Testifying in the Map App is as easy as sending an email.	Portland Planning and Sustainability Commission River Plan/South Reach Testimony 1900 SW 4th Avenue, Suite 7100 Portland, OR 97201

What happens next?

The Planning and Sustainability Commission will consider public comments on this proposal. Commissioners will then forward a recommendation to City Council for consideration and additional public review and comment.



Why am I receiving this notice?

You are receiving this notice because you have expressed interest in being notified of certain Bureau of Planning and Sustainability projects, you are on one of our advisory groups, or you are a member of a neighborhood or business association.

What is this project about?

This project is an update to the *Willamette Greenway Plan* (1987) for an area along the Willamette River generally south of the Ross Island Bridge to the Portland city limits and the Riverdale/Dunthorpe neighborhood of unincorporated Multnomah County. This 20-year plan includes a future vision, policies, objectives and recommendations, including: Comprehensive Plan policy and map amendments, Zoning Map and Zoning Code changes, and an action plan. The plan also contains Scenic Resources and Natural Resources protection plans to support plan direction.

How can I review this proposal?

The River Plan/South Reach Proposed Draft includes the following:

- Volume 1: Policies, Objectives and Recommendations
- Volume 2: Scenic Resources Protection Plan
- Volume 3: Natural Resources Protection Plan

These documents are available on the project website at <u>www.portland.gov/south-reach</u> Hard copies are available at our office at 1900 SW 4th Avenue, 7th Floor. Contact the bureau receptionist for a copy at 503-823-7700.

How can I comment on this proposal?

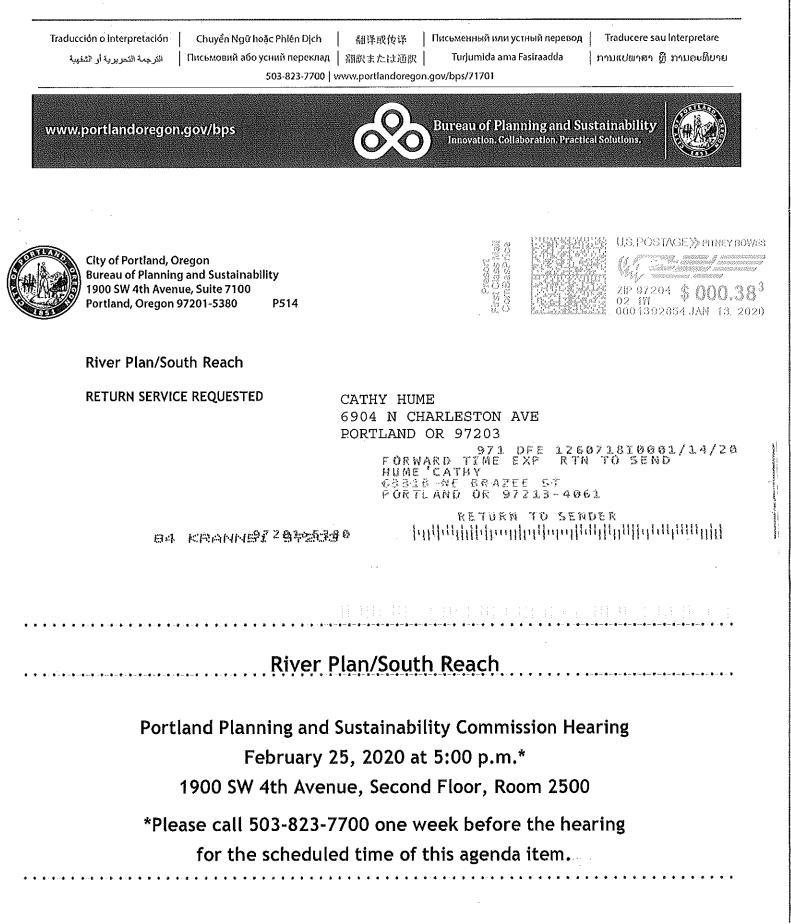
Testify at a Planning and Sustainability Commission hearing on February 25, 2020 at 5 p.m. at 1900 SW Fourth Avenue (SW 4th Avenue and Hall Street), Room 2500. Please call 503-823-7700 a week before the hearing for the specific scheduled time of this agenda item. Metered and pay parking is available in the vicinity. MAX, the Portland Streetcar and many buses serve this building; call Tri-Met at 503-238-7433 or go to their web site at <u>http://www.trimet.org</u> for routes and times.

Submit written testimony to the Planning and Sustainability Commission by Tuesday, February 25, 2020 at 5 p.m. Testimony must include your name and address.

Use the Map App:	Use U.S. Mail:
www.portland.gov/bps/riverplan/mapapp Click on the "Testify" button. Testifying in the Map App is as easy as sending an email.	Portland Planning and Sustainability Commission River Plan/South Reach Testimony 1900 SW 4th Avenue, Suite 7100 Portland, OR 97201

What happens next?

The Planning and Sustainability Commission will consider public comments on this proposal. Commissioners will then forward a recommendation to City Council for consideration and additional public review and comment.



Why am I receiving this notice?

You are receiving this notice because you have expressed interest in being notified of certain Bureau of Planning and Sustainability projects, you are on one of our advisory groups, or you are a member of a neighborhood or business association.

What is this project about?

This project is an update to the *Willamette Greenway Plan* (1987) for an area along the Willamette River generally south of the Ross Island Bridge to the Portland city limits and the Riverdale/Dunthorpe neighborhood of unincorporated Multnomah County. This 20-year plan includes a future vision, policies, objectives and recommendations, including: Comprehensive Plan policy and map amendments, Zoning Map and Zoning Code changes, and an action plan. The plan also contains Scenic Resources and Natural Resources protection plans to support plan direction.

How can I review this proposal?

The River Plan/South Reach Proposed Draft includes the following:

- Volume 1: Policies, Objectives and Recommendations
- Volume 2: Scenic Resources Protection Plan
- Volume 3: Natural Resources Protection Plan

These documents are available on the project website at <u>www.portland.gov/south-reach</u> Hard copies are available at our office at 1900 SW 4th Avenue, 7th Floor. Contact the bureau receptionist for a copy at 503-823-7700.

How can I comment on this proposal?

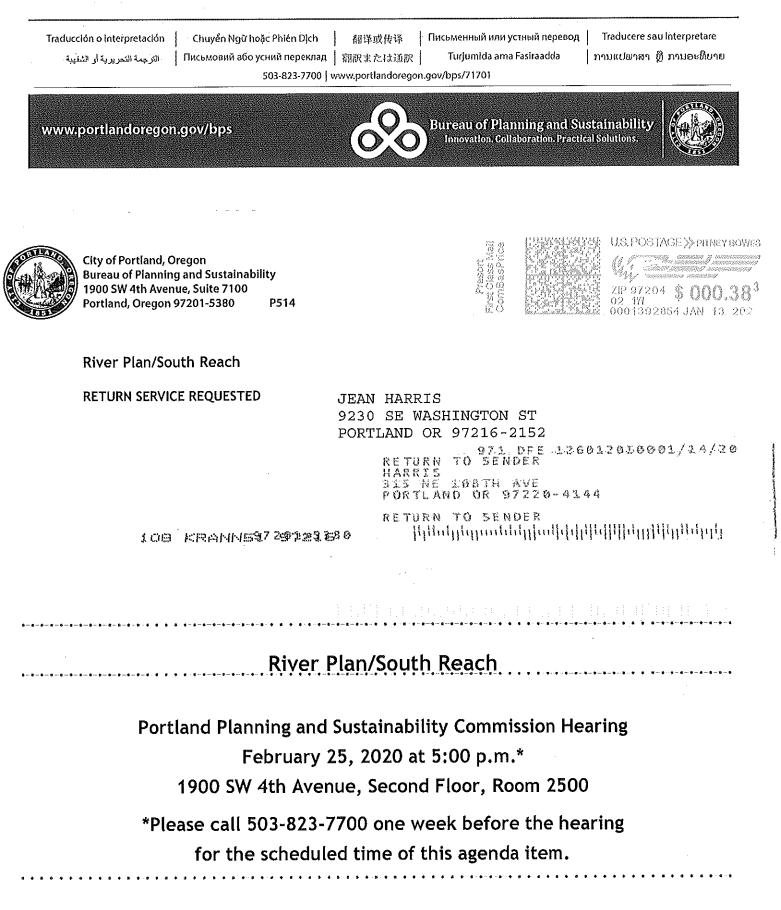
Testify at a Planning and Sustainability Commission hearing on February 25, 2020 at 5 p.m. at 1900 SW Fourth Avenue (SW 4th Avenue and Hall Street), Room 2500. Please call 503-823-7700 a week before the hearing for the specific scheduled time of this agenda item. Metered and pay parking is available in the vicinity. MAX, the Portland Streetcar and many buses serve this building; call Tri-Met at 503-238-7433 or go to their web site at <u>http://www.trimet.org</u> for routes and times.

Submit written testimony to the Planning and Sustainability Commission by Tuesday, February 25, 2020 at 5 p.m. Testimony must include your name and address.

Use the Map App:	Use U.S. Mail:
www.portland.gov/bps/riverplan/mapapp Click on the "Testify" button. Testifying in the Map App is as easy as sending an email.	Portland Planning and Sustainability Commission River Plan/South Reach Testimony 1900 SW 4th Avenue, Suite 7100 Portland, OR 97201

What happens next?

The Planning and Sustainability Commission will consider public comments on this proposal. Commissioners will then forward a recommendation to City Council for consideration and additional public review and comment.



Why am I receiving this notice?

You are receiving this notice because you have expressed interest in being notified of certain Bureau of Planning and Sustainability projects, you are on one of our advisory groups, or you are a member of a neighborhood or business association.

What is this project about?

This project is an update to the *Willamette Greenway Plan* (1987) for an area along the Willamette River generally south of the Ross Island Bridge to the Portland city limits and the Riverdale/Dunthorpe neighborhood of unincorporated Multnomah County. This 20-year plan includes a future vision, policies, objectives and recommendations, including: Comprehensive Plan policy and map amendments, Zoning Map and Zoning Code changes, and an action plan. The plan also contains Scenic Resources and Natural Resources protection plans to support plan direction.

How can I review this proposal?

The River Plan/South Reach Proposed Draft includes the following:

- Volume 1: Policies, Objectives and Recommendations
- Volume 2: Scenic Resources Protection Plan
- Volume 3: Natural Resources Protection Plan

These documents are available on the project website at <u>www.portland.gov/south-reach</u> Hard copies are available at our office at 1900 SW 4th Avenue, 7th Floor. Contact the bureau receptionist for a copy at 503-823-7700.

How can I comment on this proposal?

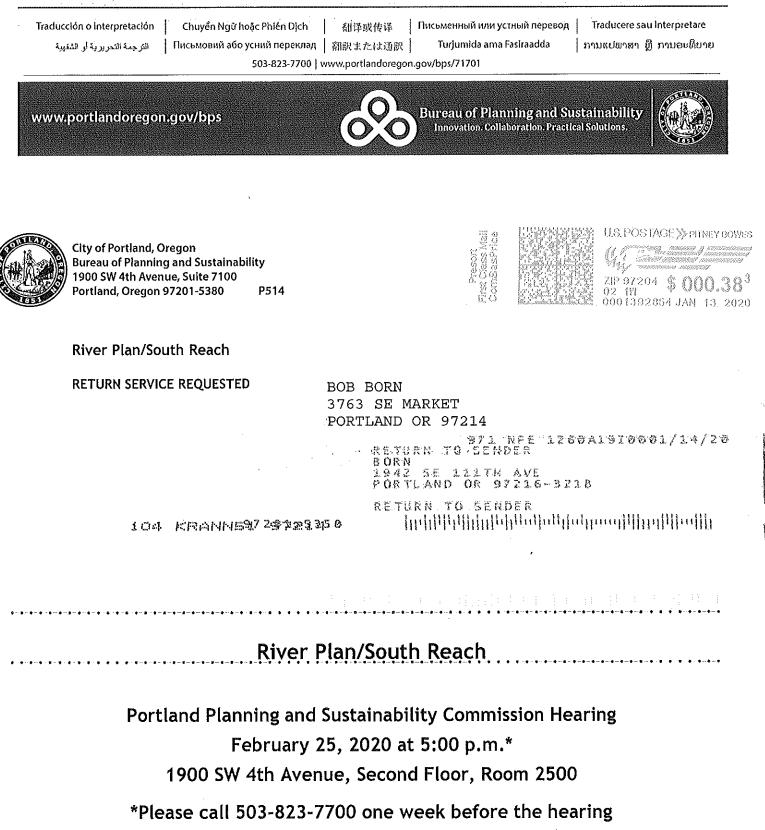
Testify at a Planning and Sustainability Commission hearing on February 25, 2020 at 5 p.m. at 1900 SW Fourth Avenue (SW 4th Avenue and Hall Street), Room 2500. Please call 503-823-7700 a week before the hearing for the specific scheduled time of this agenda item. Metered and pay parking is available in the vicinity. MAX, the Portland Streetcar and many buses serve this building; call Tri-Met at 503-238-7433 or go to their web site at <u>http://www.trimet.org</u> for routes and times.

Submit written testimony to the Planning and Sustainability Commission by Tuesday, February 25, 2020 at 5 p.m. Testimony must include your name and address.

Use the Map App:	Use U.S. Mail:
www.portland.gov/bps/riverplan/mapapp Click on the "Testify" button. Testifying in the Map App is as easy as sending an email.	Portland Planning and Sustainability Commission River Plan/South Reach Testimony 1900 SW 4th Avenue, Suite 7100 Portland, OR 97201

What happens next?

The Planning and Sustainability Commission will consider public comments on this proposal. Commissioners will then forward a recommendation to City Council for consideration and additional public review and comment.



Why am I receiving this notice?

You are receiving this notice because you have expressed interest in being notified of certain Bureau of Planning and Sustainability projects, you are on one of our advisory groups, or you are a member of a neighborhood or business association.

What is this project about?

This project is an update to the *Willamette Greenway Plan* (1987) for an area along the Willamette River generally south of the Ross Island Bridge to the Portland city limits and the Riverdale/Dunthorpe neighborhood of unincorporated Multnomah County. This 20-year plan includes a future vision, policies, objectives and recommendations, including: Comprehensive Plan policy and map amendments, Zoning Map and Zoning Code changes, and an action plan. The plan also contains Scenic Resources and Natural Resources protection plans to support plan direction.

How can I review this proposal?

The River Plan/South Reach Proposed Draft includes the following:

- Volume 1: Policies, Objectives and Recommendations
- Volume 2: Scenic Resources Protection Plan
- Volume 3: Natural Resources Protection Plan

These documents are available on the project website at <u>www.portland.gov/south-reach</u> Hard copies are available at our office at 1900 SW 4th Avenue, 7th Floor. Contact the bureau receptionist for a copy at 503-823-7700.

How can I comment on this proposal?

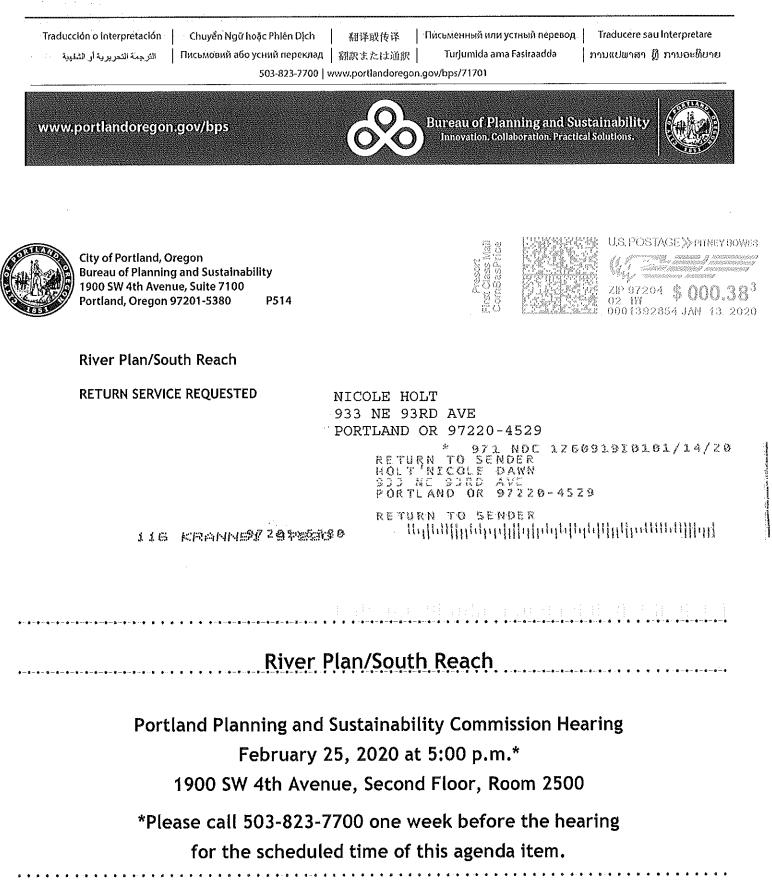
Testify at a Planning and Sustainability Commission hearing on February 25, 2020 at 5 p.m. at 1900 SW Fourth Avenue (SW 4th Avenue and Hall Street), Room 2500. Please call 503-823-7700 a week before the hearing for the specific scheduled time of this agenda item. Metered and pay parking is available in the vicinity. MAX, the Portland Streetcar and many buses serve this building; call Tri-Met at 503-238-7433 or go to their web site at <u>http://www.trimet.org</u> for routes and times.

Submit written testimony to the Planning and Sustainability Commission by Tuesday, February 25, 2020 at 5 p.m. Testimony must include your name and address.

Use the Map App:	Use U.S. Mail:
www.portland.gov/bps/riverplan/mapapp Click on the "Testify" button. Testifying in the Map App is as easy as sending an email.	Portland Planning and Sustainability Commission River Plan/South Reach Testimony 1900 SW 4th Avenue, Suite 7100 Portland, OR 97201

What happens next?

The Planning and Sustainability Commission will consider public comments on this proposal. Commissioners will then forward a recommendation to City Council for consideration and additional public review and comment.



Why am I receiving this notice?

You are receiving this notice because you have expressed interest in being notified of certain Bureau of Planning and Sustainability projects, you are on one of our advisory groups, or you are a member of a neighborhood or business association.

What is this project about?

This project is an update to the *Willamette Greenway Plan* (1987) for an area along the Willamette River generally south of the Ross Island Bridge to the Portland city limits and the Riverdale/Dunthorpe neighborhood of unincorporated Multnomah County. This 20-year plan includes a future vision, policies, objectives and recommendations, including: Comprehensive Plan policy and map amendments, Zoning Map and Zoning Code changes, and an action plan. The plan also contains Scenic Resources and Natural Resources protection plans to support plan direction.

How can I review this proposal?

The *River Plan/South Reach Proposed Draft* includes the following:

- Volume 1: Policies, Objectives and Recommendations
- Volume 2: Scenic Resources Protection Plan
- Volume 3: Natural Resources Protection Plan

These documents are available on the project website at <u>www.portland.gov/south-reach</u> Hard copies are available at our office at 1900 SW 4th Avenue, 7th Floor. Contact the bureau receptionist for a copy at 503-823-7700.

How can I comment on this proposal?

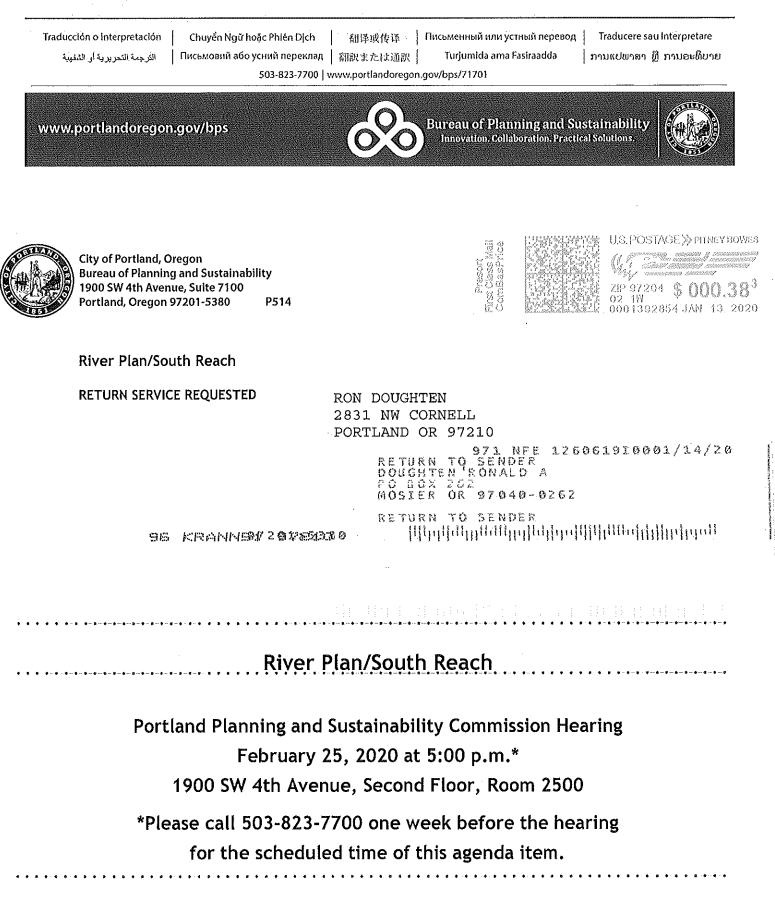
Testify at a Planning and Sustainability Commission hearing on February 25, 2020 at 5 p.m. at 1900 SW Fourth Avenue (SW 4th Avenue and Hall Street), Room 2500. Please call 503-823-7700 a week before the hearing for the specific scheduled time of this agenda item. Metered and pay parking is available in the vicinity. MAX, the Portland Streetcar and many buses serve this building; call Tri-Met at 503-238-7433 or go to their web site at <u>http://www.trimet.org</u> for routes and times.

Submit written testimony to the Planning and Sustainability Commission by Tuesday, February 25, 2020 at 5 p.m. Testimony must include your name and address.

Use the Map App:	Use U.S. Mail:
www.portland.gov/bps/riverplan/mapapp Click on the "Testify" button. Testifying in the Map App is as easy as sending an email.	Portland Planning and Sustainability Commission River Plan/South Reach Testimony 1900 SW 4th Avenue, Suite 7100 Portland, OR 97201

What happens next?

The Planning and Sustainability Commission will consider public comments on this proposal. Commissioners will then forward a recommendation to City Council for consideration and additional public review and comment.



Why am I receiving this notice?

You are receiving this notice because you have expressed interest in being notified of certain Bureau of Planning and Sustainability projects, you are on one of our advisory groups, or you are a member of a neighborhood or business association.

What is this project about?

This project is an update to the *Willamette Greenway Plan* (1987) for an area along the Willamette River generally south of the Ross Island Bridge to the Portland city limits and the Riverdale/Dunthorpe neighborhood of unincorporated Multnomah County. This 20-year plan includes a future vision, policies, objectives and recommendations, including: Comprehensive Plan policy and map amendments, Zoning Map and Zoning Code changes, and an action plan. The plan also contains Scenic Resources and Natural Resources protection plans to support plan direction.

How can I review this proposal?

The River Plan/South Reach Proposed Draft includes the following:

- Volume 1: Policies, Objectives and Recommendations
- Volume 2: Scenic Resources Protection Plan
- Volume 3: Natural Resources Protection Plan

These documents are available on the project website at <u>www.portland.gov/south-reach</u> Hard copies are available at our office at 1900 SW 4th Avenue, 7th Floor. Contact the bureau receptionist for a copy at 503-823-7700.

How can I comment on this proposal?

Testify at a Planning and Sustainability Commission hearing on February 25, 2020 at 5 p.m. at 1900 SW Fourth Avenue (SW 4th Avenue and Hall Street), Room 2500. Please call 503-823-7700 a week before the hearing for the specific scheduled time of this agenda item. Metered and pay parking is available in the vicinity. MAX, the Portland Streetcar and many buses serve this building; call Tri-Met at 503-238-7433 or go to their web site at <u>http://www.trimet.org</u> for routes and times.

Submit written testimony to the Planning and Sustainability Commission by Tuesday, February 25, 2020 at 5 p.m. Testimony must include your name and address.

Use the Map App:	Use U.S. Mail:
www.portland.gov/bps/riverplan/mapapp Click on the "Testify" button. Testifying in the Map App is as easy as sending an email.	Portland Planning and Sustainability Commission River Plan/South Reach Testimony 1900 SW 4th Avenue, Suite 7100 Portland, OR 97201

What happens next?

The Planning and Sustainability Commission will consider public comments on this proposal. Commissioners will then forward a recommendation to City Council for consideration and additional public review and comment.

The Bureau of Planning and Sustainability is committed to providing meaningful access. For accommodations, modifications, translation, interpretation or other services, please contact at 503-823-7700 or use the City's TTY at 503-823-6868, or Oregon Relay Service at 711. Письменный или устный перевод Traducere sau Interpretare Traducción o interpretación Chuyển Ngữ hoặc Phiến Dịch 翻译或传译 Turjumida ama Fasiraadda ການແປພາສາ ຫຼື ການອະທິບາຍ Письмовий або усний переклад 翻訳または通訳 الترجمة التحريرية أر الشقيبة 503-823-7700 | www.portlandoregon.gov/bps/71701 **Bureau of Planning and Sustainability** www.portlandoregon.gov/bps Innovation, Collaboration, Practical Solutions,



City of Portland, Oregon Bureau of Planning and Sustainability 1900 SW 4th Avenue, Suite 7100 Portland, Oregon 97201-5380 P514

River Plan/South Reach

RETURN SERVICE REQUESTED



SENDER



96 KRANNER 29789388

QUINN 1607 117K 57 PORT ROYAL SC 29935-2301 RETURN TO SENDER quilingdddigoddigoddigoddigoddigoddigod

971 NFE 1260C1910001/14/20

River Plan/South Reach

PAT QUINN

2337 NW MARSHALL

RETURN TO

Portland Planning and Sustainability Commission Hearing February 25, 2020 at 5:00 p.m.* 1900 SW 4th Avenue, Second Floor, Room 2500

*Please call 503-823-7700 one week before the hearing

Why am I receiving this notice?

You are receiving this notice because you have expressed interest in being notified of certain Bureau of Planning and Sustainability projects, you are on one of our advisory groups, or you are a member of a neighborhood or business association.

What is this project about?

This project is an update to the *Willamette Greenway Plan* (1987) for an area along the Willamette River generally south of the Ross Island Bridge to the Portland city limits and the Riverdale/Dunthorpe neighborhood of unincorporated Multnomah County. This 20-year plan includes a future vision, policies, objectives and recommendations, including: Comprehensive Plan policy and map amendments, Zoning Map and Zoning Code changes, and an action plan. The plan also contains Scenic Resources and Natural Resources protection plans to support plan direction.

How can I review this proposal?

The River Plan/South Reach Proposed Draft includes the following:

- Volume 1: Policies, Objectives and Recommendations
- Volume 2: Scenic Resources Protection Plan
- Volume 3: Natural Resources Protection Plan

These documents are available on the project website at <u>www.portland.gov/south-reach</u> Hard copies are available at our office at 1900 SW 4th Avenue, 7th Floor. Contact the bureau receptionist for a copy at 503-823-7700.

How can I comment on this proposal?

Testify at a Planning and Sustainability Commission hearing on February 25, 2020 at 5 p.m. at 1900 SW Fourth Avenue (SW 4th Avenue and Hall Street), Room 2500. Please call 503-823-7700 a week before the hearing for the specific scheduled time of this agenda item. Metered and pay parking is available in the vicinity. MAX, the Portland Streetcar and many buses serve this building; call Tri-Met at 503-238-7433 or go to their web site at <u>http://www.trimet.org</u> for routes and times.

Submit written testimony to the Planning and Sustainability Commission by Tuesday, February 25, 2020 at 5 p.m. Testimony must include your name and address.

Use the Map App:	Use U.S. Mail:
www.portland.gov/bps/riverplan/mapapp Click on the "Testify" button. Testifying in the Map App is as easy as sending an email.	Portland Planning and Sustainability Commission River Plan/South Reach Testimony 1900 SW 4th Avenue, Suite 7100 Portland, OR 97201

What happens next?

The Planning and Sustainability Commission will consider public comments on this proposal. Commissioners will then forward a recommendation to City Council for consideration and additional public review and comment.

Письменный или устный перевод Traducere sau Interpretare Traducción o Interpretación Chuyển Ngữ hoặc Phiên Dịch 翻译或传译 Письмовий або усний переклад Turjumida ama Fasiraadda ການແປພາສາ ຫຼື ການອະທິບາຍ الترجمة التحريرية أو الشفيية 翻訳または通訳 503-823-7700 | www.portlandoregon.gov/bps/71701 **Bureau of Planning and Sustainability** www.portlandoregon.gov/bps Innovation. Collaboration, Practical Solutions, U.S. POSTAGE >> PITNEY BOWES City of Portland, Oregon Bureau of Planning and Sustainability 1900 SW 4th Avenue, Suite 7100 ZIP 97,204 \$ 000,383 Portland, Oregon 97201-5380 P514 -197 0001392854 JAN 13. 2020 **River Plan/South Reach RETURN SERVICE REQUESTED** MARY SCHUTTEN 100 SE SPOKANE ST UNIT 31 PORTLAND OR 97202 971 NFE 126011910081/14/20 (ME EXP RTN TO SEND FORWARD TIME EXP 6901 SE OAKS PARK WAY SLIP 4 PORTLAND OR 97202-6584 RETURN TO SENDER KMBFN5B 97202 **River Plan/South Reach**

> Portland Planning and Sustainability Commission Hearing February 25, 2020 at 5:00 p.m.***

1900 SW 4th Avenue, Second Floor, Room 2500

*Please call 503-823-7700 one week before the hearing

Why am I receiving this notice?

You are receiving this notice because you have expressed interest in being notified of certain Bureau of Planning and Sustainability projects, you are on one of our advisory groups, or you are a member of a neighborhood or business association.

What is this project about?

This project is an update to the *Willamette Greenway Plan* (1987) for an area along the Willamette River generally south of the Ross Island Bridge to the Portland city limits and the Riverdale/Dunthorpe neighborhood of unincorporated Multnomah County. This 20-year plan includes a future vision, policies, objectives and recommendations, including: Comprehensive Plan policy and map amendments, Zoning Map and Zoning Code changes, and an action plan. The plan also contains Scenic Resources and Natural Resources protection plans to support plan direction.

How can I review this proposal?

The River Plan/South Reach Proposed Draft includes the following:

- Volume 1: Policies, Objectives and Recommendations
- Volume 2: Scenic Resources Protection Plan
- Volume 3: Natural Resources Protection Plan

These documents are available on the project website at <u>www.portland.gov/south-reach</u> Hard copies are available at our office at 1900 SW 4th Avenue, 7th Floor. Contact the bureau receptionist for a copy at 503-823-7700.

How can I comment on this proposal?

Testify at a Planning and Sustainability Commission hearing on February 25, 2020 at 5 p.m. at 1900 SW Fourth Avenue (SW 4th Avenue and Hall Street), Room 2500. Please call 503-823-7700 a week before the hearing for the specific scheduled time of this agenda item. Metered and pay parking is available in the vicinity. MAX, the Portland Streetcar and many buses serve this building; call Tri-Met at 503-238-7433 or go to their web site at http://www.trimet.org for routes and times.

Submit written testimony to the Planning and Sustainability Commission by Tuesday, February 25, 2020 at 5 p.m. Testimony must include your name and address.

Use the Map App:	Use U.S. Mail:
www.portland.gov/bps/riverplan/mapapp Click on the "Testify" button. Testifying in the Map App is as easy as sending an email.	Portland Planning and Sustainability Commission River Plan/South Reach Testimony 1900 SW 4th Avenue, Suite 7100 Portland, OR 97201

What happens next?

The Planning and Sustainability Commission will consider public comments on this proposal. Commissioners will then forward a recommendation to City Council for consideration and additional public review and comment.

Письменный или устный перевод Traducere sau Interpretare Traducción o interpretación Chuyển Ngữ hoặc Phiên Dịch 翻译或传译 Письмовий або усний переклад 翻訳または通訳 Turjumida ama Fasiraadda ການແປພາສາ ຫຼື ການອະທິບາຍ الترجمة التحريرية أو الشفهبة 503-823-7700 | www.portlandoregon.gov/bps/71701 Bureau of Planning and Sustainability www.portlandoregon.gov/bps Innovation. Collaboration. Practical Solutions. U.S. POSTAGE >>> PITNEY BOWES **City of Portland, Oregon** Bureau of Planning and Sustainability 1900 SW 4th Avenue, Suite 7100 97204 \$ 000 Portland, Oregon 97201-5380 P514 4194 0001392854 JAN 13. 2020 **River Plan/South Reach RETURN SERVICE REQUESTED** LINDA WALL 2703 NE 35TH AVE PORTLAND OR 97212 TETURN TO SENDER WALL LINDA C 12605131V0001/14/20 WALL'LINDA C 1631 NE KROADWAY ST PORTLAND OR 97232-1425 RETURN TÓ SENDER 100 KRANNEN7297297280 **River Plan/South Reach** Portland Planning and Sustainability Commission Hearing February 25, 2020 at 5:00 p.m.* 1900 SW 4th Avenue, Second Floor, Room 2500

*Please call 503-823-7700 one week before the hearing

Why am I receiving this notice?

You are receiving this notice because you have expressed interest in being notified of certain Bureau of Planning and Sustainability projects, you are on one of our advisory groups, or you are a member of a neighborhood or business association.

What is this project about?

This project is an update to the *Willamette Greenway Plan* (1987) for an area along the Willamette River generally south of the Ross Island Bridge to the Portland city limits and the Riverdale/Dunthorpe neighborhood of unincorporated Multnomah County. This 20-year plan includes a future vision, policies, objectives and recommendations, including: Comprehensive Plan policy and map amendments, Zoning Map and Zoning Code changes, and an action plan. The plan also contains Scenic Resources and Natural Resources protection plans to support plan direction.

How can I review this proposal?

The River Plan/South Reach Proposed Draft includes the following:

- Volume 1: Policies, Objectives and Recommendations
- Volume 2: Scenic Resources Protection Plan
- Volume 3: Natural Resources Protection Plan

These documents are available on the project website at <u>www.portland.gov/south-reach</u> Hard copies are available at our office at 1900 SW 4th Avenue, 7th Floor. Contact the bureau receptionist for a copy at 503-823-7700.

How can I comment on this proposal?

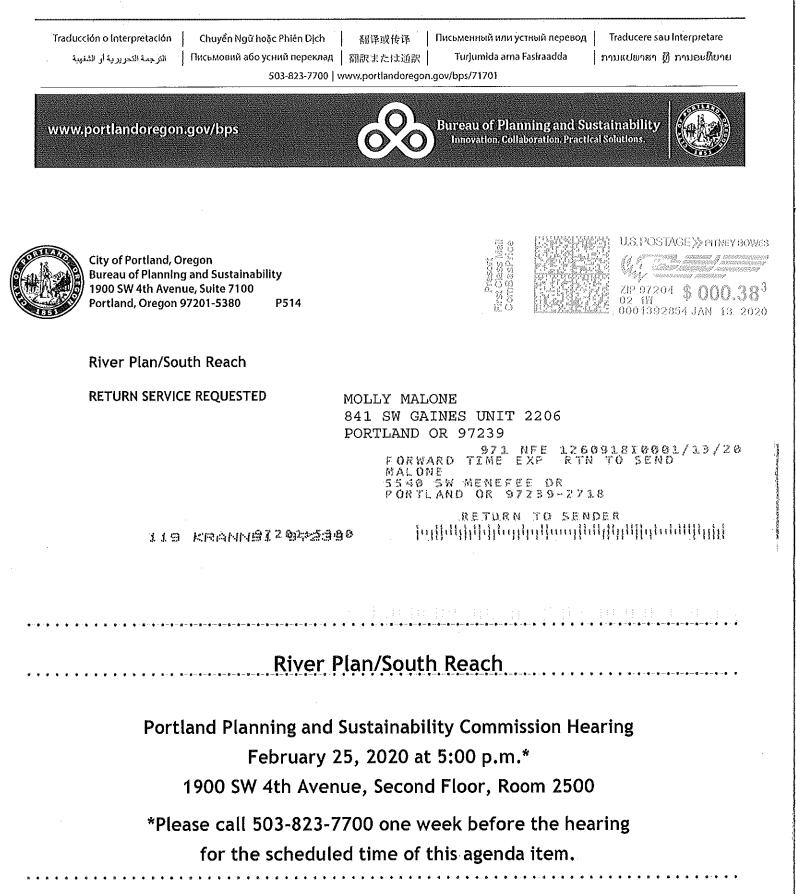
Testify at a Planning and Sustainability Commission hearing on February 25, 2020 at 5 p.m. at 1900 SW Fourth Avenue (SW 4th Avenue and Hall Street), Room 2500. Please call 503-823-7700 a week before the hearing for the specific scheduled time of this agenda item. Metered and pay parking is available in the vicinity. MAX, the Portland Streetcar and many buses serve this building; call Tri-Met at 503-238-7433 or go to their web site at <u>http://www.trimet.org</u> for routes and times.

Submit written testimony to the Planning and Sustainability Commission by Tuesday, February 25, 2020 at 5 p.m. Testimony must include your name and address.

Use the Map App:	Use U.S. Mail:
	Portland Planning and Sustainability Commission River Plan/South Reach Testimony 1900 SW 4th Avenue, Suite 7100 Portland, OR 97201

What happens next?

The Planning and Sustainability Commission will consider public comments on this proposal. Commissioners will then forward a recommendation to City Council for consideration and additional public review and comment.



Why am I receiving this notice?

You are receiving this notice because you have expressed interest in being notified of certain Bureau of Planning and Sustainability projects, you are on one of our advisory groups, or you are a member of a neighborhood or business association.

What is this project about?

This project is an update to the *Willamette Greenway Plan* (1987) for an area along the Willamette River generally south of the Ross Island Bridge to the Portland city limits and the Riverdale/Dunthorpe neighborhood of unincorporated Multnomah County. This 20-year plan includes a future vision, policies, objectives and recommendations, including: Comprehensive Plan policy and map amendments, Zoning Map and Zoning Code changes, and an action plan. The plan also contains Scenic Resources and Natural Resources protection plans to support plan direction.

How can I review this proposal?

The River Plan/South Reach Proposed Draft includes the following:

- Volume 1: Policies, Objectives and Recommendations
- Volume 2: Scenic Resources Protection Plan
- Volume 3: Natural Resources Protection Plan

These documents are available on the project website at <u>www.portland.gov/south-reach</u> Hard copies are available at our office at 1900 SW 4th Avenue, 7th Floor. Contact the bureau receptionist for a copy at 503-823-7700.

How can I comment on this proposal?

Testify at a Planning and Sustainability Commission hearing on February 25, 2020 at 5 p.m. at 1900 SW Fourth Avenue (SW 4th Avenue and Hall Street), Room 2500. Please call 503-823-7700 a week before the hearing for the specific scheduled time of this agenda item. Metered and pay parking is available in the vicinity. MAX, the Portland Streetcar and many buses serve this building; call Tri-Met at 503-238-7433 or go to their web site at <u>http://www.trimet.org</u> for routes and times.

Submit written testimony to the Planning and Sustainability Commission by Tuesday, February 25, 2020 at 5 p.m. Testimony must include your name and address.

Use the Map App:	Use U.S. Mail:
www.portland.gov/bps/riverplan/mapapp Click on the "Testify" button. Testifying in the Map App is as easy as sending an email.	Portland Planning and Sustainability Commission River Plan/South Reach Testimony 1900 SW 4th Avenue, Suite 7100 Portland, OR 97201

What happens next?

The Planning and Sustainability Commission will consider public comments on this proposal. Commissioners will then forward a recommendation to City Council for consideration and additional public review and comment.

Traducción o interpretación Chuyển Ngữ hoặc Phiên Dịc الترجمة التحريرية أو الشنيبة Письмовий або усний перекл 503-823-770	
www.portlandoregon.gov/bps	Bureau of Planning and Sustainability Innovation. Collaboration. Practical Solutions.
City of Portland, Oregon Bureau of Planning and Sustainability 1900 SW 4th Avenue, Suite 7100 Portland, Oregon 97201-5380 P514	U.S. POSTAGE >> PHNEY BOWES U.S. POSTAGE >> PHNEY BOWES U.
River Plan/South Reach	
RETURN SERVICE REQUESTED	MEGAN PANAGOPOULOS 1701 SW COLUMBIA APT 315 PORTLAND OR 97201 971 NFE 126071910001/13/20 RETURN TO SENDER PANAGOPOULOS 1595 SE TAYLOR ST APT A PORTLAND OR 97214-2685
00 KRAMMB120033	RETURN TO SENDER
-#-#-#-#-#-#-#-#-#-#-#-#-#-#-#-#-#-#-#	
River	r Plan/South Reach
•	d Sustainability Commission Hearing y 25, 2020 at 5:00 p.m.*

1900 SW 4th Avenue, Second Floor, Room 2500

*Please call 503-823-7700 one week before the hearing

for the scheduled time of this agenda item.

Why am I receiving this notice?

You are receiving this notice because you have expressed interest in being notified of certain Bureau of Planning and Sustainability projects, you are on one of our advisory groups, or you are a member of a neighborhood or business association.

What is this project about?

This project is an update to the *Willamette Greenway Plan* (1987) for an area along the Willamette River generally south of the Ross Island Bridge to the Portland city limits and the Riverdale/Dunthorpe neighborhood of unincorporated Multnomah County. This 20-year plan includes a future vision, policies, objectives and recommendations, including: Comprehensive Plan policy and map amendments, Zoning Map and Zoning Code changes, and an action plan. The plan also contains Scenic Resources and Natural Resources protection plans to support plan direction.

How can I review this proposal?

The River Plan/South Reach Proposed Draft includes the following:

- Volume 1: Policies, Objectives and Recommendations
- Volume 2: Scenic Resources Protection Plan
- Volume 3: Natural Resources Protection Plan

These documents are available on the project website at <u>www.portland.gov/south-reach</u> Hard copies are available at our office at 1900 SW 4th Avenue, 7th Floor. Contact the bureau receptionist for a copy at 503-823-7700.

How can I comment on this proposal?

Testify at a Planning and Sustainability Commission hearing on February 25, 2020 at 5 p.m. at 1900 SW Fourth Avenue (SW 4th Avenue and Hall Street), Room 2500. Please call 503-823-7700 a week before the hearing for the specific scheduled time of this agenda item. Metered and pay parking is available in the vicinity. MAX, the Portland Streetcar and many buses serve this building; call Tri-Met at 503-238-7433 or go to their web site at <u>http://www.trimet.org</u> for routes and times.

Submit written testimony to the Planning and Sustainability Commission by Tuesday, February 25, 2020 at 5 p.m. Testimony must include your name and address.

Use the Map App:	Use U.S. Mail:
www.portland.gov/bps/riverplan/mapapp Click on the "Testify" button. Testifying in the Map App is as easy as sending an email.	Portland Planning and Sustainability Commission River Plan/South Reach Testimony 1900 SW 4th Avenue, Suite 7100 Portland, OR 97201

What happens next?

The Planning and Sustainability Commission will consider public comments on this proposal. Commissioners will then forward a recommendation to City Council for consideration and additional public review and comment.

Traducción o interpretación Chuyển Ngữ hoặc Phién Dịch الترجمة التحريرية أو الشغيبة Письмовий або усний перекла 503-823-7700	翻译或传译 A 翻訳または通訳 www.portlandoregon	Письменный или ус Turjumida ama F .gov/bps/71701		Fraducere sau Interpretare ເນແປພາສາ ຫຼື ການອະທິບາຍ	
www.portlandoregon.gov/bps	60	Bureau of Plan Innovation. Collat	ning and Susta poration. Practical Sc	inability olutions.	
City of Portland, Oregon Bureau of Planning and Sustainability 1900 SW 4th Avenue, Suite 7100 Portland, Oregon 97201-5380 P514		Presort Presort Const Class Mail Const Stass Price		US. POSTAGE >> PITNEY BOWE (() ZIP 97204 \$ 000.38 02 1W 0001392854 JAN 13, 2020	3
River Plan/South Reach					
RETURN SERVICE REQUESTED F 96 长雨高州小島北子数平面站	RETUR POSNE PO 80 MOSIE WD RETUR	ORNELL RD OR 97210-2 971 N N TO SEND R D DUSTI N ZGZ FR OR 9764	NFE 12606 ER N 0-0262 ER	19C0001/20/20	
• • • · · · • • · • • • • • • • • • • •	* * * * * * * * * * * *		· · · · · · · · · · · ·		
River	Plan/South	n Reach) - U - 2 - 5 - 6 - 6 - 6 - 6 - 6 - 6 - 6 - 6 - 6 -)	
1900 SW 4th Ave	25, 2020 at nue, Secono	5:00 p.m. ^s I Floor, Roc	om 2500	-	
*Please call 503-823- for the schedu				ng	

Why am I receiving this notice?

You are receiving this notice because you have expressed interest in being notified of certain Bureau of Planning and Sustainability projects, you are on one of our advisory groups, or you are a member of a neighborhood or business association.

What is this project about?

This project is an update to the *Willamette Greenway Plan* (1987) for an area along the Willamette River generally south of the Ross Island Bridge to the Portland city limits and the Riverdale/Dunthorpe neighborhood of unincorporated Multnomah County. This 20-year plan includes a future vision, policies, objectives and recommendations, including: Comprehensive Plan policy and map amendments, Zoning Map and Zoning Code changes, and an action plan. The plan also contains Scenic Resources and Natural Resources protection plans to support plan direction.

How can I review this proposal?

The River Plan/South Reach Proposed Draft includes the following:

- Volume 1: Policies, Objectives and Recommendations
- Volume 2: Scenic Resources Protection Plan
- Volume 3: Natural Resources Protection Plan

These documents are available on the project website at <u>www.portland.gov/south-reach</u> Hard copies are available at our office at 1900 SW 4th Avenue, 7th Floor. Contact the bureau receptionist for a copy at 503-823-7700.

How can I comment on this proposal?

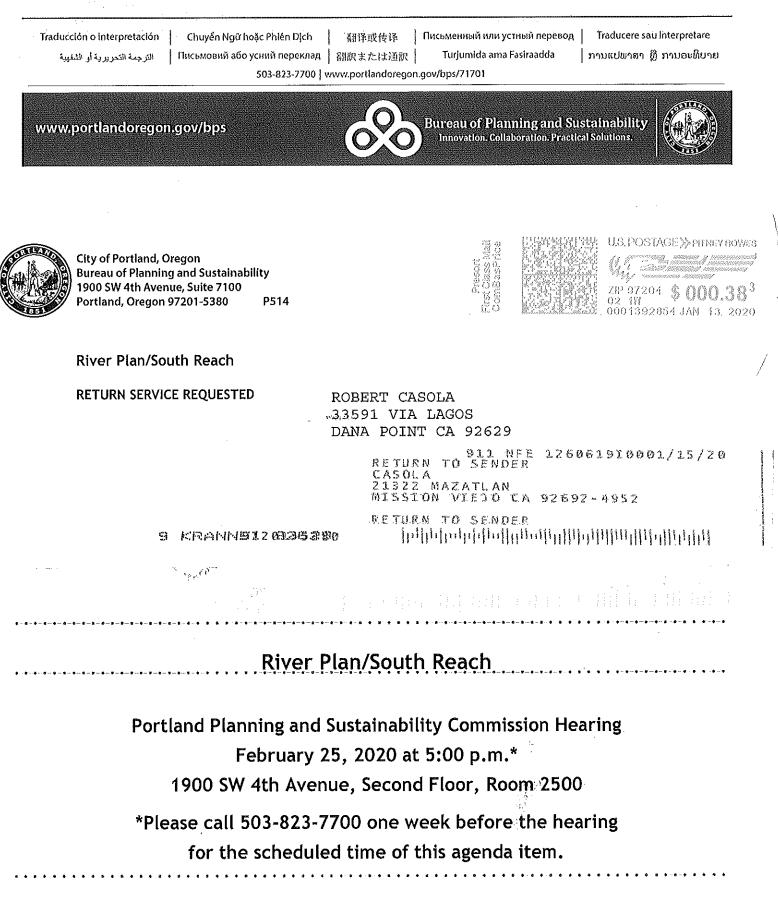
Testify at a Planning and Sustainability Commission hearing on February 25, 2020 at 5 p.m. at 1900 SW Fourth Avenue (SW 4th Avenue and Hall Street), Room 2500. Please call 503-823-7700 a week before the hearing for the specific scheduled time of this agenda item. Metered and pay parking is available in the vicinity. MAX, the Portland Streetcar and many buses serve this building; call Tri-Met at 503-238-7433 or go to their web site at <u>http://www.trimet.org</u> for routes and times.

Submit written testimony to the Planning and Sustainability Commission by Tuesday, February 25, 2020 at 5 p.m. Testimony must include your name and address.

Use the Map App:	Use U.S. Mail:
www.portland.gov/bps/riverplan/mapapp Click on the "Testify" button. Testifying in the Map App is as easy as sending an email.	Portland Planning and Sustainability Commission River Plan/South Reach Testimony 1900 SW 4th Avenue, Suite 7100 Portland, OR 97201

What happens next?

The Planning and Sustainability Commission will consider public comments on this proposal. Commissioners will then forward a recommendation to City Council for consideration and additional public review and comment.



Why am I receiving this notice?

You are receiving this notice because you have expressed interest in being notified of certain Bureau of Planning and Sustainability projects, you are on one of our advisory groups, or you are a member of a neighborhood or business association.

What is this project about?

This project is an update to the *Willamette Greenway Plan* (1987) for an area along the Willamette River generally south of the Ross Island Bridge to the Portland city limits and the Riverdale/Dunthorpe neighborhood of unincorporated Multnomah County. This 20-year plan includes a future vision, policies, objectives and recommendations, including: Comprehensive Plan policy and map amendments, Zoning Map and Zoning Code changes, and an action plan. The plan also contains Scenic Resources and Natural Resources protection plans to support plan direction.

How can I review this proposal?

The River Plan/South Reach Proposed Draft includes the following:

- Volume 1: Policies, Objectives and Recommendations
- Volume 2: Scenic Resources Protection Plan
- Volume 3: Natural Resources Protection Plan

These documents are available on the project website at <u>www.portland.gov/south-reach</u> Hard copies are available at our office at 1900 SW 4th Avenue, 7th Floor. Contact the bureau receptionist for a copy at 503-823-7700.

How can I comment on this proposal?

Testify at a Planning and Sustainability Commission hearing on February 25, 2020 at 5 p.m. at 1900 SW Fourth Avenue (SW 4th Avenue and Hall Street), Room 2500. Please call 503-823-7700 a week before the hearing for the specific scheduled time of this agenda item. Metered and pay parking is available in the vicinity. MAX, the Portland Streetcar and many buses serve this building; call Tri-Met at 503-238-7433 or go to their web site at <u>http://www.trimet.org</u> for routes and times.

Submit written testimony to the Planning and Sustainability Commission by Tuesday, February 25, 2020 at 5 p.m. Testimony must include your name and address.

Use the Map App:	Use U.S. Mail:
<u>www.portland.gov/bps/riverplan/mapapp</u> Click on the "Testify" button. Testifying in the Map App is as easy as sending an email.	Portland Planning and Sustainability Commission River Plan/South Reach Testimony 1900 SW 4th Avenue, Suite 7100 Portland, OR 97201

What happens next?

The Planning and Sustainability Commission will consider public comments on this proposal. Commissioners will then forward a recommendation to City Council for consideration and additional public review and comment.

Traducción o Interpretación Chuyển Ngữ hoặc Phiên Dịch Письменный или устный перевод Traducere sau Interpretare 翻译或传译 Письмовий або усний переклад | 翻訳または通訳 | Turjumida ama Fasiraadda ການແປພາສາ ຫຼື ການອະທິບາຍ الترجمة التحريرية أو الشفهية 503-823-7700 | www.portlandoregon.gov/bps/71701 Bureau of Planning and Sustainability www.portlandoregon.gov/bps Innovation. Collaboration. Practical Solutions. U.S. POSTAGE >> PITNEY BOWES City of Portland, Oregon Bureau of Planning and Sustainability 1900 SW 4th Avenue, Suite 7100 97204 \$ 000 Portland, Oregon 97201-5380 P514 0001392854 JAN 13. 2020 **River Plan/South Reach** RETURN SERVICE REQUESTED JASON WEHLING 2245 SW PARK PORTLAND OR 97205 NIXIE 971 ЭC 1260 0001/16/20 RETURN TO SENDER INSUFFICIENT ADDRESS UNABLE TO FORWARD 80: 97201538075 *2929-01580-16-28 ĨÄ KRIGNNER 2942580 eн **River Plan/South Reach** Portland Planning and Sustainability Commission Hearing February 25, 2020 at 5:00 p.m.* 1900 SW 4th Avenue, Second Floor, Room 2500 *Please call 503-823-7700 one week before the hearing for the scheduled time of this agenda item.

Why am I receiving this notice?

You are receiving this notice because you have expressed interest in being notified of certain Bureau of Planning and Sustainability projects, you are on one of our advisory groups, or you are a member of a neighborhood or business association.

What is this project about?

This project is an update to the *Willamette Greenway Plan* (1987) for an area along the Willamette River generally south of the Ross Island Bridge to the Portland city limits and the Riverdale/Dunthorpe neighborhood of unincorporated Multnomah County. This 20-year plan includes a future vision, policies, objectives and recommendations, including: Comprehensive Plan policy and map amendments, Zoning Map and Zoning Code changes, and an action plan. The plan also contains Scenic Resources and Natural Resources protection plans to support plan direction.

How can I review this proposal?

The River Plan/South Reach Proposed Draft includes the following:

- Volume 1: Policies, Objectives and Recommendations
- Volume 2: Scenic Resources Protection Plan
- Volume 3: Natural Resources Protection Plan

These documents are available on the project website at <u>www.portland.gov/south-reach</u> Hard copies are available at our office at 1900 SW 4th Avenue, 7th Floor. Contact the bureau receptionist for a copy at 503-823-7700.

How can I comment on this proposal?

Testify at a Planning and Sustainability Commission hearing on February 25, 2020 at 5 p.m. at 1900 SW Fourth Avenue (SW 4th Avenue and Hall Street), Room 2500. Please call 503-823-7700 a week before the hearing for the specific scheduled time of this agenda item. Metered and pay parking is available in the vicinity. MAX, the Portland Streetcar and many buses serve this building; call Tri-Met at 503-238-7433 or go to their web site at http://www.trimet.org for routes and times.

Submit written testimony to the Planning and Sustainability Commission by Tuesday, February 25, 2020 at 5 p.m. Testimony must include your name and address.

Use the Map App:	Use U.S. Mail:
www.portland.gov/bps/riverplan/mapapp Click on the "Testify" button. Testifying in the Map App is as easy as sending an email.	Portland Planning and Sustainability Commission River Plan/South Reach Testimony 1900 SW 4th Avenue, Suite 7100 Portland, OR 97201

What happens next?

The Planning and Sustainability Commission will consider public comments on this proposal. Commissioners will then forward a recommendation to City Council for consideration and additional public review and comment.



Why am I receiving this notice?

You are receiving this notice because you have expressed interest in being notified of certain Bureau of Planning and Sustainability projects, you are on one of our advisory groups, or you are a member of a neighborhood or business association.

What is this project about?

This project is an update to the *Willamette Greenway Plan* (1987) for an area along the Willamette River generally south of the Ross Island Bridge to the Portland city limits and the Riverdale/Dunthorpe neighborhood of unincorporated Multnomah County. This 20-year plan includes a future vision, policies, objectives and recommendations, including: Comprehensive Plan policy and map amendments, Zoning Map and Zoning Code changes, and an action plan. The plan also contains Scenic Resources and Natural Resources protection plans to support plan direction.

How can I review this proposal?

The River Plan/South Reach Proposed Draft includes the following:

- Volume 1: Policies, Objectives and Recommendations
- Volume 2: Scenic Resources Protection Plan
- Volume 3: Natural Resources Protection Plan

These documents are available on the project website at <u>www.portland.gov/south-reach</u>. Hard copies are available at our office at 1900 SW 4th Avenue, 7th Floor. Contact the bureau receptionist for a copy at 503-823-7700.

How can I comment on this proposal?

Testify at a Planning and Sustainability Commission hearing on February 25, 2020 at 5 p.m. at 1900 SW Fourth Avenue (SW 4th Avenue and Hall Street), Room 2500. Please call 503-823-7700 a week before the hearing for the specific scheduled time of this agenda item. Metered and pay parking is available in the vicinity. MAX, the Portland Streetcar and many buses serve this building; call Tri-Met at 503-238-7433 or go to their web site at http://www.trimet.org for routes and times.

Submit written testimony to the Planning and Sustainability Commission by Tuesday, February 25, 2020 at 5 p.m. Testimony must include your name and address.

Use the Map App:	Use U.S. Mail:
www.portland.gov/bps/riverplan/mapapp Click on the "Testify" button. Testifying in the Map App is as easy as sending an email.	Portland Planning and Sustainability Commission River Plan/South Reach Testimony 1900 SW 4th Avenue, Suite 7100 Portland, OR 97201

What happens next?

The Planning and Sustainability Commission will consider public comments on this proposal. Commissioners will then forward a recommendation to City Council for consideration and additional public review and comment.

Traducción o Interpretación Chuyển Ngữ hoặc Phién Dịch 翻译或传译 Письменный или устный перевод Traducere sau Interpretare الترجية التحريرية ار الشنيية Письмовий або усний переклад 翻訳または近訳 Turjumida ama Fasiraadda กามแปเขาตา 別 ภาบอะไดยาย 503-823-7700 www.portlandoregon.gov/bps/71701

www.portlandoregon.gov/bps



Bureau of Planning and Sustainability Innovation. Collaboration. Practical Solutions.





City of Portland, Oregon Bureau of Planning and Sustainability 1900 SW 4th Avenue, Suite 7100 Portland, Oregon 97201-5380 P514



(4) ZIP 97204 \$ 000.38³ 02 IW 0001392854 JAN 13.2020

U.S. POSTAGE SPITNEY BOWES

River Plan/South Reach

RETURN SERVICE REQUESTED

SYBILLA COOK 3550 SW BOND UNIT 905 PORTLAND OR 97239

971 NFE 1260A19I0001/13/20 RETURN TO SENDER COOK SYBILLA 9008 NW SHERRY CT PORTLAND OR 97229-6310

119 KRANN\$12\$\$\$\$388

River Plan/South Reach

Portland Planning and Sustainability Commission Hearing February 25, 2020 at 5:00 p.m.*

1900 SW 4th Avenue, Second Floor, Room 2500

*Please call 503-823-7700 one week before the hearing

for the scheduled time of this agenda item.

Why am I receiving this notice?

You are receiving this notice because you have expressed interest in being notified of certain Bureau of Planning and Sustainability projects, you are on one of our advisory groups, or you are a member of a neighborhood or business association.

What is this project about?

This project is an update to the *Willamette Greenway Plan* (1987) for an area along the Willamette River generally south of the Ross Island Bridge to the Portland city limits and the Riverdale/Dunthorpe neighborhood of unincorporated Multnomah County. This 20-year plan includes a future vision, policies, objectives and recommendations, including: Comprehensive Plan policy and map amendments, Zoning Map and Zoning Code changes, and an action plan. The plan also contains Scenic Resources and Natural Resources protection plans to support plan direction.

How can I review this proposal?

The River Plan/South Reach Proposed Draft includes the following:

- Volume 1: Policies, Objectives and Recommendations
- Volume 2: Scenic Resources Protection Plan
- Volume 3: Natural Resources Protection Plan

These documents are available on the project website at <u>www.portland.gov/south-reach</u> Hard copies are available at our office at 1900 SW 4th Avenue, 7th Floor. Contact the bureau receptionist for a copy at 503-823-7700.

How can I comment on this proposal?

Testify at a Planning and Sustainability Commission hearing on February 25, 2020 at 5 p.m. at 1900 SW Fourth Avenue (SW 4th Avenue and Hall Street), Room 2500. Please call 503-823-7700 a week before the hearing for the specific scheduled time of this agenda item. Metered and pay parking is available in the vicinity. MAX, the Portland Streetcar and many buses serve this building; call Tri-Met at 503-238-7433 or go to their web site at http://www.trimet.org for routes and times.

Submit written testimony to the Planning and Sustainability Commission by Tuesday, February 25, 2020 at 5 p.m. Testimony must include your name and address.

Use the Map App:	Use U.S. Mail:
<u>www.portland.gov/bps/riverplan/mapapp</u> Click on the "Testify" button. Testifying in the Map App is as easy as sending an email.	Portland Planning and Sustainability Commission River Plan/South Reach Testimony 1900 SW 4th Avenue, Suite 7100 Portland, OR 97201

What happens next?

The Planning and Sustainability Commission will consider public comments on this proposal. Commissioners will then forward a recommendation to City Council for consideration and additional public review and comment.

i Interpretare ງ້ ການອະທິບາຍ
AGE PITNEY BOWES AGE OF A CONTRACT OF A CON
31/17/20
11
•- - -•-•-•-•

Why am I receiving this notice?

You are receiving this notice because you have expressed interest in being notified of certain Bureau of Planning and Sustainability projects, you are on one of our advisory groups, or you are a member of a neighborhood or business association.

What is this project about?

This project is an update to the *Willamette Greenway Plan* (1987) for an area along the Willamette River generally south of the Ross Island Bridge to the Portland city limits and the Riverdale/Dunthorpe neighborhood of unincorporated Multnomah County. This 20-year plan includes a future vision, policies, objectives and recommendations, including: Comprehensive Plan policy and map amendments, Zoning Map and Zoning Code changes, and an action plan. The plan also contains Scenic Resources and Natural Resources protection plans to support plan direction.

How can I review this proposal?

The River Plan/South Reach Proposed Draft includes the following:

- Volume 1: Policies, Objectives and Recommendations
- Volume 2: Scenic Resources Protection Plan
- Volume 3: Natural Resources Protection Plan

These documents are available on the project website at <u>www.portland.gov/south-reach</u> Hard copies are available at our office at 1900 SW 4th Avenue, 7th Floor. Contact the bureau receptionist for a copy at 503-823-7700.

How can I comment on this proposal?

Testify at a Planning and Sustainability Commission hearing on February 25, 2020 at 5 p.m. at 1900 SW Fourth Avenue (SW 4th Avenue and Hall Street), Room 2500. Please call 503-823-7700 a week before the hearing for the specific scheduled time of this agenda item. Metered and pay parking is available in the vicinity. MAX, the Portland Streetcar and many buses serve this building; call Tri-Met at 503-238-7433 or go to their web site at <u>http://www.trimet.org</u> for routes and times.

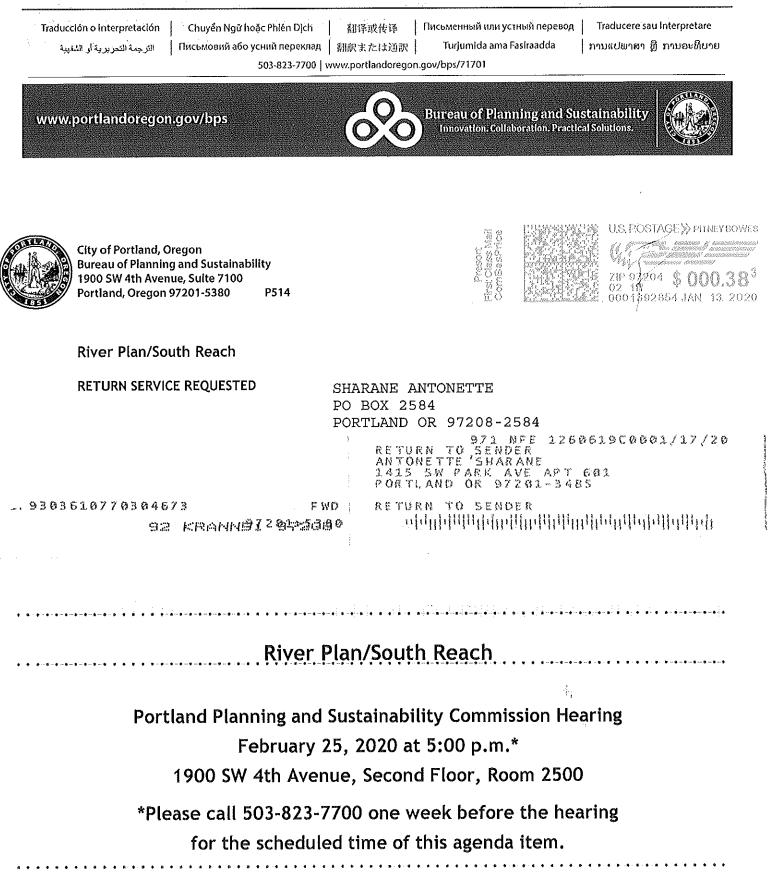
Submit written testimony to the Planning and Sustainability Commission by Tuesday, February 25, 2020 at 5 p.m. Testimony must include your name and address.

Use the Map App:	Use U.S. Mail:
www.portland.gov/bps/riverplan/mapapp Click on the "Testify" button. Testifying in the Map App is as easy as sending an email.	Portland Planning and Sustainability Commission River Plan/South Reach Testimony 1900 SW 4th Avenue, Suite 7100 Portland, OR 97201

What happens next?

The Planning and Sustainability Commission will consider public comments on this proposal. Commissioners will then forward a recommendation to City Council for consideration and additional public review and comment.

and the second second



Why am I receiving this notice?

You are receiving this notice because you have expressed interest in being notified of certain Bureau of Planning and Sustainability projects, you are on one of our advisory groups, or you are a member of a neighborhood or business association.

What is this project about?

This project is an update to the *Willamette Greenway Plan* (1987) for an area along the Willamette River generally south of the Ross Island Bridge to the Portland city limits and the Riverdale/Dunthorpe neighborhood of unincorporated Multnomah County. This 20-year plan includes a future vision, policies, objectives and recommendations, including: Comprehensive Plan policy and map amendments, Zoning Map and Zoning Code changes, and an action plan. The plan also contains Scenic Resources and Natural Resources protection plans to support plan direction.

How can I review this proposal?

The River Plan/South Reach Proposed Draft includes the following:

- Volume 1: Policies, Objectives and Recommendations
- Volume 2: Scenic Resources Protection Plan
- Volume 3: Natural Resources Protection Plan

These documents are available on the project website at <u>www.portland.gov/south-reach</u> Hard copies are available at our office at 1900 SW 4th Avenue, 7th Floor. Contact the bureau receptionist for a copy at 503-823-7700.

How can I comment on this proposal?

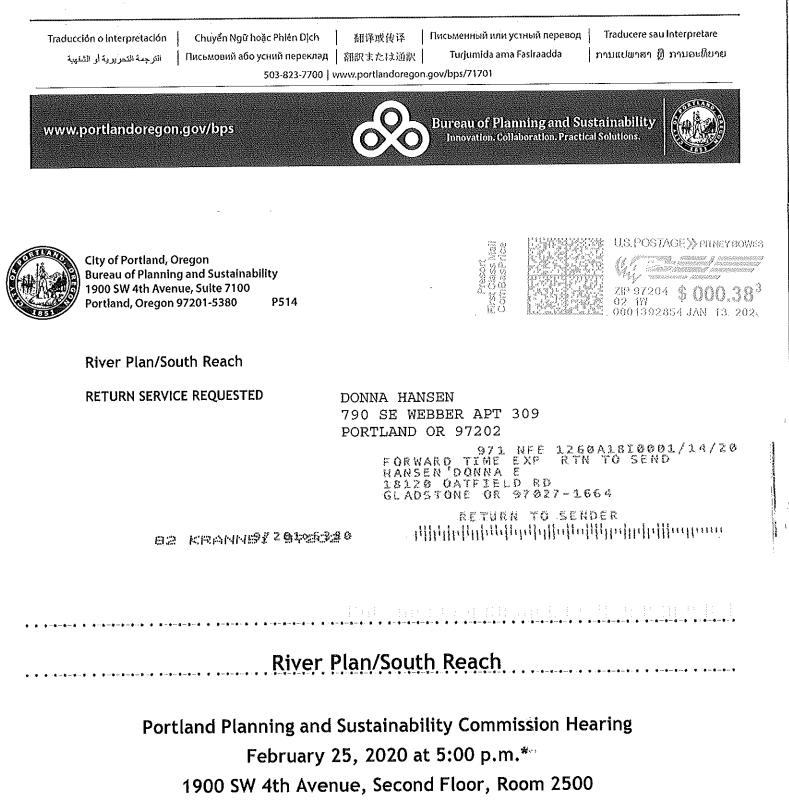
Testify at a Planning and Sustainability Commission hearing on February 25, 2020 at 5 p.m. at 1900 SW Fourth Avenue (SW 4th Avenue and Hall Street), Room 2500. Please call 503-823-7700 a week before the hearing for the specific scheduled time of this agenda item. Metered and pay parking is available in the vicinity. MAX, the Portland Streetcar and many buses serve this building; call Tri-Met at 503-238-7433 or go to their web site at <u>http://www.trimet.org</u> for routes and times.

Submit written testimony to the Planning and Sustainability Commission by Tuesday, February 25, 2020 at 5 p.m. Testimony must include your name and address.

Use the Map App:	Use U.S. Mail:
www.portland.gov/bps/riverplan/mapapp Click on the "Testify" button. Testifying in the Map App is as easy as sending an email.	Portland Planning and Sustainability Commission River Plan/South Reach Testimony 1900 SW 4th Avenue, Suite 7100 Portland, OR 97201

What happens next?

The Planning and Sustainability Commission will consider public comments on this proposal. Commissioners will then forward a recommendation to City Council for consideration and additional public review and comment.



*Please call 503-823-7700 one week before the hearing

for the scheduled time of this agenda item.

Why am I receiving this notice?

You are receiving this notice because you have expressed interest in being notified of certain Bureau of Planning and Sustainability projects, you are on one of our advisory groups, or you are a member of a neighborhood or business association.

What is this project about?

This project is an update to the *Willamette Greenway Plan* (1987) for an area along the Willamette River generally south of the Ross Island Bridge to the Portland city limits and the Riverdale/Dunthorpe neighborhood of unincorporated Multnomah County. This 20-year plan includes a future vision, policies, objectives and recommendations, including: Comprehensive Plan policy and map amendments, Zoning Map and Zoning Code changes, and an action plan. The plan also contains Scenic Resources and Natural Resources protection plans to support plan direction.

How can I review this proposal?

The River Plan/South Reach Proposed Draft includes the following:

- Volume 1: Policies, Objectives and Recommendations
- Volume 2: Scenic Resources Protection Plan
- Volume 3: Natural Resources Protection Plan

These documents are available on the project website at <u>www.portland.gov/south-reach</u> Hard copies are available at our office at 1900 SW 4th Avenue, 7th Floor. Contact the bureau receptionist for a copy at 503-823-7700.

How can I comment on this proposal?

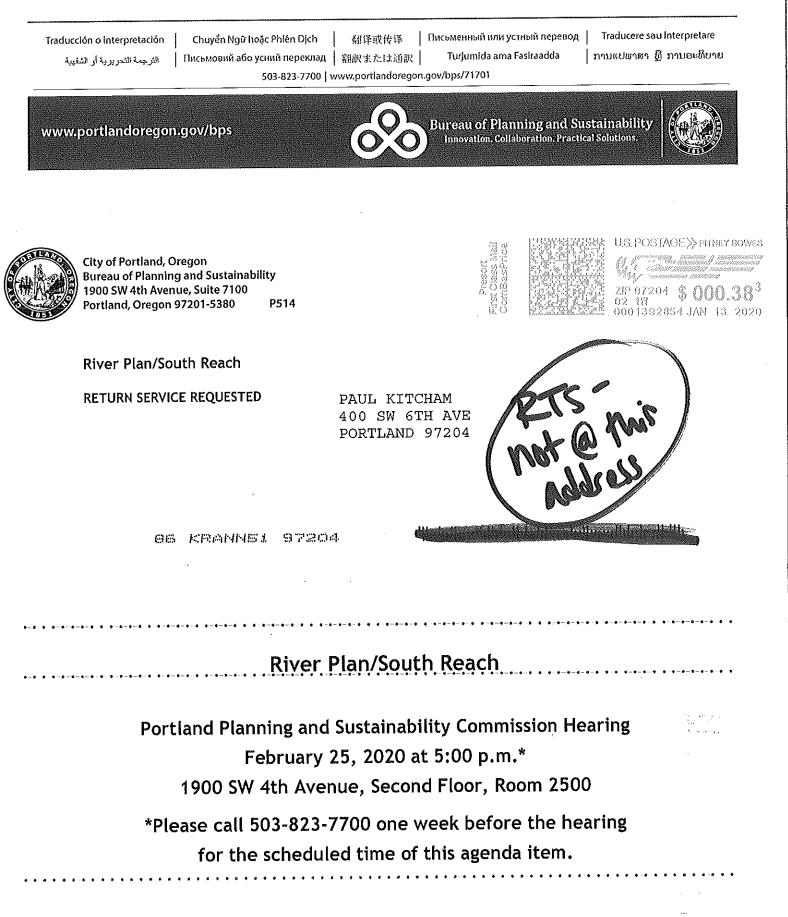
Testify at a Planning and Sustainability Commission hearing on February 25, 2020 at 5 p.m. at 1900 SW Fourth Avenue (SW 4th Avenue and Hall Street), Room 2500. Please call 503-823-7700 a week before the hearing for the specific scheduled time of this agenda item. Metered and pay parking is available in the vicinity. MAX, the Portland Streetcar and many buses serve this building; call Tri-Met at 503-238-7433 or go to their web site at <u>http://www.trimet.org</u> for routes and times.

Submit written testimony to the Planning and Sustainability Commission by Tuesday, February 25, 2020 at 5 p.m. Testimony must include your name and address.

Use the Map App:	Use U.S. Mail:
www.portland.gov/bps/riverplan/mapapp Click on the "Testify" button. Testifying in the Map App is as easy as sending an email.	Portland Planning and Sustainability Commission River Plan/South Reach Testimony 1900 SW 4th Avenue, Suite 7100 Portland, OR 97201

What happens next?

The Planning and Sustainability Commission will consider public comments on this proposal. Commissioners will then forward a recommendation to City Council for consideration and additional public review and comment.



Why am I receiving this notice?

You are receiving this notice because you have expressed interest in being notified of certain Bureau of Planning and Sustainability projects, you are on one of our advisory groups, or you are a member of a neighborhood or business association.

What is this project about?

This project is an update to the *Willamette Greenway Plan* (1987) for an area along the Willamette River generally south of the Ross Island Bridge to the Portland city limits and the Riverdale/Dunthorpe neighborhood of unincorporated Multnomah County. This 20-year plan includes a future vision, policies, objectives and recommendations, including: Comprehensive Plan policy and map amendments, Zoning Map and Zoning Code changes, and an action plan. The plan also contains Scenic Resources and Natural Resources protection plans to support plan direction.

How can I review this proposal?

The River Plan/South Reach Proposed Draft includes the following:

- Volume 1: Policies, Objectives and Recommendations
- Volume 2: Scenic Resources Protection Plan
- Volume 3: Natural Resources Protection Plan

These documents are available on the project website at <u>www.portland.gov/south-reach</u> Hard copies are available at our office at 1900 SW 4th Avenue, 7th Floor. Contact the bureau receptionist for a copy at 503-823-7700.

How can I comment on this proposal?

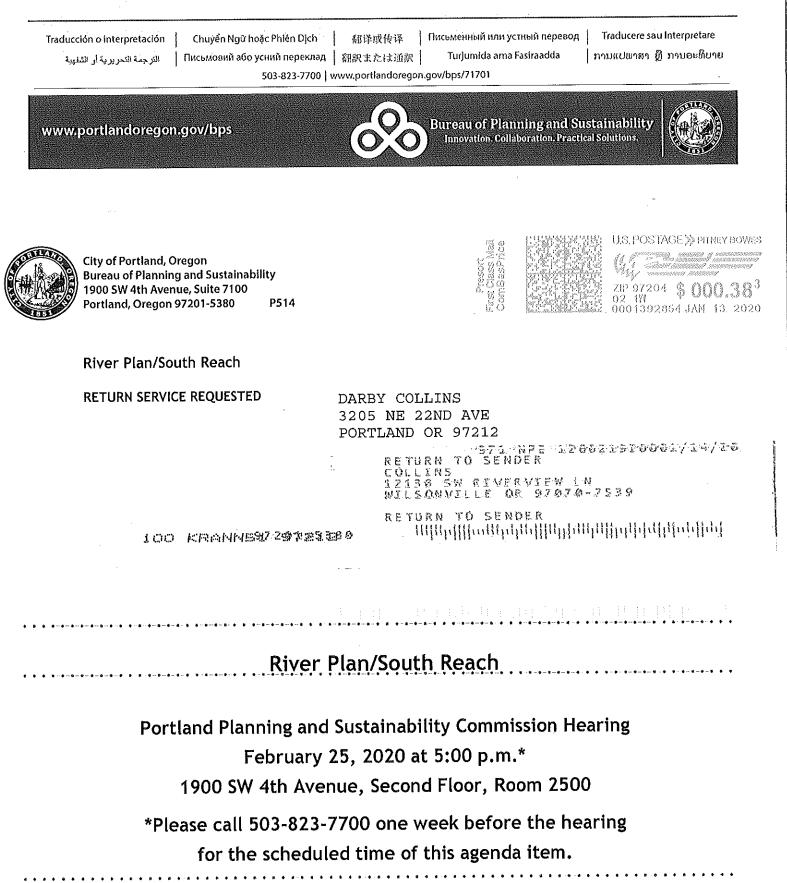
Testify at a Planning and Sustainability Commission hearing on February 25, 2020 at 5 p.m. at 1900 SW Fourth Avenue (SW 4th Avenue and Hall Street), Room 2500. Please call 503-823-7700 a week before the hearing for the specific scheduled time of this agenda item. Metered and pay parking is available in the vicinity. MAX, the Portland Streetcar and many buses serve this building; call Tri-Met at 503-238-7433 or go to their web site at <u>http://www.trimet.org</u> for routes and times.

Submit written testimony to the Planning and Sustainability Commission by Tuesday, February 25, 2020 at 5 p.m. Testimony must include your name and address.

Use the Map App:	Use U.S. Mail:
www.portland.gov/bps/riverplan/mapapp Click on the "Testify" button. Testifying in the Map App is as easy as sending an email.	Portland Planning and Sustainability Commission River Plan/South Reach Testimony 1900 SW 4th Avenue, Suite 7100 Portland, OR 97201

What happens next?

The Planning and Sustainability Commission will consider public comments on this proposal. Commissioners will then forward a recommendation to City Council for consideration and additional public review and comment.



Why am I receiving this notice?

You are receiving this notice because you have expressed interest in being notified of certain Bureau of Planning and Sustainability projects, you are on one of our advisory groups, or you are a member of a neighborhood or business association.

What is this project about?

This project is an update to the *Willamette Greenway Plan* (1987) for an area along the Willamette River generally south of the Ross Island Bridge to the Portland city limits and the Riverdale/Dunthorpe neighborhood of unincorporated Multnomah County. This 20-year plan includes a future vision, policies, objectives and recommendations, including: Comprehensive Plan policy and map amendments, Zoning Map and Zoning Code changes, and an action plan. The plan also contains Scenic Resources and Natural Resources protection plans to support plan direction.

How can I review this proposal?

The River Plan/South Reach Proposed Draft includes the following:

- Volume 1: Policies, Objectives and Recommendations
- Volume 2: Scenic Resources Protection Plan
- Volume 3: Natural Resources Protection Plan

These documents are available on the project website at <u>www.portland.gov/south-reach</u> Hard copies are available at our office at 1900 SW 4th Avenue, 7th Floor. Contact the bureau receptionist for a copy at 503-823-7700.

How can I comment on this proposal?

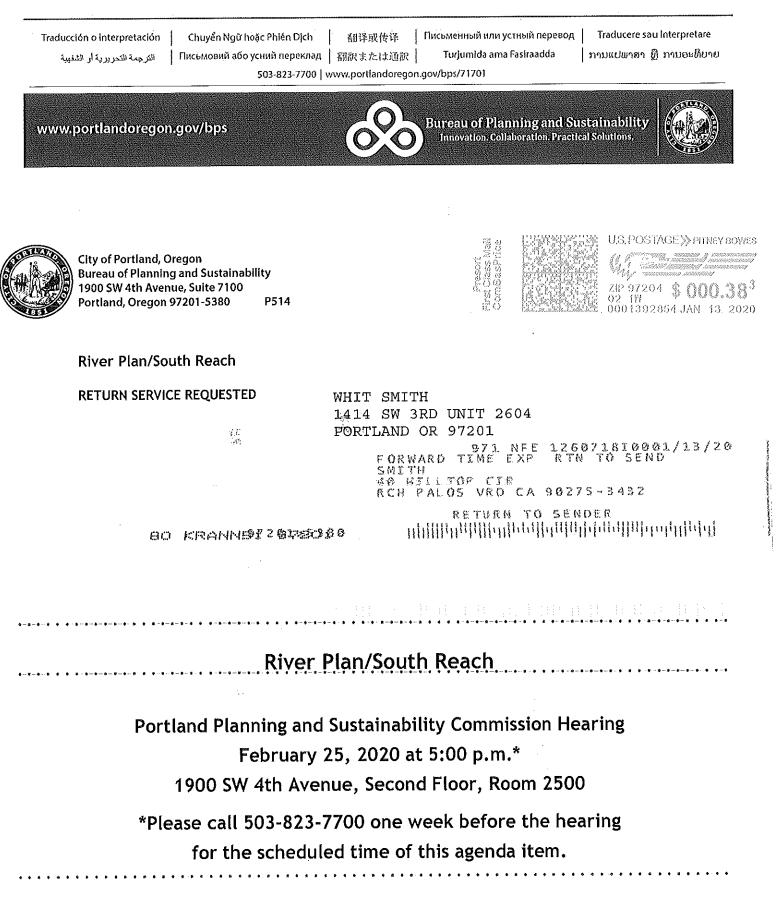
Testify at a Planning and Sustainability Commission hearing on February 25, 2020 at 5 p.m. at 1900 SW Fourth Avenue (SW 4th Avenue and Hall Street), Room 2500. Please call 503-823-7700 a week before the hearing for the specific scheduled time of this agenda item. Metered and pay parking is available in the vicinity. MAX, the Portland Streetcar and many buses serve this building; call Tri-Met at 503-238-7433 or go to their web site at http://www.trimet.org for routes and times.

Submit written testimony to the Planning and Sustainability Commission by Tuesday, February 25, 2020 at 5 p.m. Testimony must include your name and address.

Use the Map App:	Use U.S. Mail:
www.portland.gov/bps/riverplan/mapapp Click on the "Testify" button. Testifying in the Map App is as easy as sending an email.	Portland Planning and Sustainability Commission River Plan/South Reach Testimony 1900 SW 4th Avenue, Suite 7100 Portland, OR 97201

What happens next?

The Planning and Sustainability Commission will consider public comments on this proposal. Commissioners will then forward a recommendation to City Council for consideration and additional public review and comment.



Why am I receiving this notice?

You are receiving this notice because you have expressed interest in being notified of certain Bureau of Planning and Sustainability projects, you are on one of our advisory groups, or you are a member of a neighborhood or business association.

What is this project about?

This project is an update to the *Willamette Greenway Plan* (1987) for an area along the Willamette River generally south of the Ross Island Bridge to the Portland city limits and the Riverdale/Dunthorpe neighborhood of unincorporated Multnomah County. This 20-year plan includes a future vision, policies, objectives and recommendations, including: Comprehensive Plan policy and map amendments, Zoning Map and Zoning Code changes, and an action plan. The plan also contains Scenic Resources and Natural Resources protection plans to support plan direction.

How can I review this proposal?

The River Plan/South Reach Proposed Draft includes the following:

- Volume 1: Policies, Objectives and Recommendations
- Volume 2: Scenic Resources Protection Plan
- Volume 3: Natural Resources Protection Plan

These documents are available on the project website at <u>www.portland.gov/south-reach</u> Hard copies are available at our office at 1900 SW 4th Avenue, 7th Floor. Contact the bureau receptionist for a copy at 503-823-7700.

How can I comment on this proposal?

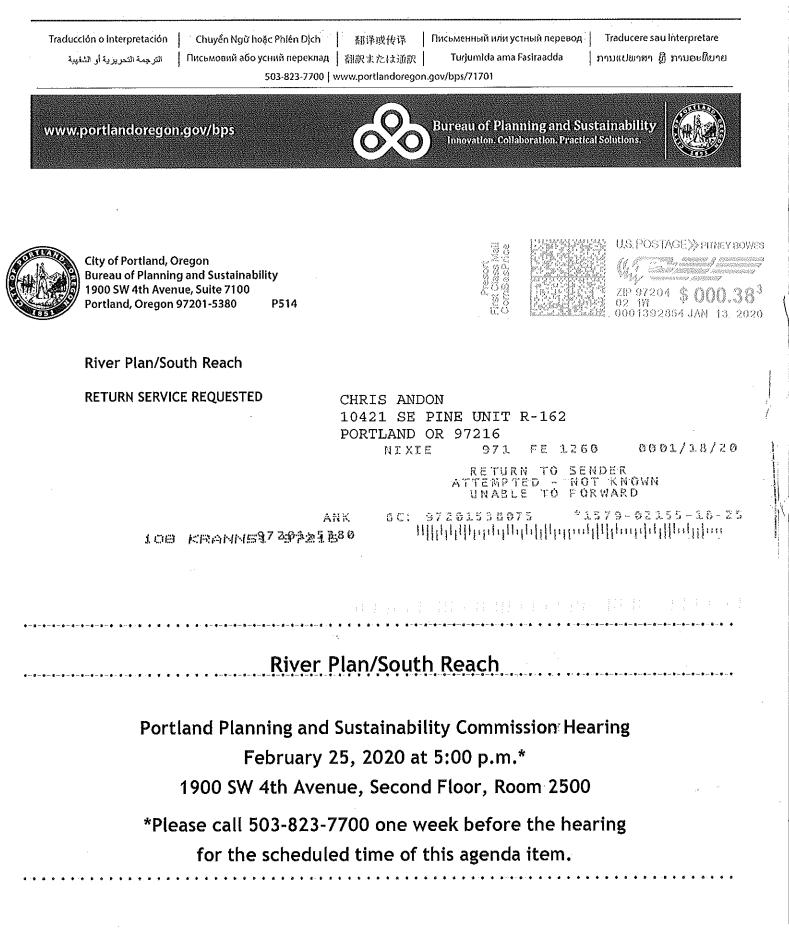
Testify at a Planning and Sustainability Commission hearing on February 25, 2020 at 5 p.m. at 1900 SW Fourth Avenue (SW 4th Avenue and Hall Street), Room 2500. Please call 503-823-7700 a week before the hearing for the specific scheduled time of this agenda item. Metered and pay parking is available in the vicinity. MAX, the Portland Streetcar and many buses serve this building; call Tri-Met at 503-238-7433 or go to their web site at <u>http://www.trimet.org</u> for routes and times.

Submit written testimony to the Planning and Sustainability Commission by Tuesday, February 25, 2020 at 5 p.m. Testimony must include your name and address.

Use the Map App:	Use U.S. Mail:
www.portland.gov/bps/riverplan/mapapp Click on the "Testify" button. Testifying in the Map App is as easy as sending an email.	Portland Planning and Sustainability Commission River Plan/South Reach Testimony 1900 SW 4th Avenue, Suite 7100 Portland, OR 97201

What happens next?

The Planning and Sustainability Commission will consider public comments on this proposal. Commissioners will then forward a recommendation to City Council for consideration and additional public review and comment.



Why am I receiving this notice?

You are receiving this notice because you have expressed interest in being notified of certain Bureau of Planning and Sustainability projects, you are on one of our advisory groups, or you are a member of a neighborhood or business association.

What is this project about?

This project is an update to the *Willamette Greenway Plan* (1987) for an area along the Willamette River generally south of the Ross Island Bridge to the Portland city limits and the Riverdale/Dunthorpe neighborhood of unincorporated Multnomah County. This 20-year plan includes a future vision, policies, objectives and recommendations, including: Comprehensive Plan policy and map amendments, Zoning Map and Zoning Code changes, and an action plan. The plan also contains Scenic Resources and Natural Resources protection plans to support plan direction.

How can I review this proposal?

The River Plan/South Reach Proposed Draft includes the following:

- Volume 1: Policies, Objectives and Recommendations
- Volume 2: Scenic Resources Protection Plan
- Volume 3: Natural Resources Protection Plan

These documents are available on the project website at <u>www.portland.gov/south-reach</u> Hard copies are available at our office at 1900 SW 4th Avenue, 7th Floor. Contact the bureau receptionist for a copy at 503-823-7700.

How can I comment on this proposal?

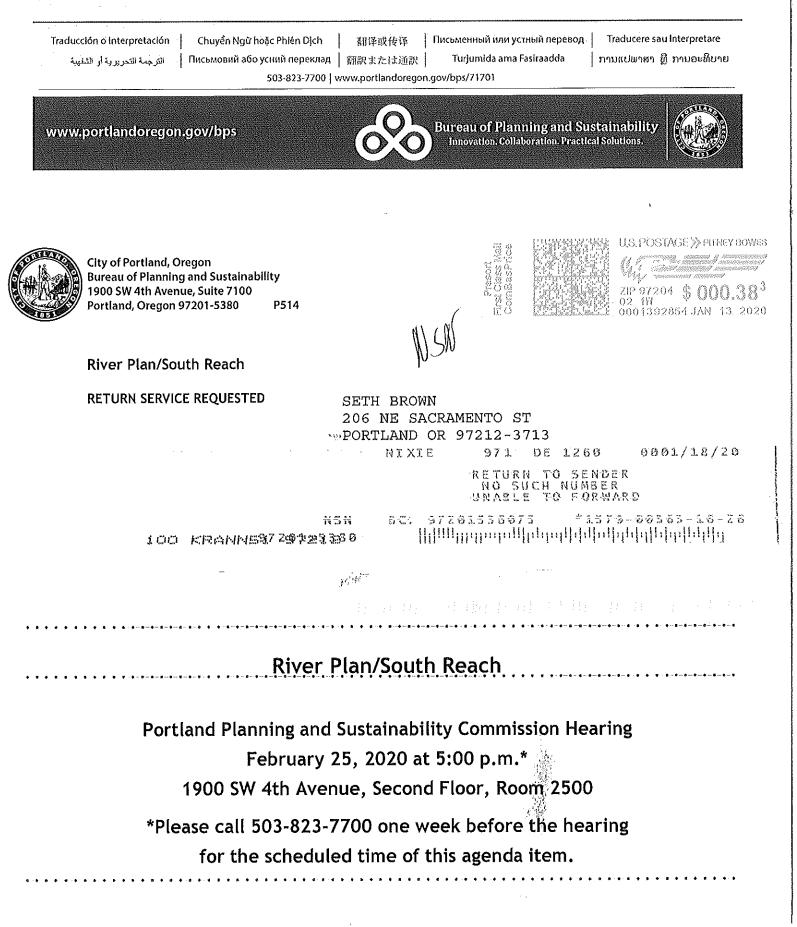
Testify at a Planning and Sustainability Commission hearing on February 25, 2020 at 5 p.m. at 1900 SW Fourth Avenue (SW 4th Avenue and Hall Street), Room 2500. Please call 503-823-7700 a week before the hearing for the specific scheduled time of this agenda item. Metered and pay parking is available in the vicinity. MAX, the Portland Streetcar and many buses serve this building; call Tri-Met at 503-238-7433 or go to their web site at http://www.trimet.org for routes and times.

Submit written testimony to the Planning and Sustainability Commission by Tuesday, February 25, 2020 at 5 p.m. Testimony must include your name and address.

Use the Map App:	Use U.S. Mail:
www.portland.gov/bps/riverplan/mapapp Click on the "Testify" button. Testifying in the Map App is as easy as sending an email.	Portland Planning and Sustainability Commission River Plan/South Reach Testimony 1900 SW 4th Avenue, Suite 7100 Portland, OR 97201

What happens next?

The Planning and Sustainability Commission will consider public comments on this proposal. Commissioners will then forward a recommendation to City Council for consideration and additional public review and comment.



Why am I receiving this notice?

You are receiving this notice because you have expressed interest in being notified of certain Bureau of Planning and Sustainability projects, you are on one of our advisory groups, or you are a member of a neighborhood or business association.

What is this project about?

This project is an update to the *Willamette Greenway Plan* (1987) for an area along the Willamette River generally south of the Ross Island Bridge to the Portland city limits and the Riverdale/Dunthorpe neighborhood of unincorporated Multnomah County. This 20-year plan includes a future vision, policies, objectives and recommendations, including: Comprehensive Plan policy and map amendments, Zoning Map and Zoning Code changes, and an action plan. The plan also contains Scenic Resources and Natural Resources protection plans to support plan direction.

How can I review this proposal?

The River Plan/South Reach Proposed Draft includes the following:

- Volume 1: Policies, Objectives and Recommendations
- Volume 2: Scenic Resources Protection Plan
- Volume 3: Natural Resources Protection Plan

These documents are available on the project website at <u>www.portland.gov/south-reach</u> Hard copies are available at our office at 1900 SW 4th Avenue, 7th Floor. Contact the bureau receptionist for a copy at 503-823-7700.

How can I comment on this proposal?

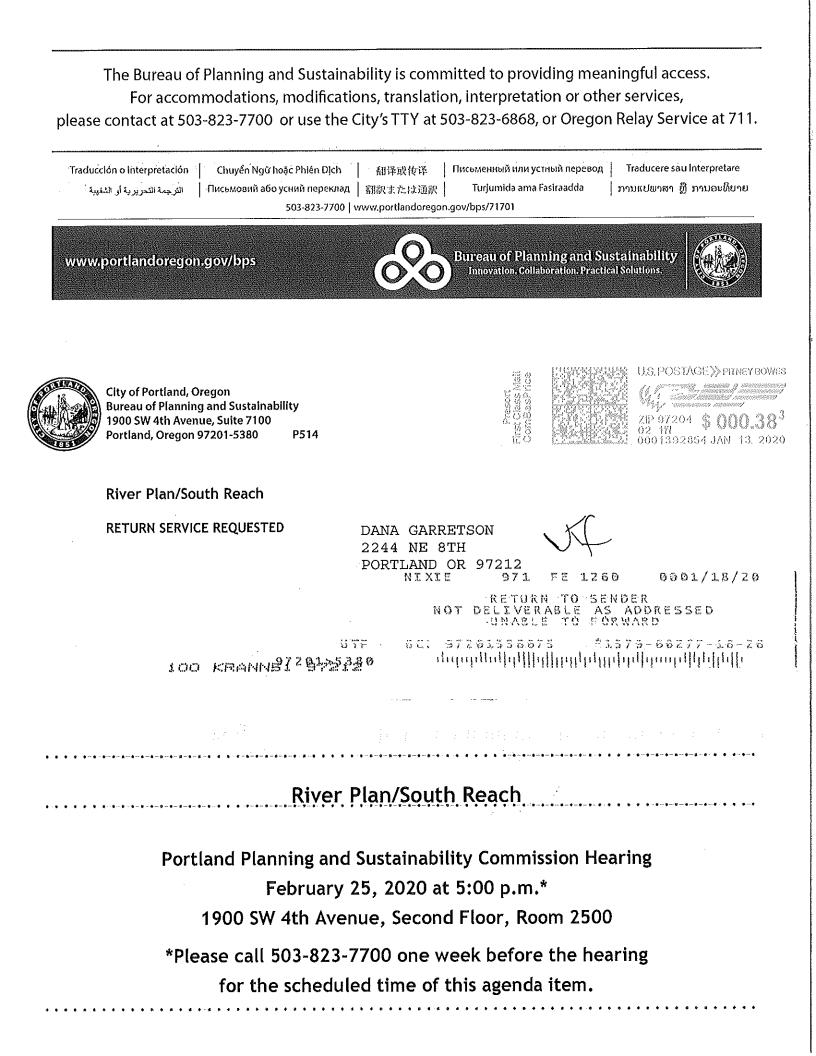
Testify at a Planning and Sustainability Commission hearing on February 25, 2020 at 5 p.m. at 1900 SW Fourth Avenue (SW 4th Avenue and Hall Street), Room 2500. Please call 503-823-7700 a week before the hearing for the specific scheduled time of this agenda item. Metered and pay parking is available in the vicinity. MAX, the Portland Streetcar and many buses serve this building; call Tri-Met at 503-238-7433 or go to their web site at <u>http://www.trimet.org</u> for routes and times.

Submit written testimony to the Planning and Sustainability Commission by Tuesday, February 25, 2020 at 5 p.m. Testimony must include your name and address.

Use the Map App:	Use U.S. Mail:
www.portland.gov/bps/riverplan/mapapp Click on the "Testify" button. Testifying in the Map App is as easy as sending an email.	Portland Planning and Sustainability Commission River Plan/South Reach Testimony 1900 SW 4th Avenue, Suite 7100 Portland, OR 97201

What happens next?

The Planning and Sustainability Commission will consider public comments on this proposal. Commissioners will then forward a recommendation to City Council for consideration and additional public review and comment.



Why am I receiving this notice?

You are receiving this notice because you have expressed interest in being notified of certain Bureau of Planning and Sustainability projects, you are on one of our advisory groups, or you are a member of a neighborhood or business association.

What is this project about?

This project is an update to the *Willamette Greenway Plan* (1987) for an area along the Willamette River generally south of the Ross Island Bridge to the Portland city limits and the Riverdale/Dunthorpe neighborhood of unincorporated Multnomah County. This 20-year plan includes a future vision, policies, objectives and recommendations, including: Comprehensive Plan policy and map amendments, Zoning Map and Zoning Code changes, and an action plan. The plan also contains Scenic Resources and Natural Resources protection plans to support plan direction.

How can I review this proposal?

The River Plan/South Reach Proposed Draft includes the following:

- Volume 1: Policies, Objectives and Recommendations
- Volume 2: Scenic Resources Protection Plan
- Volume 3: Natural Resources Protection Plan

These documents are available on the project website at <u>www.portland.gov/south-reach</u> Hard copies are available at our office at 1900 SW 4th Avenue, 7th Floor. Contact the bureau receptionist for a copy at 503-823-7700.

How can I comment on this proposal?

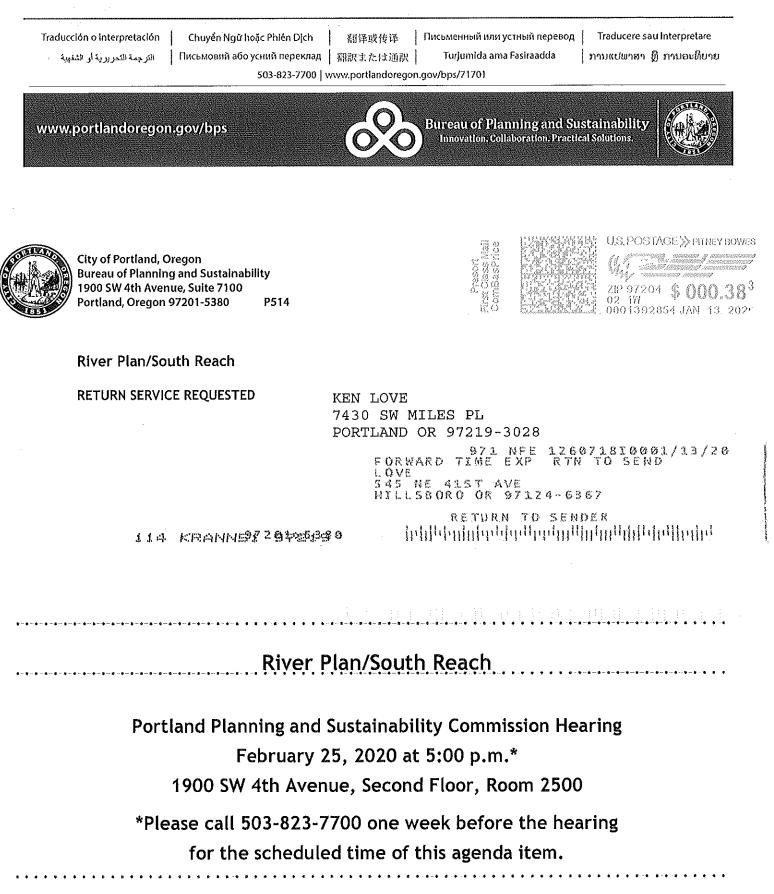
Testify at a Planning and Sustainability Commission hearing on February 25, 2020 at 5 p.m. at 1900 SW Fourth Avenue (SW 4th Avenue and Hall Street), Room 2500. Please call 503-823-7700 a week before the hearing for the specific scheduled time of this agenda item. Metered and pay parking is available in the vicinity. MAX, the Portland Streetcar and many buses serve this building; call Tri-Met at 503-238-7433 or go to their web site at <u>http://www.trimet.org</u> for routes and times.

Submit written testimony to the Planning and Sustainability Commission by Tuesday, February 25, 2020 at 5 p.m. Testimony must include your name and address.

Use the Map App:	Use U.S. Mail:
www.portland.gov/bps/riverplan/mapapp Click on the "Testify" button. Testifying in the Map App is as easy as sending an email.	Portland Planning and Sustainability Commission River Plan/South Reach Testimony 1900 SW 4th Avenue, Suite 7100 Portland, OR 97201

What happens next?

The Planning and Sustainability Commission will consider public comments on this proposal. Commissioners will then forward a recommendation to City Council for consideration and additional public review and comment.



Why am I receiving this notice?

You are receiving this notice because you have expressed interest in being notified of certain Bureau of Planning and Sustainability projects, you are on one of our advisory groups, or you are a member of a neighborhood or business association.

What is this project about?

This project is an update to the *Willamette Greenway Plan* (1987) for an area along the Willamette River generally south of the Ross Island Bridge to the Portland city limits and the Riverdale/Dunthorpe neighborhood of unincorporated Multnomah County. This 20-year plan includes a future vision, policies, objectives and recommendations, including: Comprehensive Plan policy and map amendments, Zoning Map and Zoning Code changes, and an action plan. The plan also contains Scenic Resources and Natural Resources protection plans to support plan direction.

How can I review this proposal?

The River Plan/South Reach Proposed Draft includes the following:

- Volume 1: Policies, Objectives and Recommendations
- Volume 2: Scenic Resources Protection Plan
- Volume 3: Natural Resources Protection Plan

These documents are available on the project website at <u>www.portland.gov/south-reach</u> Hard copies are available at our office at 1900 SW 4th Avenue, 7th Floor. Contact the bureau receptionist for a copy at 503-823-7700.

How can I comment on this proposal?

Testify at a Planning and Sustainability Commission hearing on February 25, 2020 at 5 p.m. at 1900 SW Fourth Avenue (SW 4th Avenue and Hall Street), Room 2500. Please call 503-823-7700 a week before the hearing for the specific scheduled time of this agenda item. Metered and pay parking is available in the vicinity. MAX, the Portland Streetcar and many buses serve this building; call Tri-Met at 503-238-7433 or go to their web site at http://www.trimet.org for routes and times.

Submit written testimony to the Planning and Sustainability Commission by Tuesday, February 25, 2020 at 5 p.m. Testimony must include your name and address.

Use the Map App:	Use U.S. Mail:
www.portland.gov/bps/riverplan/mapapp Click on the "Testify" button. Testifying in the Map App is as easy as sending an email.	Portland Planning and Sustainability Commission River Plan/South Reach Testimony 1900 SW 4th Avenue, Suite 7100 Portland, OR 97201

What happens next?

The Planning and Sustainability Commission will consider public comments on this proposal. Commissioners will then forward a recommendation to City Council for consideration and additional public review and comment.

The Bureau of Planning and Sustainability is committed to providing meaningful access. For accommodations, modifications, translation, interpretation or other services, please contact at 503-823-7700 or use the City's TTY at 503-823-6868, or Oregon Relay Service at 711. Traducción o interpretación Chuyển Ngữ hoặc Phién Dịch Письменный или устный перевод Traducere sau Interpretare 翻译或传译 الترجمة التحريرية او الشلبية Письмовий або усний переклад | 翻訳または通訳 | Turjumida ama Fasiraadda | ການແປພາສາ ຫຼື ການອະທິບາຍ 503-823-7700 vvvv.portlandoregon.gov/bps/71701 Bureau of Planning and Sustainability www.portlandoregon.gov/bps Innovation. Collaboration. Practical Solutions. U.S. POSTAGE >> PITNEY BOWES City of Portland, Oregon Bureau of Planning and Sustainability 1900 SW 4th Avenue, Suite 7100 ZIP 97204 \$ 000.383 Portland, Oregon 97201-5380 P514 囵 0001392854 JAN 13. 2020 **River Plan/South Reach RETURN SERVICE REQUESTED** TINKER HATFIELD 2330 NE THOMPSON PORTLAND OR 97212 FORWARD TIME EXP RIN TO SEND HATFIELD 2425 NE ALAMEDA ST PORTLAND OF 97212-1535 RETURN TO SENDER 100 KRANNER 26505838 **River Plan/South Reach** Portland Planning and Sustainability Commission Hearing February 25, 2020 at 5:00 p.m.* 1900 SW 4th Avenue, Second Floor, Room 2500 *Please call 503-823-7700 one week before the hearing for the scheduled time of this agenda item.

Why am I receiving this notice?

You are receiving this notice because you have expressed interest in being notified of certain Bureau of Planning and Sustainability projects, you are on one of our advisory groups, or you are a member of a neighborhood or business association.

What is this project about?

This project is an update to the *Willamette Greenway Plan* (1987) for an area along the Willamette River generally south of the Ross Island Bridge to the Portland city limits and the Riverdale/Dunthorpe neighborhood of unincorporated Multnomah County. This 20-year plan includes a future vision, policies, objectives and recommendations, including: Comprehensive Plan policy and map amendments, Zoning Map and Zoning Code changes, and an action plan. The plan also contains Scenic Resources and Natural Resources protection plans to support plan direction.

How can I review this proposal?

The River Plan/South Reach Proposed Draft includes the following:

- Volume 1: Policies, Objectives and Recommendations
- Volume 2: Scenic Resources Protection Plan
- Volume 3: Natural Resources Protection Plan

These documents are available on the project website at <u>www.portland.gov/south-reach</u> Hard copies are available at our office at 1900 SW 4th Avenue, 7th Floor. Contact the bureau receptionist for a copy at 503-823-7700.

How can I comment on this proposal?

Testify at a Planning and Sustainability Commission hearing on February 25, 2020 at 5 p.m. at 1900 SW Fourth Avenue (SW 4th Avenue and Hall Street), Room 2500. Please call 503-823-7700 a week before the hearing for the specific scheduled time of this agenda item. Metered and pay parking is available in the vicinity. MAX, the Portland Streetcar and many buses serve this building; call Tri-Met at 503-238-7433 or go to their web site at http://www.trimet.org for routes and times.

Submit written testimony to the Planning and Sustainability Commission by Tuesday, February 25, 2020 at 5 p.m. Testimony must include your name and address.

Use the Map App:	Use U.S. Mail:
www.portland.gov/bps/riverplan/mapapp Click on the "Testify" button. Testifying in the Map App is as easy as sending an email.	Portland Planning and Sustainability Commission River Plan/South Reach Testimony 1900 SW 4th Avenue, Suite 7100 Portland, OR 97201

What happens next?

The Planning and Sustainability Commission will consider public comments on this proposal. Commissioners will then forward a recommendation to City Council for consideration and additional public review and comment.

Traducción o interpretación الترجمة التحريرية أو الشفهية

Chuyển Ngữ hoặc Phién Dịch Письмовий або усний переклад 翻訳または通訳

翻译或传译 Turjumida ama Fasiraadda

Письменный или устный перевод

Traducere sau Interpretare ການແປພາສາ ທີ່ ການອະທິບາຍ

503-823-7700 | www.portlandoregon.gov/bps/71701

www.portlandoregon.gov/bps



Bureau of Planning and Sustainability Innovation. Collaboration. Practical Solutions.



City of Portland, Oregon Bureau of Planning and Sustainability 1900 SW 4th Avenue, Suite 7100 Portland, Oregon 97201-5380 P514

97204 0001392854 JAN 13 2020

POSTAGE >>> PITNEY BOWES

River Plan/South Reach

RETURN SERVICE REQUESTED

LINDA TRAN 8534 N CENTRAL ST PORTLAND OR 97203 NIXIE 971

Keturn to Sender Not at this address

RETURN TO SENDER TEMPTED - NOT KNOWN UNABLE TO FORWARD

ANK 日4 长民合时的后望7 29学堂的关系 0 BC: 97201538075 *1579-03734-16-22

1110 F UILIN - F 111 H F F F

River Plan/South Reach

Portland Planning and Sustainability Commission Hearing February 25, 2020 at 5:00 p.m.*

1900 SW 4th Avenue, Second Floor, Room 2500

*Please call 503-823-7700 one week before the hearing

for the scheduled time of this agenda item.

Why am I receiving this notice?

You are receiving this notice because you have expressed interest in being notified of certain Bureau of Planning and Sustainability projects, you are on one of our advisory groups, or you are a member of a neighborhood or business association.

What is this project about?

This project is an update to the *Willamette Greenway Plan* (1987) for an area along the Willamette River generally south of the Ross Island Bridge to the Portland city limits and the Riverdale/Dunthorpe neighborhood of unincorporated Multnomah County. This 20-year plan includes a future vision, policies, objectives and recommendations, including: Comprehensive Plan policy and map amendments, Zoning Map and Zoning Code changes, and an action plan. The plan also contains Scenic Resources and Natural Resources protection plans to support plan direction.

How can I review this proposal?

The River Plan/South Reach Proposed Draft includes the following:

- Volume 1: Policies, Objectives and Recommendations
- Volume 2: Scenic Resources Protection Plan
- Volume 3: Natural Resources Protection Plan

These documents are available on the project website at <u>www.portland.gov/south-reach</u> Hard copies are available at our office at 1900 SW 4th Avenue, 7th Floor. Contact the bureau receptionist for a copy at 503-823-7700.

How can I comment on this proposal?

Testify at a Planning and Sustainability Commission hearing on February 25, 2020 at 5 p.m. at 1900 SW Fourth Avenue (SW 4th Avenue and Hall Street), Room 2500. Please call 503-823-7700 a week before the hearing for the specific scheduled time of this agenda item. Metered and pay parking is available in the vicinity. MAX, the Portland Streetcar and many buses serve this building; call Tri-Met at 503-238-7433 or go to their web site at http://www.trimet.org for routes and times.

Submit written testimony to the Planning and Sustainability Commission by Tuesday, February 25, 2020 at 5 p.m. Testimony must include your name and address.

Use the Map App:	Use U.S. Mail:
<u>www.portland.gov/bps/riverplan/mapapp</u> Click on the "Testify" button. Testifying in the Map App is as easy as sending an email.	Portland Planning and Sustainability Commission River Plan/South Reach Testimony 1900 SW 4th Avenue, Suite 7100 Portland, OR 97201

What happens next?

The Planning and Sustainability Commission will consider public comments on this proposal. Commissioners will then forward a recommendation to City Council for consideration and additional public review and comment.

Traducción o interpretación الترجمة التحريرية أو الشفهية

Chuyển Ngữ hoặc Phiến Dịch Письмовий або усний переклад | 翻訳または通訳 | 503-823-7700 www.portlandoregon.gov/bps/71701

翻译或传译 Письменный или устный перевод Turjumida ama Fasiraadda

Traducere sau Interpretare ການແປພາສາ ຫຼື ການອະທິບາຍ

www.portlandoregon.gov/bps



Bureau of Planning and Sustainability Innovation. Collaboration. Practical Solutions.





City of Portland, Oregon Bureau of Planning and Sustainability 1900 SW 4th Avenue, Suite 7100 Portland, Oregon 97201-5380 P514



River Plan/South Reach

RETURN SERVICE REQUESTED

FREDERICK PALTRIDGE PO BOX 42594 PORTLAND OR 97242 NIXIE 971 DE 1260

0002/04/20

RETURN TO SENDER INSUFFICIENT ADDRESS UNABLE TO FORWARD

KRANNS728125380

TA

*1579-05464-04-28 BC: 97201538075

River Plan/South Reach

Portland Planning and Sustainability Commission Hearing February 25, 2020 at 5:00 p.m.* 1900 SW 4th Avenue, Second Floor, Room 2500

Why am I receiving this notice?

You are receiving this notice because you have expressed interest in being notified of certain Bureau of Planning and Sustainability projects, you are on one of our advisory groups, or you are a member of a neighborhood or business association.

What is this project about?

This project is an update to the *Willamette Greenway Plan* (1987) for an area along the Willamette River generally south of the Ross Island Bridge to the Portland city limits and the Riverdale/Dunthorpe neighborhood of unincorporated Multnomah County. This 20-year plan includes a future vision, policies, objectives and recommendations, including: Comprehensive Plan policy and map amendments, Zoning Map and Zoning Code changes, and an action plan. The plan also contains Scenic Resources and Natural Resources protection plans to support plan direction.

How can I review this proposal?

The River Plan/South Reach Proposed Draft includes the following:

- Volume 1: Policies, Objectives and Recommendations
- Volume 2: Scenic Resources Protection Plan
- Volume 3: Natural Resources Protection Plan

These documents are available on the project website at <u>www.portland.gov/south-reach</u> Hard copies are available at our office at 1900 SW 4th Avenue, 7th Floor. Contact the bureau receptionist for a copy at 503-823-7700.

How can I comment on this proposal?

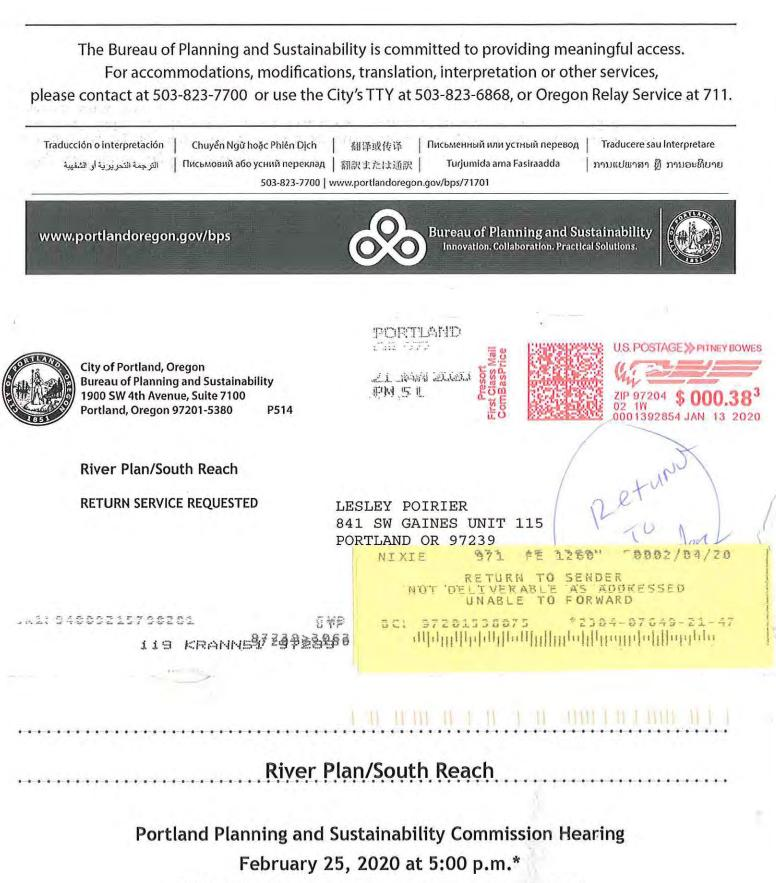
Testify at a Planning and Sustainability Commission hearing on February 25, 2020 at 5 p.m. at 1900 SW Fourth Avenue (SW 4th Avenue and Hall Street), Room 2500. Please call 503-823-7700 a week before the hearing for the specific scheduled time of this agenda item. Metered and pay parking is available in the vicinity. MAX, the Portland Streetcar and many buses serve this building; call Tri-Met at 503-238-7433 or go to their web site at http://www.trimet.org for routes and times.

Submit written testimony to the Planning and Sustainability Commission by Tuesday, February 25, 2020 at 5 p.m. Testimony must include your name and address.

Use the Map App:	Use U.S. Mail:
<u>www.portland.gov/bps/riverplan/mapapp</u> Click on the "Testify" button. Testifying in the Map App is as easy as sending an email.	Portland Planning and Sustainability Commission River Plan/South Reach Testimony 1900 SW 4th Avenue, Suite 7100 Portland, OR 97201

What happens next?

The Planning and Sustainability Commission will consider public comments on this proposal. Commissioners will then forward a recommendation to City Council for consideration and additional public review and comment.



1900 SW 4th Avenue, Second Floor, Room 2500

Why am I receiving this notice?

You are receiving this notice because you have expressed interest in being notified of certain Bureau of Planning and Sustainability projects, you are on one of our advisory groups, or you are a member of a neighborhood or business association.

What is this project about?

This project is an update to the *Willamette Greenway Plan* (1987) for an area along the Willamette River generally south of the Ross Island Bridge to the Portland city limits and the Riverdale/Dunthorpe neighborhood of unincorporated Multnomah County. This 20-year plan includes a future vision, policies, objectives and recommendations, including: Comprehensive Plan policy and map amendments, Zoning Map and Zoning Code changes, and an action plan. The plan also contains Scenic Resources and Natural Resources protection plans to support plan direction.

How can I review this proposal?

The River Plan/South Reach Proposed Draft includes the following:

- Volume 1: Policies, Objectives and Recommendations
- Volume 2: Scenic Resources Protection Plan
- Volume 3: Natural Resources Protection Plan

These documents are available on the project website at <u>www.portland.gov/south-reach</u> Hard copies are available at our office at 1900 SW 4th Avenue, 7th Floor. Contact the bureau receptionist for a copy at 503-823-7700.

How can I comment on this proposal?

Testify at a Planning and Sustainability Commission hearing on February 25, 2020 at 5 p.m. at 1900 SW Fourth Avenue (SW 4th Avenue and Hall Street), Room 2500. Please call 503-823-7700 a week before the hearing for the specific scheduled time of this agenda item. Metered and pay parking is available in the vicinity. MAX, the Portland Streetcar and many buses serve this building; call Tri-Met at 503-238-7433 or go to their web site at http://www.trimet.org for routes and times.

Submit written testimony to the Planning and Sustainability Commission by Tuesday, February 25, 2020 at 5 p.m. Testimony must include your name and address.

Use the Map App:	Use U.S. Mail:
<u>www.portland.gov/bps/riverplan/mapapp</u> Click on the "Testify" button. Testifying in the Map App is as easy as sending an email.	Portland Planning and Sustainability Commission River Plan/South Reach Testimony 1900 SW 4th Avenue, Suite 7100 Portland, OR 97201

What happens next?

The Planning and Sustainability Commission will consider public comments on this proposal. Commissioners will then forward a recommendation to City Council for consideration and additional public review and comment.

Traducción o Interpretación الترجمة التحريرية أو الشفيية
 Chuyển Ngữ hoặc Phiên Dịch
 翻译或传译

 Письмовий або усний переклад
 翻訳または通訳

翻译或传译 Письменный или устный перевод 限または通訳 Turjumida ama Fasiraadda

Traducere sau Interpretare

503-823-7700 | www.portlandoregon.gov/bps/71701

www.portlandoregon.gov/bps



Bureau of Planning and Sustainability Innovation. Collaboration. Practical Solutions.





City of Portland, Oregon Bureau of Planning and Sustainability 1900 SW 4th Avenue, Suite 7100 Portland, Oregon 97201-5380 P514 U.S. POSTAGE >> PITNEY BOWES U.S. POSTAGE >> PITNEY BOWES

River Plan/South Reach

RETURN SERVICE REQUESTED

KAT MALONEY 3833 SW BOND AVE APT 223 PORTLAND 97239 NIXIE 971 FE 1260 0002/04/20

BC: 97201538075

RETURN TO SENDER NOT DELIVERABLE AS ADDRESSED UNABLE TO FORWARD

*2929-84865-28-19

РИГ 119 КRANNS?⁷²3425399

River Plan/South Reach

Portland Planning and Sustainability Commission Hearing February 25, 2020 at 5:00 p.m.* 1900 SW 4th Avenue, Second Floor, Room 2500

Why am I receiving this notice?

You are receiving this notice because you have expressed interest in being notified of certain Bureau of Planning and Sustainability projects, you are on one of our advisory groups, or you are a member of a neighborhood or business association.

What is this project about?

This project is an update to the *Willamette Greenway Plan* (1987) for an area along the Willamette River generally south of the Ross Island Bridge to the Portland city limits and the Riverdale/Dunthorpe neighborhood of unincorporated Multnomah County. This 20-year plan includes a future vision, policies, objectives and recommendations, including: Comprehensive Plan policy and map amendments, Zoning Map and Zoning Code changes, and an action plan. The plan also contains Scenic Resources and Natural Resources protection plans to support plan direction.

How can I review this proposal?

The River Plan/South Reach Proposed Draft includes the following:

- Volume 1: Policies, Objectives and Recommendations
- Volume 2: Scenic Resources Protection Plan
- Volume 3: Natural Resources Protection Plan

These documents are available on the project website at <u>www.portland.gov/south-reach</u> Hard copies are available at our office at 1900 SW 4th Avenue, 7th Floor. Contact the bureau receptionist for a copy at 503-823-7700.

How can I comment on this proposal?

Testify at a Planning and Sustainability Commission hearing on February 25, 2020 at 5 p.m. at 1900 SW Fourth Avenue (SW 4th Avenue and Hall Street), Room 2500. Please call 503-823-7700 a week before the hearing for the specific scheduled time of this agenda item. Metered and pay parking is available in the vicinity. MAX, the Portland Streetcar and many buses serve this building; call Tri-Met at 503-238-7433 or go to their web site at http://www.trimet.org for routes and times.

Submit written testimony to the Planning and Sustainability Commission by Tuesday, February 25, 2020 at 5 p.m. Testimony must include your name and address.

Use the Map App:	Use U.S. Mail:
<u>www.portland.gov/bps/riverplan/mapapp</u> Click on the "Testify" button. Testifying in the Map App is as easy as sending an email.	Portland Planning and Sustainability Commission River Plan/South Reach Testimony 1900 SW 4th Avenue, Suite 7100 Portland, OR 97201

What happens next?

The Planning and Sustainability Commission will consider public comments on this proposal. Commissioners will then forward a recommendation to City Council for consideration and additional public review and comment.

Traducción o interpretación النرجمة التحريرية أو الشنهية

www.portlandoregon.gov/bps

Chuyển Ngữ hoặc Phiến Dịch 創译或传译 Письмовий або усний переклад | 額訳または通訳 |

Traducere sau Interpretare

503-823-7700 | www.portlandoregon.gov/bps/71701



Bureau of Planning and Sustainability Innovation, Collaboration, Practical Solutions.



City of Portland, Oregon Bureau of Planning and Sustainability 1900 SW 4th Avenue, Suite 7100 Portland, Oregon 97201-5380 P514



River Plan/South Reach

RETURN SERVICE REQUESTED

TJ TURNER 7540 NW ST HELENS RD PORTLAND OR 97210 NIXIE 971 4

IE 971 DE 1260 6002/04/20 RETURN TO SENDER NOT DELIVERABLE AS ADDRESSED UNABLE TO FORWARD

96 KRANNBZERSER

NTU TELEVILLE MULTICATION ALTERED

River Plan/South Reach

前项百

Portland Planning and Sustainability Commission Hearing February 25, 2020 at 5:00 p.m.* 1900 SW 4th Avenue, Second Floor, Room 2500

Why am I receiving this notice?

You are receiving this notice because you have expressed interest in being notified of certain Bureau of Planning and Sustainability projects, you are on one of our advisory groups, or you are a member of a neighborhood or business association.

What is this project about?

This project is an update to the *Willamette Greenway Plan* (1987) for an area along the Willamette River generally south of the Ross Island Bridge to the Portland city limits and the Riverdale/Dunthorpe neighborhood of unincorporated Multnomah County. This 20-year plan includes a future vision, policies, objectives and recommendations, including: Comprehensive Plan policy and map amendments, Zoning Map and Zoning Code changes, and an action plan. The plan also contains Scenic Resources and Natural Resources protection plans to support plan direction.

How can I review this proposal?

The River Plan/South Reach Proposed Draft includes the following:

- Volume 1: Policies, Objectives and Recommendations
- Volume 2: Scenic Resources Protection Plan
- Volume 3: Natural Resources Protection Plan

These documents are available on the project website at <u>www.portland.gov/south-reach</u> Hard copies are available at our office at 1900 SW 4th Avenue, 7th Floor. Contact the bureau receptionist for a copy at 503-823-7700.

How can I comment on this proposal?

Testify at a Planning and Sustainability Commission hearing on February 25, 2020 at 5 p.m. at 1900 SW Fourth Avenue (SW 4th Avenue and Hall Street), Room 2500. Please call 503-823-7700 a week before the hearing for the specific scheduled time of this agenda item. Metered and pay parking is available in the vicinity. MAX, the Portland Streetcar and many buses serve this building; call Tri-Met at 503-238-7433 or go to their web site at http://www.trimet.org for routes and times.

Submit written testimony to the Planning and Sustainability Commission by Tuesday, February 25, 2020 at 5 p.m. Testimony must include your name and address.

Use the Map App:	Use U.S. Mail:
www.portland.gov/bps/riverplan/mapapp Click on the "Testify" button. Testifying in the Map App is as easy as sending an email.	Portland Planning and Sustainability Commission River Plan/South Reach Testimony 1900 SW 4th Avenue, Suite 7100 Portland, OR 97201

What happens next?

The Planning and Sustainability Commission will consider public comments on this proposal. Commissioners will then forward a recommendation to City Council for consideration and additional public review and comment.

Traducción o interpretación | Chuyển Ngữ hoặc Phién Dịch | 翻译或传译 | П الارجىة التحريرية إن الشئيبة | Письмовий або усний переклад | 翻訳または通訳 |

译. Письменный или устный перевод 通訳 Turjumida ama Fasiraadda | Traducere sau Interpretare | ການແປພາສາ ຫຼື ການອະທິບາຍ



www.portlandoregon.gov/bps



Bureau of Planning and Sustainability Innovation. Collaboration. Practical Solutions.





City of Portland, Oregon Bureau of Planning and Sustainability 1900 SW 4th Avenue, Suite 7100 Portland, Oregon 97201-5380 P514

River Plan/South Reach

RETURN SERVICE REQUESTED

PORTLAND OR 972

存制 31

PETER CRIMM

417 SE 11TH AVE PORTLAND OR 97214

NTXTE

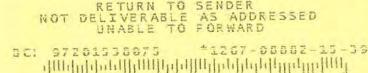




0002/05/20



日本 104 KRANN5第729723第88



HOW WE HE WEET LITE HE LO

1260

River Plan/South Reach

Portland Planning and Sustainability Commission Hearing February 25, 2020 at 5:00 p.m.* 1900 SW 4th Avenue, Second Floor, Room 2500

Why am I receiving this notice?

You are receiving this notice because you have expressed interest in being notified of certain Bureau of Plarning and Sustainability projects, you are on one of our advisory groups, or you are a member of a neighborhood or business association.

What is this project about?

This project is an update to the Willamette Greenway Plan (1987) for an area along the Willamette River generally south of the Ross Island Bridge to the Portland city limits and the Riverdale/Dunthorpe neighborhood of unincorporated Multnomah County. This 20-year plan includes a future vision, policies, objectives and recommendations, in cluding: Comprehensive Plan policy and map amendments, Zoning Map and Zoning Code changes, and an action plan _ The plan also contains Scenic Resources and Natural Resources protection plans to support plan direction.

How can I review this proposal?

The River Plan/South Reach Proposed Draft includes the following:

- Volume 1: Policies, Objectives and Recommendations
- Volume 2: Scenic Resources Protection Plan
- Volume 3: Natural Resources Protection Plan

These documents are available on the project website at <u>www.portland.gov/south-reach</u> Hard copies are a vailable at our office at 1900 SW 4th Avenue, 7th Floor. Contact the bureau receptionist for a copy at 503-823-7700.

How can I comment on this proposal?

Testify at a Planning and Sustainability Commission hearing on February 25, 2020 at 5 p.m. at 1900 SW Fo urth Avenue (SW 4th Avenue and Hall Street), Room 2500. Please call 503-823-7700 a week before the hearing for the specific scheduled time of this agenda item. Metered and pay parking is available in the vicinity. MAX, the Portland Streetcar and many buses serve this building; call Tri-Met at 503-238-7433 or go to their web site at <u>http://www.trimet.org</u> for routes and times.

Submit written testimony to the Planning and Sustainability Commission by Tuesday, February 25, 2020 at 5 p.m. Testimony must include your name and address.

Use the Map App:	Use U.S. Mail:
<u>www.portland.gov/bps/riverplan/mapapp</u> Click on the "Testify" button. Testifying in the Map App is as easy as sending an email.	Portland Planning and Sustainability Commission River Plan/South Reach Testimony 1900 SW 4th Avenue, Suite 7100 Portland, OR 97201

What happens next?

The Planning and Sustainability Commission will consider public comments on this proposal. Commissioners will then forward a recommendation to City Council for consideration and additional public review and comment.

Traducción o interpretación الترجمة التحريرية أو الشفيية

Chuyển Ngữ hoặc Phiến Dịch Письмовий або усний переклад | 翻訳または通訳 |

翻译或传译 Письменный или устный перевод

Traducere sau Interpretare ການແປພາສາ ຫຼື ການອະທິບາຍ

503-823-7700 | www.portlandoregon.gov/bps/71701

Turjumida ama Fasiraadda

www.portlandoregon.gov/bps





City of Portland, Oregon **Bureau of Planning and Sustainability** 1900 SW 4th Avenue, Suite 7100 Portland, Oregon 97201-5380 P514



Bureau of Planning and Sustainability

Innovation. Collaboration. Practical Solutions.



8882/85/28

River Plan/South Reach

RETURN SERVICE REQUESTED

ADAM ALABARCA 812 NW 23RD UNIT B PORTLAND OR 97210 NIXIE 971

NEC T: 34020512120555 96 长民众时的5章7章季青章章章章

RETURN TO SENDER IVERABLE AS ADDRESSED NABLE TO FORWARD NOT DEL FORWARD UNABLE

FE 1250

1579-00971-28-17 BC: 97201538075 11111111

I FILININ T 111111

River Plan/South Reach

Portland Planning and Sustainability Commission Hearing

February 25, 2020 at 5:00 p.m.*

1900 SW 4th Avenue, Second F'

*Please call 503-823-7700

for the scheduler

n the hearing

.oom 2500

Why am I receiving this notice?

You are receiving this notice because you have expressed interest in being notified of certain Bureau of Planning and Sustainability projects, you are on one of our advisory groups, or you are a member of a neighborhood or business association.

What is this project about?

This project is an update to the *Willamette Greenway Plan* (1987) for an area along the Willamette River generally south of the Ross Island Bridge to the Portland city limits and the Riverdale/Dunthorpe neighborhood of unincorporated Multnomah County. This 20-year plan includes a future vision, policies, objectives and recommendations, including: Comprehensive Plan policy and map amendments, Zoning Map and Zoning Code changes, and an action plan. The plan also contains Scenic Resources and Natural Resources protection plans to support plan direction.

How can I review this proposal?

The River Plan/South Reach Proposed Draft includes the following:

- Volume 1: Policies, Objectives and Recommendations
- Volume 2: Scenic Resources Protection Plan
- Volume 3: Natural Resources Protection Plan

These documents are available on the project website at <u>www.portland.gov/south-reach</u> Hard copies are available at our office at 1900 SW 4th Avenue, 7th Floor. Contact the bureau receptionist for a copy at 503-823-7700.

How can I comment on this proposal?

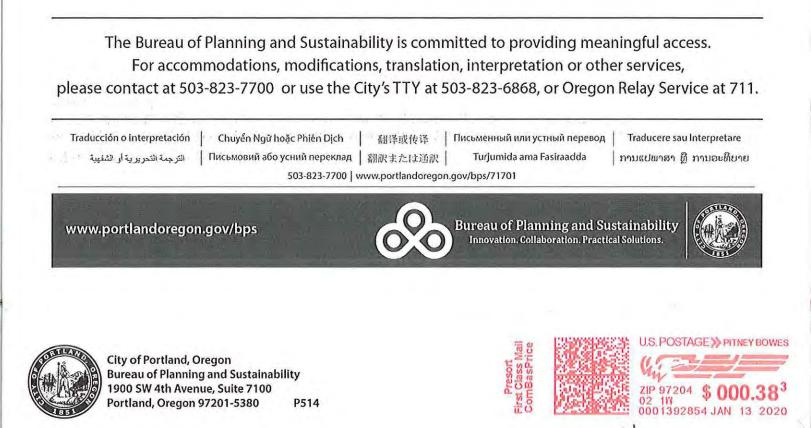
Testify at a Planning and Sustainability Commission hearing on February 25, 2020 at 5 p.m. at 1900 SW Fourth Avenue (SW 4th Avenue and Hall Street), Room 2500. Please call 503-823-7700 a week before the hearing for the specific scheduled time of this agenda item. Metered and pay parking is available in the vicinity. MAX, the Portland Streetcar and many buses serve this building; call Tri-Met at 503-238-7433 or go to their web site at http://www.trimet.org for routes and times.

Submit written testimony to the Planning and Sustainability Commission by Tuesday, February 25, 2020 at 5 p.m. Testimony must include your name and address.

Use the Map App:	Use U.S. Mail:
<u>www.portland.gov/bps/riverplan/mapapp</u> Click on the "Testify" button. Testifying in the Map App is as easy as sending an email.	Portland Planning and Sustainability Commission River Plan/South Reach Testimony 1900 SW 4th Avenue, Suite 7100 Portland, OR 97201

What happens next?

The Planning and Sustainability Commission will consider public comments on this proposal. Commissioners will then forward a recommendation to City Council for consideration and additional public review and comment.



River Plan/South Reach

RETURN SERVICE REQUESTED

HERB CRANE 790 SE WEBBER UNIT 209 PORTLAND OR 97202

NOT DEL

SORT IN MANUAL

e the e

SENDER

NO

A5 ADDR FORWARD

ADDRESSED

AUTOMATION

FWD 日2 KRANN感信马鲁家家等马马

NIXIE 97215 02/05/2020

VERABLE

TG

TO

ONLY

56998999955

RETURN

UNABLE

BC:

River Plan/South Reach

Portland Planning and Sustainability Commission Hearing February 25, 2020 at 5:00 p.m.* 1900 SW 4th Avenue, Second Floor, Room 2500

*Please call 503-823-7700 one week before the hearing

Why am I receiving this notice?

You are receiving this notice because you have expressed interest in being notified of certain Bureau of Planning and Sustainability projects, you are on one of our advisory groups, or you are a member of a neighborhood or business association.

What is this project about?

This project is an update to the *Willamette Greenway Plan* (1987) for an area along the Willamette River generally south of the Ross Island Bridge to the Portland city limits and the Riverdale/Dunthorpe neighborhood of unincorporated Multnomah County. This 20-year plan includes a future vision, policies, objectives and recommendations, including: Comprehensive Plan policy and map amendments, Zoning Map and Zoning Code changes, and an action plan. The plan also contains Scenic Resources and Natural Resources protection plans to support plan direction.

How can I review this proposal?

The River Plan/South Reach Proposed Draft includes the following:

- Volume 1: Policies, Objectives and Recommendations
- Volume 2: Scenic Resources Protection Plan
- Volume 3: Natural Resources Protection Plan

These documents are available on the project website at <u>www.portland.gov/south-reach</u> Hard copies are available at our office at 1900 SW 4th Avenue, 7th Floor. Contact the bureau receptionist for a copy at 503-823-7700.

How can I comment on this proposal?

Testify at a Planning and Sustainability Commission hearing on February 25, 2020 at 5 p.m. at 1900 SW Fourth Avenue (SW 4th Avenue and Hall Street), Room 2500. Please call 503-823-7700 a week before the hearing for the specific scheduled time of this agenda item. Metered and pay parking is available in the vicinity. MAX, the Portland Streetcar and many buses serve this building; call Tri-Met at 503-238-7433 or go to their web site at <u>http://www.trimet.org</u> for routes and times.

Submit written testimony to the Planning and Sustainability Commission by Tuesday, February 25, 2020 at 5 p.m. Testimony must include your name and address.

Use the Map App:	Use U.S. Mail:
<u>www.portland.gov/bps/riverplan/mapapp</u> Click on the "Testify" button. Testifying in the Map App is as easy as sending an email.	Portland Planning and Sustainability Commission River Plan/South Reach Testimony 1900 SW 4th Avenue, Suite 7100 Portland, OR 97201

What happens next?

The Planning and Sustainability Commission will consider public comments on this proposal. Commissioners will then forward a recommendation to City Council for consideration and additional public review and comment.

Traducción o interpretación الترجمة التحريرية أو الشفيية

www.portlandoregon.gov/bps

Chuyển Ngữ hoặc Phiến Dịch Письмовий або усний переклад | 翻訳または通訳 |

翻译或传译 Письменный или устный перевод Turjumida ama Fasiraadda

Traducere sau Interpretare ການແປພາສາ ຫຼື ການອະທິບາຍ

503-823-7700 | www.portlandoregon.gov/bps/71701



Bureau of Planning and Sustainability Innovation. Collaboration. Practical Solutions.





City of Portland, Oregon **Bureau of Planning and Sustainability** 1900 SW 4th Avenue, Suite 7100 Portland, Oregon 97201-5380 P514



River Plan/South Reach

RETURN SERVICE REQUESTED

DONNA SCHLITT 3570 SW RIVER PKWY UNIT 2203 PORTLAND OR 97239 RETURN TO SENDER SCHLITT TEMPORARELY AWAY URN TO SENUC GC: 37201558075 UTF 119 KRANNS⁷⁷⁹729725380

1 1 1 111 11111111 1 11 1 11 11 11

River Plan/South Reach

Portland Planning and Sustainability Commission Hearing February 25, 2020 at 5:00 p.m.* 1900 SW 4th Avenue, Second Floor, Room 2500

Why am I receiving this notice?

You are receiving this notice because you have expressed interest in being notified of certain Bureau of Planning and Sustainability projects, you are on one of our advisory groups, or you are a member of a neighborhood or business association.

What is this project about?

This project is an update to the *Willamette Greenway Plan* (1987) for an area along the Willamette River generally south of the Ross Island Bridge to the Portland city limits and the Riverdale/Dunthorpe neighborhood of unincorporated Multnomah County. This 20-year plan includes a future vision, policies, objectives and recommendations, including: Comprehensive Plan policy and map amendments, Zoning Map and Zoning Code changes, and an action plan. The plan also contains Scenic Resources and Natural Resources protection plans to support plan direction.

How can I review this proposal?

The River Plan/South Reach Proposed Draft includes the following:

- Volume 1: Policies, Objectives and Recommendations
- Volume 2: Scenic Resources Protection Plan
- Volume 3: Natural Resources Protection Plan

These documents are available on the project website at <u>www.portland.gov/south-reach</u> Hard copies are available at our office at 1900 SW 4th Avenue, 7th Floor. Contact the bureau receptionist for a copy at 503-823-7700.

How can I comment on this proposal?

Testify at a Planning and Sustainability Commission hearing on February 25, 2020 at 5 p.m. at 1900 SW Fourth Avenue (SW 4th Avenue and Hall Street), Room 2500. Please call 503-823-7700 a week before the hearing for the specific scheduled time of this agenda item. Metered and pay parking is available in the vicinity. MAX, the Portland Streetcar and many buses serve this building; call Tri-Met at 503-238-7433 or go to their web site at http://www.trimet.org for routes and times.

Submit written testimony to the Planning and Sustainability Commission by Tuesday, February 25, 2020 at 5 p.m. Testimony must include your name and address.

Use the Map App:	Use U.S. Mail:
<u>www.portland.gov/bps/riverplan/mapapp</u> Click on the "Testify" button. Testifying in the Map App is as easy as sending an email.	Portland Planning and Sustainability Commission River Plan/South Reach Testimony 1900 SW 4th Avenue, Suite 7100 Portland, OR 97201

What happens next?

The Planning and Sustainability Commission will consider public comments on this proposal. Commissioners will then forward a recommendation to City Council for consideration and additional public review and comment.

Traducción o interpretación الترجمة التحريرية أو الشفيية

Chuyển Ngữ hoặc Phién Dịch Письмовий або усний переклад 翻訳または通訳 503-823-7700 | www.portlandoregon.gov/bps/71701

Письменный или устный перевод 翻译或传译

Turjumida ama Fasiraadda

Traducere sau Interpretare ການແປພາສາ ທີ່ ການອະທິບາຍ

www.portlandoregon.gov/bps



Bureau of Planning and Sustainability Innovation. Collaboration. Practical Solutions.





City of Portland, Oregon **Bureau of Planning and Sustainability** 1900 SW 4th Avenue, Suite 7100 Portland, Oregon 97201-5380 P514

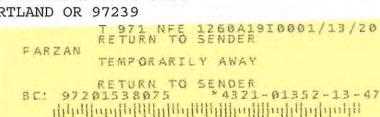


River Plan/South Reach

RETURN SERVICE REQUESTED

JIM FARZAN 836 SW CURRY UNIT 1008 PORTLAND OR 97239

119 KRANNE# 29723930



River Plan/South Reach

Portland Planning and Sustainability Commission Hearing February 25, 2020 at 5:00 p.m.* 1900 SW 4th Avenue, Second Floor, Room 2500

*Please call 503-823-7700 one week before the hearing

Why am I receiving this notice?

You are receiving this notice because you have expressed interest in being notified of certain Bureau of Planning and Sustainability projects, you are on one of our advisory groups, or you are a member of a neighborhood or business association.

What is this project about?

This project is an update to the *Willamette Greenway Plan* (1987) for an area along the Willamette River generally south of the Ross Island Bridge to the Portland city limits and the Riverdale/Dunthorpe neighborhood of unincorporated Multnomah County. This 20-year plan includes a future vision, policies, objectives and recommendations, including: Comprehensive Plan policy and map amendments, Zoning Map and Zoning Code changes, and an action plan. The plan also contains Scenic Resources and Natural Resources protection plans to support plan direction.

How can I review this proposal?

The River Plan/South Reach Proposed Draft includes the following:

- Volume 1: Policies, Objectives and Recommendations
- Volume 2: Scenic Resources Protection Plan
- Volume 3: Natural Resources Protection Plan

These documents are available on the project website at <u>www.portland.gov/south-reach</u> Hard copies are available at our office at 1900 SW 4th Avenue, 7th Floor. Contact the bureau receptionist for a copy at 503-823-7700.

How can I comment on this proposal?

Testify at a Planning and Sustainability Commission hearing on February 25, 2020 at 5 p.m. at 1900 SW Fourth Avenue (SW 4th Avenue and Hall Street), Room 2500. Please call 503-823-7700 a week before the hearing for the specific scheduled time of this agenda item. Metered and pay parking is available in the vicinity. MAX, the Portland Streetcar and many buses serve this building; call Tri-Met at 503-238-7433 or go to their web site at <u>http://www.trimet.org</u> for routes and times.

Submit written testimony to the Planning and Sustainability Commission by Tuesday, February 25, 2020 at 5 p.m. Testimony must include your name and address.

Use the Map App:	Use U.S. Mail:
<u>www.portland.gov/bps/riverplan/mapapp</u> Click on the "Testify" button. Testifying in the Map App is as easy as sending an email.	Portland Planning and Sustainability Commission River Plan/South Reach Testimony 1900 SW 4th Avenue, Suite 7100 Portland, OR 97201

What happens next?

The Planning and Sustainability Commission will consider public comments on this proposal. Commissioners will then forward a recommendation to City Council for consideration and additional public review and comment.

Письменный или устный перевод Traducere sau Interpretare Traducción o interpretación Chuyển Ngữ hoặc Phién Dịch 翻译或传译 Письмовий або усний переклад | 翻訳または通訳 | Turjumida ama Fasiraadda ການແປພາສາ ທີ່ ການອະທິບາຍ الترجمة التحريرية أو الشفيية 503-823-7700 | www.portlandoregon.gov/bps/71701 **Bureau of Planning and Sustainability** www.portlandoregon.gov/bps Innovation. Collaboration. Practical Solutions. U.S. POSTAGE >> PITNEY BOWES City of Portland, Oregon Bureau of Planning and Sustainability 1900 SW 4th Avenue, Suite 7100 97204 02 1W 0001392854 JAN 13 2020 P514 Portland, Oregon 97201-5380 **River Plan/South Reach RETURN SERVICE REQUESTED** JERRYL WARD 7409 SW FULTON PARK BLVD PORTLAND OR 97219 T 971 NFE 1260C1910001/13/20 RETURN TO SENDER WARD TEMPORARILY AWAY RETURN TO SENDER BC: 97201538075 *4321-0137 114 KRANN增了295%2390 **River Plan/South Reach** Portland Planning and Sustainability Commission Hearing February 25, 2020 at 5:00 p.m.* 1900 SW 4th Avenue, Second Floor, Room 2500 *Please call 503-823-7700 one week before the hearing

Why am I receiving this notice?

You are receiving this notice because you have expressed interest in being notified of certain Bureau of Planning and Sustainability projects, you are on one of our advisory groups, or you are a member of a neighborhood or business association.

What is this project about?

This project is an update to the *Willamette Greenway Plan* (1987) for an area along the Willamette River generally south of the Ross Island Bridge to the Portland city limits and the Riverdale/Dunthorpe neighborhood of unincorporated Multnomah County. This 20-year plan includes a future vision, policies, objectives and recommendations, including: Comprehensive Plan policy and map amendments, Zoning Map and Zoning Code changes, and an action plan. The plan also contains Scenic Resources and Natural Resources protection plans to support plan direction.

How can I review this proposal?

The River Plan/South Reach Proposed Draft includes the following:

- Volume 1: Policies, Objectives and Recommendations
- Volume 2: Scenic Resources Protection Plan
- Volume 3: Natural Resources Protection Plan

These documents are available on the project website at www.portland.gov/south-reach Hard copies are available at our office at 1900 SW 4th Avenue, 7th Floor. Contact the bureau receptionist for a copy at 503-823-7700.

How can I comment on this proposal?

Testify at a Planning and Sustainability Commission hearing on February 25, 2020 at 5 p.m. at 1900 SW Fourth Avenue (SW 4th Avenue and Hall Street), Room 2500. Please call 503-823-7700 a week before the hearing for the specific scheduled time of this agenda item. Metered and pay parking is available in the vicinity. MAX, the Portland Streetcar and many buses serve this building; call Tri-Met at 503-238-7433 or go to their web site at http://www.trimet.org for routes and times.

Submit written testimony to the Planning and Sustainability Commission by Tuesday, February 25, 2020 at 5 p.m. Testimony must include your name and address.

Use the Map App:	Use U.S. Mail:
www.portland.gov/bps/riverplan/mapapp Click on the "Testify" button. Testifying in the Map App is as easy as sending an email.	Portland Planning and Sustainability Commission River Plan/South Reach Testimony 1900 SW 4th Avenue, Suite 7100 Portland, OR 97201

What happens next?

The Planning and Sustainability Commission will consider public comments on this proposal. Commissioners will then forward a recommendation to City Council for consideration and additional public review and comment.

Traducción o Interpretación الترجمة التحريرية أو الشفيية

Chuyển Ngữ hoặc Phién Dịch Письмовий або усний переклад | 翻訳または通訳 |

翻译或传译 Письменный или устный перевод 503-823-7700 www.portlandoregon.gov/bps/71701

Turjumida ama Fasiraadda

Traducere sau Interpretare ການແປພາສາ ຫຼື ການອະທິບາຍ

* 4321-01368-13-47

Bureau of Planning and Sustainability www.portlandoregon.gov/bps Innovation. Collaboration. Practical Solutions. U.S. POSTAGE >> PITNEY BOWES City of Portland, Oregon **Bureau of Planning and Sustainability** 1900 SW 4th Avenue, Suite 7100 ZIP 97204 Portland, Oregon 97201-5380 P514 0001392854 JAN 13 2020

River Plan/South Reach

RETURN SERVICE REQUESTED

NANCY WARD 7409 SW FULTON PARK BLVD PORTLAND OR 97219 T 971 NFE 1260C1910001/13/20 RETURN TO SENDER

114 KRANNS 29729380

TEMPORARILY AWAY

RETURN TO SENDER BC: 97201538075 *4321

River Plan/South Reach

WARD

Portland Planning and Sustainability Commission Hearing February 25, 2020 at 5:00 p.m.* 1900 SW 4th Avenue, Second Floor, Room 2500

*Please call 503-823-7700 one week before the hearing

Why am I receiving this notice?

You are receiving this notice because you have expressed interest in being notified of certain Bureau of Planning and Sustainability projects, you are on one of our advisory groups, or you are a member of a neighborhood or business association.

What is this project about?

This project is an update to the *Willamette Greenway Plan* (1987) for an area along the Willamette River generally south of the Ross Island Bridge to the Portland city limits and the Riverdale/Dunthorpe neighborhood of unincorporated Multnomah County. This 20-year plan includes a future vision, policies, objectives and recommendations, including: Comprehensive Plan policy and map amendments, Zoning Map and Zoning Code changes, and an action plan. The plan also contains Scenic Resources and Natural Resources protection plans to support plan direction.

How can I review this proposal?

The River Plan/South Reach Proposed Draft includes the following:

- Volume 1: Policies, Objectives and Recommendations
- Volume 2: Scenic Resources Protection Plan
- Volume 3: Natural Resources Protection Plan

These documents are available on the project website at <u>www.portland.gov/south-reach</u> Hard copies are available at our office at 1900 SW 4th Avenue, 7th Floor. Contact the bureau receptionist for a copy at 503-823-7700.

How can I comment on this proposal?

Testify at a Planning and Sustainability Commission hearing on February 25, 2020 at 5 p.m. at 1900 SW Fourth Avenue (SW 4th Avenue and Hall Street), Room 2500. Please call 503-823-7700 a week before the hearing for the specific scheduled time of this agenda item. Metered and pay parking is available in the vicinity. MAX, the Portland Streetcar and many buses serve this building; call Tri-Met at 503-238-7433 or go to their web site at <u>http://www.trimet.org</u> for routes and times.

Submit written testimony to the Planning and Sustainability Commission by Tuesday, February 25, 2020 at 5 p.m. Testimony must include your name and address.

Use the Map App:	Use U.S. Mail:
<u>www.portland.gov/bps/riverplan/mapapp</u> Click on the "Testify" button. Testifying in the Map App is as easy as sending an email.	Portland Planning and Sustainability Commission River Plan/South Reach Testimony 1900 SW 4th Avenue, Suite 7100 Portland, OR 97201

What happens next?

The Planning and Sustainability Commission will consider public comments on this proposal. Commissioners will then forward a recommendation to City Council for consideration and additional public review and comment.

Traducción o interpretación الترجمة التحريرية أو الشفيية Chuyển Ngữ hoặc Phiến Dịch | 翻译或传译 Письмовий або усний переклад | 翻訳または通訳 |

翻译或传译 Письменный или устный перевод 訳または通訳 TurJumida ama Fasiraadda

еревод | Traducere sau Interpretare dda | ทาบแปยาสา ฏิ ทาบอะทียาย

503-823-7700 | www.portlandoregon.gov/bps/71701

www.portlandoregon.gov/bps



Bureau of Planning and Sustainability Innovation. Collaboration. Practical Solutions.





City of Portland, Oregon Bureau of Planning and Sustainability 1900 SW 4th Avenue, Suite 7100 Portland, Oregon 97201-5380 P514

River Plan/South Reach

RETURN SERVICE REQUESTED

HEATHER KALOWSKY 1931 SE PERSHING ST PORTLAND OR 97202

KMBFN388972029



SE PERSHING ST AND OR 97202 NIXIE 97215 01/26/2020 RETURN TO SENDER NOT DELIVERABLE AS ADDRES UNABLE TO FORWARD

River Plan/South Reach

Portland Planning and Sustainability Commission Hearing February 25, 2020 at 5:00 p.m.* 1900 SW 4th Avenue, Second Floor, Room 2500

Why am I receiving this notice?

You are receiving this notice because you have expressed interest in being notified of certain Bureau of Planning and Sustainability projects, you are on one of our advisory groups, or you are a member of a neighborhood or business association.

What is this project about?

This project is an update to the *Willamette Greenway Plan* (1987) for an area along the Willamette River generally south of the Ross Island Bridge to the Portland city limits and the Riverdale/Dunthorpe neighborhood of unincorporated Multnomah County. This 20-year plan includes a future vision, policies, objectives and recommendations, including: Comprehensive Plan policy and map amendments, Zoning Map and Zoning Code changes, and an action plan. The plan also contains Scenic Resources and Natural Resources protection plans to support plan direction.

How can I review this proposal?

The River Plan/South Reach Proposed Draft includes the following:

- Volume 1: Policies, Objectives and Recommendations
- Volume 2: Scenic Resources Protection Plan
- Volume 3: Natural Resources Protection Plan

These documents are available on the project website at <u>www.portland.gov/south-reach</u> Hard copies are available at our office at 1900 SW 4th Avenue, 7th Floor. Contact the bureau receptionist for a copy at 503-823-7700.

How can I comment on this proposal?

Testify at a Planning and Sustainability Commission hearing on February 25, 2020 at 5 p.m. at 1900 SW Fourth Avenue (SW 4th Avenue and Hall Street), Room 2500. Please call 503-823-7700 a week before the hearing for the specific scheduled time of this agenda item. Metered and pay parking is available in the vicinity. MAX, the Portland Streetcar and many buses serve this building; call Tri-Met at 503-238-7433 or go to their web site at http://www.trimet.org for routes and times.

Submit written testimony to the Planning and Sustainability Commission by Tuesday, February 25, 2020 at 5 p.m. Testimony must include your name and address.

Use the Map App:	Use U.S. Mail:
<u>www.portland.gov/bps/riverplan/mapapp</u> Click on the "Testify" button. Testifying in the Map App is as easy as sending an email.	Portland Planning and Sustainability Commission River Plan/South Reach Testimony 1900 SW 4th Avenue, Suite 7100 Portland, OR 97201

What happens next?

The Planning and Sustainability Commission will consider public comments on this proposal. Commissioners will then forward a recommendation to City Council for consideration and additional public review and comment.

Traducción o interpretación الترجمة التحريرية أو الشفيبة

Chuyển Ngữ hoặc Phién Dịch Письмовий або усний переклад 翻訳または通訳

Письменный или устный перевод 翻译或传译 503-823-7700 www.portlandoregon.gov/bps/71701

Turjumida ama Fasiraadda

Traducere sau Interpretare ການແປພາສາ ຫຼື ການອະທິບາຍ

Bureau of Planning and Sustainability www.portlandoregon.gov/bps Innovation. Collaboration. Practical Solutions. U.S. POSTAGE >> PITNEY BOWES City of Portland, Oregon **Bureau of Planning and Sustainability** 1900 SW 4th Avenue, Suite 7100 ZIP 97204 Portland, Oregon 97201-5380 P514 0001392854 JAN **River Plan/South Reach RETURN SERVICE REQUESTED** DUNCAN BARUCH 4502 SW PASADENA PORTLAND OR 97219 NIXIE 0001/27/20 TO SENDER NOT KN TED KNOWN TÓ FORWARD -00720-27-24 ANK RET 97201538075 114 KRANN59729721380

River Plan/South Reach

Portland Planning and Sustainability Commission Hearing February 25, 2020 at 5:00 p.m.* 1900 SW 4th Avenue, Second Floor, Room 2500

Why am I receiving this notice?

You are receiving this notice because you have expressed interest in being notified of certain Bureau of Planning and Sustainability projects, you are on one of our advisory groups, or you are a member of a neighborhood or business association.

What is this project about?

This project is an update to the *Willamette Greenway Plan* (1987) for an area along the Willamette River generally south of the Ross Island Bridge to the Portland city limits and the Riverdale/Dunthorpe neighborhood of unincorporated Multnomah County. This 20-year plan includes a future vision, policies, objectives and recommendations, including: Comprehensive Plan policy and map amendments, Zoning Map and Zoning Code changes, and an action plan. The plan also contains Scenic Resources and Natural Resources protection plans to support plan direction.

How can I review this proposal?

The River Plan/South Reach Proposed Draft includes the following:

- Volume 1: Policies, Objectives and Recommendations
- Volume 2: Scenic Resources Protection Plan
- Volume 3: Natural Resources Protection Plan

These documents are available on the project website at <u>www.portland.gov/south-reach</u> Hard copies are available at our office at 1900 SW 4th Avenue, 7th Floor. Contact the bureau receptionist for a copy at 503-823-7700.

How can I comment on this proposal?

Testify at a Planning and Sustainability Commission hearing on February 25, 2020 at 5 p.m. at 1900 SW Fourth Avenue (SW 4th Avenue and Hall Street), Room 2500. Please call 503-823-7700 a week before the hearing for the specific scheduled time of this agenda item. Metered and pay parking is available in the vicinity. MAX, the Portland Streetcar and many buses serve this building; call Tri-Met at 503-238-7433 or go to their web site at http://www.trimet.org for routes and times.

Submit written testimony to the Planning and Sustainability Commission by Tuesday, February 25, 2020 at 5 p.m. Testimony must include your name and address.

Use the Map App:	Use U.S. Mail:
<u>www.portland.gov/bps/riverplan/mapapp</u> Click on the "Testify" button. Testifying in the Map App is as easy as sending an email.	Portland Planning and Sustainability Commission River Plan/South Reach Testimony 1900 SW 4th Avenue, Suite 7100 Portland, OR 97201

What happens next?

The Planning and Sustainability Commission will consider public comments on this proposal. Commissioners will then forward a recommendation to City Council for consideration and additional public review and comment.

Traducción o interpretación الترجمة التحريرية أو الشفيية

Chuyển Ngữ hoặc Phiến Dịch Письмовий або усний переклад 翻訳または通訳

Письменный или устный перевод 翻译或传译

Turjumida ama Fasiraadda

Traducere sau Interpretare ການແປພາສາ ຫຼື ການອະທິບາຍ



River Plan/South Reach

Portland Planning and Sustainability Commission Hearing February 25, 2020 at 5:00 p.m.* 1900 SW 4th Avenue, Second Floor, Room 2500

Why am I receiving this notice?

You are receiving this notice because you have expressed interest in being notified of certain Bureau of Planning and Sustainability projects, you are on one of our advisory groups, or you are a member of a neighborhood or business association.

What is this project about?

This project is an update to the *Willamette Greenway Plan* (1987) for an area along the Willamette River generally south of the Ross Island Bridge to the Portland city limits and the Riverdale/Dunthorpe neighborhood of unincorporated Multnomah County. This 20-year plan includes a future vision, policies, objectives and recommendations, including: Comprehensive Plan policy and map amendments, Zoning Map and Zoning Code changes, and an action plan. The plan also contains Scenic Resources and Natural Resources protection plans to support plan direction.

How can I review this proposal?

The River Plan/South Reach Proposed Draft includes the following:

- Volume 1: Policies, Objectives and Recommendations
- Volume 2: Scenic Resources Protection Plan
- Volume 3: Natural Resources Protection Plan

These documents are available on the project website at <u>www.portland.gov/south-reach</u> Hard copies are available at our office at 1900 SW 4th Avenue, 7th Floor. Contact the bureau receptionist for a copy at 503-823-7700.

How can I comment on this proposal?

Testify at a Planning and Sustainability Commission hearing on February 25, 2020 at 5 p.m. at 1900 SW Fourth Avenue (SW 4th Avenue and Hall Street), Room 2500. Please call 503-823-7700 a week before the hearing for the specific scheduled time of this agenda item. Metered and pay parking is available in the vicinity. MAX, the Portland Streetcar and many buses serve this building; call Tri-Met at 503-238-7433 or go to their web site at http://www.trimet.org for routes and times.

Submit written testimony to the Planning and Sustainability Commission by Tuesday, February 25, 2020 at 5 p.m. Testimony must include your name and address.

Use the Map App:	Use U.S. Mail:
<u>www.portland.gov/bps/riverplan/mapapp</u> Click on the "Testify" button. Testifying in the Map App is as easy as sending an email.	Portland Planning and Sustainability Commission River Plan/South Reach Testimony 1900 SW 4th Avenue, Suite 7100 Portland, OR 97201

What happens next?

The Planning and Sustainability Commission will consider public comments on this proposal. Commissioners will then forward a recommendation to City Council for consideration and additional public review and comment.

Traducción o interpretación | Chuyển Ngữ hoặc Phién Dịch | 翻译或传译 | Письмен Письмовий або усний переклад | 翻訳または通訳 | Тиґј

Письменный или устный перевод Turjumida ama Fasiraadda ่ Traducere sau Interpretare ภามแปพาສາ ฏิ ภามอะทิบาย

503-823-7700 | www.portlandoregon.gov/bps/71701

www.portlandoregon.gov/bps



Bureau of Planning and Sustainability Innovation. Collaboration. Practical <u>Solutions.</u>



U.S. POSTAGE >>> PITNEY BOWES

0001392854 JAN 13 2020

ZIP 97204



City of Portland, Oregon Bureau of Planning and Sustainability 1900 SW 4th Avenue, Suite 7100 Portland, Oregon 97201-5380 P514

River Plan/South Reach

RETURN SERVICE REQUESTED

MIKE SALVO 7425 N PORTSMOUTH AVE PORTLAND OR 97203-4242 NIXIE 971 FE

0001/29/20

^{山山}: 932601001001009500 ^{山山}: 93260100100100550 自身 KRANNS 2015 RETURN TO SENDER NOT DELIVERABLE AS ADDRESSED UNABLE TO FORWARD 3C: 97201538075 *2929-05223-20-23

BC: 97201538075 *2929-05223-20-23

1260

River Plan/South Reach

Portland Planning and Sustainability Commission Hearing February 25, 2020 at 5:00 p.m.*

1900 SW 4th Avenue, Second Floor, Room 2500

*Please call 503-823-7700 one week before the hearing

Why am I receiving this notice?

You are receiving this notice because you have expressed interest in being notified of certain Bureau of Planning and Sustainability projects, you are on one of our advisory groups, or you are a member of a neighborhood or business association.

What is this project about?

This project is an update to the *Willamette Greenway Plan* (1987) for an area along the Willamette River generally south of the Ross Island Bridge to the Portland city limits and the Riverdale/Dunthorpe neighborhood of unincorporated Multnomah County. This 20-year plan includes a future vision, policies, objectives and recommendations, including: Comprehensive Plan policy and map amendments, Zoning Map and Zoning Code changes, and an action plan. The plan also contains Scenic Resources and Natural Resources protection plans to support plan direction.

How can I review this proposal?

The River Plan/South Reach Proposed Draft includes the following:

- Volume 1: Policies, Objectives and Recommendations
- Volume 2: Scenic Resources Protection Plan
- Volume 3: Natural Resources Protection Plan

These documents are available on the project website at <u>www.portland.gov/south-reach</u> Hard copies are available at our office at 1900 SW 4th Avenue, 7th Floor. Contact the bureau receptionist for a copy at 503-823-7700.

How can I comment on this proposal?

Testify at a Planning and Sustainability Commission hearing on February 25, 2020 at 5 p.m. at 1900 SW Fourth Avenue (SW 4th Avenue and Hall Street), Room 2500. Please call 503-823-7700 a week before the hearing for the specific scheduled time of this agenda item. Metered and pay parking is available in the vicinity. MAX, the Portland Streetcar and many buses serve this building; call Tri-Met at 503-238-7433 or go to their web site at http://www.trimet.org for routes and times.

Submit written testimony to the Planning and Sustainability Commission by Tuesday, February 25, 2020 at 5 p.m. Testimony must include your name and address.

Use the Map App:	Use U.S. Mail:
<u>www.portland.gov/bps/riverplan/mapapp</u> Click on the "Testify" button. Testifying in the Map App is as easy as sending an email.	Portland Planning and Sustainability Commission River Plan/South Reach Testimony 1900 SW 4th Avenue, Suite 7100 Portland, OR 97201

What happens next?

The Planning and Sustainability Commission will consider public comments on this proposal. Commissioners will then forward a recommendation to City Council for consideration and additional public review and comment.

Chuyển Ngữ hoặc Phién Dịch 翻译或传译 Письменный или устный перевод Traducere sau Interpretare Traducción o interpretación Письмовий або усний переклад | 翻訳または通訳 | Turjumida ama Fasiraadda ການແປພາສາ ຫຼື ການອະທິບາຍ الترجمة التحريرية أو الشفيية 503-823-7700 | www.portlandoregon.gov/bps/71701 **Bureau of Planning and Sustainability** www.portlandoregon.gov/bps Innovation. Collaboration. Practical Solutions. U.S. POSTAGE >>> PITNEY BOWES City of Portland, Oregon **Bureau of Planning and Sustainability** 1900 SW 4th Avenue, Suite 7100 ZIP 97204 Portland, Oregon 97201-5380 P514 0001392854 JAN 13 2020 **River Plan/South Reach RETURN SERVICE REQUESTED** DOROTHY GAGE PO BOX 19495 PORTLAND OR 97280-0495 0001/29/20 NIXIE FE 1260 JRN TO SENDER VERABLE ABLE TO AS ADDRESSED NOT DE BC: 37201550075 *1579-05179-29-10 UTF KRANNS? 2875888 **River Plan/South Reach**

> Portland Planning and Sustainability Commission Hearing February 25, 2020 at 5:00 p.m.*

1900 SW 4th Avenue, Second Floor, Room 2500

*Please call 503-823-7700 one week before the hearing

Why am I receiving this notice?

You are receiving this notice because you have expressed interest in being notified of certain Bureau of Planning and Sustainability projects, you are on one of our advisory groups, or you are a member of a neighborhood or business association.

What is this project about?

This project is an update to the *Willamette Greenway Plan* (1987) for an area along the Willamette River generally south of the Ross Island Bridge to the Portland city limits and the Riverdale/Dunthorpe neighborhood of unincorporated Multnomah County. This 20-year plan includes a future vision, policies, objectives and recommendations, including: Comprehensive Plan policy and map amendments, Zoning Map and Zoning Code changes, and an action plan. The plan also contains Scenic Resources and Natural Resources protection plans to support plan direction.

How can I review this proposal?

The River Plan/South Reach Proposed Draft includes the following:

- Volume 1: Policies, Objectives and Recommendations
- Volume 2: Scenic Resources Protection Plan
- Volume 3: Natural Resources Protection Plan

These documents are available on the project website at <u>www.portland.gov/south-reach</u> Hard copies are available at our office at 1900 SW 4th Avenue, 7th Floor. Contact the bureau receptionist for a copy at 503-823-7700.

How can I comment on this proposal?

Testify at a Planning and Sustainability Commission hearing on February 25, 2020 at 5 p.m. at 1900 SW Fourth Avenue (SW 4th Avenue and Hall Street), Room 2500. Please call 503-823-7700 a week before the hearing for the specific scheduled time of this agenda item. Metered and pay parking is available in the vicinity. MAX, the Portland Streetcar and many buses serve this building; call Tri-Met at 503-238-7433 or go to their web site at http://www.trimet.org for routes and times.

Submit written testimony to the Planning and Sustainability Commission by Tuesday, February 25, 2020 at 5 p.m. Testimony must include your name and address.

Use the Map App:	Use U.S. Mail:
<u>www.portland.gov/bps/riverplan/mapapp</u> Click on the "Testify" button. Testifying in the Map App is as easy as sending an email.	Portland Planning and Sustainability Commission River Plan/South Reach Testimony 1900 SW 4th Avenue, Suite 7100 Portland, OR 97201

What happens next?

The Planning and Sustainability Commission will consider public comments on this proposal. Commissioners will then forward a recommendation to City Council for consideration and additional public review and comment.

Письменный или устный перевод Traducere sau Interpretare Traducción o interpretación Chuyển Ngữ hoặc Phién Dịch 翻译或传译 Письмовий або усний переклад | 翻訳または通訳 | Turjumida ama Fasiraadda ການແປພາສາ ຫຼື ການອະທິບາຍ الترجمة التحريرية أو الشقيبة 503-823-7700 | www.portlandoregon.gov/bps/71701 Bureau of Planning and Sustainability www.portlandoregon.gov/bps Innovation. Collaboration. Practical Solutions. J.S. POSTAGE >>> PITNEY BOWES City of Portland, Oregon **Bureau of Planning and Sustainability** 1900 SW 4th Avenue, Suite 7100 IP 97204 P514 Portland, Oregon 97201-5380 0001392854 JAN 13 2020 **River Plan/South Reach RETURN SERVICE REQUESTED** MICHAEL CRANE 131 MAIN ST B NIXTE 015 DE 1260 0001/24/20 JRN TO FICIENT DDRESS FORWARD NABLE TO IA BC: 97201538075 *1369-06264-24-30 97201>53.80 KRANNS1 05401 5

River Plan/South Reach

Portland Planning and Sustainability Commission Hearing February 25, 2020 at 5:00 p.m.* 1900 SW 4th Avenue, Second Floor, Room 2500

*Please call 503-823-7700 one week before the hearing

Why am I receiving this notice?

You are receiving this notice because you have expressed interest in being notified of certain Bureau of Plarnning and Sustainability projects, you are on one of our advisory groups, or you are a member of a neighborhood or business association.

What is this project about?

This project is an update to the Willamette Greenway Plan (1987) for an area along the Willamette River generally south of the Ross Island Bridge to the Portland city limits and the Riverdale/Dunthorpe neighborhood of unincorporated Multnomah County. This 20-year plan includes a future vision, policies, objectives and recommendations, including: Comprehensive Plan policy and map amendments, Zoning Map and Zoning Code changes, and an action plan. The plan also contains Scenic Resources and Natural Resources protection plans to support plan direction.

How can I review this proposal?

The River Plan/South Reach Proposed Draft includes the following:

- Volume 1: Policies, Objectives and Recommendations
- Volume 2: Scenic Resources Protection Plan
- Volume 3: Natural Resources Protection Plan

These documents are available on the project website at <u>www.portland.gov/south-reach</u> Hard copies are a vailable at our office at 1900 SW 4th Avenue, 7th Floor. Contact the bureau receptionist for a copy at 503-823-7700.

How can I comment on this proposal?

Testify at a Planning and Sustainability Commission hearing on February 25, 2020 at 5 p.m. at 1900 SW Fourth Avenue (SW 4th Avenue and Hall Street), Room 2500. Please call 503-823-7700 a week before the hearing for the specific scheduled time of this agenda item. Metered and pay parking is available in the vicinity. MAX, the Portland Streetcar and many buses serve this building; call Tri-Met at 503-238-7433 or go to their web site at http://www.trimet.org for routes and times.

Submit written testimony to the Planning and Sustainability Commission by Tuesday, February 25, 2020 and 5 p.m. Testimony must include your name and address.

Use the Map App:	Use U.S. Mail:	
<u>www.portland.gov/bps/riverplan/mapapp</u> Click on the "Testify" button. Testifying in the Map App is as easy as sending an email.	Portland Planning and Sustainability River Plan/South Reach Testimony 1900 SW 4th Avenue, Suite 7100 Portland, OR 97201	Commission

What happens next?

The Planning and Sustainability Commission will consider public comments on this proposal. Commissioners —will then forward a recommendation to City Council for consideration and additional public review and comment.

Traducción o interpretación الترجمة التحريزية أو الشفهية

Chuyển Ngữ hoặc Phiến Dịch Письмовий або усний переклад 翻訳または通訳

Письменный или устный перевод 翻译或传译

Turjumida ama Fasiraadda

Bureau of Planning and Sustainability

Innovation. Collaboration. Practical Solutions.

Traducere sau Interpretare ການແປພາສາ ຫຼື ການອະທິບາຍ

0001392854 JAN 13

503-823-7700 | www.portlandoregon.gov/bps/71701

www.portlandoregon.gov/bps



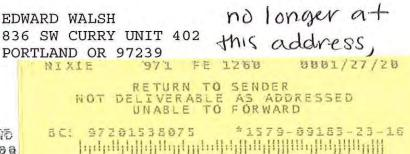


City of Portland, Oregon **Bureau of Planning and Sustainability** 1900 SW 4th Avenue, Suite 7100 Portland, Oregon 97201-5380 P514

River Plan/South Reach

RETURN SERVICE REQUESTED

¥ 110 K1:93040899245000 119 KRANNS³⁷²3353328



11 THEFT

River Plan/South Reach

Portland Planning and Sustainability Commission Hearing February 25, 2020 at 5:00 p.m.* 1900 SW 4th Avenue, Second Floor, Room 2500

*Please call 503-823-7700 one week before the hearing

Why am I receiving this notice?

You are receiving this notice because you have expressed interest in being notified of certain Bureau of Planning and Sustainability projects, you are on one of our advisory groups, or you are a member of a neighborhood or business association.

What is this project about?

This project is an update to the *Willamette Greenway Plan* (1987) for an area along the Willamette River generally south of the Ross Island Bridge to the Portland city limits and the Riverdale/Dunthorpe neighborhood of unincorporated Multnomah County. This 20-year plan includes a future vision, policies, objectives and recommendations, including: Comprehensive Plan policy and map amendments, Zoning Map and Zoning Code changes, and an action plan. The plan also contains Scenic Resources and Natural Resources protection plans to support plan direction.

How can I review this proposal?

The River Plan/South Reach Proposed Draft includes the following:

- Volume 1: Policies, Objectives and Recommendations
- Volume 2: Scenic Resources Protection Plan
- Volume 3: Natural Resources Protection Plan

These documents are available on the project website at <u>www.portland.gov/south-reach</u> Hard copies are available at our office at 1900 SW 4th Avenue, 7th Floor. Contact the bureau receptionist for a copy at 503-823-7700.

How can I comment on this proposal?

Testify at a Planning and Sustainability Commission hearing on February 25, 2020 at 5 p.m. at 1900 SW Fourth Avenue (SW 4th Avenue and Hall Street), Room 2500. Please call 503-823-7700 a week before the hearing for the specific scheduled time of this agenda item. Metered and pay parking is available in the vicinity. MAX, the Portland Streetcar and many buses serve this building; call Tri-Met at 503-238-7433 or go to their web site at http://www.trimet.org for routes and times.

Submit written testimony to the Planning and Sustainability Commission by Tuesday, February 25, 2020 at 5 p.m. Testimony must include your name and address.

Use the Map App:	Use U.S. Mail:
<u>www.portland.gov/bps/riverplan/mapapp</u> Click on the "Testify" button. Testifying in the Map App is as easy as sending an email.	Portland Planning and Sustainability Commission River Plan/South Reach Testimony 1900 SW 4th Avenue, Suite 7100 Portland, OR 97201

What happens next?

The Planning and Sustainability Commission will consider public comments on this proposal. Commissioners will then forward a recommendation to City Council for consideration and additional public review and comment.

Traducción o interpretación | Chuyển Ngữ hoặc Phién Dịch | 翻译或传译 | Письменный или устный перевод | Traducere sau Interpretare الترجية التحريرية او الشنبية | Письмовий або усний переклад | 翻訳または通訳 | Turjumida ama Fasiraadda | กามแปยาธา 別 ก 503-823-7700 | www.portlandoregon.gov/bps/71701

www.portlandoregon.gov/bps



Bureau of Planning and Sustainability Innovation. Collaboration. Practical Solutions.



U.S. POSTAGE >> PITNEY BOWES

0001392854 JAN 13 2020

0001/27/20

ADDRESSED

ZIP 97204 \$ OUL



City of Portland, Oregon Bureau of Planning and Sustainability 1900 SW 4th Avenue, Suite 7100 Portland, Oregon 97201-5380 P514

River Plan/South Reach

RETURN SERVICE REQUESTED

JASON CHRISTENSEN 7540 NW ST HELENS RD PORTLAND OR 97210 NIXIE 971 FE 1260

NOT DEL

1:93260100100950 변제5 96 KRANN97건율★중화중환율

SENDER

RETURN TO

IVERABLE

River Plan/South Reach

Portland Planning and Sustainability Commission Hearing February 25, 2020 at 5:00 p.m.* 1900 SW 4th Avenue, Second Floor, Room 2500

*Please call 503-823-7700 one week before the hearing

Why am I receiving this notice?

You are receiving this notice because you have expressed interest in being notified of certain Bureau of Planning and Sustainability projects, you are on one of our advisory groups, or you are a member of a neighborhood or business association.

What is this project about?

This project is an update to the *Willamette Greenway Plan* (1987) for an area along the Willamette River generally south of the Ross Island Bridge to the Portland city limits and the Riverdale/Dunthorpe neighborhood of unincorporated Multnomah County. This 20-year plan includes a future vision, policies, objectives and recommendations, including: Comprehensive Plan policy and map amendments, Zoning Map and Zoning Code changes, and an action plan. The plan also contains Scenic Resources and Natural Resources protection plans to support plan direction.

How can I review this proposal?

The River Plan/South Reach Proposed Draft includes the following:

- Volume 1: Policies, Objectives and Recommendations
- Volume 2: Scenic Resources Protection Plan
- Volume 3: Natural Resources Protection Plan

These documents are available on the project website at <u>www.portland.gov/south-reach</u> Hard copies are available at our office at 1900 SW 4th Avenue, 7th Floor. Contact the bureau receptionist for a copy at 503-823-7700.

How can I comment on this proposal?

Testify at a Planning and Sustainability Commission hearing on February 25, 2020 at 5 p.m. at 1900 SW Fourth Avenue (SW 4th Avenue and Hall Street), Room 2500. Please call 503-823-7700 a week before the hearing for the specific scheduled time of this agenda item. Metered and pay parking is available in the vicinity. MAX, the Portland Streetcar and many buses serve this building; call Tri-Met at 503-238-7433 or go to their web site at http://www.trimet.org for routes and times.

Submit written testimony to the Planning and Sustainability Commission by Tuesday, February 25, 2020 at 5 p.m. Testimony must include your name and address.

Use the Map App:	Use U.S. Mail:
<u>www.portland.gov/bps/riverplan/mapapp</u> Click on the "Testify" button. Testifying in the Map App is as easy as sending an email.	Portland Planning and Sustainability Commission River Plan/South Reach Testimony 1900 SW 4th Avenue, Suite 7100 Portland, OR 97201

What happens next?

The Planning and Sustainability Commission will consider public comments on this proposal. Commissioners will then forward a recommendation to City Council for consideration and additional public review and comment.

Traducción o interpretación Chuyển Ngữ hoặc Phiên Dịch 翻译或传译 Письменный или устный перевод Traducere sau Interpretare Письмовий або усний переклад 翻訳または通訳 Turjumida ama Fasiraadda ການແປພາສາ ຫຼື ການອະທິບາຍ الترجمة التحريرية أو الشفيية 503-823-7700 | www.portlandoregon.gov/bps/71701 **Bureau of Planning and Sustainability** www.portlandoregon.gov/bps Innovation. Collaboration. Practical Solutions. U.S. POSTAGE >> PITNEY BOWES City of Portland, Oregon **Bureau of Planning and Sustainability** 1900 SW 4th Avenue, Suite 7100 Portland, Oregon 97201-5380 P514 0001392854 JAN 13 2020 **River Plan/South Reach RETURN SERVICE REQUESTED** PAGE PHILLIPS 516 SE MORRISTON ST STE 1000 PORTLAND OR 97214 0001/27/20 NIXIE FE 1260 RETURN TO SENDER NOT DELIVERABLE AS ADDRESSED UNABLE TO FORWARD x1:93040899245000 *1079-00119-23-21 日時日 ac: 97291538975 104 KRANN学 294348 **River Plan/South Reach**

> Portland Planning and Sustainability Commission Hearing February 25, 2020 at 5:00 p.m.*

1900 SW 4th Avenue, Second Floor, Room 2500

*Please call 503-823-7700 one week before the hearing

for the scheduled time of this agenda item.

12

Why am I receiving this notice?

You are receiving this notice because you have expressed interest in being notified of certain Bureau of Planning and Sustainability projects, you are on one of our advisory groups, or you are a member of a neighborhood or business association.

What is this project about?

This project is an update to the *Willamette Greenway Plan* (1987) for an area along the Willamette River generally south of the Ross Island Bridge to the Portland city limits and the Riverdale/Dunthorpe neighborhood of unincorporated Multnomah County. This 20-year plan includes a future vision, policies, objectives and recommendations, including: Comprehensive Plan policy and map amendments, Zoning Map and Zoning Code changes, and an action plan. The plan also contains Scenic Resources and Natural Resources protection plans to support plan direction.

How can I review this proposal?

The River Plan/South Reach Proposed Draft includes the following:

- Volume 1: Policies, Objectives and Recommendations
- Volume 2: Scenic Resources Protection Plan
- Volume 3: Natural Resources Protection Plan

These documents are available on the project website at <u>www.portland.gov/south-reach</u> Hard copies are available at our office at 1900 SW 4th Avenue, 7th Floor. Contact the bureau receptionist for a copy at 503-823-7700.

How can I comment on this proposal?

Testify at a Planning and Sustainability Commission hearing on February 25, 2020 at 5 p.m. at 1900 SW Fourth Avenue (SW 4th Avenue and Hall Street), Room 2500. Please call 503-823-7700 a week before the hearing for the specific scheduled time of this agenda item. Metered and pay parking is available in the vicinity. MAX, the Portland Streetcar and many buses serve this building; call Tri-Met at 503-238-7433 or go to their web site at http://www.trimet.org for routes and times.

Submit written testimony to the Planning and Sustainability Commission by Tuesday, February 25, 2020 at 5 p.m. Testimony must include your name and address.

Use the Map App:	Use U.S. Mail:
<u>www.portland.gov/bps/riverplan/mapapp</u> Click on the "Testify" button. Testifying in the Map App is as easy as sending an email.	Portland Planning and Sustainability Commission River Plan/South Reach Testimony 1900 SW 4th Avenue, Suite 7100 Portland, OR 97201

What happens next?

The Planning and Sustainability Commission will consider public comments on this proposal. Commissioners will then forward a recommendation to City Council for consideration and additional public review and comment.

Письменный или устный перевод Traducere sau Interpretare Traducción o interpretación Chuyển Ngữ hoặc Phién Dịch 翻译或传译 Turjumida ama Fasiraadda ການແປພາສາ ຫຼື ການອະທິບາຍ الترجمة التحريرية أو الشفيية Письмовий або усний переклад 翻訳または通訳 503-823-7700 | www.portlandoregon.gov/bps/71701 **Bureau of Planning and Sustainability** www.portlandoregon.gov/bps Innovation. Collaboration. Practical Solutions. J.S. POSTAGE >>> PITNEY BOWES City of Portland, Oregon **Bureau of Planning and Sustainability** 1900 SW 4th Avenue, Suite 7100 97204 \$ 0 P514 Portland, Oregon 97201-5380 0001392854 JAN 13 2020 **River Plan/South Reach RETURN SERVICE REQUESTED** JEFF ANDERSON 1212 NE 47TH PORTLAND OR 97213 FE 1260 0001/27/20 NIXIE 971 TURN TO SENDER VERABLE NOT ADDRESSED ABLE RWARD a ct 97201538075 *2929-03914-20-26 x1:93260100100950 FWD 102 KRANNET 243-5248

River Plan/South Reach

Portland Planning and Sustainability Commission Hearing February 25, 2020 at 5:00 p.m.*

1900 SW 4th Avenue, Second Floor, Room 2500

*Please call 503-823-7700 one week before the hearing

Why am I receiving this notice?

You are receiving this notice because you have expressed interest in being notified of certain Bureau of Planning and Sustainability projects, you are on one of our advisory groups, or you are a member of a neighborhood or business association.

What is this project about?

This project is an update to the *Willamette Greenway Plan* (1987) for an area along the Willamette River generally south of the Ross Island Bridge to the Portland city limits and the Riverdale/Dunthorpe neighborhood of unincorporated Multnomah County. This 20-year plan includes a future vision, policies, objectives and recommendations, including: Comprehensive Plan policy and map amendments, Zoning Map and Zoning Code changes, and an action plan. The plan also contains Scenic Resources and Natural Resources protection plans to support plan direction.

How can I review this proposal?

The River Plan/South Reach Proposed Draft includes the following:

- Volume 1: Policies, Objectives and Recommendations
- Volume 2: Scenic Resources Protection Plan
- Volume 3: Natural Resources Protection Plan

These documents are available on the project website at <u>www.portland.gov/south-reach</u> Hard copies are available at our office at 1900 SW 4th Avenue, 7th Floor. Contact the bureau receptionist for a copy at 503-823-7700.

How can I comment on this proposal?

Testify at a Planning and Sustainability Commission hearing on February 25, 2020 at 5 p.m. at 1900 SW Fourth Avenue (SW 4th Avenue and Hall Street), Room 2500. Please call 503-823-7700 a week before the hearing for the specific scheduled time of this agenda item. Metered and pay parking is available in the vicinity. MAX, the Portland Streetcar and many buses serve this building; call Tri-Met at 503-238-7433 or go to their web site at http://www.trimet.org for routes and times.

Submit written testimony to the Planning and Sustainability Commission by Tuesday, February 25, 2020 at 5 p.m. Testimony must include your name and address.

Use the Map App:	Use U.S. Mail:
<u>www.portland.gov/bps/riverplan/mapapp</u> Click on the "Testify" button. Testifying in the Map App is as easy as sending an email.	Portland Planning and Sustainability Commission River Plan/South Reach Testimony 1900 SW 4th Avenue, Suite 7100 Portland, OR 97201

What happens next?

The Planning and Sustainability Commission will consider public comments on this proposal. Commissioners will then forward a recommendation to City Council for consideration and additional public review and comment.

Traducción o Interpretación | Chuyển Ngữ hoặc Phiên Dịch | 翻译或传译 | Письменный или устный перевод | Traducere sau Interpretare الترجية التحريرية المنظينية | Письмовий або усний переклад | 翻訳または近訳 | Turjumida ama Fasiraadda | ภามแปยาสา 閲 ภามอะชียาย 503-823-7700 | www.portlandoregon.gov/bps/71701

www.portlandoregon.gov/bps Bureau of Planning and Sustainability



City of Portland, Oregon Bureau of Planning and Sustainability 1900 SW 4th Avenue, Suite 7100 Portland, Oregon 97201-5380 P514 U.S. POSTAGE » PITNEY BOWES U.S. POSTAGE » PITNEY BOWES

0001/27/20

River Plan/South Reach

RETURN SERVICE REQUESTED

JULEE O'NEIL 1716 NE 67TH PORTLAND OR 97213 NIXIE 971

- 1:93250100100950 UFW 102 KRANN的な考察を発発 RETURN TO SENDER WOT DELIVERABLE AS ADDRESSED UNABLE TO FORWARD BC: 97201538073 #2929-93986-29-26

日田

River Plan/South Reach

Portland Planning and Sustainability Commission Hearing February 25, 2020 at 5:00 p.m.* 1900 SW 4th Avenue, Second Floor, Room 2500

*Please call 503-823-7700 one week before the hearing

Why am I receiving this notice?

You are receiving this notice because you have expressed interest in being notified of certain Bureau of Planning and Sustainability projects, you are on one of our advisory groups, or you are a member of a neighborhood or business association.

What is this project about?

This project is an update to the *Willamette Greenway Plan* (1987) for an area along the Willamette River generally south of the Ross Island Bridge to the Portland city limits and the Riverdale/Dunthorpe neighborhood of unincorporated Multnomah County. This 20-year plan includes a future vision, policies, objectives and recommendations, including: Comprehensive Plan policy and map amendments, Zoning Map and Zoning Code changes, and an action plan. The plan also contains Scenic Resources and Natural Resources protection plans to support plan direction.

How can I review this proposal?

The River Plan/South Reach Proposed Draft includes the following:

- Volume 1: Policies, Objectives and Recommendations
- Volume 2: Scenic Resources Protection Plan
- Volume 3: Natural Resources Protection Plan

These documents are available on the project website at www.portland.gov/south-reach Hard copies are available at our office at 1900 SW 4th Avenue, 7th Floor. Contact the bureau receptionist for a copy at 503-823-7700.

How can I comment on this proposal?

Testify at a Planning and Sustainability Commission hearing on February 25, 2020 at 5 p.m. at 1900 SW Fourth Avenue (SW 4th Avenue and Hall Street), Room 2500. Please call 503-823-7700 a week before the hearing for the specific scheduled time of this agenda item. Metered and pay parking is available in the vicinity. MAX, the Portland Streetcar and many buses serve this building; call Tri-Met at 503-238-7433 or go to their web site at http://www.trimet.org for routes and times.

Submit written testimony to the Planning and Sustainability Commission by Tuesday, February 25, 2020 at 5 p.m. Testimony must include your name and address.

Use the Map App:	Use U.S. Mail:
<u>www.portland.gov/bps/riverplan/mapapp</u> Click on the "Testify" button. Testifying in the Map App is as easy as sending an email.	Portland Planning and Sustainability Commission River Plan/South Reach Testimony 1900 SW 4th Avenue, Suite 7100 Portland, OR 97201

What happens next?

The Planning and Sustainability Commission will consider public comments on this proposal. Commissioners will then forward a recommendation to City Council for consideration and additional public review and comment.

Traducción o interpretación الترجمة التحريرية أو الشفيية

Chuyển Ngữ hoặc Phiến Dịch Письмовий або усний переклад | 翻訳または通訳 | 503-823-7700 | www.portlandoregon.gov/bps/71701

Письменный или устный перевод 翻译或传译

Turjumida ama Fasiraadda

Traducere sau Interpretare ການແປພາສາ ທີ່ ການອະທິບາຍ

www.portlandoregon.gov/bps



Bureau of Planning and Sustainability Innovation. Collaboration. Practical Solutions.



U.S. POSTAGE >>> PITNEY BOWES

0001392854 JAN 13 2020

0001/19/20

97204 S UL



City of Portland, Oregon Bureau of Planning and Sustainability 1900 SW 4th Avenue, Suite 7100 Portland, Oregon 97201-5380 P514

River Plan/South Reach

RETURN SERVICE REQUESTED

DAVID HARVEY 1721 NE 86TH

PORTLAND OR 97220 NIXIE 971

RETURN TO SENDER TEMPTED - NOT KNO UNABLE TO FORWARD KNOWN

116 KRANNS728125380

8C: 97201538075 *1579-06338-19-15

FE 1260

11

River Plan/South Reach

ANK

Portland Planning and Sustainability Commission Hearing February 25, 2020 at 5:00 p.m.* 1900 SW 4th Avenue, Second Floor, Room 2500

*Please call 503-823-7700 one week before the hearing

Why am I receiving this notice?

You are receiving this notice because you have expressed interest in being notified of certain Bureau of Planning and Sustainability projects, you are on one of our advisory groups, or you are a member of a neighborhood or business association.

What is this project about?

This project is an update to the *Willamette Greenway Plan* (1987) for an area along the Willamette River generally south of the Ross Island Bridge to the Portland city limits and the Riverdale/Dunthorpe neighborhood of unincorporated Multnomah County. This 20-year plan includes a future vision, policies, objectives and recommendations, including: Comprehensive Plan policy and map amendments, Zoning Map and Zoning Code changes, and an action plan. The plan also contains Scenic Resources and Natural Resources protection plans to support plan direction.

How can I review this proposal?

The River Plan/South Reach Proposed Draft includes the following:

- Volume 1: Policies, Objectives and Recommendations
- Volume 2: Scenic Resources Protection Plan
- Volume 3: Natural Resources Protection Plan

These documents are available on the project website at <u>www.portland.gov/south-reach</u> Hard copies are available at our office at 1900 SW 4th Avenue, 7th Floor. Contact the bureau receptionist for a copy at 503-823-7700.

How can I comment on this proposal?

Testify at a Planning and Sustainability Commission hearing on February 25, 2020 at 5 p.m. at 1900 SW Fourth Avenue (SW 4th Avenue and Hall Street), Room 2500. Please call 503-823-7700 a week before the hearing for the specific scheduled time of this agenda item. Metered and pay parking is available in the vicinity. MAX, the Portland Streetcar and many buses serve this building; call Tri-Met at 503-238-7433 or go to their web site at http://www.trimet.org for routes and times.

Submit written testimony to the Planning and Sustainability Commission by Tuesday, February 25, 2020 at 5 p.m. Testimony must include your name and address.

Use the Map App:	Use U.S. Mail:
<u>www.portland.gov/bps/riverplan/mapapp</u> Click on the "Testify" button. Testifying in the Map App is as easy as sending an email.	Portland Planning and Sustainability Commission River Plan/South Reach Testimony 1900 SW 4th Avenue, Suite 7100 Portland, OR 97201

What happens next?

The Planning and Sustainability Commission will consider public comments on this proposal. Commissioners will then forward a recommendation to City Council for consideration and additional public review and comment.

Письменный или устный перевод Traducere sau Interpretare Traducción o interpretación Chuyển Ngữ hoặc Phiến Dịch 翻译或传译 Письмовий або усний переклад | 翻訳または通訳 Turjumida ama Fasiraadda الترجمة التحريرية أو الشفيية ການແປພາສາ ຫຼື ການອະທິບາຍ 503-823-7700 | www.portlandoregon.gov/bps/71701 **Bureau of Planning and Sustainability** www.portlandoregon.gov/bps Innovation. Collaboration. Practical Solutions. J.S. POSTAGE >> PITNEY BOWES City of Portland, Oregon Bureau of Planning and Sustainability 1900 SW 4th Avenue, Suite 7100 97204 \$ 00 P514 Portland, Oregon 97201-5380 0001392854 JAN 13 2020 **River Plan/South Reach RETURN SERVICE REQUESTED** MATT KOOZER 200 N STATE UNIT 103 LAKE OSWEGO OR 97034 FE 1260 0001/19/20' NIXIE 971 计代码 TO ADDRESSED WOT DE VERAS **以**限 國為家 D UTF GC: 37281558675 *1575-62700-15-15 30 KRANNBIZSPOJAS **River Plan/South Reach**

> Portland Planning and Sustainability Commission Hearing February 25, 2020 at 5:00 p.m.* 1900 SW 4th Avenue, Second Floor, Room 2500

*Please call 503-823-7700 one week before the hearing

Why am I receiving this notice?

You are receiving this notice because you have expressed interest in being notified of certain Bureau of Planning and Sustainability projects, you are on one of our advisory groups, or you are a member of a neighborhood or business association.

What is this project about?

This project is an update to the *Willamette Greenway Plan* (1987) for an area along the Willamette River generally south of the Ross Island Bridge to the Portland city limits and the Riverdale/Dunthorpe neighborhood of unincorporated Multnomah County. This 20-year plan includes a future vision, policies, objectives and recommendations, including: Comprehensive Plan policy and map amendments, Zoning Map and Zoning Code changes, and an action plan. The plan also contains Scenic Resources and Natural Resources protection plans to support plan direction.

How can I review this proposal?

The River Plan/South Reach Proposed Draft includes the following:

- Volume 1: Policies, Objectives and Recommendations
- Volume 2: Scenic Resources Protection Plan
- Volume 3: Natural Resources Protection Plan

These documents are available on the project website at <u>www.portland.gov/south-reach</u> Hard copies are available at our office at 1900 SW 4th Avenue, 7th Floor. Contact the bureau receptionist for a copy at 503-823-7700.

How can I comment on this proposal?

Testify at a Planning and Sustainability Commission hearing on February 25, 2020 at 5 p.m. at 1900 SW Fourth Avenue (SW 4th Avenue and Hall Street), Room 2500. Please call 503-823-7700 a week before the hearing for the specific scheduled time of this agenda item. Metered and pay parking is available in the vicinity. MAX, the Portland Streetcar and many buses serve this building; call Tri-Met at 503-238-7433 or go to their web site at http://www.trimet.org for routes and times.

Submit written testimony to the Planning and Sustainability Commission by Tuesday, February 25, 2020 at 5 p.m. Testimony must include your name and address.

Use the Map App:	Use U.S. Mail:
<u>www.portland.gov/bps/riverplan/mapapp</u> Click on the "Testify" button. Testifying in the Map App is as easy as sending an email.	Portland Planning and Sustainability Commission River Plan/South Reach Testimony 1900 SW 4th Avenue, Suite 7100 Portland, OR 97201

What happens next?

The Planning and Sustainability Commission will consider public comments on this proposal. Commissioners will then forward a recommendation to City Council for consideration and additional public review and comment.

Traducción o interpretación الترجمة التحريرية أو الشفيية

Chuyển Ngữ hoặc Phiến Dịch Письмовий або усний переклад 翻訳または通訳 503-823-7700 www.portlandoregon.gov/bps/71701

翻译或传译 Письменный или устный перевод

Turjumida ama Fasiraadda

Traducere sau Interpretare ການແປພາສາ ຫຼື ການອະທິບາຍ

www.portlandoregon.gov/bps



Bureau of Planning and Sustainability Innovation, Collaboration, Practical Solutions,





City of Portland, Oregon Bureau of Planning and Sustainability 1900 SW 4th Avenue, Suite 7100 Portland, Oregon 97201-5380 P514



FE 1260 0001/20/20

1575 84845 28.26

River Plan/South Reach

RETURN SERVICE REQUESTED

KATHY GERARD PO BOX 82456 PORTLAND OR 97282 NIXIE 971

07201558075

BCI.

RETURN TO SENDER TEMPTED - NOT KNO UNABLE TO FORWARD KNÓWN

ANK KRANNE? 29126380

River Plan/South Reach

Portland Planning and Sustainability Commission Hearing February 25, 2020 at 5:00 p.m.* 1900 SW 4th Avenue, Second Floor, Room 2500

*Please call 503-823-7700 one week before the hearing for the scheduled time of this agenda item.

Why am I receiving this notice?

You are receiving this notice because you have expressed interest in being notified of certain Bureau of Planning and Sustainability projects, you are on one of our advisory groups, or you are a member of a neighborhood or business association.

What is this project about?

This project is an update to the *Willamette Greenway Plan* (1987) for an area along the Willamette River generally south of the Ross Island Bridge to the Portland city limits and the Riverdale/Dunthorpe neighborhood of unincorporated Multnomah County. This 20-year plan includes a future vision, policies, objectives and recommendations, including: Comprehensive Plan policy and map amendments, Zoning Map and Zoning Code changes, and an action plan. The plan also contains Scenic Resources and Natural Resources protection plans to support plan direction.

How can I review this proposal?

The River Plan/South Reach Proposed Draft includes the following:

- Volume 1: Policies, Objectives and Recommendations
- Volume 2: Scenic Resources Protection Plan
- Volume 3: Natural Resources Protection Plan

These documents are available on the project website at <u>www.portland.gov/south-reach</u> Hard copies are available at our office at 1900 SW 4th Avenue, 7th Floor. Contact the bureau receptionist for a copy at 503-823-7700.

How can I comment on this proposal?

Testify at a Planning and Sustainability Commission hearing on February 25, 2020 at 5 p.m. at 1900 SW Fourth Avenue (SW 4th Avenue and Hall Street), Room 2500. Please call 503-823-7700 a week before the hearing for the specific scheduled time of this agenda item. Metered and pay parking is available in the vicinity. MAX, the Portland Streetcar and many buses serve this building; call Tri-Met at 503-238-7433 or go to their web site at http://www.trimet.org for routes and times.

Submit written testimony to the Planning and Sustainability Commission by Tuesday, February 25, 2020 at 5 p.m. Testimony must include your name and address.

Use the Map App:	Use U.S. Mail:
www.portland.gov/bps/riverplan/mapapp Click on the "Testify" button. Testifying in the Map App is as easy as sending an email.	Portland Planning and Sustainability Commission River Plan/South Reach Testimony 1900 SW 4th Avenue, Suite 7100 Portland, OR 97201

What happens next?

The Planning and Sustainability Commission will consider public comments on this proposal. Commissioners will then forward a recommendation to City Council for consideration and additional public review and comment.

Traducción o interpretación الترجمة التحريرية أو الشفيية

Chuyển Ngữ hoặc Phién Dịch Письмовий або усний переклад | 翻訳または通訳 |

翻译或传译

Письменный или устный перевод Turjumida ama Fasiraadda

Traducere sau Interpretare ການແປພາສາ ທີ່ ການອະທິບາຍ

503-823-7700 | www.portlandoregon.gov/bps/71701

www.portlandoregon.gov/bps



EARL JOHNSON

Bureau of Planning and Sustainability Innovation. Collaboration. Practical Solutions.



City of Portland, Oregon **Bureau of Planning and Sustainability** 1900 SW 4th Avenue, Suite 7100 Portland, Oregon 97201-5380 P514



0001/18/20

ADDRESSED


River Plan/South Reach

RETURN SERVICE REQUESTED

PORTLAND OR 97201 NIXIE 971 1268 RETURN TO SENDER NOT DELIVERABLE AS ADD UNABLE TO FORWAR UTF

2221 SW 1ST UNIT 2423

BO KRANNS 97201>5380



11 H 1711 F 10 - 11

River Plan/South Reach

Portland Planning and Sustainability Commission Hearing February 25, 2020 at 5:00 p.m.* 1900 SW 4th Avenue, Second Floor, Room 2500

*Please call 503-823-7700 one week before the hearing

Why am I receiving this notice?

You are receiving this notice because you have expressed interest in being notified of certain Bureau of Planning and Sustainability projects, you are on one of our advisory groups, or you are a member of a neighborhood or business association.

What is this project about?

This project is an update to the *Willamette Greenway Plan* (1987) for an area along the Willamette River generally south of the Ross Island Bridge to the Portland city limits and the Riverdale/Dunthorpe neighborhood of unincorporated Multnomah County. This 20-year plan includes a future vision, policies, objectives and recommendations, including: Comprehensive Plan policy and map amendments, Zoning Map and Zoning Code changes, and an action plan. The plan also contains Scenic Resources and Natural Resources protection plans to support plan direction.

How can I review this proposal?

The River Plan/South Reach Proposed Draft includes the following:

- Volume 1: Policies, Objectives and Recommendations
- Volume 2: Scenic Resources Protection Plan
- Volume 3: Natural Resources Protection Plan

These documents are available on the project website at <u>www.portland.gov/south-reach</u> Hard copies are available at our office at 1900 SW 4th Avenue, 7th Floor. Contact the bureau receptionist for a copy at 503-823-7700.

How can I comment on this proposal?

Testify at a Planning and Sustainability Commission hearing on February 25, 2020 at 5 p.m. at 1900 SW Fourth Avenue (SW 4th Avenue and Hall Street), Room 2500. Please call 503-823-7700 a week before the hearing for the specific scheduled time of this agenda item. Metered and pay parking is available in the vicinity. MAX, the Portland Streetcar and many buses serve this building; call Tri-Met at 503-238-7433 or go to their web site at http://www.trimet.org for routes and times.

Submit written testimony to the Planning and Sustainability Commission by Tuesday, February 25, 2020 at 5 p.m. Testimony must include your name and address.

Use the Map App:	Use U.S. Mail:
<u>www.portland.gov/bps/riverplan/mapapp</u> Click on the "Testify" button. Testifying in the Map App is as easy as sending an email.	Portland Planning and Sustainability Commission River Plan/South Reach Testimony 1900 SW 4th Avenue, Suite 7100 Portland, OR 97201

What happens next?

The Planning and Sustainability Commission will consider public comments on this proposal. Commissioners will then forward a recommendation to City Council for consideration and additional public review and comment.

Traducción o interpretación الترجمة التحريرية أو الشفيية

Chuyển Ngữ hoặc Phiến Dịch Письмовий або усний переклад 翻訳または通訳 503-823-7700 | www.portlandoregon.gov/bps/71701

翻译或传译 Письменный или устный перевод

Turjumida ama Fasiraadda

Traducere sau Interpretare ການແປພາສາ ຫຼື ການອະທິບາຍ

www.portlandoregon.gov/bps



Bureau of Planning and Sustainability Innovation. Collaboration. Practical Solutions.





City of Portland, Oregon Bureau of Planning and Sustainability 1900 SW 4th Avenue, Suite 7100 Portland, Oregon 97201-5380 P514



River Plan/South Reach

RETURN SERVICE REQUESTED

SHARON JOHNSON 2221 SW 1ST UNIT 2423 PORTLAND OR 97201 NIXIE DE 1260 0001/18/20 971

> RETURN TO SE NDER NOT DELIVERABLE AS ADDR UNABLE TO FORWARD ADDRE55ED

60 KRANNS 29725366

GCI 97201558075 *1579-85259-18-25 year and a second s

River Plan/South Reach

UTE

Portland Planning and Sustainability Commission Hearing February 25, 2020 at 5:00 p.m.* 1900 SW 4th Avenue, Second Floor, Room 2500

*Please call 503-823-7700 one week before the hearing

Why am I receiving this notice?

You are receiving this notice because you have expressed interest in being notified of certain Bureau of Planning and Sustainability projects, you are on one of our advisory groups, or you are a member of a neighborhood or business association.

What is this project about?

This project is an update to the *Willamette Greenway Plan* (1987) for an area along the Willamette River generally south of the Ross Island Bridge to the Portland city limits and the Riverdale/Dunthorpe neighborhood of unincorporated Multnomah County. This 20-year plan includes a future vision, policies, objectives and recommendations, including: Comprehensive Plan policy and map amendments, Zoning Map and Zoning Code changes, and an action plan. The plan also contains Scenic Resources and Natural Resources protection plans to support plan direction.

How can I review this proposal?

The River Plan/South Reach Proposed Draft includes the following:

- Volume 1: Policies, Objectives and Recommendations
- Volume 2: Scenic Resources Protection Plan
- Volume 3: Natural Resources Protection Plan

These documents are available on the project website at <u>www.portland.gov/south-reach</u> Hard copies are available at our office at 1900 SW 4th Avenue, 7th Floor. Contact the bureau receptionist for a copy at 503-823-7700.

How can I comment on this proposal?

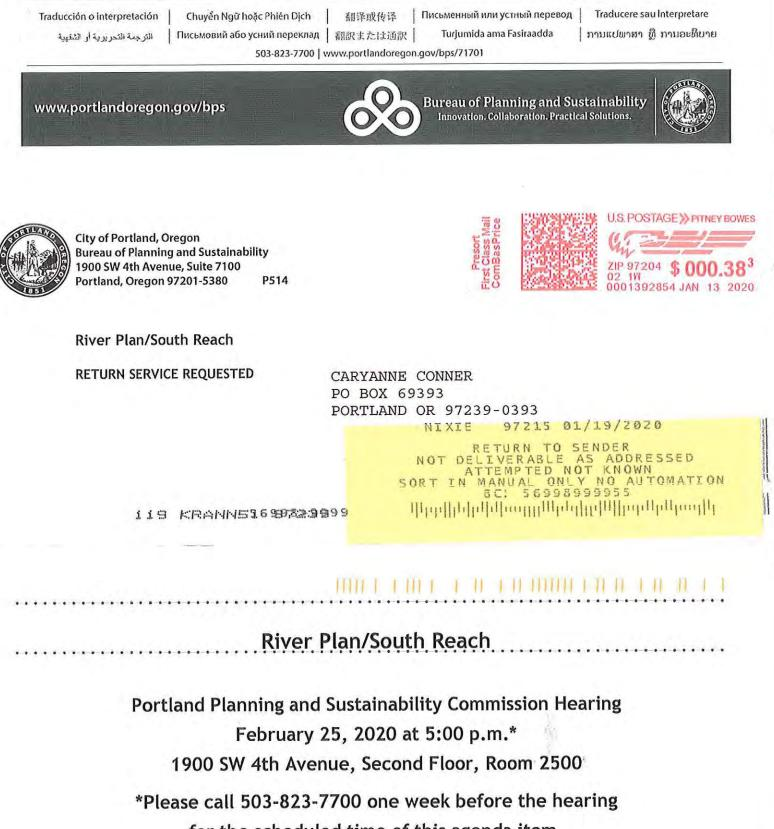
Testify at a Planning and Sustainability Commission hearing on February 25, 2020 at 5 p.m. at 1900 SW Fourth Avenue (SW 4th Avenue and Hall Street), Room 2500. Please call 503-823-7700 a week before the hearing for the specific scheduled time of this agenda item. Metered and pay parking is available in the vicinity. MAX, the Portland Streetcar and many buses serve this building; call Tri-Met at 503-238-7433 or go to their web site at http://www.trimet.org for routes and times.

Submit written testimony to the Planning and Sustainability Commission by Tuesday, February 25, 2020 at 5 p.m. Testimony must include your name and address.

Use the Map App:	Use U.S. Mail:
<u>www.portland.gov/bps/riverplan/mapapp</u> Click on the "Testify" button. Testifying in the Map App is as easy as sending an email.	Portland Planning and Sustainability Commission River Plan/South Reach Testimony 1900 SW 4th Avenue, Suite 7100 Portland, OR 97201

What happens next?

The Planning and Sustainability Commission will consider public comments on this proposal. Commissioners will then forward a recommendation to City Council for consideration and additional public review and comment.



Why am I receiving this notice?

You are receiving this notice because you have expressed interest in being notified of certain Bureau of Planning and Sustainability projects, you are on one of our advisory groups, or you are a member of a neighborhood or business association.

What is this project about?

This project is an update to the *Willamette Greenway Plan* (1987) for an area along the Willamette River generally south of the Ross Island Bridge to the Portland city limits and the Riverdale/Dunthorpe neighborhood of unincorporated Multnomah County. This 20-year plan includes a future vision, policies, objectives and recommendations, including: Comprehensive Plan policy and map amendments, Zoning Map and Zoning Code changes, and an action plan. The plan also contains Scenic Resources and Natural Resources protection plans to support plan direction.

How can I review this proposal?

The River Plan/South Reach Proposed Draft includes the following:

- Volume 1: Policies, Objectives and Recommendations
- Volume 2: Scenic Resources Protection Plan
- Volume 3: Natural Resources Protection Plan

These documents are available on the project website at <u>www.portland.gov/south-reach</u> Hard copies are available at our office at 1900 SW 4th Avenue, 7th Floor. Contact the bureau receptionist for a copy at 503-823-7700.

How can I comment on this proposal?

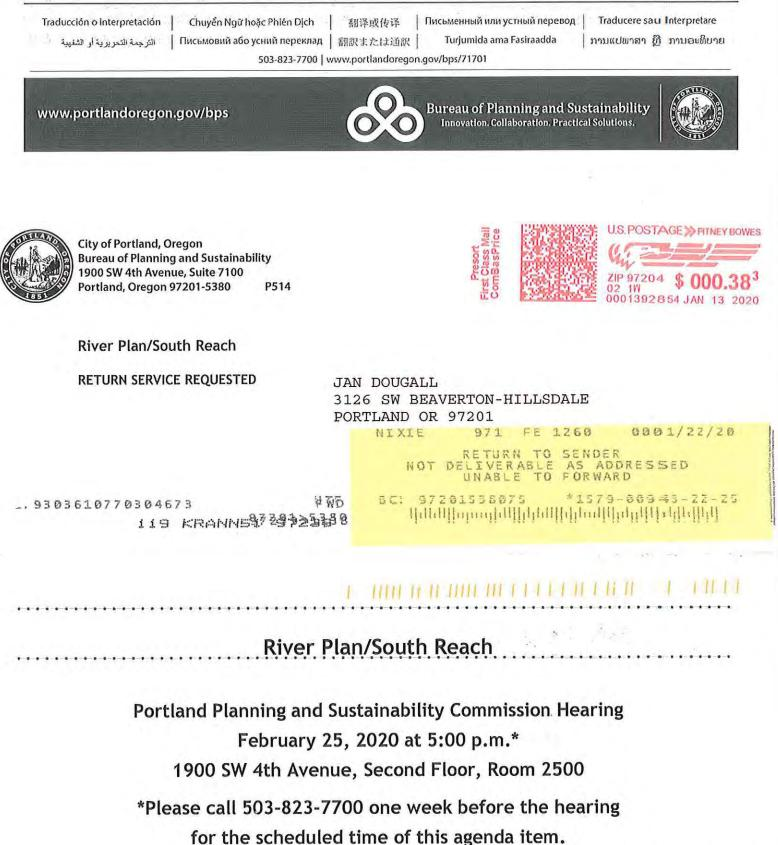
Testify at a Planning and Sustainability Commission hearing on February 25, 2020 at 5 p.m. at 1900 SW Fourth Avenue (SW 4th Avenue and Hall Street), Room 2500. Please call 503-823-7700 a week before the hearing for the specific scheduled time of this agenda item. Metered and pay parking is available in the vicinity. MAX, the Portland Streetcar and many buses serve this building; call Tri-Met at 503-238-7433 or go to their web site at <u>http://www.trimet.org</u> for routes and times.

Submit written testimony to the Planning and Sustainability Commission by Tuesday, February 25, 2020 at 5 p.m. Testimony must include your name and address.

Use the Map App:	Use U.S. Mail:
www.portland.gov/bps/riverplan/mapapp Click on the "Testify" button. Testifying in the Map App is as easy as sending an email.	Portland Planning and Sustainability Commission River Plan/South Reach Testimony 1900 SW 4th Avenue, Suite 7100 Portland, OR 97201

What happens next?

The Planning and Sustainability Commission will consider public comments on this proposal. Commissioners will then forward a recommendation to City Council for consideration and additional public review and comment.



Why am I receiving this notice?

You are receiving this notice because you have expressed interest in being notified of certain Bureau of Planning and Sustainability projects, you are on one of our advisory groups, or you are a member of a neighborhood or business association.

What is this project about?

This project is an update to the *Willamette Greenway Plan* (1987) for an area along the Willamette River generally south of the Ross Island Bridge to the Portland city limits and the Riverdale/Dunthorpe neighborhood of unincorporated Multnomah County. This 20-year plan includes a future vision, policies, objectives and recommendations, including: Comprehensive Plan policy and map amendments, Zoning Map and Zoning Code changes, and an action plan. The plan also contains Scenic Resources and Natural Resources protection plans to support plan direction.

How can I review this proposal?

The River Plan/South Reach Proposed Draft includes the following:

- Volume 1: Policies, Objectives and Recommendations
- Volume 2: Scenic Resources Protection Plan
- Volume 3: Natural Resources Protection Plan

These documents are available on the project website at <u>www.portland.gov/south-reach</u> Hard copies are available at our office at 1900 SW 4th Avenue, 7th Floor. Contact the bureau receptionist for a copy at 503-823-7700.

How can I comment on this proposal?

Testify at a Planning and Sustainability Commission hearing on February 25, 2020 at 5 p.m. at 1900 SW Fourth Avenue (SW 4th Avenue and Hall Street), Room 2500. Please call 503-823-7700 a week before the hearing for the specific scheduled time of this agenda item. Metered and pay parking is available in the vicinity. MAX, the Portland Streetcar and many buses serve this building; call Tri-Met at 503-238-7433 or go to their web site at <u>http://www.trimet.org</u> for routes and times.

Submit written testimony to the Planning and Sustainability Commission by Tuesday, February 25, 2020 at 5 p.m. Testimony must include your name and address.

Use the Map App:	Use U.S. Mail:
<u>www.portland.gov/bps/riverplan/mapapp</u> Click on the "Testify" button. Testifying in the Map App is as easy as sending an email.	Portland Planning and Sustainability Commission River Plan/South Reach Testimony 1900 SW 4th Avenue, Suite 7100 Portland, OR 97201

What happens next?

The Planning and Sustainability Commission will consider public comments on this proposal. Commissioners will then forward a recommendation to City Council for consideration and additional public review and comment.

Traducere sau Interpretare Traducción o interpretación Chuyển Ngữ hoặc Phién Dịch 翻译或传译 Письменный или устный перевод Письмовий або усний переклад 翻訳または通訳 Turjumida ama Fasiraadda ການແປພາສາ ຫຼື ການອະທິບາຍ الترجمة التحريرية أو الشفيية 503-823-7700 | www.portlandoregon.gov/bps/71701 Bureau of Planning and Sustainability Innovation. Collaboration. Practical Solutions. www.portlandoregon.gov/bps U.S. POSTAGE >>> PITNEY BOWES City of Portland, Oregon Bureau of Planning and Sustainability 1900 SW 4th Avenue, Suite 7100 ZIP 97204 Portland, Oregon 97201-5380 P514 111 0001392854 JAN 13 2020 **River Plan/South Reach RETURN SERVICE REQUESTED** ERNESTINA FUENMAYER 2386 SW VERMONT ST APT 29 PORTLAND OR 97219 NIXIE 971 FE 1260 0001/22/20 RETURN TO SENDER NOT DELIVERABLE AS ADDRESSED UNABLE TO FORWARD *2929-00437-17-21 BC: 97201538075 RING 114 KRANNET BREARD River Plan/South Reach - Las Portland Planning and Sustainability Commission Hearing February 25, 2020 at 5:00 p.m.* 1900 SW 4th Avenue, Second Floor, Room 2500 *Please call 503-823-7700 one week before the hearing

Why am I receiving this notice?

You are receiving this notice because you have expressed interest in being notified of certain Bureau of Planning and Sustainability projects, you are on one of our advisory groups, or you are a member of a neighborhood or business association.

What is this project about?

This project is an update to the *Willamette Greenway Plan* (1987) for an area along the Willamette River generally south of the Ross Island Bridge to the Portland city limits and the Riverdale/Dunthorpe neighborhood of unincorporated Multnomah County. This 20-year plan includes a future vision, policies, objectives and recommendations, including: Comprehensive Plan policy and map amendments, Zoning Map and Zoning Code changes, and an action plan. The plan also contains Scenic Resources and Natural Resources protection plans to support plan direction.

How can I review this proposal?

The River Plan/South Reach Proposed Draft includes the following:

- Volume 1: Policies, Objectives and Recommendations
- Volume 2: Scenic Resources Protection Plan
- Volume 3: Natural Resources Protection Plan

These documents are available on the project website at <u>www.portland.gov/south-reach</u> Hard copies are available at our office at 1900 SW 4th Avenue, 7th Floor. Contact the bureau receptionist for a copy at 503-823-7700.

How can I comment on this proposal?

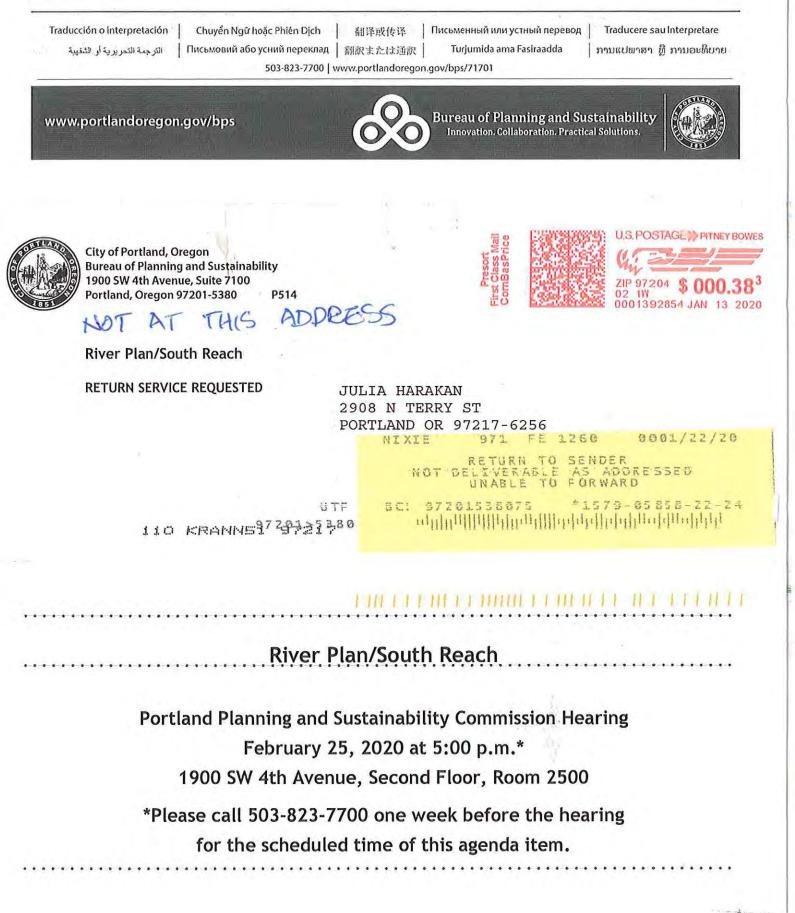
Testify at a Planning and Sustainability Commission hearing on February 25, 2020 at 5 p.m. at 1900 SW Fourth Avenue (SW 4th Avenue and Hall Street), Room 2500. Please call 503-823-7700 a week before the hearing for the specific scheduled time of this agenda item. Metered and pay parking is available in the vicinity. MAX, the Portland Streetcar and many buses serve this building; call Tri-Met at 503-238-7433 or go to their web site at http://www.trimet.org for routes and times.

Submit written testimony to the Planning and Sustainability Commission by Tuesday, February 25, 2020 at 5 p.m. Testimony must include your name and address.

Use the Map App:	Use U.S. Mail:
<u>www.portland.gov/bps/riverplan/mapapp</u> Click on the "Testify" button. Testifying in the Map App is as easy as sending an email.	Portland Planning and Sustainability Commission River Plan/South Reach Testimony 1900 SW 4th Avenue, Suite 7100 Portland, OR 97201

What happens next?

The Planning and Sustainability Commission will consider public comments on this proposal. Commissioners will then forward a recommendation to City Council for consideration and additional public review and comment.



Why am I receiving this notice?

You are receiving this notice because you have expressed interest in being notified of certain Bureau of Planning and Sustainability projects, you are on one of our advisory groups, or you are a member of a neighborhood or business association.

What is this project about?

This project is an update to the *Willamette Greenway Plan* (1987) for an area along the Willamette River generally south of the Ross Island Bridge to the Portland city limits and the Riverdale/Dunthorpe neighborhood of unincorporated Multnomah County. This 20-year plan includes a future vision, policies, objectives and recommendations, including: Comprehensive Plan policy and map amendments, Zoning Map and Zoning Code changes, and an action plan. The plan also contains Scenic Resources and Natural Resources protection plans to support plan direction.

How can I review this proposal?

The River Plan/South Reach Proposed Draft includes the following:

- Volume 1: Policies, Objectives and Recommendations
- Volume 2: Scenic Resources Protection Plan
- Volume 3: Natural Resources Protection Plan

These documents are available on the project website at <u>www.portland.gov/south-reach</u> Hard copies are available at our office at 1900 SW 4th Avenue, 7th Floor. Contact the bureau receptionist for a copy at 503-823-7700.

How can I comment on this proposal?

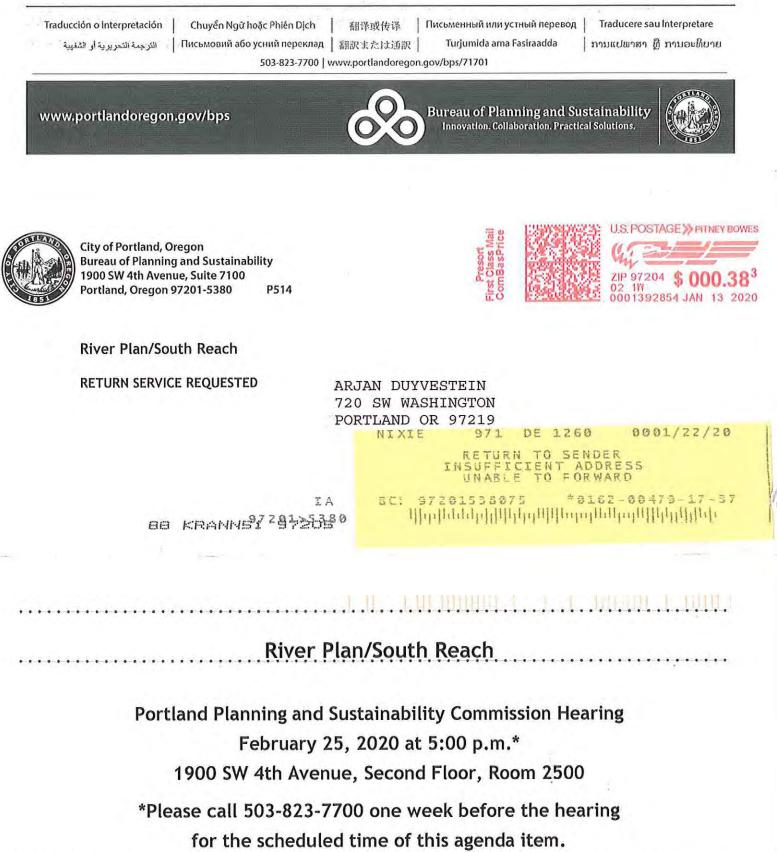
Testify at a Planning and Sustainability Commission hearing on February 25, 2020 at 5 p.m. at 1900 SW Fourth Avenue (SW 4th Avenue and Hall Street), Room 2500. Please call 503-823-7700 a week before the hearing for the specific scheduled time of this agenda item. Metered and pay parking is available in the vicinity. MAX, the Portland Streetcar and many buses serve this building; call Tri-Met at 503-238-7433 or go to their web site at http://www.trimet.org for routes and times.

Submit written testimony to the Planning and Sustainability Commission by Tuesday, February 25, 2020 at 5 p.m. Testimony must include your name and address.

Use the Map App:	Use U.S. Mail:
<u>www.portland.gov/bps/riverplan/mapapp</u> Click on the "Testify" button. Testifying in the Map App is as easy as sending an email.	Portland Planning and Sustainability Commission River Plan/South Reach Testimony 1900 SW 4th Avenue, Suite 7100 Portland, OR 97201

What happens next?

The Planning and Sustainability Commission will consider public comments on this proposal. Commissioners will then forward a recommendation to City Council for consideration and additional public review and comment.



Why am I receiving this notice?

You are receiving this notice because you have expressed interest in being notified of certain Bureau of Planning and Sustainability projects, you are on one of our advisory groups, or you are a member of a neighborhood or business association.

What is this project about?

This project is an update to the *Willamette Greenway Plan* (1987) for an area along the Willamette River generally south of the Ross Island Bridge to the Portland city limits and the Riverdale/Dunthorpe neighborhood of unincorporated Multnomah County. This 20-year plan includes a future vision, policies, objectives and recommendations, including: Comprehensive Plan policy and map amendments, Zoning Map and Zoning Code changes, and an action plan. The plan also contains Scenic Resources and Natural Resources protection plans to support plan direction.

How can I review this proposal?

The River Plan/South Reach Proposed Draft includes the following:

- Volume 1: Policies, Objectives and Recommendations
- Volume 2: Scenic Resources Protection Plan
- Volume 3: Natural Resources Protection Plan

These documents are available on the project website at <u>www.portland.gov/south-reach</u> Hard copies are available at our office at 1900 SW 4th Avenue, 7th Floor. Contact the bureau receptionist for a copy at 503-823-7700.

How can I comment on this proposal?

Testify at a Planning and Sustainability Commission hearing on February 25, 2020 at 5 p.m. at 1900 SW Fourth Avenue (SW 4th Avenue and Hall Street), Room 2500. Please call 503-823-7700 a week before the hearing for the specific scheduled time of this agenda item. Metered and pay parking is available in the vicinity. MAX, the Portland Streetcar and many buses serve this building; call Tri-Met at 503-238-7433 or go to their web site at http://www.trimet.org for routes and times.

Submit written testimony to the Planning and Sustainability Commission by Tuesday, February 25, 2020 at 5 p.m. Testimony must include your name and address.

Use the Map App:	Use U.S. Mail:
<u>www.portland.gov/bps/riverplan/mapapp</u> Click on the "Testify" button. Testifying in the Map App is as easy as sending an email.	Portland Planning and Sustainability Commission River Plan/South Reach Testimony 1900 SW 4th Avenue, Suite 7100 Portland, OR 97201

What happens next?

The Planning and Sustainability Commission will consider public comments on this proposal. Commissioners will then forward a recommendation to City Council for consideration and additional public review and comment.

Traducción o interpretación Chuyển Ngữ hoặc Phiên Dịch Письменный или устный перевод Traducere sau Interpretare 翻译或传译 Письмовий або усний переклад 翻訳または通訳 الترجمة التحريرية أو الشفهية Turjumida ama Fasiraadda ການແປພາສາ ທີ່ ການອະທິບາຍ 503-823-7700 www.portlandoregon.gov/bps/71701 **Bureau of Planning and Sustainability** www.portlandoregon.gov/bps Innovation. Collaboration. Practical Solutions. U.S. POSTAGE >> PITNEY BOWES City of Portland, Oregon Bureau of Planning and Sustainability 1900 SW 4th Avenue, Suite 7100 IP 97204 Portland, Oregon 97201-5380 P514 0001392854 JAN 13 2020 **River Plan/South Reach RETURN SERVICE REQUESTED** WILLIAM ARCHER 2912 NE 12TH AVE PORTLAND OR 97212 8601/22/20 FE 1260 NIXIE 971 RETURN TO SENDER NOT DELIVERABLE AS ADDRESSED UNABLE TO FORWARD *2629-87854-17-28 BC: 97201538075 G.M.D . 9303610770304673 Hafelsty a Jan particular participation of the state of t 100 KRANN597 2022 288 **River Plan/South Reach** Portland Planning and Sustainability Commission Hearing February 25, 2020 at 5:00 p.m.* 1900 SW 4th Avenue, Second Floor, Room 2500 *Please call 503-823-7700 one week before the hearing for the scheduled time of this agenda item.

Why am I receiving this notice?

You are receiving this notice because you have expressed interest in being notified of certain Bureau of Planning and Sustainability projects, you are on one of our advisory groups, or you are a member of a neighborhood or business association.

What is this project about?

This project is an update to the *Willamette Greenway Plan* (1987) for an area along the Willamette River generally south of the Ross Island Bridge to the Portland city limits and the Riverdale/Dunthorpe neighborhood of unincorporated Multnomah County. This 20-year plan includes a future vision, policies, objectives and recommendations, including: Comprehensive Plan policy and map amendments, Zoning Map and Zoning Code changes, and an action plan. The plan also contains Scenic Resources and Natural Resources protection plans to support plan direction.

How can I review this proposal?

The River Plan/South Reach Proposed Draft includes the following:

- Volume 1: Policies, Objectives and Recommendations
- Volume 2: Scenic Resources Protection Plan
- Volume 3: Natural Resources Protection Plan

These documents are available on the project website at <u>www.portland.gov/south-reach</u> Hard copies are available at our office at 1900 SW 4th Avenue, 7th Floor. Contact the bureau receptionist for a copy at 503-823-7700.

How can I comment on this proposal?

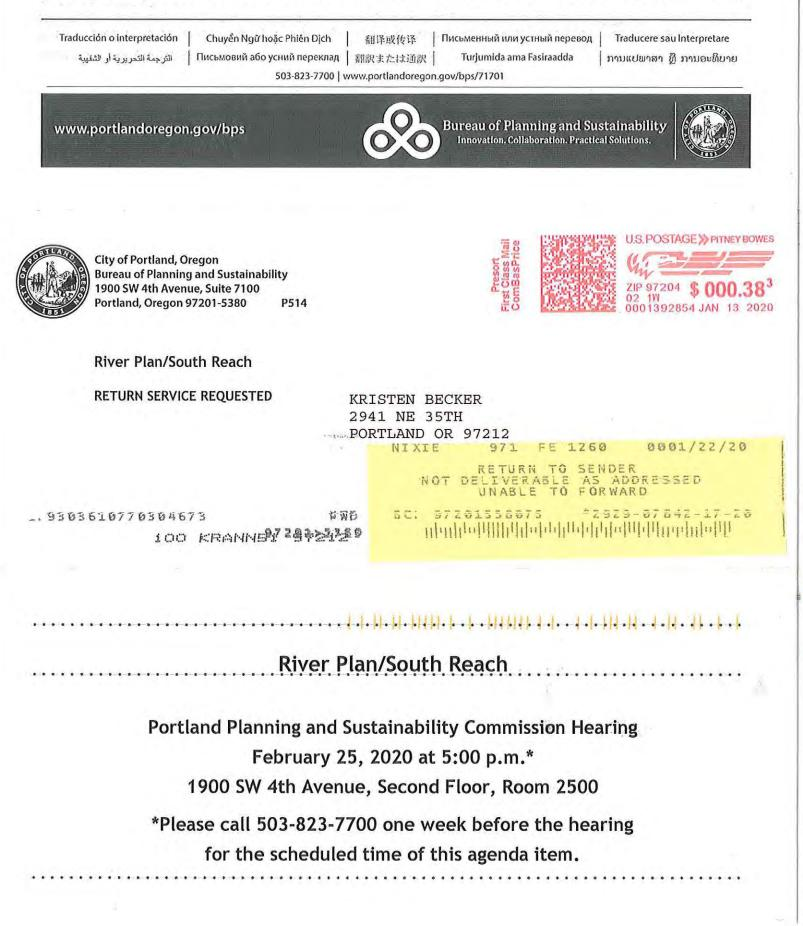
Testify at a Planning and Sustainability Commission hearing on February 25, 2020 at 5 p.m. at 1900 SW Fourth Avenue (SW 4th Avenue and Hall Street), Room 2500. Please call 503-823-7700 a week before the hearing for the specific scheduled time of this agenda item. Metered and pay parking is available in the vicinity. MAX, the Portland Streetcar and many buses serve this building; call Tri-Met at 503-238-7433 or go to their web site at http://www.trimet.org for routes and times.

Submit written testimony to the Planning and Sustainability Commission by Tuesday, February 25, 2020 at 5 p.m. Testimony must include your name and address.

Use the Map App:	Use U.S. Mail:
www.portland.gov/bps/riverplan/mapapp Click on the "Testify" button. Testifying in the Map App is as easy as sending an email.	Portland Planning and Sustainability Commission River Plan/South Reach Testimony 1900 SW 4th Avenue, Suite 7100 Portland, OR 97201

What happens next?

The Planning and Sustainability Commission will consider public comments on this proposal. Commissioners will then forward a recommendation to City Council for consideration and additional public review and comment.



Why am I receiving this notice?

You are receiving this notice because you have expressed interest in being notified of certain Bureau of Planning and Sustainability projects, you are on one of our advisory groups, or you are a member of a neighborhood or business association.

What is this project about?

This project is an update to the *Willamette Greenway Plan* (1987) for an area along the Willamette River generally south of the Ross Island Bridge to the Portland city limits and the Riverdale/Dunthorpe neighborhood of unincorporated Multnomah County. This 20-year plan includes a future vision, policies, objectives and recommendations, including: Comprehensive Plan policy and map amendments, Zoning Map and Zoning Code changes, and an action plan. The plan also contains Scenic Resources and Natural Resources protection plans to support plan direction.

How can I review this proposal?

The River Plan/South Reach Proposed Draft includes the following:

- Volume 1: Policies, Objectives and Recommendations
- Volume 2: Scenic Resources Protection Plan
- Volume 3: Natural Resources Protection Plan

These documents are available on the project website at <u>www.portland.gov/south-reach</u> Hard copies are available at our office at 1900 SW 4th Avenue, 7th Floor. Contact the bureau receptionist for a copy at 503-823-7700.

How can I comment on this proposal?

Testify at a Planning and Sustainability Commission hearing on February 25, 2020 at 5 p.m. at 1900 SW Fourth Avenue (SW 4th Avenue and Hall Street), Room 2500. Please call 503-823-7700 a week before the hearing for the specific scheduled time of this agenda item. Metered and pay parking is available in the vicinity. MAX, the Portland Streetcar and many buses serve this building; call Tri-Met at 503-238-7433 or go to their web site at http://www.trimet.org for routes and times.

Submit written testimony to the Planning and Sustainability Commission by Tuesday, February 25, 2020 at 5 p.m. Testimony must include your name and address.

Use the Map App:	Use U.S. Mail:
www.portland.gov/bps/riverplan/mapapp Click on the "Testify" button. Testifying in the Map App is as easy as sending an email.	Portland Planning and Sustainability Commission River Plan/South Reach Testimony 1900 SW 4th Avenue, Suite 7100 Portland, OR 97201

What happens next?

The Planning and Sustainability Commission will consider public comments on this proposal. Commissioners will then forward a recommendation to City Council for consideration and additional public review and comment.

Traducere sau Interpretare Traducción o interpretación Chuyển Ngữ hoặc Phién Dịch 翻译或传译 Письменный или устный перевод Письмовий або усний переклад | 翻訳または通訳 | Turjumida ama Fasiraadda ການແປພາສາ ທີ່ ການອະທິບາຍ الترجمة التحريرية أو الشفيية 503-823-7700 | www.portlandoregon.gov/bps/71701 **Bureau of Planning and Sustainability** www.portlandoregon.gov/bps Innovation. Collaboration. Practical Solutions. FC 泥TL 鸟剧D U.S. POSTAGE >> PITNEY BOWES OR 972 City of Portland, Oregon Bureau of Planning and Sustainability 15 348 2020 1900 SW 4th Avenue, Suite 7100 ZIP 97204 戶納31 \$ 000 Portland, Oregon 97201-5380 P514 -1W 0001392854 JAN 13 2020 **River Plan/South Reach RETURN SERVICE REQUESTED** KERRIE STANDLEE 4900 SW GRIFFITH DR STE 205 BEAVERTON OR 97005-2924 971 FE 1260 NIXIE 0001/22/20 RETURN TO SENDER NOT DELIVERABLE AS ADDRESSED UNABLE TO FORWARD UTF BC: 97201538075 *1267-06372-15-41 10 KRANN5972970280 **River Plan/South Reach** Portland Planning and Sustainability Commission Hearing February 25, 2020 at 5:00 p.m.* 1900 SW 4th Avenue, Second Floor, Room 2500

*Please call 503-823-7700 one week before the hearing

Why am I receiving this notice?

You are receiving this notice because you have expressed interest in being notified of certain Bureau of Planning and Sustainability projects, you are on one of our advisory groups, or you are a member of a neighborhood or business association.

What is this project about?

This project is an update to the *Willamette Greenway Plan* (1987) for an area along the Willamette River generally south of the Ross Island Bridge to the Portland city limits and the Riverdale/Dunthorpe neighborhood of unincorporated Multnomah County. This 20-year plan includes a future vision, policies, objectives and recommendations, including: Comprehensive Plan policy and map amendments, Zoning Map and Zoning Code changes, and an action plan. The plan also contains Scenic Resources and Natural Resources protection plans to support plan direction.

How can I review this pronosal?

The River Plan/South Reach Proposed Draft includes the following:

- Volume 1: Policies, Objectives and Recommendations
- Volume 2: Scenic Resources Protection Plan
- Volume 3: Natural Resources Protection Plan

These documents are available on the project website at <u>www.portland.gov/south-reach</u> Hard copies are available at our office at 1900 SW 4th Avenue, 7th Floor. Contact the bureau receptionist for a copy at 503-823-7700.

How can I comment on this proposal?

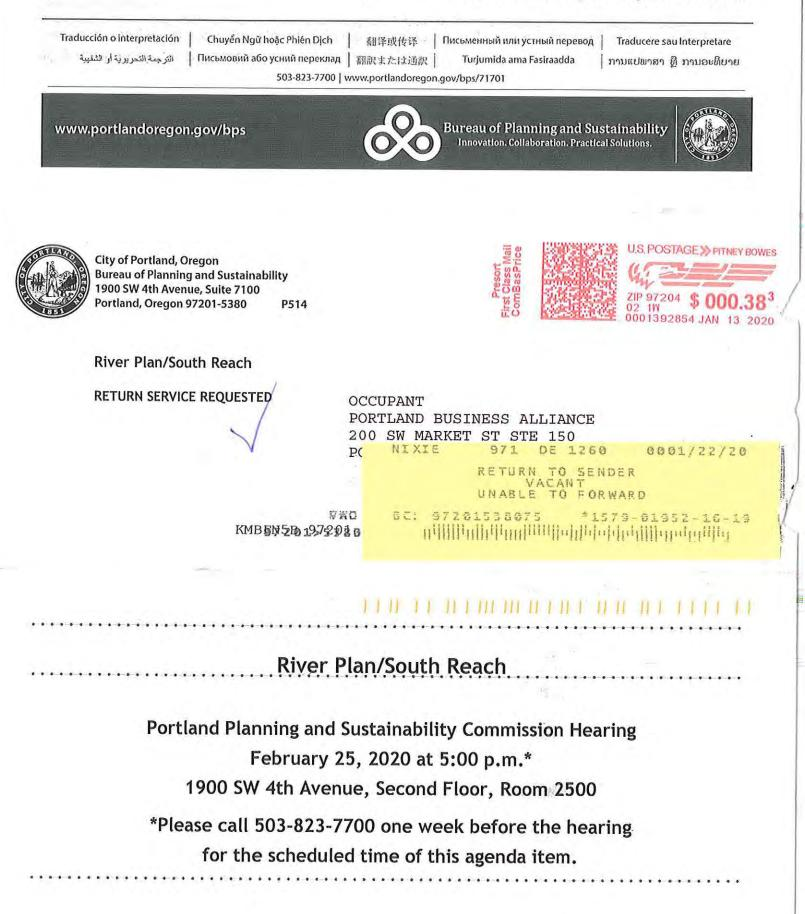
Testify at a Planning and Sustainability Commission hearing on February 25, 2020 at 5 p.m. at 1900 SW Fourth Avenue (SW 4th Avenue and Hall Street), Room 2500. Please call 503-823-7700 a week before the hearing for the specific scheduled time of this agenda item. Metered and pay parking is available in the vicinity. MAX, the Portland Streetcar and many buses serve this building; call Tri-Met at 503-238-7433 or go to their web site at http://www.trimet.org for routes and times.

Submit written testimony to the Planning and Sustainability Commission by Tuesday, February 25, 2020 at 5 p.m. Testimony must include your name and address.

Use the Map App:	Use U.S. Mail:
<u>www.portland.gov/bps/riverplan/mapapp</u> Click on the "Testify" button. Testifying in the Map App is as easy as sending an email.	Portland Planning and Sustainability Commission River Plan/South Reach Testimony 1900 SW 4th Avenue, Suite 7100 Portland, OR 97201

What happens next?

The Planning and Sustainability Commission will consider public comments on this proposal. Commissioners will then forward a recommendation to City Council for consideration and additional public review and comment.



Why am I receiving this notice?

You are receiving this notice because you have expressed interest in being notified of certain Bureau of Planning and Sustainability projects, you are on one of our advisory groups, or you are a member of a neighborhood or business association.

What is this project about?

This project is an update to the *Willamette Greenway Plan* (1987) for an area along the Willamette River generally south of the Ross Island Bridge to the Portland city limits and the Riverdale/Dunthorpe neighborhood of unincorporated Multnomah County. This 20-year plan includes a future vision, policies, objectives and recommendations, including: Comprehensive Plan policy and map amendments, Zoning Map and Zoning Code changes, and an action plan. The plan also contains Scenic Resources and Natural Resources protection plans to support plan direction.

How can I review this proposal?

The River Plan/South Reach Proposed Draft includes the following:

- Volume 1: Policies, Objectives and Recommendations
- Volume 2: Scenic Resources Protection Plan
- Volume 3: Natural Resources Protection Plan

These documents are available on the project website at <u>www.portland.gov/south-reach</u> Hard copies are available at our office at 1900 SW 4th Avenue, 7th Floor. Contact the bureau receptionist for a copy at 503-823-7700.

How can I comment on this proposal?

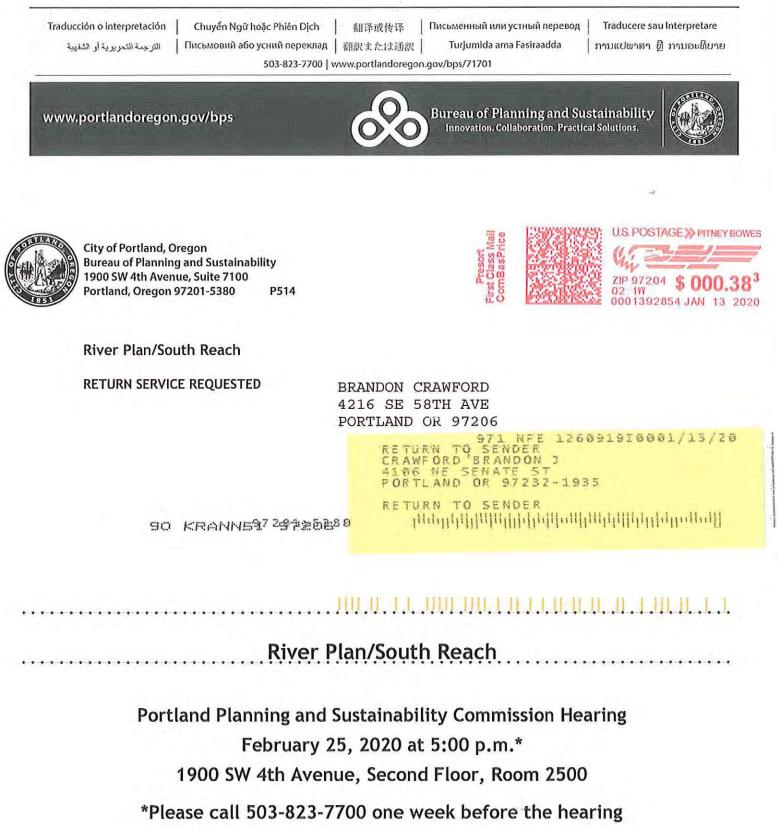
Testify at a Planning and Sustainability Commission hearing on February 25, 2020 at 5 p.m. at 1900 SW Fourth Avenue (SW 4th Avenue and Hall Street), Room 2500. Please call 503-823-7700 a week before the hearing for the specific scheduled time of this agenda item. Metered and pay parking is available in the vicinity. MAX, the Portland Streetcar and many buses serve this building; call Tri-Met at 503-238-7433 or go to their web site at http://www.trimet.org for routes and times.

Submit written testimony to the Planning and Sustainability Commission by Tuesday, February 25, 2020 at 5 p.m. Testimony must include your name and address.

Use the Map App:	Use U.S. Mail:
<u>www.portland.gov/bps/riverplan/mapapp</u> Click on the "Testify" button. Testifying in the Map App is as easy as sending an email.	Portland Planning and Sustainability Commission River Plan/South Reach Testimony 1900 SW 4th Avenue, Suite 7100 Portland, OR 97201

What happens next?

The Planning and Sustainability Commission will consider public comments on this proposal. Commissioners will then forward a recommendation to City Council for consideration and additional public review and comment.



Why am I receiving this notice?

You are receiving this notice because you have expressed interest in being notified of certain Bureau of Planning and Sustainability projects, you are on one of our advisory groups, or you are a member of a neighborhood or business association.

What is this project about?

This project is an update to the *Willamette Greenway Plan* (1987) for an area along the Willamette River generally south of the Ross Island Bridge to the Portland city limits and the Riverdale/Dunthorpe neighborhood of unincorporated Multnomah County. This 20-year plan includes a future vision, policies, objectives and recommendations, including: Comprehensive Plan policy and map amendments, Zoning Map and Zoning Code changes, and an action plan. The plan also contains Scenic Resources and Natural Resources protection plans to support plan direction.

How can I review this proposal?

The River Plan/South Reach Proposed Draft includes the following:

- Volume 1: Policies, Objectives and Recommendations
- Volume 2: Scenic Resources Protection Plan
- Volume 3: Natural Resources Protection Plan

These documents are available on the project website at <u>www.portland.gov/south-reach</u> Hard copies are available at our office at 1900 SW 4th Avenue, 7th Floor. Contact the bureau receptionist for a copy at 503-823-7700.

How can I comment on this proposal?

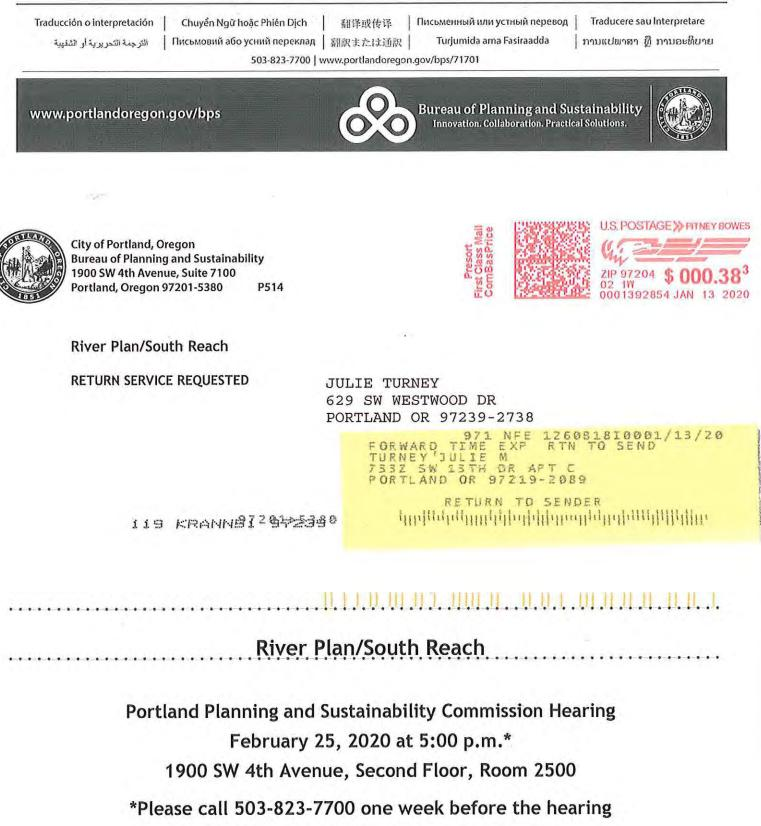
Testify at a Planning and Sustainability Commission hearing on February 25, 2020 at 5 p.m. at 1900 SW Fourth Avenue (SW 4th Avenue and Hall Street), Room 2500. Please call 503-823-7700 a week before the hearing for the specific scheduled time of this agenda item. Metered and pay parking is available in the vicinity. MAX, the Portland Streetcar and many buses serve this building; call Tri-Met at 503-238-7433 or go to their web site at http://www.trimet.org for routes and times.

Submit written testimony to the Planning and Sustainability Commission by Tuesday, February 25, 2020 at 5 p.m. Testimony must include your name and address.

Use the Map App:	Use U.S. Mail:
<u>www.portland.gov/bps/riverplan/mapapp</u> Click on the "Testify" button. Testifying in the Map App is as easy as sending an email.	Portland Planning and Sustainability Commission River Plan/South Reach Testimony 1900 SW 4th Avenue, Suite 7100 Portland, OR 97201

What happens next?

The Planning and Sustainability Commission will consider public comments on this proposal. Commissioners will then forward a recommendation to City Council for consideration and additional public review and comment.



Why am I receiving this notice?

You are receiving this notice because you have expressed interest in being notified of certain Bureau of Planning and Sustainability projects, you are on one of our advisory groups, or you are a member of a neighborhood or business association.

What is this project about?

This project is an update to the *Willamette Greenway Plan* (1987) for an area along the Willamette River generally south of the Ross Island Bridge to the Portland city limits and the Riverdale/Dunthorpe neighborhood of unincorporated Multnomah County. This 20-year plan includes a future vision, policies, objectives and recommendations, including: Comprehensive Plan policy and map amendments, Zoning Map and Zoning Code changes, and an action plan. The plan also contains Scenic Resources and Natural Resources protection plans to support plan direction.

How can I review this proposal?

The River Plan/South Reach Proposed Draft includes the following:

- Volume 1: Policies, Objectives and Recommendations
- Volume 2: Scenic Resources Protection Plan
- Volume 3: Natural Resources Protection Plan

These documents are available on the project website at <u>www.portland.gov/south-reach</u> Hard copies are available at our office at 1900 SW 4th Avenue, 7th Floor. Contact the bureau receptionist for a copy at 503-823-7700.

How can I comment on this proposal?

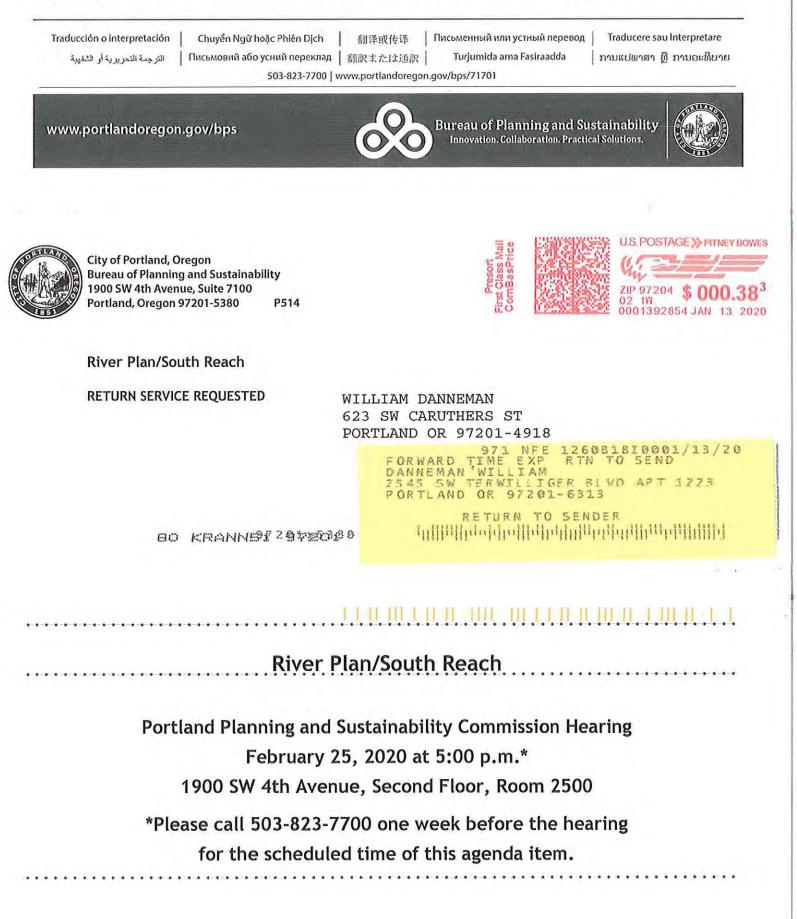
Testify at a Planning and Sustainability Commission hearing on February 25, 2020 at 5 p.m. at 1900 SW Fourth Avenue (SW 4th Avenue and Hall Street), Room 2500. Please call 503-823-7700 a week before the hearing for the specific scheduled time of this agenda item. Metered and pay parking is available in the vicinity. MAX, the Portland Streetcar and many buses serve this building; call Tri-Met at 503-238-7433 or go to their web site at http://www.trimet.org for routes and times.

Submit written testimony to the Planning and Sustainability Commission by Tuesday, February 25, 2020 at 5 p.m. Testimony must include your name and address.

Use the Map App:	Use U.S. Mail:
<u>www.portland.gov/bps/riverplan/mapapp</u> Click on the "Testify" button. Testifying in the Map App is as easy as sending an email.	Portland Planning and Sustainability Commission River Plan/South Reach Testimony 1900 SW 4th Avenue, Suite 7100 Portland, OR 97201

What happens next?

The Planning and Sustainability Commission will consider public comments on this proposal. Commissioners will then forward a recommendation to City Council for consideration and additional public review and comment.



Why am I receiving this notice?

You are receiving this notice because you have expressed interest in being notified of certain Bureau of Planning and Sustainability projects, you are on one of our advisory groups, or you are a member of a neighborhood or business association.

What is this project about?

This project is an update to the *Willamette Greenway Plan* (1987) for an area along the Willamette River generally south of the Ross Island Bridge to the Portland city limits and the Riverdale/Dunthorpe neighborhood of unincorporated Multnomah County. This 20-year plan includes a future vision, policies, objectives and recommendations, including: Comprehensive Plan policy and map amendments, Zoning Map and Zoning Code changes, and an action plan. The plan also contains Scenic Resources and Natural Resources protection plans to support plan direction.

How can I review this proposal?

The River Plan/South Reach Proposed Draft includes the following:

- Volume 1: Policies, Objectives and Recommendations
- Volume 2: Scenic Resources Protection Plan
- Volume 3: Natural Resources Protection Plan

These documents are available on the project website at <u>www.portland.gov/south-reach</u> Hard copies are available at our office at 1900 SW 4th Avenue, 7th Floor. Contact the bureau receptionist for a copy at 503-823-7700.

How can I comment on this proposal?

Testify at a Planning and Sustainability Commission hearing on February 25, 2020 at 5 p.m. at 1900 SW Fourth Avenue (SW 4th Avenue and Hall Street), Room 2500. Please call 503-823-7700 a week before the hearing for the specific scheduled time of this agenda item. Metered and pay parking is available in the vicinity. MAX, the Portland Streetcar and many buses serve this building; call Tri-Met at 503-238-7433 or go to their web site at http://www.trimet.org for routes and times.

Submit written testimony to the Planning and Sustainability Commission by Tuesday, February 25, 2020 at 5 p.m. Testimony must include your name and address.

Use the Map App:	Use U.S. Mail:
<u>www.portland.gov/bps/riverplan/mapapp</u> Click on the "Testify" button. Testifying in the Map App is as easy as sending an email.	Portland Planning and Sustainability Commission River Plan/South Reach Testimony 1900 SW 4th Avenue, Suite 7100 Portland, OR 97201

What happens next?

The Planning and Sustainability Commission will consider public comments on this proposal. Commissioners will then forward a recommendation to City Council for consideration and additional public review and comment.

Chuyển Ngữ hoặc Phiên Dịch 翻译或传译 Письменный или устный перевод Traducere sau Interpretare Traducción o interpretación الترجمة التحريرية أو الشفيية 1 Письмовий або усний переклад 翻訳または通訳 Turjumida ama Fasiraadda ການແປພາສາ ຫຼື ການອະທິບາຍ 503-823-7700 www.portlandoregon.gov/bps/71701 Bureau of Planning and Sustainability www.portlandoregon.gov/bps Innovation. Collaboration. Practical Solutions. U.S. POSTAGE >>> PITNEY BOWES City of Portland, Oregon Basp **Bureau of Planning and Sustainability** 1900 SW 4th Avenue, Suite 7100 ZIP 97204 \$ 00 Portland, Oregon 97201-5380 P514 0001392854 JAN 13 2020 **River Plan/South Reach RETURN SERVICE REQUESTED** JAMES DUBBERLY 2217 SE TIBBETTS PORTLAND OR 97202 RETURN TO SEND NFE 126051910001/14/20 SENDER 244 000 NE 42ND AVE STE D ORTLAND OR 97213-1359 ETURN TO SENDER 02 KRANNBI 2942320 **River Plan/South Reach** Portland Planning and Sustainability Commission Hearing February 25, 2020 at 5:00 p.m.* 1900 SW 4th Avenue, Second Floor, Room 2500

*Please call 503-823-7700 one week before the hearing

Why am I receiving this notice?

You are receiving this notice because you have expressed interest in being notified of certain Bureau of Planning and Sustainability projects, you are on one of our advisory groups, or you are a member of a neighborhood or business association.

What is this project about?

This project is an update to the *Willamette Greenway Plan* (1987) for an area along the Willamette River generally south of the Ross Island Bridge to the Portland city limits and the Riverdale/Dunthorpe neighborhood of unincorporated Multnomah County. This 20-year plan includes a future vision, policies, objectives and recommendations, including: Comprehensive Plan policy and map amendments, Zoning Map and Zoning Code changes, and an action plan. The plan also contains Scenic Resources and Natural Resources protection plans to support plan direction.

How can I review this proposal?

The River Plan/South Reach Proposed Draft includes the following:

- Volume 1: Policies, Objectives and Recommendations
- Volume 2: Scenic Resources Protection Plan
- Volume 3: Natural Resources Protection Plan

These documents are available on the project website at <u>www.portland.gov/south-reach</u> Hard copies are available at our office at 1900 SW 4th Avenue, 7th Floor. Contact the bureau receptionist for a copy at 503-823-7700.

How can I comment on this proposal?

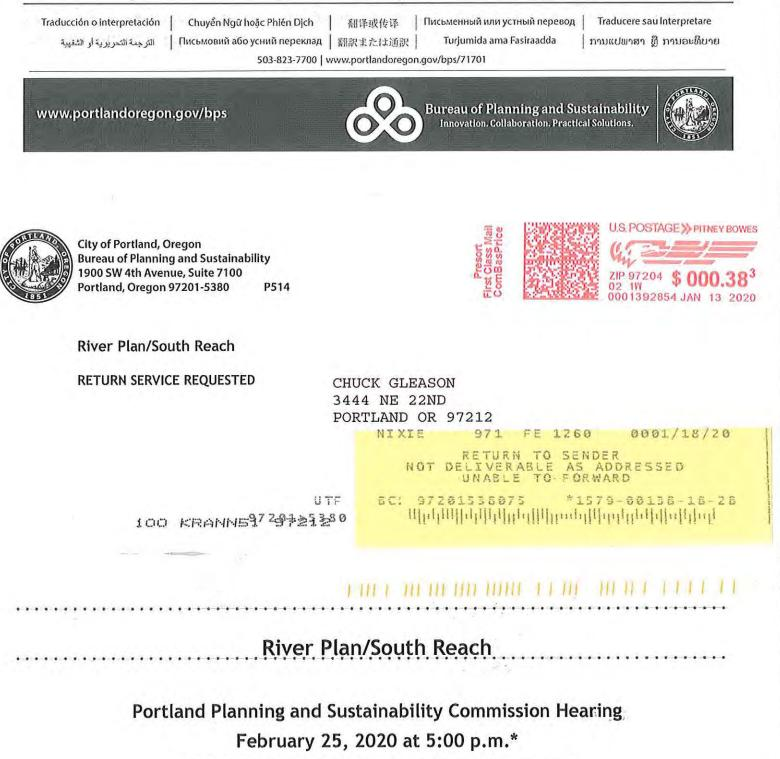
Testify at a Planning and Sustainability Commission hearing on February 25, 2020 at 5 p.m. at 1900 SW Fourth Avenue (SW 4th Avenue and Hall Street), Room 2500. Please call 503-823-7700 a week before the hearing for the specific scheduled time of this agenda item. Metered and pay parking is available in the vicinity. MAX, the Portland Streetcar and many buses serve this building; call Tri-Met at 503-238-7433 or go to their web site at <u>http://www.trimet.org</u> for routes and times.

Submit written testimony to the Planning and Sustainability Commission by Tuesday, February 25, 2020 at 5 p.m. Testimony must include your name and address.

Use the Map App:	Use U.S. Mail:
<u>www.portland.gov/bps/riverplan/mapapp</u> Click on the "Testify" button. Testifying in the Map App is as easy as sending an email.	Portland Planning and Sustainability Commission River Plan/South Reach Testimony 1900 SW 4th Avenue, Suite 7100 Portland, OR 97201

What happens next?

The Planning and Sustainability Commission will consider public comments on this proposal. Commissioners will then forward a recommendation to City Council for consideration and additional public review and comment.



1900 SW 4th Avenue, Second Floor, Room 2500

*Please call 503-823-7700 one week before the hearing

Why am I receiving this notice?

You are receiving this notice because you have expressed interest in being notified of certain Bureau of Planning and Sustainability projects, you are on one of our advisory groups, or you are a member of a neighborhood or business association.

What is this project about?

This project is an update to the *Willamette Greenway Plan* (1987) for an area along the Willamette River generally south of the Ross Island Bridge to the Portland city limits and the Riverdale/Dunthorpe neighborhood of unincorporated Multnomah County. This 20-year plan includes a future vision, policies, objectives and recommendations, including: Comprehensive Plan policy and map amendments, Zoning Map and Zoning Code changes, and an action plan. The plan also contains Scenic Resources and Natural Resources protection plans to support plan direction.

How can I review this proposal?

The River Plan/South Reach Proposed Draft includes the following:

- Volume 1: Policies, Objectives and Recommendations
- Volume 2: Scenic Resources Protection Plan
- Volume 3: Natural Resources Protection Plan

These documents are available on the project website at www.portland.gov/south-reach Hard copies are available at our office at 1900 SW 4th Avenue, 7th Floor. Contact the bureau receptionist for a copy at 503-823-7700.

How can I comment on this proposal?


Testify at a Planning and Sustainability Commission hearing on February 25, 2020 at 5 p.m. at 1900 SW Fourth Avenue (SW 4th Avenue and Hall Street), Room 2500. Please call 503-823-7700 a week before the hearing for the specific scheduled time of this agenda item. Metered and pay parking is available in the vicinity. MAX, the Portland Streetcar and many buses serve this building; call Tri-Met at 503-238-7433 or go to their web site at <u>http://www.trimet.org</u> for routes and times.

Submit written testimony to the Planning and Sustainability Commission by Tuesday, February 25, 2020 at 5 p.m. Testimony must include your name and address.

Use the Map App:	Use U.S. Mail:
<u>www.portland.gov/bps/riverplan/mapapp</u> Click on the "Testify" button. Testifying in the Map App is as easy as sending an email.	Portland Planning and Sustainability Commission River Plan/South Reach Testimony 1900 SW 4th Avenue, Suite 7100 Portland, OR 97201

What happens next?

The Planning and Sustainability Commission will consider public comments on this proposal. Commissioners will then forward a recommendation to City Council for consideration and additional public review and comment.



Why am I receiving this notice?

You are receiving this notice because you have expressed interest in being notified of certain Bureau of Planning and Sustainability projects, you are on one of our advisory groups, or you are a member of a neighborhood or business association.

What is this project about?

This project is an update to the *Willamette Greenway Plan* (1987) for an area along the Willamette River generally south of the Ross Island Bridge to the Portland city limits and the Riverdale/Dunthorpe neighborhood of unincorporated Multnomah County. This 20-year plan includes a future vision, policies, objectives and recommendations, including: Comprehensive Plan policy and map amendments, Zoning Map and Zoning Code changes, and an action plan. The plan also contains Scenic Resources and Natural Resources protection plans to support plan direction.

How can I review this proposal?

The River Plan/South Reach Proposed Draft includes the following:

- Volume 1: Policies, Objectives and Recommendations
- Volume 2: Scenic Resources Protection Plan
- Volume 3: Natural Resources Protection Plan

These documents are available on the project website at <u>www.portland.gov/south-reach</u> Hard copies are available at our office at 1900 SW 4th Avenue, 7th Floor. Contact the bureau receptionist for a copy at 503-823-7700.

How can I comment on this proposal?

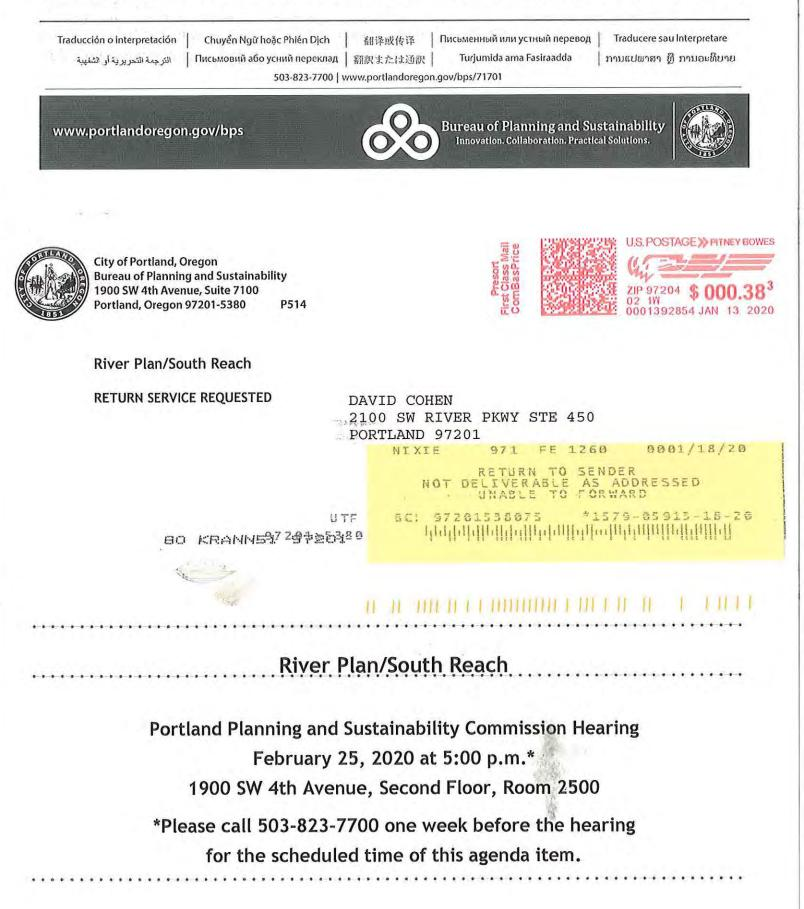
Testify at a Planning and Sustainability Commission hearing on February 25, 2020 at 5 p.m. at 1900 SW Fourth Avenue (SW 4th Avenue and Hall Street), Room 2500. Please call 503-823-7700 a week before the hearing for the specific scheduled time of this agenda item. Metered and pay parking is available in the vicinity. MAX, the Portland Streetcar and many buses serve this building; call Tri-Met at 503-238-7433 or go to their web site at http://www.trimet.org for routes and times.

Submit written testimony to the Planning and Sustainability Commission by Tuesday, February 25, 2020 at 5 p.m. Testimony must include your name and address.

Use the Map App:	Use U.S. Mail:
<u>www.portland.gov/bps/riverplan/mapapp</u> Click on the "Testify" button. Testifying in the Map App is as easy as sending an email.	Portland Planning and Sustainability Commission River Plan/South Reach Testimony 1900 SW 4th Avenue, Suite 7100 Portland, OR 97201

What happens next?

The Planning and Sustainability Commission will consider public comments on this proposal. Commissioners will then forward a recommendation to City Council for consideration and additional public review and comment.



Why am I receiving this notice?

You are receiving this notice because you have expressed interest in being notified of certain Bureau of Planning and Sustainability projects, you are on one of our advisory groups, or you are a member of a neighborhood or business association.

What is this project about?

This project is an update to the *Willamette Greenway Plan* (1987) for an area along the Willamette River generally south of the Ross Island Bridge to the Portland city limits and the Riverdale/Dunthorpe neighborhood of unincorporated Multnomah County. This 20-year plan includes a future vision, policies, objectives and recommendations, including: Comprehensive Plan policy and map amendments, Zoning Map and Zoning Code changes, and an action plan. The plan also contains Scenic Resources and Natural Resources protection plans to support plan direction.

How can I review the posal?

The River Plan/South Reach Proposed Draft includes the following:

- Volume 1: Policies, Objectives and Recommendations
- Volume 2: Scenic Resources Protection Plan
- Volume 3: Natural Resources Protection Plan

These documents are available on the project website at <u>www.portland.gov/south-reach</u> Hard copies are available at our office at 1900 SW 4th Avenue, 7th Floor. Contact the bureau receptionist for a copy at 503-823-7700.

How can I comment on this proposal?

Testify at a Planning and Sustainability Commission hearing on February 25, 2020 at 5 p.m. at 1900 SW Fourth Avenue (SW 4th Avenue and Hall Street), Room 2500. Please call 503-823-7700 a week before the hearing for the specific scheduled time of this agenda item. Metered and pay parking is available in the vicinity. MAX, the Portland Streetcar and many buses serve this building; call Tri-Met at 503-238-7433 or go to their web site at http://www.trimet.org for routes and times.

Submit written testimony to the Planning and Sustainability Commission by Tuesday, February 25, 2020 at 5 p.m. Testimony must include your name and address.

Use the Map App:	Use U.S. Mail:
<u>www.portland.gov/bps/riverplan/mapapp</u> Click on the "Testify" button. Testifying in the Map App is as easy as sending an email.	Portland Planning and Sustainability Commission River Plan/South Reach Testimony 1900 SW 4th Avenue, Suite 7100 Portland, OR 97201

What happens next?

The Planning and Sustainability Commission will consider public comments on this proposal. Commissioners will then forward a recommendation to City Council for consideration and additional public review and comment.



1900 SW 4th Avenue, Second Floor, Room 2500

*Please call 503-823-7700 one week before the hearing

Why am I receiving this notice?

You are receiving this notice because you have expressed interest in being notified of certain Bureau of Planning and Sustainability projects, you are on one of our advisory groups, or you are a member of a neighborhood or business association.

What is this project about?

This project is an update to the *Willamette Greenway Plan* (1987) for an area along the Willamette River generally south of the Ross Island Bridge to the Portland city limits and the Riverdale/Dunthorpe neighborhood of unincorporated Multnomah County. This 20-year plan includes a future vision, policies, objectives and recommendations, including: Comprehensive Plan policy and map amendments, Zoning Map and Zoning Code changes, and an action plan. The plan also contains Scenic Resources and Natural Resources protection plans to support plan direction.

How can I review this proposal?

The River Plan/South Reach Proposed Draft includes the following:

- Volume 1: Policies, Objectives and Recommendations
- Volume 2: Scenic Resources Protection Plan
- Volume 3: Natural Resources Protection Plan

These documents are available on the project website at <u>www.portland.gov/south-reach</u> Hard copies are available at our office at 1900 SW 4th Avenue, 7th Floor. Contact the bureau receptionist for a copy at 503-823-7700.

How can I comment on this proposal?

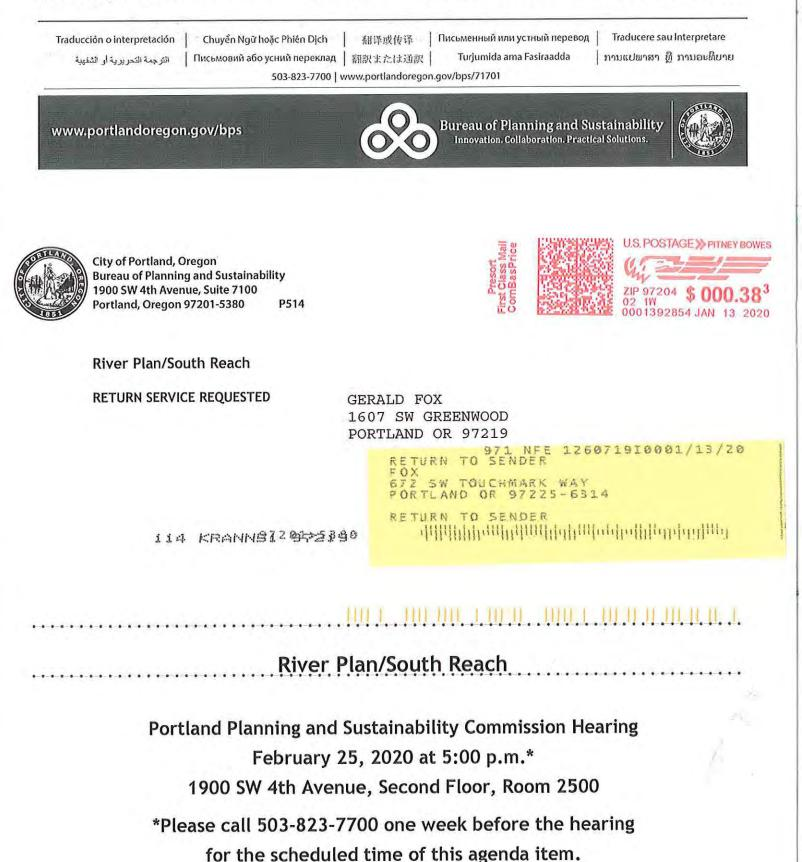
Testify at a Planning and Sustainability Commission hearing on February 25, 2020 at 5 p.m. at 1900 SW Fourth Avenue (SW 4th Avenue and Hall Street), Room 2500. Please call 503-823-7700 a week before the hearing for the specific scheduled time of this agenda item. Metered and pay parking is available in the vicinity. MAX, the Portland Streetcar and many buses serve this building; call Tri-Met at 503-238-7433 or go to their web site at http://www.trimet.org for routes and times.

Submit written testimony to the Planning and Sustainability Commission by Tuesday, February 25, 2020 at 5 p.m. Testimony must include your name and address.

Use the Map App:	Use U.S. Mail:
<u>www.portland.gov/bps/riverplan/mapapp</u> Click on the "Testify" button. Testifying in the Map App is as easy as sending an email.	Portland Planning and Sustainability Commission River Plan/South Reach Testimony 1900 SW 4th Avenue, Suite 7100 Portland, OR 97201

What happens next?

The Planning and Sustainability Commission will consider public comments on this proposal. Commissioners will then forward a recommendation to City Council for consideration and additional public review and comment.



10

Why am I receiving this notice?

You are receiving this notice because you have expressed interest in being notified of certain Bureau of Planning and Sustainability projects, you are on one of our advisory groups, or you are a member of a neighborhood or business association.

What is this project about?

This project is an update to the *Willamette Greenway Plan* (1987) for an area along the Willamette River generally south of the Ross Island Bridge to the Portland city limits and the Riverdale/Dunthorpe neighborhood of unincorporated Multnomah County. This 20-year plan includes a future vision, policies, objectives and recommendations, including: Comprehensive Plan policy and map amendments, Zoning Map and Zoning Code changes, and an action plan. The plan also contains Scenic Resources and Natural Resources protection plans to support plan direction.

How can I review this proposal?

The River Plan/South Reach Proposed Draft includes the following:

- Volume 1: Policies, Objectives and Recommendations
- Volume 2: Scenic Resources Protection Plan
- Volume 3: Natural Resources Protection Plan

These documents are available on the project website at <u>www.portland.gov/south-reach</u> Hard copies are available at our office at 1900 SW 4th Avenue, 7th Floor. Contact the bureau receptionist for a copy at 503-823-7700.

How can I comment on this proposal?

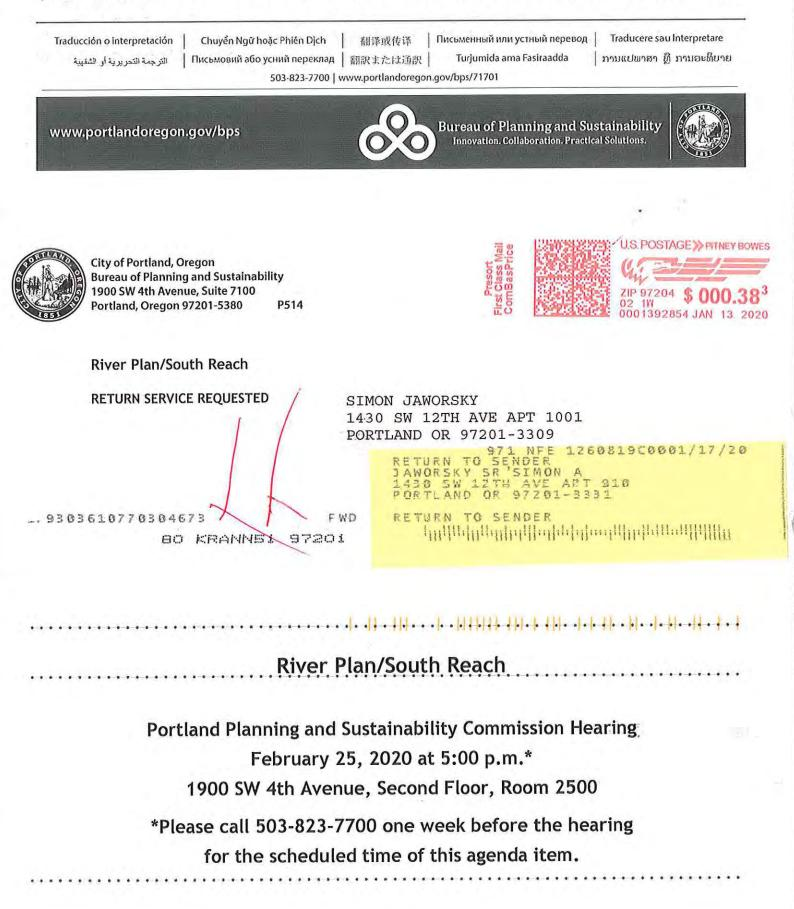
Testify at a Planning and Sustainability Commission hearing on February 25, 2020 at 5 p.m. at 1900 SW Fourth Avenue (SW 4th Avenue and Hall Street), Room 2500. Please call 503-823-7700 a week before the hearing for the specific scheduled time of this agenda item. Metered and pay parking is available in the vicinity. MAX, the Portland Streetcar and many buses serve this building; call Tri-Met at 503-238-7433 or go to their web site at http://www.trimet.org for routes and times.

Submit written testimony to the Planning and Sustainability Commission by Tuesday, February 25, 2020 at 5 p.m. Testimony must include your name and address.

Use the Map App:	Use U.S. Mail:
<u>www.portland.gov/bps/riverplan/mapapp</u> Click on the "Testify" button. Testifying in the Map App is as easy as sending an email.	Portland Planning and Sustainability Commission River Plan/South Reach Testimony 1900 SW 4th Avenue, Suite 7100 Portland, OR 97201

What happens next?

The Planning and Sustainability Commission will consider public comments on this proposal. Commissioners will then forward a recommendation to City Council for consideration and additional public review and comment.



Why am I receiving this notice?

You are receiving this notice because you have expressed interest in being notified of certain Bureau of Planning and Sustainability projects, you are on one of our advisory groups, or you are a member of a neighborhood or business association.

What is this project about?

This project is an update to the *Willamette Greenway Plan* (1987) for an area along the Willamette River generally south of the Ross Island Bridge to the Portland city limits and the Riverdale/Dunthorpe neighborhood of unincorporated Multnomah County. This 20-year plan includes a future vision, policies, objectives and recommendations, including: Comprehensive Plan policy and map amendments, Zoning Map and Zoning Code changes, and an action plan. The plan also contains Scenic Resources and Natural Resources protection plans to support plan direction.

How can I review this proposal?

The River Plan/South Reach Proposed Draft includes the following:

- Volume 1: Policies, Objectives and Recommendations
- Volume 2: Scenic Resources Protection Plan
- Volume 3: Natural Resources Protection Plan

These documents are available on the project website at <u>www.portland.gov/south-reach</u> Hard copies are available at our office at 1900 SW 4th Avenue, 7th Floor. Contact the bureau receptionist for a copy at 503-823-7700.

How can I comment on this proposal?

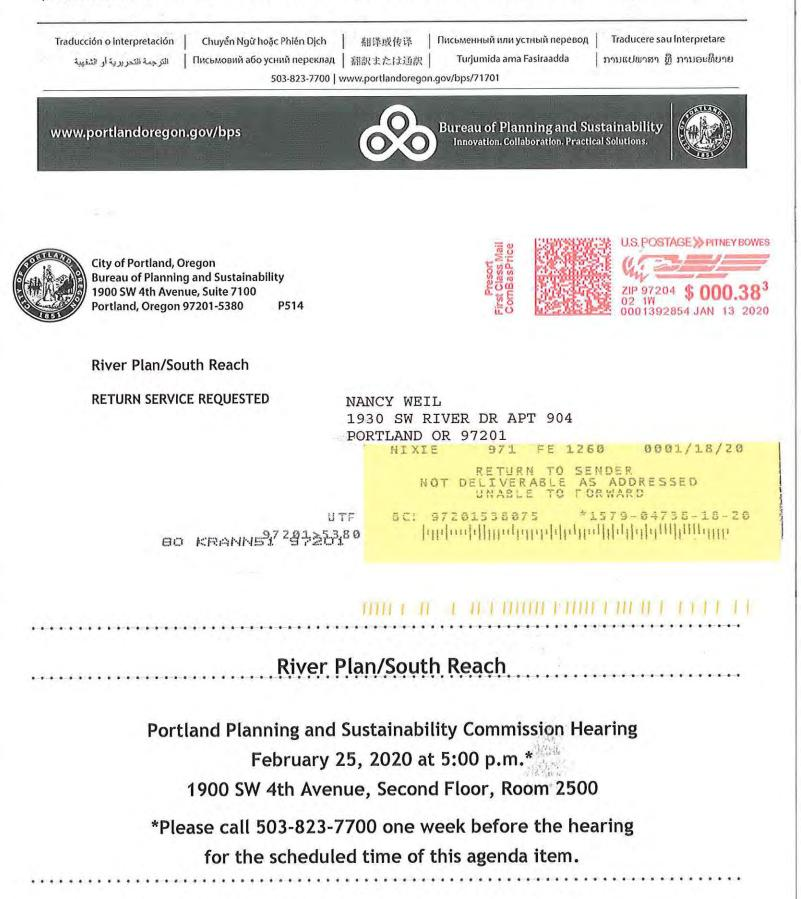
Testify at a Planning and Sustainability Commission hearing on February 25, 2020 at 5 p.m. at 1900 SW Fourth Avenue (SW 4th Avenue and Hall Street), Room 2500. Please call 503-823-7700 a week before the hearing for the specific scheduled time of this agenda item. Metered and pay parking is available in the vicinity. MAX, the Portland Streetcar and many buses serve this building; call Tri-Met at 503-238-7433 or go to their web site at http://www.trimet.org for routes and times.

Submit written testimony to the Planning and Sustainability Commission by Tuesday, February 25, 2020 at 5 p.m. Testimony must include your name and address.

Use the Map App:	Use U.S. Mail:
<u>www.portland.gov/bps/riverplan/mapapp</u> Click on the "Testify" button. Testifying in the Map App is as easy as sending an email.	Portland Planning and Sustainability Commission River Plan/South Reach Testimony 1900 SW 4th Avenue, Suite 7100 Portland, OR 97201

What happens next?

The Planning and Sustainability Commission will consider public comments on this proposal. Commissioners will then forward a recommendation to City Council for consideration and additional public review and comment.



Why am I receiving this notice?

You are receiving this notice because you have expressed interest in being notified of certain Bureau of Planning and Sustainability projects, you are on one of our advisory groups, or you are a member of a neighborhood or business association.

What is this project about?

This project is an update to the *Willamette Greenway Plan* (1987) for an area along the Willamette River generally south of the Ross Island Bridge to the Portland city limits and the Riverdale/Dunthorpe neighborhood of unincorporated Multnomah County. This 20-year plan includes a future vision, policies, objectives and recommendations, including: Comprehensive Plan policy and map amendments, Zoning Map and Zoning Code changes, and an action plan. The plan also contains Scenic Resources and Natural Resources protection plans to support plan direction.

How can I review this proposal?

The River Plan/South Reach Proposed Draft includes the following:

- Volume 1: Policies, Objectives and Recommendations
- Volume 2: Scenic Resources Protection Plan
- Volume 3: Natural Resources Protection Plan

These documents are available on the project website at <u>www.portland.gov/south-reach</u> Hard copies are available at our office at 1900 SW 4th Avenue, 7th Floor. Contact the bureau receptionist for a copy at 503-823-7700.

How can I comment on this proposal?

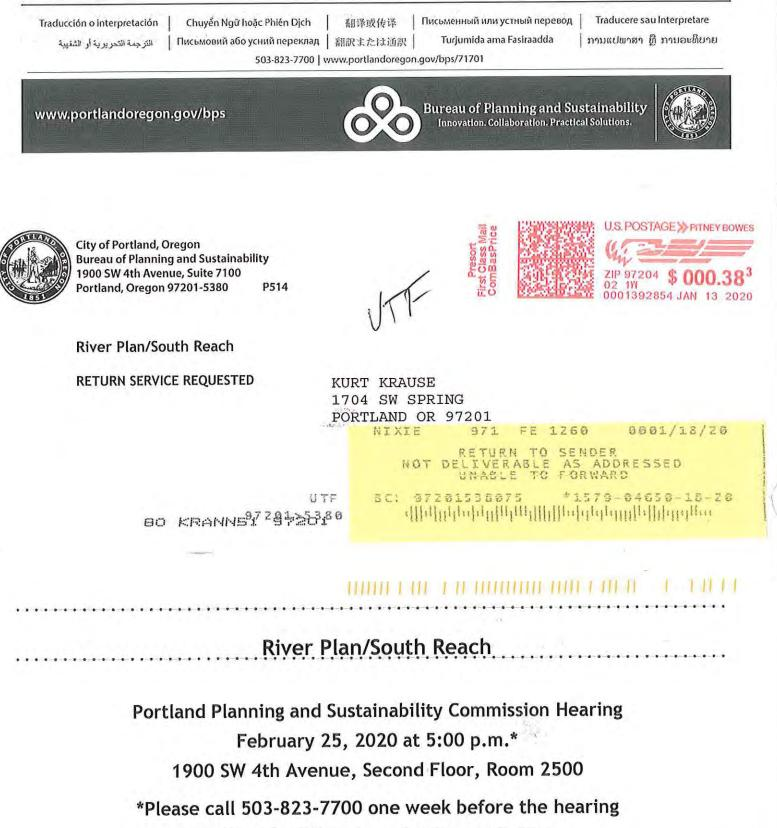
Testify at a Planning and Sustainability Commission hearing on February 25, 2020 at 5 p.m. at 1900 SW Fourth Avenue (SW 4th Avenue and Hall Street), Room 2500. Please call 503-823-7700 a week before the hearing for the specific scheduled time of this agenda item. Metered and pay parking is available in the vicinity. MAX, the Portland Streetcar and many buses serve this building; call Tri-Met at 503-238-7433 or go to their web site at http://www.trimet.org for routes and times.

Submit written testimony to the Planning and Sustainability Commission by Tuesday, February 25, 2020 at 5 p.m. Testimony must include your name and address.

Use the Map App:	Use U.S. Mail:
<u>www.portland.gov/bps/riverplan/mapapp</u> Click on the "Testify" button. Testifying in the Map App is as easy as sending an email.	Portland Planning and Sustainability Commission River Plan/South Reach Testimony 1900 SW 4th Avenue, Suite 7100 Portland, OR 97201

What happens next?

The Planning and Sustainability Commission will consider public comments on this proposal. Commissioners will then forward a recommendation to City Council for consideration and additional public review and comment.



Why am I receiving this notice?

You are receiving this notice because you have expressed interest in being notified of certain Bureau of Planning and Sustainability projects, you are on one of our advisory groups, or you are a member of a neighborhood or business association.

What is this project about?

This project is an update to the *Willamette Greenway Plan* (1987) for an area along the Willamette River generally south of the Ross Island Bridge to the Portland city limits and the Riverdale/Dunthorpe neighborhood of unincorporated Multnomah County. This 20-year plan includes a future vision, policies, objectives and recommendations, including: Comprehensive Plan policy and map amendments, Zoning Map and Zoning Code changes, and an action plan. The plan also contains Scenic Resources and Natural Resources protection plans to support plan direction.

How can I review this proposal?

The River Plan/South Reach Proposed Draft includes the following:

- Volume 1: Policies, Objectives and Recommendations
- Volume 2: Scenic Resources Protection Plan
- Volume 3: Natural Resources Protection Plan

These documents are available on the project website at <u>www.portland.gov/south-reach</u> Hard copies are available at our office at 1900 SW 4th Avenue, 7th Floor. Contact the bureau receptionist for a copy at 503-823-7700.

How can I comment on this proposal?

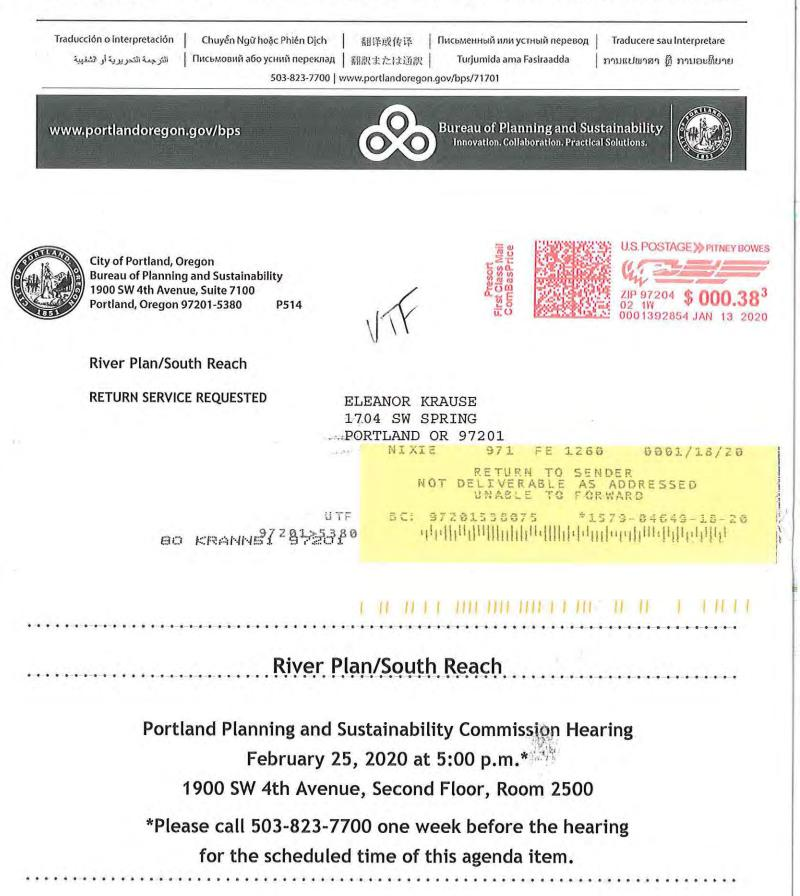
Testify at a Planning and Sustainability Commission hearing on February 25, 2020 at 5 p.m. at 1900 SW Fourth Avenue (SW 4th Avenue and Hall Street), Room 2500. Please call 503-823-7700 a week before the hearing for the specific scheduled time of this agenda item. Metered and pay parking is available in the vicinity. MAX, the Portland Streetcar and many buses serve this building; call Tri-Met at 503-238-7433 or go to their web site at http://www.trimet.org for routes and times.

Submit written testimony to the Planning and Sustainability Commission by Tuesday, February 25, 2020 at 5 p.m. Testimony must include your name and address.

Use the Map App:	Use U.S. Mail:
<u>www.portland.gov/bps/riverplan/mapapp</u> Click on the "Testify" button. Testifying in the Map App is as easy as sending an email.	Portland Planning and Sustainability Commission River Plan/South Reach Testimony 1900 SW 4th Avenue, Suite 7100 Portland, OR 97201

What happens next?

The Planning and Sustainability Commission will consider public comments on this proposal. Commissioners will then forward a recommendation to City Council for consideration and additional public review and comment.



Why am I receiving this notice?

You are receiving this notice because you have expressed interest in being notified of certain Bureau of Planning and Sustainability projects, you are on one of our advisory groups, or you are a member of a neighborhood or business association.

What is this project about?

This project is an update to the *Willamette Greenway Plan* (1987) for an area along the Willamette River generally south of the Ross Island Bridge to the Portland city limits and the Riverdale/Dunthorpe neighborhood of unincorporated Multnomah County. This 20-year plan includes a future vision, policies, objectives and recommendations, including: Comprehensive Plan policy and map amendments, Zoning Map and Zoning Code changes, and an action plan. The plan also contains Scenic Resources and Natural Resources protection plans to support plan direction.

How can I review this proposal?

The River Plan/South Reach Proposed Draft includes the following:

- Volume 1: Policies, Objectives and Recommendations
- Volume 2: Scenic Resources Protection Plan
- Volume 3: Natural Resources Protection Plan

These documents are available on the project website at <u>www.portland.gov/south-reach</u> Hard copies are available at our office at 1900 SW 4th Avenue, 7th Floor. Contact the bureau receptionist for a copy at 503-823-7700.

How can I comment on this proposal?

Testify at a Planning and Sustainability Commission hearing on February 25, 2020 at 5 p.m. at 1900 SW Fourth Avenue (SW 4th Avenue and Hall Street), Room 2500. Please call 503-823-7700 a week before the hearing for the specific scheduled time of this agenda item. Metered and pay parking is available in the vicinity. MAX, the Portland Streetcar and many buses serve this building; call Tri-Met at 503-238-7433 or go to their web site at http://www.trimet.org for routes and times.

Submit written testimony to the Planning and Sustainability Commission by Tuesday, February 25, 2020 at 5 p.m. Testimony must include your name and address.

Use the Map App:	Use U.S. Mail:
<u>www.portland.gov/bps/riverplan/mapapp</u> Click on the "Testify" button. Testifying in the Map App is as easy as sending an email.	Portland Planning and Sustainability Commission River Plan/South Reach Testimony 1900 SW 4th Avenue, Suite 7100 Portland, OR 97201

What happens next?

The Planning and Sustainability Commission will consider public comments on this proposal. Commissioners will then forward a recommendation to City Council for consideration and additional public review and comment.

Traducción o interpretación Chuyển Ngữ hoặc Phiến Dịch 翻译或传译 Письменный или устный перевод Traducere sau Interpretare Письмовий або усний переклад 翻訳または通訳 الترجمة التحريرية أو الشفيية Turjumida ama Fasiraadda ການແປພາສາ ຫຼື ການອະທິບາຍ 503-823-7700 www.portlandoregon.gov/bps/71701 www.portlandoregon.gov/bps **Bureau of Planning and Sustainability** Innovation. Collaboration. Practical Solutions. LS POSTAGE SO PITNEY BOWE City of Portland, Oregon Bureau of Planning and Sustainability 1900 SW 4th Avenue, Suite 7100 IP 97204 Portland, Oregon 97201-5380 P514 0001392854 JAN 13 2020 **River Plan/South Reach RETURN SERVICE REQUESTED** NICK ANDERSON 6635 SE WOODSTOCK BLVD PORTLAND OR 97206-6656 NIXIE 971 FE 1260 0001/18/20 NOT DELIVERABLE AS ADDRESSED UTF BC: 97201538075 *1579-00731-18-29 90 KRANN597297287288 **River Plan/South Reach**

Portland Planning and Sustainability Commission Hearing February 25, 2020 at 5:00 p.m.* 1900 SW 4th Avenue, Second Floor, Room 2500

*Please call 503-823-7700 one week before the hearing

Why am I receiving this notice?

You are receiving this notice because you have expressed interest in being notified of certain Bureau of Planning and Sustainability projects, you are on one of our advisory groups, or you are a member of a neighborhood or business association.

What is this project about?

This project is an update to the *Willamette Greenway Plan* (1987) for an area along the Willamette River generally south of the Ross Island Bridge to the Portland city limits and the Riverdale/Dunthorpe neighborhood of unincorporated Multnomah County. This 20-year plan includes a future vision, policies, objectives and recommendations, including: Comprehensive Plan policy and map amendments, Zoning Map and Zoning Code changes, and an action plan. The plan also contains Scenic Resources and Natural Resources protection plans to support plan direction.

How can I review this posal?

The River Plan/South Reach proposed Draft includes the following:

- Volume 1: Policies, Objectives and Recommendations
- Volume 2: Scenic Resources Protection Plan
- Volume 3: Natural Resources Protection Plan

These documents are available on the project website at <u>www.portland.gov/south-reach</u> Hard copies are available at our office at 1900 SW 4th Avenue, 7th Floor. Contact the bureau receptionist for a copy at 503-823-7700.

How can I comment on this proposal?

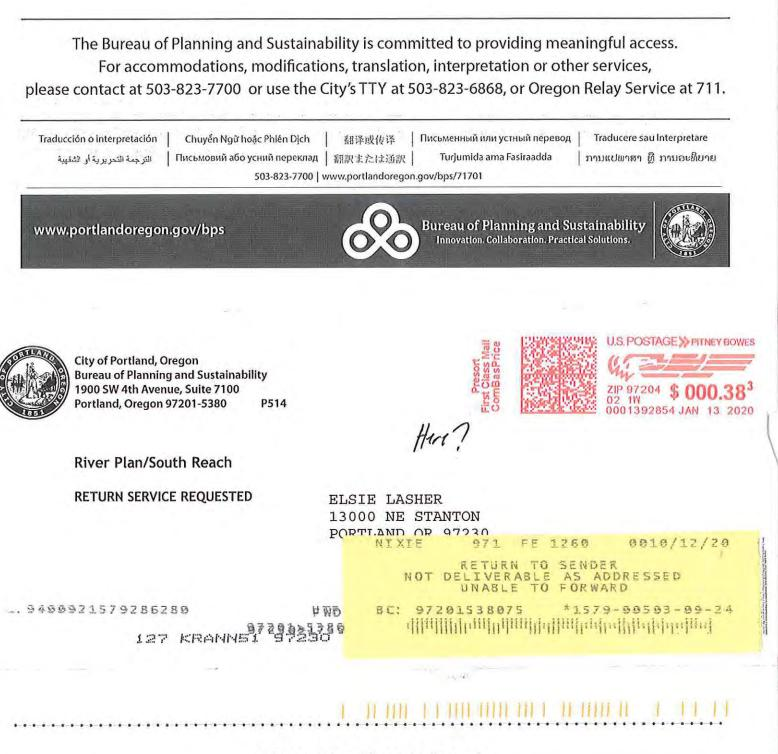
Testify at a Planning and Sustainability Commission hearing on February 25, 2020 at 5 p.m. at 1900 SW Fourth Avenue (SW 4th Avenue and Hall Street), Room 2500. Please call 503-823-7700 a week before the hearing for the specific scheduled time of this agenda item. Metered and pay parking is available in the vicinity. MAX, the Portland Streetcar and many buses serve this building; call Tri-Met at 503-238-7433 or go to their web site at http://www.trimet.org for routes and times.

Submit written testimony to the Planning and Sustainability Commission by Tuesday, February 25, 2020 at 5 p.m. Testimony must include your name and address.

Use the Map App:	Use U.S. Mail:
<u>www.portland.gov/bps/riverplan/mapapp</u> Click on the "Testify" button. Testifying in the Map App is as easy as sending an email.	Portland Planning and Sustainability Commission River Plan/South Reach Testimony 1900 SW 4th Avenue, Suite 7100 Portland, OR 97201

What happens next?

The Planning and Sustainability Commission will consider public comments on this proposal. Commissioners will then forward a recommendation to City Council for consideration and additional public review and comment.



River Plan/South Reach

Portland Planning and Sustainability Commission Hearing February 25, 2020 at 5:00 p.m.* 1900 SW 4th Avenue, Second Floor, Room 2500

*Please call 503-823-7700 one week before the hearing

Why am I receiving this notice?

You are receiving this notice because you have expressed interest in being notified of certain Bureau of Planning and Sustainability projects, you are on one of our advisory groups, or you are a member of a neighborhood or business association.

What is this project about?

This project is an update to the *Willamette Greenway Plan* (1987) for an area along the Willamette River generally south of the Ross Island Bridge to the Portland city limits and the Riverdale/Dunthorpe neighborhood of unincorporated Multnomah County. This 20-year plan includes a future vision, policies, objectives and recommendations, including: Comprehensive Plan policy and map amendments, Zoning Map and Zoning Code changes, and an action plan. The plan also contains Scenic Resources and Natural Resources protection plans to support plan direction.

How can I review this proposal?

The River Plan/South Reach Proposed Draft includes the following:

- Volume 1: Policies, Objectives and Recommendations
- Volume 2: Scenic Resources Protection Plan
- Volume 3: Natural Resources Protection Plan

These documents are available on the project website at <u>www.portland.gov/south-reach</u> Hard copies are available at our office at 1900 SW 4th Avenue, 7th Floor. Contact the bureau receptionist for a copy at 503-823-7700.

alX

How can I comment on this proposal?

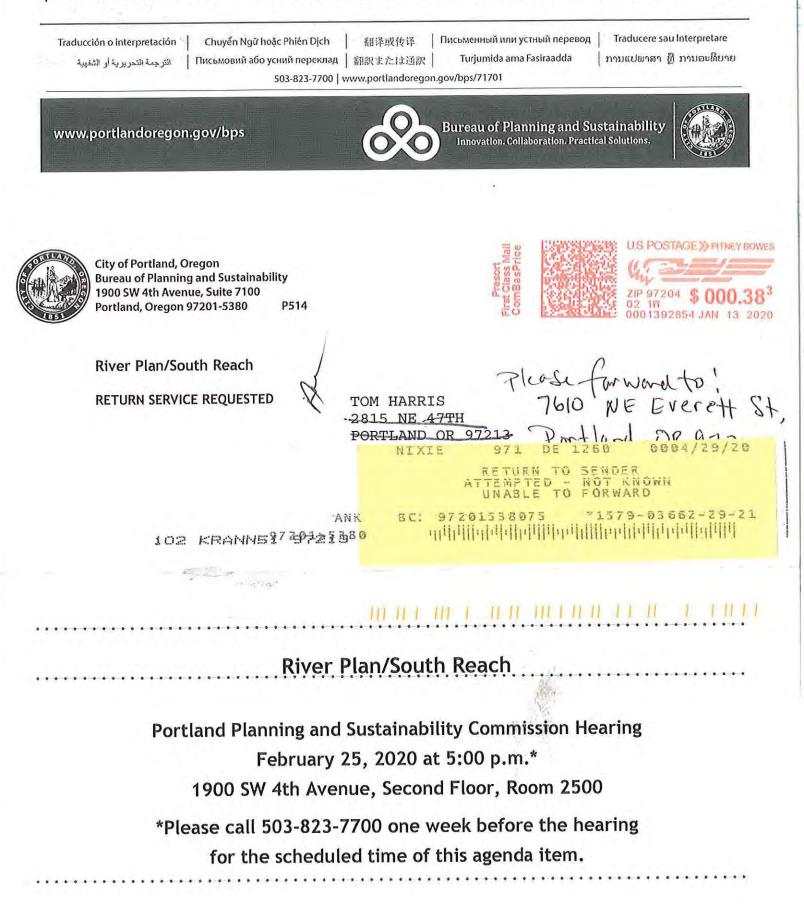
Testify at a Planning and Sustainability Commission hearing on February 25, 2020 at 5 p.m. at 1900 SW Fourth Avenue (SW 4th Avenue and Hall Street), Room 2500. Please call 503-823-7700 a week before the hearing for the specific scheduled time of this agenda item. Metered and pay parking is available in the vicinity. MAX, the Portland Streetcar and many buses serve this building; call Tri-Met at 503-238-7433 or go to their web site at <u>http://www.trimet.org</u> for routes and times.

Submit written testimony to the Planning and Sustainability Commission by Tuesday, February 25, 2020 at 5 p.m. Testimony must include your name and address.

Use the Map App:	Use U.S. Mail:
<u>www.portland.gov/bps/riverplan/mapapp</u> Click on the "Testify" button. Testifying in the Map App is as easy as sending an email.	Portland Planning and Sustainability Commission River Plan/South Reach Testimony 1900 SW 4th Avenue, Suite 7100 Portland, OR 97201

What happens next?

The Planning and Sustainability Commission will consider public comments on this proposal. Commissioners will then forward a recommendation to City Council for consideration and additional public review and comment.



Why am I receiving this notice?

You are receiving this notice because you have expressed interest in being notified of certain Bureau of Planning and Sustainability projects, you are on one of our advisory groups, or you are a member of a neighborhood or business association.

What is this project about?

This project is an update to the *Willamette Greenway Plan* (1987) for an area along the Willamette River generally south of the Ross Island Bridge to the Portland city limits and the Riverdale/Dunthorpe neighborhood of unincorporated Multnomah County. This 20-year plan includes a future vision, policies, objectives and recommendations, including: Comprehensive Plan policy and map amendments, Zoning Map and Zoning Code changes, and an action plan. The plan also contains Scenic Resources and Natural Resources protection plans to support plan direction.

How can I review this proposal?

The River Plan/South Reach Proposed Draft includes the following:

- Volume 1: Policies, Objectives and Recommendations
- Volume 2: Scenic Resources Protection Plan
- Volume 3: Natural Resources Protection Plan

These documents are available on the project website at <u>www.portland.gov/south-reach</u> Hard copies are available at our office at 1900 SW 4th Avenue, 7th Floor. Contact the bureau receptionist for a copy at 503-823-7700.

How can I comment on this proposal?

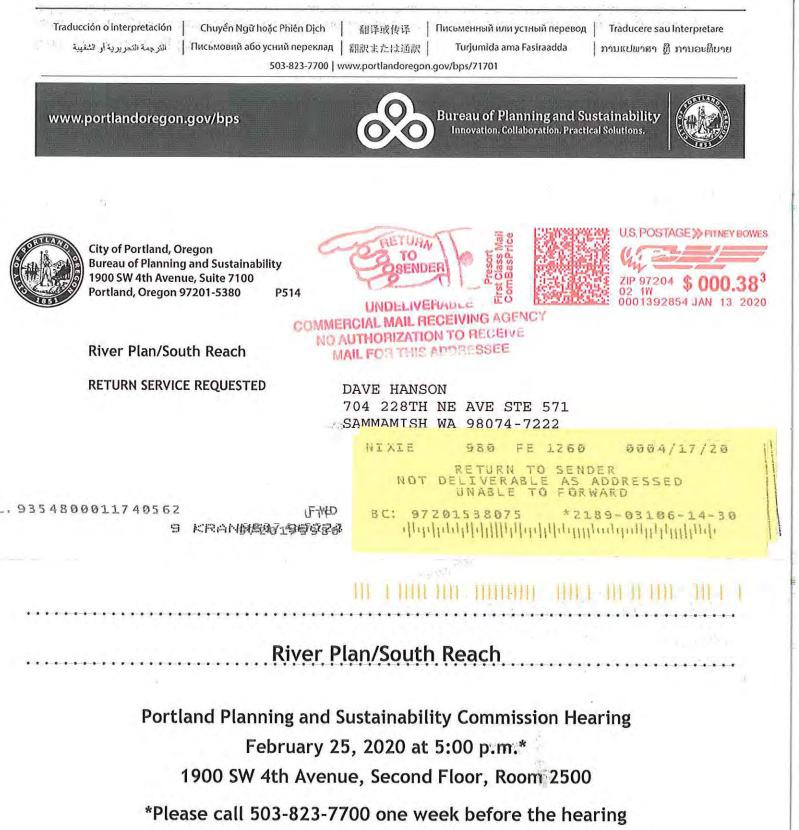
Testify at a Planning and Sustainability Commission hearing on February 25, 2020 at 5 p.m. at 1900 SW Fourth Avenue (SW 4th Avenue and Hall Street), Room 2500. Please call 503-823-7700 a week before the hearing for the specific scheduled time of this agenda item. Metered and pay parking is available in the vicinity. MAX, the Portland Streetcar and many buses serve this building; call Tri-Met at 503-238-7433 or go to their web site at http://www.trimet.org for routes and times.

Submit written testimony to the Planning and Sustainability Commission by Tuesday, February 25, 2020 at 5 p.m. Testimony must include your name and address.

Use the Map App:	Use U.S. Mail:
<u>www.portland.gov/bps/riverplan/mapapp</u> Click on the "Testify" button. Testifying in the Map App is as easy as sending an email.	Portland Planning and Sustainability Commission River Plan/South Reach Testimony 1900 SW 4th Avenue, Suite 7100 Portland, OR 97201

What happens next?

The Planning and Sustainability Commission will consider public comments on this proposal. Commissioners will then forward a recommendation to City Council for consideration and additional public review and comment.



Why am I receiving this notice?

You are receiving this notice because you have expressed interest in being notified of certain Bureau of Planning and Sustainability projects, you are on one of our advisory groups, or you are a member of a neighborhood or business association.

What is this project about?

This project is an update to the *Willamette Greenway Plan* (1987) for an area along the Willamette River generally south of the Ross Island Bridge to the Portland city limits and the Riverdale/Dunthorpe neighborhood of unincorporated Multnomah County. This 20-year plan includes a future vision, policies, objectives and recommendations, including: Comprehensive Plan policy and map amendments, Zoning Map and Zoning Code changes, and an action plan. The plan also contains Scenic Resources and Natural Resources protection plans to support plan direction.

How can I review this proposal?

The River Plan/South Reach Proposed Draft includes the following:

- Volume 1: Policies, Objectives and Recommendations
- Volume 2: Scenic Resources Protection Plan
- Volume 3: Natural Resources Protection Plan

These documents are available on the project website at <u>www.portland.gov/south-reach</u> Hard copies are available at our office at 1900 SW 4th Avenue, 7th Floor. Contact the bureau receptionist for a copy at 503-823-7700.

How can I comment on this proposal?

Testify at a Planning and Sustainability Commission hearing on February 25, 2020 at 5 p.m. at 1900 SW Fourth Avenue (SW 4th Avenue and Hall Street), Room 2500. Please call 503-823-7700 a week before the hearing for the specific scheduled time of this agenda item. Metered and pay parking is available in the vicinity. MAX, the Portland Streetcar and many buses serve this building; call Tri-Met at 503-238-7433 or go to their web site at http://www.trimet.org for routes and times.

Submit written testimony to the Planning and Sustainability Commission by Tuesday, February 25, 2020 at 5 p.m. Testimony must include your name and address.

Use the Map App:	Use U.S. Mail:
<u>www.portland.gov/bps/riverplan/mapapp</u> Click on the "Testify" button. Testifying in the Map App is as easy as sending an email.	Portland Planning and Sustainability Commission River Plan/South Reach Testimony 1900 SW 4th Avenue, Suite 7100 Portland, OR 97201

What happens next?

The Planning and Sustainability Commission will consider public comments on this proposal. Commissioners will then forward a recommendation to City Council for consideration and additional public review and comment.