Traducción o interpretación Chuyển Ngữ hoặc Phién Dịch 翻译或传译 Письменный или устный перевод Traducere sau Interpretare | Письмовий або усний переклад | 翻訳または通訳 | الترجمة التحريرية أو الشفيية Turjumida ama Fasiraadda ການແປພາສາ ຫຼື ການອະທິບາຍ 503-823-7700 www.portlandoregon.gov/bps/71701 Bureau of Planning and Sustainability www.portlandoregon.gov/bps Innovation. Collaboration. Practical Solutions. S. POSTAGE >>> PITNEY BOWES City of Portland, Oregon Bureau of Planning and Sustainability 1900 SW 4th Avenue, Suite 7100 IP 97204 \$ 00 Portland, Oregon 97201-5380 P514 0001392854 JAN 13 2020 **River Plan/South Reach RETURN SERVICE REQUESTED** PAUL WESTMAN PO BOX 83185 PORTLAND OR 97283 0004/02/20 1260 FE RETURN TO SENDER TEMPTED - NOT KNOWN UNABLE TO FORWARD SC: 97201538075 *1579-04688-02-28 ANK 97201>5380 KRANNS1 97203 **River Plan/South Reach** Portland Planning and Sustainability Commission Hearing February 25, 2020 at 5:00 p.m.* 1900 SW 4th Avenue, Second Floor, Room 2500

> *Please call 503-823-7700 one week before the hearing for the scheduled time of this agenda item.

Why am I receiving this notice?

You are receiving this notice because you have expressed interest in being notified of certain Bureau of Planning and Sustainability projects, you are on one of our advisory groups, or you are a member of a neighborhood or business association.

What is this project about?

This project is an update to the *Willamette Greenway Plan* (1987) for an area along the Willamette River generally south of the Ross Island Bridge to the Portland city limits and the Riverdale/Dunthorpe neighborhood of unincorporated Multnomah County. This 20-year plan includes a future vision, policies, objectives and recommendations, including: Comprehensive Plan policy and map amendments, Zoning Map and Zoning Code changes, and an action plan. The plan also contains Scenic Resources and Natural Resources protection plans to support plan direction.

How can I review this proposal?

The River Plan/South Reach Proposed Draft includes the following:

- Volume 1: Policies, Objectives and Recommendations
- Volume 2: Scenic Resources Protection Plan
- Volume 3: Natural Resources Protection Plan

These documents are available on the project website at <u>www.portland.gov/south-reach</u> Hard copies are available at our office at 1900 SW 4th Avenue, 7th Floor. Contact the bureau receptionist for a copy at 503-823-7700.

How can I comment on this proposal?

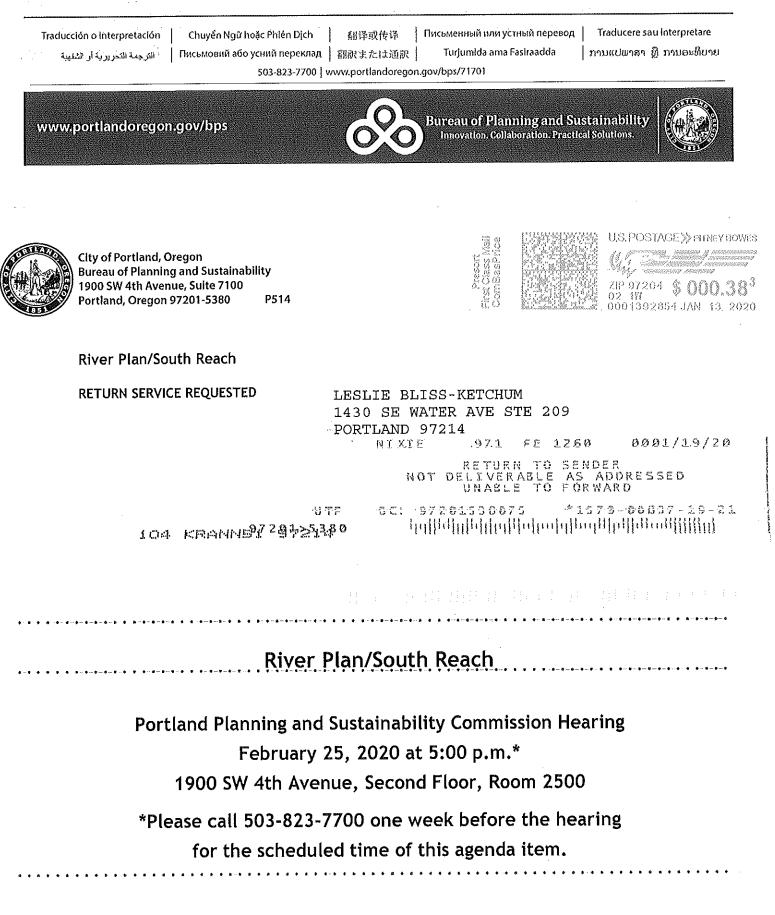
Testify at a Planning and Sustainability Commission hearing on February 25, 2020 at 5 p.m. at 1900 SW Fourth Avenue (SW 4th Avenue and Hall Street), Room 2500. Please call 503-823-7700 a week before the hearing for the specific scheduled time of this agenda item. Metered and pay parking is available in the vicinity. MAX, the Portland Streetcar and many buses serve this building; call Tri-Met at 503-238-7433 or go to their web site at <u>http://www.trimet.org</u> for routes and times.

Submit written testimony to the Planning and Sustainability Commission by Tuesday, February 25, 2020 at 5 p.m. Testimony must include your name and address.

Use the Map App:	Use U.S. Mail:
<u>www.portland.gov/bps/riverplan/mapapp</u> Click on the "Testify" button. Testifying in the Map App is as easy as sending an email.	Portland Planning and Sustainability Commission River Plan/South Reach Testimony 1900 SW 4th Avenue, Suite 7100 Portland, OR 97201

What happens next?

The Planning and Sustainability Commission will consider public comments on this proposal. Commissioners will then forward a recommendation to City Council for consideration and additional public review and comment.



Why am I receiving this notice?

You are receiving this notice because you have expressed interest in being notified of certain Bureau of Planning and Sustainability projects, you are on one of our advisory groups, or you are a member of a neighborhood or business association.

What is this project about?

This project is an update to the *Willamette Greenway Plan* (1987) for an area along the Willamette River generally south of the Ross Island Bridge to the Portland city limits and the Riverdale/Dunthorpe neighborhood of unincorporated Multnomah County. This 20-year plan includes a future vision, policies, objectives and recommendations, including: Comprehensive Plan policy and map amendments, Zoning Map and Zoning Code changes, and an action plan. The plan also contains Scenic Resources and Natural Resources protection plans to support plan direction.

How can I review this proposal?

The River Plan/South Reach Proposed Draft includes the following:

- Volume 1: Policies, Objectives and Recommendations
- Volume 2: Scenic Resources Protection Plan
- Volume 3: Natural Resources Protection Plan

These documents are available on the project website at <u>www.portland.gov/south-reach</u> Hard copies are available at our office at 1900 SW 4th Avenue, 7th Floor. Contact the bureau receptionist for a copy at 503-823-7700.

How can I comment on this proposal?

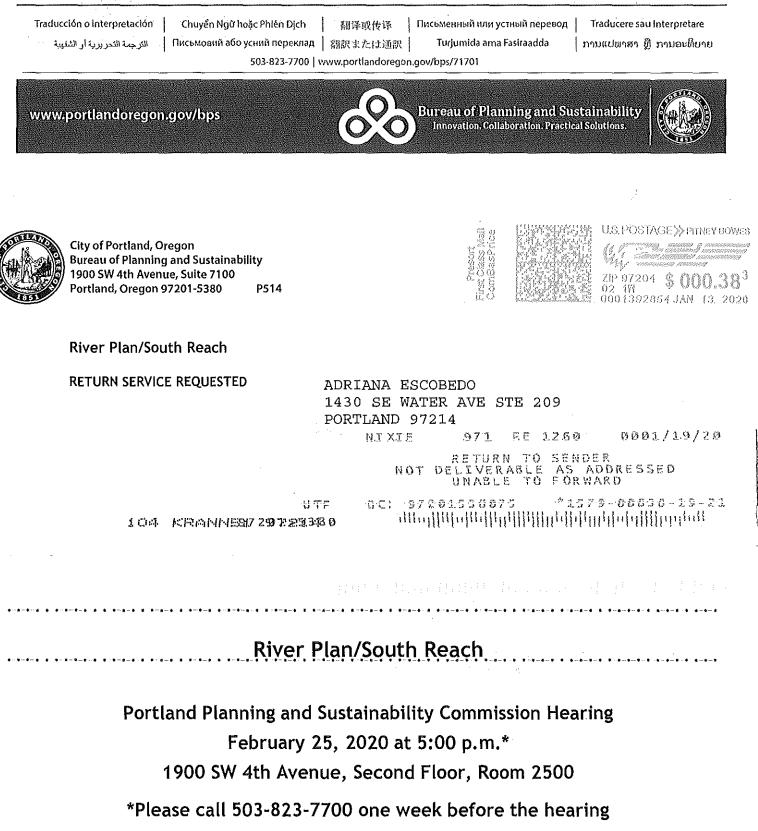
Testify at a Planning and Sustainability Commission hearing on February 25, 2020 at 5 p.m. at 1900 SW Fourth Avenue (SW 4th Avenue and Hall Street), Room 2500. Please call 503-823-7700 a week before the hearing for the specific scheduled time of this agenda item. Metered and pay parking is available in the vicinity. MAX, the Portland Streetcar and many buses serve this building; call Tri-Met at 503-238-7433 or go to their web site at http://www.trimet.org for routes and times.

Submit written testimony to the Planning and Sustainability Commission by Tuesday, February 25, 2020 at 5 p.m. Testimony must include your name and address.

Use the Map App:	Use U.S. Mail:
www.portland.gov/bps/riverplan/mapapp Click on the "Testify" button. Testifying in the Map App is as easy as sending an email.	Portland Planning and Sustainability Commission River Plan/South Reach Testimony 1900 SW 4th Avenue, Suite 7100 Portland, OR 97201

What happens next?

The Planning and Sustainability Commission will consider public comments on this proposal. Commissioners will then forward a recommendation to City Council for consideration and additional public review and comment.



for the scheduled time of this agenda item.

Why am I receiving this notice?

You are receiving this notice because you have expressed interest in being notified of certain Bureau of Planning and Sustainability projects, you are on one of our advisory groups, or you are a member of a neighborhood or business association.

What is this project about?

This project is an update to the *Willamette Greenway Plan* (1987) for an area along the Willamette River generally south of the Ross Island Bridge to the Portland city limits and the Riverdale/Dunthorpe neighborhood of unincorporated Multnomah County. This 20-year plan includes a future vision, policies, objectives and recommendations, including: Comprehensive Plan policy and map amendments, Zoning Map and Zoning Code changes, and an action plan. The plan also contains Scenic Resources and Natural Resources protection plans to support plan direction.

How can I review this proposal?

The River Plan/South Reach Proposed Draft includes the following:

- Volume 1: Policies, Objectives and Recommendations
- Volume 2: Scenic Resources Protection Plan
- Volume 3: Natural Resources Protection Plan

These documents are available on the project website at <u>www.portland.gov/south-reach</u> Hard copies are available at our office at 1900 SW 4th Avenue, 7th Floor. Contact the bureau receptionist for a copy at 503-823-7700.

How can I comment on this proposal?

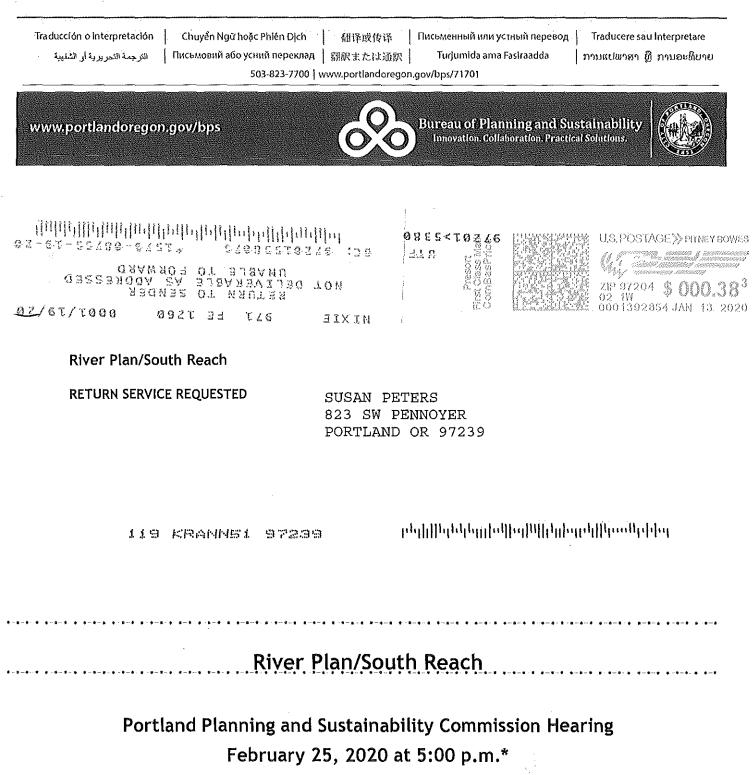
Testify at a Planning and Sustainability Commission hearing on February 25, 2020 at 5 p.m. at 1900 SW Fourth Avenue (SW 4th Avenue and Hall Street), Room 2500. Please call 503-823-7700 a week before the hearing for the specific scheduled time of this agenda item. Metered and pay parking is available in the vicinity. MAX, the Portland Streetcar and many buses serve this building; call Tri-Met at 503-238-7433 or go to their web site at <u>http://www.trimet.org</u> for routes and times.

Submit written testimony to the Planning and Sustainability Commission by Tuesday, February 25, 2020 at 5 p.m. Testimony must include your name and address.

Use the Map App:	Use U.S. Mail:
www.portland.gov/bps/riverplan/mapapp Click on the "Testify" button. Testifying in the Map App is as easy as sending an email.	Portland Planning and Sustainability Commission River Plan/South Reach Testimony 1900 SW 4th Avenue, Suite 7100 Portland, OR 97201

What happens next?

The Planning and Sustainability Commission will consider public comments on this proposal. Commissioners will then forward a recommendation to City Council for consideration and additional public review and comment.



1900 SW 4th Avenue, Second Floor, Room 2500

*Please call 503-823-7700 one week before the hearing for the scheduled time of this agenda item.

Why am I receiving this notice?

You are receiving this notice because you have expressed interest in being notified of certain Bureau of Planning and Sustainability projects, you are on one of our advisory groups, or you are a member of a neighborhood or business association.

What is this project about?

This project is an update to the *Willamette Greenway Plan* (1987) for an area along the Willamette River generally south of the Ross Island Bridge to the Portland city limits and the Riverdale/Dunthorpe neighborhood of unincorporated Multnomah County. This 20-year plan includes a future vision, policies, objectives and recommendations, including: Comprehensive Plan policy and map amendments, Zoning Map and Zoning Code changes, and an action plan. The plan also contains Scenic Resources and Natural Resources protection plans to support plan direction.

How can I review this proposal?

The River Plan/South Reach Proposed Draft includes the following:

- Volume 1: Policies, Objectives and Recommendations
- Volume 2: Scenic Resources Protection Plan
- Volume 3: Natural Resources Protection Plan

These documents are available on the project website at <u>www.portland.gov/south-reach</u> Hard copies are available at our office at 1900 SW 4th Avenue, 7th Floor. Contact the bureau receptionist for a copy at 503-823-7700.

How can I comment on this proposal?

Testify at a Planning and Sustainability Commission hearing on February 25, 2020 at 5 p.m. at 1900 SW Fourth Avenue (SW 4th Avenue and Hall Street), Room 2500. Please call 503-823-7700 a week before the hearing for the specific scheduled time of this agenda item. Metered and pay parking is available in the vicinity. MAX, the Portland Streetcar and many buses serve this building; call Tri-Met at 503-238-7433 or go to their web site at http://www.trimet.org for routes and times.

Submit written testimony to the Planning and Sustainability Commission by Tuesday, February 25, 2020 at 5 p.m. Testimony must include your name and address.

Use the Map App:	Use U.S. Mail:
www.portland.gov/bps/riverplan/mapapp Click on the "Testify" button. Testifying in the Map App is as easy as sending an email.	Portland Planning and Sustainability Commission River Plan/South Reach Testimony 1900 SW 4th Avenue, Suite 7100 Portland, OR 97201

What happens next?

The Planning and Sustainability Commission will consider public comments on this proposal. Commissioners will then forward a recommendation to City Council for consideration and additional public review and comment.

Traducción o interpretación Chuyển Ngữ hoặc Phién Dịch الترجمة التحريرية أو الثقفيية або усняй перекла 503-823-7700		Письменный или уст Turjumida ama Fa .gov/bps/71701		raducere sau Interpretare มแปพาสา ฏี ทาบอะทิยาย
www.portlandoregon.gov/bps	80	Bureau of Plann Innovation, Collab	ing and Sustal pration. Practical So	nability Iutions.
City of Portland, Oregon Bureau of Planning and Sustainability 1900 SW 4th Avenue, Suite 7100 Portland, Oregon 97201-5380 P514		Presort First Clease Mail ComBasPrice		U.S. POSTAGE >> PITNEY BOWES W.T
River Plan/South Reach				
RETURN SERVICE REQUESTED	PORTLAND (NIXIE	IARK ST API OR 97214-15 971	71 FE 1260 TO SENDI ABLE AS A	DORESSED
104 KRANNS ⁷² 8755	11	UNABLE 9720153807 444444		ARD 9-87774-19-28 q qququdguq
				e Holling and Alexandre
River			• • • • • • • • • • • • • • • • 8/2/2/ • • • • • • • • • • • • • •	-• •-• •• ••
Portland Planning and February 1900 SW 4th Ave	25, 2020 at	5:00 p.m.*		ng
*Please call 503-823-	·	·		ng

for the scheduled time of this agenda item.

Why am I receiving this notice?

You are receiving this notice because you have expressed interest in being notified of certain Bureau of Planning and Sustainability projects, you are on one of our advisory groups, or you are a member of a neighborhood or business association.

What is this project about?

This project is an update to the *Willamette Greenway Plan* (1987) for an area along the Willamette River generally south of the Ross Island Bridge to the Portland city limits and the Riverdale/Dunthorpe neighborhood of unincorporated Multnomah County. This 20-year plan includes a future vision, policies, objectives and recommendations, including: Comprehensive Plan policy and map amendments, Zoning Map and Zoning Code changes, and an action plan. The plan also contains Scenic Resources and Natural Resources protection plans to support plan direction.

How can I review this proposal?

The River Plan/South Reach Proposed Draft includes the following:

- Volume 1: Policies, Objectives and Recommendations
- Volume 2: Scenic Resources Protection Plan
- Volume 3: Natural Resources Protection Plan

These documents are available on the project website at <u>www.portland.gov/south-reach</u> Hard copies are available at our office at 1900 SW 4th Avenue, 7th Floor. Contact the bureau receptionist for a copy at 503-823-7700.

How can I comment on this proposal?

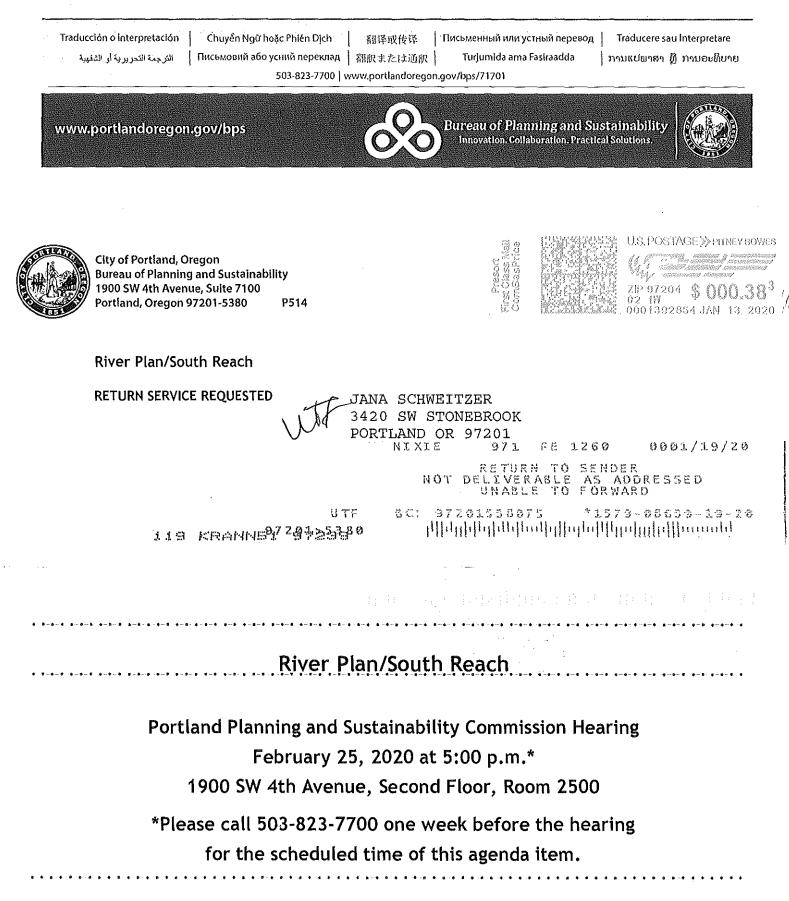
Testify at a Planning and Sustainability Commission hearing on February 25, 2020 at 5 p.m. at 1900 SW Fourth Avenue (SW 4th Avenue and Hall Street), Room 2500. Please call 503-823-7700 a week before the hearing for the specific scheduled time of this agenda item. Metered and pay parking is available in the vicinity. MAX, the Portland Streetcar and many buses serve this building; call Tri-Met at 503-238-7433 or go to their web site at http://www.trimet.org for routes and times.

Submit written testimony to the Planning and Sustainability Commission by Tuesday, February 25, 2020 at 5 p.m. Testimony must include your name and address.

Use the Map App:	Use U.S. Mail:
www.portland.gov/bps/riverplan/mapapp Click on the "Testify" button. Testifying in the Map App is as easy as sending an email.	Portland Planning and Sustainability Commission River Plan/South Reach Testimony 1900 SW 4th Avenue, Suite 7100 Portland, OR 97201

What happens next?

The Planning and Sustainability Commission will consider public comments on this proposal. Commissioners will then forward a recommendation to City Council for consideration and additional public review and comment.



Why am I receiving this notice?

You are receiving this notice because you have expressed interest in being notified of certain Bureau of Planning and Sustainability projects, you are on one of our advisory groups, or you are a member of a neighborhood or business association.

What is this project about?

This project is an update to the *Willamette Greenway Plan* (1987) for an area along the Willamette River generally south of the Ross Island Bridge to the Portland city limits and the Riverdale/Dunthorpe neighborhood of unincorporated Multnomah County. This 20-year plan includes a future vision, policies, objectives and recommendations, including: Comprehensive Plan policy and map amendments, Zoning Map and Zoning Code changes, and an action plan. The plan also contains Scenic Resources and Natural Resources protection plans to support plan direction.

How can I review this proposal?

The *River Plan/South Reach Proposed Draft* includes the following:

- Volume 1: Policies, Objectives and Recommendations
- Volume 2: Scenic Resources Protection Plan
- Volume 3: Natural Resources Protection Plan

These documents are available on the project website at <u>www.portland.gov/south-reach</u>. Hard copies are available at our office at 1900 SW 4th Avenue, 7th Floor. Contact the bureau receptionist for a copy at 503-823-7700.

How can I comment on this proposal?

Testify at a Planning and Sustainability Commission hearing on February 25, 2020 at 5 p.m. at 1900 SW Fourth Avenue (SW 4th Avenue and Hall Street), Room 2500. Please call 503-823-7700 a week before the hearing for the specific scheduled time of this agenda item. Metered and pay parking is available in the vicinity. MAX, the Portland Streetcar and many buses serve this building; call Tri-Met at 503-238-7433 or go to their web site at http://www.trimet.org for routes and times.

Submit written testimony to the Planning and Sustainability Commission by Tuesday, February 25, 2020 at 5 p.m. Testimony must include your name and address.

Use the Map App:	Use U.S. Mail:
www.portland.gov/bps/riverplan/mapapp Click on the "Testify" button. Testifying in the Map App is as easy as sending an email.	Portland Planning and Sustainability Commission River Plan/South Reach Testimony 1900 SW 4th Avenue, Suite 7100 Portland, OR 97201

What happens next?

The Planning and Sustainability Commission will consider public comments on this proposal. Commissioners will then forward a recommendation to City Council for consideration and additional public review and comment.



*Please call 503-823-7700 one week before the hearing

for the scheduled time of this agenda item.

Why am I receiving this notice?

You are receiving this notice because you have expressed interest in being notified of certain Bureau of Planning and Sustainability projects, you are on one of our advisory groups, or you are a member of a neighborhood or business association.

What is this project about?

This project is an update to the *Willamette Greenway Plan* (1987) for an area along the Willamette River generally south of the Ross Island Bridge to the Portland city limits and the Riverdale/Dunthorpe neighborhood of unincorporated Multnomah County. This 20-year plan includes a future vision, policies, objectives and recommendations, including: Comprehensive Plan policy and map amendments, Zoning Map and Zoning Code changes, and an action plan. The plan also contains Scenic Resources and Natural Resources protection plans to support plan direction.

How can I review this proposal?

The River Plan/South Reach Proposed Draft includes the following:

- Volume 1: Policies, Objectives and Recommendations
- Volume 2: Scenic Resources Protection Plan
- Volume 3: Natural Resources Protection Plan

These documents are available on the project website at <u>www.portland.gov/south-reach</u> Hard copies are available at our office at 1900 SW 4th Avenue, 7th Floor. Contact the bureau receptionist for a copy at 503-823-7700.

How can I comment on this proposal?

Testify at a Planning and Sustainability Commission hearing on February 25, 2020 at 5 p.m. at 1900 SW Fourth Avenue (SW 4th Avenue and Hall Street), Room 2500. Please call 503-823-7700 a week before the hearing for the specific scheduled time of this agenda item. Metered and pay parking is available in the vicinity. MAX, the Portland Streetcar and many buses serve this building; call Tri-Met at 503-238-7433 or go to their web site at <u>http://www.trimet.org</u> for routes and times.

Submit written testimony to the Planning and Sustainability Commission by Tuesday, February 25, 2020 at 5 p.m. Testimony must include your name and address.

Use the Map App:	Use U.S. Mail:
www.portland.gov/bps/riverplan/mapapp Click on the "Testify" button. Testifying in the Map App is as easy as sending an email.	Portland Planning and Sustainability Commission River Plan/South Reach Testimony 1900 SW 4th Avenue, Suite 7100 Portland, OR 97201

What happens next?

The Planning and Sustainability Commission will consider public comments on this proposal. Commissioners will then forward a recommendation to City Council for consideration and additional public review and comment.

Traducción o interpretación Chuyển Ngữ hoặc Phiến Dịch 翻译或传译 Письменный или устный перевод Traducere sau Interpretare Письмовий або усний переклад | 翻訳または道訳 | النرجمة التحريرية أر الشقهبة Turjumida ama Fasiraadda ່ ການແປພາສາ ຫຼື ການອະທິບາຍ 503-823-7700 www.portlandoregon.gov/bps/71701 **Bureau of Planning and Sustainability** www.portlandoregon.gov/bps Innovation. Collaboration. Practical Solutions. U.S. POSTAGE >> PITNEY BOWES City of Portland, Oregon Bureau of Planning and Sustainability 1900 SW 4th Avenue, Suite 7100 97204 \$ 000 Portland, Oregon 97201-5380 P514 477 0001392854 JAN 13 2020 **River Plan/South Reach RETURN SERVICE REQUESTED** DAN LETHIN 443 SW DOSCHVIEW ORTLAND OR 97239 0001/19/20 FE 1268 971 RETURN TO SENDER NOT DELIVERABLE AS ADDRESSED UNABLE TO FORWARD ag: 37281558875 *1579-08641-19-20 ሬ ፕ គ 119 KRANNE⁷²8725780 **River Plan/South Reach** Portland Planning and Sustainability Commission Hearing February 25, 2020 at 5:00 p.m.* 1900 SW 4th Avenue, Second Floor, Room 2500 *Please call 503-823-7700 one week before the hearing

for the scheduled time of this agenda item.

Why am I receiving this notice?

You are receiving this notice because you have expressed interest in being notified of certain Bureau of Planning and Sustainability projects, you are on one of our advisory groups, or you are a member of a neighborhood or business association.

What is this project about?

This project is an update to the *Willamette Greenway Plan* (1987) for an area along the Willamette River generally south of the Ross Island Bridge to the Portland city limits and the Riverdale/Dunthorpe neighborhood of unincorporated Multnomah County. This 20-year plan includes a future vision, policies, objectives and recommendations, including: Comprehensive Plan policy and map amendments, Zoning Map and Zoning Code changes, and an action plan. The plan also contains Scenic Resources and Natural Resources protection plans to support plan direction.

How can I review this proposal?

The River Plan/South Reach Proposed Draft includes the following:

- Volume 1: Policies, Objectives and Recommendations
- Volume 2: Scenic Resources Protection Plan
- Volume 3: Natural Resources Protection Plan

These documents are available on the project website at <u>www.portland.gov/south-reach</u> Hard copies are available at our office at 1900 SW 4th Avenue, 7th Floor. Contact the bureau receptionist for a copy at 503-823-7700.

How can I comment on this proposal?

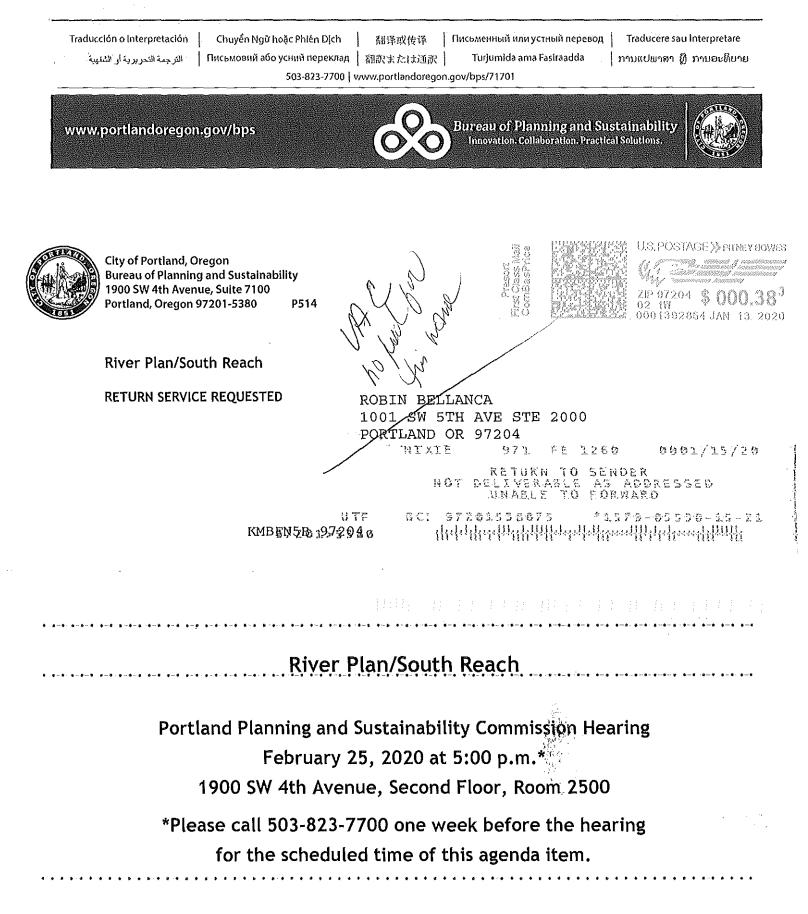
Testify at a Planning and Sustainability Commission hearing on February 25, 2020 at 5 p.m. at 1900 SW Fourth Avenue (SW 4th Avenue and Hall Street), Room 2500. Please call 503-823-7700 a week before the hearing for the specific scheduled time of this agenda item. Metered and pay parking is available in the vicinity. MAX, the Portland Streetcar and many buses serve this building; call Tri-Met at 503-238-7433 or go to their web site at <u>http://www.trimet.org</u> for routes and times.

Submit written testimony to the Planning and Sustainability Commission by Tuesday, February 25, 2020 at 5 p.m. Testimony must include your name and address.

Use the Map App:	Use U.S. Mail:
www.portland.gov/bps/riverplan/mapapp Click on the "Testify" button. Testifying in the Map App is as easy as sending an email.	Portland Planning and Sustainability Commission River Plan/South Reach Testimony 1900 SW 4th Avenue, Suite 7100 Portland, OR 97201

What happens next?

The Planning and Sustainability Commission will consider public comments on this proposal. Commissioners will then forward a recommendation to City Council for consideration and additional public review and comment.



Why am I receiving this notice?

You are receiving this notice because you have expressed interest in being notified of certain Bureau of Planning and Sustainability projects, you are on one of our advisory groups, or you are a member of a neighborhood or business association.

What is this project about?

This project is an update to the *Willamette Greenway Plan* (1987) for an area along the Willamette River generally south of the Ross Island Bridge to the Portland city limits and the Riverdale/Dunthorpe neighborhood of unincorporated Multnomah County. This 20-year plan includes a future vision, policies, objectives and recommendations, including: Comprehensive Plan policy and map amendments, Zoning Map and Zoning Code changes, and an action plan. The plan also contains Scenic Resources and Natural Resources protection plans to support plan direction.

How can I review this proposal?

The River Plan/South Reach Proposed Draft includes the following:

- Volume 1: Policies, Objectives and Recommendations
- Volume 2: Scenic Resources Protection Plan
- Volume 3: Natural Resources Protection Plan

These documents are available on the project website at <u>www.portland.gov/south-reach</u> Hard copies are available at our office at 1900 SW 4th Avenue, 7th Floor. Contact the bureau receptionist for a copy at 503-823-7700.

How can I comment on this proposal?

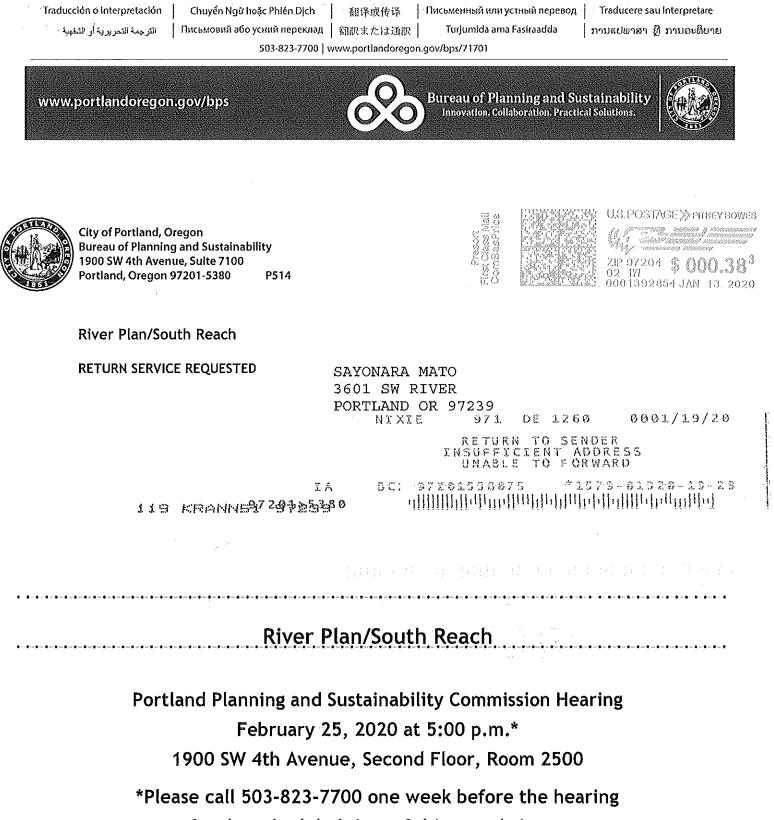
Testify at a Planning and Sustainability Commission hearing on February 25, 2020 at 5 p.m. at 1900 SW Fourth Avenue (SW 4th Avenue and Hall Street), Room 2500. Please call 503-823-7700 a week before the hearing for the specific scheduled time of this agenda item. Metered and pay parking is available in the vicinity. MAX, the Portland Streetcar and many buses serve this building; call Tri-Met at 503-238-7433 or go to their web site at <u>http://www.trimet.org</u> for routes and times.

Submit written testimony to the Planning and Sustainability Commission by Tuesday, February 25, 2020 at 5 p.m. Testimony must include your name and address.

Use the Map App:	Use U.S. Mail:
www.portland.gov/bps/riverplan/mapapp Click on the "Testify" button. Testifying in the Map App is as easy as sending an email.	Portland Planning and Sustainability Commission River Plan/South Reach Testimony 1900 SW 4th Avenue, Suite 7100 Portland, OR 97201

What happens next?

The Planning and Sustainability Commission will consider public comments on this proposal. Commissioners will then forward a recommendation to City Council for consideration and additional public review and comment.



for the scheduled time of this agenda item.

Why am I receiving this notice?

You are receiving this notice because you have expressed interest in being notified of certain Bureau of Planning and Sustainability projects, you are on one of our advisory groups, or you are a member of a neighborhood or business association.

What is this project about?

This project is an update to the *Willamette Greenway Plan* (1987) for an area along the Willamette River generally south of the Ross Island Bridge to the Portland city limits and the Riverdale/Dunthorpe neighborhood of unincorporated Multnomah County. This 20-year plan includes a future vision, policies, objectives and recommendations, including: Comprehensive Plan policy and map amendments, Zoning Map and Zoning Code changes, and an action plan. The plan also contains Scenic Resources and Natural Resources protection plans to support plan direction.

How can I review this proposal?

The River Plan/South Reach Proposed Draft includes the following:

- Volume 1: Policies, Objectives and Recommendations
- Volume 2: Scenic Resources Protection Plan
- Volume 3: Natural Resources Protection Plan

These documents are available on the project website at <u>www.portland.gov/south-reach</u> Hard copies are available at our office at 1900 SW 4th Avenue, 7th Floor. Contact the bureau receptionist for a copy at 503-823-7700.

How can I comment on this proposal?

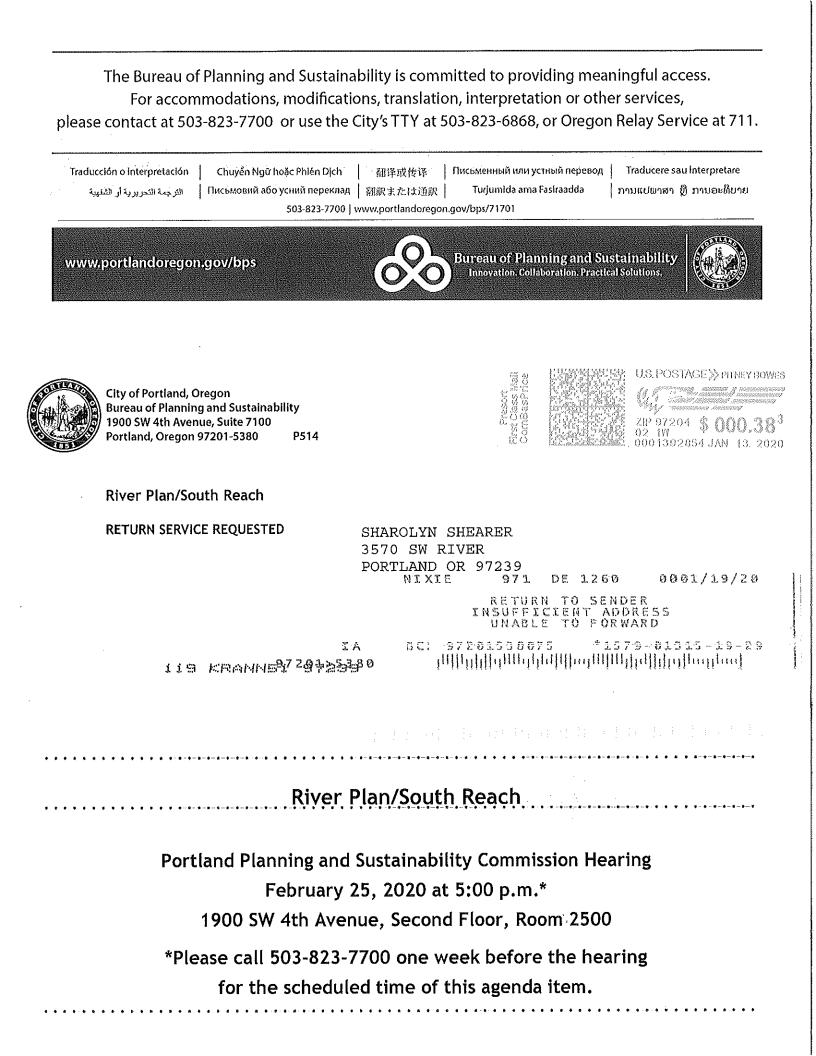
Testify at a Planning and Sustainability Commission hearing on February 25, 2020 at 5 p.m. at 1900 SW Fourth Avenue (SW 4th Avenue and Hall Street), Room 2500. Please call 503-823-7700 a week before the hearing for the specific scheduled time of this agenda item. Metered and pay parking is available in the vicinity. MAX, the Portland Streetcar and many buses serve this building; call Tri-Met at 503-238-7433 or go to their web site at http://www.trimet.org for routes and times.

Submit written testimony to the Planning and Sustainability Commission by Tuesday, February 25, 2020 at 5 p.m. Testimony must include your name and address.

Use the Map App:	Use U.S. Mail:
www.portland.gov/bps/riverplan/mapapp Click on the "Testify" button. Testifying in the Map App is as easy as sending an email.	Portland Planning and Sustainability Commission River Plan/South Reach Testimony 1900 SW 4th Avenue, Suite 7100 Portland, OR 97201

What happens next?

The Planning and Sustainability Commission will consider public comments on this proposal. Commissioners will then forward a recommendation to City Council for consideration and additional public review and comment.



Why am I receiving this notice?

You are receiving this notice because you have expressed interest in being notified of certain Bureau of Planning and Sustainability projects, you are on one of our advisory groups, or you are a member of a neighborhood or business association.

What is this project about?

This project is an update to the *Willamette Greenway Plan* (1987) for an area along the Willamette River generally south of the Ross Island Bridge to the Portland city limits and the Riverdale/Dunthorpe neighborhood of unincorporated Multnomah County. This 20-year plan includes a future vision, policies, objectives and recommendations, including: Comprehensive Plan policy and map amendments, Zoning Map and Zoning Code changes, and an action plan. The plan also contains Scenic Resources and Natural Resources protection plans to support plan direction.

How can I review this proposal?

The River Plan/South Reach Proposed Draft includes the following:

- Volume 1: Policies, Objectives and Recommendations
- Volume 2: Scenic Resources Protection Plan
- Volume 3: Natural Resources Protection Plan

These documents are available on the project website at <u>www.portland.gov/south-reach</u> Hard copies are available at our office at 1900 SW 4th Avenue, 7th Floor. Contact the bureau receptionist for a copy at 503-823-7700.

How can I comment on this proposal?

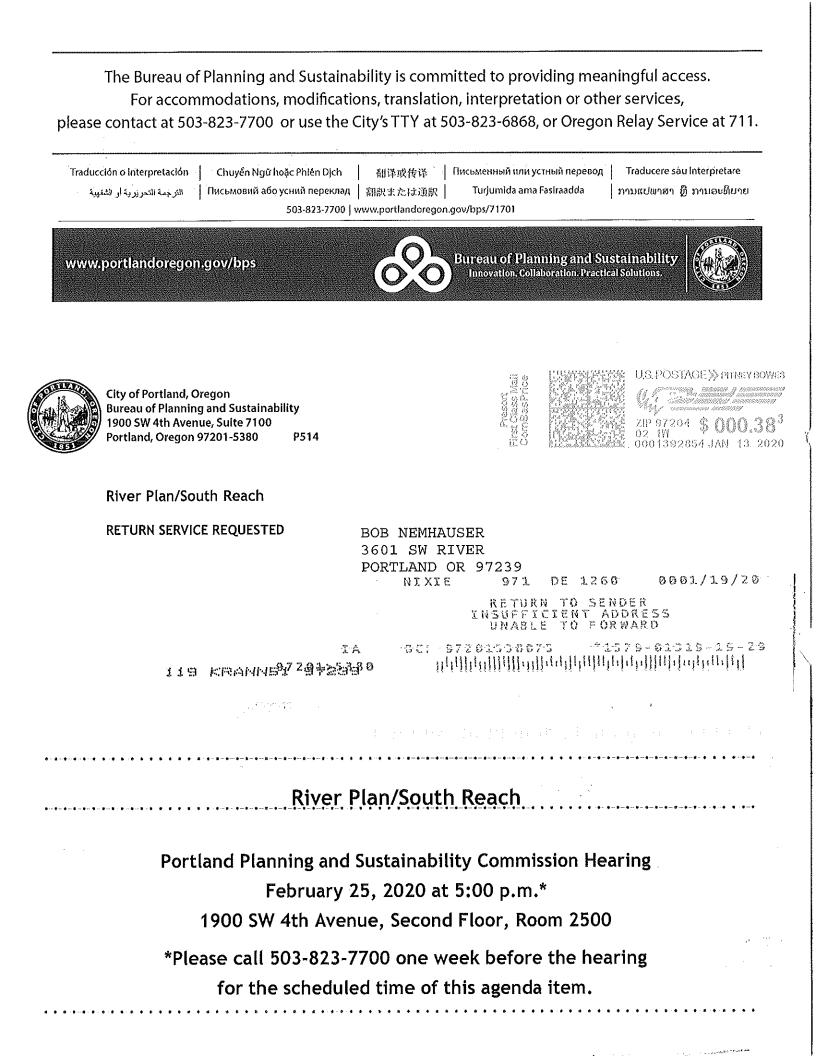
Testify at a Planning and Sustainability Commission hearing on February 25, 2020 at 5 p.m. at 1900 SW Fourth Avenue (SW 4th Avenue and Hall Street), Room 2500. Please call 503-823-7700 a week before the hearing for the specific scheduled time of this agenda item. Metered and pay parking is available in the vicinity. MAX, the Portland Streetcar and many buses serve this building; call Tri-Met at 503-238-7433 or go to their web site at http://www.trimet.org for routes and times.

Submit written testimony to the Planning and Sustainability Commission by Tuesday, February 25, 2020 at 5 p.m. Testimony must include your name and address.

Use the Map App:	Use U.S. Mail:
www.portland.gov/bps/riverplan/mapapp Click on the "Testify" button. Testifying in the Map App is as easy as sending an email.	Portland Planning and Sustainability Commission River Plan/South Reach Testimony 1900 SW 4th Avenue, Suite 7100 Portland, OR 97201

What happens next?

The Planning and Sustainability Commission will consider public comments on this proposal. Commissioners will then forward a recommendation to City Council for consideration and additional public review and comment.



Why am I receiving this notice?

You are receiving this notice because you have expressed interest in being notified of certain Bureau of Planning and Sustainability projects, you are on one of our advisory groups, or you are a member of a neighborhood or business association.

What is this project about?

This project is an update to the *Willamette Greenway Plan* (1987) for an area along the Willamette River generally south of the Ross Island Bridge to the Portland city limits and the Riverdale/Dunthorpe neighborhood of unincorporated Multnomah County. This 20-year plan includes a future vision, policies, objectives and recommendations, including: Comprehensive Plan policy and map amendments, Zoning Map and Zoning Code changes, and an action plan. The plan also contains Scenic Resources and Natural Resources protection plans to support plan direction.

How can I review this proposal?

The River Plan/South Reach Proposed Draft includes the following:

- Volume 1: Policies, Objectives and Recommendations
- Volume 2: Scenic Resources Protection Plan
- Volume 3: Natural Resources Protection Plan

These documents are available on the project website at <u>www.portland.gov/south-reach</u> Hard copies are available at our office at 1900 SW 4th Avenue, 7th Floor. Contact the bureau receptionist for a copy at 503-823-7700.

How can I comment on this proposal?

Testify at a Planning and Sustainability Commission hearing on February 25, 2020 at 5 p.m. at 1900 SW Fourth Avenue (SW 4th Avenue and Hall Street), Room 2500. Please call 503-823-7700 a week before the hearing for the specific scheduled time of this agenda item. Metered and pay parking is available in the vicinity. MAX, the Portland Streetcar and many buses serve this building; call Tri-Met at 503-238-7433 or go to their web site at <u>http://www.trimet.org</u> for routes and times.

Submit written testimony to the Planning and Sustainability Commission by Tuesday, February 25, 2020 at 5 p.m. Testimony must include your name and address.

Use the Map App:	Use U.S. Mail:
www.portland.gov/bps/riverplan/mapapp Click on the "Testify" button. Testifying in the Map App is as easy as sending an email.	Portland Planning and Sustainability Commission River Plan/South Reach Testimony 1900 SW 4th Avenue, Suite 7100 Portland, OR 97201

What happens next?

The Planning and Sustainability Commission will consider public comments on this proposal. Commissioners will then forward a recommendation to City Council for consideration and additional public review and comment.

The Bureau of Planning and Sustainability is committed to providing meaningful access. For accommodations, modifications, translation, interpretation or other services, please contact at 503-823-7700 or use the City's TTY at 503-823-6868, or Oregon Relay Service at 711. Traducere sau Interpretare Письменный или устный перевод Traducción o interpretación Chuyển Ngữ hoặc Phiến Dịch 翻译或传译 | Письмовий або усний переклад | 翻訳または通訳 | Turjumida ama Fasiraadda ການແປພາສາ ຫຼື ການອະທິບາຍ الترجمة التحريرية أو الشقيبة 503-823-7700 | www.portlandoregon.gov/bps/71701 Bureau of Planning and Sustainability Innovation. Collaboration. Practical Solutions. www.portlandoregon.gov/bps U.S. POSTAGE ≫ PITNEY BOWES City of Portland, Oregon Bureau of Planning and Sustainability 1900 SW 4th Avenue, Suite 7100 97204 \$ 000.3 Portland, Oregon 97201-5380 P514 $\{N\}$ 0001392854 JAN 13. 2020 **River Plan/South Reach RETURN SERVICE REQUESTED** CHARLIE DELOZIOR 3570 SW RIVER PKWY UNIT 200 PORTLAND OR 97239 DE 1260 NIXIE 0001/19/20 971 RETURN TO SENDER INSUFFICIENT ADDRESS UNABLE TO FORWARD ΞA. 86: 37201538075 * 1679-81944-49-25 119 KRANNS⁷²9425480 **River Plan/South Reach** Portland Planning and Sustainability Commission Hearing February 25, 2020 at 5:00 p.m.* 1900 SW 4th Avenue, Second Floor, Room 2500 *Please call 503-823-7700 one week before the hearing for the scheduled time of this agenda item.

Why am I receiving this notice?

You are receiving this notice because you have expressed interest in being notified of certain Bureau of Planning and Sustainability projects, you are on one of our advisory groups, or you are a member of a neighborhood or business association.

What is this project about?

This project is an update to the *Willamette Greenway Plan* (1987) for an area along the Willamette River generally south of the Ross Island Bridge to the Portland city limits and the Riverdale/Dunthorpe neighborhood of unincorporated Multnomah County. This 20-year plan includes a future vision, policies, objectives and recommendations, including: Comprehensive Plan policy and map amendments, Zoning Map and Zoning Code changes, and an action plan. The plan also contains Scenic Resources and Natural Resources protection plans to support plan direction.

How can I review this proposal?

The River Plan/South Reach Proposed Draft includes the following:

- Volume 1: Policies, Objectives and Recommendations
- Volume 2: Scenic Resources Protection Plan
- Volume 3: Natural Resources Protection Plan

These documents are available on the project website at <u>www.portland.gov/south-reach</u> Hard copies are available at our office at 1900 SW 4th Avenue, 7th Floor. Contact the bureau receptionist for a copy at 503-823-7700.

How can I comment on this proposal?

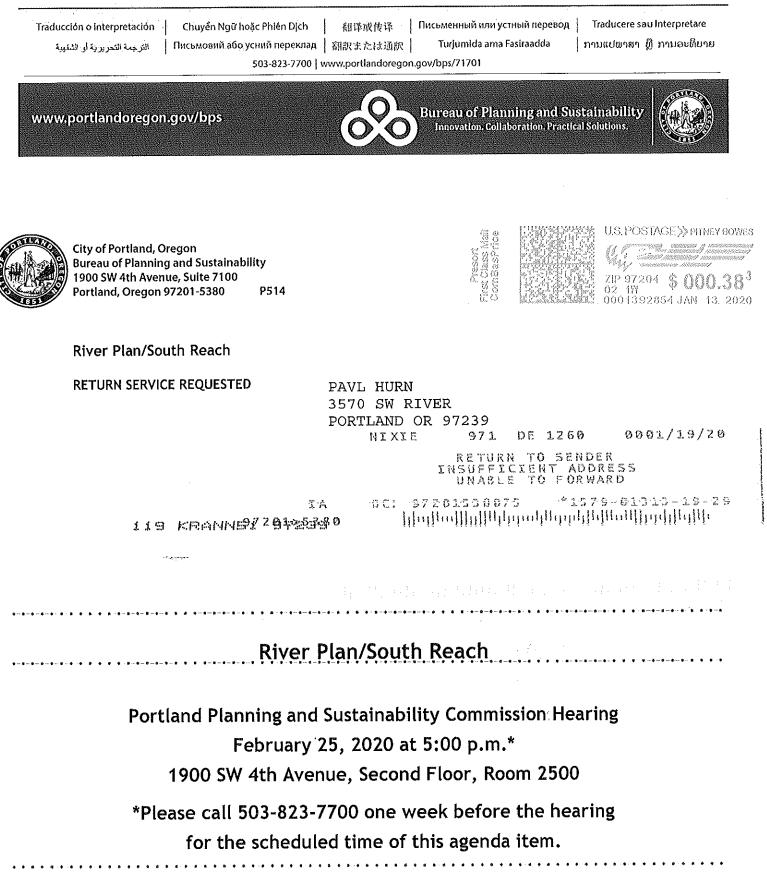
Testify at a Planning and Sustainability Commission hearing on February 25, 2020 at 5 p.m. at 1900 SW Fourth Avenue (SW 4th Avenue and Hall Street), Room 2500. Please call 503-823-7700 a week before the hearing for the specific scheduled time of this agenda item. Metered and pay parking is available in the vicinity. MAX, the Portland Streetcar and many buses serve this building; call Tri-Met at 503-238-7433 or go to their web site at <u>http://www.trimet.org</u> for routes and times.

Submit written testimony to the Planning and Sustainability Commission by Tuesday, February 25, 2020 at 5 p.m. Testimony must include your name and address.

Use the Map App:	Use U.S. Mail:
www.portland.gov/bps/riverplan/mapapp Click on the "Testify" button. Testifying in the Map App is as easy as sending an email.	Portland Planning and Sustainability Commission River Plan/South Reach Testimony 1900 SW 4th Avenue, Suite 7100 Portland, OR 97201

What happens next?

The Planning and Sustainability Commission will consider public comments on this proposal. Commissioners will then forward a recommendation to City Council for consideration and additional public review and comment.



Why am I receiving this notice?

You are receiving this notice because you have expressed interest in being notified of certain Bureau of Planning and Sustainability projects, you are on one of our advisory groups, or you are a member of a neighborhood or business association.

What is this project about?

This project is an update to the *Willamette Greenway Plan* (1987) for an area along the Willamette River generally south of the Ross Island Bridge to the Portland city limits and the Riverdale/Dunthorpe neighborhood of unincorporated Multnomah County. This 20-year plan includes a future vision, policies, objectives and recommendations, including: Comprehensive Plan policy and map amendments, Zoning Map and Zoning Code changes, and an action plan. The plan also contains Scenic Resources and Natural Resources protection plans to support plan direction.

How can I review this proposal?

The River Plan/South Reach Proposed Draft includes the following:

- Volume 1: Policies, Objectives and Recommendations
- Volume 2: Scenic Resources Protection Plan
- Volume 3: Natural Resources Protection Plan

These documents are available on the project website at <u>www.portland.gov/south-reach</u> Hard copies are available at our office at 1900 SW 4th Avenue, 7th Floor. Contact the bureau receptionist for a copy at 503-823-7700.

How can I comment on this proposal?

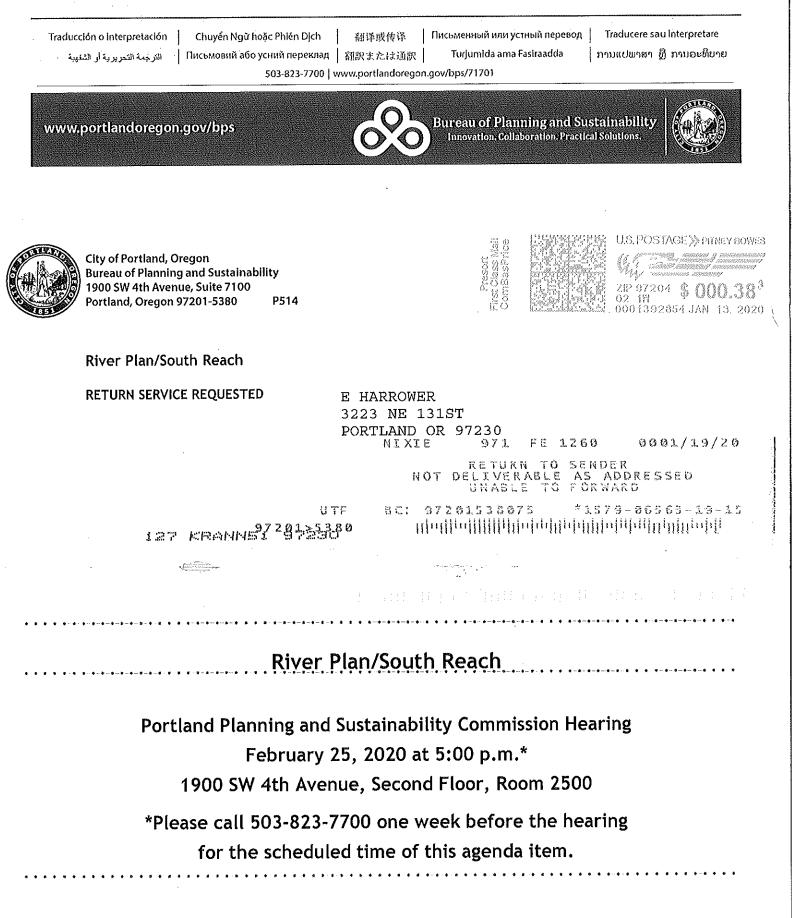
Testify at a Planning and Sustainability Commission hearing on February 25, 2020 at 5 p.m. at 1900 SW Fourth Avenue (SW 4th Avenue and Hall Street), Room 2500. Please call 503-823-7700 a week before the hearing for the specific scheduled time of this agenda item. Metered and pay parking is available in the vicinity. MAX, the Portland Streetcar and many buses serve this building; call Tri-Met at 503-238-7433 or go to their web site at <u>http://www.trimet.org</u> for routes and times.

Submit written testimony to the Planning and Sustainability Commission by Tuesday, February 25, 2020 at 5 p.m. Testimony must include your name and address.

Use the Map App:	Use U.S. Mail:
<u>www.portland.gov/bps/riverplan/mapapp</u> Click on the "Testify" button. Testifying in the Map App is as easy as sending an email.	Portland Planning and Sustainability Commission River Plan/South Reach Testimony 1900 SW 4th Avenue, Suite 7100 Portland, OR 97201

What happens next?

The Planning and Sustainability Commission will consider public comments on this proposal. Commissioners will then forward a recommendation to City Council for consideration and additional public review and comment.



Why am I receiving this notice?

You are receiving this notice because you have expressed interest in being notified of certain Bureau of Planning and Sustainability projects, you are on one of our advisory groups, or you are a member of a neighborhood or business association.

What is this project about?

This project is an update to the *Willamette Greenway Plan* (1987) for an area along the Willamette River generally south of the Ross Island Bridge to the Portland city limits and the Riverdale/Dunthorpe neighborhood of unincorporated Multnomah County. This 20-year plan includes a future vision, policies, objectives and recommendations, including: Comprehensive Plan policy and map amendments, Zoning Map and Zoning Code changes, and an action plan. The plan also contains Scenic Resources and Natural Resources protection plans to support plan direction.

How can I review this proposal?

The River Plan/South Reach Proposed Draft includes the following:

- Volume 1: Policies, Objectives and Recommendations
- Volume 2: Scenic Resources Protection Plan
- Volume 3: Natural Resources Protection Plan

These documents are available on the project website at <u>www.portland.gov/south-reach</u> Hard copies are available at our office at 1900 SW 4th Avenue, 7th Floor. Contact the bureau receptionist for a copy at 503-823-7700.

How can I comment on this proposal?

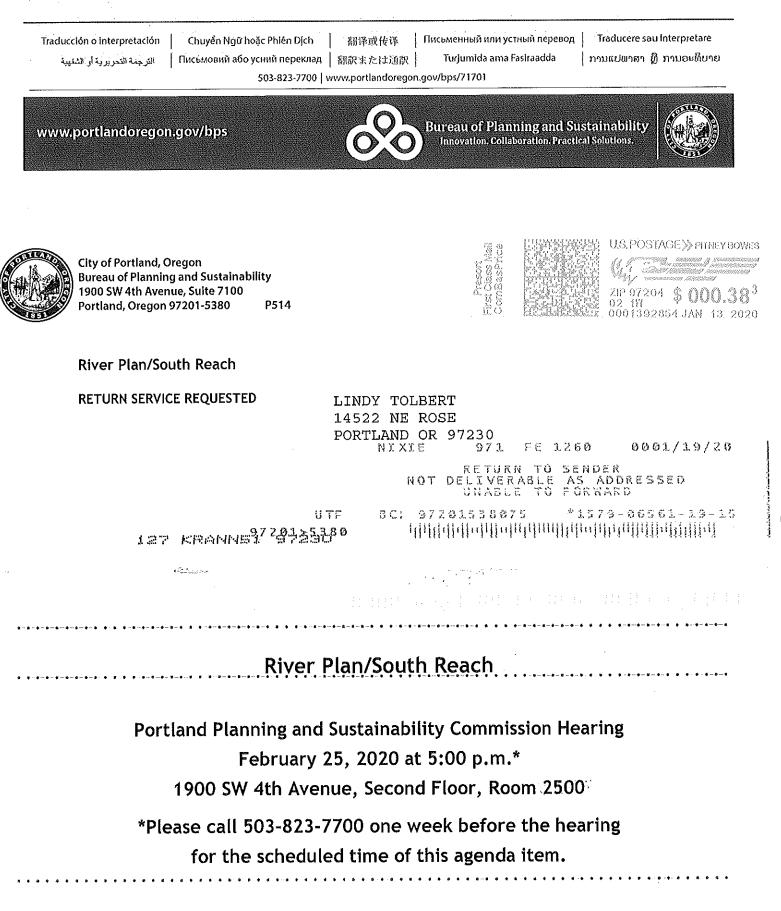
Testify at a Planning and Sustainability Commission hearing on February 25, 2020 at 5 p.m. at 1900 SW Fourth Avenue (SW 4th Avenue and Hall Street), Room 2500. Please call 503-823-7700 a week before the hearing for the specific scheduled time of this agenda item. Metered and pay parking is available in the vicinity. MAX, the Portland Streetcar and many buses serve this building; call Tri-Met at 503-238-7433 or go to their web site at http://www.trimet.org for routes and times.

Submit written testimony to the Planning and Sustainability Commission by Tuesday, February 25, 2020 at 5 p.m. Testimony must include your name and address.

Use the Map App:	Use U.S. Mail:
www.portland.gov/bps/riverplan/mapapp Click on the "Testify" button. Testifying in the Map App is as easy as sending an email.	Portland Planning and Sustainability Commission River Plan/South Reach Testimony 1900 SW 4th Avenue, Suite 7100 Portland, OR 97201

What happens next?

The Planning and Sustainability Commission will consider public comments on this proposal. Commissioners will then forward a recommendation to City Council for consideration and additional public review and comment.



Why am I receiving this notice?

You are receiving this notice because you have expressed interest in being notified of certain Bureau of Planning and Sustainability projects, you are on one of our advisory groups, or you are a member of a neighborhood or business association.

What is this project about?

This project is an update to the *Willamette Greenway Plan* (1987) for an area along the Willamette River generally south of the Ross Island Bridge to the Portland city limits and the Riverdale/Dunthorpe neighborhood of unincorporated Multnomah County. This 20-year plan includes a future vision, policies, objectives and recommendations, including: Comprehensive Plan policy and map amendments, Zoning Map and Zoning Code changes, and an action plan. The plan also contains Scenic Resources and Natural Resources protection plans to support plan direction.

How can I review this proposal?

The River Plan/South Reach Proposed Draft includes the following:

- Volume 1: Policies, Objectives and Recommendations
- Volume 2: Scenic Resources Protection Plan
- Volume 3: Natural Resources Protection Plan

These documents are available on the project website at <u>www.portland.gov/south-reach</u> Hard copies are available at our office at 1900 SW 4th Avenue, 7th Floor. Contact the bureau receptionist for a copy at 503-823-7700.

How can I comment on this proposal?

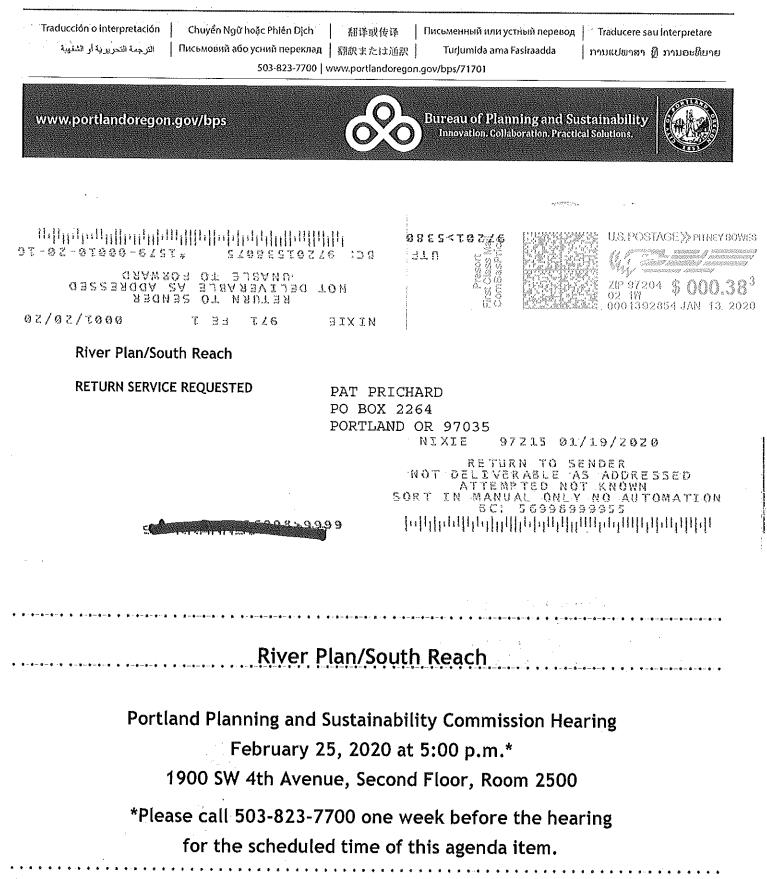
Testify at a Planning and Sustainability Commission hearing on February 25, 2020 at 5 p.m. at 1900 SW Fourth Avenue (SW 4th Avenue and Hall Street), Room 2500. Please call 503-823-7700 a week before the hearing for the specific scheduled time of this agenda item. Metered and pay parking is available in the vicinity. MAX, the Portland Streetcar and many buses serve this building; call Tri-Met at 503-238-7433 or go to their web site at <u>http://www.trimet.org</u> for routes and times.

Submit written testimony to the Planning and Sustainability Commission by Tuesday, February 25, 2020 at 5 p.m. Testimony must include your name and address.

Use the Map App:	Use U.S. Mail:
www.portland.gov/bps/riverplan/mapapp Click on the "Testify" button. Testifying in the Map App is as easy as sending an email.	Portland Planning and Sustainability Commission River Plan/South Reach Testimony 1900 SW 4th Avenue, Suite 7100 Portland, OR 97201

What happens next?

The Planning and Sustainability Commission will consider public comments on this proposal. Commissioners will then forward a recommendation to City Council for consideration and additional public review and comment.



Why am I receiving this notice?

You are receiving this notice because you have expressed interest in being notified of certain Bureau of Planning and Sustainability projects, you are on one of our advisory groups, or you are a member of a neighborhood or business association.

What is this project about?

This project is an update to the *Willamette Greenway Plan* (1987) for an area along the Willamette River generally south of the Ross Island Bridge to the Portland city limits and the Riverdale/Dunthorpe neighborhood of unincorporated Multnomah County. This 20-year plan includes a future vision, policies, objectives and recommendations, including: Comprehensive Plan policy and map amendments, Zoning Map and Zoning Code changes, and an action plan. The plan also contains Scenic Resources and Natural Resources protection plans to support plan direction.

How can I review this proposal?

The River Plan/South Reach Proposed Draft includes the following:

- Volume 1: Policies, Objectives and Recommendations
- Volume 2: Scenic Resources Protection Plan
- Volume 3: Natural Resources Protection Plan

These documents are available on the project website at <u>www.portland.gov/south-reach</u> Hard copies are available at our office at 1900 SW 4th Avenue, 7th Floor. Contact the bureau receptionist for a copy at 503-823-7700.

How can I comment on this proposal?

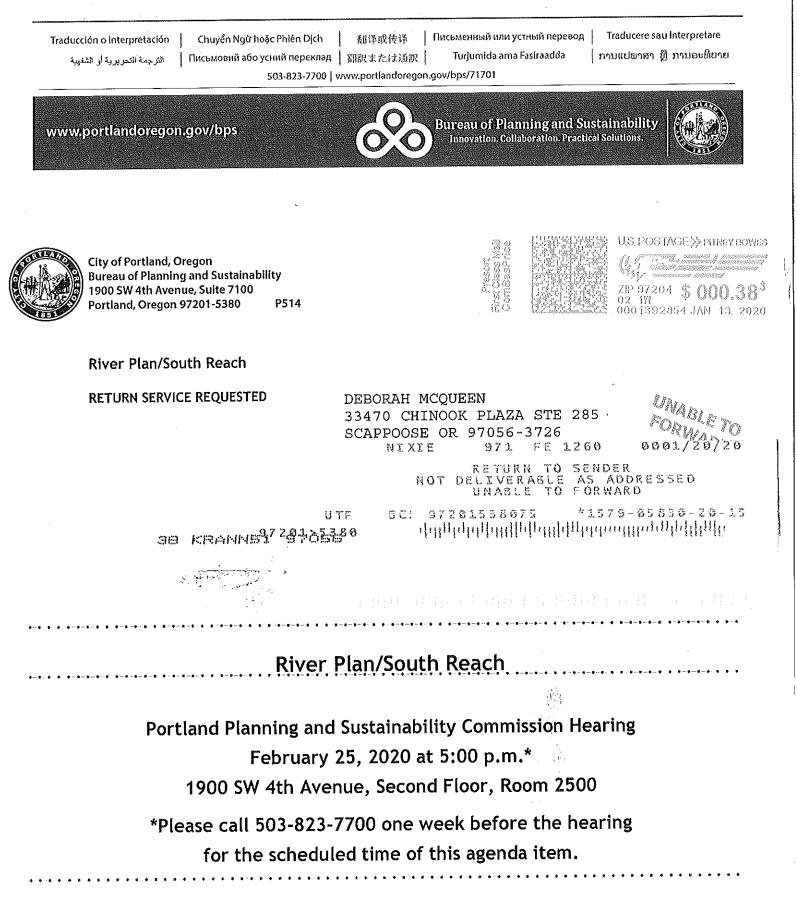
Testify at a Planning and Sustainability Commission hearing on February 25, 2020 at 5 p.m. at 1900 SW Fourth Avenue (SW 4th Avenue and Hall Street), Room 2500. Please call 503-823-7700 a week before the hearing for the specific scheduled time of this agenda item. Metered and pay parking is available in the vicinity. MAX, the Portland Streetcar and many buses serve this building; call Tri-Met at 503-238-7433 or go to their web site at http://www.trimet.org for routes and times.

Submit written testimony to the Planning and Sustainability Commission by Tuesday, February 25, 2020 at 5 p.m. Testimony must include your name and address.

Use the Map App:	Use U.S. Mail:
www.portland.gov/bps/riverplan/mapapp Click on the "Testify" button. Testifying in the Map App is as easy as sending an email.	Portland Planning <u>and</u> Sustainability Commission River Plan/South Reach Testimony 1900 SW 4th Avenue, Suite 7100 Portland, OR 97201

What happens next?

The Planning and Sustainability Commission will consider public comments on this proposal. Commissioners will then forward a recommendation to City Council for consideration and additional public review and comment.



Why am I receiving this notice?

You are receiving this notice because you have expressed interest in being notified of certain Bureau of Planning and Sustainability projects, you are on one of our advisory groups, or you are a member of a neighborhood or business association.

What is this project about?

This project is an update to the *Willamette Greenway Plan* (1987) for an area along the Willamette River generally south of the Ross Island Bridge to the Portland city limits and the Riverdale/Dunthorpe neighborhood of unincorporated Multnomah County. This 20-year plan includes a future vision, policies, objectives and recommendations, including: Comprehensive Plan policy and map amendments, Zoning Map and Zoning Code changes, and an action plan. The plan also contains Scenic Resources and Natural Resources protection plans to support plan direction.

How can I review this proposal?

The River Plan/South Reach Proposed Draft includes the following:

- Volume 1: Policies, Objectives and Recommendations
- Volume 2: Scenic Resources Protection Plan
- Volume 3: Natural Resources Protection Plan

These documents are available on the project website at <u>www.portland.gov/south-reach</u> Hard copies are available at our office at 1900 SW 4th Avenue, 7th Floor. Contact the bureau receptionist for a copy at 503-823-7700.

How can I comment on this proposal?

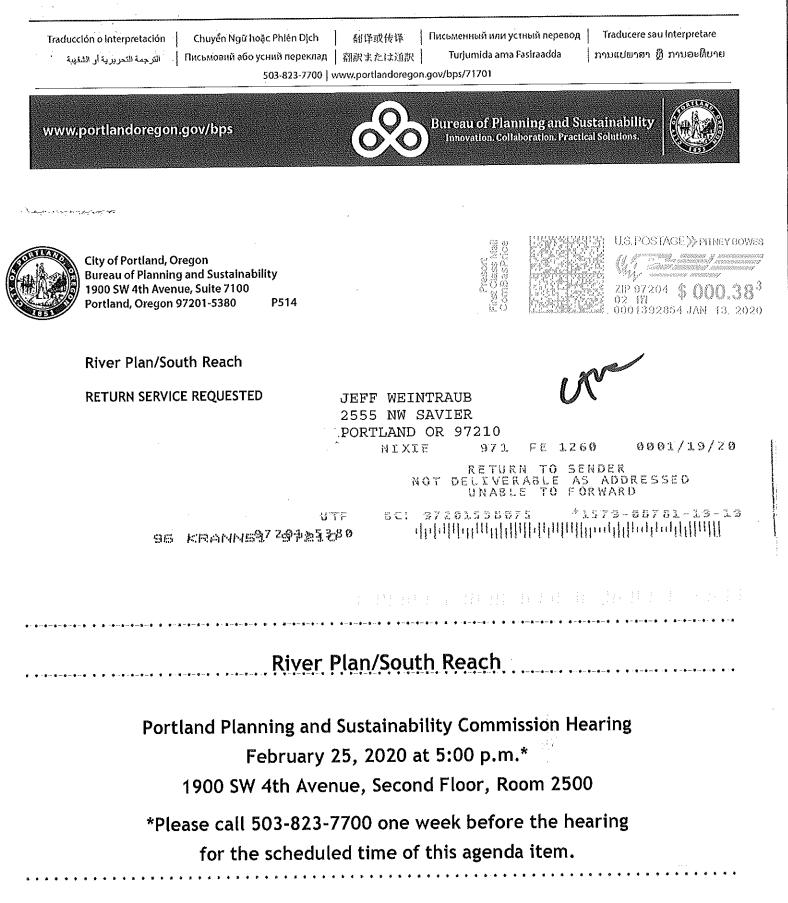
Testify at a Planning and Sustainability Commission hearing on February 25, 2020 at 5 p.m. at 1900 SW Fourth Avenue (SW 4th Avenue and Hall Street), Room 2500. Please call 503-823-7700 a week before the hearing for the specific scheduled time of this agenda item. Metered and pay parking is available in the vicinity. MAX, the Portland Streetcar and many buses serve this building; call Tri-Met at 503-238-7433 or go to their web site at <u>http://www.trimet.org</u> for routes and times.

Submit written testimony to the Planning and Sustainability Commission by Tuesday, February 25, 2020 at 5 p.m. Testimony must include your name and address.

Use the Map App:	Use U.S. Mail:
<u>www.portland.gov/bps/riverplan/mapapp</u> Click on the "Testify" button. Testifying in the Map App is as easy as sending an email.	Portland Planning and Sustainability Commission River Plan/South Reach Testimony 1900 SW 4th Avenue, Suite 7100 Portland, OR 97201

What happens next?

The Planning and Sustainability Commission will consider public comments on this proposal. Commissioners will then forward a recommendation to City Council for consideration and additional public review and comment.



Why am I receiving this notice?

You are receiving this notice because you have expressed interest in being notified of certain Bureau of Planning and Sustainability projects, you are on one of our advisory groups, or you are a member of a neighborhood or business association.

What is this project about?

This project is an update to the *Willamette Greenway Plan* (1987) for an area along the Willamette River generally south of the Ross Island Bridge to the Portland city limits and the Riverdale/Dunthorpe neighborhood of unincorporated Multnomah County. This 20-year plan includes a future vision, policies, objectives and recommendations, including: Comprehensive Plan policy and map amendments, Zoning Map and Zoning Code changes, and an action plan. The plan also contains Scenic Resources and Natural Resources protection plans to support plan direction.

How can I review this proposal?

The River Plan/South Reach Proposed Draft includes the following:

- Volume 1: Policies, Objectives and Recommendations
- Volume 2: Scenic Resources Protection Plan
- Volume 3: Natural Resources Protection Plan

These documents are available on the project website at <u>www.portland.gov/south-reach</u> Hard copies are available at our office at 1900 SW 4th Avenue, 7th Floor. Contact the bureau receptionist for a copy at 503-823-7700.

How can I comment on this proposal?

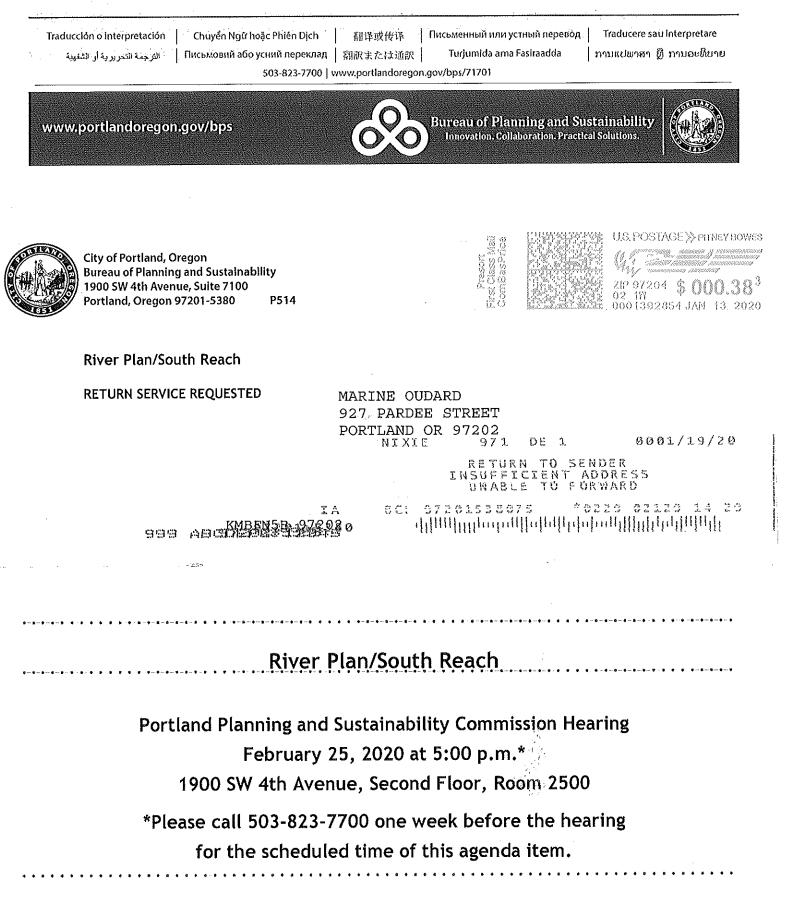
Testify at a Planning and Sustainability Commission hearing on February 25, 2020 at 5 p.m. at 1900 SW Fourth Avenue (SW 4th Avenue and Hall Street), Room 2500. Please call 503-823-7700 a week before the hearing for the specific scheduled time of this agenda item. Metered and pay parking is available in the vicinity. MAX, the Portland Streetcar and many buses serve this building; call Tri-Met at 503-238-7433 or go to their web site at <u>http://www.trimet.org</u> for routes and times.

Submit written testimony to the Planning and Sustainability Commission by Tuesday, February 25, 2020 at 5 p.m. Testimony must include your name and address.

Use the Map App:	Use U.S. Mail:
www.portland.gov/bps/riverplan/mapapp Click on the "Testify" button. Testifying in the Map App is as easy as sending an email.	Portland Planning and Sustainability Commission River Plan/South Reach Testimony 1900 SW 4th Avenue, Suite 7100 Portland, OR 97201

What happens next?

The Planning and Sustainability Commission will consider public comments on this proposal. Commissioners will then forward a recommendation to City Council for consideration and additional public review and comment.



Why am I receiving this notice?

You are receiving this notice because you have expressed interest in being notified of certain Bureau of Planning and Sustainability projects, you are on one of our advisory groups, or you are a member of a neighborhood or business association.

What is this project about?

This project is an update to the *Willamette Greenway Plan* (1987) for an area along the Willamette River generally south of the Ross Island Bridge to the Portland city limits and the Riverdale/Dunthorpe neighborhood of unincorporated Multnomah County. This 20-year plan includes a future vision, policies, objectives and recommendations, including: Comprehensive Plan policy and map amendments, Zoning Map and Zoning Code changes, and an action plan. The plan also contains Scenic Resources and Natural Resources protection plans to support plan direction.

How can I review this proposal?

The River Plan/South Reach Proposed Draft includes the following:

- Volume 1: Policies, Objectives and Recommendations
- Volume 2: Scenic Resources Protection Plan
- Volume 3: Natural Resources Protection Plan

These documents are available on the project website at <u>www.portland.gov/south-reach</u> Hard copies are available at our office at 1900 SW 4th Avenue, 7th Floor. Contact the bureau receptionist for a copy at 503-823-7700.

How can I comment on this proposal?

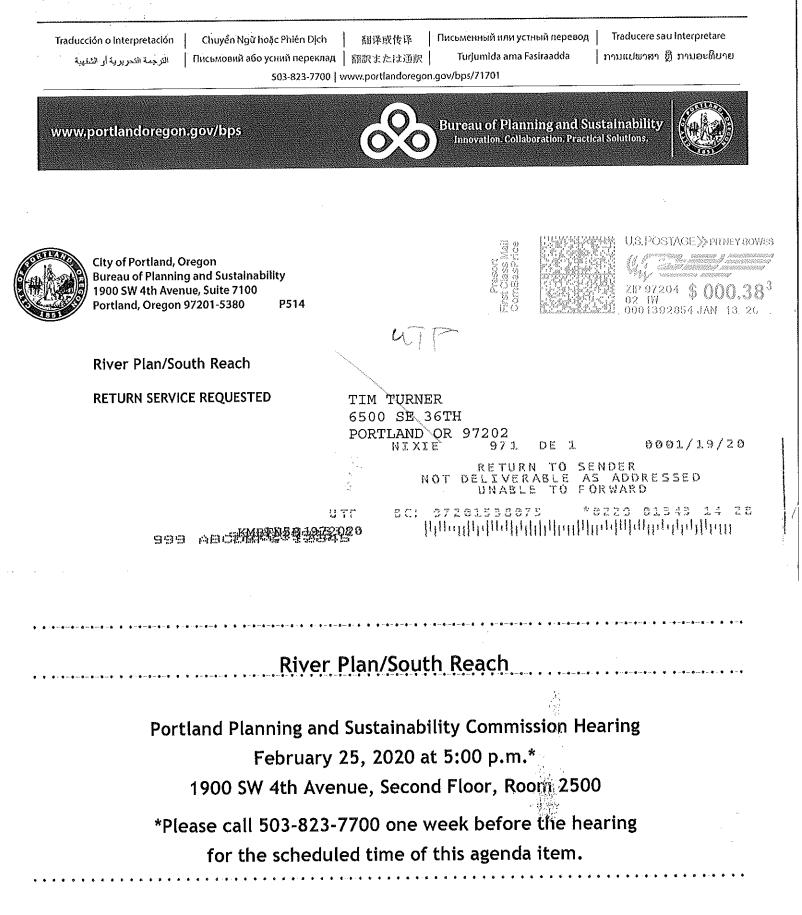
Testify at a Planning and Sustainability Commission hearing on February 25, 2020 at 5 p.m. at 1900 SW Fourth Avenue (SW 4th Avenue and Hall Street), Room 2500. Please call 503-823-7700 a week before the hearing for the specific scheduled time of this agenda item. Metered and pay parking is available in the vicinity. MAX, the Portland Streetcar and many buses serve this building; call Tri-Met at 503-238-7433 or go to their web site at <u>http://www.trimet.org</u> for routes and times.

Submit written testimony to the Planning and Sustainability Commission by Tuesday, February 25, 2020 at 5 p.m. Testimony must include your name and address.

Use the Map App:	Use U.S. Mail:
<u>www.portland.gov/bps/riverplan/mapapp</u> Click on the "Testify" button. Testifying in the Map App is as easy as sending an email.	Portland Planning and Sustainability Commission River Plan/South Reach Testimony 1900 SW 4th Avenue, Suite 7100 Portland, OR 97201

What happens next?

The Planning and Sustainability Commission will consider public comments on this proposal. Commissioners will then forward a recommendation to City Council for consideration and additional public review and comment.



Why am I receiving this notice?

You are receiving this notice because you have expressed interest in being notified of certain Bureau of Planning and Sustainability projects, you are on one of our advisory groups, or you are a member of a neighborhood or business association.

What is this project about?

This project is an update to the *Willamette Greenway Plan* (1987) for an area along the Willamette River generally south of the Ross Island Bridge to the Portland city limits and the Riverdale/Dunthorpe neighborhood of unincorporated Multnomah County. This 20-year plan includes a future vision, policies, objectives and recommendations, including: Comprehensive Plan policy and map amendments, Zoning Map and Zoning Code changes, and an action plan. The plan also contains Scenic Resources and Natural Resources protection plans to support plan direction.

How can I review this proposal?

The River Plan/South Reach Proposed Draft includes the following:

- Volume 1: Policies, Objectives and Recommendations
- Volume 2: Scenic Resources Protection Plan
- Volume 3: Natural Resources Protection Plan

These documents are available on the project website at <u>www.portland.gov/south-reach</u> Hard copies are available at our office at 1900 SW 4th Avenue, 7th Floor. Contact the bureau receptionist for a copy at 503-823-7700.

How can I comment on this proposal?

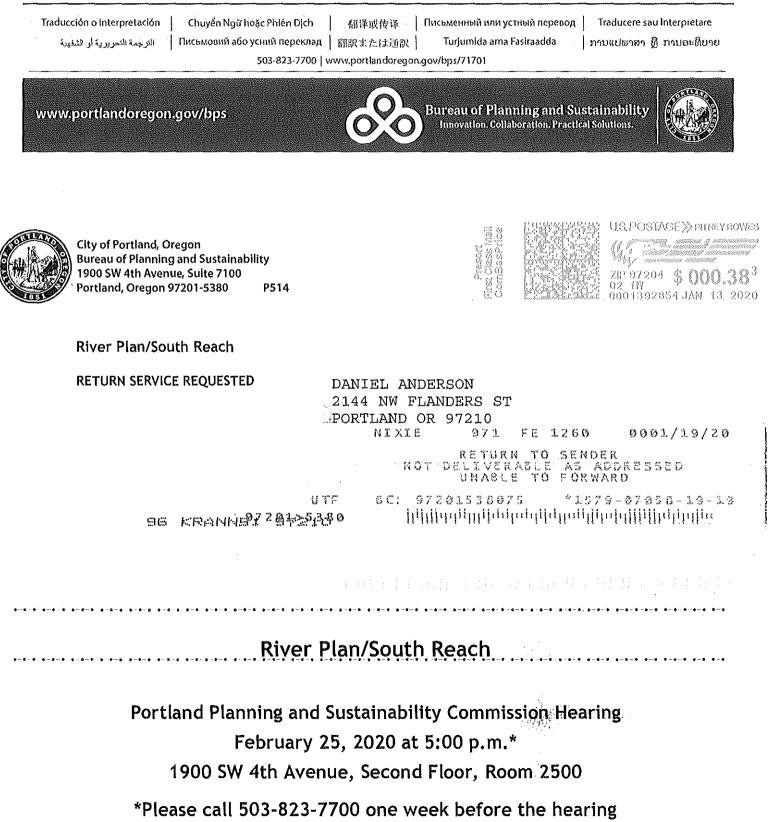
Testify at a Planning and Sustainability Commission hearing on February 25, 2020 at 5 p.m. at 1900 SW Fourth Avenue (SW 4th Avenue and Hall Street), Room 2500. Please call 503-823-7700 a week before the hearing for the specific scheduled time of this agenda item. Metered and pay parking is available in the vicinity. MAX, the Portland Streetcar and many buses serve this building; call Tri-Met at 503-238-7433 or go to their web site at <u>http://www.trimet.org</u> for routes and times.

Submit written testimony to the Planning and Sustainability Commission by Tuesday, February 25, 2020 at 5 p.m. Testimony must include your name and address.

Use the Map App:	Use U.S. Mail:
www.portland.gov/bps/riverplan/mapapp Click on the "Testify" button. Testifying in the Map App is as easy as sending an email.	Portland Planning and Sustainability Commission River Plan/South Reach Testimony 1900 SW 4th Avenue, Suite 7100 Portland, OR 97201

What happens next?

The Planning and Sustainability Commission will consider public comments on this proposal. Commissioners will then forward a recommendation to City Council for consideration and additional public review and comment.



for the scheduled time of this agenda item.

Why am I receiving this notice?

You are receiving this notice because you have expressed interest in being notified of certain Bureau of Planning and Sustainability projects, you are on one of our advisory groups, or you are a member of a neighborhood or business association.

What is this project about?

This project is an update to the *Willamette Greenway Plan* (1987) for an area along the Willamette River generally south of the Ross Island Bridge to the Portland city limits and the Riverdale/Dunthorpe neighborhood of unincorporated Multnomah County. This 20-year plan includes a future vision, policies, objectives and recommendations, including: Comprehensive Plan policy and map amendments, Zoning Map and Zoning Code changes, and an action plan. The plan also contains Scenic Resources and Natural Resources protection plans to support plan direction.

How can I review this proposal?

The River Plan/South Reach Proposed Draft includes the following:

- Volume 1: Policies, Objectives and Recommendations
- Volume 2: Scenic Resources Protection Plan
- Volume 3: Natural Resources Protection Plan

These documents are available on the project website at <u>www.portland.gov/south-reach</u> Hard copies are available at our office at 1900 SW 4th Avenue, 7th Floor. Contact the bureau receptionist for a copy at 503-823-7700.

How can I comment on this proposal?

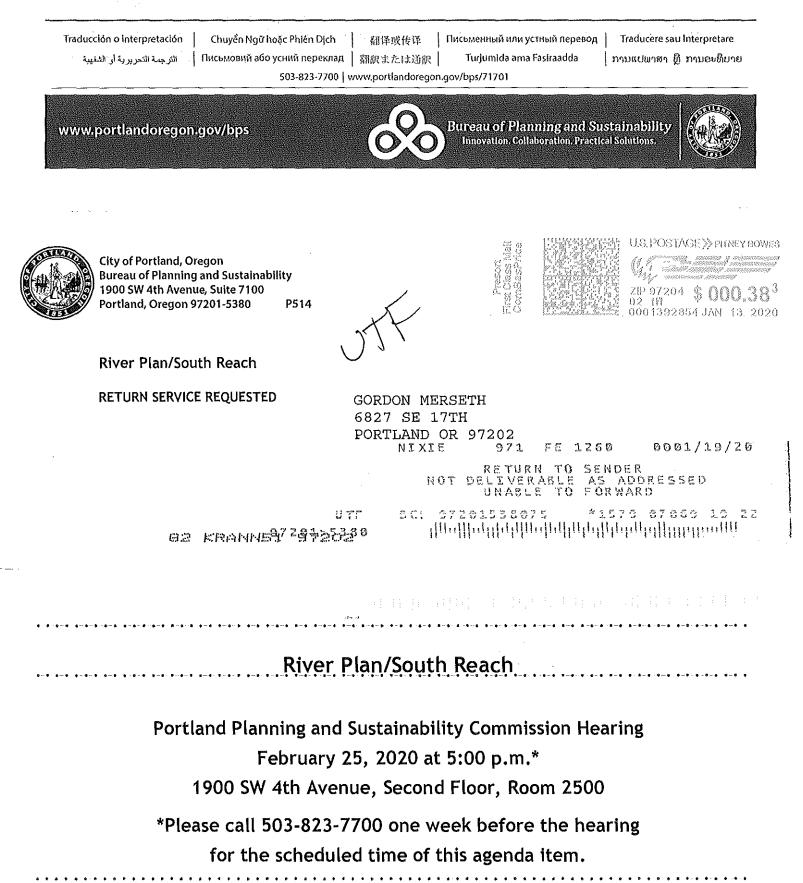
Testify at a Planning and Sustainability Commission hearing on February 25, 2020 at 5 p.m. at 1900 SW Fourth Avenue (SW 4th Avenue and Hall Street), Room 2500. Please call 503-823-7700 a week before the hearing for the specific scheduled time of this agenda item. Metered and pay parking is available in the vicinity. MAX, the Portland Streetcar and many buses serve this building; call Tri-Met at 503-238-7433 or go to their web site at http://www.trimet.org for routes and times.

Submit written testimony to the Planning and Sustainability Commission by Tuesday, February 25, 2020 at 5 p.m. Testimony must include your name and address.

Use the Map App:	Use U.S. Mail:
www.portland.gov/bps/riverplan/mapapp Click on the "Testify" button. Testifying in the Map App is as easy as sending an email.	Portland Planning and Sustainability Commission River Plan/South Reach Testimony 1900 SW 4th Avenue, Suite 7100 Portland, OR 97201

What happens next?

The Planning and Sustainability Commission will consider public comments on this proposal. Commissioners will then forward a recommendation to City Council for consideration and additional public review and comment.



Why am I receiving this notice?

You are receiving this notice because you have expressed interest in being notified of certain Bureau of Planning and Sustainability projects, you are on one of our advisory groups, or you are a member of a neighborhood or business association.

What is this project about?

This project is an update to the *Willamette Greenway Plan* (1987) for an area along the Willamette River generally south of the Ross Island Bridge to the Portland city limits and the Riverdale/Dunthorpe neighborhood of unincorporated Multnomah County. This 20-year plan includes a future vision, policies, objectives and recommendations, including: Comprehensive Plan policy and map amendments, Zoning Map and Zoning Code changes, and an action plan. The plan also contains Scenic Resources and Natural Resources protection plans to support plan direction.

How can I review this proposal?

The River Plan/South Reach Proposed Draft includes the following:

- Volume 1: Policies, Objectives and Recommendations
- Volume 2: Scenic Resources Protection Plan
- Volume 3: Natural Resources Protection Plan

These documents are available on the project website at <u>www.portland.gov/south-reach</u> Hard copies are available at our office at 1900 SW 4th Avenue, 7th Floor. Contact the bureau receptionist for a copy at 503-823-7700.

How can I comment on this proposal?

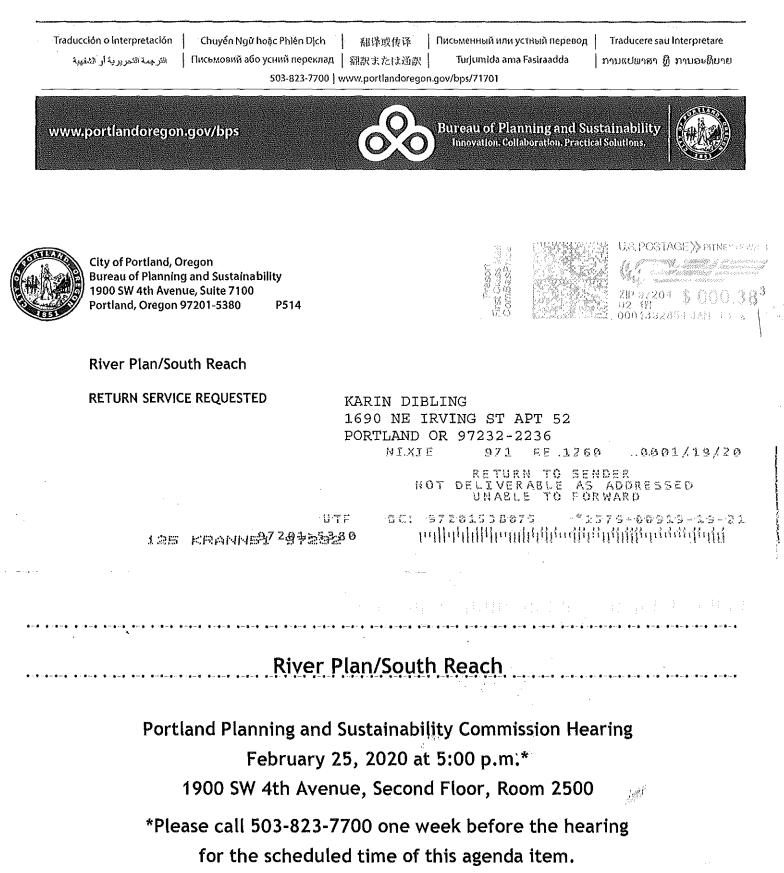
Testify at a Planning and Sustainability Commission hearing on February 25, 2020 at 5 p.m. at 1900 SW Fourth Avenue (SW 4th Avenue and Hall Street), Room 2500. Please call 503-823-7700 a week before the hearing for the specific scheduled time of this agenda item. Metered and pay parking is available in the vicinity. MAX, the Portland Streetcar and many buses serve this building; call Tri-Met at 503-238-7433 or go to their web site at <u>http://www.trimet.org</u> for routes and times.

Submit written testimony to the Planning and Sustainability Commission by Tuesday, February 25, 2020 at 5 p.m. Testimony must include your name and address.

Use the Map App:	Use U.S. Mail:
www.portland.gov/bps/riverplan/mapapp Click on the "Testify" button. Testifying in the Map App is as easy as sending an email.	Portland Planning and Sustainability Commission River Plan/South Reach Testimony 1900 SW 4th Avenue, Suite 7100 Portland, OR 97201

What happens next?

The Planning and Sustainability Commission will consider public comments on this proposal. Commissioners will then forward a recommendation to City Council for consideration and additional public review and comment.



ė,

1

Why am I receiving this notice?

You are receiving this notice because you have expressed interest in being notified of certain Bureau of Planning and Sustainability projects, you are on one of our advisory groups, or you are a member of a neighborhood or business association.

What is this project about?

This project is an update to the *Willamette Greenway Plan* (1987) for an area along the Willamette River generally south of the Ross Island Bridge to the Portland city limits and the Riverdale/Dunthorpe neighborhood of unincorporated Multnomah County. This 20-year plan includes a future vision, policies, objectives and recommendations, including: Comprehensive Plan policy and map amendments, Zoning Map and Zoning Code changes, and an action plan. The plan also contains Scenic Resources and Natural Resources protection plans to support plan direction.

How can I review this proposal?

The River Plan/South Reach Proposed Draft includes the following:

- Volume 1: Policies, Objectives and Recommendations
- Volume 2: Scenic Resources Protection Plan
- Volume 3: Natural Resources Protection Plan

These documents are available on the project website at <u>www.portland.gov/south-reach</u> Hard copies are available at our office at 1900 SW 4th Avenue, 7th Floor. Contact the bureau receptionist for a copy at 503-823-7700.

How can I comment on this proposal?

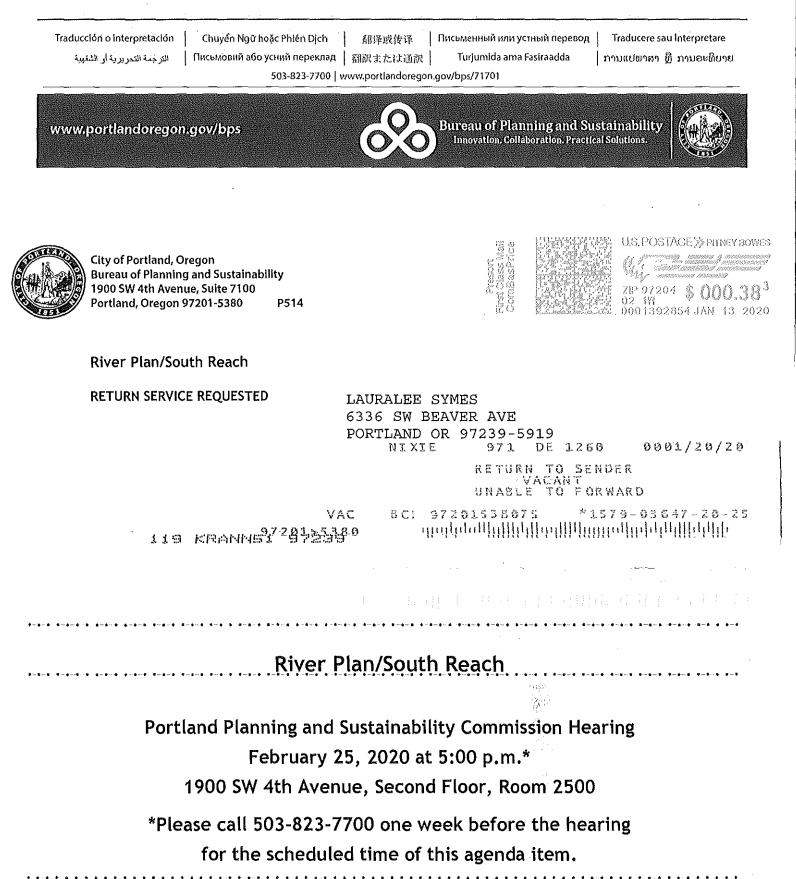
Testify at a Planning and Sustainability Commission hearing on February 25, 2020 at 5 p.m. at 1900 SW Fourth Avenue (SW 4th Avenue and Hall Street), Room 2500. Please call 503-823-7700 a week before the hearing for the specific scheduled time of this agenda item. Metered and pay parking is available in the vicinity. MAX, the Portland Streetcar and many buses serve this building; call Tri-Met at 503-238-7433 or go to their web site at <u>http://www.trimet.org</u> for routes and times.

Submit written testimony to the Planning and Sustainability Commission by Tuesday, February 25, 2020 at 5 p.m. Testimony must include your name and address.

Use the Map App:	Use U.S. Mail:
www.portland.gov/bps/riverplan/mapapp Click on the "Testify" button. Testifying in the Map App is as easy as sending an email.	Portland Planning and Sustainability Commission River Plan/South Reach Testimony 1900 SW 4th Avenue, Suite 7100 Portland, OR 97201

What happens next?

The Planning and Sustainability Commission will consider public comments on this proposal. Commissioners will then forward a recommendation to City Council for consideration and additional public review and comment.



Why am I receiving this notice?

You are receiving this notice because you have expressed interest in being notified of certain Bureau of Planning and Sustainability projects, you are on one of our advisory groups, or you are a member of a neighborhood or business association.

What is this project about?

This project is an update to the *Willamette Greenway Plan* (1987) for an area along the Willamette River generally south of the Ross Island Bridge to the Portland city limits and the Riverdale/Dunthorpe neighborhood of unincorporated Multnomah County. This 20-year plan includes a future vision, policies, objectives and recommendations, including: Comprehensive Plan policy and map amendments, Zoning Map and Zoning Code changes, and an action plan. The plan also contains Scenic Resources and Natural Resources protection plans to support plan direction.

How can I review this proposal?

The River Plan/South Reach Proposed Draft includes the following:

- Volume 1: Policies, Objectives and Recommendations
- Volume 2: Scenic Resources Protection Plan
- Volume 3: Natural Resources Protection Plan

These documents are available on the project website at <u>www.portland.gov/south-reach</u> Hard copies are available at our office at 1900 SW 4th Avenue, 7th Floor. Contact the bureau receptionist for a copy at 503-823-7700.

How can I comment on this proposal?

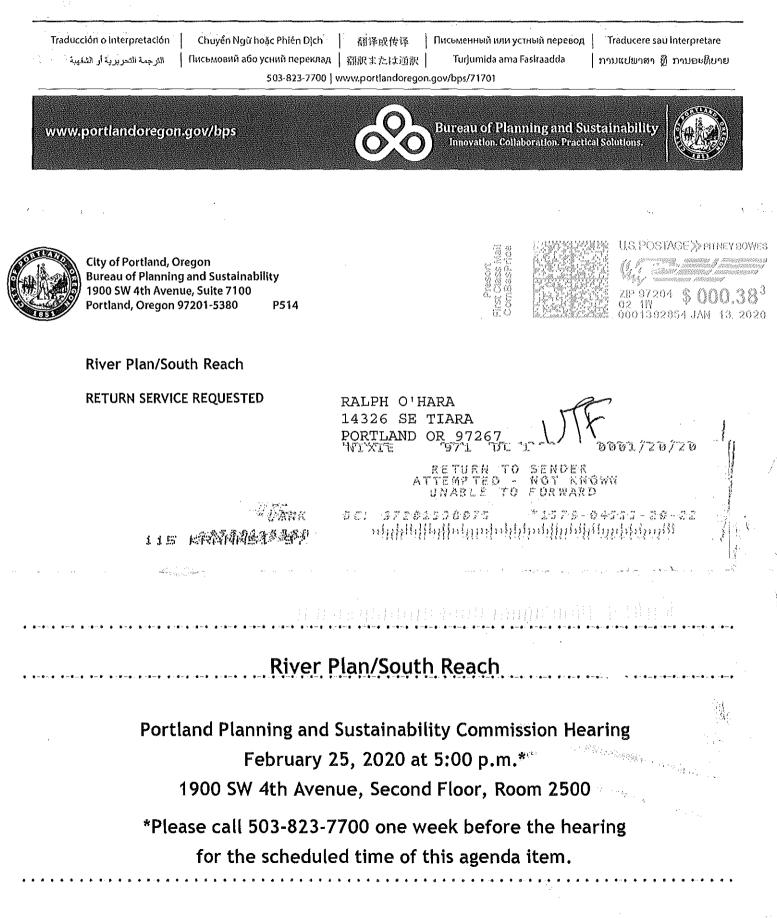
Testify at a Planning and Sustainability Commission hearing on February 25, 2020 at 5 p.m. at 1900 SW Fourth Avenue (SW 4th Avenue and Hall Street), Room 2500. Please call 503-823-7700 a week before the hearing for the specific scheduled time of this agenda item. Metered and pay parking is available in the vicinity. MAX, the Portland Streetcar and many buses serve this building; call Tri-Met at 503-238-7433 or go to their web site at <u>http://www.trimet.org</u> for routes and times.

Submit written testimony to the Planning and Sustainability Commission by Tuesday, February 25, 2020 at 5 p.m. Testimony must include your name and address.

Use the Map App:	Use U.S. Mail:
www.portland.gov/bps/riverplan/mapapp Click on the "Testify" button. Testifying in the Map App is as easy as sending an email.	Portland Planning and Sustainability Commission River Plan/South Reach Testimony 1900 SW 4th Avenue, Suite 7100 Portland, OR 97201

What happens next?

The Planning and Sustainability Commission will consider public comments on this proposal. Commissioners will then forward a recommendation to City Council for consideration and additional public review and comment.



Why am I receiving this notice?

You are receiving this notice because you have expressed interest in being notified of certain Bureau of Planning and Sustainability projects, you are on one of our advisory groups, or you are a member of a neighborhood or business association.

What is this project about?

This project is an update to the *Willamette Greenway Plan* (1987) for an area along the Willamette River generally south of the Ross Island Bridge to the Portland city limits and the Riverdale/Dunthorpe neighborhood of unincorporated Multnomah County. This 20-year plan includes a future vision, policies, objectives and recommendations, including: Comprehensive Plan policy and map amendments, Zoning Map and Zoning Code changes, and an action plan. The plan also contains Scenic Resources and Natural Resources protection plans to support plan direction.

How can I review this proposal?

The River Plan/South Reach Proposed Draft includes the following:

- Volume 1: Policies, Objectives and Recommendations
- Volume 2: Scenic Resources Protection Plan
- Volume 3: Natural Resources Protection Plan

These documents are available on the project website at <u>www.portland.gov/south-reach</u> Hard copies are available at our office at 1900 SW 4th Avenue, 7th Floor. Contact the bureau receptionist for a copy at 503-823-7700.

How can I comment on this proposal?

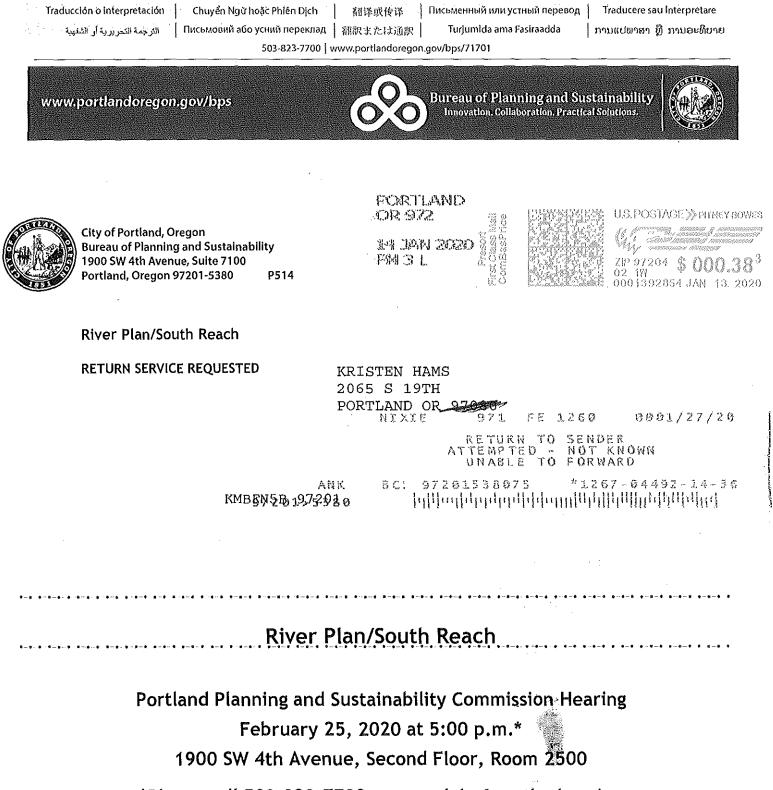
Testify at a Planning and Sustainability Commission hearing on February 25, 2020 at 5 p.m. at 1900 SW Fourth Avenue (SW 4th Avenue and Hall Street), Room 2500. Please call 503-823-7700 a week before the hearing for the specific scheduled time of this agenda item. Metered and pay parking is available in the vicinity. MAX, the Portland Streetcar and many buses serve this building; call Tri-Met at 503-238-7433 or go to their web site at <u>http://www.trimet.org</u> for routes and times.

Submit written testimony to the Planning and Sustainability Commission by Tuesday, February 25, 2020 at 5 p.m. Testimony must include your name and address.

Use the Map App:	Use U.S. Mail:
www.portland.gov/bps/riverplan/mapapp Click on the "Testify" button. Testifying in the Map App is as easy as sending an email.	Portland Planning and Sustainability Commission River Plan/South Reach Testimony 1900 SW 4th Avenue, Suite 7100 Portland, OR 97201

What happens next?

The Planning and Sustainability Commission will consider public comments on this proposal. Commissioners will then forward a recommendation to City Council for consideration and additional public review and comment.



*Please call 503-823-7700 one week before the hearing for the scheduled time of this agenda item.

1.200 Mar. 14.1

Why am I receiving this notice?

You are receiving this notice because you have expressed interest in being notified of certain Bureau of Planning and Sustainability projects, you are on one of our advisory groups, or you are a member of a neighborhood or business association.

What is this project about?

This project is an update to the *Willamette Greenway Plan* (1987) for an area along the Willamette River generally south of the Ross Island Bridge to the Portland city limits and the Riverdale/Dunthorpe neighborhood of unincorporated Multnomah County. This 20-year plan includes a future vision, policies, objectives and recommendations, including: Comprehensive Plan policy and map amendments, Zoning Map and Zoning Code changes, and an action plan. The plan also contains Scenic Resources and Natural Resources protection plans to support plan direction.

How can I review this proposal?

The River Plan/South Reach Proposed Draft includes the following:

- Volume 1: Policies, Objectives and Recommendations
- Volume 2: Scenic Resources Protection Plan
- Volume 3: Natural Resources Protection Plan

These documents are available on the project website at <u>www.portland.gov/south-reach</u> Hard copies are available at our office at 1900 SW 4th Avenue, 7th Floor. Contact the bureau receptionist for a copy at 503-823-7700.

How can I comment on this proposal?

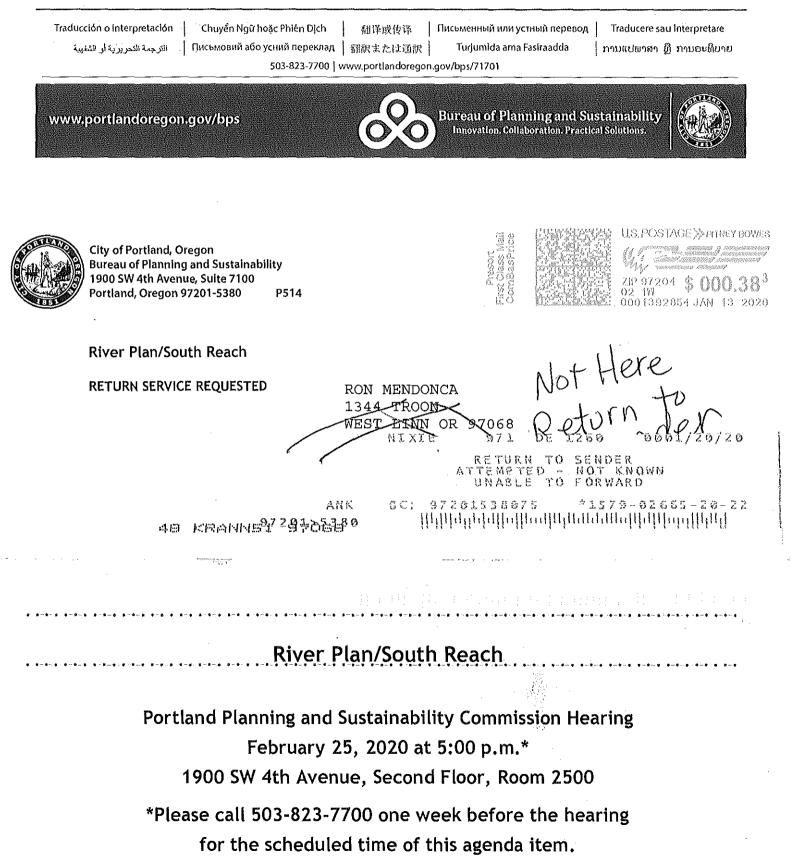
Testify at a Planning and Sustainability Commission hearing on February 25, 2020 at 5 p.m. at 1900 SW Fourth Avenue (SW 4th Avenue and Hall Street), Room 2500. Please call 503-823-7700 a week before the hearing for the specific scheduled time of this agenda item. Metered and pay parking is available in the vicinity. MAX, the Portland Streetcar and many buses serve this building; call Tri-Met at 503-238-7433 or go to their web site at http://www.trimet.org for routes and times.

Submit written testimony to the Planning and Sustainability Commission by Tuesday, February 25, 2020 at 5 p.m. Testimony must include your name and address.

Use the Map App:	Use U.S. Mail:
<u>www.portland.gov/bps/riverplan/mapapp</u> Click on the "Testify" button. Testifying in the Map App is as easy as sending an email.	Portland Planning and Sustainability Commission River Plan/South Reach Testimony 1900 SW 4th Avenue, Suite 7100 Portland, OR 97201

What happens next?

The Planning and Sustainability Commission will consider public comments on this proposal. Commissioners will then forward a recommendation to City Council for consideration and additional public review and comment.



Why am I receiving this notice?

You are receiving this notice because you have expressed interest in being notified of certain Bureau of Planning and Sustainability projects, you are on one of our advisory groups, or you are a member of a neighborhood or business association.

What is this project about?

This project is an update to the *Willamette Greenway Plan* (1987) for an area along the Willamette River generally south of the Ross Island Bridge to the Portland city limits and the Riverdale/Dunthorpe neighborhood of unincorporated Multnomah County. This 20-year plan includes a future vision, policies, objectives and recommendations, including: Comprehensive Plan policy and map amendments, Zoning Map and Zoning Code changes, and an action plan. The plan also contains Scenic Resources and Natural Resources protection plans to support plan direction.

How can I review this pronosal?

The River Plan/South Reach Proposed Draft includes the following:

- Volume 1: Policies, Objectives and Recommendations
- Volume 2: Scenic Resources Protection Plan
- Volume 3: Natural Resources Protection Plan

These documents are available on the project website at <u>www.portland.gov/south-reach</u> Hard copies are available at our office at 1900 SW 4th Avenue, 7th Floor. Contact the bureau receptionist for a copy at 503-823-7700.

How can I comment on this proposal?

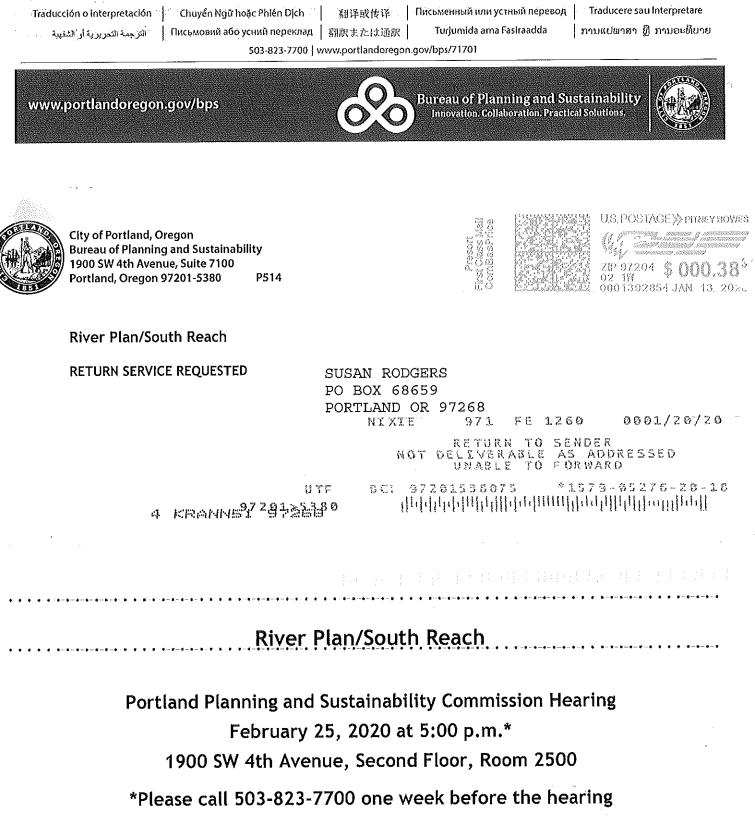
Testify at a Planning and Sustainability Commission hearing on February 25, 2020 at 5 p.m. at 1900 SW Fourth Avenue (SW 4th Avenue and Hall Street), Room 2500. Please call 503-823-7700 a week before the hearing for the specific scheduled time of this agenda item. Metered and pay parking is available in the vicinity. MAX, the Portland Streetcar and many buses serve this building; call Tri-Met at 503-238-7433 or go to their web site at http://www.trimet.org for routes and times.

Submit written testimony to the Planning and Sustainability Commission by Tuesday, February 25, 2020 at 5 p.m. Testimony must include your name and address.

Use the Map App:	Use U.S. Mail:
<u>www.portland.gov/bps/riverplan/mapapp</u> Click on the "Testify" button. Testifying in the Map App is as easy as sending an email.	Portland Planning and Sustainability Commission River Plan/South Reach Testimony 1900 SW 4th Avenue, Suite 7100 Portland, OR 97201

What happens next?

The Planning and Sustainability Commission will consider public comments on this proposal. Commissioners will then forward a recommendation to City Council for consideration and additional public review and comment.



for the scheduled time of this agenda item.

Why am I receiving this notice?

You are receiving this notice because you have expressed interest in being notified of certain Bureau of Planning and Sustainability projects, you are on one of our advisory groups, or you are a member of a neighborhood or business association.

What is this project about?

This project is an update to the *Willamette Greenway Plan* (1987) for an area along the Willamette River generally south of the Ross Island Bridge to the Portland city limits and the Riverdale/Dunthorpe neighborhood of unincorporated Multnomah County. This 20-year plan includes a future vision, policies, objectives and recommendations, including: Comprehensive Plan policy and map amendments, Zoning Map and Zoning Code changes, and an action plan. The plan also contains Scenic Resources and Natural Resources protection plans to support plan direction.

How can I review this proposal?

The River Plan/South Reach Proposed Draft includes the following:

- Volume 1: Policies, Objectives and Recommendations
- Volume 2: Scenic Resources Protection Plan
- Volume 3: Natural Resources Protection Plan

These documents are available on the project website at <u>www.portland.gov/south-reach</u> Hard copies are available at our office at 1900 SW 4th Avenue, 7th Floor. Contact the bureau receptionist for a copy at 503-823-7700.

How can I comment on this proposal?

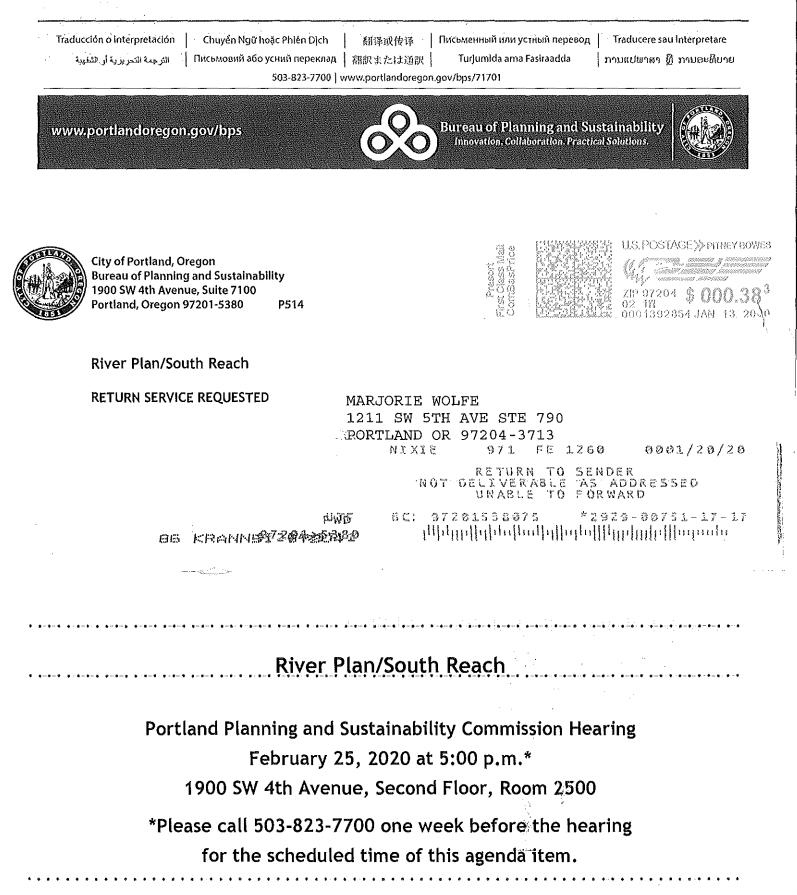
Testify at a Planning and Sustainability Commission hearing on February 25, 2020 at 5 p.m. at 1900 SW Fourth Avenue (SW 4th Avenue and Hall Street), Room 2500. Please call 503-823-7700 a week before the hearing for the specific scheduled time of this agenda item. Metered and pay parking is available in the vicinity. MAX, the Portland Streetcar and many buses serve this building; call Tri-Met at 503-238-7433 or go to their web site at <u>http://www.trimet.org</u> for routes and times.

Submit written testimony to the Planning and Sustainability Commission by Tuesday, February 25, 2020 at 5 p.m. Testimony must include your name and address.

Use the Map App:	Use U.S. Mail:
www.portland.gov/bps/riverplan/mapapp Click on the "Testify" button. Testifying in the Map App is as easy as sending an email.	Portland Planning and Sustainability Commission River Plan/South Reach Testimony 1900 SW 4th Avenue, Suite 7100 Portland, OR 97201

What happens next?

The Planning and Sustainability Commission will consider public comments on this proposal. Commissioners will then forward a recommendation to City Council for consideration and additional public review and comment.



Why am I receiving this notice?

You are receiving this notice because you have expressed interest in being notified of certain Bureau of Planning and Sustainability projects, you are on one of our advisory groups, or you are a member of a neighborhood or business association.

What is this project about?

This project is an update to the *Willamette Greenway Plan* (1987) for an area along the Willamette River generally south of the Ross Island Bridge to the Portland city limits and the Riverdale/Dunthorpe neighborhood of unincorporated Multnomah County. This 20-year plan includes a future vision, policies, objectives and recommendations, including: Comprehensive Plan policy and map amendments, Zoning Map and Zoning Code changes, and an action plan. The plan also contains Scenic Resources and Natural Resources protection plans to support plan direction.

How can I review this proposal?

The River Plan/South Reach Proposed Draft includes the following:

- Volume 1: Policies, Objectives and Recommendations
- Volume 2: Scenic Resources Protection Plan
- Volume 3: Natural Resources Protection Plan

These documents are available on the project website at <u>www.portland.gov/south-reach</u> Hard copies are available at our office at 1900 SW 4th Avenue, 7th Floor. Contact the bureau receptionist for a copy at 503-823-7700.

How can I comment on this proposal?

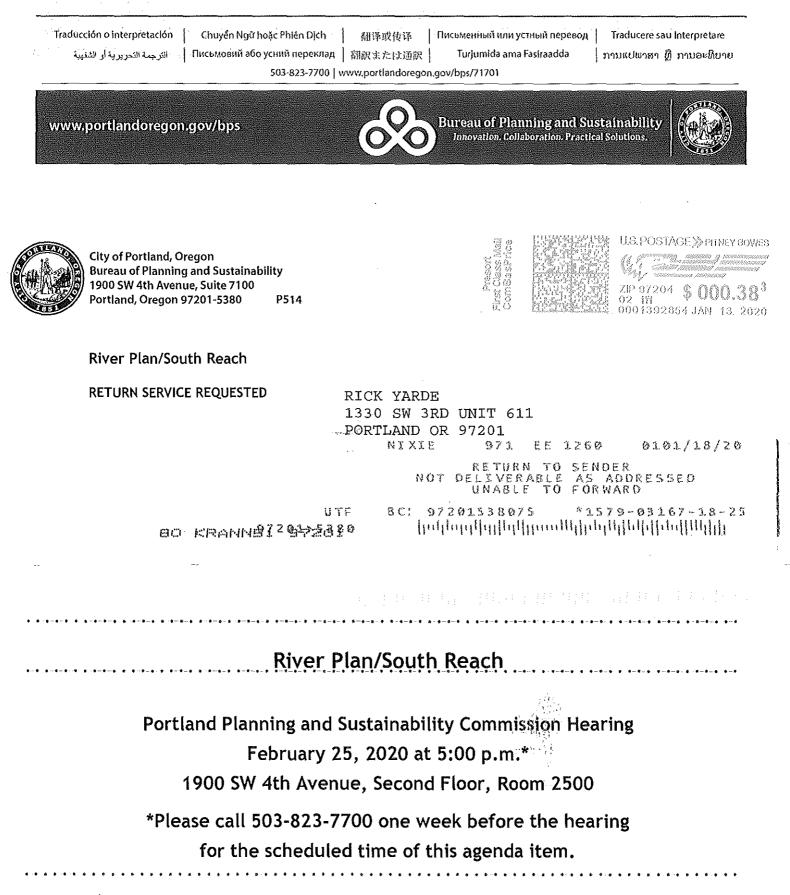
Testify at a Planning and Sustainability Commission hearing on February 25, 2020 at 5 p.m. at 1900 SW Fourth Avenue (SW 4th Avenue and Hall Street), Room 2500. Please call 503-823-7700 a week before the hearing for the specific scheduled time of this agenda item. Metered and pay parking is available in the vicinity. MAX, the Portland Streetcar and many buses serve this building; call Tri-Met at 503-238-7433 or go to their web site at http://www.trimet.org for routes and times.

Submit written testimony to the Planning and Sustainability Commission by Tuesday, February 25, 2020 at 5 p.m. Testimony must include your name and address.

Use the Map App:	Use U.S. Mail:
www.portland.gov/bps/riverplan/mapapp Click on the "Testify" button. Testifying in the Map App is as easy as sending an email.	Portland Planning and Sustainability Commission River Plan/South Reach Testimony 1900 SW 4th Avenue, Suite 7100 Portland, OR 97201

What happens next?

The Planning and Sustainability Commission will consider public comments on this proposal. Commissioners will then forward a recommendation to City Council for consideration and additional public review and comment.



Why am I receiving this notice?

You are receiving this notice because you have expressed interest in being notified of certain Bureau of Planning and Sustainability projects, you are on one of our advisory groups, or you are a member of a neighborhood or business association.

What is this project about?

This project is an update to the *Willamette Greenway Plan* (1987) for an area along the Willamette River generally south of the Ross Island Bridge to the Portland city limits and the Riverdale/Dunthorpe neighborhood of unincorporated Multnomah County. This 20-year plan includes a future vision, policies, objectives and recommendations, including: Comprehensive Plan policy and map amendments, Zoning Map and Zoning Code changes, and an action plan. The plan also contains Scenic Resources and Natural Resources protection plans to support plan direction.

How can I review this proposal?

The River Plan/South Reach Proposed Draft includes the following:

- Volume 1: Policies, Objectives and Recommendations
- Volume 2: Scenic Resources Protection Plan
- Volume 3: Natural Resources Protection Plan

These documents are available on the project website at <u>www.portland.gov/south-reach</u> Hard copies are available at our office at 1900 SW 4th Avenue, 7th Floor. Contact the bureau receptionist for a copy at 503-823-7700.

How can I comment on this proposal?

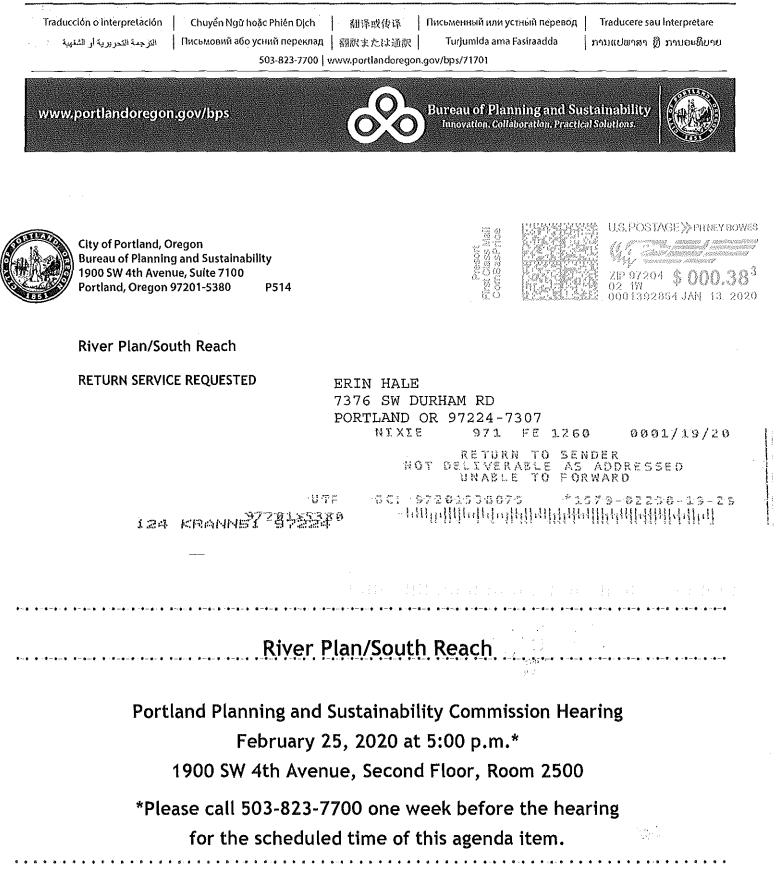
Testify at a Planning and Sustainability Commission hearing on February 25, 2020 at 5 p.m. at 1900 SW Fourth Avenue (SW 4th Avenue and Hall Street), Room 2500. Please call 503-823-7700 a week before the hearing for the specific scheduled time of this agenda item. Metered and pay parking is available in the vicinity. MAX, the Portland Streetcar and many buses serve this building; call Tri-Met at 503-238-7433 or go to their web site at <u>http://www.trimet.org</u> for routes and times.

Submit written testimony to the Planning and Sustainability Commission by Tuesday, February 25, 2020 at 5 p.m. Testimony must include your name and address.

Use the Map App:	Use U.S. Mail:
www.portland.gov/bps/riverplan/mapapp Click on the "Testify" button. Testifying in the Map App is as easy as sending an email.	Portland Planning and Sustainability Commission River Plan/South Reach Testimony 1900 SW 4th Avenue, Suite 7100 Portland, OR 97201

What happens next?

The Planning and Sustainability Commission will consider public comments on this proposal. Commissioners will then forward a recommendation to City Council for consideration and additional public review and comment.



Why am I receiving this notice?

You are receiving this notice because you have expressed interest in being notified of certain Bureau of Planning and Sustainability projects, you are on one of our advisory groups, or you are a member of a neighborhood or business association.

What is this project about?

This project is an update to the *Willamette Greenway Plan* (1987) for an area along the Willamette River generally south of the Ross Island Bridge to the Portland city limits and the Riverdale/Dunthorpe neighborhood of unincorporated Multnomah County. This 20-year plan includes a future vision, policies, objectives and recommendations, including: Comprehensive Plan policy and map amendments, Zoning Map and Zoning Code changes, and an action plan. The plan also contains Scenic Resources and Natural Resources protection plans to support plan direction.

How can I review this proposal?

The River Plan/South Reach Proposed Draft includes the following:

- Volume 1: Policies, Objectives and Recommendations
- Volume 2: Scenic Resources Protection Plan
- Volume 3: Natural Resources Protection Plan

These documents are available on the project website at <u>www.portland.gov/south-reach</u> Hard copies are available at our office at 1900 SW 4th Avenue, 7th Floor. Contact the bureau receptionist for a copy at 503-823-7700.

How can I comment on this proposal?

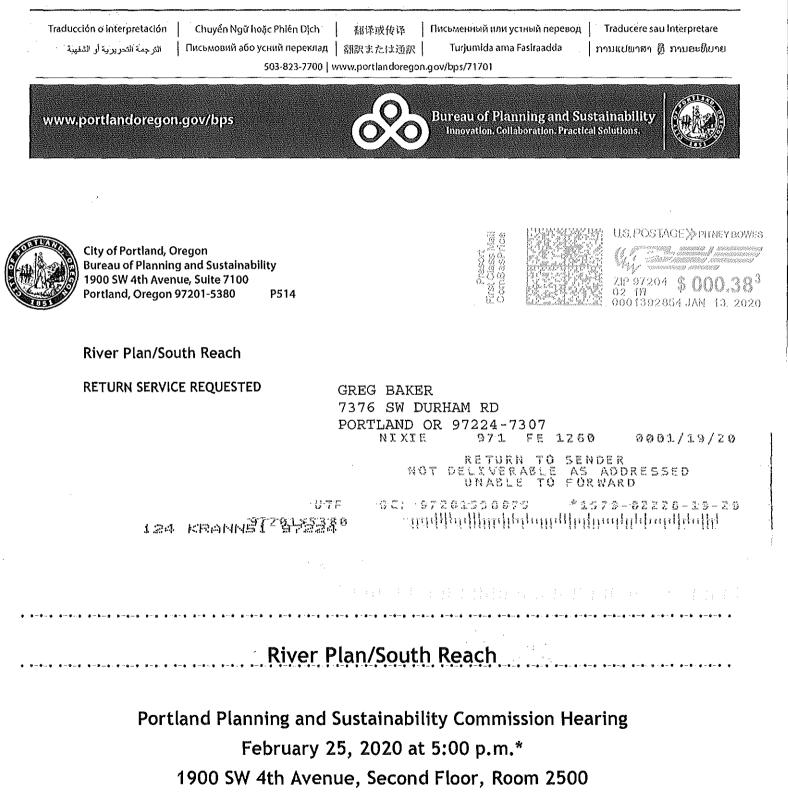
Testify at a Planning and Sustainability Commission hearing on February 25, 2020 at 5 p.m. at 1900 SW Fourth Avenue (SW 4th Avenue and Hall Street), Room 2500. Please call 503-823-7700 a week before the hearing for the specific scheduled time of this agenda item. Metered and pay parking is available in the vicinity. MAX, the Portland Streetcar and many buses serve this building; call Tri-Met at 503-238-7433 or go to their web site at http://www.trimet.org for routes and times.

Submit written testimony to the Planning and Sustainability Commission by Tuesday, February 25, 2020 at 5 p.m. Testimony must include your name and address.

Use the Map App:	Use U.S. Mail:
www.portland.gov/bps/riverplan/mapapp Click on the "Testify" button. Testifying in the Map App is as easy as sending an email.	Portland Planning and Sustainability Commission River Plan/South Reach Testimony 1900 SW 4th Avenue, Suite 7100 Portland, OR 97201

What happens next?

The Planning and Sustainability Commission will consider public comments on this proposal. Commissioners will then forward a recommendation to City Council for consideration and additional public review and comment.



*Please call 503-823-7700 one week before the hearing

for the scheduled time of this agenda item.

Why am I receiving this notice?

You are receiving this notice because you have expressed interest in being notified of certain Bureau of Planning and Sustainability projects, you are on one of our advisory groups, or you are a member of a neighborhood or business association.

What is this project about?

This project is an update to the *Willamette Greenway Plan* (1987) for an area along the Willamette River generally south of the Ross Island Bridge to the Portland city limits and the Riverdale/Dunthorpe neighborhood of unincorporated Multnomah County. This 20-year plan includes a future vision, policies, objectives and recommendations, including: Comprehensive Plan policy and map amendments, Zoning Map and Zoning Code changes, and an action plan. The plan also contains Scenic Resources and Natural Resources protection plans to support plan direction.

How can I review this proposal?

The River Plan/South Reach Proposed Draft includes the following:

- Volume 1: Policies, Objectives and Recommendations
- Volume 2: Scenic Resources Protection Plan
- Volume 3: Natural Resources Protection Plan

These documents are available on the project website at <u>www.portland.gov/south-reach</u> Hard copies are available at our office at 1900 SW 4th Avenue, 7th Floor. Contact the bureau receptionist for a copy at 503-823-7700.

How can I comment on this proposal?

Testify at a Planning and Sustainability Commission hearing on February 25, 2020 at 5 p.m. at 1900 SW Fourth Avenue (SW 4th Avenue and Hall Street), Room 2500. Please call 503-823-7700 a week before the hearing for the specific scheduled time of this agenda item. Metered and pay parking is available in the vicinity. MAX, the Portland Streetcar and many buses serve this building; call Tri-Met at 503-238-7433 or go to their web site at <u>http://www.trimet.org</u> for routes and times.

Submit written testimony to the Planning and Sustainability Commission by Tuesday, February 25, 2020 at 5 p.m. Testimony must include your name and address.

Use the Map App:	Use U.S. Mail:
www.portland.gov/bps/riverplan/mapapp Click on the "Testify" button. Testifying in the Map App is as easy as sending an email.	Portland Planning and Sustainability Commission River Plan/South Reach Testimony 1900 SW 4th Avenue, Suite 7100 Portland, OR 97201

What happens next?

The Planning and Sustainability Commission will consider public comments on this proposal. Commissioners will then forward a recommendation to City Council for consideration and additional public review and comment.

Traducción o interpretación Chuyển Ngữ hoặc Phiên الترجمة التحريرية أو الثقفيية Письмовий або усний пер 503-823	
www.portlandoregon.gov/bps	Bureau of Planning and Sustainability Innovation. Collaboration. Practical Solutions.
••	
City of Portland, Oregon Bureau of Planning and Sustainability 1900 SW 4th Avenue, Suite 7100 Portland, Oregon 97201-5380 P514	U.S. POSTAGE >> PTINEYBOWES U.S. POSTAGE >> PTINEYBOWES U.
River Plan/South Reach	
RETURN SERVICE REQUESTED	RODERICK BOUCHARD 2450 SW BERTHA PORTLAND OR 97201 NIXIET 971-DE-1- 0001/19/20 RETURN TO SENDER VACANT UNABLE TO FORWARD
	VAC DC: 37261530675 /1578-01913-19-29
and a start of the second	
Rive	er Plan/South Reach
₩₩₩,₩₩₩₩₩₩₩₩₩₩₩₩₩₩₩₩₩₩₩₩₩₩₩₩₩₩₩₩₩₩₩₩₩	⋻⋽⋬⋶∊⋹⋰⋣⋳∊⋬⋰⋣⋳∊⋬∊⋽⋹⋽⋐⋰⋬⋶⋽⋬⋰⋬∊⋽⋬⋵⋵⋬⋽⋺⋬⋰⋪⋰⋳⋳⋍⋬⋰⋖⋳⋺⋬∊⋳⋳⋪⋺∊⋬⋳⋺⋬∊⋏⋳⋺⋑⋰⋳⋳∊⋏∊⋏⋳⋺⋳⋼⋳∊⋺⋼⋺⋬∊⋽⋓⋳⋬∊⋽⋗∊⋪∊⋪∊⋖∊⋖ ∊ ∊
Februa	and Sustainability Commission Hearing ary 25, 2020 at 5:00 p.m.* avenue, Second Floor, Room 2500

*Please call 503-823-7700 one week before the hearing

for the scheduled time of this agenda item.

.

Why am I receiving this notice?

You are receiving this notice because you have expressed interest in being notified of certain Bureau of Planning and Sustainability projects, you are on one of our advisory groups, or you are a member of a neighborhood or business association.

What is this project about?

This project is an update to the *Willamette Greenway Plan* (1987) for an area along the Willamette River generally south of the Ross Island Bridge to the Portland city limits and the Riverdale/Dunthorpe neighborhood of unincorporated Multnomah County. This 20-year plan includes a future vision, policies, objectives and recommendations, including: Comprehensive Plan policy and map amendments, Zoning Map and Zoning Code changes, and an action plan. The plan also contains Scenic Resources and Natural Resources protection plans to support plan direction.

How can I review this proposal?

The River Plan/South Reach Proposed Draft includes the following:

- Volume 1: Policies, Objectives and Recommendations
- Volume 2: Scenic Resources Protection Plan
- Volume 3: Natural Resources Protection Plan

These documents are available on the project website at <u>www.portland.gov/south-reach</u> Hard copies are available at our office at 1900 SW 4th Avenue, 7th Floor. Contact the bureau receptionist for a copy at 503-823-7700.

How can I comment on this proposal?

Testify at a Planning and Sustainability Commission hearing on February 25, 2020 at 5 p.m. at 1900 SW Fourth Avenue (SW 4th Avenue and Hall Street), Room 2500. Please call 503-823-7700 a week before the hearing for the specific scheduled time of this agenda item. Metered and pay parking is available in the vicinity. MAX, the Portland Streetcar and many buses serve this building; call Tri-Met at 503-238-7433 or go to their web site at <u>http://www.trimet.org</u> for routes and times.

Submit written testimony to the Planning and Sustainability Commission by Tuesday, February 25, 2020 at 5 p.m. Testimony must include your name and address.

Use the Map App:	Use U.S. Mail:
<u>www.portland.gov/bps/riverplan/mapapp</u> Click on the "Testify" button. Testifying in the Map App is as easy as sending an email.	Portland Planning and Sustainability Commission River Plan/South Reach Testimony 1900 SW 4th Avenue, Suite 7100 Portland, OR 97201

What happens next?

The Planning and Sustainability Commission will consider public comments on this proposal. Commissioners will then forward a recommendation to City Council for consideration and additional public review and comment.



Why am I receiving this notice?

You are receiving this notice because you have expressed interest in being notified of certain Bureau of Planning and Sustainability projects, you are on one of our advisory groups, or you are a member of a neighborhood or business association.

What is this project about?

This project is an update to the *Willamette Greenway Plan* (1987) for an area along the Willamette River generally south of the Ross Island Bridge to the Portland city limits and the Riverdale/Dunthorpe neighborhood of unincorporated Multnomah County. This 20-year plan includes a future vision, policies, objectives and recommendations, including: Comprehensive Plan policy and map amendments, Zoning Map and Zoning Code changes, and an action plan. The plan also contains Scenic Resources and Natural Resources protection plans to support plan direction.

How can I review this proposal?

The River Plan/South Reach Proposed Draft includes the following:

- Volume 1: Policies, Objectives and Recommendations
- Volume 2: Scenic Resources Protection Plan
- Volume 3: Natural Resources Protection Plan

These documents are available on the project website at <u>www.portland.gov/south-reach</u> Hard copies are available at our office at 1900 SW 4th Avenue, 7th Floor. Contact the bureau receptionist for a copy at 503-823-7700.

How can I comment on this proposal?

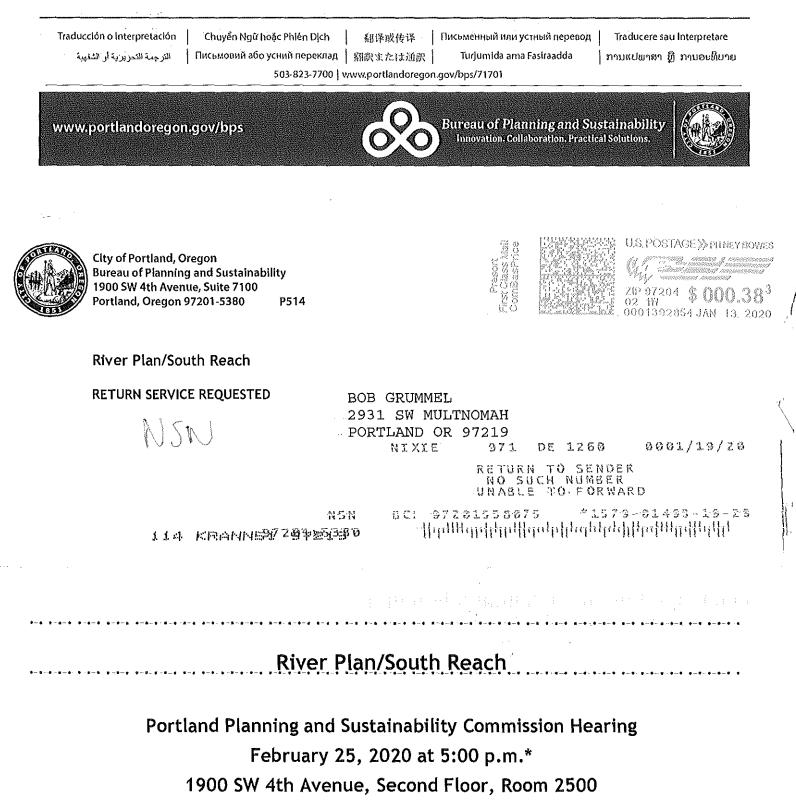
Testify at a Planning and Sustainability Commission hearing on February 25, 2020 at 5 p.m. at 1900 SW Fourth Avenue (SW 4th Avenue and Hall Street), Room 2500. Please call 503-823-7700 a week before the hearing for the specific scheduled time of this agenda item. Metered and pay parking is available in the vicinity. MAX, the Portland Streetcar and many buses serve this building; call Tri-Met at 503-238-7433 or go to their web site at <u>http://www.trimet.org</u> for routes and times.

Submit written testimony to the Planning and Sustainability Commission by Tuesday, February 25, 2020 at 5 p.m. Testimony must include your name and address.

Use the Map App:	Use U.S. Mail:
www.portland.gov/bps/riverplan/mapapp Click on the "Testify" button. Testifying in the Map App is as easy as sending an email.	Portland Planning and Sustainability Commission River Plan/South Reach Testimony 1900 SW 4th Avenue, Suite 7100 Portland, OR 97201

What happens next?

The Planning and Sustainability Commission will consider public comments on this proposal. Commissioners will then forward a recommendation to City Council for consideration and additional public review and comment.



*Please call 503-823-7700 one week before the hearing

for the scheduled time of this agenda item.

Why am I receiving this notice?

You are receiving this notice because you have expressed interest in being notified of certain Bureau of Planning and Sustainability projects, you are on one of our advisory groups, or you are a member of a neighborhood or business association.

What is this project about?

This project is an update to the *Willamette Greenway Plan* (1987) for an area along the Willamette River generally south of the Ross Island Bridge to the Portland city limits and the Riverdale/Dunthorpe neighborhood of unincorporated Multnomah County. This 20-year plan includes a future vision, policies, objectives and recommendations, including: Comprehensive Plan policy and map amendments, Zoning Map and Zoning Code changes, and an action plan. The plan also contains Scenic Resources and Natural Resources protection plans to support plan direction.

How can I review this proposal?

The River Plan/South Reach Proposed Draft includes the following:

- Volume 1: Policies, Objectives and Recommendations
- Volume 2: Scenic Resources Protection Plan
- Volume 3: Natural Resources Protection Plan

These documents are available on the project website at <u>www.portland.gov/south-reach</u> Hard copies are available at our office at 1900 SW 4th Avenue, 7th Floor. Contact the bureau receptionist for a copy at 503-823-7700.

How can I comment on this proposal?

Testify at a Planning and Sustainability Commission hearing on February 25, 2020 at 5 p.m. at 1900 SW Fourth Avenue (SW 4th Avenue and Hall Street), Room 2500. Please call 503-823-7700 a week before the hearing for the specific scheduled time of this agenda item. Metered and pay parking is available in the vicinity. MAX, the Portland Streetcar and many buses serve this building; call Tri-Met at 503-238-7433 or go to their web site at <u>http://www.trimet.org</u> for routes and times.

Submit written testimony to the Planning and Sustainability Commission by Tuesday, February 25, 2020 at 5 p.m. Testimony must include your name and address.

Use the Map App:	Use U.S. Mail:
www.portland.gov/bps/riverplan/mapapp Click on the "Testify" button. Testifying in the Map App is as easy as sending an email.	Portland Planning and Sustainability Commission River Plan/South Reach Testimony 1900 SW 4th Avenue, Suite 7100 Portland, OR 97201

What happens next?

The Planning and Sustainability Commission will consider public comments on this proposal. Commissioners will then forward a recommendation to City Council for consideration and additional public review and comment.

	الأرجمة التحريرية أو التد	Chuyển Ngữ hoặc Phiến D Письмовий або усний пере 503-823-7	клад 翻訳ま		Turjumida ama		Traducere sau Interpretare ານແປພາສາ ຫຼື ການອະທິບາຍ
	portlandoregor	ı.gov/bps	(Bu	reau of Plan nnovation. Colla	ming and Susta boration. Practical S	tinability olutions.
(,				نة م		U.S. POSTAGE >> PITNEY BOW
	City of Portland, C Bureau of Plannin 1900 SW 4th Aven Portland, Oregon	g and Sustainability ue, Suite 7100			Preson First Class Mc ComBasPric		212 97204 \$ 000,38 02 1W 0001392854 JAN 13. 202
	River Plan/So	uth Reach					
	RETURN SERVIC	E REQUESTED	6039	MORMADU SW RIVE LAND OR NIXIE	IR	DE 1	0001/19/20
						N TO SEND UCH NUMBE E TO FORW	R
	999	ADDEN PERSONAL	NSN 72380	ac: -978 dpl	61222883 upi uj		29-91384-14-26 ki(kij)
·	t×#—\$ #=µ…&×B=\$ H=\$		9-4-4 \$*******	*-* *-*******	4- *-°-* *=* *=	·· •- • - •- • • •- • - • - • - •	-
	6 8-2 8-2-6 8-2 8-2	Rive	r Plan/	<u>South R</u>	each	* * ²* * * * * * * * * * * * * * * * * * *	9-4-9-9-9-4-6-9-8-8-6 9-6 9
	Port	land Planning a		-			ing
		Februar 1900 SW 4th Av	•	020 at 5: Second Fl	oor, Ro	- 1 <u>.9</u>	

*Please call 503-823-7700 one week before the hearing

Why am I receiving this notice?

You are receiving this notice because you have expressed interest in being notified of certain Bureau of Planning and Sustainability projects, you are on one of our advisory groups, or you are a member of a neighborhood or business association.

What is this project about?

This project is an update to the *Willamette Greenway Plan* (1987) for an area along the Willamette River generally south of the Ross Island Bridge to the Portland city limits and the Riverdale/Dunthorpe neighborhood of unincorporated Multnomah County. This 20-year plan includes a future vision, policies, objectives and recommendations, including: Comprehensive Plan policy and map amendments, Zoning Map and Zoning Code changes, and an action plan. The plan also contains Scenic Resources and Natural Resources protection plans to support plan direction.

How can I review this proposal?

The River Plan/South Reach Proposed Draft includes the following:

- Volume 1: Policies, Objectives and Recommendations
- Volume 2: Scenic Resources Protection Plan
- Volume 3: Natural Resources Protection Plan

These documents are available on the project website at <u>www.portland.gov/south-reach</u> Hard copies are available at our office at 1900 SW 4th Avenue, 7th Floor. Contact the bureau receptionist for a copy at 503-823-7700.

How can I comment on this proposal?

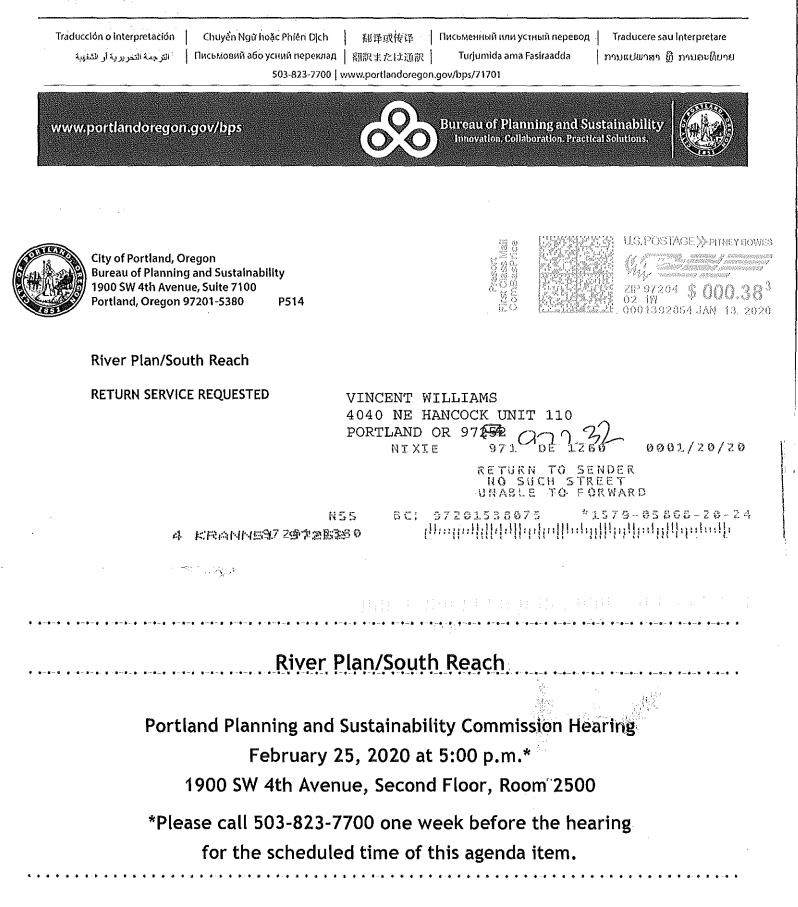
Testify at a Planning and Sustainability Commission hearing on February 25, 2020 at 5 p.m. at 1900 SW Fourth Avenue (SW 4th Avenue and Hall Street), Room 2500. Please call 503-823-7700 a week before the hearing for the specific scheduled time of this agenda item. Metered and pay parking is available in the vicinity. MAX, the Portland Streetcar and many buses serve this building; call Tri-Met at 503-238-7433 or go to their web site at <u>http://www.trimet.org</u> for routes and times.

Submit written testimony to the Planning and Sustainability Commission by Tuesday, February 25, 2020 at 5 p.m. Testimony must include your name and address.

Use the Map App:	Use U.S. Mail:
www.portland.gov/bps/riverplan/mapapp Click on the "Testify" button. Testifying in the Map App is as easy as sending an email.	Portland Planning and Sustainability Commission River Plan/South Reach Testimony 1900 SW 4th Avenue, Suite 7100 Portland, OR 97201

What happens next?

The Planning and Sustainability Commission will consider public comments on this proposal. Commissioners will then forward a recommendation to City Council for consideration and additional public review and comment.



Why am I receiving this notice?

You are receiving this notice because you have expressed interest in being notified of certain Bureau of Planning and Sustainability projects, you are on one of our advisory groups, or you are a member of a neighborhood or business association.

What is this project about?

This project is an update to the *Willamette Greenway Plan* (1987) for an area along the Willamette River generally south of the Ross Island Bridge to the Portland city limits and the Riverdale/Dunthorpe neighborhood of unincorporated Multnomah County. This 20-year plan includes a future vision, policies, objectives and recommendations, including: Comprehensive Plan policy and map amendments, Zoning Map and Zoning Code changes, and an action plan. The plan also contains Scenic Resources and Natural Resources protection plans to support plan direction.

How can I review this proposal?

The River Plan/South Reach Proposed Draft includes the following:

- Volume 1: Policies, Objectives and Recommendations
- Volume 2: Scenic Resources Protection Plan
- Volume 3: Natural Resources Protection Plan

These documents are available on the project website at <u>www.portland.gov/south-reach</u> Hard copies are available at our office at 1900 SW 4th Avenue, 7th Floor. Contact the bureau receptionist for a copy at 503-823-7700.

How can I comment on this proposal?

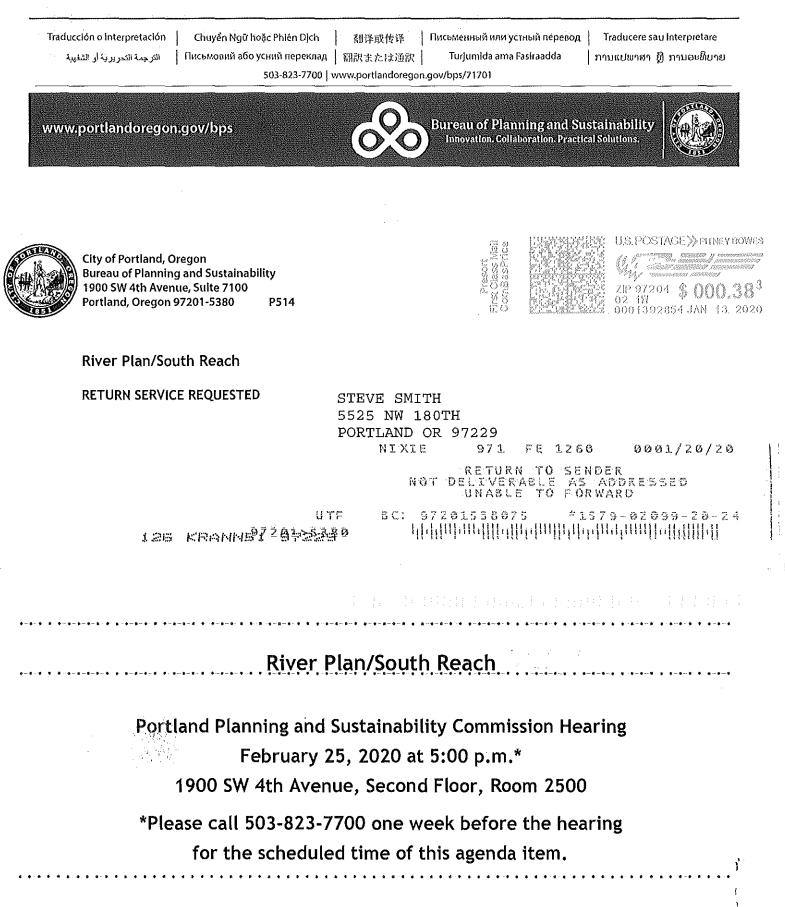
Testify at a Planning and Sustainability Commission hearing on February 25, 2020 at 5 p.m. at 1900 SW Fourth Avenue (SW 4th Avenue and Hall Street), Room 2500. Please call 503-823-7700 a week before the hearing for the specific scheduled time of this agenda item. Metered and pay parking is available in the vicinity. MAX, the Portland Streetcar and many buses serve this building; call Tri-Met at 503-238-7433 or go to their web site at http://www.trimet.org for routes and times.

Submit written testimony to the Planning and Sustainability Commission by Tuesday, February 25, 2020 at 5 p.m. Testimony must include your name and address.

Use the Map App:	Use U.S. Mail:
www.portland.gov/bps/riverplan/mapapp Click on the "Testify" button, Testifying in the Map App is as easy as sending an email.	Portland Planning and Sustainability Commission River Plan/South Reach Testimony 1900 SW 4th Avenue, Suite 7100 Portland, OR 97201

What happens next?

The Planning and Sustainability Commission will consider public comments on this proposal. Commissioners will then forward a recommendation to City Council for consideration and additional public review and comment.



Why am I receiving this notice?

You are receiving this notice because you have expressed interest in being notified of certain Bureau of Planning and Sustainability projects, you are on one of our advisory groups, or you are a member of a neighborhood or business association.

What is this project about?

This project is an update to the *Willamette Greenway Plan* (1987) for an area along the Willamette River generally south of the Ross Island Bridge to the Portland city limits and the Riverdale/Dunthorpe neighborhood of unincorporated Multnomah County. This 20-year plan includes a future vision, policies, objectives and recommendations, including: Comprehensive Plan policy and map amendments, Zoning Map and Zoning Code changes, and an action plan. The plan also contains Scenic Resources and Natural Resources protection plans to support plan direction.

How can I review this proposal?

The River Plan/South Reach Proposed Draft includes the following:

- Volume 1: Policies, Objectives and Recommendations
- Volume 2: Scenic Resources Protection Plan
- Volume 3: Natural Resources Protection Plan

These documents are available on the project website at <u>www.portland.gov/south-reach</u> Hard copies are available at our office at 1900 SW 4th Avenue, 7th Floor. Contact the bureau receptionist for a copy at 503-823-7700.

How can I comment on this proposal?

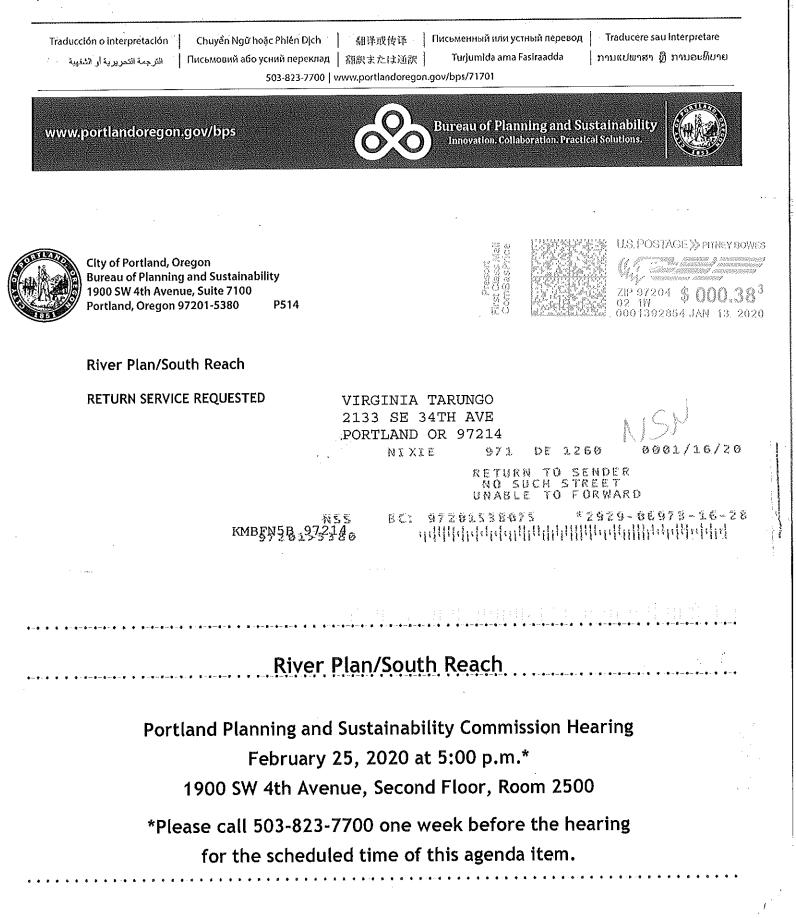
Testify at a Planning and Sustainability Commission hearing on February 25, 2020 at 5 p.m. at 1900 SW Fourth Avenue (SW 4th Avenue and Hall Street), Room 2500. Please call 503-823-7700 a week before the hearing for the specific scheduled time of this agenda item. Metered and pay parking is available in the vicinity. MAX, the Portland Streetcar and many buses serve this building; call Tri-Met at 503-238-7433 or go to their web site at <u>http://www.trimet.org</u> for routes and times.

Submit written testimony to the Planning and Sustainability Commission by Tuesday, February 25, 2020 at 5 p.m. Testimony must include your name and address.

Use the Map App:	Use U.S. Mail:
www.portland.gov/bps/riverplan/mapapp Click on the "Testify" button. Testifying in the Map App is as easy as sending an email.	Portland Planning and Sustainability Commission River Plan/South Reach Testimony 1900 SW 4th Avenue, Suite 7100 Portland, OR 97201

What happens next?

The Planning and Sustainability Commission will consider public comments on this proposal. Commissioners will then forward a recommendation to City Council for consideration and additional public review and comment.



Why am I receiving this notice?

You are receiving this notice because you have expressed interest in being notified of certain Bureau of Planning and Sustainability projects, you are on one of our advisory groups, or you are a member of a neighborhood or business association.

What is this project about?

This project is an update to the *Willamette Greenway Plan* (1987) for an area along the Willamette River generally south of the Ross Island Bridge to the Portland city limits and the Riverdale/Dunthorpe neighborhood of unincorporated Multnomah County. This 20-year plan includes a future vision, policies, objectives and recommendations, including: Comprehensive Plan policy and map amendments, Zoning Map and Zoning Code changes, and an action plan. The plan also contains Scenic Resources and Natural Resources protection plans to support plan direction.

How can I review this proposal?

The River Plan/South Reach Proposed Draft includes the following:

- Volume 1: Policies, Objectives and Recommendations
- Volume 2: Scenic Resources Protection Plan
- Volume 3: Natural Resources Protection Plan

These documents are available on the project website at <u>www.portland.gov/south-reach</u> Hard copies are available at our office at 1900 SW 4th Avenue, 7th Floor. Contact the bureau receptionist for a copy at 503-823-7700.

How can I comment on this proposal?

Testify at a Planning and Sustainability Commission hearing on February 25, 2020 at 5 p.m. at 1900 SW Fourth Avenue (SW 4th Avenue and Hall Street), Room 2500. Please call 503-823-7700 a week before the hearing for the specific scheduled time of this agenda item. Metered and pay parking is available in the vicinity. MAX, the Portland Streetcar and many buses serve this building; call Tri-Met at 503-238-7433 or go to their web site at <u>http://www.trimet.org</u> for routes and times.

Submit written testimony to the Planning and Sustainability Commission by Tuesday, February 25, 2020 at 5 p.m. Testimony must include your name and address.

Use the Map App:	Use U.S. Mail:
www.portland.gov/bps/riverplan/mapapp Click on the "Testify" button. Testifying in the Map App is as easy as sending an email.	Portland Planning and Sustainability Commission River Plan/South Reach Testimony 1900 SW 4th Avenue, Suite 7100 Portland, OR 97201

What happens next?

The Planning and Sustainability Commission will consider public comments on this proposal. Commissioners will then forward a recommendation to City Council for consideration and additional public review and comment.

Traducción o interpretación Chuyển Ngữ hoặc Phiên Dịch 翻译或传译 Письменный или устный перевод 📔 Traducere sau Interpretare Письмовий або усний переклад | 翻訳または通訳 | Turjumida ama Fasiraadda ການແປພາສາ ຫຼື ການອະທິຍາຍ الترجمة التحريرية أو الشقيبة 503-823-7700 www.portlandoregon.gov/bps/71701 Bureau of Planning and Sustainability www.portlandoregon.gov/bps Innovation. Collaboration. Practical Solutions. U.S. POSTAGE >> PITNEY BOWER City of Portland, Oregon **Bureau of Planning and Sustainability** 1900 SW 4th Avenue, Suite 7100 ^{ap 97204} \$ 000 P514 Portland, Oregon 97201-5380 19 0001392854 JAN 13, 2020 **River Plan/South Reach RETURN SERVICE REQUESTED** PAUL WESTMAN PO BOX 83185 PORTLAND OR 97283 0004/02/20 FE 1260 RETURN TO SENDER TEMPTED - NOT KNOWN UNABLE TO FORWARD A∦K 8C: 97201538075 ±1579-04688-02-28 KRANNE 7 2 **River Plan/South Reach** Portland Planning and Sustainability Commission Hearing February 25, 2020 at 5:00 p.m.* 1900 SW 4th Avenue, Second Floor, Room 2500 *Please call 503-823-7700 one week before the hearing

Why am I receiving this notice?

You are receiving this notice because you have expressed interest in being notified of certain Bureau of Planning and Sustainability projects, you are on one of our advisory groups, or you are a member of a neighborhood or business association.

What is this project about?

This project is an update to the *Willamette Greenway Plan* (1987) for an area along the Willamette River generally south of the Ross Island Bridge to the Portland city limits and the Riverdale/Dunthorpe neighborhood of unincorporated Multnomah County. This 20-year plan includes a future vision, policies, objectives and recommendations, including: Comprehensive Plan policy and map amendments, Zoning Map and Zoning Code changes, and an action plan. The plan also contains Scenic Resources and Natural Resources protection plans to support plan direction.

How can I review this proposal?

The River Plan/South Reach Proposed Draft includes the following:

- Volume 1: Policies, Objectives and Recommendations
- Volume 2: Scenic Resources Protection Plan
- Volume 3: Natural Resources Protection Plan

These documents are available on the project website at <u>www.portland.gov/south-reach</u> Hard copies are available at our office at 1900 SW 4th Avenue, 7th Floor. Contact the bureau receptionist for a copy at 503-823-7700.

How can I comment on this proposal?

Testify at a Planning and Sustainability Commission hearing on February 25, 2020 at 5 p.m. at 1900 SW Fourth Avenue (SW 4th Avenue and Hall Street), Room 2500. Please call 503-823-7700 a week before the hearing for the specific scheduled time of this agenda item. Metered and pay parking is available in the vicinity. MAX, the Portland Streetcar and many buses serve this building; call Tri-Met at 503-238-7433 or go to their web site at http://www.trimet.org for routes and times.

Submit written testimony to the Planning and Sustainability Commission by Tuesday, February 25, 2020 at 5 p.m. Testimony must include your name and address.

Use the Map App:	Use U.S. Mail:
<u>www.portland.gov/bps/riverplan/mapapp</u> Click on the "Testify" button. Testifying in the Map App is as easy as sending an email.	Portland Planning and Sustainability Commission River Plan/South Reach Testimony 1900 SW 4th Avenue, Suite 7100 Portland, OR 97201

What happens next?

The Planning and Sustainability Commission will consider public comments on this proposal. Commissioners will then forward a recommendation to City Council for consideration and additional public review and comment.

The Bureau of Planning and Sustainability is committed to providing meaningful access. For accommodations, modifications, translation, interpretation or other services,

please contact at 503-823-7700 or use the City's TTY at 503-823-6868, or Oregon Relay Service at 711.

	1	uyển Ngữ hoặc Phiến Dịch мовий або усний переклај 503-823-7700	1	lисьменный или ус Turjumida ama l ov/bps/71701	1	raducere sau Interpretare มแปพาสา ฏี ภามอะทิยาย
www.p	oortlandoregon.gov,	lbps	60	Bureau of Plan Innovation. Colla	ning and Sustai boration: Practical So	nability lutions.
	City of Portland, Oregon Bureau of Planning and 3 1900 SW 4th Avenue, Su Portland, Oregon 97201-	Sustainability ite 7100		Frescet First Class Mail Corté astPrice		U.S. POSTAGE >> PINNEY BOW \mathcal{G}_{4}^{2} = = = = = = = = = = = = = = = = = = =
	River Plan/South R RETURN SERVICE REG		ABDUL AMIN 3605 SW RI PORTLAND O HIXIE		FE 1260	0801/22/20
93036	10770304673	ы КМВ ФМБВ ВВ <u></u> ВВ	W6 5(; 3)	RETUR DELIVER UNABL 720153507 HIIIIIIIIIIIIIIII	ABLE AS A E TO FORW 5 *292	DDRESSED
0 : 8 - 0 : 0 - 0 - 0 - 0	9-8-0-5-0-8-9-0-8-0-8-0-0-			•		
₽- 9- 8 9- 8 9 - 8		Planning and	Sustainabilit 25, 2020 at S	ty Commis 5:00 p.m.	sion Heari	
		call 503-823- or the schedul			item.	ng

Why am I receiving this notice?

You are receiving this notice because you have expressed interest in being notified of certain Bureau of Planning and Sustainability projects, you are on one of our advisory groups, or you are a member of a neighborhood or business association.

What is this project about?

This project is an update to the *Willamette Greenway Plan* (1987) for an area along the Willamette River generally south of the Ross Island Bridge to the Portland city limits and the Riverdale/Dunthorpe neighborhood of unincorporated Multnomah County. This 20-year plan includes a future vision, policies, objectives and recommendations, including: Comprehensive Plan policy and map amendments, Zoning Map and Zoning Code changes, and an action plan. The plan also contains Scenic Resources and Natural Resources protection plans to support plan direction.

How can I review this proposal?

The River Plan/South Reach Proposed Draft includes the following:

- Volume 1: Policies, Objectives and Recommendations
- Volume 2: Scenic Resources Protection Plan
- Volume 3: Natural Resources Protection Plan

These documents are available on the project website at <u>www.portland.gov/south-reach</u> Hard copies are available at our office at 1900 SW 4th Avenue, 7th Floor. Contact the bureau receptionist for a copy at 503-823-7700.

How can I comment on this proposal?

Testify at a Planning and Sustainability Commission hearing on February 25, 2020 at 5 p.m. at 1900 SW Fourth Avenue (SW 4th Avenue and Hall Street), Room 2500. Please call 503-823-7700 a week before the hearing for the specific scheduled time of this agenda item. Metered and pay parking is available in the vicinity. MAX, the Portland Streetcar and many buses serve this building; call Tri-Met at 503-238-7433 or go to their web site at <u>http://www.trimet.org</u> for routes and times.

Submit written testimony to the Planning and Sustainability Commission by Tuesday, February 25, 2020 at 5 p.m. Testimony must include your name and address.

Use the Map App:	Use U.S. Mail:
www.portland.gov/bps/riverplan/mapapp Click on the "Testify" button. Testifying in the Map App is as easy as sending an email.	Portland Planning and Sustainability Commission River Plan/South Reach Testimony 1900 SW 4th Avenue, Suite 7100 Portland, OR 97201

What happens next?

The Planning and Sustainability Commission will consider public comments on this proposal. Commissioners will then forward a recommendation to City Council for consideration and additional public review and comment.

The Bureau of Planning and Sustainability is committed to providing meaningful access. For accommodations, modifications, translation, interpretation or other services,

please contact at 503-823-7700 or use the City's TTY at 503-823-6868, or Oregon Relay Service at 711.

	ción o interpretación Chuyển Ngữ h الترجمة التحريرية او الشاه التحريرية او الشاه	усний переклад 翻訳	释戴传译 Письменный или または通訳 Turjumida an rtlandoregon.gov/bps/71701		ົraducere sau Interpretare ນແປພາສາ ຫຼື ການລະທິບາຍ	
www.	.portlandoregon.gov/bps		Bureau of Pla Innovation. Co	anning and Susta Ilaboration. Practical So	inability lutions.	
	City of Portland, Oregon Bureau of Planning and Sustainab 1900 SW 4th Avenue, Suite 7100 Portland, Oregon 97201-5380	ility P514	Pressort Frist Class Mail Configation		U.S. POSTAGE >> PITNEY BO U.S. POSTAGE >> PITNE	8 [°] .7
- n.1: 93	River Plan/South Reach RETURN SERVICE REQUESTED 260100100950 119 KRANNE	360 POR		FE 1260 RN TO SEND RAGLE AS A LE TO FORW	DDBESSED	
• *·•-4 •-4-		 1: 1				· ·
0 V 0-V 0-0-	Fe	ning and Sust abruary 25, 2	/South Reach ainability Comm .020 at 5:00 p.m Second Floor, Re	ission Heari .*		

*Please call 503-823-7700 one week before the hearing

Why am I receiving this notice?

You are receiving this notice because you have expressed interest in being notified of certain Bureau of Planning and Sustainability projects, you are on one of our advisory groups, or you are a member of a neighborhood or business association.

What is this project about?

This project is an update to the *Willamette Greenway Plan* (1987) for an area along the Willamette River generally south of the Ross Island Bridge to the Portland city limits and the Riverdale/Dunthorpe neighborhood of unincorporated Multnomah County. This 20-year plan includes a future vision, policies, objectives and recommendations, including: Comprehensive Plan policy and map amendments, Zoning Map and Zoning Code changes, and an action plan. The plan also contains Scenic Resources and Natural Resources protection plans to support plan direction.

How can I review this proposal?

The River Plan/South Reach Proposed Draft includes the following:

- Volume 1: Policies, Objectives and Recommendations
- Volume 2: Scenic Resources Protection Plan
- Volume 3: Natural Resources Protection Plan

These documents are available on the project website at <u>www.portland.gov/south-reach</u> Hard copies are available at our office at 1900 SW 4th Avenue, 7th Floor. Contact the bureau receptionist for a copy at 503-823-7700.

How can I comment on this proposal?

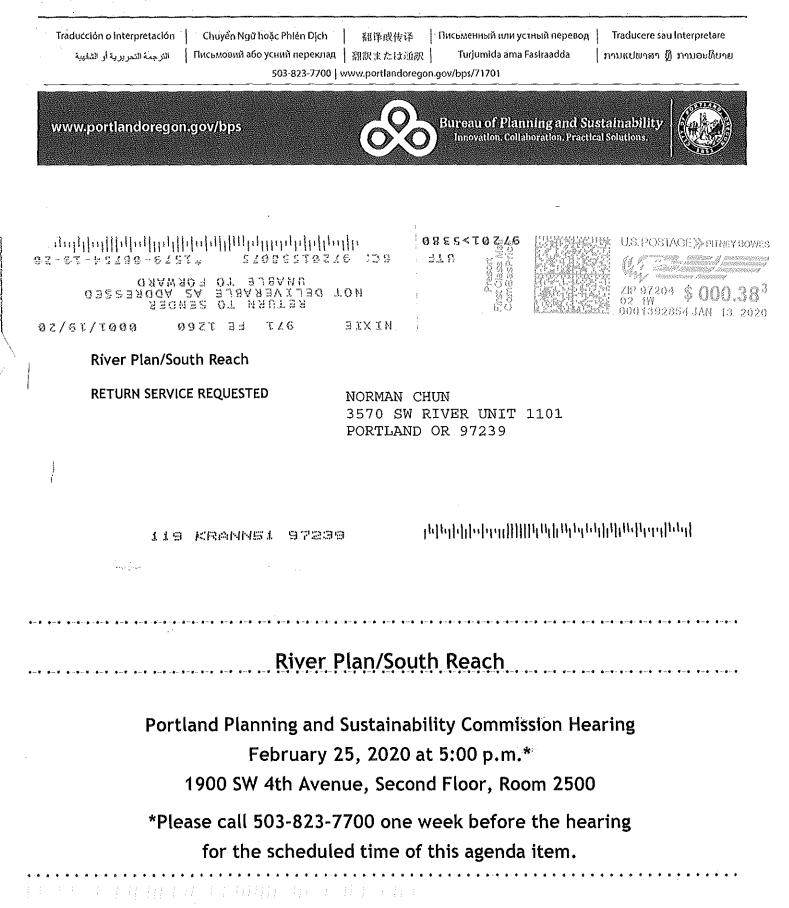
Testify at a Planning and Sustainability Commission hearing on February 25, 2020 at 5 p.m. at 1900 SW Fourth Avenue (SW 4th Avenue and Hall Street), Room 2500. Please call 503-823-7700 a week before the hearing for the specific scheduled time of this agenda item. Metered and pay parking is available in the vicinity. MAX, the Portland Streetcar and many buses serve this building; call Tri-Met at 503-238-7433 or go to their web site at http://www.trimet.org for routes and times.

Submit written testimony to the Planning and Sustainability Commission by Tuesday, February 25, 2020 at 5 p.m. Testimony must include your name and address.

Use the Map App:	Use U.S. Mail:
<u>www.portland.gov/bps/riverplan/mapapp</u> Click on the "Testify" button. Testifying in the Map App is as easy as sending an email.	Portland Planning and Sustainability Commission River Plan/South Reach Testimony 1900 SW 4th Avenue, Suite 7100 Portland, OR 97201

What happens next?

The Planning and Sustainability Commission will consider public comments on this proposal. Commissioners will then forward a recommendation to City Council for consideration and additional public review and comment.



Why am I receiving this notice?

You are receiving this notice because you have expressed interest in being notified of certain Bureau of Planning and Sustainability projects, you are on one of our advisory groups, or you are a member of a neighborhood or business association.

What is this project about?

This project is an update to the *Willamette Greenway Plan* (1987) for an area along the Willamette River generally south of the Ross Island Bridge to the Portland city limits and the Riverdale/Dunthorpe neighborhood of unincorporated Multnomah County. This 20-year plan includes a future vision, policies, objectives and recommendations, including: Comprehensive Plan policy and map amendments, Zoning Map and Zoning Code changes, and an action plan. The plan also contains Scenic Resources and Natural Resources protection plans to support plan direction.

How can I review this proposal?

The River Plan/South Reach Proposed Draft includes the following:

- Volume 1: Policies, Objectives and Recommendations
- Volume 2: Scenic Resources Protection Plan
- Volume 3: Natural Resources Protection Plan

These documents are available on the project website at <u>www.portland.gov/south-reach</u> Hard copies are available at our office at 1900 SW 4th Avenue, 7th Floor. Contact the bureau receptionist for a copy at 503-823-7700.

How can I comment on this proposal?

Testify at a Planning and Sustainability Commission hearing on February 25, 2020 at 5 p.m. at 1900 SW Fourth Avenue (SW 4th Avenue and Hall Street), Room 2500. Please call 503-823-7700 a week before the hearing for the specific scheduled time of this agenda item. Metered and pay parking is available in the vicinity. MAX, the Portland Streetcar and many buses serve this building; call Tri-Met at 503-238-7433 or go to their web site at http://www.trimet.org for routes and times.

Submit written testimony to the Planning and Sustainability Commission by Tuesday, February 25, 2020 at 5 p.m. Testimony must include your name and address.

Use the Map App:	Use U.S. Mail:
www.portland.gov/bps/riverplan/mapapp Click on the "Testify" button. Testifying in the Map App is as easy as sending an email.	Portland Planning and Sustainability Commission River Plan/South Reach Testimony 1900 SW 4th Avenue, Suite 7100 Portland, OR 97201

What happens next?

The Planning and Sustainability Commission will consider public comments on this proposal. Commissioners will then forward a recommendation to City Council for consideration and additional public review and comment.



for the scheduled time of this agenda item

Why am I receiving this notice?

You are receiving this notice because you have expressed interest in being notified of certain Bureau of Planning and Sustainability projects, you are on one of our advisory groups, or you are a member of a neighborhood or business association.

What is this project about?

This project is an update to the *Willamette Greenway Plan* (1987) for an area along the Willamette River generally south of the Ross Island Bridge to the Portland city limits and the Riverdale/Dunthorpe neighborhood of unincorporated Multnomah County. This 20-year plan includes a future vision, policies, objectives and recommendations, including: Comprehensive Plan policy and map amendments, Zoning Map and Zoning Code changes, and an action plan. The plan also contains Scenic Resources and Natural Resources protection plans to support plan direction.

How can I review this proposal?

The River Plan/South Reach Proposed Draft includes the following:

- Volume 1: Policies, Objectives and Recommendations
- Volume 2: Scenic Resources Protection Plan
- Volume 3: Natural Resources Protection Plan

These documents are available on the project website at <u>www.portland.gov/south-reach</u> Hard copies are available at our office at 1900 SW 4th Avenue, 7th Floor. Contact the bureau receptionist for a copy at 503-823-7700.

How can I comment on this proposal?

Testify at a Planning and Sustainability Commission hearing on February 25, 2020 at 5 p.m. at 1900 SW Fourth Avenue (SW 4th Avenue and Hall Street), Room 2500. Please call 503-823-7700 a week before the hearing for the specific scheduled time of this agenda item. Metered and pay parking is available in the vicinity. MAX, the Portland Streetcar and many buses serve this building; call Tri-Met at 503-238-7433 or go to their web site at http://www.trimet.org for routes and times.

Submit written testimony to the Planning and Sustainability Commission by Tuesday, February 25, 2020 at 5 p.m. Testimony must include your name and address.

Use the Map App:	Use U.S. Mail:
<u>www.portland.gov/bps/riverplan/mapapp</u> Click on the "Testify" button. Testifying in the Map App is as easy as sending an email.	Portland Planning and Sustainability Commission River Plan/South Reach Testimony 1900 SW 4th Avenue, Suite 7100 Portland, OR 97201

What happens next?

The Planning and Sustainability Commission will consider public comments on this proposal. Commissioners will then forward a recommendation to City Council for consideration and additional public review and comment.

Traducción o interpretación Chuyển Ngữ hoặc Phiên Dịch Письменный или устный перевод Traducere sau Interpretare 翻译或传译 Письмовий або усний переклад | 翻訳または通訳 | Turjumida ama Fasíraadda ການແປພາສາ ທີ່ ການອບທີ່ຍາຍ الترجمة التحريرية أن الشنيبة 503-823-7700 www.portlandoregon.gov/bps/71701 Bureau of Planning and Sustainability www.portlandoregon.gov/bps Innovation. Collaboration. Practical Solutions. U.S. POSTAGE >> PITNEY BOWES City of Portland, Oregon **Bureau of Planning and Sustainability** 1900 SW 4th Avenue, Sulte 7100 97204 \$ 000. Portland, Oregon 97201-5380 P514 111 0001392854 JAN 13 2020 **River Plan/South Reach RETURN SERVICE REQUESTED** MICHAEL ANDERSON 4980 SW LANDING UNIT 302 PORTLAND OR 97239 NIXIE FE 1260 0001/19/20 971 RETURN TO SENDER NOT DELIVERABLE AS ADDR UNABLE TO FORWARD ADDRESSED *1573-88743-16-28 86: 37261558675 성 투운 119 KRANNS? 29+29-29 River Plan/South Reach Portland Planning and Sustainability Commission Hearing February 25, 2020 at 5:00 p.m.*

1900 SW 4th Avenue, Second Floor, Room 2500

*Please call 503-823-7700 one week before the hearing

Why am I receiving this notice?

You are receiving this notice because you have expressed interest in being notified of certain Bureau of Planning and Sustainability projects, you are on one of our advisory groups, or you are a member of a neighborhood or business association.

What is this project about?

This project is an update to the *Willamette Greenway Plan* (1987) for an area along the Willamette River generally south of the Ross Island Bridge to the Portland city limits and the Riverdale/Dunthorpe neighborhood of unincorporated Multnomah County. This 20-year plan includes a future vision, policies, objectives and recommendations, including: Comprehensive Plan policy and map amendments, Zoning Map and Zoning Code changes, and an action plan. The plan also contains Scenic Resources and Natural Resources protection plans to support plan direction.

How can I review this proposal?

The River Plan/South Reach Proposed Draft includes the following:

- Volume 1: Policies, Objectives and Recommendations
- Volume 2: Scenic Resources Protection Plan
- Volume 3: Natural Resources Protection Plan

These documents are available on the project website at <u>www.portland.gov/south-reach</u> Hard copies are available at our office at 1900 SW 4th Avenue, 7th Floor. Contact the bureau receptionist for a copy at 503-823-7700.

How can I comment on this proposal?

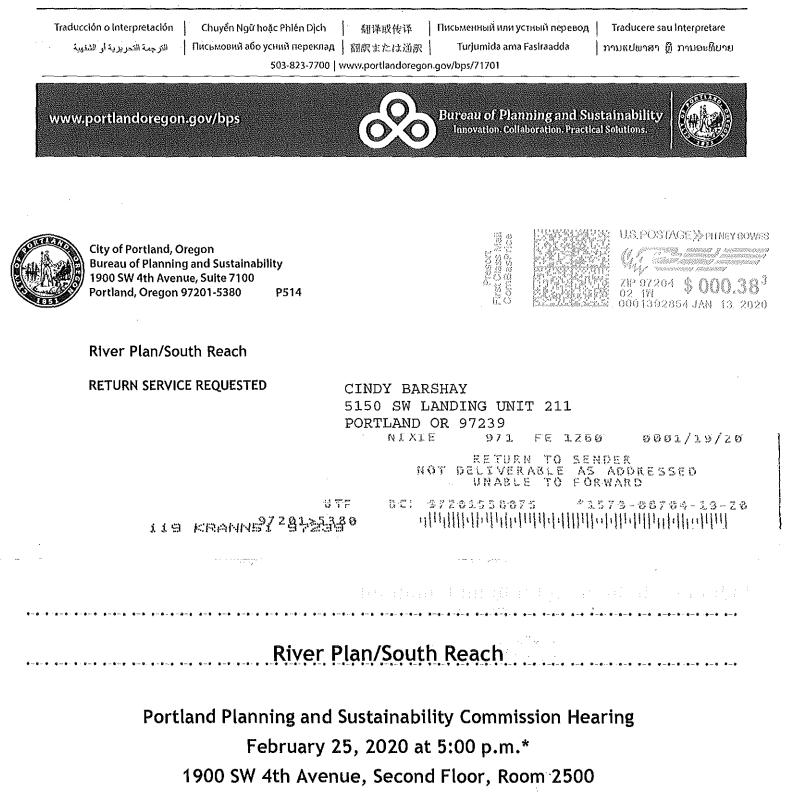
Testify at a Planning and Sustainability Commission hearing on February 25, 2020 at 5 p.m. at 1900 SW Fourth Avenue (SW 4th Avenue and Hall Street), Room 2500. Please call 503-823-7700 a week before the hearing for the specific scheduled time of this agenda item. Metered and pay parking is available in the vicinity. MAX, the Portland Streetcar and many buses serve this building; call Tri-Met at 503-238-7433 or go to their web site at <u>http://www.trimet.org</u> for routes and times.

Submit written testimony to the Planning and Sustainability Commission by Tuesday, February 25, 2020 at 5 p.m. Testimony must include your name and address.

Use the Map App:	Use U.S. Mail:
www.portland.gov/bps/riverplan/mapapp Click on the "Testify" button. Testifying in the Map App is as easy as sending an email.	Portland Planning and Sustainability Commission River Plan/South Reach Testimony 1900 SW 4th Avenue, Suite 7100 Portland, OR 97201

What happens next?

The Planning and Sustainability Commission will consider public comments on this proposal. Commissioners will then forward a recommendation to City Council for consideration and additional public review and comment.



*Please call 503-823-7700 one week before the hearing

Why am I receiving this notice?

You are receiving this notice because you have expressed interest in being notified of certain Bureau of Planning and Sustainability projects, you are on one of our advisory groups, or you are a member of a neighborhood or business association.

What is this project about?

This project is an update to the *Willamette Greenway Plan* (1987) for an area along the Willamette River generally south of the Ross Island Bridge to the Portland city limits and the Riverdale/Dunthorpe neighborhood of unincorporated Multnomah County. This 20-year plan includes a future vision, policies, objectives and recommendations, including: Comprehensive Plan policy and map amendments, Zoning Map and Zoning Code changes, and an action plan. The plan also contains Scenic Resources and Natural Resources protection plans to support plan direction.

How can I review this proposal?

The River Plan/South Reach Proposed Draft includes the following:

- Volume 1: Policies, Objectives and Recommendations
- Volume 2: Scenic Resources Protection Plan
- Volume 3: Natural Resources Protection Plan

These documents are available on the project website at <u>www.portland.gov/south-reach</u> Hard copies are available at our office at 1900 SW 4th Avenue, 7th Floor. Contact the bureau receptionist for a copy at 503-823-7700.

How can I comment on this proposal?

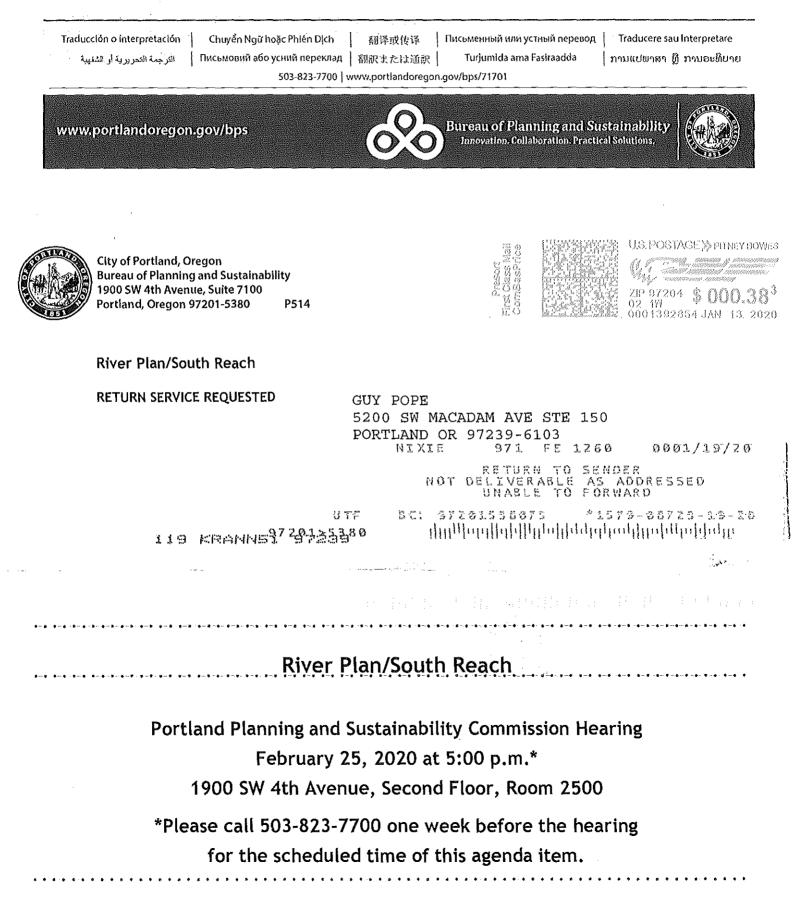
Testify at a Planning and Sustainability Commission hearing on February 25, 2020 at 5 p.m. at 1900 SW Fourth Avenue (SW 4th Avenue and Hall Street), Room 2500. Please call 503-823-7700 a week before the hearing for the specific scheduled time of this agenda item. Metered and pay parking is available in the vicinity. MAX, the Portland Streetcar and many buses serve this building; call Tri-Met at 503-238-7433 or go to their web site at <u>http://www.trimet.org</u> for routes and times.

Submit written testimony to the Planning and Sustainability Commission by Tuesday, February 25, 2020 at 5 p.m. Testimony must include your name and address.

Use the Map App:	Use U.S. Mail:
www.portland.gov/bps/riverplan/mapapp Click on the "Testify" button. Testifying in the Map App is as easy as sending an email.	Portland Planning and Sustainability Commission River Plan/South Reach Testimony 1900 SW 4th Avenue, Suite 7100 Portland, OR 97201

What happens next?

The Planning and Sustainability Commission will consider public comments on this proposal. Commissioners will then forward a recommendation to City Council for consideration and additional public review and comment.



Why am I receiving this notice?

You are receiving this notice because you have expressed interest in being notified of certain Bureau of Planning and Sustainability projects, you are on one of our advisory groups, or you are a member of a neighborhood or business association.

What is this project about?

This project is an update to the *Willamette Greenway Plan* (1987) for an area along the Willamette River generally south of the Ross Island Bridge to the Portland city limits and the Riverdale/Dunthorpe neighborhood of unincorporated Multnomah County. This 20-year plan includes a future vision, policies, objectives and recommendations, including: Comprehensive Plan policy and map amendments, Zoning Map and Zoning Code changes, and an action plan. The plan also contains Scenic Resources and Natural Resources protection plans to support plan direction.

How can I review this proposal?

The River Plan/South Reach Proposed Draft includes the following:

- Volume 1: Policies, Objectives and Recommendations
- Volume 2: Scenic Resources Protection Plan
- Volume 3: Natural Resources Protection Plan

These documents are available on the project website at <u>www.portland.gov/south-reach</u> Hard copies are available at our office at 1900 SW 4th Avenue, 7th Floor. Contact the bureau receptionist for a copy at 503-823-7700.

How can I comment on this proposal?

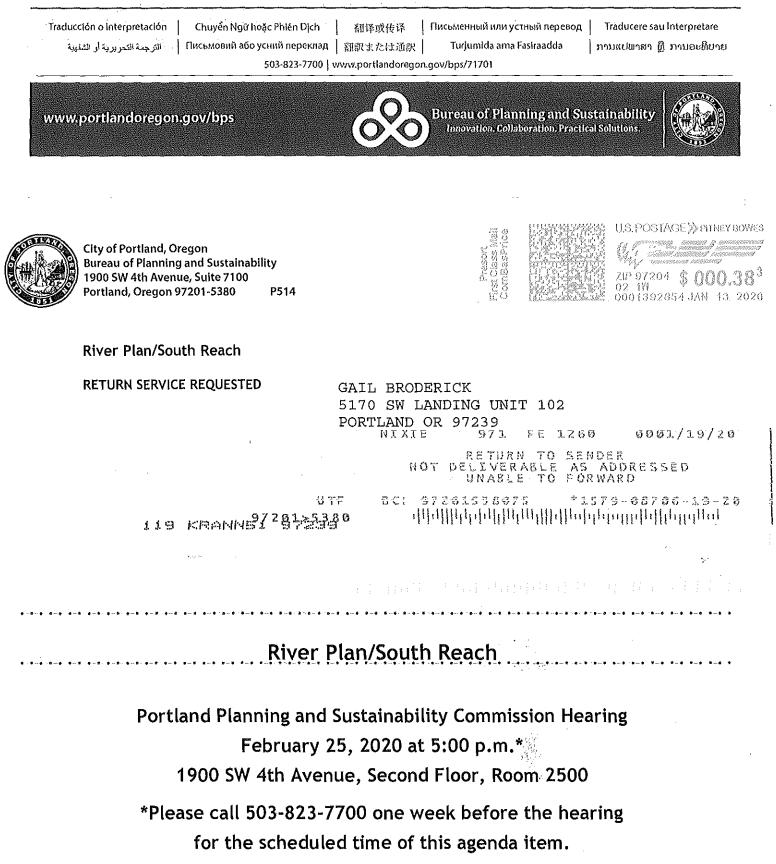
Testify at a Planning and Sustainability Commission hearing on February 25, 2020 at 5 p.m. at 1900 SW Fourth Avenue (SW 4th Avenue and Hall Street), Room 2500. Please call 503-823-7700 a week before the hearing for the specific scheduled time of this agenda item. Metered and pay parking is available in the vicinity. MAX, the Portland Streetcar and many buses serve this building; call Tri-Met at 503-238-7433 or go to their web site at <u>http://www.trimet.org</u> for routes and times.

Submit written testimony to the Planning and Sustainability Commission by Tuesday, February 25, 2020 at 5 p.m. Testimony must include your name and address.

Use the Map App:	Use U.S. Mail:
www.portland.gov/bps/riverplan/mapapp Click on the "Testify" button. Testifying in the Map App is as easy as sending an email.	Portland Planning and Sustainability Commission River Plan/South Reach Testimony 1900 SW 4th Avenue, Suite 7100 Portland, OR 97201

What happens next?

The Planning and Sustainability Commission will consider public comments on this proposal. Commissioners will then forward a recommendation to City Council for consideration and additional public review and comment.



Why am I receiving this notice?

You are receiving this notice because you have expressed interest in being notified of certain Bureau of Planning and Sustainability projects, you are on one of our advisory groups, or you are a member of a neighborhood or business association.

What is this project about?

This project is an update to the *Willamette Greenway Plan* (1987) for an area along the Willamette River generally south of the Ross Island Bridge to the Portland city limits and the Riverdale/Dunthorpe neighborhood of unincorporated Multnomah County. This 20-year plan includes a future vision, policies, objectives and recommendations, including: Comprehensive Plan policy and map amendments, Zoning Map and Zoning Code changes, and an action plan. The plan also contains Scenic Resources and Natural Resources protection plans to support plan direction.

How can I review this proposal?

The River Plan/South Reach Proposed Draft includes the following:

- Volume 1: Policies, Objectives and Recommendations
- Volume 2: Scenic Resources Protection Plan
- Volume 3: Natural Resources Protection Plan

These documents are available on the project website at <u>www.portland.gov/south-reach</u> Hard copies are available at our office at 1900 SW 4th Avenue, 7th Floor. Contact the bureau receptionist for a copy at 503-823-7700.

How can I comment on this proposal?

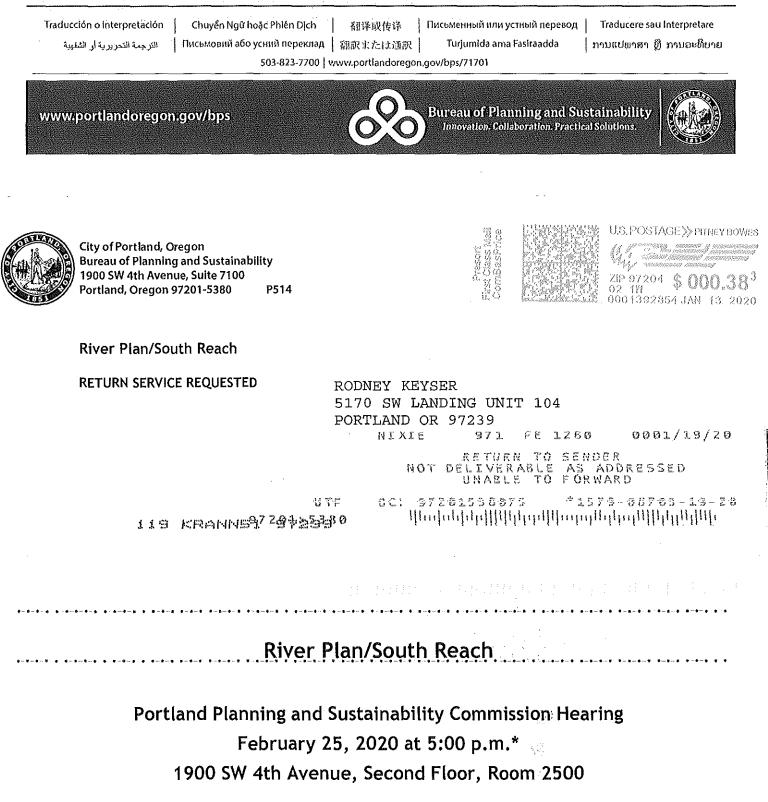
Testify at a Planning and Sustainability Commission hearing on February 25, 2020 at 5 p.m. at 1900 SW Fourth Avenue (SW 4th Avenue and Hall Street), Room 2500. Please call 503-823-7700 a week before the hearing for the specific scheduled time of this agenda item. Metered and pay parking is available in the vicinity. MAX, the Portland Streetcar and many buses serve this building; call Tri-Met at 503-238-7433 or go to their web site at <u>http://www.trimet.org</u> for routes and times.

Submit written testimony to the Planning and Sustainability Commission by Tuesday, February 25, 2020 at 5 p.m. Testimony must include your name and address.

Use the Map App:	Use U.S. Mail:
www.portland.gov/bps/riverplan/mapapp Click on the "Testify" button. Testifying in the Map App is as easy as sending an email.	Portland Planning and Sustainability Commission River Plan/South Reach Testimony 1900 SW 4th Avenue, Suite 7100 Portland, OR 97201

What happens next?

The Planning and Sustainability Commission will consider public comments on this proposal. Commissioners will then forward a recommendation to City Council for consideration and additional public review and comment.



*Please call 503-823-7700 one week before the hearing

Why am I receiving this notice?

You are receiving this notice because you have expressed interest in being notified of certain Bureau of Planning and Sustainability projects, you are on one of our advisory groups, or you are a member of a neighborhood or business association.

What is this project about?

This project is an update to the *Willamette Greenway Plan* (1987) for an area along the Willamette River generally south of the Ross Island Bridge to the Portland city limits and the Riverdale/Dunthorpe neighborhood of unincorporated Multnomah County. This 20-year plan includes a future vision, policies, objectives and recommendations, including: Comprehensive Plan policy and map amendments, Zoning Map and Zoning Code changes, and an action plan. The plan also contains Scenic Resources and Natural Resources protection plans to support plan direction.

How can I review this proposal?

The River Plan/South Reach Proposed Draft includes the following:

- Volume 1: Policies, Objectives and Recommendations
- Volume 2: Scenic Resources Protection Plan
- Volume 3: Natural Resources Protection Plan

These documents are available on the project website at <u>www.portland.gov/south-reach</u> Hard copies are available at our office at 1900 SW 4th Avenue, 7th Floor. Contact the bureau receptionist for a copy at 503-823-7700.

How can I comment on this proposal?

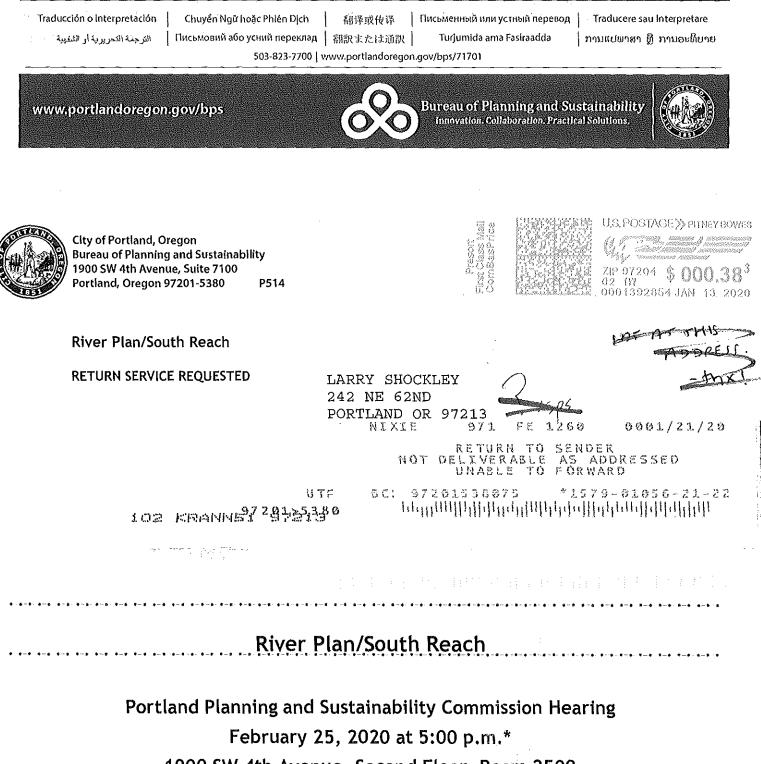
Testify at a Planning and Sustainability Commission hearing on February 25, 2020 at 5 p.m. at 1900 SW Fourth Avenue (SW 4th Avenue and Hall Street), Room 2500. Please call 503-823-7700 a week before the hearing for the specific scheduled time of this agenda item. Metered and pay parking is available in the vicinity. MAX, the Portland Streetcar and many buses serve this building; call Tri-Met at 503-238-7433 or go to their web site at <u>http://www.trimet.org</u> for routes and times.

Submit written testimony to the Planning and Sustainability Commission by Tuesday, February 25, 2020 at 5 p.m. Testimony must include your name and address.

Use the Map App:	Use U.S. Mail:
www.portland.gov/bps/riverplan/mapapp Click on the "Testify" button. Testifying in the Map App is as easy as sending an email.	Portland Planning and Sustainability Commission River Plan/South Reach Testimony 1900 SW 4th Avenue, Suite 7100 Portland, OR 97201

What happens next?

The Planning and Sustainability Commission will consider public comments on this proposal. Commissioners will then forward a recommendation to City Council for consideration and additional public review and comment.



1900 SW 4th Avenue, Second Floor, Room 2500

*Please call 503-823-7700 one week before the hearing

Why am I receiving this notice?

You are receiving this notice because you have expressed interest in being notified of certain Bureau of Planning and Sustainability projects, you are on one of our advisory groups, or you are a member of a neighborhood or business association.

What is this project about?

This project is an update to the *Willamette Greenway Plan* (1987) for an area along the Willamette River generally south of the Ross Island Bridge to the Portland city limits and the Riverdale/Dunthorpe neighborhood of unincorporated Multnomah County. This 20-year plan includes a future vision, policies, objectives and recommendations, including: Comprehensive Plan policy and map amendments, Zoning Map and Zoning Code changes, and an action plan. The plan also contains Scenic Resources and Natural Resources protection plans to support plan direction.

How can I review this proposal?

The River Plan/South Reach Proposed Draft includes the following:

- Volume 1: Policies, Objectives and Recommendations
- Volume 2: Scenic Resources Protection Plan
- Volume 3: Natural Resources Protection Plan

These documents are available on the project website at <u>www.portland.gov/south-reach</u> Hard copies are available at our office at 1900 SW 4th Avenue, 7th Floor. Contact the bureau receptionist for a copy at 503-823-7700.

зŧ

How can I comment on this proposal?

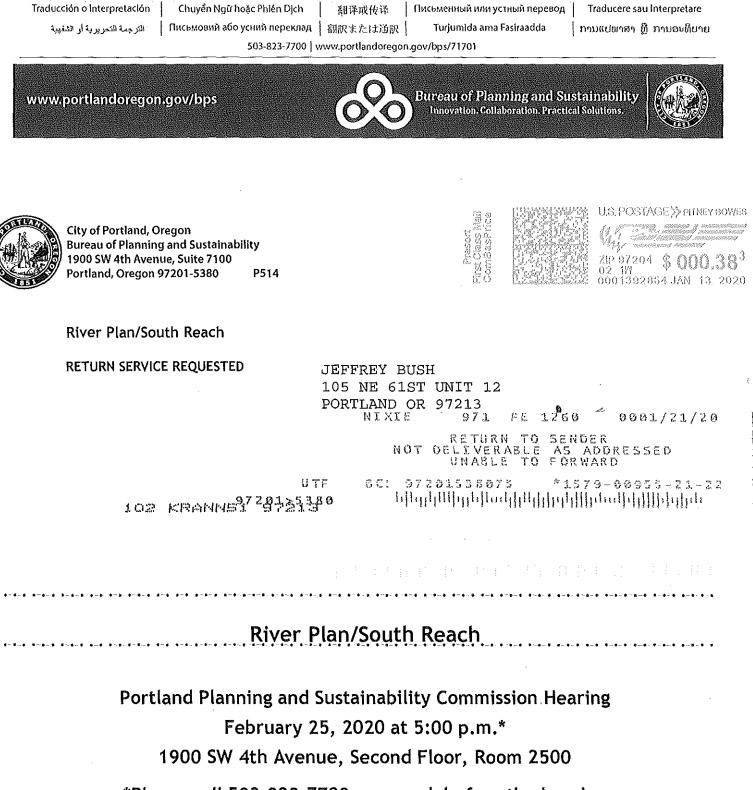
Testify at a Planning and Sustainability Commission hearing on February 25, 2020 at 5 p.m. at 1900 SW Fourth Avenue (SW 4th Avenue and Hall Street), Room 2500. Please call 503-823-7700 a week before the hearing for the specific scheduled time of this agenda item. Metered and pay parking is available in the vicinity. MAX, the Portland Streetcar and many buses serve this building; call Tri-Met at 503-238-7433 or go to their web site at <u>http://www.trimet.org</u> for routes and times.

Submit written testimony to the Planning and Sustainability Commission by Tuesday, February 25, 2020 at 5 p.m. Testimony must include your name and address.

Use the Map App:	Use U.S. Mail:
<u>www.portland.gov/bps/riverplan/mapapp</u> Click on the "Testify" button. Testifying in the Map App is as easy as sending an email.	Portland Planning and Sustainability Commission River Plan/South Reach Testimony 1900 SW 4th Avenue, Suite 7100 Portland, OR 97201

What happens next?

The Planning and Sustainability Commission will consider public comments on this proposal. Commissioners will then forward a recommendation to City Council for consideration and additional public review and comment.



*Please call 503-823-7700 one week before the hearing

Why am I receiving this notice?

You are receiving this notice because you have expressed interest in being notified of certain Bureau of Planning and Sustainability projects, you are on one of our advisory groups, or you are a member of a neighborhood or business association.

What is this project about?

This project is an update to the *Willamette Greenway Plan* (1987) for an area along the Willamette River generally south of the Ross Island Bridge to the Portland city limits and the Riverdale/Dunthorpe neighborhood of unincorporated Multnomah County. This 20-year plan includes a future vision, policies, objectives and recommendations, including: Comprehensive Plan policy and map amendments, Zoning Map and Zoning Code changes, and an action plan. The plan also contains Scenic Resources and Natural Resources protection plans to support plan direction.

How can I review this proposal?

The River Plan/South Reach Proposed Draft includes the following:

- Volume 1: Policies, Objectives and Recommendations
- Volume 2: Scenic Resources Protection Plan
- Volume 3: Natural Resources Protection Plan

These documents are available on the project website at <u>www.portland.gov/south-reach</u> Hard copies are available at our office at 1900 SW 4th Avenue, 7th Floor. Contact the bureau receptionist for a copy at 503-823-7700.

How can I comment on this proposal?

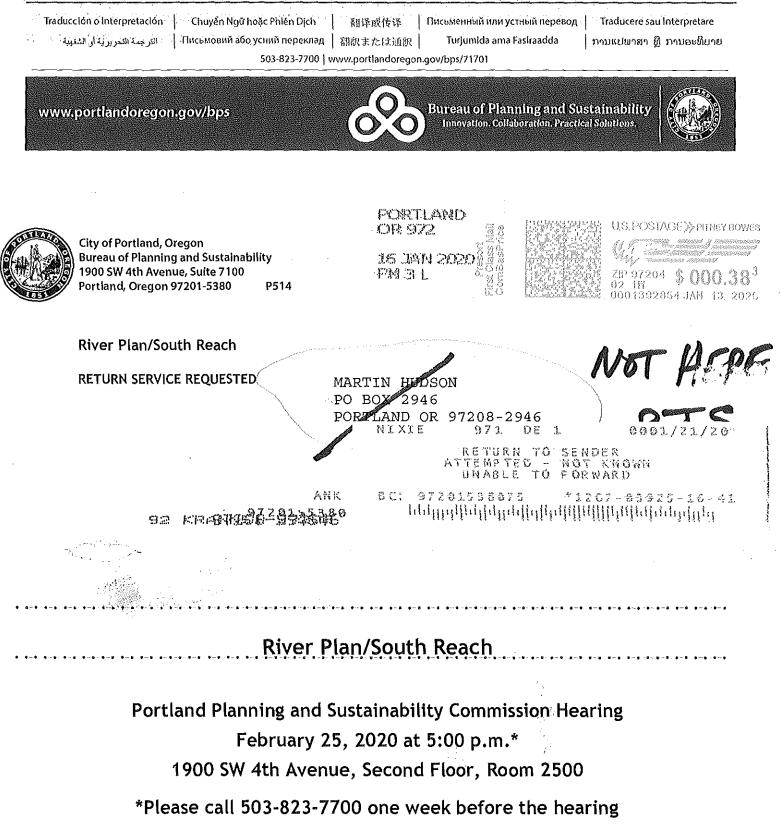
Testify at a Planning and Sustainability Commission hearing on February 25, 2020 at 5 p.m. at 1900 SW Fourth Avenue (SW 4th Avenue and Hall Street), Room 2500. Please call 503-823-7700 a week before the hearing for the specific scheduled time of this agenda item. Metered and pay parking is available in the vicinity. MAX, the Portland Streetcar and many buses serve this building; call Tri-Met at 503-238-7433 or go to their web site at <u>http://www.trimet.org</u> for routes and times.

Submit written testimony to the Planning and Sustainability Commission by Tuesday, February 25, 2020 at 5 p.m. Testimony must include your name and address.

Use the Map App:	Use U.S. Mail:
www.portland.gov/bps/riverplan/mapapp Click on the "Testify" button. Testifying in the Map App is as easy as sending an email.	Portland Planning and Sustainability Commission River Plan/South Reach Testimony 1900 SW 4th Avenue, Suite 7100 Portland, OR 97201

What happens next?

The Planning and Sustainability Commission will consider public comments on this proposal. Commissioners will then forward a recommendation to City Council for consideration and additional public review and comment.



Why am I receiving this notice?

You are receiving this notice because you have expressed interest in being notified of certain Bureau of Planning and Sustainability projects, you are on one of our advisory groups, or you are a member of a neighborhood or business association.

What is this project about?

This project is an update to the *Willamette Greenway Plan* (1987) for an area along the Willamette River generally south of the Ross Island Bridge to the Portland city limits and the Riverdale/Dunthorpe neighborhood of unincorporated Multnomah County. This 20-year plan includes a future vision, policies, objectives and recommendations, including: Comprehensive Plan policy and map amendments, Zoning Map and Zoning Code changes, and an action plan. The plan also contains Scenic Resources and Natural Resources protection plans to support plan direction.

How can I make this proposal?

The *River Plani south Reach Proposed Draft* includes the following:

• Volume 1: Policies, Objectives and Recommendations

and a first the state of the second and the second

- Volume 2: Scenic Resources Protection Plan
- Volume 3: Natural Resources Protection Plan

These documents are available on the project website at <u>www.portland.gov/south-reach</u> Hard copies are available at our office at 1900 SW 4th Avenue, 7th Floor. Contact the bureau receptionist for a copy at 503-823-7700.

How can I comment on this proposal?

Testify at a Planning and Sustainability Commission hearing on February 25, 2020 at 5 p.m. at 1900 SW Fourth Avenue (SW 4th Avenue and Hall Street), Room 2500. Please call 503-823-7700 a week before the hearing for the specific scheduled time of this agenda item. Metered and pay parking is available in the vicinity. MAX, the Portland Streetcar and many buses serve this building; call Tri-Met at 503-238-7433 or go to their web site at <u>http://www.trimet.org</u> for routes and times.

Submit written testimony to the Planning and Sustainability Commission by Tuesday, February 25, 2020 at 5 p.m. Testimony must include your name and address.

Use the Map App:	Use U.S. Mail:
www.portland.gov/bps/riverplan/mapapp Click on the "Testify" button. Testifying in the Map App is as easy as sending an email.	Portland Planning and Sustainability Commission River Plan/South Reach Testimony 1900 SW 4th Avenue, Suite 7100 Portland, OR 97201

What happens next?

The Planning and Sustainability Commission will consider public comments on this proposal. Commissioners will then forward a recommendation to City Council for consideration and additional public review and comment.

The Bureau of Planning and Sustainability is committed to providing meaningful access. For accommodations, modifications, translation, interpretation or other services, please contact at 503-823-7700 or use the City's TTY at 503-823-6868, or Oregon Relay Service at 711. Traducción o interpretación Chuyển Ngữ hoặc Phiên Dịch Письменный или устный перевод 翻译或传译 Traducere sau Interpretare | Письмовий або усний переклад | 翻訳または通訳 | النرجمة التحريرية أو الشفيبة Turjumida ama Fasiraadda ການແປພາສາ ຫຼື ການອະທິບາຍ 503-823-7700 | v/ww.portlandoregon.gov/bps/71701 Bureau of Planning and Sustainability www.portlandoregon.gov/bps Innovation, Collaboration, Practical Solutions, U.S. POSTAGE >> PITNEY BOWES **City of Portland, Oregon Bureau of Planning and Sustainability** 1900 SW 4th Avenue, Suite 7100 ZIP 97204 \$ 000 - 1121 Portland, Oregon 97201-5380 P514 0001392854 JAN 13, 2020 **River Plan/South Reach RETURN SERVICE REQUESTED** LES BICK 2095 SW MAYFIELD PORTLAND OR 97225 0001/21/20 NIXTE 971 DE 1260 RETURN TO SENDER NO SUCH STREET UNABLE TO FORWARD N55 8C: 37201536075 *1379-64185-21-15 KMB5N5B 1972250 每11日,1月1日,1月1日,1日日,1日日,1日 **River Plan/South Reach** Portland Planning and Sustainability Commission Hearing February 25, 2020 at 5:00 p.m.*

1900 SW 4th Avenue, Second Floor, Room 2500

*Please call 503-823-7700 one week before the hearing

Why am I receiving this notice?

You are receiving this notice because you have expressed interest in being notified of certain Bureau of Planning and Sustainability projects, you are on one of our advisory groups, or you are a member of a neighborhood or business association.

What is this project about?

This project is an update to the *Willamette Greenway Plan* (1987) for an area along the Willamette River generally south of the Ross Island Bridge to the Portland city limits and the Riverdale/Dunthorpe neighborhood of unincorporated Multnomah County. This 20-year plan includes a future vision, policies, objectives and recommendations, including: Comprehensive Plan policy and map amendments, Zoning Map and Zoning Code changes, and an action plan. The plan also contains Scenic Resources and Natural Resources protection plans to support plan direction.

How can I review this proposal?

The River Plan/South Reach Proposed Draft includes the following:

- Volume 1: Policies, Objectives and Recommendations
- Volume 2: Scenic Resources Protection Plan
- Volume 3: Natural Resources Protection Plan

These documents are available on the project website at <u>www.portland.gov/south-reach</u> Hard copies are available at our office at 1900 SW 4th Avenue, 7th Floor. Contact the bureau receptionist for a copy at 503-823-7700.

How can I comment on this proposal?

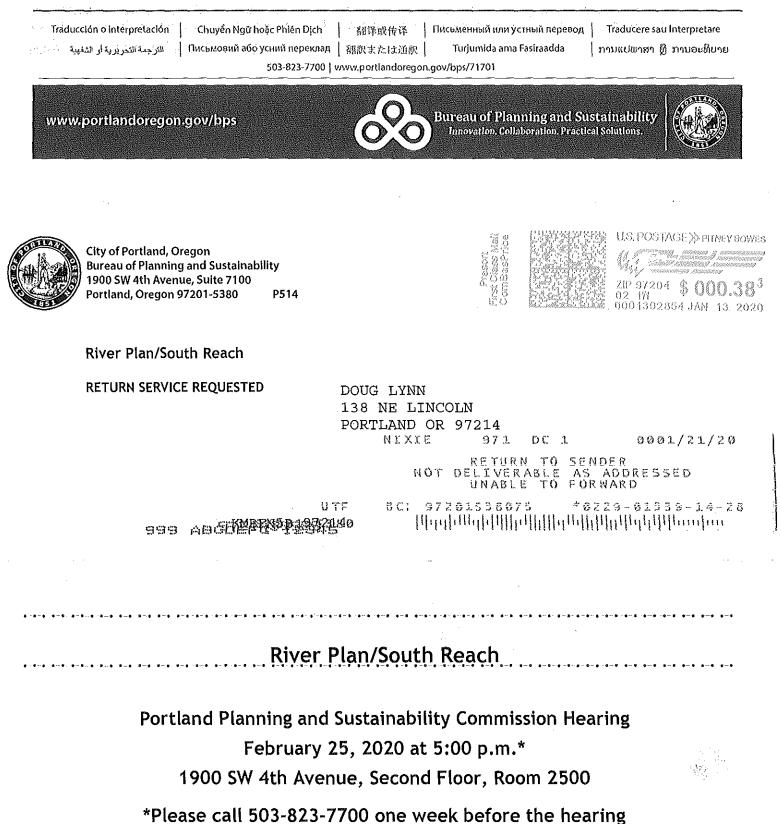
Testify at a Planning and Sustainability Commission hearing on February 25, 2020 at 5 p.m. at 1900 SW Fourth Avenue (SW 4th Avenue and Hall Street), Room 2500. Please call 503-823-7700 a week before the hearing for the specific scheduled time of this agenda item. Metered and pay parking is available in the vicinity. MAX, the Portland Streetcar and many buses serve this building; call Tri-Met at 503-238-7433 or go to their web site at <u>http://www.trimet.org</u> for routes and times.

Submit written testimony to the Planning and Sustainability Commission by Tuesday, February 25, 2020 at 5 p.m. Testimony must include your name and address.

Use the Map App:	Use U.S. Mail:
www.portland.gov/bps/riverplan/mapapp Click on the "Testify" button. Testifying in the Map App is as easy as sending an email.	Portland Planning and Sustainability Commission River Plan/South Reach Testimony 1900 SW 4th Avenue, Suite 7100 Portland, OR 97201

What happens next?

The Planning and Sustainability Commission will consider public comments on this proposal. Commissioners will then forward a recommendation to City Council for consideration and additional public review and comment.



Why am I receiving this notice?

You are receiving this notice because you have expressed interest in being notified of certain Bureau of Planning and Sustainability projects, you are on one of our advisory groups, or you are a member of a neighborhood or business association.

What is this project about?

This project is an update to the *Willamette Greenway Plan* (1987) for an area along the Willamette River generally south of the Ross Island Bridge to the Portland city limits and the Riverdale/Dunthorpe neighborhood of unincorporated Multnomah County. This 20-year plan includes a future vision, policies, objectives and recommendations, including: Comprehensive Plan policy and map amendments, Zoning Map and Zoning Code changes, and an action plan. The plan also contains Scenic Resources and Natural Resources protection plans to support plan direction.

How can I review this proposal?

The River Plan/South Reach Proposed Draft includes the following:

- Volume 1: Policies, Objectives and Recommendations
- Volume 2: Scenic Resources Protection Plan
- Volume 3: Natural Resources Protection Plan

These documents are available on the project website at <u>www.portland.gov/south-reach</u> Hard copies are available at our office at 1900 SW 4th Avenue, 7th Floor. Contact the bureau receptionist for a copy at 503-823-7700.

How can I comment on this proposal?

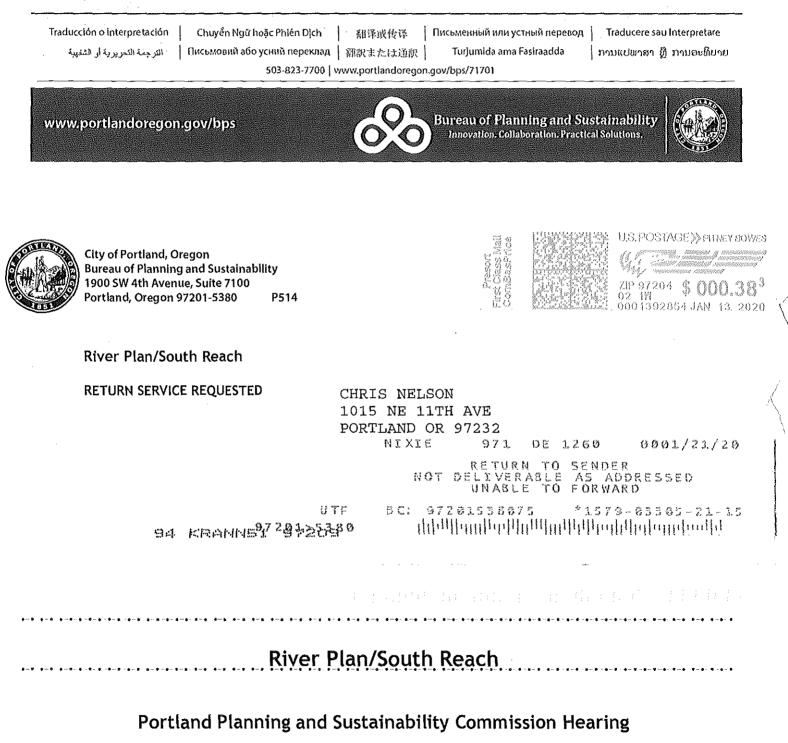
Testify at a Planning and Sustainability Commission hearing on February 25, 2020 at 5 p.m. at 1900 SW Fourth Avenue (SW 4th Avenue and Hall Street), Room 2500. Please call 503-823-7700 a week before the hearing for the specific scheduled time of this agenda item. Metered and pay parking is available in the vicinity. MAX, the Portland Streetcar and many buses serve this building; call Tri-Met at 503-238-7433 or go to their web site at <u>http://www.trimet.org</u> for routes and times.

Submit written testimony to the Planning and Sustainability Commission by Tuesday, February 25, 2020 at 5 p.m. Testimony must include your name and address.

Use the Map App:	Use U.S. Mail:
www.portland.gov/bps/riverplan/mapapp Click on the "Testify" button. Testifying in the Map App is as easy as sending an email.	Portland Planning and Sustainability Commission River Plan/South Reach Testimony 1900 SW 4th Avenue, Suite 7100 Portland, OR 97201

What happens next?

The Planning and Sustainability Commission will consider public comments on this proposal. Commissioners will then forward a recommendation to City Council for consideration and additional public review and comment.



February 25, 2020 at 5:00 p.m.*

1900 SW 4th Avenue, Second Floor, Room 2500

*Please call 503-823-7700 one week before the hearing

Why am I receiving this notice?

You are receiving this notice because you have expressed interest in being notified of certain Bureau of Planning and Sustainability projects, you are on one of our advisory groups, or you are a member of a neighborhood or business association.

What is this project about?

This project is an update to the *Willamette Greenway Plan* (1987) for an area along the Willamette River generally south of the Ross Island Bridge to the Portland city limits and the Riverdale/Dunthorpe neighborhood of unincorporated Multnomah County. This 20-year plan includes a future vision, policies, objectives and recommendations, including: Comprehensive Plan policy and map amendments, Zoning Map and Zoning Code changes, and an action plan. The plan also contains Scenic Resources and Natural Resources protection plans to support plan direction.

How can I review this proposal?

The River Plan/South Reach Proposed Draft includes the following:

- Volume 1: Policies, Objectives and Recommendations
- Volume 2: Scenic Resources Protection Plan
- Volume 3: Natural Resources Protection Plan

These documents are available on the project website at <u>www.portland.gov/south-reach</u> Hard copies are available at our office at 1900 SW 4th Avenue, 7th Floor. Contact the bureau receptionist for a copy at 503-823-7700.

How can I comment on this proposal?

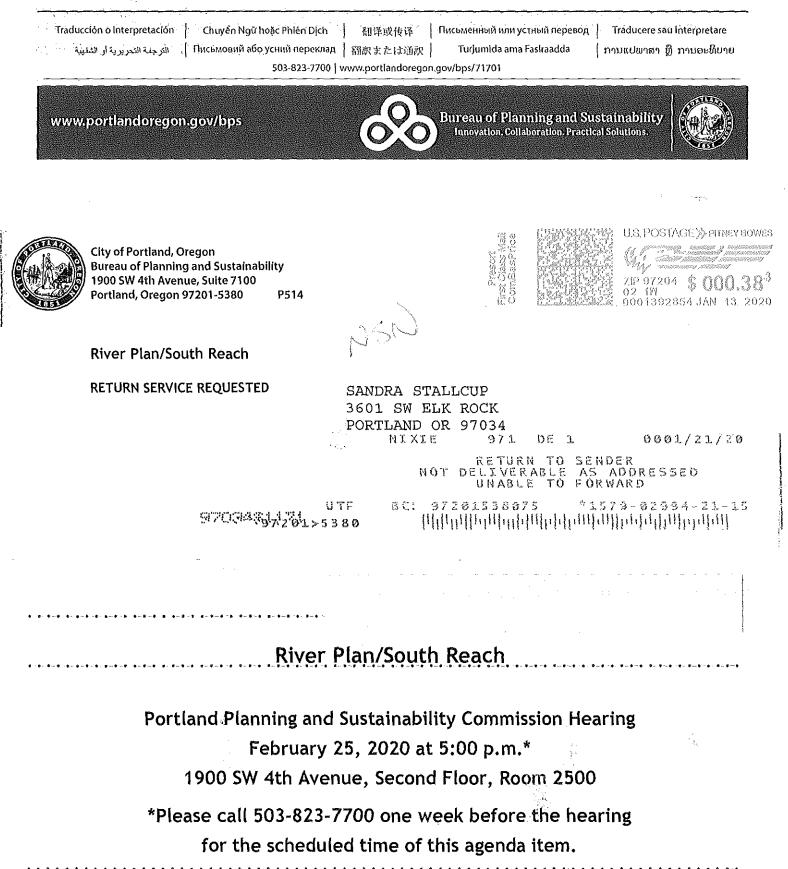
Testify at a Planning and Sustainability Commission hearing on February 25, 2020 at 5 p.m. at 1900 SW Fourth Avenue (SW 4th Avenue and Hall Street), Room 2500. Please call 503-823-7700 a week before the hearing for the specific scheduled time of this agenda item. Metered and pay parking is available in the vicinity. MAX, the Portland Streetcar and many buses serve this building; call Tri-Met at 503-238-7433 or go to their web site at <u>http://www.trimet.org</u> for routes and times.

Submit written testimony to the Planning and Sustainability Commission by Tuesday, February 25, 2020 at 5 p.m. Testimony must include your name and address.

Use the Map App:	Use U.S. Mail:
www.portland.gov/bps/riverplan/mapapp	Portland Planning and Sustainability Commission River Plan/South Reach Testimony 1900 SW 4th Avenue, Suite 7100 Portland, OR 97201

What happens next?

The Planning and Sustainability Commission will consider public comments on this proposal. Commissioners will then forward a recommendation to City Council for consideration and additional public review and comment.



Why am I receiving this notice?

You are receiving this notice because you have expressed interest in being notified of certain Bureau of Planning and Sustainability projects, you are on one of our advisory groups, or you are a member of a neighborhood or business association.

What is this project about?

This project is an update to the *Willamette Greenway Plan* (1987) for an area along the Willamette River generally south of the Ross Island Bridge to the Portland city limits and the Riverdale/Dunthorpe neighborhood of unincorporated Multnomah County. This 20-year plan includes a future vision, policies, objectives and recommendations, including: Comprehensive Plan policy and map amendments, Zoning Map and Zoning Code changes, and an action plan. The plan also contains Scenic Resources and Natural Resources protection plans to support plan direction.

How can I review this proposal?

The River Plan/South Reach Proposed Draft includes the following:

- Volume 1: Policies, Objectives and Recommendations
- Volume 2: Scenic Resources Protection Plan
- Volume 3: Natural Resources Protection Plan

These documents are available on the project website at <u>www.portland.gov/south-reach</u> Hard copies are available at our office at 1900 SW 4th Avenue, 7th Floor. Contact the bureau receptionist for a copy at 503-823-7700.

How can I comment on this proposal?

Testify at a Planning and Sustainability Commission hearing on February 25, 2020 at 5 p.m. at 1900 SW Fourth Avenue (SW 4th Avenue and Hall Street), Room 2500. Please call 503-823-7700 a week before the hearing for the specific scheduled time of this agenda item. Metered and pay parking is available in the vicinity. MAX, the Portland Streetcar and many buses serve this building; call Tri-Met at 503-238-7433 or go to their web site at <u>http://www.trimet.org</u> for routes and times.

Submit written testimony to the Planning and Sustainability Commission by Tuesday, February 25, 2020 at 5 p.m. Testimony must include your name and address.

Use the Map App:	Use U.S. Mail:
www.portland.gov/bps/riverplan/mapapp Click on the "Testify" button. Testifying in the Map App is as easy as sending an email.	Portland Planning and Sustainability Commission River Plan/South Reach Testimony 1900 SW 4th Avenue, Suite 7100 Portland, OR 97201

What happens next?

The Planning and Sustainability Commission will consider public comments on this proposal. Commissioners will then forward a recommendation to City Council for consideration and additional public review and comment.

الكرجمة الكحربيرية أو الشغيبة Письмовий або усний переклад 副語	译成传译 Письменный или устный перевод Traducere sau Interpretare または近訳 Turjumida ama Fasiraadda ทามแปพาตา 別 ภามอะเห็นาย ortlandoregon.gov/bps/71701
www.portlandoregon.gov/bps	Bureau of Planning and Sustainability Innovation. Collaboration. Practical Solutions.
City of Portland, Oregon Bureau of Planning and Sustainability 1900 SW 4th Avenue, Suite 7100 Portland, Oregon 97201-5380 P514	$\begin{bmatrix} 3 \\ 2 \\ 2 \\ 2 \\ 2 \\ 2 \\ 2 \\ 2 \\ 2 \\ 2 \\$
River Plan/South Reach	
111	ATH GARMAN 155 SW HALL UNIT 41 27LAND OR 97223 NIXIE 971 FE 1260 0001/20/20 RETURN TO SENDER ATTEMPTED - NOT KNOWN UNABLE TO FORWARD BC: 97201538075 *1579-01472-20-28 HumpHilphilphilphilphilphilphilphilphilphilph
River Plar	n/South Reach
February 25, 2	tainability Commission Hearing 2020 at 5:00 p.m.* Second Floor, Room 2500
) one week before the hearing ime of this agenda item.

Why am I receiving this notice?

You are receiving this notice because you have expressed interest in being notified of certain Bureau of Planning and Sustainability projects, you are on one of our advisory groups, or you are a member of a neighborhood or business association.

What is this project about?

This project is an update to the *Willamette Greenway Plan* (1987) for an area along the Willamette River generally south of the Ross Island Bridge to the Portland city limits and the Riverdale/Dunthorpe neighborhood of unincorporated Multnomah County. This 20-year plan includes a future vision, policies, objectives and recommendations, including: Comprehensive Plan policy and map amendments, Zoning Map and Zoning Code changes, and an action plan. The plan also contains Scenic Resources and Natural Resources protection plans to support plan direction.

How can I review this proposal?

The River Plan/South Reach Proposed Draft includes the following:

- Volume 1: Policies, Objectives and Recommendations
- Volume 2: Scenic Resources Protection Plan
- Volume 3: Natural Resources Protection Plan

These documents are available on the project website at <u>www.portland.gov/south-reach</u> Hard copies are available at our office at 1900 SW 4th Avenue, 7th Floor. Contact the bureau receptionist for a copy at 503-823-7700.

How can I comment on this proposal?

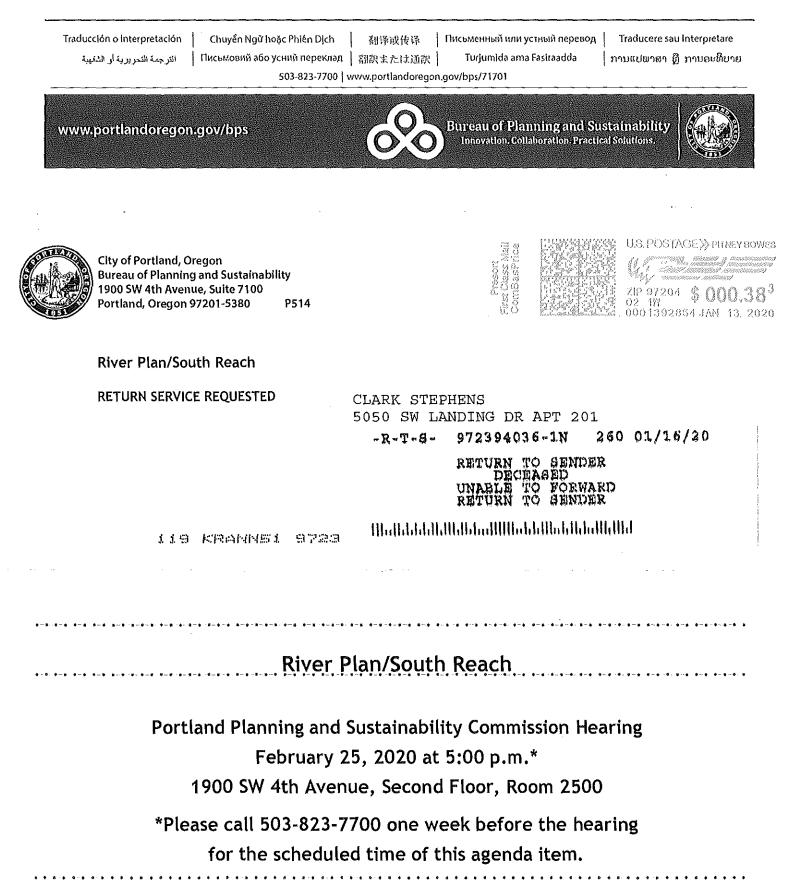
Testify at a Planning and Sustainability Commission hearing on February 25, 2020 at 5 p.m. at 1900 SW Fourth Avenue (SW 4th Avenue and Hall Street), Room 2500. Please call 503-823-7700 a week before the hearing for the specific scheduled time of this agenda item. Metered and pay parking is available in the vicinity. MAX, the Portland Streetcar and many buses serve this building; call Tri-Met at 503-238-7433 or go to their web site at http://www.trimet.org for routes and times.

Submit written testimony to the Planning and Sustainability Commission by Tuesday, February 25, 2020 at 5 p.m. Testimony must include your name and address.

Use the Map App:	Use U.S. Mail:
www.portland.gov/bps/riverplan/mapapp Click on the "Testify" button. Testifying in the Map App is as easy as sending an email.	Portland Planning and Sustainability Commission River Plan/South Reach Testimony 1900 SW 4th Avenue, Suite 7100 Portland, OR 97201

What happens next?

The Planning and Sustainability Commission will consider public comments on this proposal. Commissioners will then forward a recommendation to City Council for consideration and additional public review and comment.



Why am I receiving this notice?

You are receiving this notice because you have expressed interest in being notified of certain Bureau of Planning and Sustainability projects, you are on one of our advisory groups, or you are a member of a neighborhood or business association.

What is this project about?

This project is an update to the *Willamette Greenway Plan* (1987) for an area along the Willamette River generally south of the Ross Island Bridge to the Portland city limits and the Riverdale/Dunthorpe neighborhood of unincorporated Multnomah County. This 20-year plan includes a future vision, policies, objectives and recommendations, including: Comprehensive Plan policy and map amendments, Zoning Map and Zoning Code changes, and an action plan. The plan also contains Scenic Resources and Natural Resources protection plans to support plan direction.

How can I review this proposal?

The River Plan/South Reach Proposed Draft includes the following:

- Volume 1: Policies, Objectives and Recommendations
- Volume 2: Scenic Resources Protection Plan
- Volume 3: Natural Resources Protection Plan

These documents are available on the project website at <u>www.portland.gov/south-reach</u> Hard copies are available at our office at 1900 SW 4th Avenue, 7th Floor. Contact the bureau receptionist for a copy at 503-823-7700.

How can I comment on this proposal?

Testify at a Planning and Sustainability Commission hearing on February 25, 2020 at 5 p.m. at 1900 SW Fourth Avenue (SW 4th Avenue and Hall Street), Room 2500. Please call 503-823-7700 a week before the hearing for the specific scheduled time of this agenda item. Metered and pay parking is available in the vicinity. MAX, the Portland Streetcar and many buses serve this building; call Tri-Met at 503-238-7433 or go to their web site at http://www.trimet.org for routes and times.

Submit written testimony to the Planning and Sustainability Commission by Tuesday, February 25, 2020 at 5 p.m. Testimony must include your name and address.

Use the Map App:	Use U.S. Mail:
www.portland.gov/bps/riverplan/mapapp Click on the "Testify" button. Testifying in the Map App is as easy as sending an email.	Portland Planning and Sustainability Commission River Plan/South Reach Testimony 1900 SW 4th Avenue, Suite 7100 Portland, OR 97201

What happens next?

The Planning and Sustainability Commission will consider public comments on this proposal. Commissioners will then forward a recommendation to City Council for consideration and additional public review and comment.

The Bureau of Planning and Sustainability is committed to providing meaningful access. For accommodations, modifications, translation, interpretation or other services,

please contact at 503-823-7700 or use the City's TTY at 503-823-6868, or Oregon Relay Service at 711.

Traducere sau Interpretare Письменный или устный перевод Traducción o Interpretación Chuyển Ngữ hoặc Phiên Dịch 翻译或传译 Письмовий або усний переклад 翻訳または通訳 Turjumida ama Fasiraadda ການແປພາສາ ຫຼື ການອະທິບາຍ الترجمة التحريرية أو الشقيبة 503-823-7700 | www.portlandoregon.gov/bps/71701 Bureau of Planning and Sustainability www.portlandoregon.gov/bps Innovation. Collaboration. Practical Solutions. U.S. POSTAGE >> PITNEY BOWES City of Portland, Oregon Bureau of Planning and Sustainability 1900 SW 4th Avenue, Suite 7100 Portland, Oregon 97201-5380 P514 0001392854 JAN 13 2020 **River Plan/South Reach RETURN SERVICE REQUESTED** MARJ COHEN 4055 ORCHARD PORTLAND OR 97235 , չէլ էկ, ԱՄՄՆՆՄՆԸՆՆԴԱՆՆՄՆՄՆԸՆՆՄՆՄՆՄՆՄՆՄՆՆՄՆՆՄՆՆՄՆՆՆԵՆ **River Plan/South Reach** Portland Planning and Sustainability Commission Hearing February 25, 2020 at 5:00 p.m.*

1900 SW 4th Avenue, Second Floor, Room 2500

*Please call 503-823-7700 one week before the hearing for the scheduled time of this agenda item.

Why am I receiving this notice?

You are receiving this notice because you have expressed interest in being notified of certain Bureau of Planning and Sustainability projects, you are on one of our advisory groups, or you are a member of a neighborhood or business association.

What is this project about?

This project is an update to the *Willamette Greenway Plan* (1987) for an area along the Willamette River generally south of the Ross Island Bridge to the Portland city limits and the Riverdale/Dunthorpe neighborhood of unincorporated Multnomah County. This 20-year plan includes a future vision, policies, objectives and recommendations, including: Comprehensive Plan policy and map amendments, Zoning Map and Zoning Code changes, and an action plan. The plan also contains Scenic Resources and Natural Resources protection plans to support plan direction.

How can I review this proposal?

The River Plan/South Reach Proposed Draft includes the following:

- Volume 1: Policies, Objectives and Recommendations
- Volume 2: Scenic Resources Protection Plan
- Volume 3: Natural Resources Protection Plan

These documents are available on the project website at <u>www.portland.gov/south-reach</u> Hard copies are available at our office at 1900 SW 4th Avenue, 7th Floor. Contact the bureau receptionist for a copy at 503-823-7700.

How can I comment on this proposal?

Testify at a Planning and Sustainability Commission hearing on February 25, 2020 at 5 p.m. at 1900 SW Fourth Avenue (SW 4th Avenue and Hall Street), Room 2500. Please call 503-823-7700 a week before the hearing for the specific scheduled time of this agenda item. Metered and pay parking is available in the vicinity. MAX, the Portland Streetcar and many buses serve this building; call Tri-Met at 503-238-7433 or go to their web site at <u>http://www.trimet.org</u> for routes and times.

Submit written testimony to the Planning and Sustainability Commission by Tuesday, February 25, 2020 at 5 p.m. Testimony must include your name and address.

Use the Map App:	Use U.S. Mail:
www.portland.gov/bps/riverplan/mapapp Click on the "Testify" button. Testifying in the Map App is as easy as sending an email.	Portland Planning and Sustainability Commission River Plan/South Reach Testimony 1900 SW 4th Avenue, Suite 7100 Portland, OR 97201

What happens next?

The Planning and Sustainability Commission will consider public comments on this proposal. Commissioners will then forward a recommendation to City Council for consideration and additional public review and comment.

Traducción o inte بربه او الشنبية			または通訳	urjumida ama		fraducere sau Inter เมแปพาสา ฏี ภาม	
www.portla	ndoregon.gov/bps		Bury	eau of Plan novation. Colla	ning and Susta boration, Practical So	inability dutions.	
Bureau 1900 S	Portland, Oregon of Planning and Sustainabi W 4th Avenue, Suite 7100 Id, Oregon 97201-5380	lity P514		Presont First Class Mail ComBasPhice		U.S. POSTAGE) U.J. POSTAGE) U.J. POSTAGE 2 IV 0 2 IV 0 2 IV 0 2 IV 0 3 92 854 .	000.38 ³
River	Plan/South Reach						
RETU	N SERVICE REQUESTED	836	MCMAHON SW CURRY TLAND OR S NIXIE		08 FE 1280	0001/	22/20
			мот с	RETUR ELIVER UNABL	ABLE AS A	DDRESSED	
930361077	0304673 119 KRANN®	ይኯኯ ፝፟ፘቒ፟፟፟፟ዿዿቒቜ፞፞ቜኇ	вс: 972(3155867 111111111	5 *292 millililililililililililililililililili	9-00342- 	17 - 22
			- <u>,</u>	an an agus an Tarainn an Tarainn an	. · ·		en de la verse en
-=- ===*-*=* ==*=		· •	1-8 1-9 1-9 1-9 1-9 1-9 1-9 1-9 1-9 1-9 1-9		•-• • • • • • • • •	-•	¥-•
\$-1-0 0-0-1-1-0 0-0-1		River Plan	/South Re	each	9-#- - - 8 - 8 - 8 - 8 -8-8-8	- 8 4 - 4 - 4 - 4 - 8 8 8 8 8 8 8 8 8 8 8 8 8 8 8	*-*-*
	Portland Plann	ing and Sust	ainability	Commis	sion Heari	ng	

February 25, 2020 at 5:00 p.m.*

1900 SW 4th Avenue, Second Floor, Room 2500

*Please call 503-823-7700 one week before the hearing

Why am I receiving this notice?

You are receiving this notice because you have expressed interest in being notified of certain Bureau of Planning and Sustainability projects, you are on one of our advisory groups, or you are a member of a neighborhood or business association.

What is this project about?

This project is an update to the *Willamette Greenway Plan* (1987) for an area along the Willamette River generally south of the Ross Island Bridge to the Portland city limits and the Riverdale/Dunthorpe neighborhood of unincorporated Multnomah County. This 20-year plan includes a future vision, policies, objectives and recommendations, including: Comprehensive Plan policy and map amendments, Zoning Map and Zoning Code changes, and an action plan. The plan also contains Scenic Resources and Natural Resources protection plans to support plan direction.

How can I review this proposal?

The River Plan/South Reach Proposed Draft includes the following:

- Volume 1: Policies, Objectives and Recommendations
- Volume 2: Scenic Resources Protection Plan
- Volume 3: Natural Resources Protection Plan

These documents are available on the project website at <u>www.portland.gov/south-reach</u> Hard copies are available at our office at 1900 SW 4th Avenue, 7th Floor. Contact the bureau receptionist for a copy at 503-823-7700.

How can I comment on this proposal?

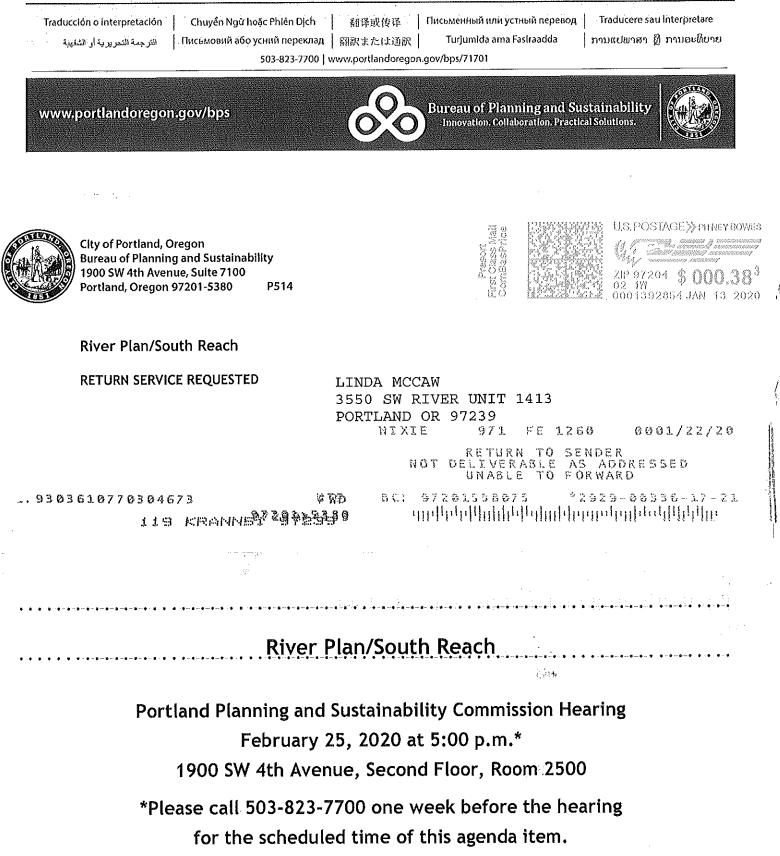
Testify at a Planning and Sustainability Commission hearing on February 25, 2020 at 5 p.m. at 1900 SW Fourth Avenue (SW 4th Avenue and Hall Street), Room 2500. Please call 503-823-7700 a week before the hearing for the specific scheduled time of this agenda item. Metered and pay parking is available in the vicinity. MAX, the Portland Streetcar and many buses serve this building; call Tri-Met at 503-238-7433 or go to their web site at <u>http://www.trimet.org</u> for routes and times.

Submit written testimony to the Planning and Sustainability Commission by Tuesday, February 25, 2020 at 5 p.m. Testimony must include your name and address.

Use the Map App:	Use U.S. Mail:
www.portland.gov/bps/riverplan/mapapp Click on the "Testify" button. Testifying in the Map App is as easy as sending an email.	Portland Planning and Sustainability Commission River Plan/South Reach Testimony 1900 SW 4th Avenue, Suite 7100 Portland, OR 97201

What happens next?

The Planning and Sustainability Commission will consider public comments on this proposal. Commissioners will then forward a recommendation to City Council for consideration and additional public review and comment.



Why am I receiving this notice?

You are receiving this notice because you have expressed interest in being notified of certain Bureau of Planning and Sustainability projects, you are on one of our advisory groups, or you are a member of a neighborhood or business association.

What is this project about?

This project is an update to the *Willamette Greenway Plan* (1987) for an area along the Willamette River generally south of the Ross Island Bridge to the Portland city limits and the Riverdale/Dunthorpe neighborhood of unincorporated Multnomah County. This 20-year plan includes a future vision, policies, objectives and recommendations, including: Comprehensive Plan policy and map amendments, Zoning Map and Zoning Code changes, and an action plan. The plan also contains Scenic Resources and Natural Resources protection plans to support plan direction.

How can I review this proposal?

The River Plan/South Reach Proposed Draft includes the following:

- Volume 1: Policies, Objectives and Recommendations
- Volume 2: Scenic Resources Protection Plan
- Volume 3: Natural Resources Protection Plan

These documents are available on the project website at <u>www.portland.gov/south-reach</u> Hard copies are available at our office at 1900 SW 4th Avenue, 7th Floor. Contact the bureau receptionist for a copy at 503-823-7700.

How can I comment on this proposal?

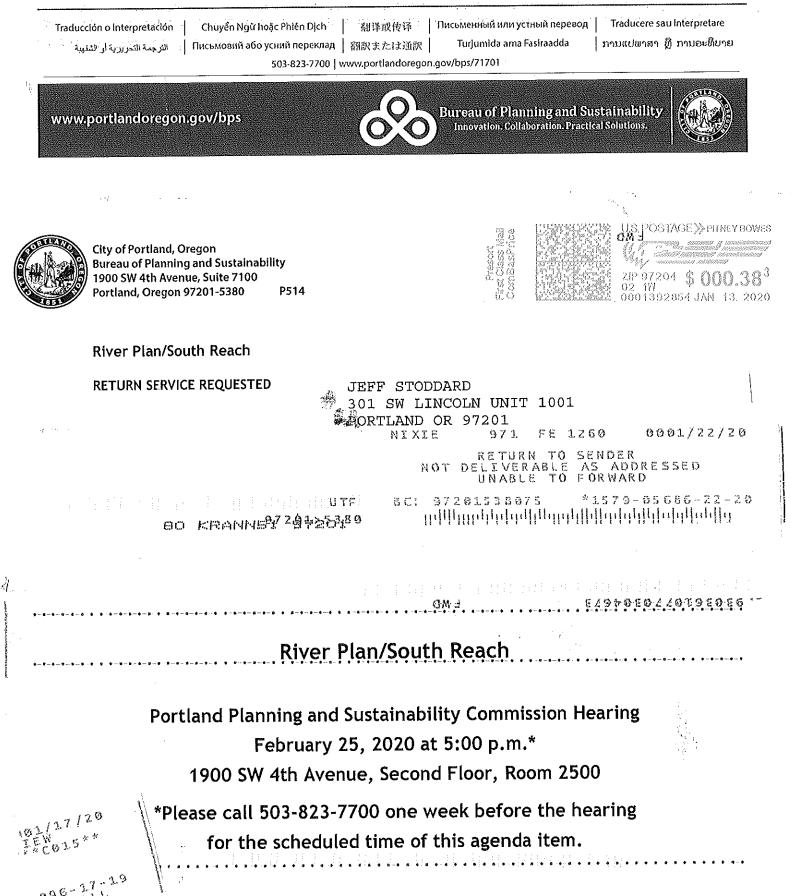
Testify at a Planning and Sustainability Commission hearing on February 25, 2020 at 5 p.m. at 1900 SW Fourth Avenue (SW 4th Avenue and Hall Street), Room 2500. Please call 503-823-7700 a week before the hearing for the specific scheduled time of this agenda item. Metered and pay parking is available in the vicinity. MAX, the Portland Streetcar and many buses serve this building; call Tri-Met at 503-238-7433 or go to their web site at <u>http://www.trimet.org</u> for routes and times.

Submit written testimony to the Planning and Sustainability Commission by Tuesday, February 25, 2020 at 5 p.m. Testimony must include your name and address.

Use the Map App:	Use U.S. Mail:
www.portland.gov/bps/riverplan/mapapp Click on the "Testify" button. Testifying in the Map App is as easy as sending an email.	Portland Planning and Sustainability Commission River Plan/South Reach Testimony 1900 SW 4th Avenue, Suite 7100 Portland, OR 97201

What happens next?

The Planning and Sustainability Commission will consider public comments on this proposal. Commissioners will then forward a recommendation to City Council for consideration and additional public review and comment.



Why am I receiving this notice?

You are receiving this notice because you have expressed interest in being notified of certain Bureau of Planning and Sustainability projects, you are on one of our advisory groups, or you are a member of a neighborhood or business association.

What is this project about?

This project is an update to the *Willamette Greenway Plan* (1987) for an area along the Willamette River generally south of the Ross Island Bridge to the Portland city limits and the Riverdale/Dunthorpe neighborhood of unincorporated Multnomah County. This 20-year plan includes a future vision, policies, objectives and recommendations, including: Comprehensive Plan policy and map amendments, Zoning Map and Zoning Code changes, and an action plan. The plan also contains Scenic Resources and Natural Resources protection plans to support plan direction.

How can I review this proposal?

The River Plan/South Reach Proposed Draft includes the following:

- Volume 1: Policies, Objectives and Recommendations
- Volume 2: Scenic Resources Protection Plan
- Volume 3: Natural Resources Protection Plan

These documents are available on the project website at <u>www.portland.gov/south-reach</u> Hard copies are available at our office at 1900 SW 4th Avenue, 7th Floor. Contact the bureau receptionist for a copy at 503-823-7700.

How can I comment on this proposal?

Testify at a Planning and Sustainability Commission hearing on February 25, 2020 at 5 p.m. at 1900 SW Fourth Avenue (SW 4th Avenue and Hall Street), Room 2500. Please call 503-823-7700 a week before the hearing for the specific scheduled time of this agenda item. Metered and pay parking is available in the vicinity. MAX, the Portland Streetcar and many buses serve this building; call Tri-Met at 503-238-7433 or go to their web site at http://www.trimet.org for routes and times.

Submit written testimony to the Planning and Sustainability Commission by Tuesday, February 25, 2020 at 5 p.m. Testimony must include your name and address.

Use the Map App:	Use U.S. Mail:
www.portland.gov/bps/riverplan/mapapp Click on the "Testify" button. Testifying in the Map App is as easy as sending an email.	Portland Planning and Sustainability Commission River Plan/South Reach Testimony 1900 SW 4th Avenue, Suite 7100 Portland, OR 97201

What happens next?

The Planning and Sustainability Commission will consider public comments on this proposal. Commissioners will then forward a recommendation to City Council for consideration and additional public review and comment.

Traducción o interpretación / Chuyển Ngữ hoặc Phiên i الترجمة التحريزية أو الثقنية Письмовий або усний пер 503-823-		译或传译 または通道 ortlandoreç	₹ Ti	енный или ус irjumida ama s/71701		1		au Interpret ฏิ ภามอะไ	
www.portlandoregon.gov/bps	(Bure	au of Plan ovation. Colla	ning an boration.)	d Sustai Practical So	nability lutions.		
City of Portland, Oregon							U.S.POS U.C.Z	STAGE >> F	TINEY BOY
Bureau of Planning and Sustainability 1900 SW 4th Avenue, Suite 7100 Portland, Oregon 97201-5380 P514				Press Press Contras Contras			ZIP 972 02 11	04 \$ () 2854 JAN	00.38 13. 20
River Plan/South Reach									
RETURN SERVICE REQUESTED	126	NETH 545 SW CTLAND NIX	PEAC	HVALE	¢چ ۲	17624	·" 6 6	61/23	/25
		î	NÚT D	RETUR ELIVER UNABL	ABLE	52 ND A5 A F ÓR W	DDRES	SED	
.x1:93141169013967 124 长阳内NN的 7²9 拳	f WD 254494	13 (⁶) 17 1, c	9729 	153807 Alfalala	5 Igudd	*292 1919	9 - 681 	885-20 Int [
	: 	 ■ • • • • • • • •	213 23 23 • *~ • ~ • •	· · · · · · · · · · · · · · · · · · ·			· · · · · · · · · · · · · · · · · · ·		: -
Rive	er Plar	ı/Sou	th Re	ach	kan a - a - a - a (1 × 1 × 1) (2 × 1)	**-* *- [*] *	-#**	* -* * * *-	-* 6-*
Portland Planning a			-		sion	Heari	ng		

The second s

1900 SW 4th Avenue, Second Floor, Room 2500

*Please call 503-823-7700 one week before the hearing

Why am I receiving this notice?

You are receiving this notice because you have expressed interest in being notified of certain Bureau of Planning and Sustainability projects, you are on one of our advisory groups, or you are a member of a neighborhood or business association.

What is this project about?

This project is an update to the *Willamette Greenway Plan* (1987) for an area along the Willamette River generally south of the Ross Island Bridge to the Portland city limits and the Riverdale/Dunthorpe neighborhood of unincorporated Multnomah County. This 20-year plan includes a future vision, policies, objectives and recommendations, including: Comprehensive Plan policy and map amendments, Zoning Map and Zoning Code changes, and an action plan. The plan also contains Scenic Resources and Natural Resources protection plans to support plan direction.

How can I review this proposal?

The River Plan/South Reach Proposed Draft includes the following:

- Volume 1: Policies, Objectives and Recommendations
- Volume 2: Scenic Resources Protection Plan
- Volume 3: Natural Resources Protection Plan

These documents are available on the project website at <u>www.portland.gov/south-reach</u> Hard copies are available at our office at 1900 SW 4th Avenue, 7th Floor. Contact the bureau receptionist for a copy at 503-823-7700.

How can I comment on this proposal?

Testify at a Planning and Sustainability Commission hearing on February 25, 2020 at 5 p.m. at 1900 SW Fourth Avenue (SW 4th Avenue and Hall Street), Room 2500. Please call 503-823-7700 a week before the hearing for the specific scheduled time of this agenda item. Metered and pay parking is available in the vicinity. MAX, the Portland Streetcar and many buses serve this building; call Tri-Met at 503-238-7433 or go to their web site at http://www.trimet.org for routes and times.

Submit written testimony to the Planning and Sustainability Commission by Tuesday, February 25, 2020 at 5 p.m. Testimony must include your name and address.

Use the Map App:	Use U.S. Mail:
www.portland.gov/bps/riverplan/mapapp Click on the "Testify" button. Testifying in the Map App is as easy as sending an email.	Portland Planning and Sustainability Commission River Plan/South Reach Testimony 1900 SW 4th Avenue, Suite 7100 Portland, OR 97201

What happens next?

The Planning and Sustainability Commission will consider public comments on this proposal. Commissioners will then forward a recommendation to City Council for consideration and additional public review and comment.

Traducción o Interpretación Chuyển Ngữ hoặc Phiên Dịch Письменный или устный перевод 翻译或传译 Traducere sau Interpretare الترجمة التحزيرية أو الشليبة Письмовий або усний переклад | 翻訳または通訳 | Turjumida ama Fasiraadda ການແປພາສາ ຫຼື ການຄະທິບາຍ 503-823-7700 | www.portlandoregon.gov/bps/71701 **Bureau of Planning and Sustainability** www.portlandoregon.gov/bps Innovation. Collaboration. Practical Solutions. J.S. POSTAGE >>> PITNEY BOY City of Portland, Oregon Bureau of Planning and Sustainability 1900 SW 4th Avenue, Suite 7100 Portland, Oregon 97201-5380 P514 -191 ALUNLUS 0001392854 **River Plan/South Reach RETURN SERVICE REQUESTED** STEVE GREG 6650 SW MONGOMERY WAY PORTLAND OR 97020

*ͻͿϐͻϼͽϏͰͰͺͺϧͽϲ;ϏϪͰϞͺϸ*ϸϧϧ*ϳϸϲϸϧͰͺϸͰ;*ϯ;ϒ;ϒ;ϒϲϲϲϯϹͰͺϯϲͰϛϯϛϏϯϏϽϽϲϲϚϏϼϳϤ

River Plan/South Reach

Portland Planning and Sustainability Commission Hearing February 25, 2020 at 5:00 p.m.*

1900 SW 4th Avenue, Second Floor, Room 2500

*Please call 503-823-7700 one week before the hearing

Why am I receiving this notice?

You are receiving this notice because you have expressed interest in being notified of certain Bureau of Planning and Sustainability projects, you are on one of our advisory groups, or you are a member of a neighborhood or business association.

What is this project about?

This project is an update to the *Willamette Greenway Plan* (1987) for an area along the Willamette River generally south of the Ross Island Bridge to the Portland city limits and the Riverdale/Dunthorpe neighborhood of unincorporated Multnomah County. This 20-year plan includes a future vision, policies, objectives and recommendations, including: Comprehensive Plan policy and map amendments, Zoning Map and Zoning Code changes, and an action plan. The plan also contains Scenic Resources and Natural Resources protection plans to support plan direction.

How can I review this proposal?

The River Plan/South Reach Proposed Draft includes the following:

- Volume 1: Policies, Objectives and Recommendations
- Volume 2: Scenic Resources Protection Plan
- Volume 3: Natural Resources Protection Plan

These documents are available on the project website at <u>www.portland.gov/south-reach</u> Hard copies are available at our office at 1900 SW 4th Avenue, 7th Floor. Contact the bureau receptionist for a copy at 503-823-7700.

How can I comment on this proposal?

Testify at a Planning and Sustainability Commission hearing on February 25, 2020 at 5 p.m. at 1900 SW Fourth Avenue (SW 4th Avenue and Hall Street), Room 2500. Please call 503-823-7700 a week before the hearing for the specific scheduled time of this agenda item. Metered and pay parking is available in the vicinity. MAX, the Portland Streetcar and many buses serve this building; call Tri-Met at 503-238-7433 or go to their web site at <u>http://www.trimet.org</u> for routes and times.

Submit written testimony to the Planning and Sustainability Commission by Tuesday, February 25, 2020 at 5 p.m. Testimony must include your name and address.

Use the Map App:	Use U.S. Mail:
www.portland.gov/bps/riverplan/mapapp Click on the "Testify" button. Testifying in the Map App is as easy as sending an email.	Portland Planning and Sustainability Commission River Plan/South Reach Testimony 1900 SW 4th Avenue, Suite 7100 Portland, OR 97201

What happens next?

The Planning and Sustainability Commission will consider public comments on this proposal. Commissioners will then forward a recommendation to City Council for consideration and additional public review and comment.



Portland Planning and Sustainability Commission Hearing February 25, 2020 at 5:00 p.m.* 1900 SW 4th Avenue, Second Floor, Room 2500

*Please call 503-823-7700 one week before the hearing

Why am I receiving this notice?

You are receiving this notice because you have expressed interest in being notified of certain Bureau of Planning and Sustainability projects, you are on one of our advisory groups, or you are a member of a neighborhood or business association.

What is this project about?

This project is an update to the *Willamette Greenway Plan* (1987) for an area along the Willamette River generally south of the Ross Island Bridge to the Portland city limits and the Riverdale/Dunthorpe neighborhood of unincorporated Multnomah County. This 20-year plan includes a future vision, policies, objectives and recommendations, including: Comprehensive Plan policy and map amendments, Zoning Map and Zoning Code changes, and an action plan. The plane also contains Scenic Resources and Natural Resources protection plans to support plan direction.

How can I review this proposal?

The River Plan/South Reach Proposed Draft includes the following:

- Volume 1: Policies, Objectives and Recommendations
- Volume 2: Scenic Resources Protection Plan
- Volume 3: Natural Resources Protection Plan

These documents are available on the project website at <u>www.portland.gov/south-reach</u> Hard copies are available at our office at 1900 SW 4th Avenue, 7th Floor. Contact the bureau receptionist for a copy at 503-823-7700.

How can I comment on this proposal?

Testify at a Planning and Sustainability Commission hearing on February 25, 2020 at 5 p.m. at 1900 SW Fourth Avenue (SW 4th Avenue and Hall Street), Room 2500, Please call 503-823-7700 a week before the hearing for the specific scheduled time of this agenda item. Metered and pay parking is available in the vicinity. MAX, the Portland Streetcar and many buses serve this building; call Tri-Met at 503-238-7433 or go to their web site at http://www.trimet.org for routes and times.

Submit written testimony to the Planning and Sustainability Commission by Tuesday, February 25, 2020 at 5 p.m. Testimony must include your name and address.

Use the Map App:	Use U.S. Mail:
www.portland.gov/bps/riverplan/mapapp Click on the "Testify" button. Testifying in the Map App is as easy as sending an email.	Portland Planning and Sustainability Commission River Plan/South Reach Testimony 1900 SW 4th Avenue, Suite 7100 Portland, OR 97201

What happens next?

The Planning and Sustainability Commission will consider public comments on this proposal. Commissioners will then forward a recommendation to City Council for consideration and additional public review and comment.

Traducción o interpretación Chuyển Ngữ hoặc Phiến Dịch Письменный или устный перевод Traducere sau Interpretare 翻译或传译 Письмовий або усний переклад | 翻訳または通訳 | Turjumida ama Fasiraadda الترجمة النحريرية أو الشفهية ການແປພາສາ ຫຼື ການອະທິບາຍ 503-823-7700 www.portlandoregon.gov/bps/71701 Bureau of Planning and Sustainability www.portlandoregon.gov/bps Innovation. Collaboration. Practical Solutions. OSTAGE >> prevery normal City of Portland, Oregon **Bureau of Planning and Sustainability** 1900 SW 4th Avenue, Suite 7100 PLEASE ZP 97204 💲 P514 Portland, Oregon 97201-5380 1392854 JAN 13, 2020 Return to sender **River Plan/South Reach RETURN SERVICE REQUESTED** SHEILA FLEMING 1657 LYNNE DR not at this address no forwarding address FREELAND WA 98249 NIXIE 980 DE 1260 0001/22/20 RETURN TO SENDER TEMPTED - NOT XNOWN UNABLE TO FORWARD BC: 97201538075 *1695-00729-22-26 ANK. 9 KRANGFJA 99348 River Plan/South Reach Portland Planning and Sustainability Commission Hearing February 25, 2020 at 5:00 p.m.* 1900 SW 4th Avenue, Second Floor, Room 2500 *Please call 503-823-7700 one week before the hearing for the scheduled time of this agenda item.

Why am I receiving this notice?

You are receiving this notice because you have expressed interest in being notified of certain Bureau of Planning and Sustainability projects, you are on one of our advisory groups, or you are a member of a neighborhood or business association.

What is this project about?

This project is an update to the *Willamette Greenway Plan* (1987) for an area along the Willamette River generally south of the Ross Island Bridge to the Portland city limits and the Riverdale/Dunthorpe neighborhood of unincorporated Multnomah County. This 20-year plan includes a future vision, policies, objectives and recommendations, including: Comprehensive Plan policy and map amendments, Zoning Map and Zoning Code changes, and an action plan. The plan also contains Scenic Resources and Natural Resources protection plans to support plan direction.

How can I review this proposal?

The River Plan/South Reach Proposed Draft includes the following:

- Volume 1: Policies, Objectives and Recommendations
- Volume 2: Scenic Resources Protection Plan
- Volume 3: Natural Resources Protection Plan

These documents are available on the project website at <u>www.portland.gov/south-reach</u> Hard copies are available at our office at 1900 SW 4th Avenue, 7th Floor. Contact the bureau receptionist for a copy at 503-823-7700.

How can I comment on this proposal?

Testify at a Planning and Sustainability Commission hearing on February 25, 2020 at 5 p.m. at 1900 SW Fourth Avenue (SW 4th Avenue and Hall Street), Room 2500. Please call 503-823-7700 a week before the hearing for the specific scheduled time of this agenda item. Metered and pay parking is available in the vicinity. MAX, the Portland Streetcar and many buses serve this building; call Tri-Met at 503-238-7433 or go to their web site at <u>http://www.trimet.org</u> for routes and times.

Submit written testimony to the Planning and Sustainability Commission by Tuesday, February 25, 2020 at 5 p.m. Testimony must include your name and address.

Use the Map App:	Use U.S. Mail:
www.portland.gov/bps/riverplan/mapapp Click on the "Testify" button. Testifying in the Map App is as easy as sending an email.	Portland Planning and Sustainability Commission River Plan/South Reach Testimony 1900 SW 4th Avenue, Suite 7100 Portland, OR 97201

What happens next?

The Planning and Sustainability Commission will consider public comments on this proposal. Commissioners will then forward a recommendation to City Council for consideration and additional public review and comment.

	cción o interpretación الترجمة التحريرية أي الشقها	Chuyển Ngữ hoặc Phiên Dịch Письмовий або усний переклад 503-823-7700		Письменный или ус Turjumida ama F n.gov/bps/71701		iraducere sau Interpreta ນແປພາສາ ຫຼື ການຄະທີ	
www	<i>.</i> portlandoregon	i.gov/bps		Bureau of Plan Innovation. Collai	ning and Susta boration. Practical Sc	inability Autions.	
	City of Portland, O Bureau of Planning 1900 SW 4th Aven Portland, Oregon 9	g and Sustainability ue, Suite 7100		Presort Fryst Class Mail Combas Price		U.S. POSTAGE >> PI U.S. POSTAGE >> PI 21P 97204 \$ OK 02 1W 0001302854 JAN	90.38 ³ /
	River Plan/Sou	uth Reach					
	RETURN SERVIC	- 	PORTLAND MADD	AFAYETTE C' OR 97202-1 T 971 M RETURN EN 'ERIN TEMPOR RETURN	874 TO SENDE ARILY AWA TO SENDE 5 *292	19F0001/25 R Y S 9-05429-20 [[]][[]][]]	
	••• •••	, Pring			9.		
• •··•·•	· b- 0 · 0- 0 · b- 0 · 0 - 0 - 0 - 0		· · · · · · · · · · · · · · · · · · ·	· ·	·····		• ·•-•
			Plan/Sout				
\$ \$~\$·\$-\$-\$	*-* P-* *-*-*-*-*-*-*	inging nging ntrop ntrop ntrop (throp ging nging ng		╡┸╺╖┙╺┸╺╶┙╸╺╴╸ ╕╴╴╸ ╴ ╴ ╴ ╴ ╴ ╴ ╴ ╴ ╸ ╴ ╸ ╴ ╸ ╸ ╸ ╸	n (1999) (1999) (1999) (1999) (1999) (1999) (1999) (1999) (1999) (1999) (1999) (1999) (1999) (1999) (1999) (19	·p_4 4.4 ·4.4 1_4-4.4	• 4 *
		and Planning and February 2 1900 SW 4th Aven	25, 2020 at	5:00 p.m.*	¢	ng	

*Please call 503-823-7700 one week before the hearing

Why am I receiving this notice?

You are receiving this notice because you have expressed interest in being notified of certain Bureau of Planning and Sustainability projects, you are on one of our advisory groups, or you are a member of a neighborhood or business association.

What is this project about?

This project is an update to the *Willamette Greenway Plan* (1987) for an area along the Willamette River generally south of the Ross Island Bridge to the Portland city limits and the Riverdale/Dunthorpe neighborhood of unincorporated Multnomah County. This 20-year plan includes a future vision, policies, objectives and recommendations, including: Comprehensive Plan policy and map amendments, Zoning Map and Zoning Code changes, and an action plan. The plan also contains Scenic Resources and Natural Resources protection plans to support plan direction.

How can I review this proposal?

The River Plan/South Reach Proposed Draft includes the following:

• Volume 1: Policies, Objectives and Recommendations

n di se

- Volume 2: Scenic Resources Protection Plan
- Volume 3: Natural Resources Protection Plan

These documents are available on the project website at <u>www.portland.gov/south-reach</u> Hard copies are available at our office at 1900 SW 4th Avenue, 7th Floor. Contact the bureau receptionist for a copy at 503-823-7700.

How can I comment on this proposal?

Testify at a Planning and Sustainability Commission hearing on February 25, 2020 at 5 p.m. at 1900 SW Fourth Avenue (SW 4th Avenue and Hall Street), Room 2500. Please call 503-823-7700 a week before the hearing for the specific scheduled time of this agenda item. Metered and pay parking is available in the vicinity. MAX, the Portland Streetcar and many buses serve this building; call Tri-Met at 503-238-7433 or go to their web site at http://www.trimet.org for routes and times.

Submit written testimony to the Planning and Sustainability Commission by Tuesday, February 25, 2020 at 5 p.m. Testimony must include your name and address.

Use the Map App:	Use U.S. Mail:
www.portland.gov/bps/riverplan/mapapp Click on the "Testify" button. Testifying in the Map App is as easy as sending an email.	Portland Planning and Sustainability Commission River Plan/South Reach Testimony 1900 SW 4th Avenue, Suite 7100 Portland, OR 97201

What happens next?

The Planning and Sustainability Commission will consider public comments on this proposal. Commissioners will then forward a recommendation to City Council for consideration and additional public review and comment.



RETURN TO SENDER NOT DELIVERABLE AS ADDRESSED UNABLE TO FORWARD

River Plan/South Reach

电超高

119 长阳内内内的多量要要要要量量

er Rachard and Rachard

Portland Planning and Sustainability Commission Hearing

February 25, 2020 at 5:00 p.m.*

1900 SW 4th Avenue, Second Floor, Room 2500

*Please call 503-823-7700 one week before the hearing for the scheduled time of this agenda item.

and the provide states of the

Why am I receiving this notice?

You are receiving this notice because you have expressed interest in being notified of certain Bureau of Planning and Sustainability projects, you are on one of our advisory groups, or you are a member of a neighborhood or business association.

What is this project about?

This project is an update to the Willamette Greenway Plan (1987) for an area along the Willamette River generally south of the Ross Island Bridge to the Portland city limits and the Riverdale/Dunthorpe neighborhood of unincorporated Multhomah County. This 20-year plan includes a future vision, policies, objectives and recommendations, including: Comprehensive Plan policy and map amendments, Zoning Map and Zoning Code changes, and an action plan. The plan also contains Scenic Resources and Natural Resources protection plans to support plan direction.

How can I review this proposal?

The River Plan/South Reach Proposed Draft includes the following:

- Volume 1: Policies, Objectives and Recommendations
- Volume 2: Scenic Resources Protection Plan
- Volume 3: Natural Resources Protection Plan 8

These documents are available on the project website at www.portland.gov/south-reach Hard copies are available at our office at 1900 SW 4th Avenue, 7th Floor, Contact the bureau receptionist for a copy at 503-823-7700.

How can I comment on this proposal?

Testify at a Planning and Sustainability Commission hearing on February 25, 2020 at 5 p.m. at 1900 SW Fourth Avenue (SW 4th Avenue and Hall Street), Room 2500. Please call 503-823-7700 a week before the hearing for the specific scheduled time of this agenda item. Metered and pay parking is available in the vicinity. MAX, the Portland Streetcar and many buses serve this building; call Tri-Met at 503-238-7433 or go to their web site at http://www.trimet.org for routes and times.

Submit written testimony to the Planning and Sustainability Commission by Tuesday, February 25, 2020 at 5 p.m. Testimony must include your name and address.

Use the Map App:	Use U.S. Mail:
www.portland.gov/bps/riverplan/mapapp Click on the "Testify" button. Testifying in the Map App is as easy as sending an email.	Portland Planning and Sustainability Commission River Plan/South Reach Testimony 1900 SW 4th Avenue, Suite 7100 Portland, OR 97201

What happens next?

The Planning and Sustainability Commission will consider public comments on this proposal. Commissioners will then forward a recommendation to City Council for consideration and additional public review and comment.

For more information, contact Debbie Bischoff, Senior Planner, at the Bureau of Planning and Sustainability, 503-823-6946 or Debbie.Bischoff@portlandoregon.gov or visit the Bureau of Planning and Sustainability's website: www.portland.gov/south-reach y share in a difference we

	ucción o Interpretación الارجمة التحريرية أر الشفية	Chuyển Ngữ hoặc Phiên D Письмовий або усний перен 503-823-77	клад 翻訳書	^择 或传译 kたは通訳 rtlandoregon	Письменный или Turjumida an gov/bps/71701		1	u Interpretare ฏิ ภามอะเงิยาย	
www	w.portlandoregoi	1.gov/bps	(Bureau of Pla Innovation. Co	anning and Su Ilaboration, Practi	stainability cal Solutions.		·
						-	ì		
	City of Portland, C Bureau of Plannin 1900 SW 4th Aver Portland, Oregon	g and Sustainability iue, Suite 7100			Presont First Class Mail ComBaseFire			IAGE> PITNEY BOW 1000 100 1000 1	2000 1 1 1
	River Plan/So	uth Reach							
	RETURN SERVIC	CE REQUESTED	836		NAGEL RRY UNIT DR 97239	604			
				NTXTE NC	RETU	RN TO SE		82/22/20 5E0	and the second secon
	119	KRANNBJZ	6 4p \$53 ()7201538(975 * 3 miuliuliuliuli	.579-047 	97-18-20 Juluphpaj	
				÷				Agorto de La construcción A	
• ··a-• ··s-• ·	9-6-9-6-6-6-6-6-6-8-8-	ē-6-8-8 0−8 0−8 0−8 0−8 0−8-8-0-8	:- - 	•-* •-* •		a	= = = = = = = = = = = = = = = = = = =	· · · · · · · · · · · · · · · · · · ·	
• • • - • - • - •	9-8-9-9-5-8-8-9-5-8-8-9-	Rive	r Plan	/ <u>South</u>	Reach	4 8-8 8-8-0-8 8-9	···\$··\$\$ 9\$	• •-••••	
						() ()			
	Port	land Planning ar Februar			ity Comm 5:00 p.m		aring		
		1900 SW 4th Av			•	1 A	I		
	*Ple	ase call 503-823	3-7700	one we	eek befor	e the hea	ring		

Why am I receiving this notice?

You are receiving this notice because you have expressed interest in being notified of certain Bureau of Planning and Sustainability projects, you are on one of our advisory groups, or you are a member of a neighborhood or business association.

What is this project about?

This project is an update to the *Willamette Greenway Plan* (1987) for an area along the Willamette River generally south of the Ross Island Bridge to the Portland city limits and the Riverdale/Dunthorpe neighborhood of unincorporated Multnomah County. This 20-year plan includes a future vision, policies, objectives and recommendations, including: Comprehensive Plan policy and map amendments, Zoning Map and Zoning Code changes, and an action plan. The plan also contains Scenic Resources and Natural Resources protection plans to support plan direction.

How can I review this proposal?

The River Plan/South Reach Proposed Draft includes the following:

- Volume 1: Policies, Objectives and Recommendations
- Volume 2: Scenic Resources Protection Plan
- Volume 3: Natural Resources Protection Plan

These documents are available on the project website at <u>www.portland.gov/south-reach</u> Hard copies are available at our office at 1900 SW 4th Avenue, 7th Floor. Contact the bureau receptionist for a copy at 503-823-7700.

How can I comment on this proposal?

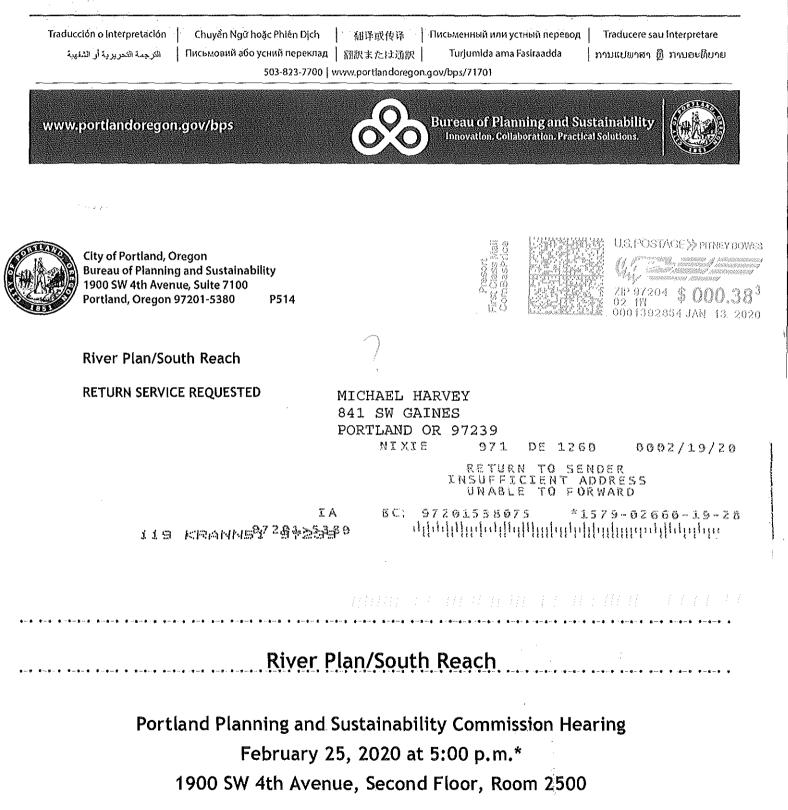
Testify at a Planning and Sustainability Commission hearing on February 25, 2020 at 5 p.m. at 1900 SW Fourth Avenue (SW 4th Avenue and Hall Street), Room 2500. Please call 503-823-7700 a week before the hearing for the specific scheduled time of this agenda item. Metered and pay parking is available in the vicinity. MAX, the Portland Streetcar and many buses serve this building; call Tri-Met at 503-238-7433 or go to their web site at <u>http://www.trimet.org</u> for routes and times.

Submit written testimony to the Planning and Sustainability Commission by Tuesday, February 25, 2020 at 5 p.m. Testimony must include your name and address.

Use the Map App:	Use U.S. Mail:
www.portland.gov/bps/riverplan/mapapp Click on the "Testify" button. Testifying in the Map App is as easy as sending an email.	Portland Planning and Sustainability Commission River Plan/South Reach Testimony 1900 SW 4th Avenue, Suite 7100 Portland, OR 97201

What happens next?

The Planning and Sustainability Commission will consider public comments on this proposal. Commissioners will then forward a recommendation to City Council for consideration and additional public review and comment.



*Please call 503-823-7700 one week before the hearing

Why am I receiving this notice?

You are receiving this notice because you have expressed interest in being notified of certain Bureau of Planning and Sustainability projects, you are on one of our advisory groups, or you are a member of a neighborhood or business association.

What is this project about?

This project is an update to the *Willamette Greenway Plan* (1987) for an area along the Willamette River generally south of the Ross Island Bridge to the Portland city limits and the Riverdale/Dunthorpe neighborhood of unincorporated Multnomah County. This 20-year plan includes a future vision, policies, objectives and recommendations, including: Comprehensive Plan policy and map amendments, Zoning Map and Zoning Code changes, and an action plan. The plan also contains Scenic Resources and Natural Resources protection plans to support plan direction.

How can I review this proposal?

The River Plan/South Reach Proposed Draft includes the following:

- Volume 1: Policies, Objectives and Recommendations
- Volume 2: Scenic Resources Protection Plan
- Volume 3: Natural Resources Protection Plan

These documents are available on the project website at <u>www.portland.gov/south-reach</u> Hard copies are available at our office at 1900 SW 4th Avenue, 7th Floor. Contact the bureau receptionist for a copy at 503-823-7700.

How can I comment on this proposal?

Testify at a Planning and Sustainability Commission hearing on February 25, 2020 at 5 p.m. at 1900 SW Fourth Avenue (SW 4th Avenue and Hall Street), Room 2500. Please call 503-823-7700 a week before the hearing for the specific scheduled time of this agenda item. Metered and pay parking is available in the vicinity. MAX, the Portland Streetcar and many buses serve this building; call Tri-Met at 503-238-7433 or go to their web site at <u>http://www.trimet.org</u> for routes and times.

Submit written testimony to the Planning and Sustainability Commission by Tuesday, February 25, 2020 at 5 p.m. Testimony must include your name and address.

Use the Map App:	Use U.S. Mail:
www.portland.gov/bps/riverplan/mapapp Click on the "Testify" button. Testifying in the Map App is as easy as sending an email.	Portland Planning and Sustainability Commission River Plan/South Reach Testimony 1900 SW 4th Avenue, Suite 7100 Portland, OR 97201

What happens next?

The Planning and Sustainability Commission will consider public comments on this proposal. Commissioners will then forward a recommendation to City Council for consideration and additional public review and comment.

Traducción o interpretación Chuyển Ngữ hoặc Phiến Dịch Письмовий або усний переклад Письмовий або усний переклад 503-823-7700		менный или ус furjumida ama f ps/71701		raducere sau Interpretare มแปพาสา ฏี ภามอะเดียาย	
www.portlandoregon.gov/bps	Bur	eau of Plan movation, Colla	ning and Sustai poration. Practical So	nability lutions,	
City of Portland, Oregon Bureau of Planning and Sustainability 1900 SW 4th Avenue, Suite 7100 Portland, Oregon 97201-5380 P514		Presont Picst Classe Mail Combass Price		U.S. POSTAGE >> PITNEY(U.S. POSTAGE >> PITNEY(U.S. POSTAGE >> PITNEY(2000 1392354 JAN 13.	38 ³
River Plan/South Reach	2				
RETURN SERVICE REQUESTED	JIM LUKE 841 SW GAINE PORTLAND OR NIXIE	97239 971 RETURI NSUFFI	DE 1260 N TO SENDI CIENT ADD E TO FORW	0002/19/20 ER RE55 ARD)
119 KRANNS ^{7 2} \$\$\$\$	* * * * * * *			9-02561-19-2 հովոհինիկիրը	8
	· []]] /]] /] /] /] *-***********	E - 1 - 1 - 1 - 1 - 1 - 1 - 1 - 1 - 1 -	· · · · · · · · · · · · · · · ·		
River F	Plan/South R	each		.90-9-0-9-0 9-0 0-0 0-0 0-0	
Portland Planning and February 2 1900 SW 4th Aven	25, 2020 at 5:0	00 p.m.*		ng	
*Please call 503-823-7	700 one week	before	the hearir	ng	

Why am I receiving this notice?

You are receiving this notice because you have expressed interest in being notified of certain Bureau of Planning and Sustainability projects, you are on one of our advisory groups, or you are a member of a neighborhood or business association.

What is this project about?

This project is an update to the *Willamette Greenway Plan* (1987) for an area along the Willamette River generally south of the Ross Island Bridge to the Portland city limits and the Riverdale/Dunthorpe neighborhood of unincorporated . Multnomah County. This 20-year plan includes a future vision, policies, objectives and recommendations, including: Comprehensive Plan policy and map amendments, Zoning Map and Zoning Code changes, and an action plan. The plan also contains Scenic Resources and Natural Resources protection plans to support plan direction.

How can I review this proposal?

The River Plan/South Reach Proposed Draft includes the following:

- Volume 1: Policies, Objectives and Recommendations
- Volume 2: Scenic Resources Protection Plan
- Volume 3: Natural Resources Protection Plan

These documents are available on the project website at <u>www.portland.gov/south-reach</u> Hard copies are available at our office at 1900 SW 4th Avenue, 7th Floor. Contact the bureau receptionist for a copy at 503-823-7700.

How can I comment on this proposal?

Testify at a Planning and Sustainability Commission hearing on February 25, 2020 at 5 p.m. at 1900 SW Fourth Avenue (SW 4th Avenue and Hall Street), Room 2500. Please call 503-823-7700 a week before the hearing for the specific scheduled time of this agenda item. Metered and pay parking is available in the vicinity. MAX, the Portland Streetcar and many buses serve this building; call Tri-Met at 503-238-7433 or go to their web site at <u>http://www.trimet.org</u> for routes and times.

Submit written testimony to the Planning and Sustainability Commission by Tuesday, February 25, 2020 at 5 p.m. Testimony must include your name and address.

Use the Map App:	Use U.S. Mail:
www.portland.gov/bps/riverplan/mapapp Click on the "Testify" button. Testifying in the Map App is as easy as sending an email.	Portland Planning and Sustainability Commission River Plan/South Reach Testimony 1900 SW 4th Avenue, Suite 7100 Portland, OR 97201

What happens next?

The Planning and Sustainability Commission will consider public comments on this proposal. Commissioners will then forward a recommendation to City Council for consideration and additional public review and comment.

	1 .		または通訳	юменный или ус Turjumida ama i /bps/71701	1	Traducere sau Inter ານແປພາສາ ຫຼື ການ	
www.por	rtlandoregon.gov/bp	s.			ning and Susta		
Bur 190	y of Portland, Oregon reau of Planning and Sust 00 SW 4th Avenue, Suite 7 rtland, Oregon 97201-538	100		Pressort First Class Mail ComBasPhice		U.S. POGIACE () 2019 97204 02 10 000 1302854	; 000.31
Riv	ver Plan/South Rea	ch					
RE	TURN SERVICE REQUE	732	ANGELINE S 25 N HUDS RTLAND OR NIXIE	ON ST AP	FE 1250	6602/	19/20
			NOT	RETUR DELIVER UNABL	N TO SEND ABLE AS # E TO FORW	VDDRESSEL	>
	oa krai	⊔тғ ичерү 2∯₱≥⋦⋧⋬ 0		20153807 Jph/14/14	5 * 157 yullllalqddl	9-02017- dul luq(
	€züünsa .	20 20 1	· · · · · · ·	.			
* 4-4*-*-*	aaaaaaaaaa	Diver Die					
\$ \$ \$ % ¥ ¥ Ø	\$-\$~\$~\$-\$~\$~\$~\$~\$~\$~\$~\$~\$~\$~\$~\$~	River Plar					• • • • •
	Portland P	lanning and Sus	tainability	Commis	sion Hear	ng	
	4000	February 25,		•	· • • • • • • • • • • • • • • • • • • •		
	1900 3	SW 4th Avenue,	second F	100 г, к ос	ภกะีรวกก		

Why am I receiving this notice?

You are receiving this notice because you have expressed interest in being notified of certain Bureau of Planning and Sustainability projects, you are on one of our advisory groups, or you are a member of a neighborhood or business association.

What is this project about?

This project is an update to the *Willamette Greenway Plan* (1987) for an area along the Willamette River generally south of the Ross Island Bridge to the Portland city limits and the Riverdale/Dunthorpe neighborhood of unincorporated Multnomah County. This 20-year plan includes a future vision, policies, objectives and recommendations, including: Comprehensive Plan policy and map amendments, Zoning Map and Zoning Code changes, and an action plan. The plan also contains Scenic Resources and Natural Resources protection plans to support plan direction.

How can I review this proposal?

The River Plan/South Reach Proposed Draft includes the following:

- Volume 1: Policies, Objectives and Recommendations
- Volume 2: Scenic Resources Protection Plan
- Volume 3: Natural Resources Protection Plan

These documents are available on the project website at <u>www.portland.gov/south-reach</u> Hard copies are available at our office at 1900 SW 4th Avenue, 7th Floor. Contact the bureau receptionist for a copy at 503-823-7700.

How can I comment on this proposal?

Testify at a Planning and Sustainability Commission hearing on February 25, 2020 at 5 p.m. at 1900 SW Fourth Avenue (SW 4th Avenue and Hall Street), Room 2500. Please call 503-823-7700 a week before the hearing for the specific scheduled time of this agenda item. Metered and pay parking is available in the vicinity. MAX, the Portland Streetcar and many buses serve this building; call Tri-Met at 503-238-7433 or go to their web site at http://www.trimet.org for routes and times.

Submit written testimony to the Planning and Sustainability Commission by Tuesday, February 25, 2020 at 5 p.m. Testimony must include your name and address.

Use the Map App:	Use U.S. Mail:
www.portland.gov/bps/riverplan/mapapp Click on the "Testify" button. Testifying in the Map App is as easy as sending an email.	Portland Planning and Sustainability Commission River Plan/South Reach Testimony 1900 SW 4th Avenue, Suite 7100 Portland, OR 97201

What happens next?

The Planning and Sustainability Commission will consider public comments on this proposal. Commissioners will then forward a recommendation to City Council for consideration and additional public review and comment.



1900 SW 4th Avenue, Second Floor, Room 2500

*Please call 503-823-7700 one week before the hearing for the scheduled time of this agenda item.

Why am I receiving this notice?

You are receiving this notice because you have expressed interest in being notified of certain Bureau of Planning and Sustainability projects, you are on one of our advisory groups, or you are a member of a neighborhood or business association.

What is this project about?

This project is an update to the *Willamette Greenway Plan* (1987) for an area along the Willamette River generally south of the Ross Island Bridge to the Portland city limits and the Riverdale/Dunthorpe neighborhood of unincorporated Multnomah County. This 20-year plan includes a future vision, policies, objectives and recommendations, including: Comprehensive Plan policy and map amendments, Zoning Map and Zoning Code changes, and an action plan. The plan also contains Scenic Resources and Natural Resources protection plans to support plan direction.

How can I review this proposal?

The River Plan/South Reach Proposed Draft includes the following:

- Volume 1: Policies, Objectives and Recommendations
- Volume 2: Scenic Resources Protection Plan
- Volume 3: Natural Resources Protection Plan

These documents are available on the project website at <u>www.portland.gov/south-reach</u> Hard copies are available at our office at 1900 SW 4th Avenue, 7th Floor. Contact the bureau receptionist for a copy at 503-823-7700.

How can I comment on this proposal?

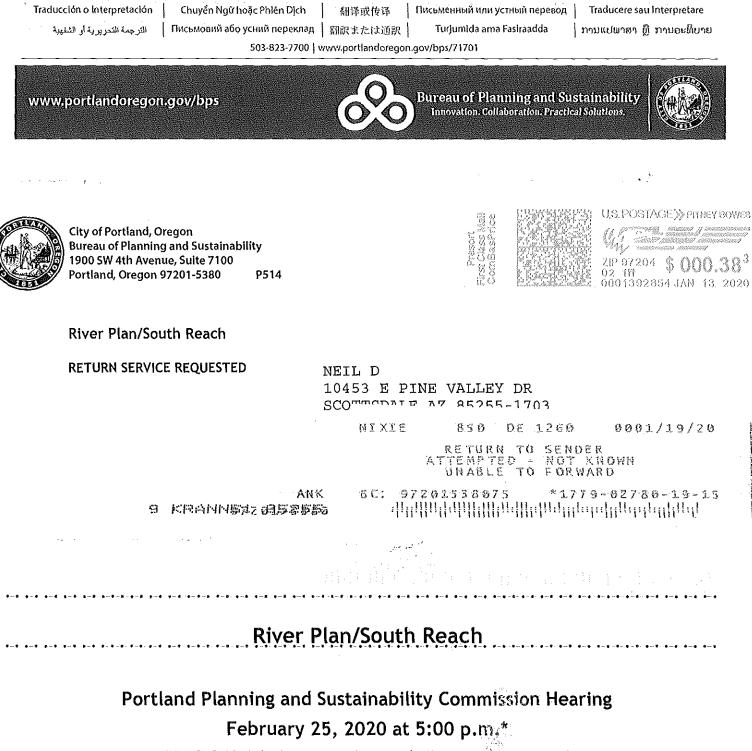
Testify at a Planning and Sustainability Commission hearing on February 25, 2020 at 5 p.m. at 1900 SW Fourth Avenue (SW 4th Avenue and Hall Street), Room 2500. Please call 503-823-7700 a week before the hearing for the specific scheduled time of this agenda item. Metered and pay parking is available in the vicinity. MAX, the Portland Streetcar and many buses serve this building; call Tri-Met at 503-238-7433 or go to their web site at http://www.trimet.org for routes and times.

Submit written testimony to the Planning and Sustainability Commission by Tuesday, February 25, 2020 at 5 p.m. Testimony must include your name and address.

Use the Map App:	Use U.S. Mail:
www.portland.gov/bps/riverplan/mapapp Click on the "Testify" button. Testifying in the Map App is as easy as sending an email.	Portland Planning and Sustainability Commission River Plan/South Reach Testimony 1900 SW 4th Avenue, Suite 7100 Portland, OR 97201

What happens next?

The Planning and Sustainability Commission will consider public comments on this proposal. Commissioners will then forward a recommendation to City Council for consideration and additional public review and comment.



1900 SW 4th Avenue, Second Floor, Room 2500

*Please call 503-823-7700 one week before the hearing

Why am I receiving this notice?

You are receiving this notice because you have expressed interest in being notified of certain Bureau of Planning and Sustainability projects, you are on one of our advisory groups, or you are a member of a neighborhood or business association.

What is this project about?

This project is an update to the *Willamette Greenway Plan* (1987) for an area along the Willamette River generally south of the Ross Island Bridge to the Portland city limits and the Riverdale/Dunthorpe neighborhood of unincorporated Multnomah County. This 20-year plan includes a future vision, policies, objectives and recommendations, including: Comprehensive Plan policy and map amendments, Zoning Map and Zoning Code changes, and an action plan. The plan also contains Scenic Resources and Natural Resources protection plans to support plan direction.

How can I review this proposal?

The River Plan/South Reach Proposed Draft includes the following:

- Volume 1: Policies, Objectives and Recommendations
- Volume 2: Scenic Resources Protection Plan
- Volume 3: Natural Resources Protection Plan

These documents are available on the project website at <u>www.portland.gov/south-reach</u> Hard copies are available at our office at 1900 SW 4th Avenue, 7th Floor. Contact the bureau receptionist for a copy at 503-823-7700.

How can I comment on this proposal?

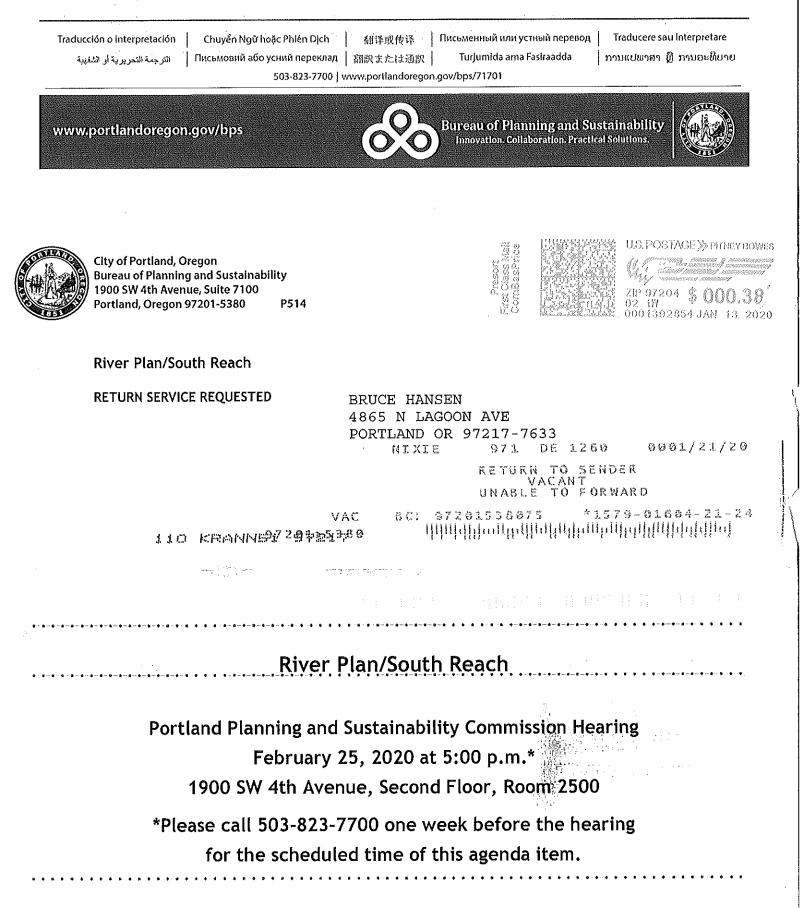
Testify at a Planning and Sustainability Commission hearing on February 25, 2020 at 5 p.m. at 1900 SW Fourth Avenue (SW 4th Avenue and Hall Street), Room 2500. Please call 503-823-7700 a week before the hearing for the specific scheduled time of this agenda item. Metered and pay parking is available in the vicinity. MAX, the Portland Streetcar and many buses serve this building; call Tri-Met at 503-238-7433 or go to their web site at http://www.trimet.org for routes and times.

Submit written testimony to the Planning and Sustainability Commission by Tuesday, February 25, 2020 at 5 p.m. Testimony must include your name and address.

Use the Map App:	Use U.S. Mail:
www.portland.gov/bps/riverplan/mapapp Click on the "Testify" button. Testifying in the Map App is as easy as sending an email.	Portland Planning and Sustainability Commission River Plan/South Reach Testimony 1900 SW 4th Avenue, Suite 7100 Portland, OR 97201

What happens next?

The Planning and Sustainability Commission will consider public comments on this proposal. Commissioners will then forward a recommendation to City Council for consideration and additional public review and comment.



Why am I receiving this notice?

You are receiving this notice because you have expressed interest in being notified of certain Bureau of Planning and Sustainability projects, you are on one of our advisory groups, or you are a member of a neighborhood or business association.

What is this project about?

This project is an update to the *Willamette Greenway Plan* (1987) for an area along the Willamette River generally south of the Ross Island Bridge to the Portland city limits and the Riverdale/Dunthorpe neighborhood of unincorporated Multnomah County. This 20-year plan includes a future vision, policies, objectives and recommendations, including: Comprehensive Plan policy and map amendments, Zoning Map and Zoning Code changes, and an action plan. The plan also contains Scenic Resources and Natural Resources protection plans to support plan direction.

How can I review this proposal?

The River Plan/South Reach Proposed Draft includes the following:

- Volume 1: Policies, Objectives and Recommendations
- Volume 2: Scenic Resources Protection Plan
- Volume 3: Natural Resources Protection Plan

These documents are available on the project website at <u>www.portland.gov/south-reach</u> Hard copies are available at our office at 1900 SW 4th Avenue, 7th Floor. Contact the bureau receptionist for a copy at 503-823-7700.

How can I comment on this proposal?

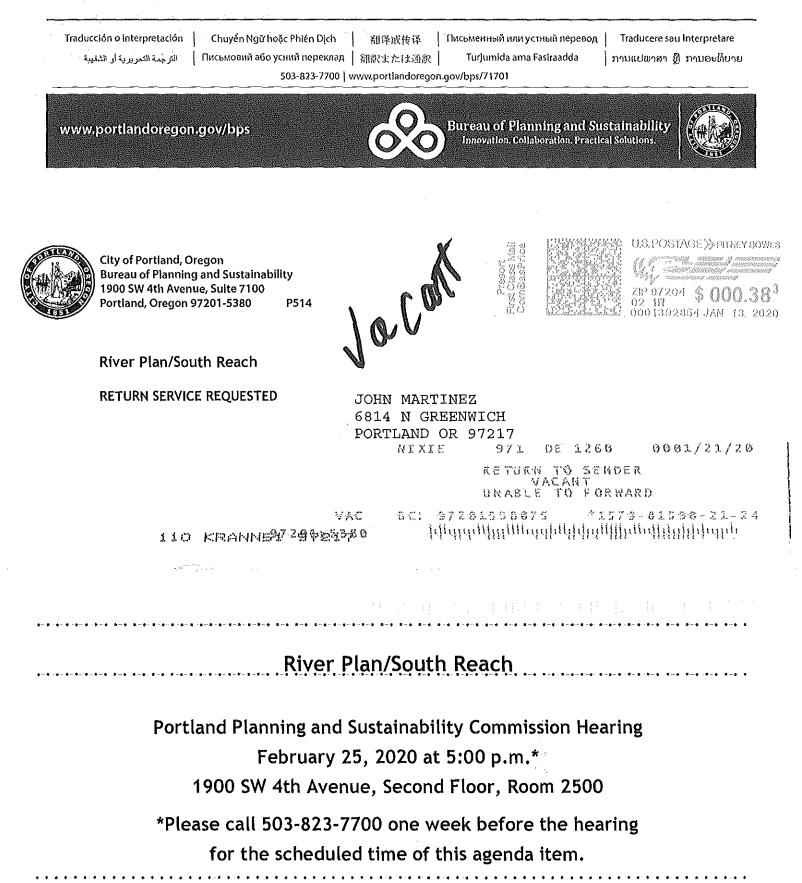
Testify at a Planning and Sustainability Commission hearing on February 25, 2020 at 5 p.m. at 1900 SW Fourth Avenue (SW 4th Avenue and Hall Street), Room 2500. Please call 503-823-7700 a week before the hearing for the specific scheduled time of this agenda item. Metered and pay parking is available in the vicinity. MAX, the Portland Streetcar and many buses serve this building; call Tri-Met at 503-238-7433 or go to their web site at http://www.trimet.org for routes and times.

Submit written testimony to the Planning and Sustainability Commission by Tuesday, February 25, 2020 at 5 p.m. Testimony must include your name and address.

Use the Map App:	Use U.S. Mail:
www.portland.gov/bps/riverplan/mapapp Click on the "Testify" button. Testifying in the Map App is as easy as sending an email.	Portland Planning and Sustainability Commission River Plan/South Reach Testimony 1900 SW 4th Avenue, Suite 7100 Portland, OR 97201

What happens next?

The Planning and Sustainability Commission will consider public comments on this proposal. Commissioners will then forward a recommendation to City Council for consideration and additional public review and comment.



Why am I receiving this notice?

You are receiving this notice because you have expressed interest in being notified of certain Bureau of Planning and Sustainability projects, you are on one of our advisory groups, or you are a member of a neighborhood or business association.

What is this project about?

This project is an update to the *Willamette Greenway Plan* (1987) for an area along the Willamette River generally south of the Ross Island Bridge to the Portland city limits and the Riverdale/Dunthorpe neighborhood of unincorporated Multnomah County. This 20-year plan includes a future vision, policies, objectives and recommendations, including: Comprehensive Plan policy and map amendments, Zoning Map and Zoning Code changes, and an action plan. The plan also contains Scenic Resources and Natural Resources protection plans to support plan direction.

How can I review this proposal?

The River Plan/South Reach Proposed Draft includes the following:

- Volume 1: Policies, Objectives and Recommendations
- Volume 2: Scenic Resources Protection Plan
- Volume 3: Natural Resources Protection Plan

These documents are available on the project website at <u>www.portland.gov/south-reach</u> Hard copies are available at our office at 1900 SW 4th Avenue, 7th Floor. Contact the bureau receptionist for a copy at 503-823-7700.

How can I comment on this proposal?

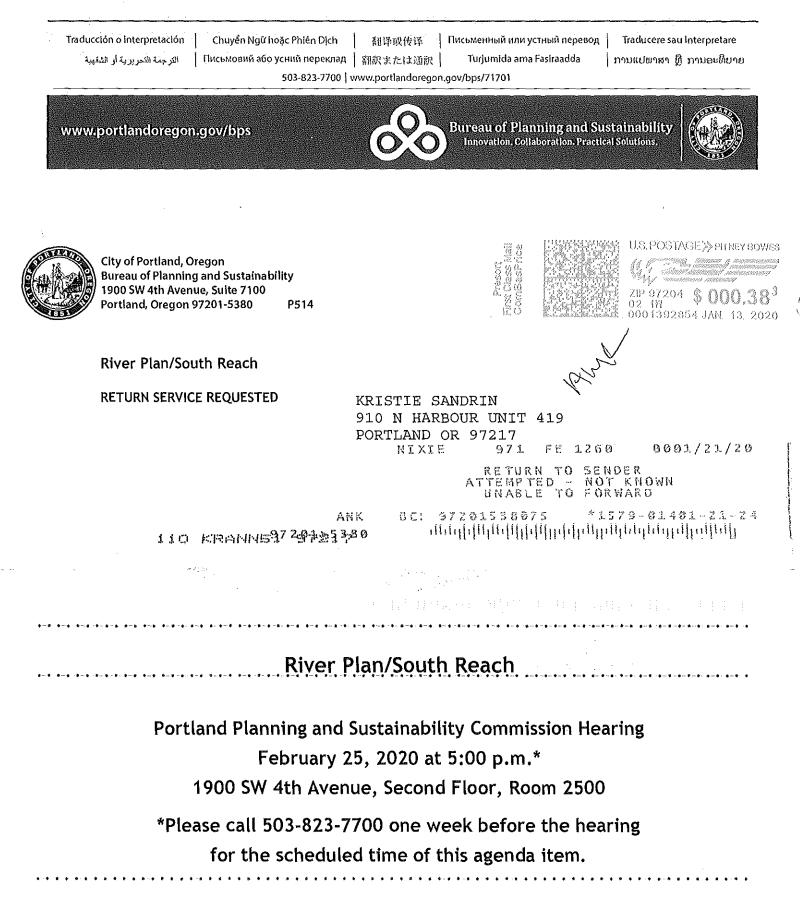
Testify at a Planning and Sustainability Commission hearing on February 25, 2020 at 5 p.m. at 1900 SW Fourth Avenue (SW 4th Avenue and Hall Street), Room 2500. Please call 503-823-7700 a week before the hearing for the specific scheduled time of this agenda item. Metered and pay parking is available in the vicinity. MAX, the Portland Streetcar and many buses serve this building; call Tri-Met at 503-238-7433 or go to their web site at http://www.trimet.org for routes and times.

Submit written testimony to the Planning and Sustainability Commission by Tuesday, February 25, 2020 at 5 p.m. Testimony must include your name and address.

Use the Map App:	Use U.S. Mail:
www.portland.gov/bps/riverplan/mapapp Click on the "Testify" button. Testifying in the Map App is as easy as sending an email.	Portland Planning and Sustainability Commission River Plan/South Reach Testimony 1900 SW 4th Avenue, Suite 7100 Portland, OR 97201

What happens next?

The Planning and Sustainability Commission will consider public comments on this proposal. Commissioners will then forward a recommendation to City Council for consideration and additional public review and comment.



Why am I receiving this notice?

You are receiving this notice because you have expressed interest in being notified of certain Bureau of Planning and Sustainability projects, you are on one of our advisory groups, or you are a member of a neighborhood or business association.

What is this project about?

This project is an update to the *Willamette Greenway Plan* (1987) for an area along the Willamette River generally south of the Ross Island Bridge to the Portland city limits and the Riverdale/Dunthorpe neighborhood of unincorporated Multnomah County. This 20-year plan includes a future vision, policies, objectives and recommendations, including: Comprehensive Plan policy and map amendments, Zoning Map and Zoning Code changes, and an action plan. The plan also contains Scenic Resources and Natural Resources protection plans to support plan direction.

How can I review this proposal?

The River Plan/South Reach Proposed Draft includes the following:

- Volume 1: Policies, Objectives and Recommendations
- Volume 2: Scenic Resources Protection Plan
- Volume 3: Natural Resources Protection Plan

These documents are available on the project website at <u>www.portland.gov/south-reach</u> Hard copies are available at our office at 1900 SW 4th Avenue, 7th Floor. Contact the bureau receptionist for a copy at 503-823-7700.

How can I comment on this proposal?

Testify at a Planning and Sustainability Commission hearing on February 25, 2020 at 5 p.m. at 1900 SW Fourth Avenue (SW 4th Avenue and Hall Street), Room 2500. Please call 503-823-7700 a week before the hearing for the specific scheduled time of this agenda item. Metered and pay parking is available in the vicinity. MAX, the Portland Streetcar and many buses serve this building; call Tri-Met at 503-238-7433 or go to their web site at <u>http://www.trimet.org</u> for routes and times.

Submit written testimony to the Planning and Sustainability Commission by Tuesday, February 25, 2020 at 5 p.m. Testimony must include your name and address.

Use the Map App:	Use U.S. Mail:
www.portland.gov/bps/riverplan/mapapp Click on the "Testify" button. Testifying in the Map App is as easy as sending an email.	Portland Planning and Sustainability Commission River Plan/South Reach Testimony 1900 SW 4th Avenue, Suite 7100 Portland, OR 97201

What happens next?

The Planning and Sustainability Commission will consider public comments on this proposal. Commissioners will then forward a recommendation to City Council for consideration and additional public review and comment.

Traducción o interpretación Chuyển Ngữ hoặc Phiến Dịch Письмовий або усний переклад الترجمة التحريرية ال الشئيية 503-823-7700		сьменный или уст Turjumida ama F //bps/71701		iraducere sau Interpretare ນແປພາສາ ຫຼື ການລະທີ່ບາຍ	
www.portlandoregon.gov/bps	В	ureau of Plann Innovation. Collab	ning and Sustai oration. Practical So	inability Jutions.	
City of Portland, Oregon Bureau of Planning and Sustainability 1900 SW 4th Avenue, Suite 7100 Portland, Oregon 97201-5380 P514		Presort First Classs Mail ComBass Price		U.S. POSTAGE >> PITNEY U.S. POSTAGE >> PITNEY 219 97204 \$ 000.4 02 1W 0001392354 JAN 13.	38 ³
River Plan/South Reach					
RETURN SERVICE REQUESTED	MIKE DEE 133 NW 6TH PORTLAND OR NIXIE	97209 971 RETURN DELIVER UNABLE	FE 1260 FE 1260 TO SEND ABLE AS A TO FORW	0001/21/20 ER SDRESSED	
u 194 - Krannsv 199 194 - Krannsv 199	JTE 82: 97	20155807	5 4157	9-00470-21-2 {\	4
			•••••••••••	·····	
River	Plan/South	Reach	·		
Portland Planning and February 1900 SW 4th Aver	25, 2020 at 5	:00 p.m.*		ng	
*Please call 503-823-	7700 one wee	ek before	the hearir	ng	

Why am I receiving this notice?

You are receiving this notice because you have expressed interest in being notified of certain Bureau of Planning and Sustainability projects, you are on one of our advisory groups, or you are a member of a neighborhood or business association.

What is this project about?

This project is an update to the *Willamette Greenway Plan* (1987) for an area along the Willamette River generally south of the Ross Island Bridge to the Portland city limits and the Riverdale/Dunthorpe neighborhood of unincorporated Multnomah County. This 20-year plan includes a future vision, policies, objectives and recommendations, including: Comprehensive Plan policy and map amendments, Zoning Map and Zoning Code changes, and an action plan. The plan also contains Scenic Resources and Natural Resources protection plans to support plan direction.

How can I review this proposal?

The River Plan/South Reach Proposed Draft includes the following:

- Volume 1: Policies, Objectives and Recommendations
- Volume 2: Scenic Resources Protection Plan
- Volume 3: Natural Resources Protection Plan

These documents are available on the project website at <u>www.portland.gov/south-reach</u> Hard copies are available at our office at 1900 SW 4th Avenue, 7th Floor. Contact the bureau receptionist for a copy at 503-823-7700.

How can I comment on this proposal?

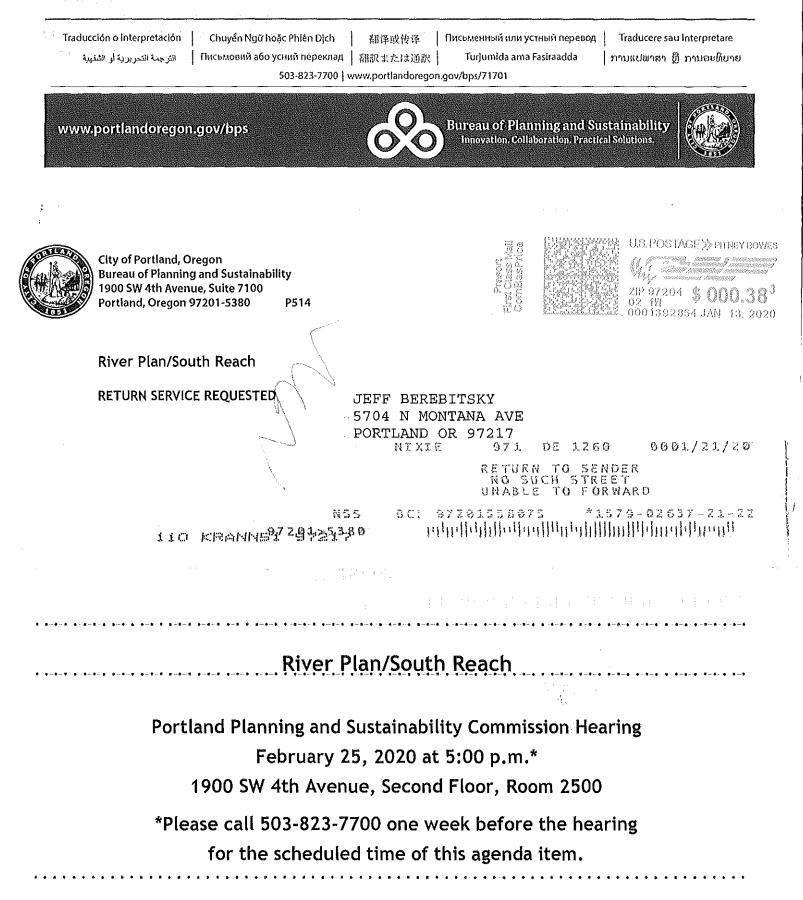
Testify at a Planning and Sustainability Commission hearing on February 25, 2020 at 5 p.m. at 1900 SW Fourth Avenue (SW 4th Avenue and Hall Street), Room 2500. Please call 503-823-7700 a week before the hearing for the specific scheduled time of this agenda item. Metered and pay parking is available in the vicinity. MAX, the Portland Streetcar and many buses serve this building; call Tri-Met at 503-238-7433 or go to their web site at http://www.trimet.org for routes and times.

Submit written testimony to the Planning and Sustainability Commission by Tuesday, February 25, 2020 at 5 p.m. Testimony must include your name and address.

Use the Map App:	Use U.S. Mail:
www.portland.gov/bps/riverplan/mapapp Click on the "Testify" button. Testifying in the Map App is as easy as sending an email.	Portland Planning and Sustainability Commission River Plan/South Reach Testimony 1900 SW 4th Avenue, Suite 7100 Portland, OR 97201

What happens next?

The Planning and Sustainability Commission will consider public comments on this proposal. Commissioners will then forward a recommendation to City Council for consideration and additional public review and comment.



Why am I receiving this notice?

You are receiving this notice because you have expressed interest in being notified of certain Bureau of Planning and Sustainability projects, you are on one of our advisory groups, or you are a member of a neighborhood or business association.

What is this project about?

This project is an update to the *Willamette Greenway Plan* (1987) for an area along the Willamette River generally south of the Ross Island Bridge to the Portland city limits and the Riverdale/Dunthorpe neighborhood of unincorporated Multnomah County. This 20-year plan includes a future vision, policies, objectives and recommendations, including: Comprehensive Plan policy and map amendments, Zoning Map and Zoning Code changes, and an action plan. The plan also contains Scenic Resources and Natural Resources protection plans to support plan direction.

How can I review this proposal?

The River Plan/South Reach Proposed Draft includes the following:

- Volume 1: Policies, Objectives and Recommendations
- Volume 2: Scenic Resources Protection Plan
- Volume 3: Natural Resources Protection Plan

These documents are available on the project website at <u>www.portland.gov/south-reach</u> Hard copies are available at our office at 1900 SW 4th Avenue, 7th Floor. Contact the bureau receptionist for a copy at 503-823-7700.

How can I comment on this proposal?

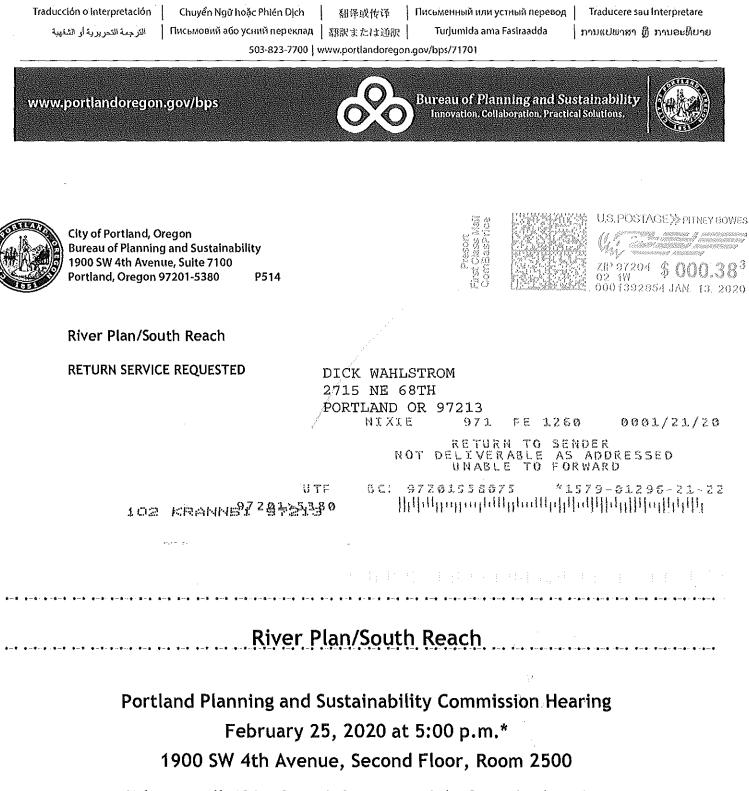
Testify at a Planning and Sustainability Commission hearing on February 25, 2020 at 5 p.m. at 1900 SW Fourth Avenue (SW 4th Avenue and Hall Street), Room 2500. Please call 503-823-7700 a week before the hearing for the specific scheduled time of this agenda item. Metered and pay parking is available in the vicinity. MAX, the Portland Streetcar and many buses serve this building; call Tri-Met at 503-238-7433 or go to their web site at <u>http://www.trimet.org</u> for routes and times.

Submit written testimony to the Planning and Sustainability Commission by Tuesday, February 25, 2020 at 5 p.m. Testimony must include your name and address.

Use the Map App:	Use U.S. Mail:
www.portland.gov/bps/riverplan/mapapp Click on the "Testify" button. Testifying in the Map App is as easy as sending an email.	Portland Planning and Sustainability Commission River Plan/South Reach Testimony 1900 SW 4th Avenue, Suite 7100 Portland, OR 97201

What happens next?

The Planning and Sustainability Commission will consider public comments on this proposal. Commissioners will then forward a recommendation to City Council for consideration and additional public review and comment.



*Please call 503-823-7700 one week before the hearing

Why am I receiving this notice?

You are receiving this notice because you have expressed interest in being notified of certain Bureau of Planning and Sustainability projects, you are on one of our advisory groups, or you are a member of a neighborhood or business association.

What is this project about?

This project is an update to the *Willamette Greenway Plan* (1987) for an area along the Willamette River generally south of the Ross Island Bridge to the Portland city limits and the Riverdale/Dunthorpe neighborhood of unincorporated Multnomah County. This 20-year plan includes a future vision, policies, objectives and recommendations, including: Comprehensive Plan policy and map amendments, Zoning Map and Zoning Code changes, and an action plan. The plan also contains Scenic Resources and Natural Resources protection plans to support plan direction.

How can I review this proposal?

The River Plan/South Reach Proposed Draft includes the following:

- Volume 1: Policies, Objectives and Recommendations
- Volume 2: Scenic Resources Protection Plan
- Volume 3: Natural Resources Protection Plan

These documents are available on the project website at <u>www.portland.gov/south-reach</u> Hard copies are available at our office at 1900 SW 4th Avenue, 7th Floor. Contact the bureau receptionist for a copy at 503-823-7700.

How can I comment on this proposal?

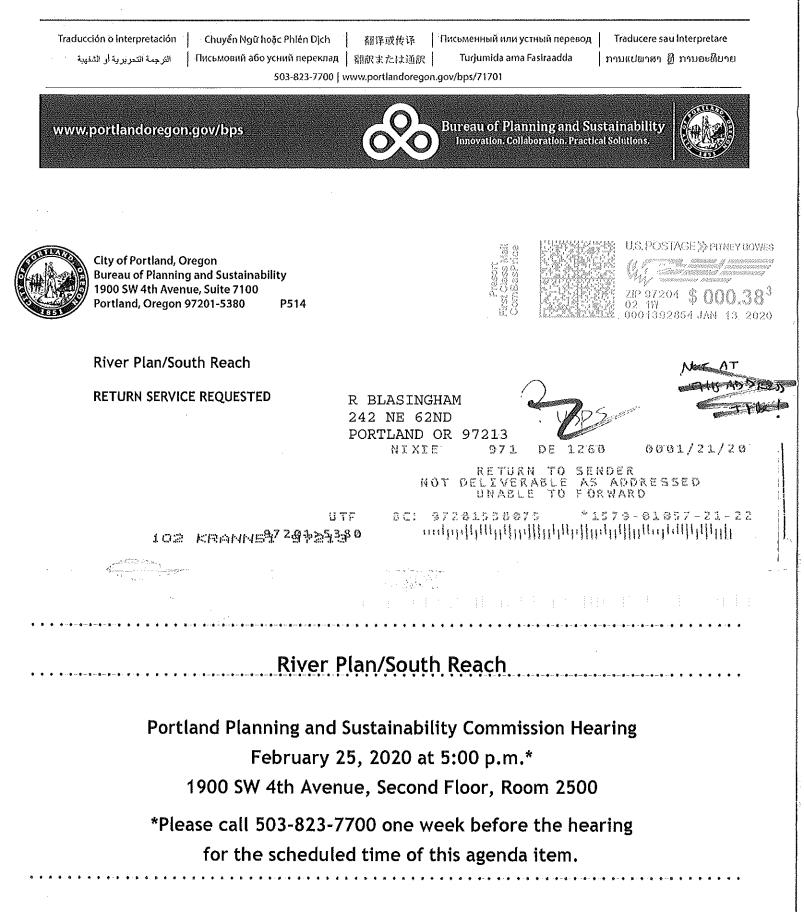
Testify at a Planning and Sustainability Commission hearing on February 25, 2020 at 5 p.m. at 1900 SW Fourth Avenue (SW 4th Avenue and Hall Street), Room 2500. Please call 503-823-7700 a week before the hearing for the specific scheduled time of this agenda item. Metered and pay parking is available in the vicinity. MAX, the Portland Streetcar and many buses serve this building; call Tri-Met at 503-238-7433 or go to their web site at <u>http://www.trimet.org</u> for routes and times.

Submit written testimony to the Planning and Sustainability Commission by Tuesday, February 25, 2020 at 5 p.m. Testimony must include your name and address.

Use the Map App:	Use U.S. Mail:
www.portland.gov/bps/riverplan/mapapp Click on the "Testify" button. Testifying in the Map App is as easy as sending an email.	Portland Planning and Sustainability Commission River Plan/South Reach Testimony 1900 SW 4th Avenue, Suite 7100 Portland, OR 97201

What happens next?

The Planning and Sustainability Commission will consider public comments on this proposal. Commissioners will then forward a recommendation to City Council for consideration and additional public review and comment.



Why am I receiving this notice?

You are receiving this notice because you have expressed interest in being notified of certain Bureau of Planning and Sustainability projects, you are on one of our advisory groups, or you are a member of a neighborhood or business association.

What is this project about?

This project is an update to the *Willamette Greenway Plan* (1987) for an area along the Willamette River generally south of the Ross Island Bridge to the Portland city limits and the Riverdale/Dunthorpe neighborhood of unincorporated Multnomah County. This 20-year plan includes a future vision, policies, objectives and recommendations, including: Comprehensive Plan policy and map amendments, Zoning Map and Zoning Code changes, and an action plan. The plan also contains Scenic Resources and Natural Resources protection plans to support plan direction.

How can I this proposal?

The River Plant south Reach Proposed Draft includes the following:

- Volume 1: Policies, Objectives and Recommendations
- Volume 2: Scenic Resources Protection Plan
- Volume 3: Natural Resources Protection Plan

These documents are available on the project website at <u>www.portland.gov/south-reach</u>. Hard copies are available at our office at 1900 SW 4th Avenue, 7th Floor. Contact the bureau receptionist for a copy at 503-823-7700.

How can I comment on this proposal?

Testify at a Planning and Sustainability Commission hearing on February 25, 2020 at 5 p.m. at 1900 SW Fourth Avenue (SW 4th Avenue and Hall Street), Room 2500. Please call 503-823-7700 a week before the hearing for the specific scheduled time of this agenda item. Metered and pay parking is available in the vicinity. MAX, the Portland Streetcar and many buses serve this building; call Tri-Met at 503-238-7433 or go to their web site at <u>http://www.trimet.org</u> for routes and times.

Submit written testimony to the Planning and Sustainability Commission by Tuesday, February 25, 2020 at 5 p.m. Testimony must include your name and address.

Use the Map App:	Use U.S. Mail:
www.portland.gov/bps/riverplan/mapapp Click on the "Testify" button. Testifying in the Map App is as easy as sending an email.	Portland Planning and Sustainability Commission River Plan/South Reach Testimony 1900 SW 4th Avenue, Suite 7100 Portland, OR 97201

What happens next?

The Planning and Sustainability Commission will consider public comments on this proposal. Commissioners will then forward a recommendation to City Council for consideration and additional public review and comment.

		5n o Interpretacl ترجمة التحريرية أو ال		-	hoặc Phién Dịci о усний перекл 503-823-770	ад 翻訳		R	сьменный ил Turjumida a /bps/71701				ere sau Int ມາສາ ຫຼີ ກາ	erpretare ານອະທິບາຍ	
	www.p	ortlandore	Jonig	jov/bps		(D B0	ireau of P Innovation. C	lannin Collabora	ng and Sus tilon: Practica	tainab ISolution	ility is.		
	2000) E	Lity of Portlan Bureau of Plan 1900 SW 4th A Portland, Oreg	ning a venue	nd Sustaina , Suite 7100	bility P514				Presson: First Classs Mail				97204 1W	E≫phiney \$ 000,; 1 JAN 13.	38 ³
	F	River Plan/	Sout	h Reach											
	F	RETURN SER	VICE	REQUESTE	D	110	4 SW	COLU OR	AKUMAR JMBIA 97201 971 871 ATTEM	L F JRN PTED	E 1260 TO 5EN - Not	DER KN() W N	/15/20	ł
		E	10 /	<ranne< th=""><th>97 29 4 2</th><th>ANK 53/80</th><th></th><th></th><th>UNAE 201535 11 1 1 1</th><th>\$75</th><th>το γοα ≠1: [[[] </th><th>579-8</th><th>02966</th><th>- 15 - Z </th><th>ī,</th></ranne<>	97 2 9 4 2	ANK 53/80			UNAE 201535 11 1 1 1	\$75	το γοα ≠1: [[[]	579-8	02966	- 15 - Z 	ī,
•-· • - • ·	** **-*	8-6-0-b-0-0-0-0		д ↑ ↓ ↓↓	0 B-*-6-9-9-*-	: •• ••-•	· • - • - • - • -	• •• •••	••••••		° 2.2 3 3 • •-•-• •-•-•	• • • • • •	····	· · B-· • · - • • - •	ž
\$- \$ \$	· 12 - 4 14	•- • - • • •		\$~F-\$~\$ \$~F.	River	Plan	/Sou	<u>th F</u>	<u>Reach</u>		·. ●· \$—\$-\$ & &- \$-1	- • •-• •	r - V - U - V - V -	• •-•-• •-•	
		Ро		F	ning an ebruary 4th Ave	25, 2	020 a	at 5:	00 p.n	n . *		ring			
		*P	leas	se call !	503-823	-7700	one	wee	k befoi	re th	ne hear	ing			

Why am I receiving this notice?

You are receiving this notice because you have expressed interest in being notified of certain Bureau of Planning and Sustainability projects, you are on one of our advisory groups, or you are a member of a neighborhood or business association.

What is this project about?

This project is an update to the *Willamette Greenway Plan* (1987) for an area along the Willamette River generally south of the Ross Island Bridge to the Portland city limits and the Riverdale/Dunthorpe neighborhood of unincorporated Multnomah County. This 20-year plan includes a future vision, policies, objectives and recommendations, including: Comprehensive Plan policy and map amendments, Zoning Map and Zoning Code changes, and an action plan. The plan also contains Scenic Resources and Natural Resources protection plans to support plan direction.

How can I review this proposal?

The River Plan/South Reach Proposed Draft includes the following:

- Volume 1: Policies, Objectives and Recommendations
- Volume 2: Scenic Resources Protection Plan
- Volume 3: Natural Resources Protection Plan

These documents are available on the project website at <u>www.portland.gov/south-reach</u> Hard copies are available at our office at 1900 SW 4th Avenue, 7th Floor. Contact the bureau receptionist for a copy at 503-823-7700.

How can I comment on this proposal?

Testify at a Planning and Sustainability Commission hearing on February 25, 2020 at 5 p.m. at 1900 SW Fourth Avenue (SW 4th Avenue and Hall Street), Room 2500. Please call 503-823-7700 a week before the hearing for the specific scheduled time of this agenda item. Metered and pay parking is available in the vicinity. MAX, the Portland Streetcar and many buses serve this building; call Tri-Met at 503-238-7433 or go to their web site at <u>http://www.trimet.org</u> for routes and times.

Submit written testimony to the Planning and Sustainability Commission by Tuesday, February 25, 2020 at 5 p.m. Testimony must include your name and address.

Use the Map App:	Use U.S. Mail:
www.portland.gov/bps/riverplan/mapapp Click on the "Testify" button. Testifying in the Map App is as easy as sending an email.	Portland Planning and Sustainability Commission River Plan/South Reach Testimony 1900 SW 4th Avenue, Suite 7100 Portland, OR 97201

What happens next?

The Planning and Sustainability Commission will consider public comments on this proposal. Commissioners will then forward a recommendation to City Council for consideration and additional public review and comment.

	cción o interpretación الترجمة التحريرية أو الثقهر	Chuyển Ngữ hoặ Письмовній або ус		翻译或传译 翻訳または通訳 w.portlandoregor	Письменный или ус Turjumida ama .gov/bps/71701		Traducere sau Interpr ามแปพาสา ฏิ ภามอเ	
www	Aportlandorego	n.gov/bps		8	Bureau of Plan Innovation, Colla	ning and Susta boration, Practical S		
	City of Portland, C Bureau of Plannin 1900 SW 4th Aver Portland, Oregon	g and Sustainabili iue, Suite 7100	ty P514		Presson Frest Class Mail Continues Prace		U.S. POSTAGE >> (// 21P 97204 \$ (02 1W 000 1392854 JA)00.38 ³
	River Plan/So	uth Reach						
	RETURN SERVIC		7 ⊛ F ⊛	PORTLAND DOYLI BC: 5 J	TH UNIT 21 OR 97209 T 971 RETURN 3 OHN 3 TEMPOR RETURN 7 2013 3 807	VFE 12608 TO SENDE ARILY AWA TO SENDE 5 433 AJUUNUNUNU		L 4 - 4 5 1111]
* * - * - * - *	F-9 F-5-F-9-F-8-8-8-	9 daux da 9-9-9-9-9-9-9-	River Pla	an/South	n Reach	9 - 9 - 9 - 9 - 9 - 4 - 9 - 8 - 1	9-8-9-9-8-8-8-8-8-8-8-8-	
Portland Planning and Sustainability Commission Hearing February 25, 2020 at 5:00 p.m.* 1900 SW 4th Avenue, Second Floor, Room 2500								
	*Please call 503-823-7700 one week before the hearing							

Why am I receiving this notice?

You are receiving this notice because you have expressed interest in being notified of certain Bureau of Planning and Sustainability projects, you are on one of our advisory groups, or you are a member of a neighborhood or business association.

What is this project about?

This project is an update to the *Willamette Greenway Plan* (1987) for an area along the Willamette River generally south of the Ross Island Bridge to the Portland city limits and the Riverdale/Dunthorpe neighborhood of unincorporated Multnomah County. This 20-year plan includes a future vision, policies, objectives and recommendations, including: Comprehensive Plan policy and map amendments, Zoning Map and Zoning Code changes, and an action plan. The plan also contains Scenic Resources and Natural Resources protection plans to support plan direction.

How can I review this proposal?

The River Plan/South Reach Proposed Draft includes the following:

- Volume 1: Policies, Objectives and Recommendations
- Volume 2: Scenic Resources Protection Plan
- Volume 3: Natural Resources Protection Plan

These documents are available on the project website at <u>www.portland.gov/south-reach</u>. Hard copies are available at our office at 1900 SW 4th Avenue, 7th Floor. Contact the bureau receptionist for a copy at 503-823-7700.

How can I comment on this proposal?

Testify at a Planning and Sustainability Commission hearing on February 25, 2020 at 5 p.m. at 1900 SW Fourth Avenue (SW 4th Avenue and Hall Street), Room 2500. Please call 503-823-7700 a week before the hearing for the specific scheduled time of this agenda item. Metered and pay parking is available in the vicinity. MAX, the Portland Streetcar and many buses serve this building; call Tri-Met at 503-238-7433 or go to their web site at <u>http://www.trimet.org</u> for routes and times.

Submit written testimony to the Planning and Sustainability Commission by Tuesday, February 25, 2020 at 5 p.m. Testimony must include your name and address.

Use the Map App:	Use U.S. Mail:
www.portland.gov/bps/riverplan/mapapp Click on the "Testify" button. Testifying in the Map App is as easy as sending an email.	Portland Planning and Sustainability Commission River Plan/South Reach Testimony 1900 SW 4th Avenue, Suite 7100 Portland, OR 97201

What happens next?

The Planning and Sustainability Commission will consider public comments on this proposal. Commissioners will then forward a recommendation to City Council for consideration and additional public review and comment.

Tr	raducción o interpretación / Chuyển Ngữ ho الثرجمة التحريرية أن الشقيبة Письмовий або у		Rまたは通訳	сьменный или ус Turjumida ama /bps/71701	1	Traducere sau Interpretare ານແປພາສາ ຫຼື ການຄະທິຍາຍ	<u></u>
w	ww.portlandoregon.gov/bps		B	ireau of Plan Innovation. Colla	ning and Susta boration. Practical So	inability solutions.	
	City of Portland, Oregon Bureau of Planning and Sustainabi 1900 SW 4th Avenue, Suite 7100 Portland, Oregon 97201-5380	lity P514		Presson First Clarss Mail Corntrass Price		U.8. POSTAGE >> PINEY U.9. POSTAGE >> PINEY	.38
	River Plan/South Reach						
	RETURN SERVICE REQUESTED	15:	LIAN GOBL 11 SW PAR RTLAND OR NIXIE	ĸ	FE 3260	0001/15/2	۵
				RETUR ATTEMPT UNABL	ED - NOT	KNOWN	
도 1 관 관 전 전 전 전 전 전 전 전 전	14198189491184 Bo KRANNS ⁹	анк 7291 <u>25</u> 3180	86: 97 Npu	28153887 Millin ppillp	5 *157 	'9-62979-15-2 K mm	1.2
		• • •				Al an	 7
6 •-• · • ·	· • · • · • · • · • · • · • · • · • · •	River Plar	۲ <u>/South</u> I	Reach	• • • • • • • • • • • • • • • • • • •	······································	•
	Portland Plann Fe		tainability 2020 at 5	/ Commis :00 p.m. [:]	sion Heari		
	*Diance cell 50			·	·		

*Please call 503-823-7700 one week before the hearing

Why am I receiving this notice?

You are receiving this notice because you have expressed interest in being notified of certain Bureau of Planning and Sustainability projects, you are on one of our advisory groups, or you are a member of a neighborhood or business association.

What is this project about?

This project is an update to the *Willamette Greenway Plan* (1987) for an area along the Willamette River generally south of the Ross Island Bridge to the Portland city limits and the Riverdale/Dunthorpe neighborhood of unincorporated Multnomah County. This 20-year plan includes a future vision, policies, objectives and recommendations, including: Comprehensive Plan policy and map amendments, Zoning Map and Zoning Code changes, and an action plan. The plan also contains Scenic Resources and Natural Resources protection plans to support plan direction.

How can I review this proposal?

The River Plan/South Reach Proposed Draft includes the following:

- Volume 1: Policies, Objectives and Recommendations
- Volume 2: Scenic Resources Protection Plan
- Volume 3: Natural Resources Protection Plan

These documents are available on the project website at <u>www.portland.gov/south-reach</u> Hard copies are available at our office at 1900 SW 4th Avenue, 7th Floor. Contact the bureau receptionist for a copy at 503-823-7700.

How can I comment on this proposal?

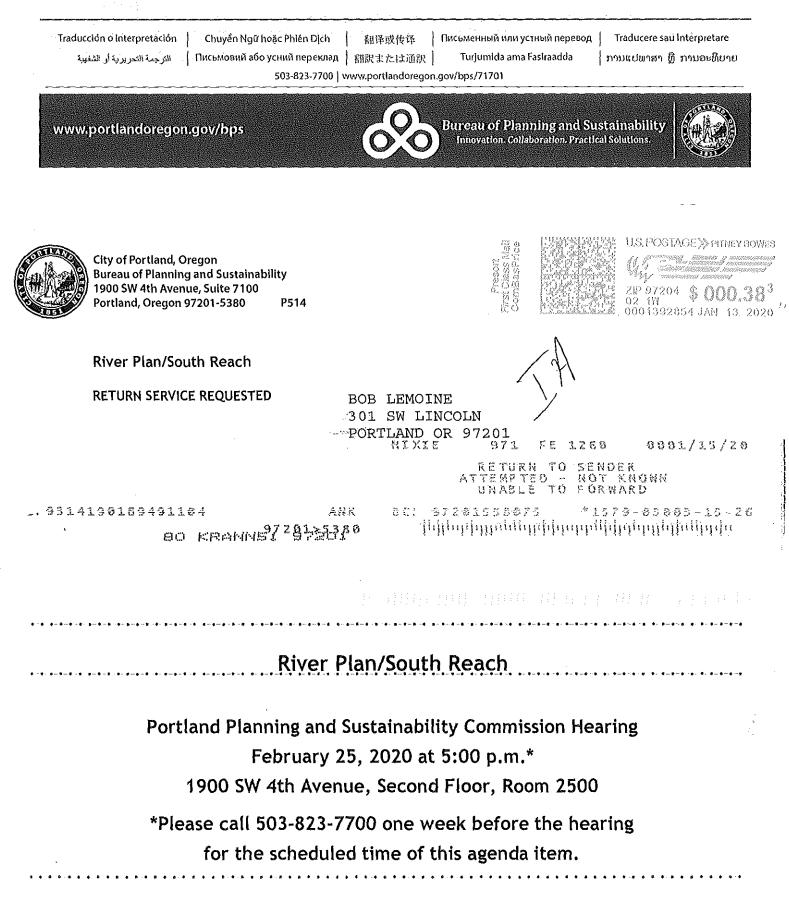
Testify at a Planning and Sustainability Commission hearing on February 25, 2020 at 5 p.m. at 1900 SW Fourth Avenue (SW 4th Avenue and Hall Street), Room 2500. Please call 503-823-7700 a week before the hearing for the specific scheduled time of this agenda item. Metered and pay parking is available in the vicinity. MAX, the Portland Streetcar and many buses serve this building; call Tri-Met at 503-238-7433 or go to their web site at <u>http://www.trimet.org</u> for routes and times.

Submit written testimony to the Planning and Sustainability Commission by Tuesday, February 25, 2020 at 5 p.m. Testimony must include your name and address.

Use the Map App:	Use U.S. Mail:
<u>www.portland.gov/bps/riverplan/mapapp</u> Click on the "Testify" button. Testifying in the Map App is as easy as sending an email.	Portland Planning and Sustainability Commission River Plan/South Reach Testimony 1900 SW 4th Avenue, Suite 7100 Portland, OR 97201

What happens next?

The Planning and Sustainability Commission will consider public comments on this proposal. Commissioners will then forward a recommendation to City Council for consideration and additional public review and comment.



Why am I receiving this notice?

You are receiving this notice because you have expressed interest in being notified of certain Bureau of Planning and Sustainability projects, you are on one of our advisory groups, or you are a member of a neighborhood or business association.

What is this project about?

This project is an update to the *Willamette Greenway Plan* (1987) for an area along the Willamette River generally south of the Ross Island Bridge to the Portland city limits and the Riverdale/Dunthorpe neighborhood of unincorporated Multnomah County. This 20-year plan includes a future vision, policies, objectives and recommendations, including: Comprehensive Plan policy and map amendments, Zoning Map and Zoning Code changes, and an action plan. The plan also contains Scenic Resources and Natural Resources protection plans to support plan direction.

How can I review this proposal?

The River Plan/South Reach Proposed Draft includes the following:

- Volume 1: Policies, Objectives and Recommendations
- Volume 2: Scenic Resources Protection Plan
- Volume 3: Natural Resources Protection Plan

These documents are available on the project website at <u>www.portland.gov/south-reach</u> Hard copies are available at our office at 1900 SW 4th Avenue, 7th Floor. Contact the bureau receptionist for a copy at 503-823-7700.

How can I comment on this proposal?

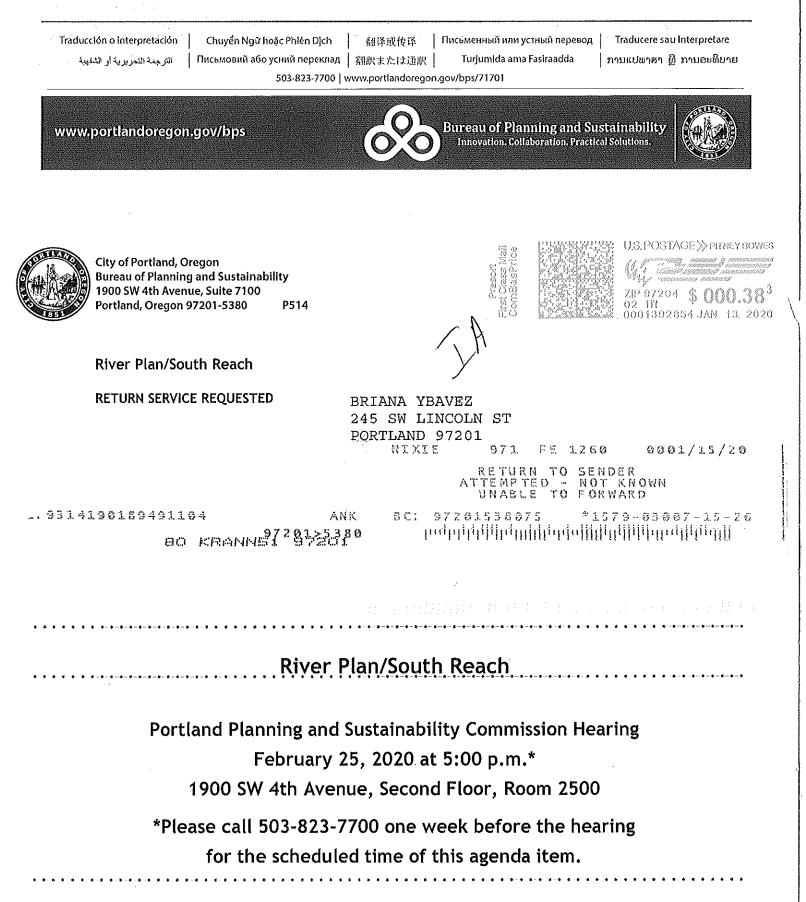
Testify at a Planning and Sustainability Commission hearing on February 25, 2020 at 5 p.m. at 1900 SW Fourth Avenue (SW 4th Avenue and Hall Street), Room 2500. Please call 503-823-7700 a week before the hearing for the specific scheduled time of this agenda item. Metered and pay parking is available in the vicinity. MAX, the Portland Streetcar and many buses serve this building; call Tri-Met at 503-238-7433 or go to their web site at <u>http://www.trimet.org</u> for routes and times.

Submit written testimony to the Planning and Sustainability Commission by Tuesday, February 25, 2020 at 5 p.m. Testimony must include your name and address.

Use the Map App:	Use U.S. Mail:
www.portland.gov/bps/riverplan/mapapp Click on the "Testify" button. Testifying in the Map App is as easy as sending an email.	Portland Planning and Sustainability Commission River Plan/South Reach Testimony 1900 SW 4th Avenue, Suite 7100 Portland, OR 97201

What happens next?

The Planning and Sustainability Commission will consider public comments on this proposal. Commissioners will then forward a recommendation to City Council for consideration and additional public review and comment.



Why am I receiving this notice?

You are receiving this notice because you have expressed interest in being notified of certain Bureau of Planning and Sustainability projects, you are on one of our advisory groups, or you are a member of a neighborhood or business association.

What is this project about?

This project is an update to the *Willamette Greenway Plan* (1987) for an area along the Willamette River generally south of the Ross Island Bridge to the Portland city limits and the Riverdale/Dunthorpe neighborhood of unincorporated Multnomah County. This 20-year plan includes a future vision, policies, objectives and recommendations, including: Comprehensive Plan policy and map amendments, Zoning Map and Zoning Code changes, and an action plan. The plan also contains Scenic Resources and Natural Resources protection plans to support plan direction.

How can I review this proposal?

The River Plan/South Reach Proposed Draft includes the following:

- Volume 1: Policies, Objectives and Recommendations.
- Volume 2: Scenic Resources Protection Plan
- Volume 3: Natural Resources Protection Plan

These documents are available on the project website at <u>www.portland.gov/south-reach</u> Hard copies are available at our office at 1900 SW 4th Avenue, 7th Floor. Contact the bureau receptionist for a copy at 503-823-7700.

How can I comment on this proposal?

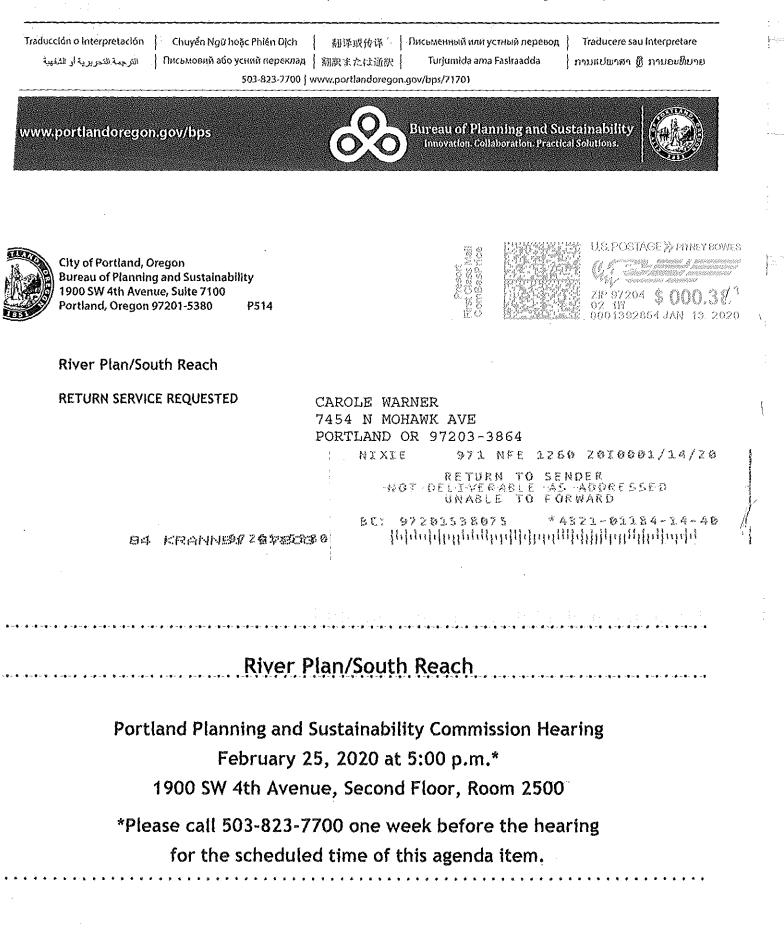
Testify at a Planning and Sustainability Commission hearing on February 25, 2020 at 5 p.m. at 1900 SW Fourth Avenue (SW 4th Avenue and Hall Street), Room 2500. Please call 503-823-7700 a week before the hearing for the specific scheduled time of this agenda item. Metered and pay parking is available in the vicinity. MAX, the Portland Streetcar and many buses serve this building; call Tri-Met at 503-238-7433 or go to their web site at http://www.trimet.org for routes and times.

Submit written testimony to the Planning and Sustainability Commission by Tuesday, February 25, 2020 at 5 p.m. Testimony must include your name and address.

Use the Map App:	Use U.S. Mail:
<u>www.portland.gov/bps/riverplan/mapapp</u> Click on the "Testify" button. Testifying in the Map App is as easy as sending an email.	Portland Planning and Sustainability Commission River Plan/South Reach Testimony 1900 SW 4th Avenue, Suite 7100 Portland, OR 97201

What happens next?

The Planning and Sustainability Commission will consider public comments on this proposal. Commissioners will then forward a recommendation to City Council for consideration and additional public review and comment.



Why am I receiving this notice?

You are receiving this notice because you have expressed interest in being notified of certain Bureau of Planning and Sustainability projects, you are on one of our advisory groups, or you are a member of a neighborhood or business association.

What is this project about?

This project is an update to the *Willamette Greenway Plan* (1987) for an area along the Willamette River generally south of the Ross Island Bridge to the Portland city limits and the Riverdale/Dunthorpe neighborhood of unincorporated Multnomah County. This 20-year plan includes a future vision, policies, objectives and recommendations, including: Comprehensive Plan policy and map amendments, Zoning Map and Zoning Code changes, and an action plan. The plan also contains Scenic Resources and Natural Resources protection plans to support plan direction.

How can I review this proposal?

The River Plan/South Reach Proposed Draft includes the following:

- Volume 1: Policies, Objectives and Recommendations
- Volume 2: Scenic Resources Protection Plan
- Volume 3: Natural Resources Protection Plan

These documents are available on the project website at <u>www.portland.gov/south-reach</u> Hard copies are available at our office at 1900 SW 4th Avenue, 7th Floor. Contact the bureau receptionist for a copy at 503-823-7700.

How can I comment on this proposal?

Testify at a Planning and Sustainability Commission hearing on February 25, 2020 at 5 p.m. at 1900 SW Fourth Avenue (SW 4th Avenue and Hall Street), Room 2500. Please call 503-823-7700 a week before the hearing for the specific scheduled time of this agenda item. Metered and pay parking is available in the vicinity. MAX, the Portland Streetcar and many buses serve this building; call Tri-Met at 503-238-7433 or go to their web site at <u>http://www.trimet.org</u> for routes and times.

Submit written testimony to the Planning and Sustainability Commission by Tuesday, February 25, 2020 at 5 p.m. Testimony must include your name and address.

Use the Map App:	Use U.S. Mail:
www.portland.gov/bps/riverplan/mapapp Click on the "Testify" button. Testifying in the Map App is as easy as sending an email.	Portland Planning and Sustainability Commission River Plan/South Reach Testimony 1900 SW 4th Avenue, Suite 7100 Portland, OR 97201

What happens next?

The Planning and Sustainability Commission will consider public comments on this proposal. Commissioners will then forward a recommendation to City Council for consideration and additional public review and comment.