

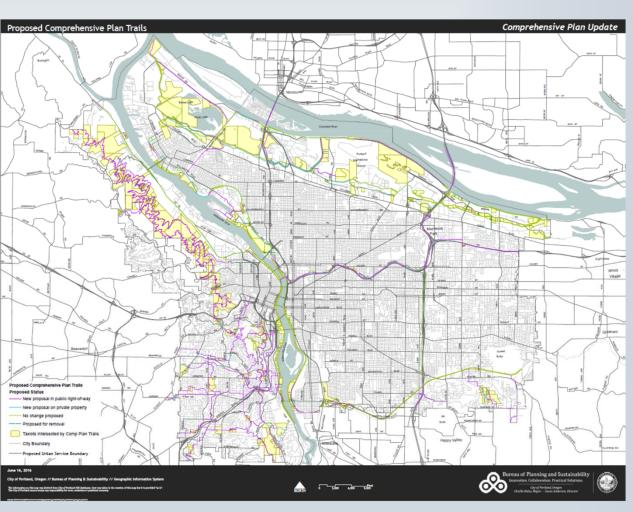
Miscellaneous Zoning Code Major Public Trails

August 23, 2016



Purpose of Miscellaneous Zoning Project Major Public Trail Proposal

Reconcile the zoning map trail designation with the adopted 2035 Comprehensive Plan Major Public Trails map (Figure 8.2)





Background

The adopted 2035 Comp Plan Major Public Trail map was based on the following principles:

- Add newly adopted regional trail alignments
- 2. Remove outdated alignments
- Align the trail designation with a preferred trail alignment or a built trail
- 4. Add significant connections in SW Portland based on the SW Urban Trails Network

Examples



1. Sullivan's Gulch Trail (2013)



2. Springwater Corridor



3. Columbia Slough Trail

What is in front of you today

- Miscellaneous Zoning Amendments proposed draft
- August 18, 2016 memo from staff with 2 spreadsheets
- Major Public Trails map with amendments that match staff recommendations contained in the 2 spreadsheets

Response to 40-Mile Loop Testimony

Staff generally agree to keep or add a trail alignment when:

- the request is on land in public ownership or in a public right-of-way, AND
- the alignment corresponds to a segment of a Metro Regional Trail, or a City of Portland planned or built trail

Examples: Marquam and Forest parks, St. Johns, Hawthorne and Tilikum Crossing bridges, various public rights-of-way.

Response to 40-Mile Loop Testimony

Staff generally did not agree to keep an existing alignment or adding a new alignment when:

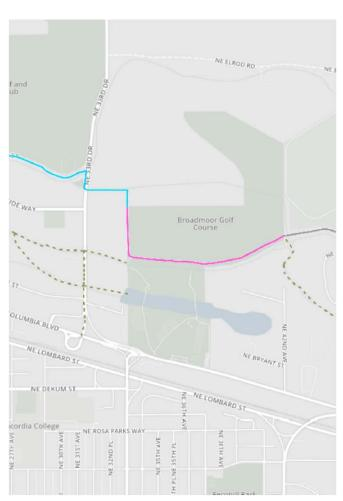
- recent trail planning or trail building efforts have identified a preferred alignment
- no trail planning effort has occurred
- the alignment is not in the City of Portland, except for the Springwater Corridor.

Examples: locations along the Columbia Slough, the Willamette Shoreline Trolley alignment

Response to Property Owner **Testimony**

Broadmoor

Original proposal



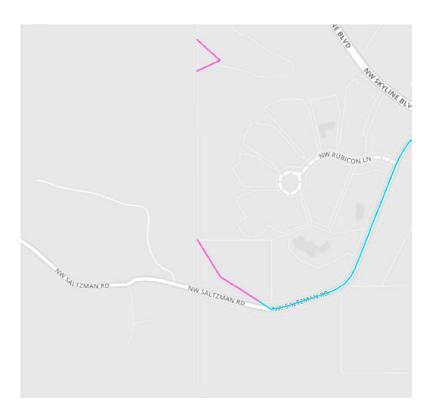
Staff recommendation



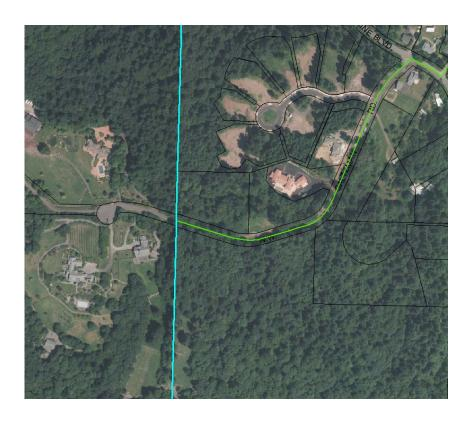


Saltzman Road

Original proposal

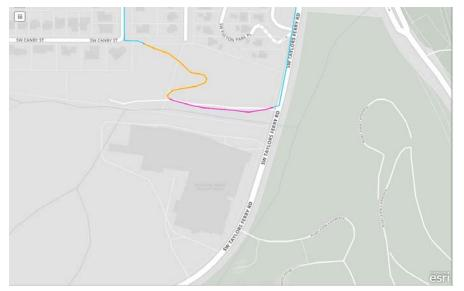


Staff recommendation



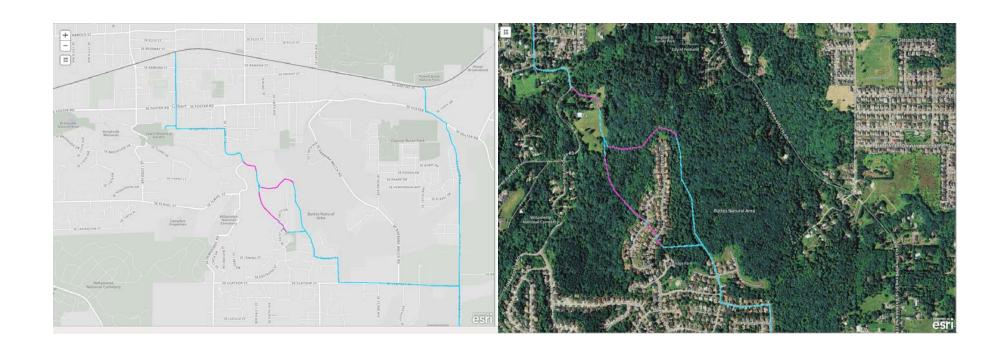
Riverview Abbey

Staff recommendation

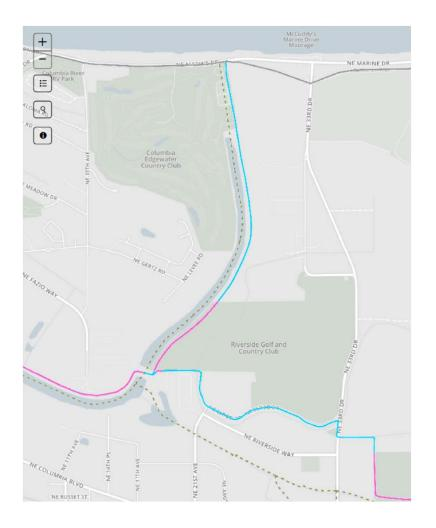




Eastwood Park



Peninsula Canal





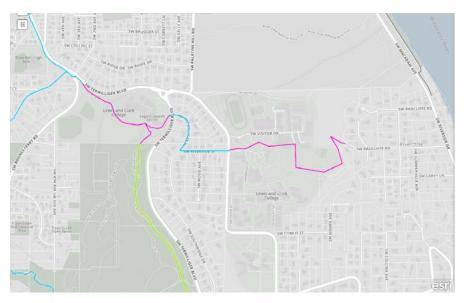


Columbia Steel Casting





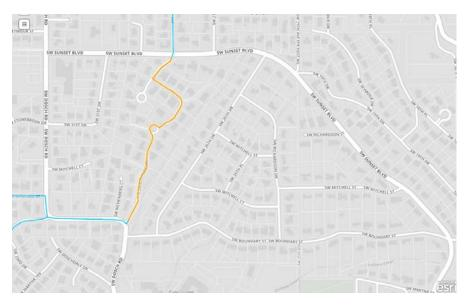
Lewis and Clark







SW Dosch Park Lane



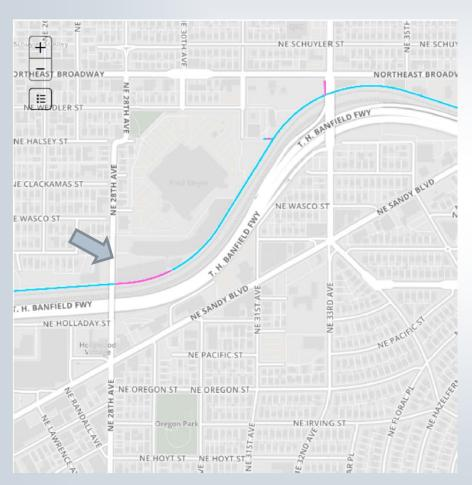


Rich's/Angel Property





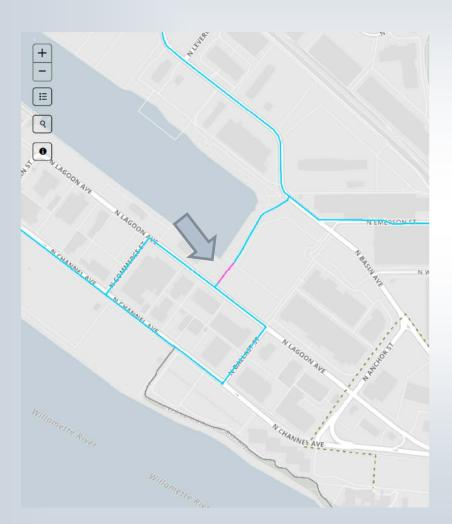
Weston Property

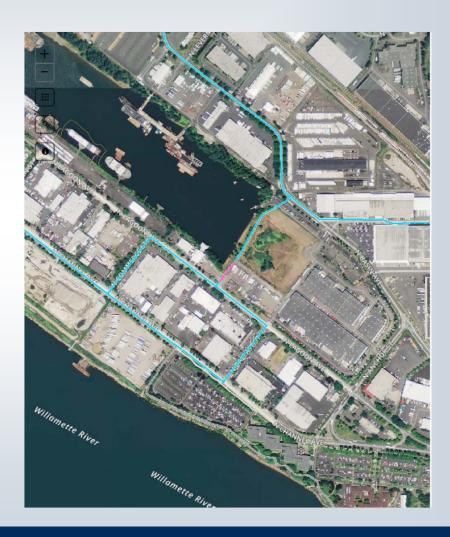






N. Lagoon Ave







Questions and Comments?