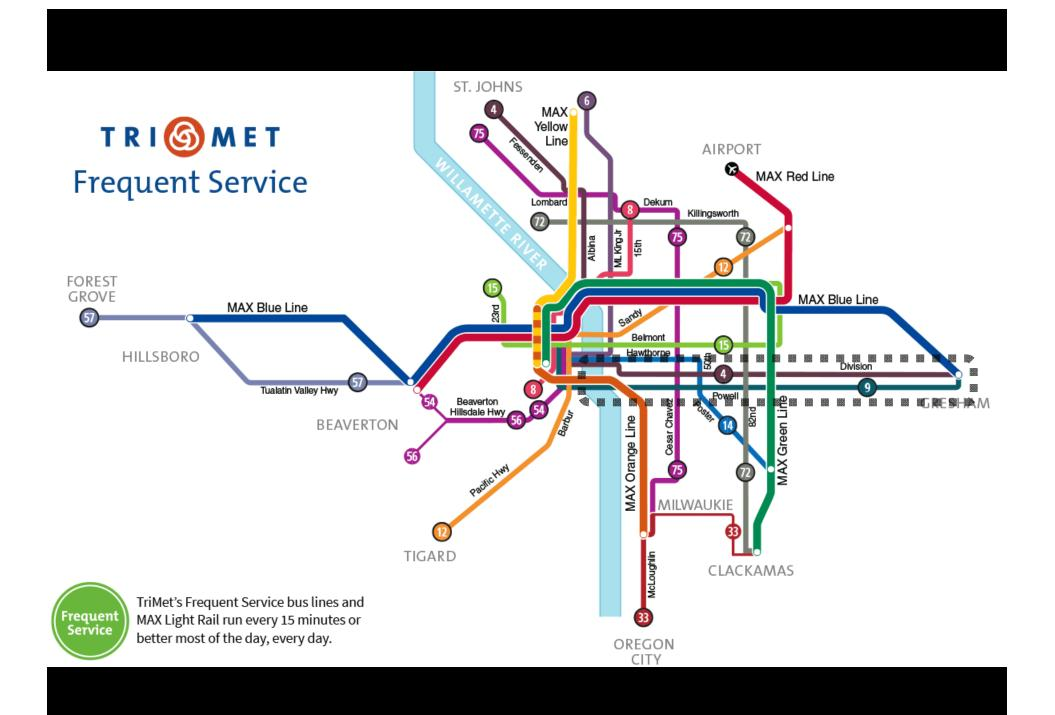
# Powell-Division Transit and Development Project Portland Local Action Plan

January 12, 2016



# **Connecting Communities to** Education, Healthcare and Jobs



### Neighborhood Nodes 🐈

- SE Transportation Hub: Connects light rail, streetcar loop. ous lines, regional trail, OMSI, and PCC.
- SE 82nd: With an expanding PCC campus and zoned for sive multi-use development, this area is the site of a Portland Development Commission (PDC) Neighborhood Prosperity Initiative (NPI) Urban Renewal Plan to foster conomic opportunity and neighborhood vitality.
- SE 122nd: A Major Transit Priority Street and a major city raffic street, 122nd is targeted for pedestrian and other streetscape improvements to serve the adjoining residential neighborhoods and commercial areas, and is also the site of a PDC NPI.
- SE 182nd: With its close proximity to Gresham's Downto and the Rockwood Neighborhood, this is one of 10 key regional focus areas for TriMet's pedestrian Network



ortland Community College Southeast Center serves about 10,000 students annually and just egan a \$34million expansion. When completed, the ampus will accommodate 18,000 students annually



As the civic, cultural, and commercial hub of Oregon's 4th largest city, historic downtown Gresham is a gateway to Mt. Hood tourism





Mount Hood Community College is planning for major capital improvements as it approaches its





As the state's only health and reasearch university and Portland's largest employer, OHSU has 13,500 mployees and an annual budget of \$1.4 billion.

### Innovation Quadrant &





Portland's Innovation Quadrant enhances the connections and collaboration between higher-education institutions, workforce development providers and private sector partners that are currently located in four districts in the Central City.

#### East Portland 🚏 🕹 🧬





With the recently completed East Portland in Motion Plan, the city has committeed \$8 million in improvement to walking, biking, and access to transit. including projects on owell and Division.

#### Jobs 😅

#### Major employers include:

Oregon Health & Science University: 13,500 employees

TriMet: 2,600 employees

Fred Meyer HQ: 2,000 employees

Advanced Business Technologies: 500 employees

Mt. Hood Community College: 750 employees


#### **Quick Facts**

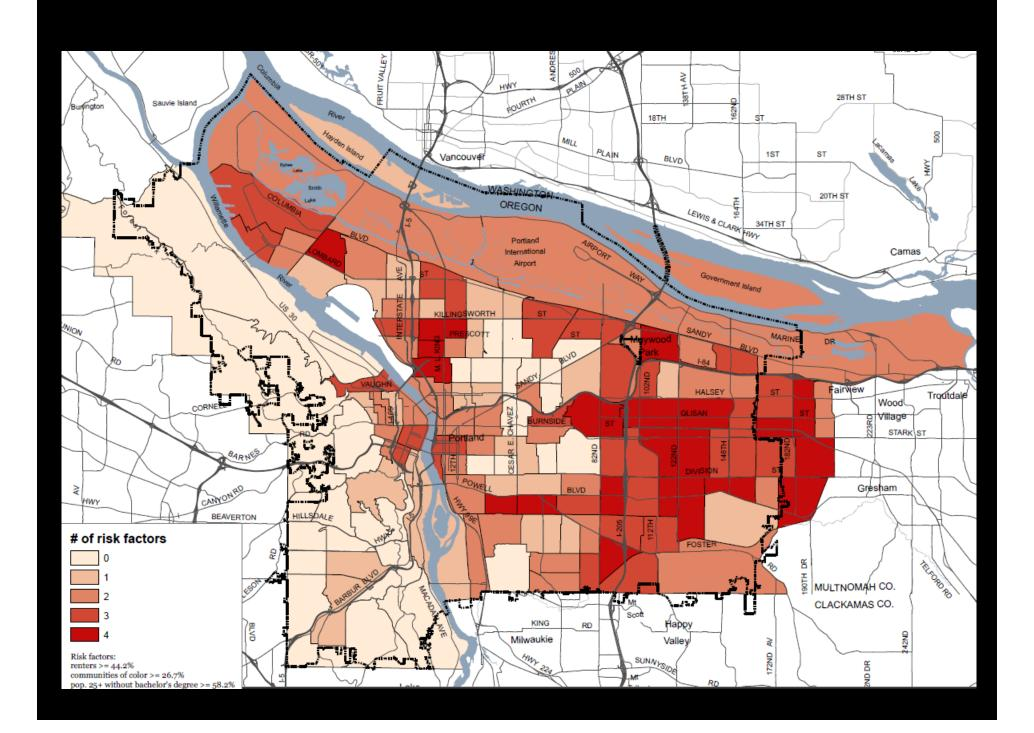
More than 8 high schools in the study area, including David Douglas and Reynolds, the two largest in the state of Oregon.

Three major hospitals in the study area (Legacy Mt. Hood, Adventist, OHSU). Multnomah County Health Department operates primary care clinics in downtown Gresham, Rockwood, and East

Catholic Charities opened the Clark Family Center in 2010, a 60,000 sq. ft. facility with plans to serve nore than 25,000 annually

The Study Area crosses two light rail corridors the MAX Green Line and the MAX Orange Line. under construction) - and parallels MAX Blue Line.





### **Local Actions**

### Housing

- Housing options that are affordable
  - 300 affordable housing units (est.)
  - Better multi-dwelling standards
  - Stronger tenant protections

# **Economic Development**

- Business retention and improvement
- Development resources
- Catalyst projects
- Workforce navigation
- Community outreach
- Access improvements

## **Funding Strategy**

### **Transit**

- \$75M Federal Grant
- \$75M Local Match (still to be determined)

### Development

- •\$5.5M Existing URA
- •\$500K PHB
- •\$310K Metro CET
- •\$1M NPI TIF
- •\$240K Metro CET
- •\$415K GF



# Programs that help small businesses and low-income families stay in place should be adopted.

- Powell-Division Project Participant