Tryon -Stephens Headwaters Neighborhood Street Plan

City Council - November 4, 2015

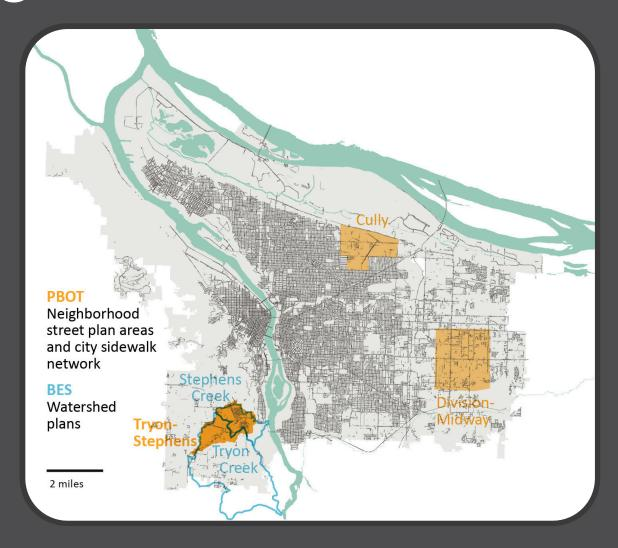








Neighborhood Street Plans



Community outreach



Southwest natural setting

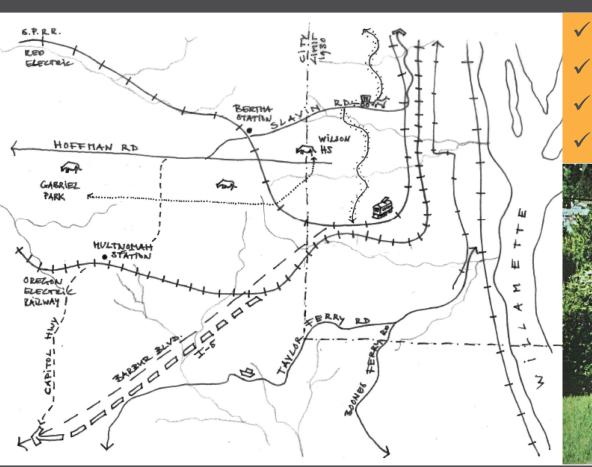








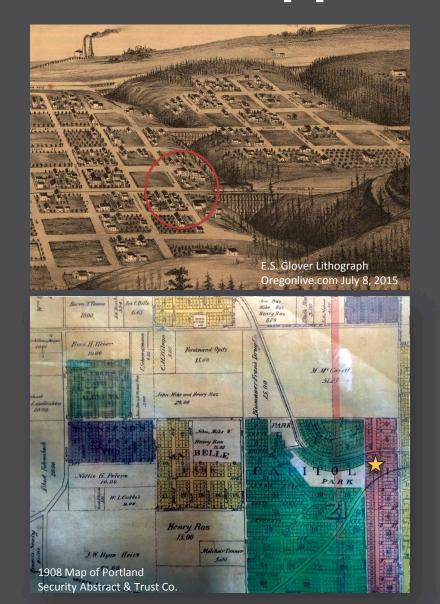
Historic movement of people and goods



- ✓ Ferry crossings of rivers
- ✓ Farm to market roads
- ✓ Commuter railways
- ✓ Trail connections



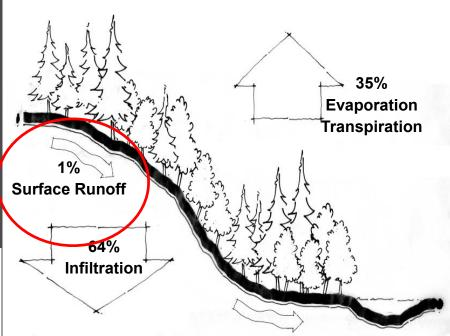
Historic approach to connectivity

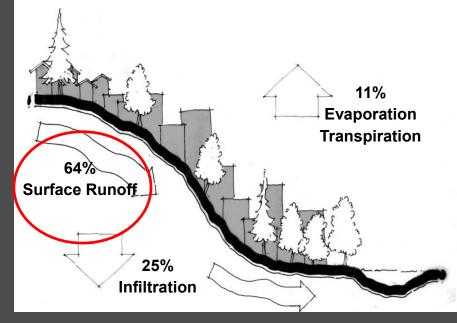




Impacts to Watershed Health










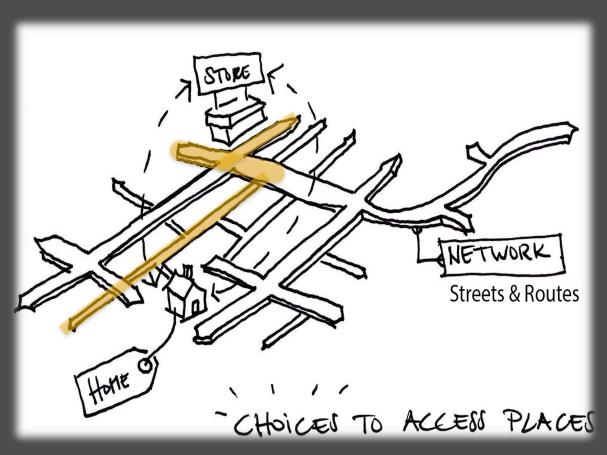
Multi-objective approach

Walksheds: Improving access to neighborhood destinations

Watersheds: Enhancing watershed health



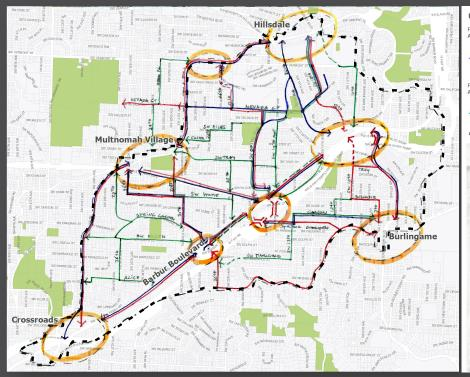
Walksheds

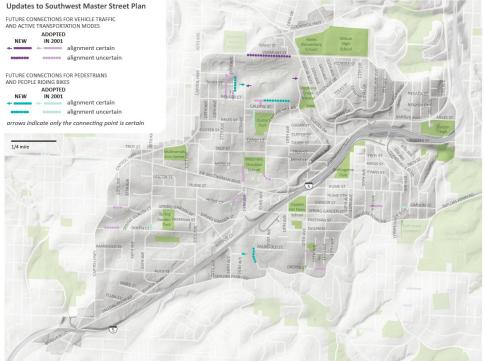


- Multimodal networks
- Popular destinations
 - Schools, parks, transit stops, etc.
- Making short trips accessible by foot or bicycle
- Reduce pressure on busy streets & parking in commercial areas

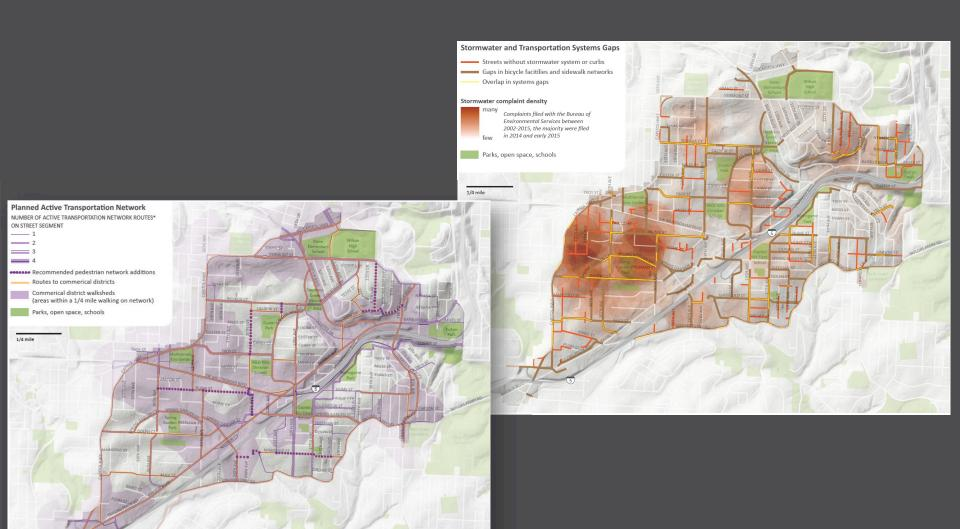
Connecting the street network







Gaps in the system



 Active Transportaion Networks: City walkways, City bikeways, Safe routes to school, SW Trails

Need for flexibility

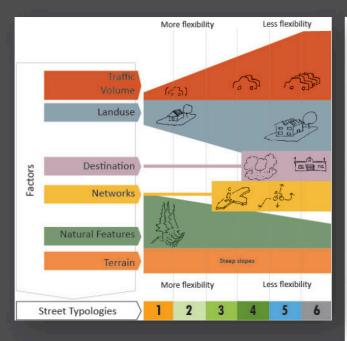


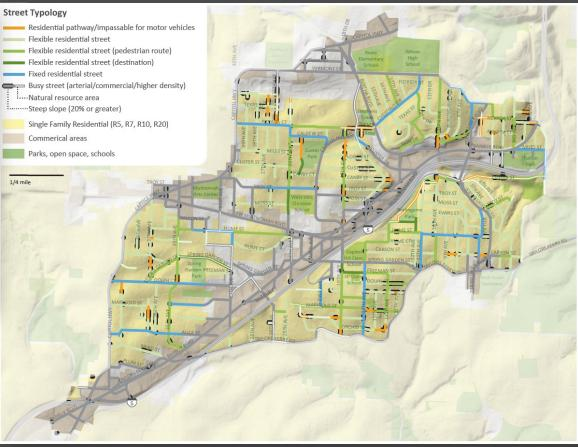
What should be improved on paved streets?



What should be preserved?

Context based approach





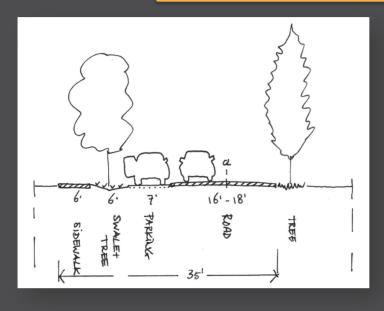
Street and Stormwater Concepts

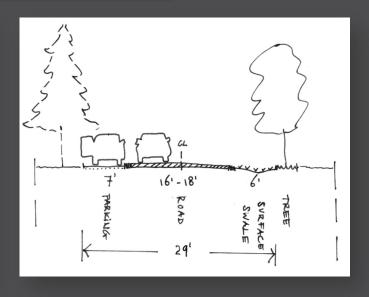
Typology

Street questions

Stormwater questions flow chart

Combinations





Thank you

