### Assessing Portland's Neighborhood Greenways

#### WE KEEP PORTLAND MOVING.

Portland City Council August 26, 2015



#### What are neighborhood greenways?

Streets with few automobiles traveling slowly that prioritize bicycling and enhance conditions for walking.



# Why are neighborhood greenways important?



Foundational part of Portland's transportation system.

Safe, comfortable places for people to walk and bike.

Connections between parks, schools, business districts, and where people live.

#### Neighborhood Greenways create a sense of place.



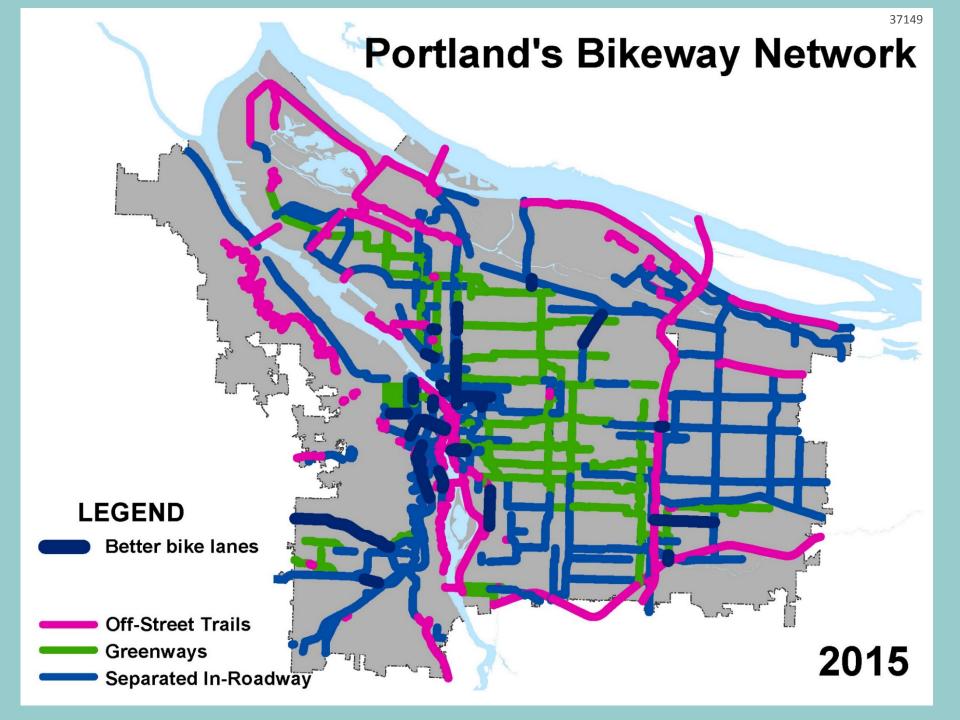
- Intersection Repair
- GreenStreets (stormwater) projects
- Sunday Parkways
- Safe Routes to School routes and bike camps

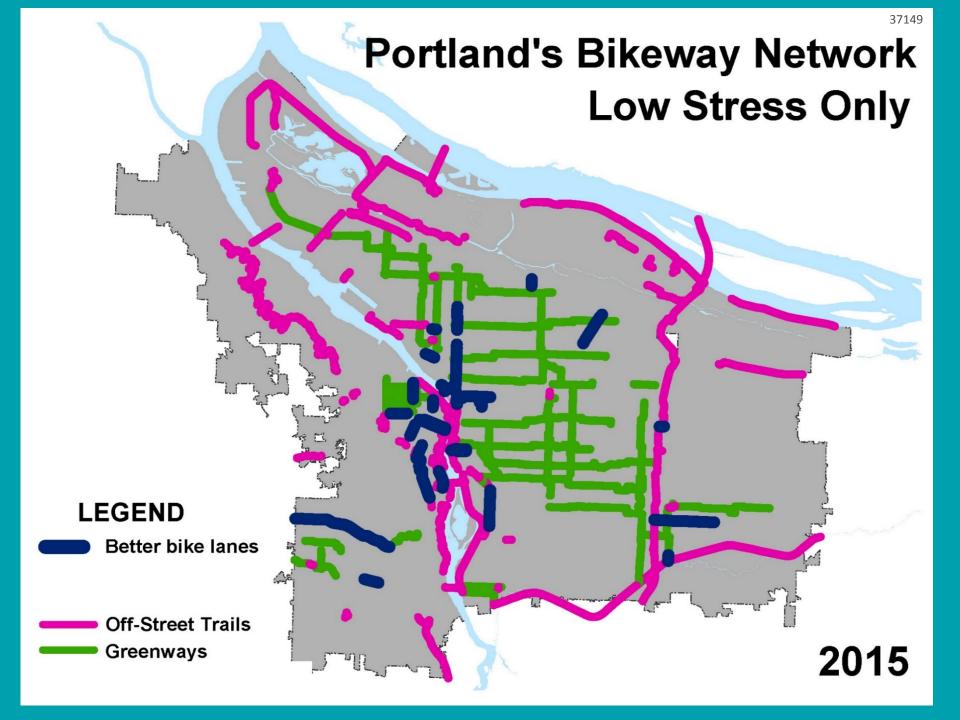
#### Neighborhood Greenways are for the "Interested but Concerned"

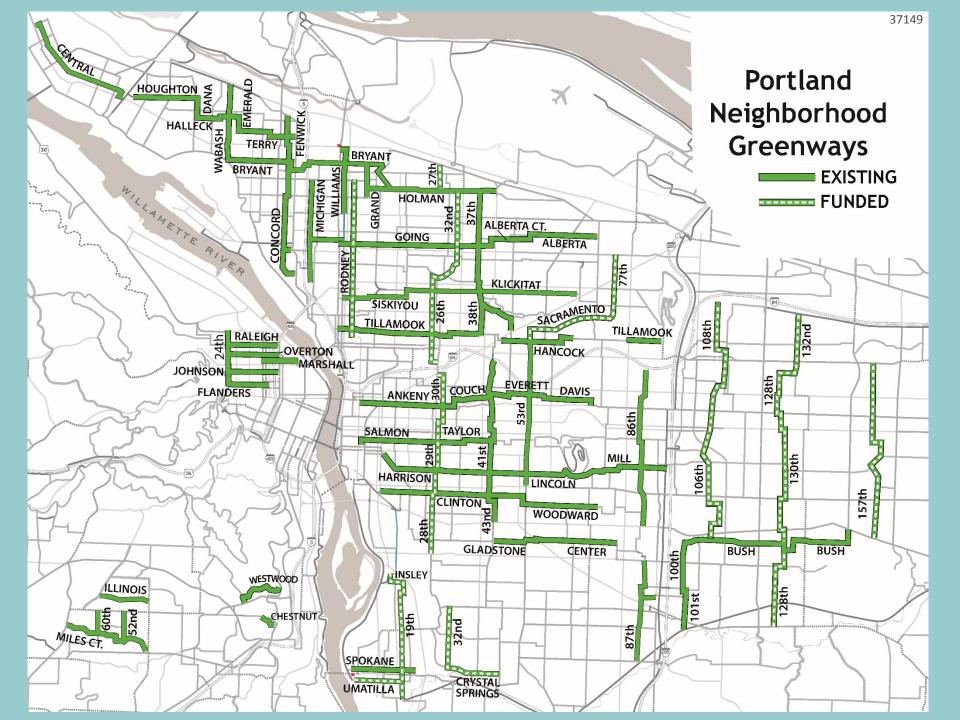


## Policy Support

- The Portland Plan
- Portland Comprehensive Plan (Draft)
- Portland Bicycle Plan for 2030
- Title 16 of the City Code
- Climate Action Plan for 2009
- Regional Transportation Plan
- Regional Climate Smart Strategy
- Regional Active Transportation Plan







#### What is the intent of this report?

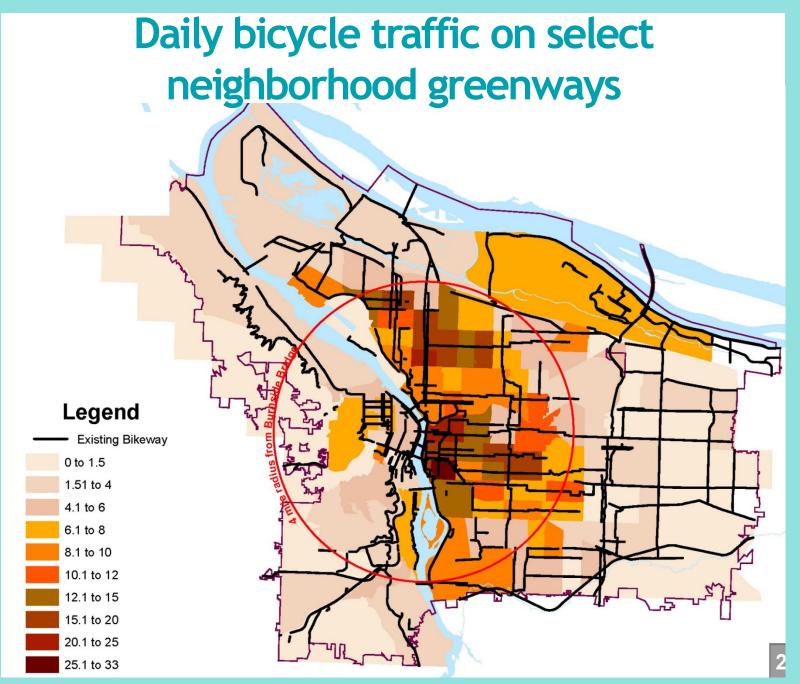
Identify where neighborhood greenways are working well and where they are not

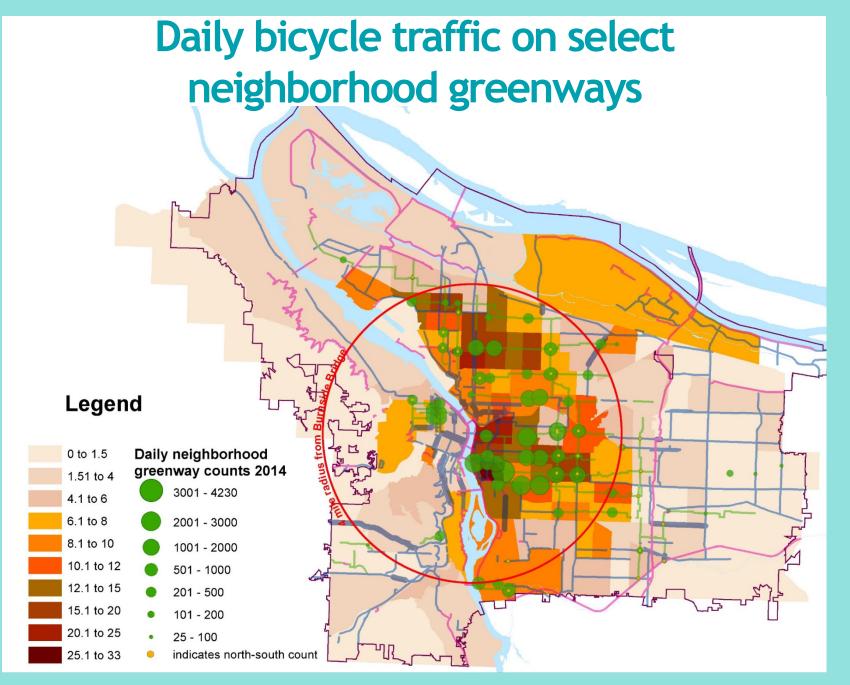
Create an understanding of the role neighborhood greenways play in Portland's transportation system

Offer policy recommendations and performance guidelines.

# Evaluating neighborhood greenway performance

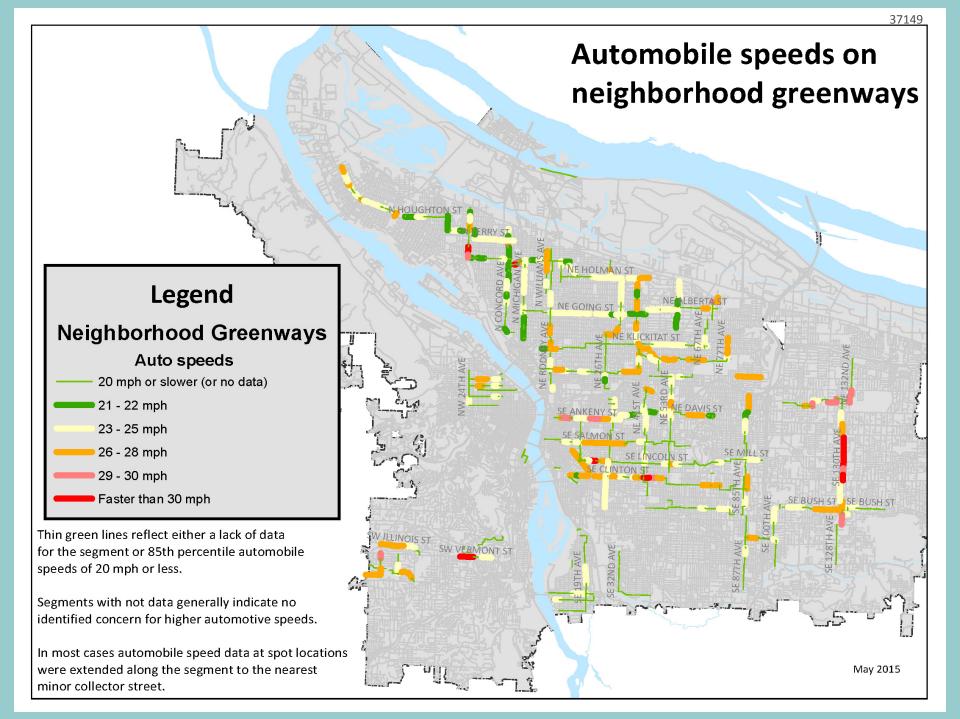
## Bicycle Use & Ridership





## **Automobile Speeds**

PORTLANDOREGON.GOV/TRANSPORTATION

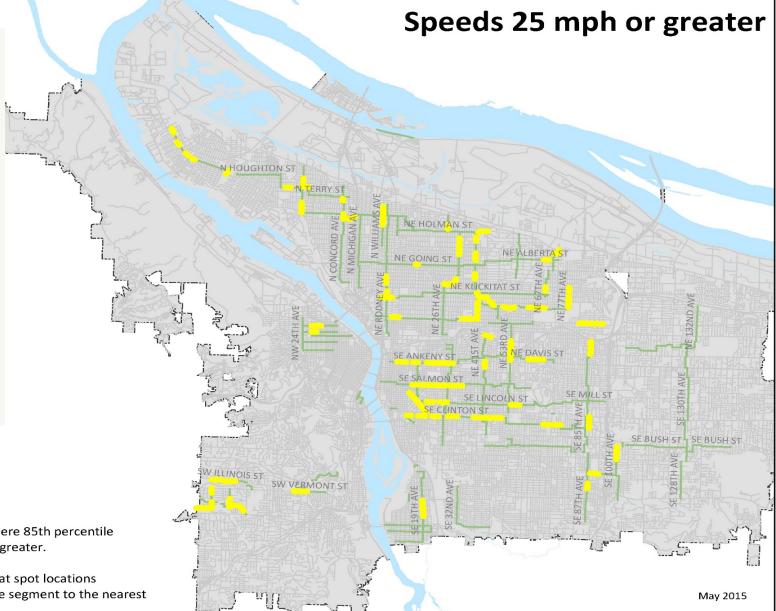


#### Automobile Speeds on Neighborhood Greenways



Yellow segments are where 85th percentile speeds were 25 mph or greater.

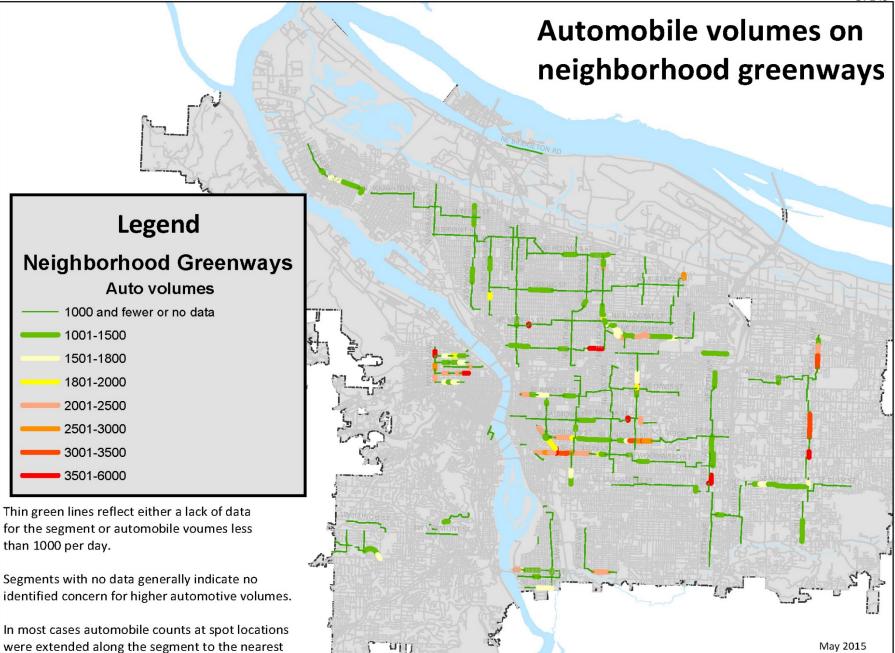
Automobile speed data at spot locations were extended along the segment to the nearest minor collector street.



37149

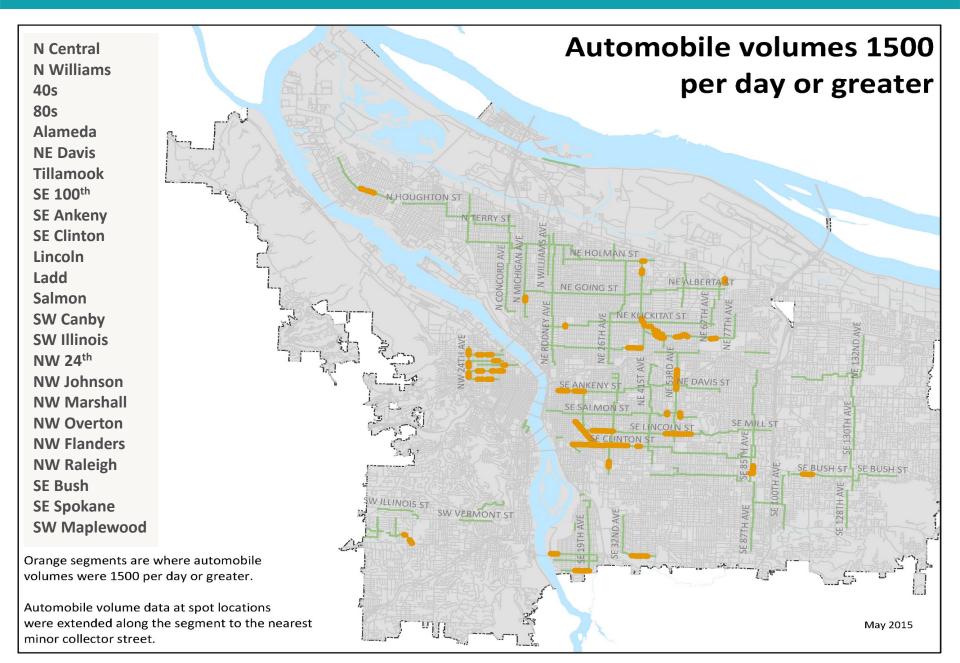
## **Automobile Volumes**

P O R T L A N D O R E G O N . G O V / T R A N S P O R T A T I O N P O R T L A N D O R E G O N . G O V / T R A N S P O R T A T I O I

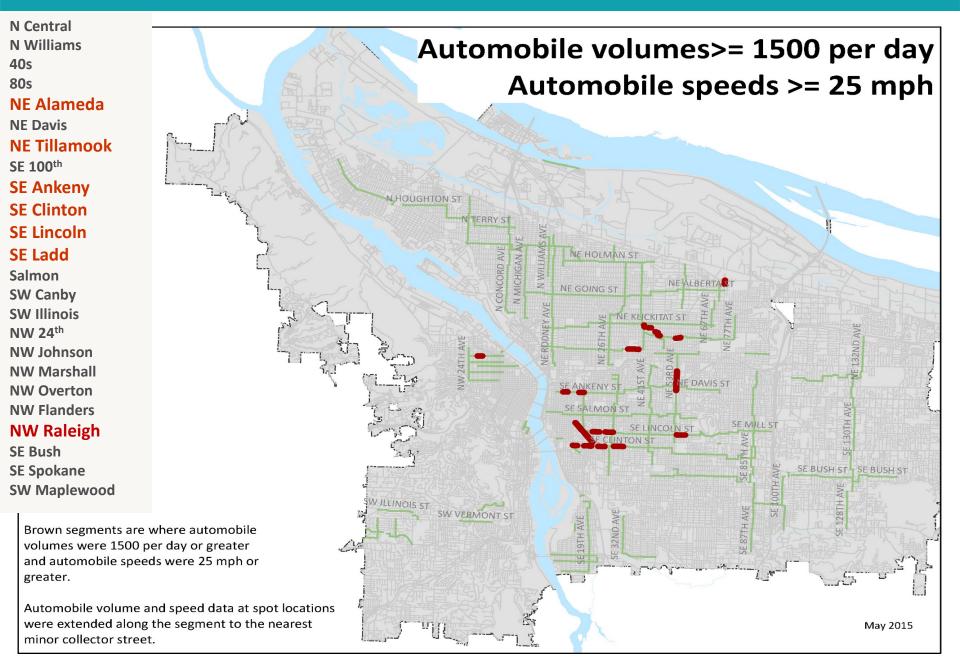


minor collector street.

#### Automobile Volumes on Neighborhood Greenways



#### Speed & Volume Issues on Neighborhood Greenways



#### **Recommended Performance Guidelines**

#### Vehicle speeds

20 mph measured as
85<sup>th</sup> % speed

#### **Automobile volumes**

- 1,000 (Avg. Daily Traffic)
- 1,500 acceptable
- 2,000 maximum
- Over 2,000 triggers changes

#### **Crossing opportunities**

- Minimum 50 gaps per peak hour
- Preferred 100 gaps per peak hour



#### **Policy Considerations**

#### The Transportation System Plan should be updated to:

- Evaluate and replace conflicting policies regarding traffic diversion and specifically allow diversion from neighborhood greenways and other priority pedestrian and bicycle routes.
- Adopt TSP Policy 6.13 Objective G, which was accepted by City Council as part of the Portland Bicycle Plan for 2030, and calls for employing traffic calming tools and methods to create and maintain sufficiently low automobile volumes and speeds on neighborhood greenways.

#### Top candidates for operational improvements

- NE Alameda
- SE Ankeny
- SE Clinton-Woodward
- SE Lincoln-Harrison-Ladd
- NE Tillamook-US Grant
- NW Greenways



## Recommended capital projects for continued development:

- The 100's neighborhood greenway, a 4.3 mile north-south route in East Portland.
- The 130's neighborhood greenway and bikeway, an 8.6 mile north-south route in East Portland.
- The 150's neighborhood greenway, a 3.7 mile north-south route in East Portland.
- **NE Rodney neighborhood greenway**, a 2.1 mile north-south route adjacent to N Williams Ave. and NE MLK Blvd.
- **The 20's Bikeway**, a 9.1 mile north-south bicycle route in the inner east side.

#### Thank you.

Margi Bradway PBOT Active Transportation Division Manager

Roger Geller PBOT Bike Coordinator

Scott Cohen PBOT Transportation Demand Management Specialist