

# 2035 Comprehensive Plan

Planning and Sustainability Commission Work Session

**Residential Densities - Part 3** 

#### April 14, 2015



Bureau of Planning and Sustainability Innovation. Collaboration. Practical Solutions.



# What's the appropriate residential density, considering each area's:

- Existing land use patterns and density
- Historical development patterns
- Housing affordability
- Historic and cultural resources: streetscape and architecture
- Sustainability and resilience criteria
- Access to transit
- Access to services



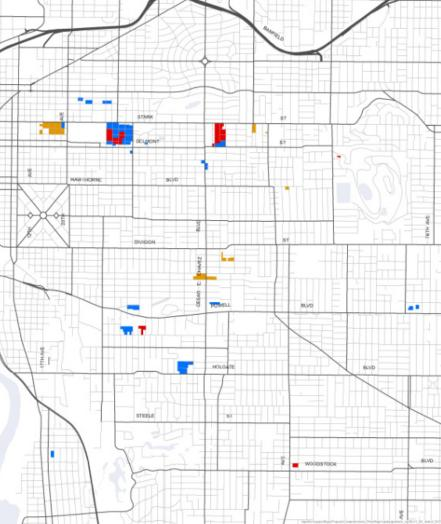
# Today's agenda:

Consider residential up-designations to...

- Better match what's on the ground
  - Respond to testimony

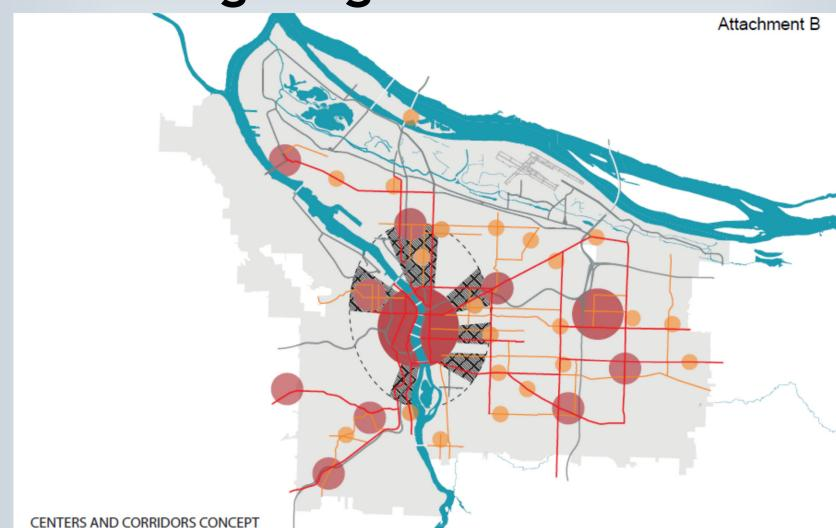


# Why focus on Inner Southeast Portland?



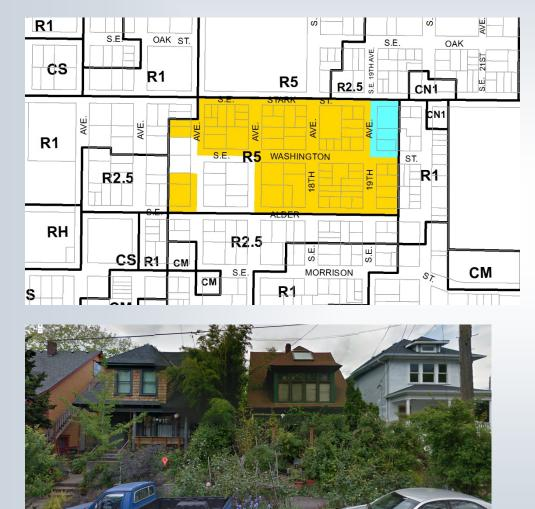


# **Inner Ring Neighborhoods**



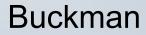






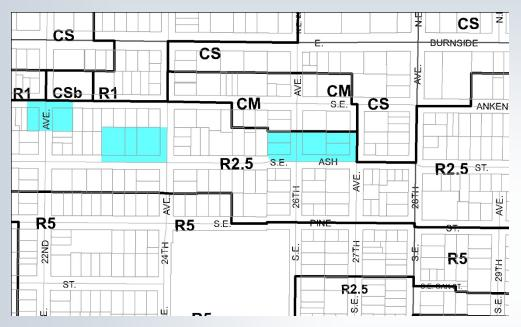














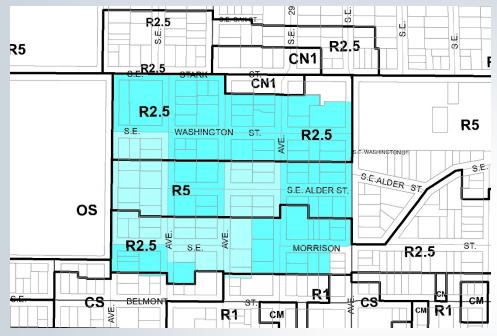




Buckman







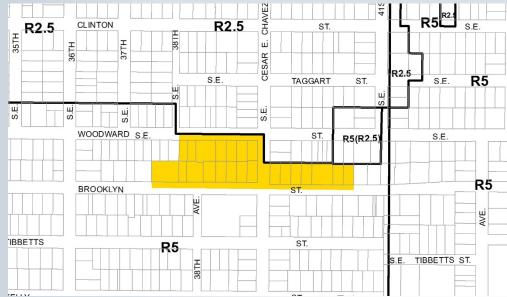




#### Buckman and Sunnyside







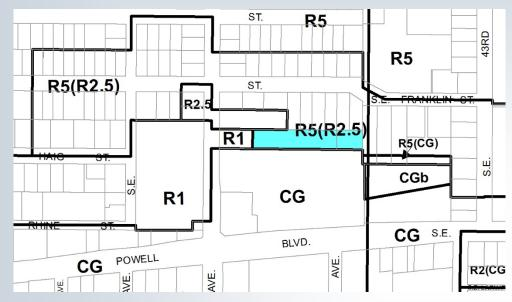








#### Richmond

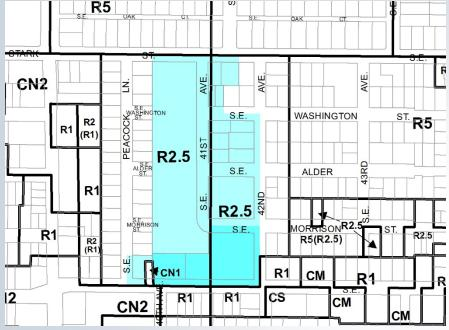








Richmond







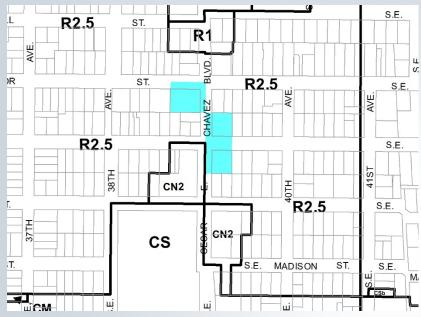
Bureau of Planning and Sustainability Innovation. Collaboration. Practical Solutions.







Sunnyside



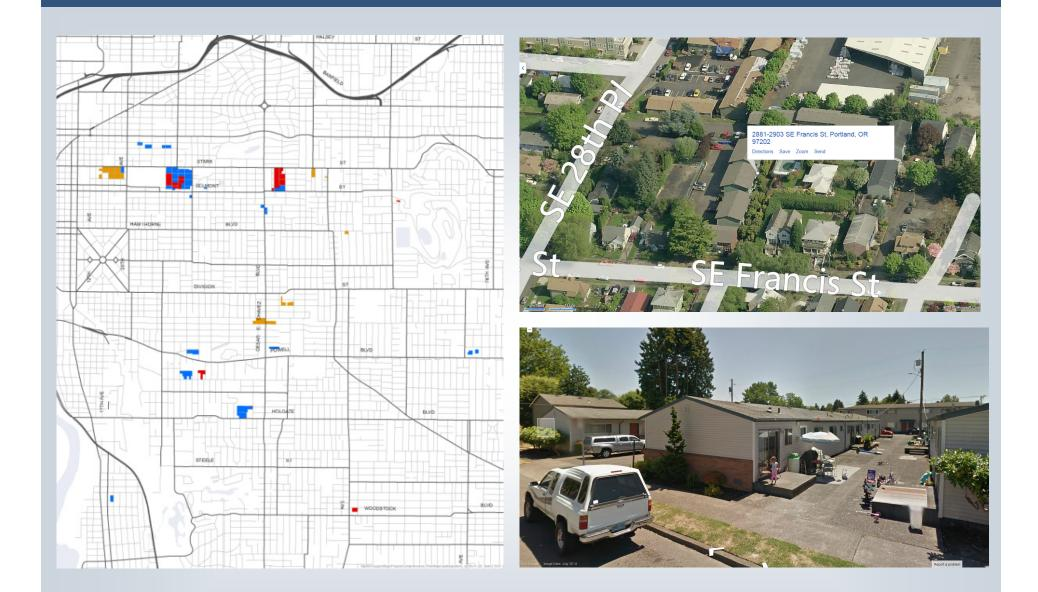




#### Sunnyside











# **PSC recommendations:**

- Do you support staff's general approach?
- Do you recommend any modifications to this approach?
- Do you want to hold over any of these for further discussion?



