

Proposed Amendments to the North Macadam and Central Eastside Urban Renewal Areas Planning and Sustainability Commission January 13, 2014

Background & Action

December 9, 2014:

- PSC considered whether changes to the North Macadam and Central Eastside URAs were supportive of the city's Comprehensive Plan
- Heard testimony about concern for meeting housing goals in N. Macadam URA

Since hearing:

- PDC and PHB provided a memo in response in PSC questions
- PDC and PHB have taken steps to advance affordable housing implementation

Proposed Action Today: PSC is asked to find that the recommended URA changes support the Comprehensive Plan

Additional TIF Resources for Affordable Housing

North Macadam URA

• Estimated affordable housing resources without the amendment: \$9 million

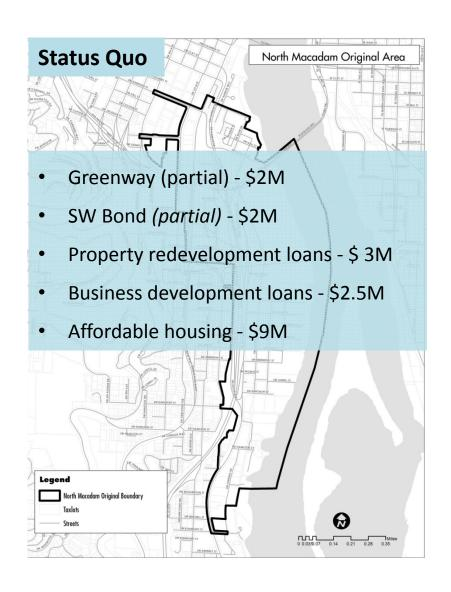
Estimated affordable housing resources with the amendment: \$40 million

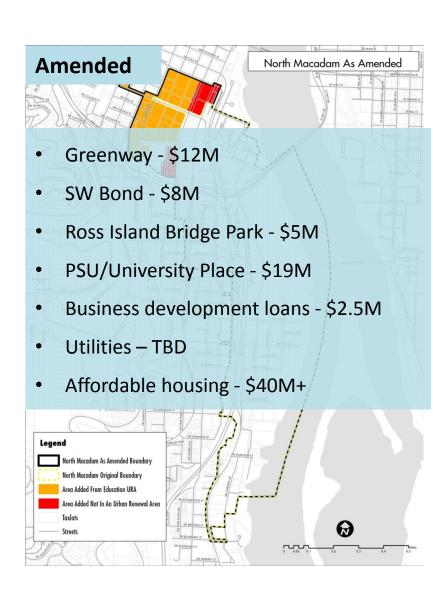
Central Eastside URA

• Estimated affordable housing resources without the amendment: \$4 million

Estimated affordable housing resources with the amendment: \$10 million

North Macadam URA Amendment





Affordable Housing Approach in North Macadam

- \$40M provides sufficient resources to reaffirm
 2003 affordable housing goals
- PDC & PHB developing plan for mixed-use project on RiverPlace Parcel 3 with 200-400 units
- If ZRZ development gains momentum, URA has financial capacity to bring forward TIF to accelerate affordable housing investment
- PHB and partners will work with partners to secure operating resources for 0-30% MFI units
 - For example, Home
 Forward may convert
 vouchers to project based subsidy



Parcel 3

Affordable Unit Goals for South Waterfront Area

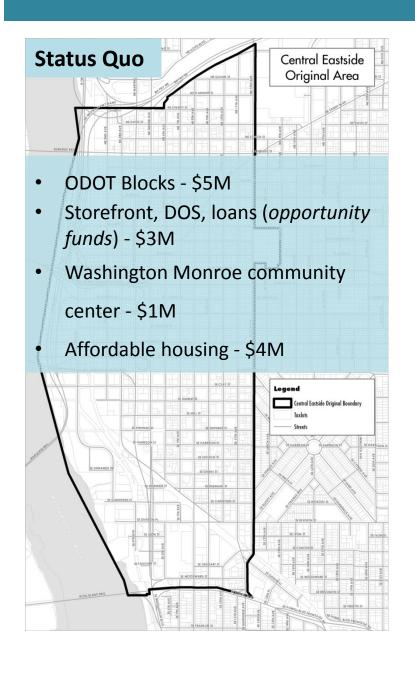
	Total	Achieved to Date	Net Remaining
0-30% MFI	166	42	124
31-60%MFI	313	167	146
Subtotal	479	209	270
61-80% MFI	103	0	103
81-100% MFI	172	0	172
101-120% MFI	34	0	34

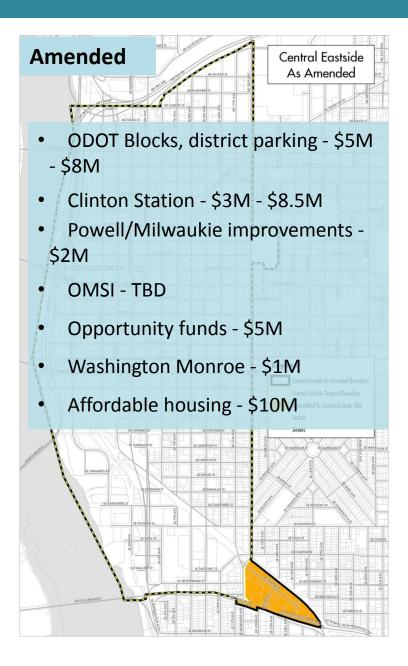
Affordable Housing Approach in North Macadam

- Stronger language in ZRZ Development Agreement
 - PHB has the right to subsidize rental units within every ZRZ residential project via an Affordable Housing Covenant
 - PHB right to purchase property if fewer than 479 affordable units built within the North Macadam URA when ZRZ initiates Phase 2 development
- ODOT and PBOT jointly own 5.1
 acres on both sides of Naito
 Parkway at Harbor Drive; 2004
 Concept Plan identified potential
 for 140 units on West Naito site

ZRZ Development Phase 2 Phase 3 Harbor/Naito

Central Eastside URA Amendment





Affordable Housing Approach in Central Eastside

- PHB has committed to and is moving forward a project that includes 102 affordable units
- Estimate at least an additional 55 new affordable rental units would be created
- Affordable units anticipated to included as part of the Clinton Triangle station area redevelopment
- Even if growth exceeds projections, no additional resources would become available as this projection anticipates reaching maximum indebtedness

Upcoming Meetings



Amended North Macadam URA: Resources and Projects

FY	Resources*	PHB**	PDC	Projects	Level of Confidence
2014.15	\$1.2M	\$80K	\$1.2M	Bond Street design and construction	
2015.16	\$8.0M	\$2.0M	\$4.3M	District parkingPSU School of Business	
2016.17	\$11.2M	\$2.0M	\$10.4M	 ZRZ Economic Development 	
2017.18	\$9.3M		\$5.6M	Affordable Housing	
	SUBTOTAL	\$4.08M	\$21.5M		
2018.19	\$13.3M	\$0.3M	\$12.6M	Parks and Open Space	
2019.20	\$12.2M	\$2.8M	\$11.1M	Bond Street design and construction University Place redevalenment	
2020.21	\$24.3M	\$6.1M	\$21.3M	University Place redevelopmentZRZ Economic Development	
2021.22	\$27.5M	\$6.5M	\$16.1M	Affordable Housing	
2022.23	\$37.5M	\$7.0M	\$18.1M	 Target Industry Recruitment 	
	SUBTOTAL	\$22.7M	\$79.2M		
2023.24	\$46.4M	\$7.2M	\$12.9M	 PSU/Budget Rent a Car acquisition 	
2024.25	\$57.9M	\$6.5M	\$13.1M	 PSU/4th Ave Building ZRZ Economic Development Affordable Housing Target Industry Recruitment 	
TOTAL	\$248.8M	\$40.5M	\$126.7M		

^{*} Future resources modeled assuming 50% private development with a 6:1 leverage.

^{**} Based on housing set-aside target for the North Macadam URA including Central District DA requirements.

North Macadam Forecast

	FY 15-	FY	FY 17-	FY						
	16	16-17	18	18-19	19-20	20-21	21-22	22-23	23-24	24-25
Resources		•	•	•	1	1	•	•	1	1
TIF Proceeds	\$0.7M	\$6.5M	\$7.0M	\$7.9M	\$9.6M	\$21.2M	\$22.6M	\$24.1M	\$25.0M	\$22.7M
Other Income	\$0.2M	\$0.2M	\$0.2M	\$0.2M	\$0.2M	\$0.2M	\$0.2M	\$0.2M	\$0.2M	\$0.2M
Beginning	\$7.1M	\$4.5M	\$2.0M	\$5.2M	\$2.5M	\$2.9M	\$4.8M	\$13.2M	\$21.2M	\$35.0M
Balance										
	\$8.0M	\$11.2M	\$9.3M	\$13.3M	\$12.2M	\$24.3M	\$27.5M	\$37.5M	\$46.4M	\$57.9M
Expenditures										
Parks & Open					\$0.1M	\$8.1M	\$3.5M	\$5.0M		
Space										
Bond Street	\$0.7M	\$1.5M	\$2.4M	\$3.7M						
PSU DA		\$2.0M		\$5.0M	\$4.6M	\$3.4M				\$4.0M
ZRZ Ec Dev		\$2.5M					\$2.0M*	\$2.0M*	\$2.0M*	
Housing	\$2.0M	\$2.0M		\$0.3M	\$2.8M	\$6.1M	\$6.5M	\$7.0M	\$7.2M	\$6.5M
Target Industry							\$0.5M	\$0.5M	\$0.5M	\$0.5M
Staffing/Indrt	\$0.8M	\$1.2M	\$1.6M	\$1.8M	\$1.8M	\$1.8M	\$1.8M	\$1.8M	\$1.6M	\$1.0M
Total Project	\$3.5M	\$9.2M	\$4.0M	\$10.8M	\$9.3M	\$19.5M	\$14.3M	\$16.3M	\$11.3M	\$12.1M
Expenditures										
Ending Balance	\$4.5M	\$2.0M	\$5.2M	\$2.5M	\$2.9M	\$4.8M	\$13.2M	\$21.3M	\$35.0M	\$45.8M

Central Eastside Forecast

	FY							
	15-16	16-17	17-18	18-19	19-20	20-21	21-22	22-23
Resources			•		•			
TIF Proceeds	\$3.0M	\$3.0M	\$6.7M	\$4.5M	\$4.8M	\$5.4M	\$3.0M	\$2.3M
Other Income	\$0.1M	\$0.1M	\$0.8M	\$0.4M	\$0.1M	\$0.1M	\$0.1M	\$0.1M
Beginning Balance	\$7.5M	\$7.0M	\$1.6M	\$2.8M	\$3.5M	\$3.7M	\$5.3M	\$5.3M
Expenditures		•	'	•	•	•	•	
Strategic Sites	\$0.5M	\$0.5M	\$2.0M					
Storefront/DOS	\$0.4M							
CPRL	\$0.5M	\$0.5M	\$0.5M	\$0.5M	\$0.5M	\$1.5M	\$1.5M	\$1.5M
Washington Monroe		\$1.0M						
Transportation Improvements		\$0.5M	\$2.0M	\$2.5M	\$1.0M			
District Parking	\$1.5M	\$1.5M						
Housing	\$.1M	\$3.5M	\$.8M	\$.1M	\$2.3M	\$1.5M	\$0.9M	\$0.7M
Staffing/Indirect	\$0.6M	\$0.6M	\$0.7M	\$0.6M	\$0.6M	\$0.4M	\$0.4M	\$0.3M
Total Project Expenditures	\$3.6M	\$8.6M	\$6.3M	\$4.1M	\$4.8M	\$3.8M	\$3.1M	\$2.9M
Ending Balance	\$7M	\$1.6M	\$2.8M	\$3.5M	\$3.7M	\$5.3M	\$5.3M	\$4.9M

City-ZRZ DA Phasing

Phase 1: 2014 - 2017

- Development
 - West of Moody and Block 6
 - OHSU Knight Challenge
- Infrastructure
 - SW Bond & Woods connector (PDC)
 - District parking (PDC)
- Approx. \$8M-\$11M TIF

• Phase 2: 2018 - 2023

- Development: east of Bond
- Infrastructure
 - Greenway & Ross Is. Connector (PDC)
 - In-water work already completed (ZRZ)
 - Stormwater management (BES/ZRZ)
 - SW Bond, Woods, & River Pkwy (ZRZ)
 - Affordable Housing rental housing covenant/option to purchase property (PHB)
- Approx. \$48.4M TIF

• Phase 3: 2023+ (URA ends 2025)

- Development: south of R.I. Bridge & 3030 Moody
- Infrastructure
 - Greenway (south of Ross Is Bridge)
 - · Park acquisition/ development
 - N/S Streets Bond, River Pkwy
 - Gibbs Street
 - PP&L undergrounding
- TBD based on development timing & TIF availability



City-PSU Development Agreement Phasing



Phase 1: 2014 – 2017

- PSU/COP
 - Match 30,000 sf office space at new School of Education/XSB
- PSU/PDC
 - Terminate University Place DA and PILOT
 - Public/private redevelopment of Jasmine
 - New School of Business/commercial development
- Approx. \$8M TIF (\$4M NMAC URA) and \$11M City investment

Phase 2: 2018 – 2023

- University Place public/private redevelopment
- Approx. \$13 M TIF

Phase 3: 2023 - 2025

- Budget Rent a Car
 - Acquisition & redevelopment
- Fourth Ave Bldg.
 - Incubator and other space for new and emerging businesses
- Approx. \$4 M TIF