

3

RECOMMENDED CORRIDOR DESIGN

3 Recommended Corridor Design

This section integrates the different elements of the plan and presents it in plan view. It highlights the location of crossings (curb extensions, median islands with rectangular rapid flash beacons, traffic signals), the cross section and transition areas, and streetscape and transit features.

The graphics cover Foster Road from Powell Boulevard/SE 50th Avenue to Lents Town Center area around SE 90th Avenue.

The placement of street trees and street lights is mostly conceptual. While analysis has been conducted, more is needed as part of the next phase of the project to determine exact feasibility and location. Likewise, the plan identifies general location of transit stops. PBOT staff will continue to work with TriMet staff to determine the exact location of bus stops and amenities.

Equitable distribution of improvements. Fulfilling the goal of an equitable distribution of benefits and burdens of change among the area's diverse communities, the following graphics show that all areas of Foster Road benefit from transportation improvements. The safety and access improvements of the conversion of the cross section cover almost the entirety of the corridor. Crossing enhancements and streetscape and transit improvements are also distributed throughout the corridor.

The area of most investment is the eastern segment, from SE 82nd Avenue to SE 90th Avenue in the Lents neighborhood. This is the result of this area being the one with the most substandard transportation network, with very narrow, inaccessible sidewalks and no street trees or bus shelters.

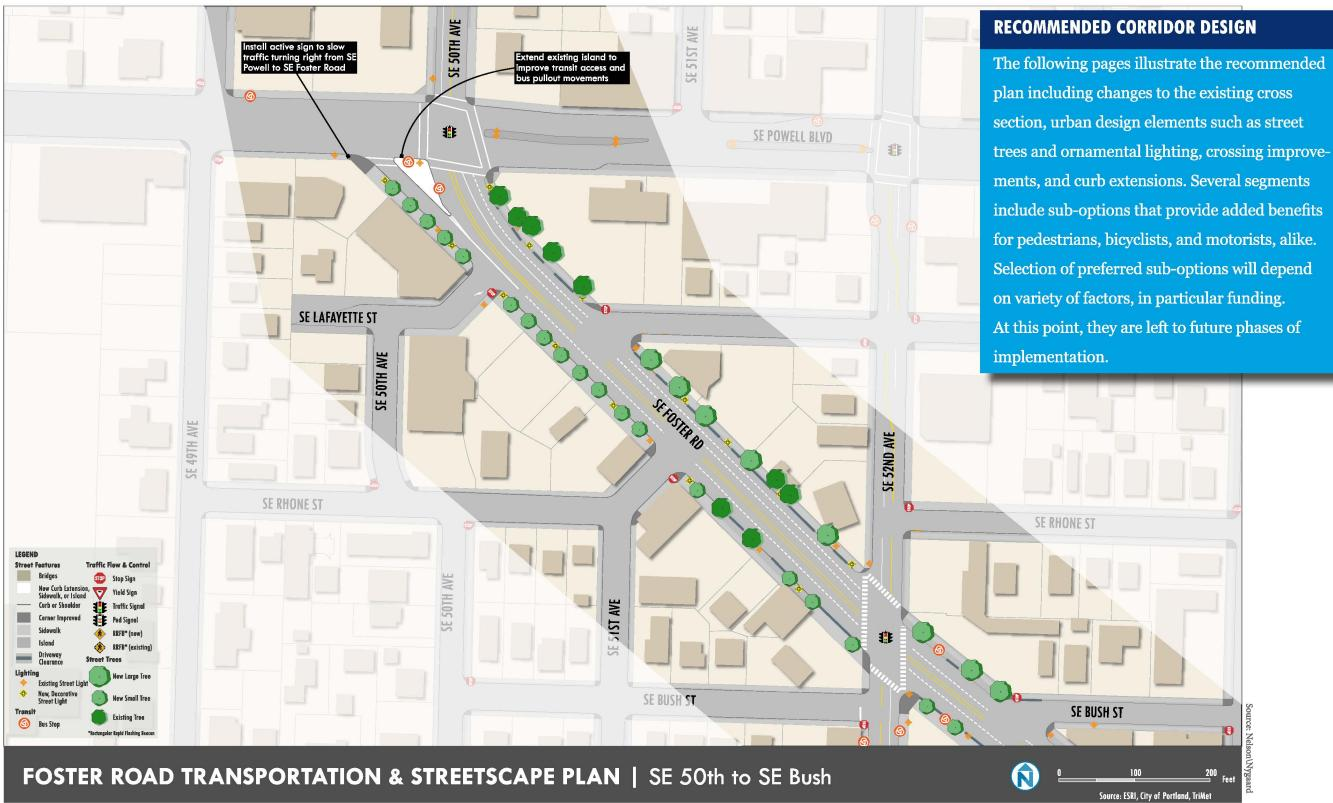


Figure 3-1 SE 50th Avenue to Bush Street

Figure 3-2 SE Bush Street to Center Street

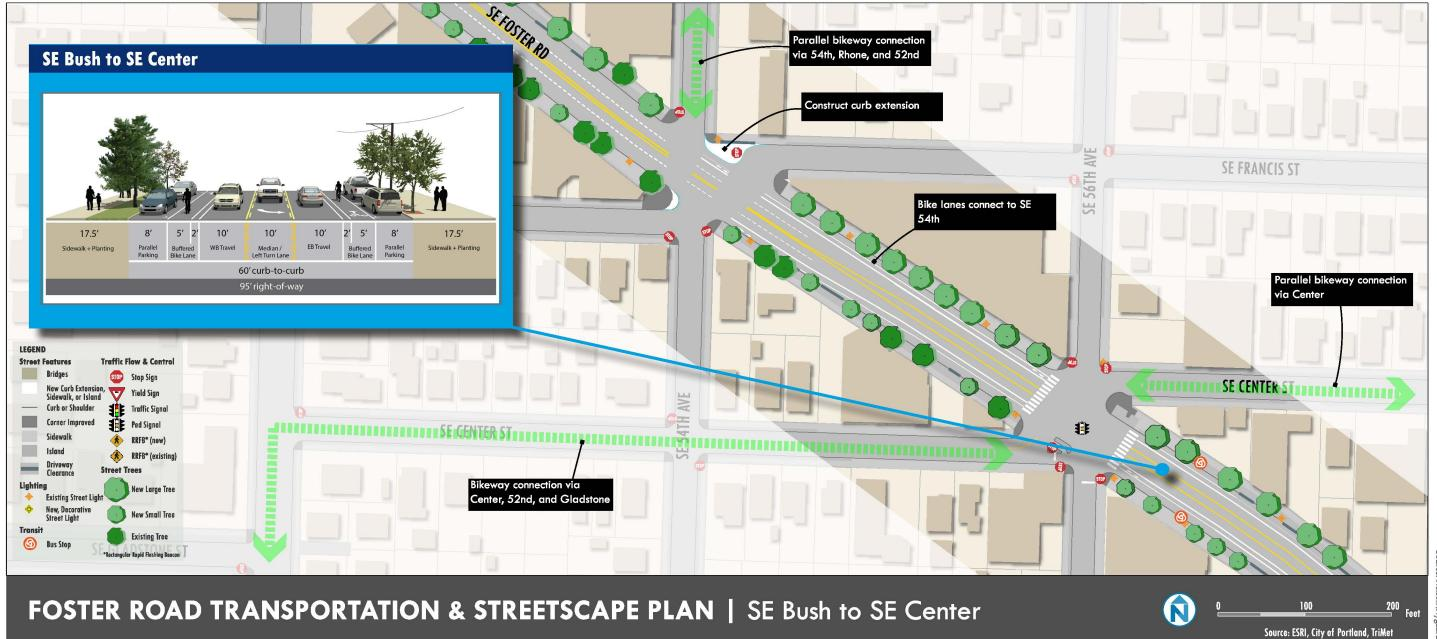
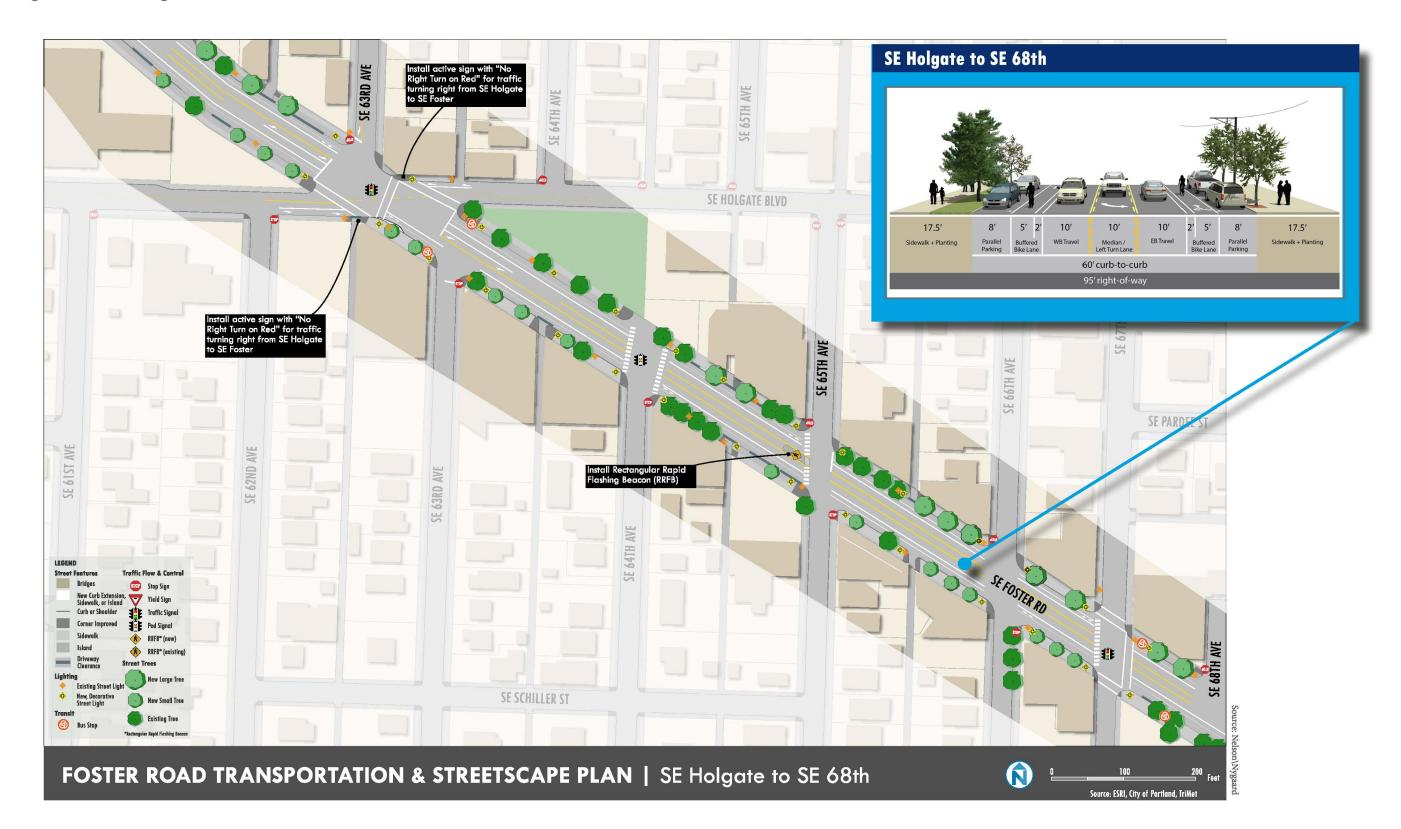




Figure 3-3 SE 58th Avenue to 62nd Avenue



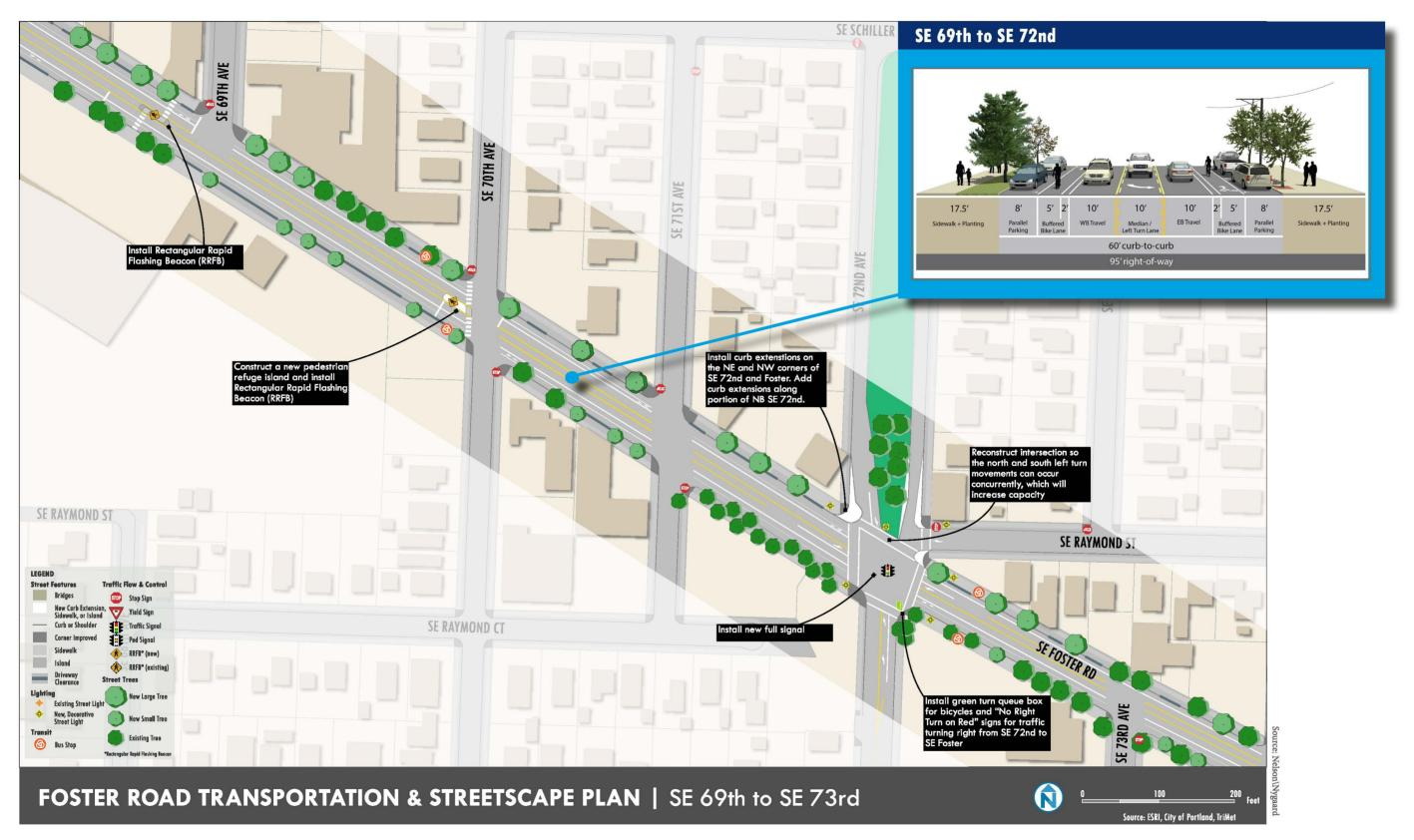




Figure 3-6 SE 74th Avenue to 80th Avenue

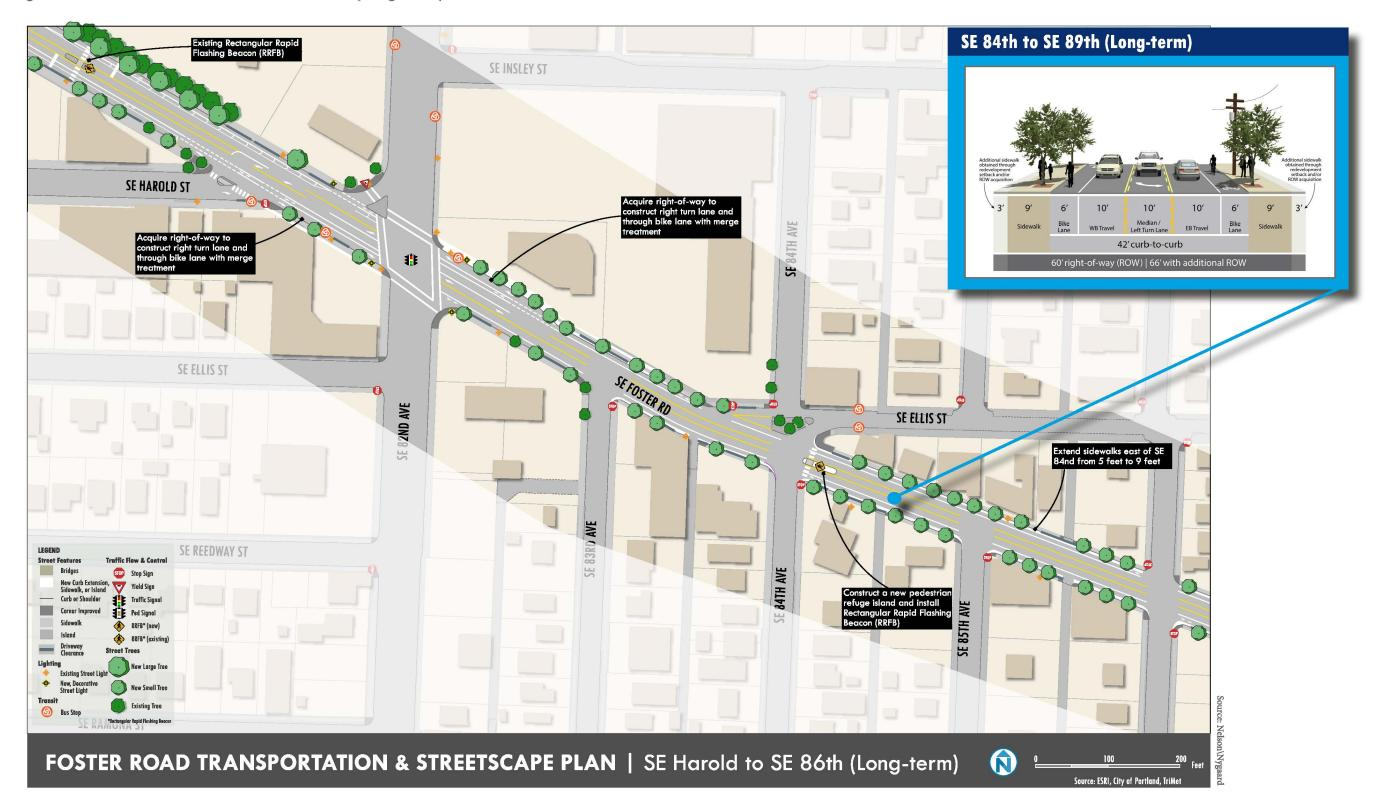


Figure 3-7 SE Harold Street to 86th Avenue (Long-term)

FOSTER ROAD TRANSPORTATION AND STREETSCAPE PLAN



Figure 3-8 SE Harold Street to 86th Avenue (Short-term)

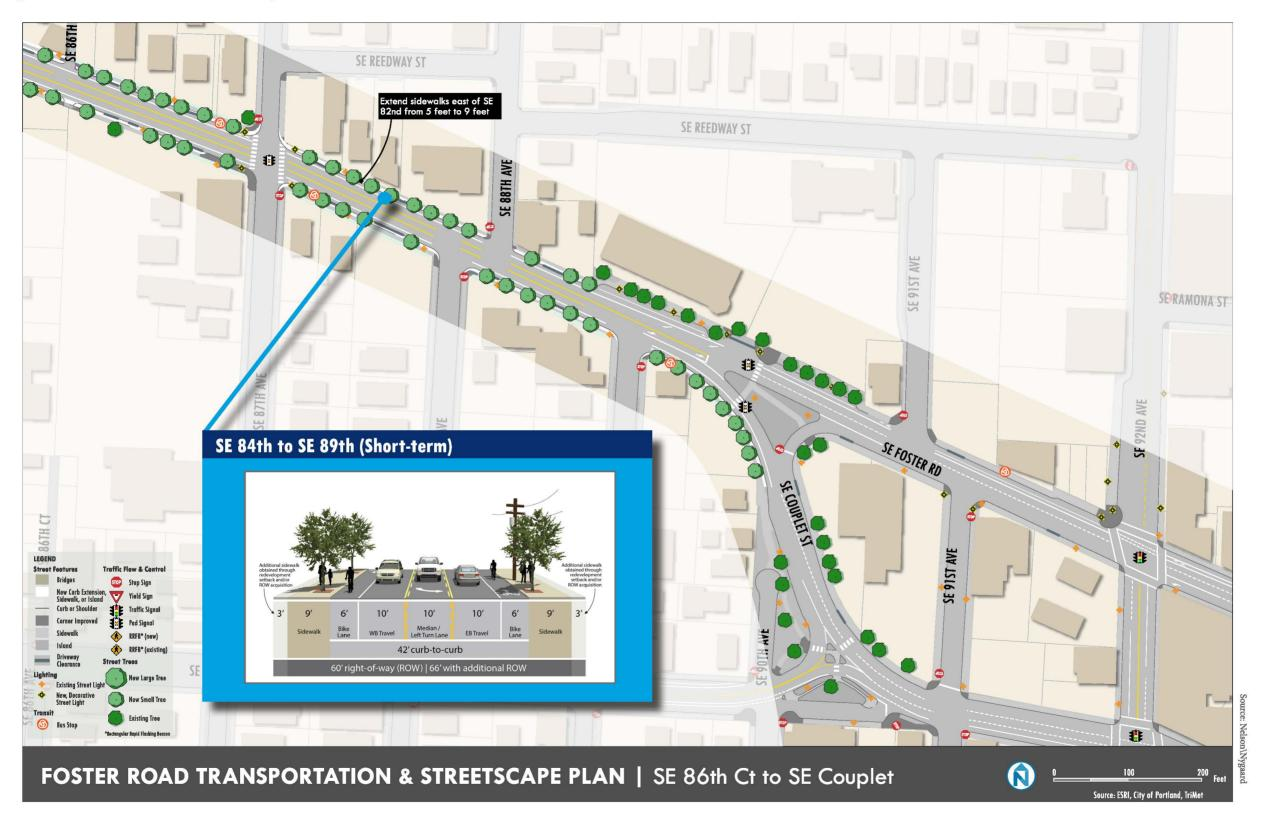


Figure 3-9 SE 86th Avenue to Couplet

