R/W 7482-01 NE/SE 50's BIKEWAY PROJECT 1N2E31DB 16700 STREET DEDICATION

EXHIBIT A

A portion of Lot 37 of the duly recorded plat of Melrose, situated in Southeast one-quarter of Section 31, Township 1 North, Range 2 East of the Willamette Meridian, City of Portland, County of Multnomah and State of Oregon, more particularly described as follows:

BEGINNING at the intersection of the north line of East Burnside St. and the west line of N.E. 53rd Avenue;

Thence North 88°21'52"West, along the north line of East Burnside St. a distance of 16.68 feet to a point

Thence North 01°38'08"East, at right angles to the north line of East Burnside St. a distance of 4.00 feet to a point;

Thence South 88°21'52"East, parallel with the north line of East Burnside St. a distance of 6.67 feet to a point of curvature;

Thence along the arc of a 10.00 foot radius curve to the left, through a central angle of 90°00'41", an arc distance of 15.71 feet (the chord bears North 46°37'48"East 14.14 feet) to a point in the west line of N.E.53rd Ave.;

Thence South 01°37'42"West along said west line a distance of 14.00 feet to the POINT OF BEGINNING.

Containing 88 square feet.

REGISTERED PROFESSIONAL LAND SURVEYOR


Mark A. Hawkin

OREGON
JULY 25, 1991
MARK A. HAWKINS
2503

EXPIRES 06/30/13

R/W 7482-01

NE/SE 50's BIKEWAY PROJECT 1N2E31DB 16700 5255 E. BURNSIDE ST.



June 14, 2012



1 "

30 '

SCALE:

R/W 7482-01 NE/SE 50's BIKEWAY PROJECT 1N2E31DB 16700 TEMPORARY CONSTRUCTION EASEMENT

EXHIBIT A

A portion of Lot 37 of the duly recorded plat of Melrose, situated in Southeast onequarter of Section 31, Township 1 North, Range 2 East of the Willamette Meridian, City of Portland, County of Multnomah and State of Oregon, more particularly described as follows:

Commencing at the intersection of the north line of East Burnside St. and the west line of N.E. 53^{rd} Avenue;

Thence North 01°37'42"East, along the west line of N.E. 53rd Ave. a distance of 14.00 feet to the POINT OF BEGINNING;

Thence North 88°22'18" West, at right angles to the west line of N.E. 53rd Ave. a distance of 1.00 feet to a point of curvature;

Thence along the arc of a 9.00 foot radius curve to the right, through a central a angle of 90°00'41", an arc distance of 14.14 feet (the chord bears South 46°37'48"West 12.73 feet) to a point;

Thence North 88°21'52"West a distance of 6.67 feet to a point;

Thence South 01°38'08" West a distance of 1.00 feet to a point;

Thence South 88°21'52"East a distance of 6.67 feet to a point of curvature;

Thence along the arc of a 10.00 foot radius curve to the left, through a central angle of 90°00'41", an arc distance of 15.71 feet (the chord bears North 46°37'48"East 14.14 feet) to the POINT OF BEGINNING.

Containing 22 square feet.

REGISTERED PROFESSIONAL LAND SURVEYOR

OREGON JULY 25, 1991 MARK A. HAWKINS 2503

Jam A. Hawkin

EXPIRES 06/30/13

50.00


EAST BURNSIDE ST.

N. 88 '21 '52 "W. 16, 68

POB

R/W 7482-01

NE/SE 50's BIKEWAY PROJECT 1N2E31DB 16700 5255 E. BURNSIDE ST.



June 14, 2012



1"

= 30'

SCALE:

R/W 7482-02 NE/SE 50's BIKEWAY PROJECT 1N2E31DB 16100 STREET DEDICATION

EXHIBIT A

A portion of Lot 15 of the duly recorded plat of Melrose, situated in Southeast one-quarter of Section 31, Township 1 North, Range 2 East of the Willamette Meridian, City of Portland, County of Multnomah and State of Oregon, more particularly described as follows:

BEGINNING at the intersection of the north line of East Burnside St. and the east line of N.E. 53^{rd} Avenue;

Thence North $01^{\circ}37'42$ "East, along the east line of N.E. 53^{rd} Ave. a distance of 1.74 feet to a point

Thence South 88°21'52"East, parallel with the north line of East Burnside St. a distance of 9.83 feet to a point;

Thence South 01°38'08"West, at right angles to the north line of East Burnside St. a distance of 1.74 feet to said north line;

Thence North 88°21'52"West along said north line a distance of 9.83 feet to the POINT OF BEGINNING.

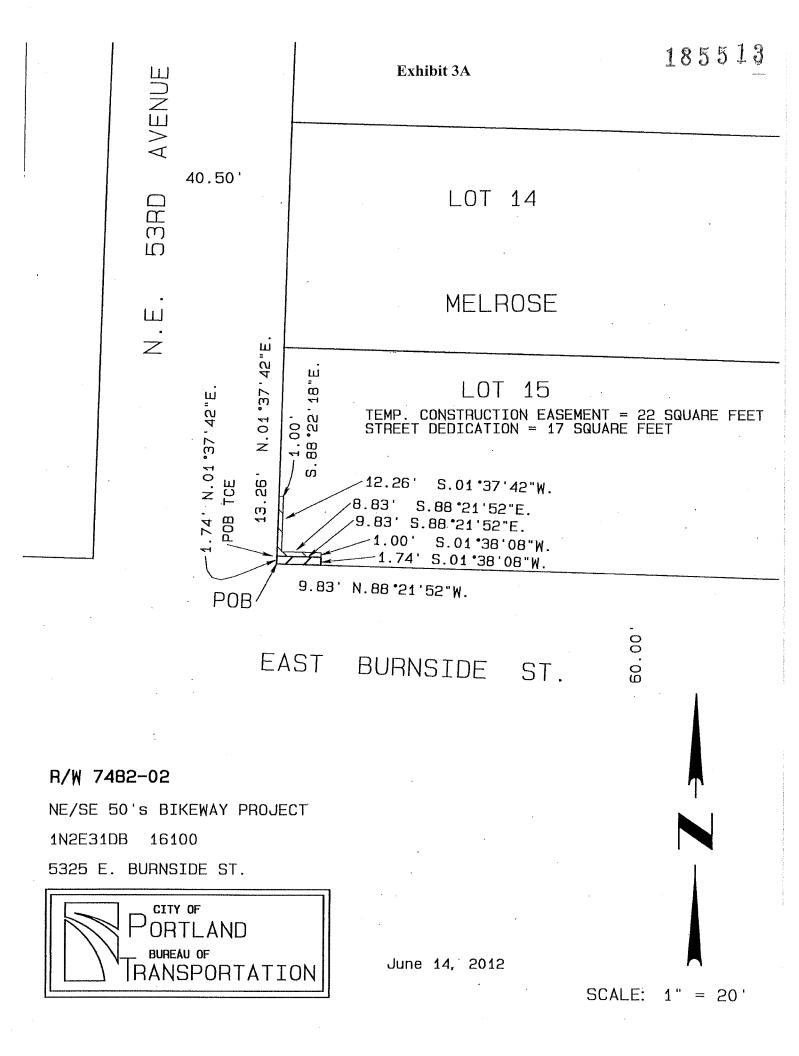
Containing 17 square feet.

REGISTERED PROFESSIONAL LAND SURVEYOR

OREGON
JULY 25, 1991
MARK A. HAWKINS
2503

March Huban

EXPIRES 06/30/13



R/W 7482-02 NE/SE 50's BIKEWAY PROJECT 1N2E31DB 16100 TEMPORARY CONSTRUCTION EASEMENT

EXHIBIT A

A portion of Lot 15 of the duly recorded plat of Melrose, situated in Southeast one-quarter of Section 31, Township 1 North, Range 2 East of the Willamette Meridian, City of Portland, County of Multnomah and State of Oregon, more particularly described as follows:

Commencing at the intersection of the north line of East Burnside St, and the east line of N.E. 53rd Avenue;

Thence North $01^{\circ}37'42"$ East, along the east line of N.E. 53^{rd} Ave. a distance of 1.74 feet to the POINT OF BEGINNING;

Thence continuing North 01°37'42"East along said east line a distance of 13.26 feet to a point;

Thence South 88°22'18"East, at right angles to said east line a distance of 1.00 feet to a point;

Thence South 01°37'42"West, parallel with said east line, a distance of 12.26 feet to a point;

Thence South 88°21'52"East, parallel with the north line of East Burnside St. a distance of 8.83 feet to a point;

Thence South 01°38'08"West a distance of 1.00 feet to a point;

Thence North 88°21'52"West, parallel with the north line of East Burnside St., a distance of 9.83 feet to the POINT OF BEGINNING.

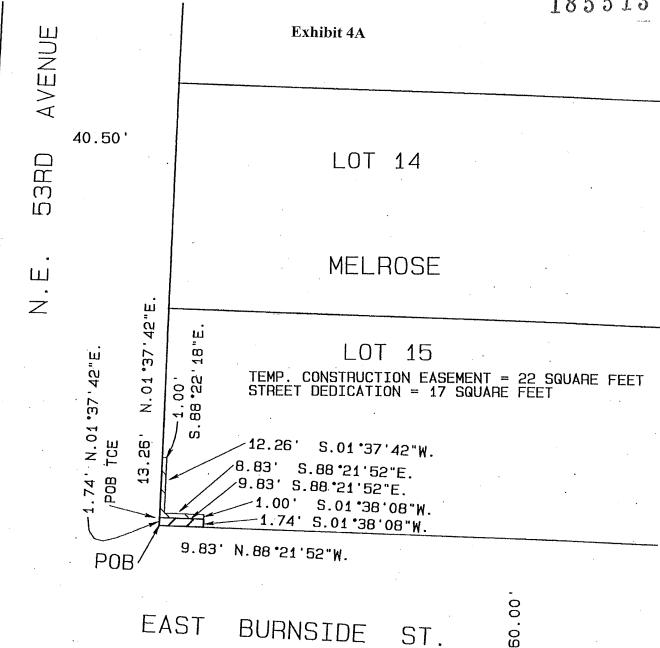
Containing 22 square feet.

REGISTERED PROFESSIONAL LAND SURVEYOR

OREGON JULY 25, 1991 MARK A. HAWKINS 2503

Made A Hawkins


EXPIRES 06/30/13



R/W 7482-02

NE/SE 50's BIKEWAY PROJECT 1N2E31DB 16100

5325 E. BURNSIDE ST.



June 14, 2012



SCALE: 1" = 20'

R/W 7482-03 NE/SE 50's BIKEWAY PROJECT 1N2E31DC 15000 TEMPORARY CONSTRUCTION EASEMENT

EXHIBIT A

A portion of Lot 26 of the duly recorded plat of Melrose, situated in Southeast one-quarter of Section 31, Township 1 North, Range 2 East of the Willamette Meridian, City of Portland, County of Multnomah and State of Oregon, more particularly described as follows:

BEGINNING at the intersection of the north line of S.E. Stark St, and the west line of S.E. 53rd Avenue;

Thence North 01°35'05"East, along the west line of S.E. 53rd Ave. a distance of 5.00 feet to a point;

Thence North 88°23'34"West, parallel with the north line of S.E. Stark St. a distance of 1.40 feet to a point;

Thence South 01°35'05"West, parallel with the west line of S.E. 53rd Ave. a distance of 5.00 feet to the north line of S.E. Stark St.;

Thence South 88°23'34"East along said north line a distance of 1.40 feet to the POINT OF BEGINNING.

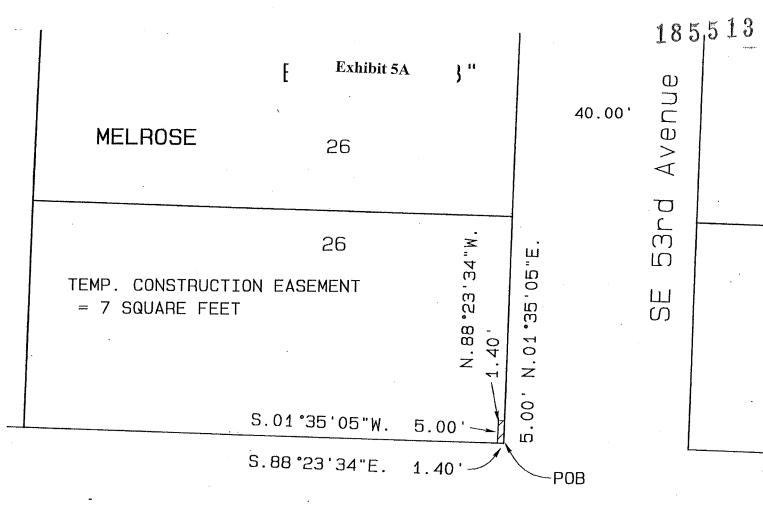
Containing 7 square feet.

REGISTERED PROFESSIONAL LAND SURVEYOR

OREGON
JULY 25, 1991
MARK A. HAWKINS
2503

Mare A. Hawkin

EXPIRES 06/30/13




60.00

SE Stark Street

R/W 7482-03

NE/SE 50's BIKEWAY PROJECT 1N2E31DC 15000 5253 S.E. STARK ST.



June 14, 2012



SCALE: 1" = 20'