Willamette River Recreation Strategy













Given...

Watershed care
Stormwater management
+ Big Pipe's completion
cleaner Willamette now

Portland Plan
River Plan
+ Central City 2035 Plan

better Willamette ahead

... it's a great time to revisit and reaffirm
Portland's Willamette River recreation needs

Willamette River Recreation Strategy











Willamette River Recreation Strategy
Public Boating Facilities

February 2012





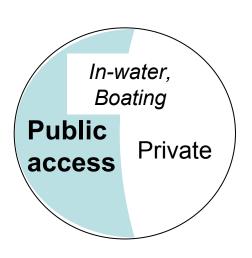


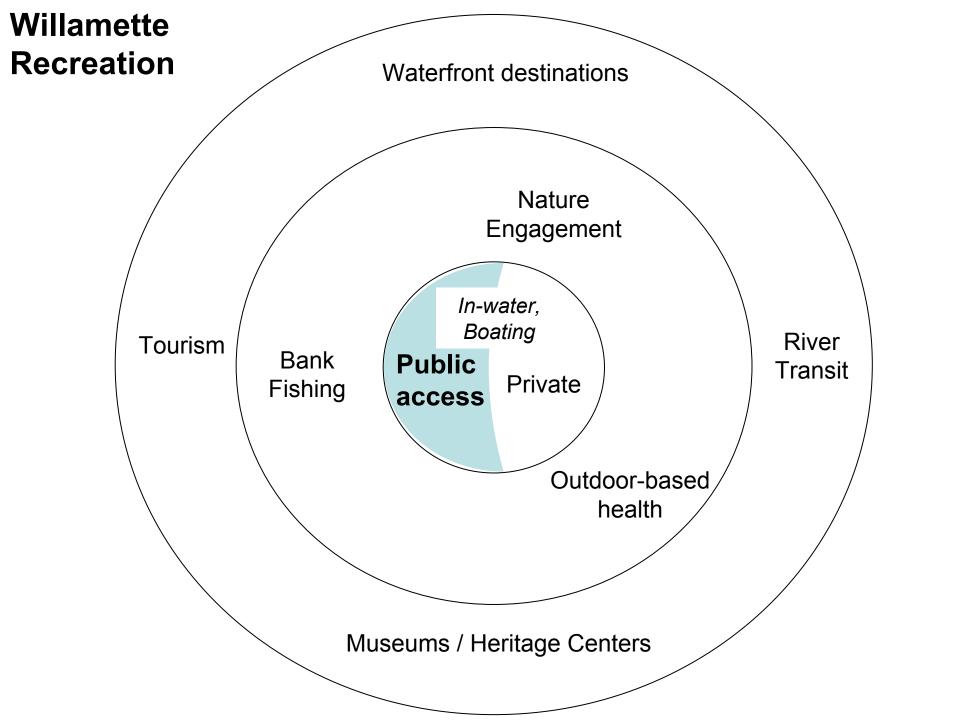


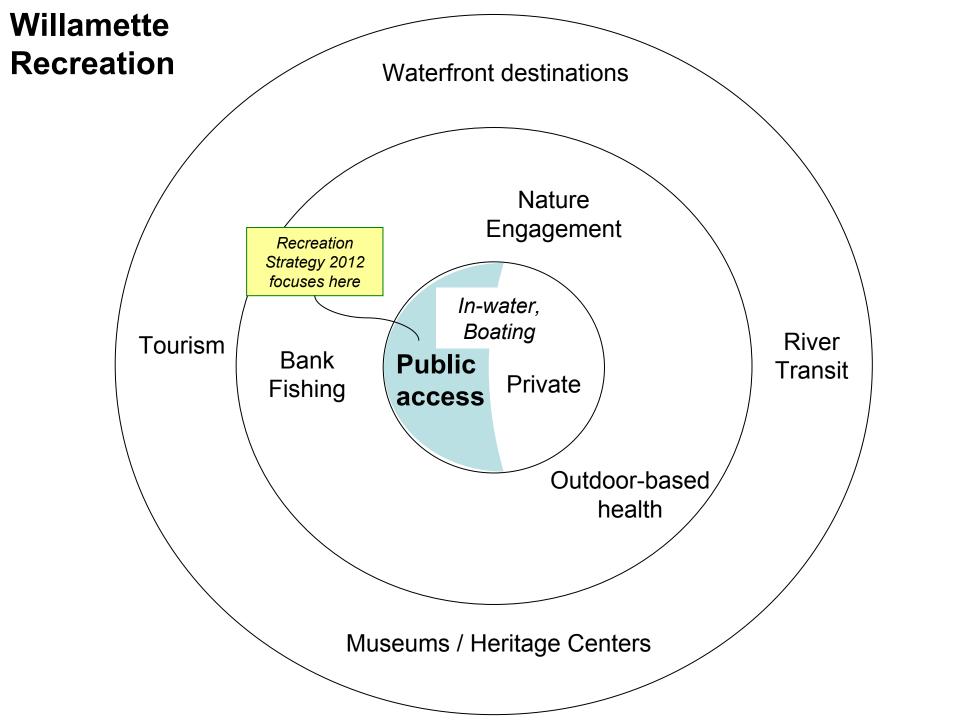
Willamette River Recreation Strategy

- Articulates City's comprehensive vision
- Documents recreation uses, trends & needs
- Zeros-in on <u>public</u> facilities
- Stresses importance of serving both recreational & environmental needs.
- Priority "To Do" list for next 15 years.


Willamette Recreation







Factors Shaping the Strategy






Cleaner River

Growing Demand

Aging Facilities




Stewardship

Habitat Loss


Species Safeguards /

Permitting Environment


Integrated, Comprehensive Strategy



Information Shaping the Strategy

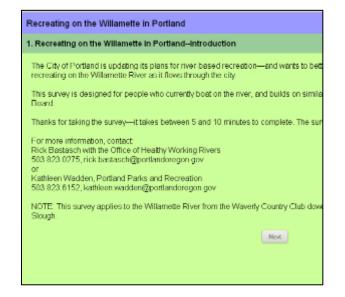


2006 Water Recreation Report



Marine Board information

- Columbia & Willamette: most-boated waterbodies in Oregon
- Multnomah one of busiest boating counties
- Portland's Willamette: one of the few spots where boating is increasing for all segments



City on-line surveys

- 1,800 responses
- 2,500 comments

What We Heard

- Important to serve <u>full range</u> of river recreation experiences
- Take care of the facilities we already have
- River recreation and river stewardship can and should work together.
- More education and enforcement

River Recreation Vision and Goals


Vision

A clean and healthy Willamette River is the pride of Portlanders who fish, paddle, sail, pleasure-boat, swim, experience nature, and sightsee on its waters.

Goals

- Increase enjoyment of, and direct experience with, the Willamette.
- Bring people closer to the river to foster an improved understanding of river history, economy, and ecology.
- Manage recreation in concert with other City priorities to secure a net improvement in river health
- Provide for safe, enjoyable, and valuable on-water recreational experiences for all uses.

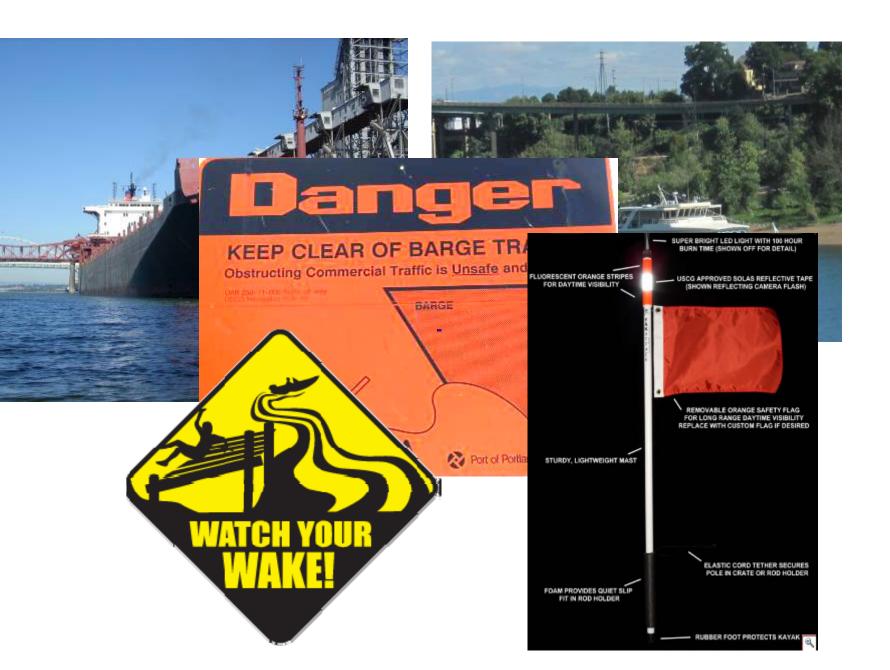
Traditional Uses



Newer Uses



Safe Uses



Strategy Summary

- Portland's PUBLIC river recreation infrastructure:
 - inspired, but aging, patchwork of facilities...
 - ... built for different reasons,
 - ...at different times.
- To-date, there has been no unifying framework to:
 - guide City investment in maintenance, operations, or expansion;
 - help manage river user conflicts; or
 - track how Portlanders use, and want to use, the River.



Strategy Summary

- re-emphasizes City policy to <u>encourage thoughtful recreational use</u> of the Willamette;
- focuses on <u>public recreational boating facilities</u> ...;
- as a <u>singular community asset that must be managed as a system;</u>
- calls out the <u>regional importance</u> of river recreation in the Portland area
- puts a premium on taking care of the facilities we already have;
- targets a handful of new or expanded facilities in the next 15 years;
- emphasizes the need for <u>new strategies and partnerships to fund</u> improvements;
- establishes a river recreation advisory group;
- sets forth detailed <u>guidelines for building boating facilities</u> that minimize impacts to fish and wildlife habitat.

Environmental Guidelines (content)

- Integrate dock & facilities planning, citywide;
- Assure existing facilities are well-used before adding new;
- Avoid high-value habitat;
- Minimize impacts through design;
- Mitigate, inc. by removing overwater structures
 - City's 2011 GIS-based overwater structure inventory
 - Piling inventory on-going
- Public education

Major Goal: assure people enjoy the river by practicing environmental responsibility.



Environmental Guidelines (meaning)

- Getting people to the River is an important priority of the City of Portland.
- We're taking a <u>very careful</u> approach to in-water structures by:
 - making the best use of what we already have, and
 - ID-ing just 3 new dock-related sites over the next 15 years
- When we do build docks, we will be rigorous in siting and design, using latest info from natural resource agencies.
- This is our good faith effort to safeguard our river environment while meeting recreational demand...
- ...and hopefully bodes well for improved program alignment.

Recommendations for next 5 to 15 years



Improve Existing Facilities

- Willamette Park boat ramp: dredge and repair toe ramp and debris boom
- Replace Swan Island boat ramp boarding float
- Renovate Cathedral Park boat ramp facility & implement Park Master Plan
- Replace dock at Sellwood Riverfront Park
- Repair McCarthy Park's non motorized river access points

Recommendations for next 5 to 15 years







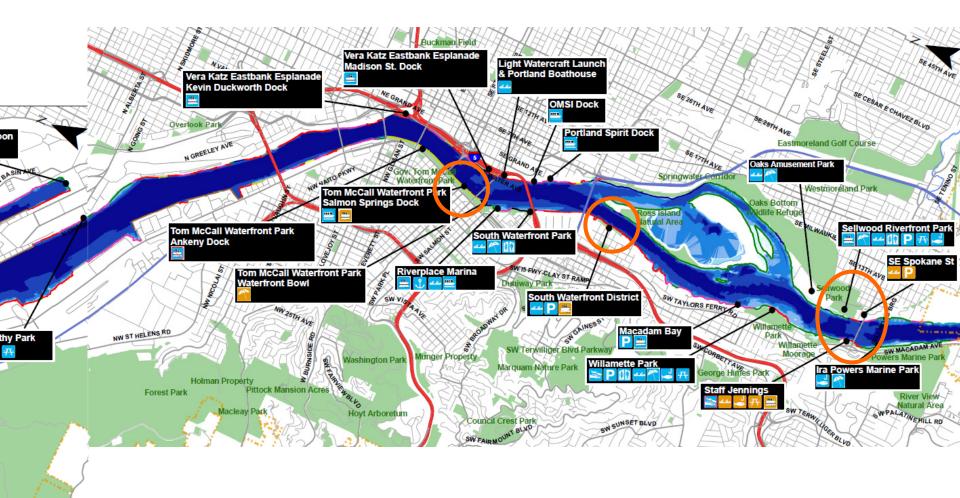


Develop New Facilities for Anticipated Recreation Demands

- Replace Ankeny Dock in downtown Portland
- Build a new dock in the South Waterfront District
- "By water" destinations
- Explore SE Spokane Street light watercraft launch
- Investigate Staff Jennings site for dock, beach launch, park
- Promote Waterfront Park "Hawthorne Bowl" beach access



Areas for potential new facilities



Recommendations for next 5 to 15 years



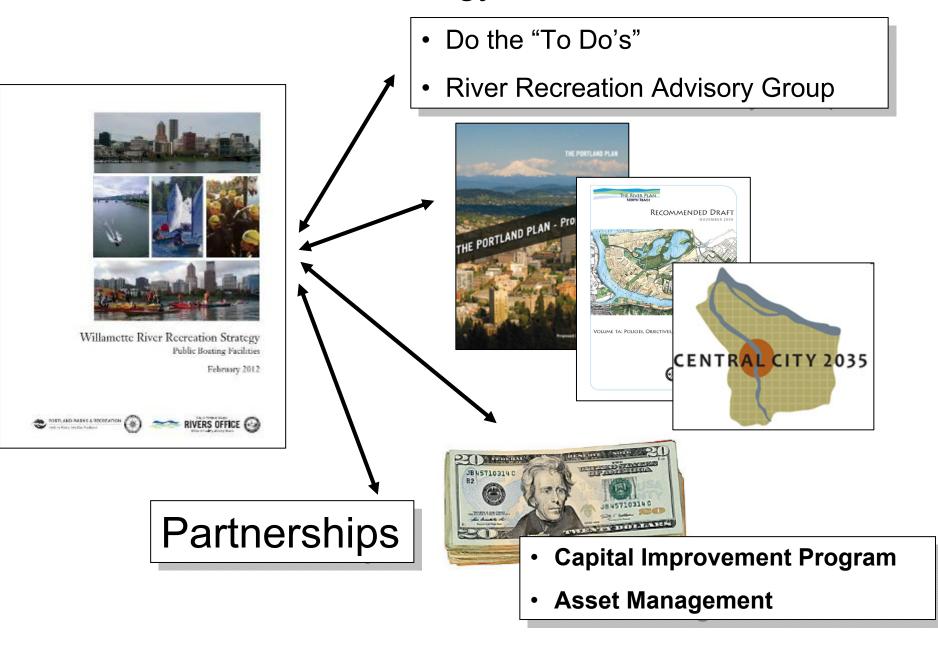




Coordination & Education Needs


- Collaborate to enhance waterway enforcement
- Improve education & recreation programs (inc. riverbank clean-up, safe boating & river stewardship).
- Get better information:
 - river use (demand, trends, recreation preferences);
 - river recreation economic impacts.
- Develop asset management plan; formulate partnership-based funding plan.
- Establish river recreation advisory group.

Strategy Roles



Willamette Recreation Strategy Partnerships















cland Boathouse









COLUMBIA CROSSINGS





Property of University of Washington Libraries, Special Collections Division

