Resolution of Intent Hearing

NE ALBERTA STREET PHASE I Local Improvement District Resolution of Intent Hearing

Bureau of Transportation

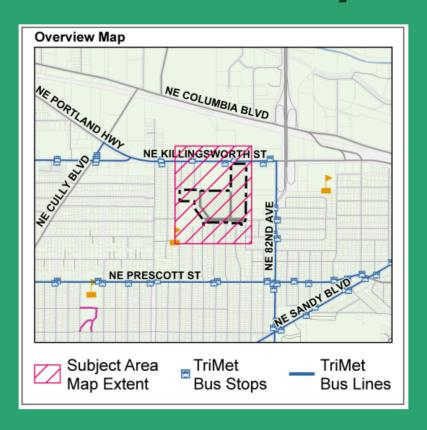
August 4, 2010





Resolution of Intent Hearing

Overview Map



Project Geography - Project in Cully Neighborhood

Resolution of Intent Hearing

2030 Bike Network: Cully Blvd. to 82nd



NE Alberta Street Bike Connection Project Begins Eastern Portion of Connection

Resolution of Intent Hearing

Project Support

Project Scope as Petitioned

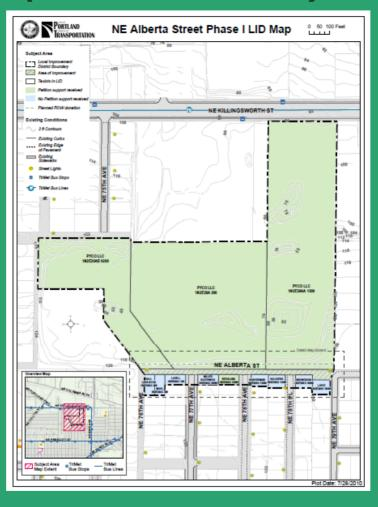
- NE 76th Avenue to NE 79th Avenue (Full 28'-Wide Street Improvements)
- No Improvements East of NE 79th Avenue
- 79.7% Petition and Total Support (2 P.O.s)
- 20.3% Nonsupport (8 Property Owners)

Project Scope as Proposed Per Substitute

- NE 76th Avenue to NE 79th Avenue (Mostly 20'-Wide Partial Street Improvements)
- + Improvements 120' East of 80th to 82nd (20'-Wide Partial Street Improvements)
- 100% Petition Support from 3 Property Owners

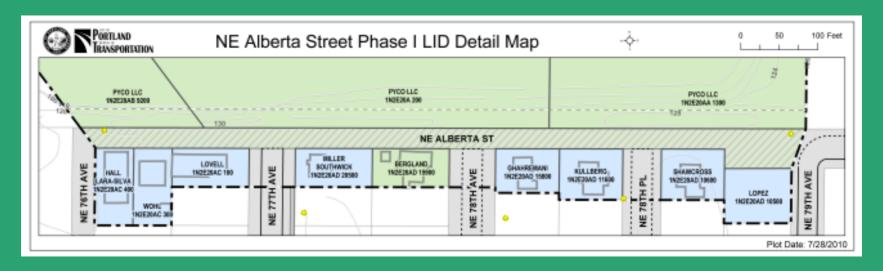
Resolution of Intent Hearing

Local Improvement District Overview Map (As Petitioned)



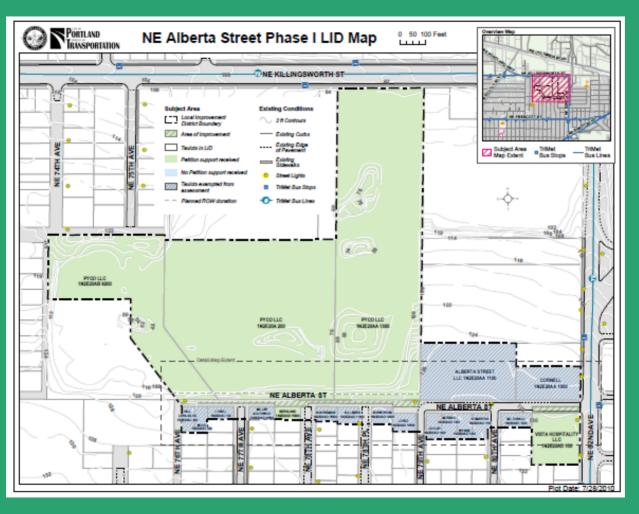
Resolution of Intent Hearing

Local Improvement District Detail Map (As Petitioned)



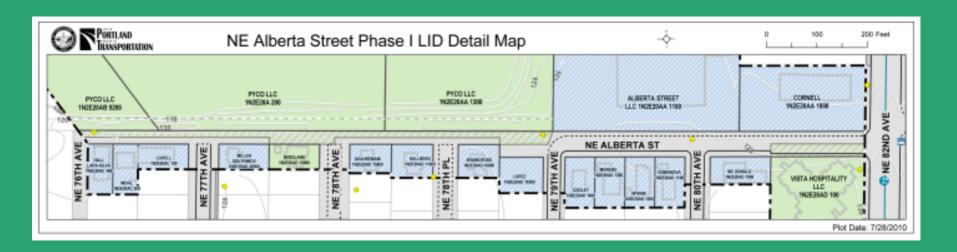
Resolution of Intent Hearing

Local Improvement District Overview Map (As Proposed Per Substitute)



Resolution of Intent Hearing

Local Improvement District Detail Map (As Proposed Per Substitute)



Resolution of Intent Hearing

NE Alberta Street Looking East from NE 76th Avenue (Day)



Resolution of Intent Hearing

NE Alberta Street Looking East from NE 78th Avenue (Night)



Resolution of Intent Hearing

Sacajawea Park NE 76th Ave. Looking South from Alberta St.



Resolution of Intent Hearing

Sacajawea Park Looking West at Park from NE 76th Avenue

