

ΜΕΜΟ				
DATE:	April 12, 2022			
TO:	City Council			
FROM:	Daniel Soebbing, City Planner, Project Manager			
	Emma Kohlsmith, Environmental Planner			
CC:	Eric Engstrom			
SUBJECT:	Edits to Natural Resource Mapping – Part 2			

Ezone Project staff received a last-minute request to review the draft ezones that are mapped on Water Bureau facilities in 15 different locations around the Ezone Project area. After reviewing the natural resource mapping on the various sites, project staff are proposing 9 edits to vegetation mapping. The proposed edits would improve the accuracy of the natural resource mapping. If the amended natural resource mapping is approved, the draft ezones will be amended to reflect the changes in the natural resource mapping. The proposed amendments to the natural resource mapping are detailed in the following memo. The memo consists of a table that lists each of the proposed vegetation edits, and maps that demonstrate the nature and location of the proposed edits.

Map Page Num	ber Property Owner	Property Owner	Property Address	State ID	Testified	Resource Site	Natural Resource	Protection Decisions	Site Visit Date	Site Visit Results
	Last Name	First Name					Features			
Page 1-2	City of Portland		SW Marquam Hill Rd	1S1E09BD 6500	No	SW9	Forest Vegetation	Apply the highest level of protection (p zone) forest vegetation in Marquam Park.	Remote correction. Completed by staff using LiDAR and aerial imagery	Remap forest vegetation to exclude a single line of trees and low structure canopy.
Page 3-4	City of Portland		SW Broadway Dr	1S1E09BD 6500	No	SW9	Forest Vegetation	Apply a lower level of protection (c zone) forest vegetation contiguous to streams.		Remap forest vegetation to exclude an area that is clearly and obviously not covered by forest canopy.
Page 5-6	City of Portland		SW Gibbs St	1S1E10 600	No	SW10	Forest Vegetation	Apply a lower level of protection (c zone) forest vegetation contiguous to streams, and to forest vegetation on steep slopes contiguous to Barbur Blvd		Edit forest vegetation mapping to reflect a gap in the forest canopy. It is clearly visible in the aerial imagery and street view images that the trees on the north side of SW Gibbs St are separate from the larger forest patch.
Page 7-8	City of Portland		NW Alexandria	1N1E30D 100	No	FP28	Forest Vegetation Stream Riparian Area		Remote correction. Completed by staff using aerial imagery.	Edit forest vegetation mapping to follow dripline of forest vegetation.
Page 9-10	City of Portland		3229 NW Monte Vista Ter	1N1E32CB 100	No	SW3	Forest Vegetation	Apply the highest level of protection (p zone) to forest vegetation in Forest Park.	Remote correction. Completed by staff using aerial imagery.	Edit forest vegetation mapping to follow dripline of forest vegetation.
Page 11-12	City of Portland		SE Tenino Ct	12E28AB01200	No	BL1	Forest Vegetation	Apply a lower level of protection (c zone) to forest vegetation.	Remote correction. Completed by staff using aerial imagery.	Edit forest vegetation mapping to exclude areas that clearly and obviously are not covered by forest canopy.
Page 13-14	City of Portland		11525 NW WILLALATIN RD	1N1W10D 500	No	FP9	Forest Vegetation Herbaceous Vegetation	Apply the highest level of protection (p zone) to all vegetation in Forest Park.	Remote correction. Completed by staff using aerial imagery.	Explanation: Edit forest and herbaceous vegetation to exclude areas that are not covered by vegetation.
Page 15-16	ODOT		3536 NE ROCKY BUTTE RD	1N2E21D 200	No	EB11	Forest Vegetation Steep Slopes	Apply the highest level of protection (p zone) to forest vegetation on steep slopes. Apply a lower level of protection (c zone) to forest vegetation not on steep slopes.	Remote correction. Completed by staff using aerial imagery.	Edit forest vegetation mapping to exclude areas that clearly and obviously are not covered by forest canopy.
Page 17-18	City of Portland		Powell Butte	1S2E12 700	No	JC23	Forest Vegetation Herbaceous Vegetation	Apply the highest level of protection (p zone) to forest vegetation. Apply a lower level of protection (c zone) to all other vegetation.	Remote correction. Completed by staff using aerial imagery.	Edit forest vegetation mapping to exclude non-vegetated gravel and paved areas.







Natural Resources - Before 1S1E09BD 6500












Natural Resources - After 1S1E09BD 6500

Explanation: Edit forest vegetation mapping to exclude a narrow line of trees and low structure vegetation that are not contiguous to the larger forest patch.

#### Legend









Natural Resources - Before 1S1E09AB 1700



#### April 12, 2022





Natural Resources - After 1S1E09AB 1700

Explanation: Edit forest vegetation mapping to exclude an area that is clearly not covered by forest canopy.





April 12, 2022





Natural Resources - Before 1S1E10 600

Legend



April 12, 2022





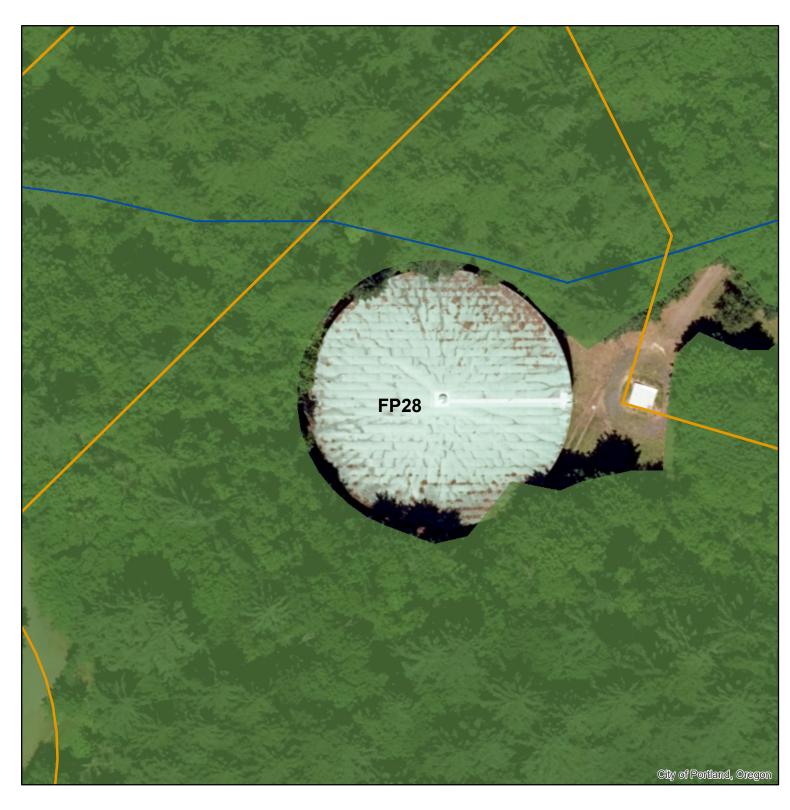
Natural Resources - After 1S1E10 600

Explanation: Edit forest vegetation mapping to reflect a gap in the forest canopy. It is clearly visible in the aerial imagery and street view images that the trees on the north side of SW Gibbs St are separate from the larger forest patch.

Legend



April 12, 2022






Natural Resources - Before 1N1E30D 100












Natural Resources - After 1N1E30D 100

Explanation: Edit forest vegetation mapping to follow dripline of canopy.

# Legend






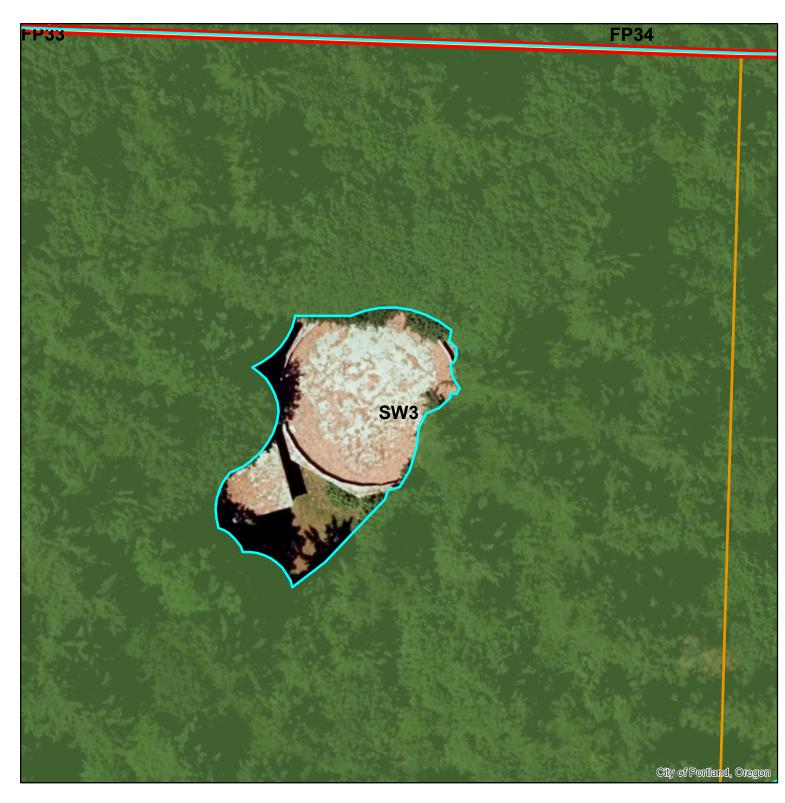




Natural Resources - Before 1N1E32CB 100









Natural Resources - After 1N1E32CB 100

**Explanation: Edit forest vegetation** mapping to follow dripline of canopy.

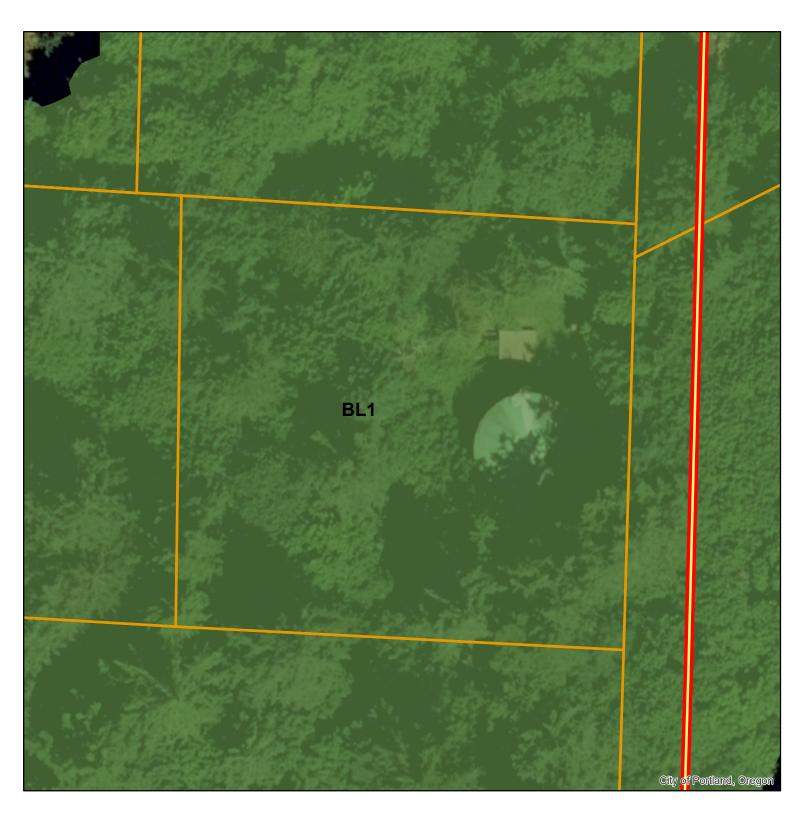


0



April 12, 2022 The information on the map was derived from digital databases Care was taken in the creation of this map but it is provided "as is". The City of Portland ensures meaningful access to city programs, services, and activities to comply with Civil Rights Title VI and ADA Title II laws and reasonably provides: translation, interpretation, modifications, accommodations, alternative formats, auxiliary aids and services. To request these services, contact 503-823-7700, City TTY 503-823-6868, Relay Service: 711. 30 60 Feet


Page 10

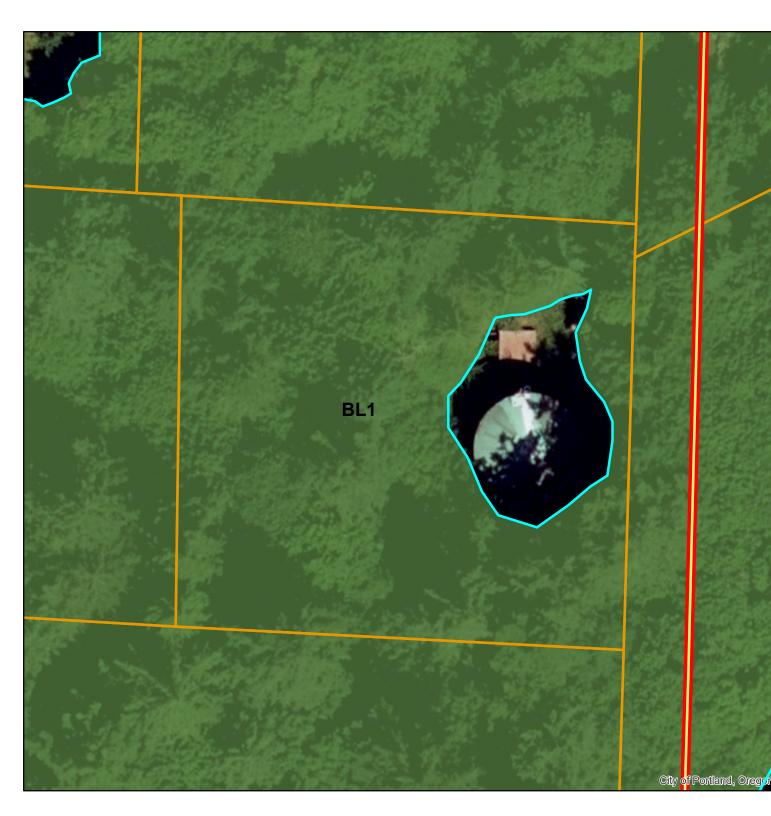




Natural Resources - Before 12E28AB01200









Natural Resources - After 12E28AB01200

Explanation: Edit forest vegetation mapping to exclude areas that clearly and obviously are not covered by forest canopy.



woodland

shrubland

herbaceous

DRAFT







Natural Resources - Before 1N1W10D 500

Legend taxlots


forest

woodland

shrubland

herbaceous

DRAFT





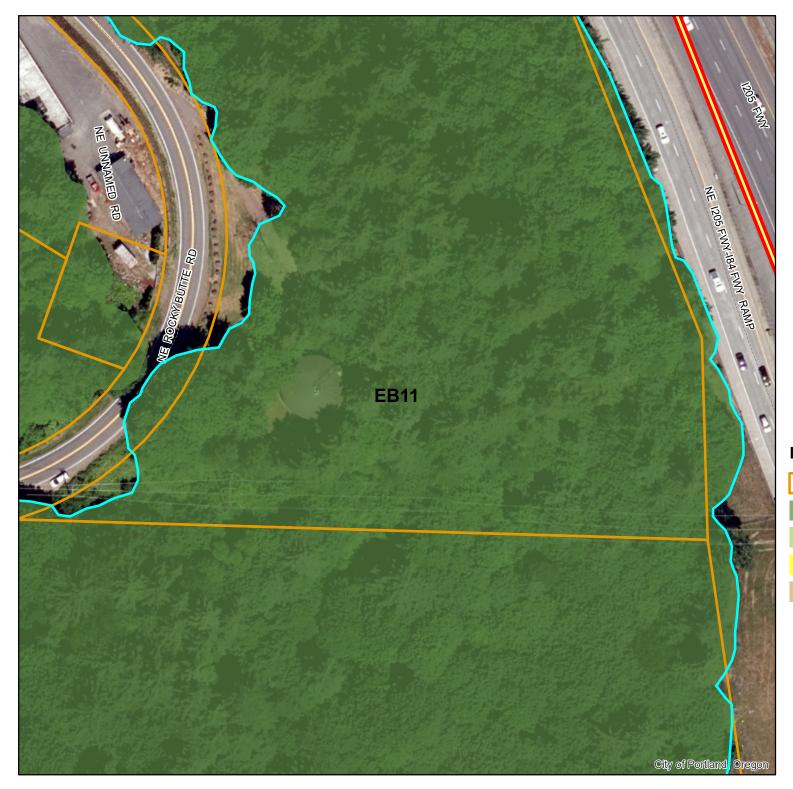


Natural Resources - After 1N1W10D 500

Explanation: Edit forest and herbaceous vegetation to exclude areas that are not covered by vegetation.





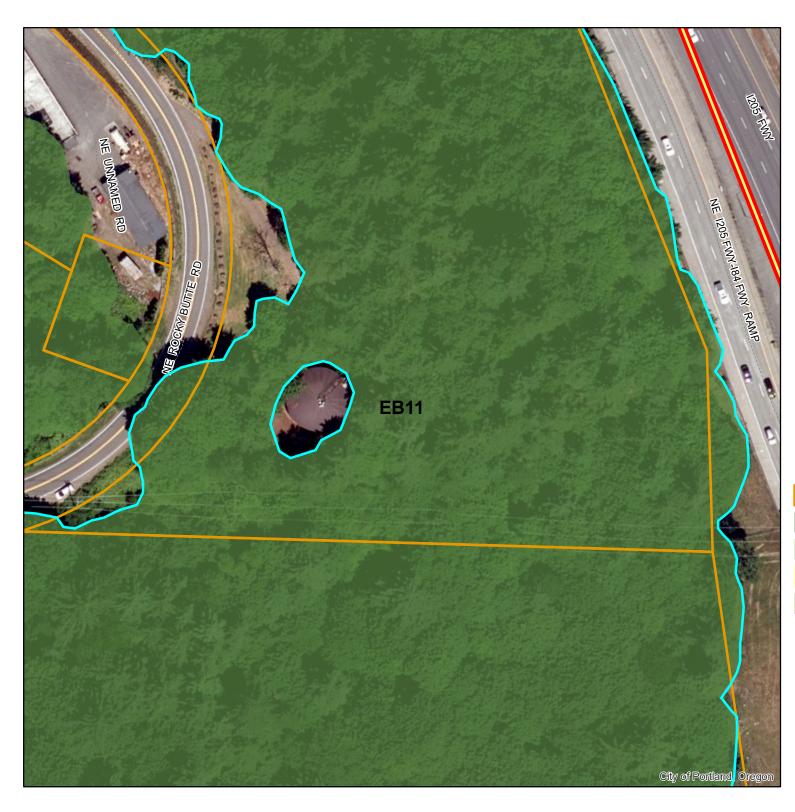




Natural Resources - Before 1N2E21D 200



#### April 12, 2022



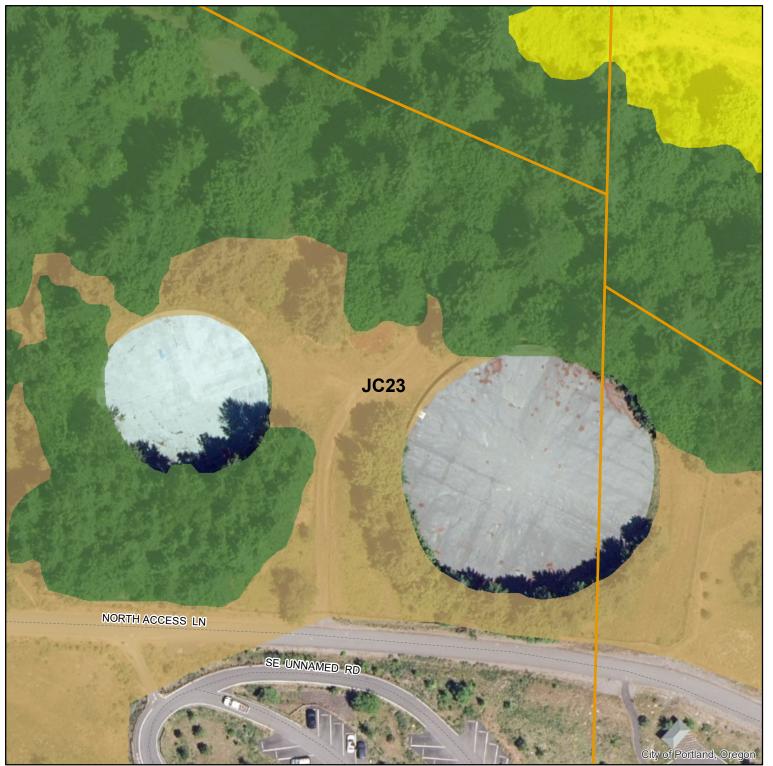


Natural Resources - After 1N2E21D 200

Explanation: Edit forest vegetation to exclude areas that are not covered by tree canopy.







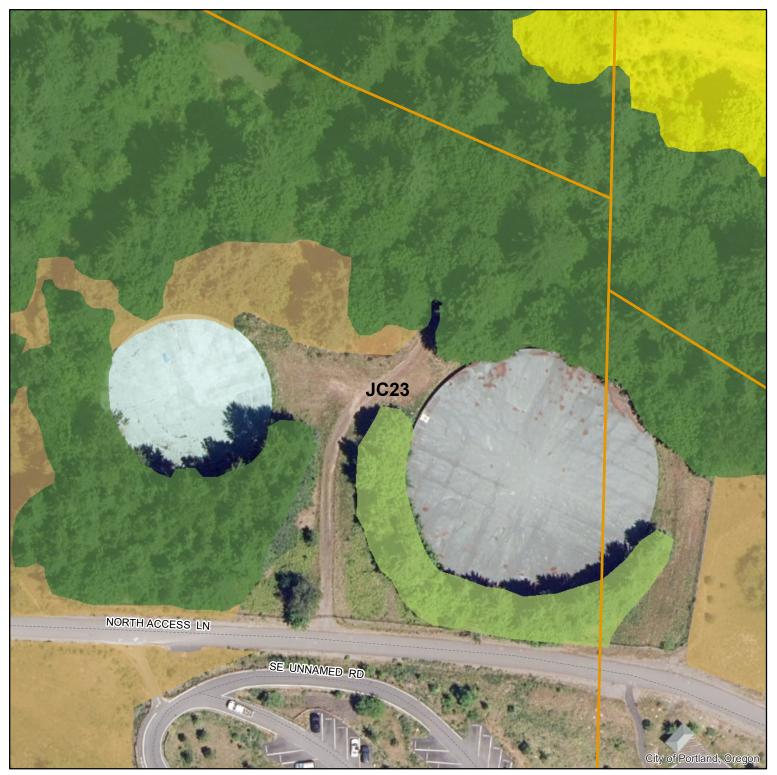


Natural Resources - Before 1S2E12 700

Legend



April 12, 2022





Natural Resources - After 1S2E12 700

Explanation: Edit vegetation mapping to exclude gravel covered areas and paved streets.

## Legend



April 12, 2022