



**Project Advisory Committee** 

June 28, 2021



Bureau of Planning and Sustainability Innovation. Collaboration. Practical Solutions.

# Agenda

Time	Agenda Item
6:00 p.m.	Welcome and opening remarks
6:10 p.m.	Introductions
6:20 p.m.	Public comment
6:25 p.m.	Presentation: Project Recap, Existing Conditions
7:00 p.m.	Small Group Break Out Discussion
7:20 p.m.	Presentation: Public Involvement Plan
7:45 p.m.	Group discussion, wrap up, next steps



Bureau of Planning and Sustainability Innovation. Collaboration. Practical Solutions. Lower SE Rising Area Plan



## **Opening Remarks**

- Doodle Poll results for the preferred standing meeting date were on the fourth Monday of the month with the third Monday being a close backup
- Proposed Fall meeting dates:
  - September 27, 2021 (4<sup>th</sup> Monday)
  - November 15, 2021 (3<sup>rd</sup> Monday)
- Committee Charter and Bylaws feedback?







Bureau of Planning and Sustainability Innovation. Collaboration. Practical Solutions.

### Lower SE Rising Area Plan



## **City and Agency Staff Introductions**

## **Project Team Introductions**

- Bureau of Planning and Sustainability (BPS) staff Marty Stockton, Bill Cunningham, Eric Engstrom, and Andrea Pastor
- Portland Bureau of Transportation (PBOT) staff Bryan Poole, Mauricio Leclerc, Zef Wagner, Corrine Montana, and Shane Valle
- Oregon Department of Transportation (ODOT) staff Hector Rodriguez-Ruiz
- Oregon Summer Fellow: Scott Goodman

Comments/questions can be shared directly to Bryan and Marty via email



Bureau of Planning and Sustainability Innovation. Collaboration. Practical Solutions. Lower SE Rising Area Plan



## **Project Advisory Committee Introductions**

- Name and Preferred Pronoun (if comfortable)
- Neighborhood or relationship to the Project Area?
- Favorite way to stay cool during this heat wave?





Bureau of Planning and Sustainability Innovation. Collaboration. Practical Solutions.

#### Lower SE Rising Area Plan



# **Public Comment**



Bureau of Planning and Sustainability Innovation. Collaboration. Practical Solutions. Lower SE Rising Area Plan



# Presentation: Existing Conditions Atlas



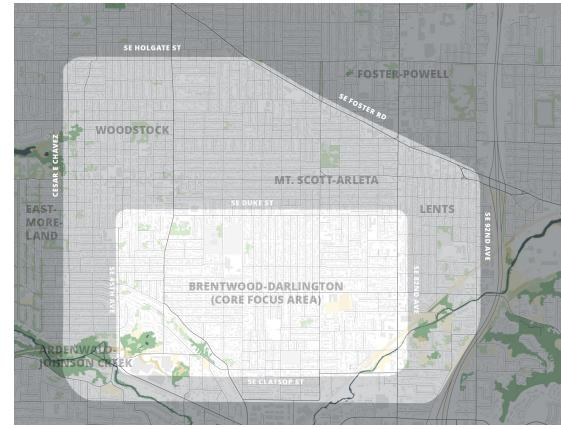
Bureau of Planning and Sustainability Innovation. Collaboration. Practical Solutions. Lower SE Rising Area Plan



## **Overview of Lower SE Rising Area Plan**

## **Project Goal and Study Area**

The goal of this plan is to develop strategies to increase livability and housing stability, as well as improve access to employment, schools, local services and amenities, and recreational opportunities.



Lower SE Rising Focus Area



Bureau of Planning and Sustainability Innovation. Collaboration. Practical Solutions.

### Lower SE Rising Area Plan



## **Existing Conditions Atlas Overview**

- Atlas provides a snapshot of the existing conditions in the project area
- Provides a baseline overview of the land use and transportation conditions
- Information on who lives/works in the area, mix of uses/zoning, land use characteristics, transportation volumes, street classifications, cross sections, travel networks, and more
- Draft will be shared with committee members following the meeting





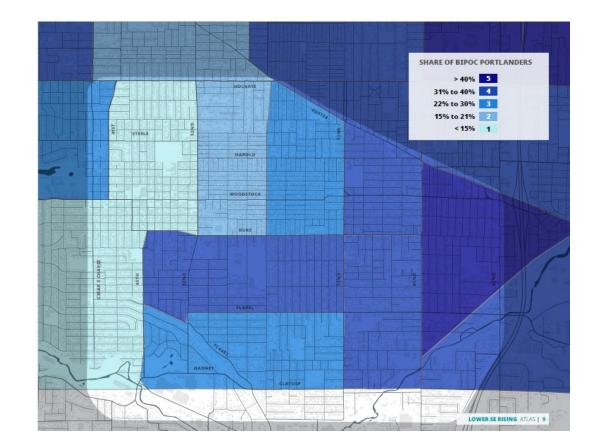
Bureau of Planning and Sustainability Innovation. Collaboration. Practical Solutions.

### Lower SE Rising Area Plan



RACE / ETHNICITY	Lower So	outheast	City of Portland		
	2010	2019	2010	2019	
Total population	32,536	36,222	566,686	645,291	
White	72%	68%	73%	71%	
Asian	11%	11%	7%	8%	
Black	2%	2%	6%	6%	
Hawaii or PI	0%	1%	1%	1%	
Hispanic/Latino	10%	11%	9%	10%	
Native American	1%	1%	1%	1%	
Two or more races	3%	5%	4%	5%	

Source: US Census Bureau, 2019 American Community Survey 5-year estimate





Bureau of Planning and Sustainability Innovation. Collaboration. Practical Solutions.

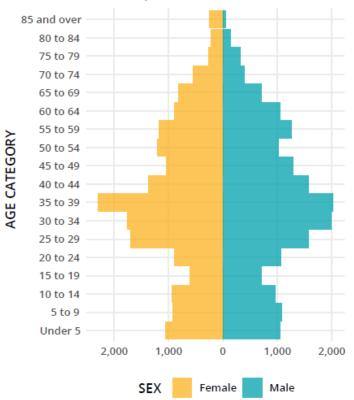
#### Lower SE Rising Area Plan



AGE DISTRIBUTION	Lower So	outheast	City of Portland		
	2010	2019	2010	2019	
Youth <18	23%	19%	19%	18%	
Age 18 to 34	69%	70%	70%	69%	
Age 35 to 64	30%	33%	30%	30%	
Elders 64+	8%	10%	10%	13%	

Source: US Census Bureau, 2019 American Community Survey 5-year estimate

Population Pyramid (Age by Sex) Lower SE, 2019



Source: 2015-2019 ACS 5-year estimates, Table B01001.



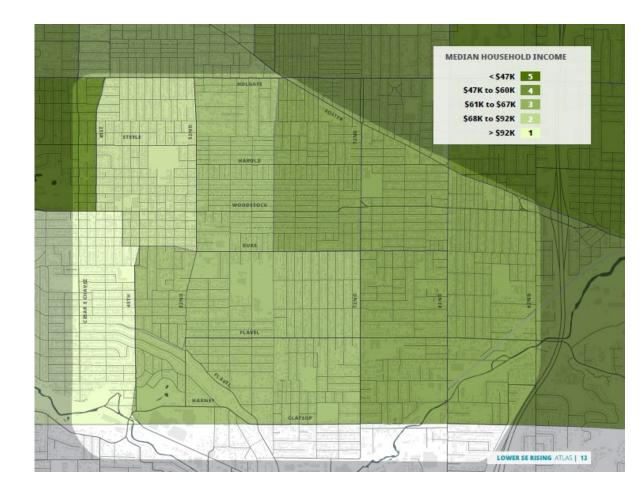
Bureau of Planning and Sustainability

Innovation. Collaboration. Practical Solutions.

### Lower SE Rising Area Plan

HOUSEHOLD COMPARISION	Lower Southeast		City of Portland	
	2010	2019	2010	2019
Total number of households	12,891	13,698	244,803	268,718
Family households	60%	60%	51%	51%
Married couple family households	42%	43%	37%	38%
Other family type family households	17%	18%	14%	13%
Non-family households	40%	40%	49%	49%
Living alone	28%	26%	36%	34%
Not living alone	12%	14%	13%	15%
Single parents with own kids <18	16%	15%	16%	13%
Married couple with own kids <18	31%	28%	30%	30%

Source: US Census Bureau, 2019 American Community Survey 5-year estimate





Ę

Bureau of Planning and Sustainability Innovation. Collaboration. Practical Solutions.

#### Lower SE Rising Area Plan



EDUCATIONAL ATTAINMENT	Lower Southeast		City of Portland	
	2010	2019	2010	2019
Less than High School diploma	16%	<b>V</b> 11%	10%	▼ 8%
High School diploma	27%	▼ 21%	19%	▼ 15%
Some college or associate's degree	33%	▼ 30%	29%	▼ 27%
Bachelor's degree	17%	<b>A</b> 25%	25%	▲ 30%
Master's degree or higher	6%	🔺 13%	16%	▲ 20%

HOUSING TENURE	Lower Southeast		City of F	ortland
	2010 2019		2010	2019
Owners	67%	66%	55%	53%
Renters	33%	34%	45%	47%

Source: US Census Bureau, 2019 American Community Survey 5-year estimate

Source: US Census Bureau, 2019 American Community Survey 5-year estimate

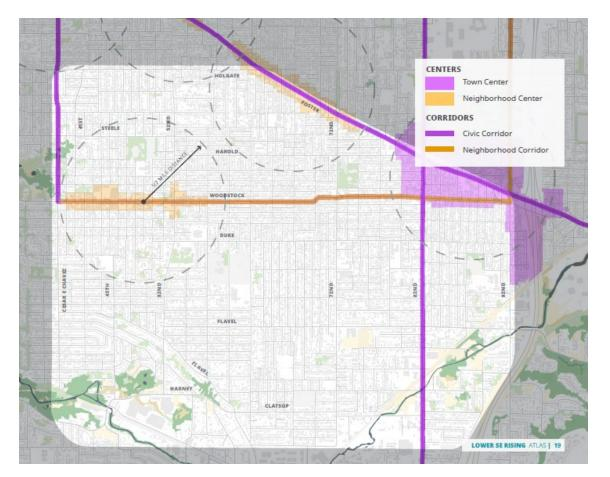
HIGH SCHOOL DIPLOMA OR LESS	Lower Southeast		City of Portland	
BY RACE & ETHNICITY	2010	2019	2010	2019
White alone, not Hispanic	41%	▼ 27%	26%	▼ 19%
Asian alone, not Hispanic	58%	▼ 55%	43%	▼ 40%
Black alone, not Hispanic	39%	▼ 23%	45%	▼ 39%
Hispanic or Latino	64%	▼ 52%	62%	▼ 43%

Source: US Census Bureau, 2019 American Community Survey 5-year estimate



Bureau of Planning and Sustainability Innovation. Collaboration. Practical Solutions. **Lower SE Rising Area Plan** 



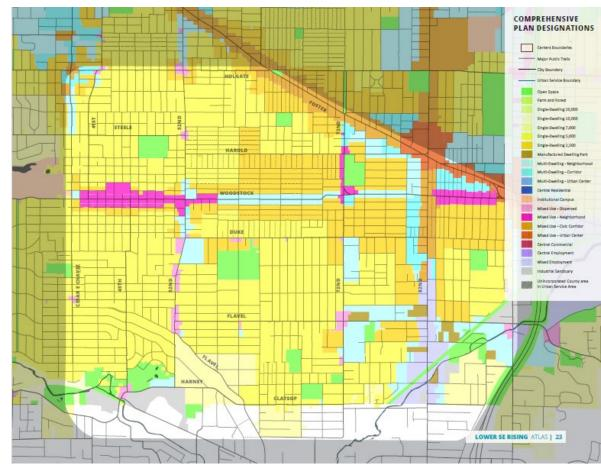




Bureau of Planning and Sustainability Innovation. Collaboration. Practical Solutions.

#### **Lower SE Rising Area Plan**







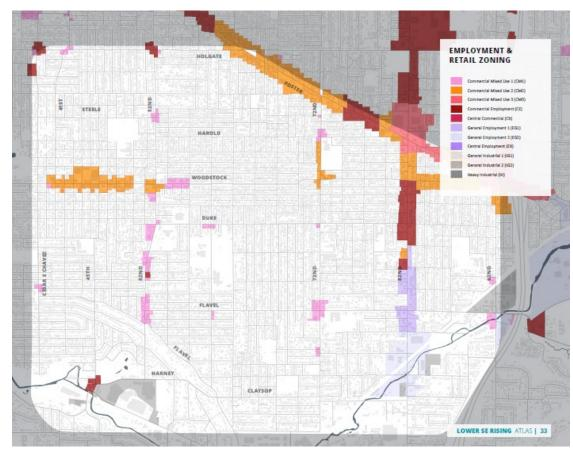


Ę

Bureau of Planning and Sustainability Innovation. Collaboration. Practical Solutions.

#### Lower SE Rising Area Plan







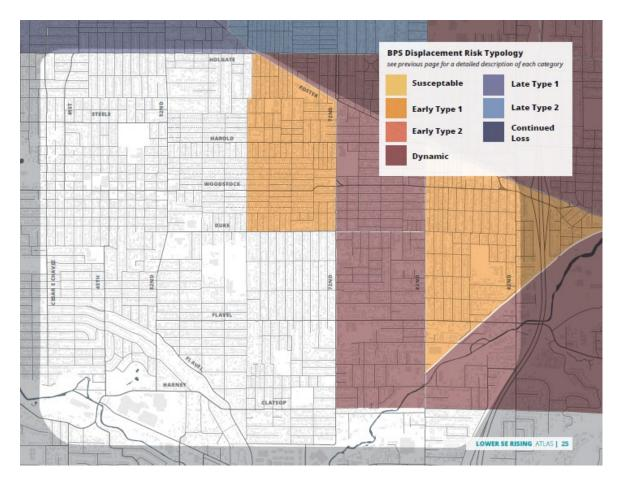


Ē

Bureau of Planning and Sustainability Innovation. Collaboration. Practical Solutions.

### Lower SE Rising Area Plan





EARLY-STAGE GENTRIFICATION: These neighborhoods are not yet gentrifying or are showing early signs that they could be gentrifying.

- Susceptible: These neighborhoods have higher shares of vulnerable populations but have not yet experienced demographic changes. Their housing market is low or moderate, but they are adjacent to tracts whose values are already high or are increasing rapidly.
- Early: Type 1: These neighborhoods have higher shares of vulnerable populations but have not yet experienced demographic changes. Their housing market is still low or moderate but has experienced high appreciation since 2008 (or 2012 for rents).
- Early: Type 2: These neighborhoods have higher shares of vulnerable populations but have experienced demographic changes whereby they are losing vulnerable populations proportionally. Their housing market is low or moderate, but they are adjacent to tracts whose values are already high or are increasing rapidly.

#### MID-STAGE GENTRIFICATION

Dynamic: These neighborhoods are currently undergoing gentrification. They have higher shares of vulnerable populations but have experienced demographic changes by losing vulnerable populations proportionally. Their housing market is still low or moderate but has experienced high appreciation since 2008 (or 2012 for rents)

#### LATE-STAGE GENTRIFICATION: These

neighborhoods have mostly gentrified but vulnerable populations may still reside in there. The housing market has completely shifted from low or moderate to high value.

- Late: Type 1: These neighborhoods have higher shares of vulnerable populations but have experienced demographic changes by losing vulnerable populations proportionally. Their housing market used to be low or moderate in 2000 but has appreciated rapidly since, and now values are high.
- Late: Type 2: A new typology in 2018, these neighborhoods no longer have high shares of vulnerable populations like they used to in 2000 or in 2006-10. They have experienced demographic changes by losing their once-high share of vulnerable populations. Their housing market is still low or moderate but has experienced high appreciation since 2008 (or 2012 for rents).

Continued loss: These neighborhoods no longer have high shares of vulnerable populations like they used to in 2000 or in 2006-10. The share of white people is growing and/or the share of people with a four-year degree is growing. Their housing market used to be low or moderate in 2000 but has appreciated rapidly since, and now values are high.



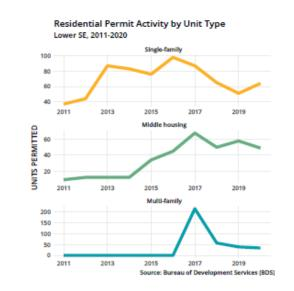
Bureau of Planning and Sustainability Innovation. Collaboration. Practical Solutions.

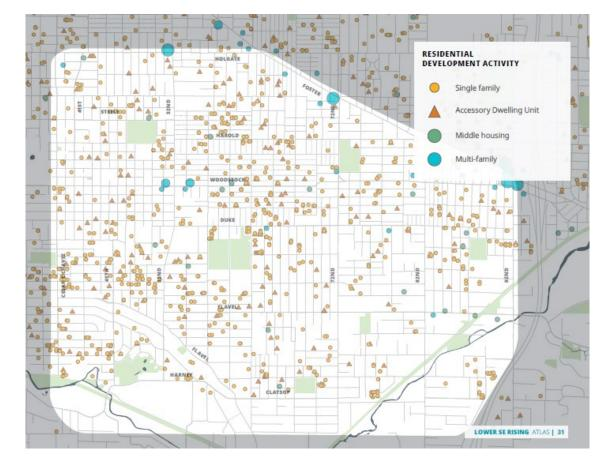
## Lower SE Rising Area Plan



EXISTING HOUSING TYPES		
Housing type	Percentage	Units
Detached single family	84%	11,477
Middle housing (up to 4 units)	9%	1,301
Small multi-family (5-9 units)	2%	207
Medium multi-family (10-19 units)	2%	246
Large multi-family (20+ units)	196	145
Other (mobile home, boat, RV, van)	2%	322
Total housing units	100%	13,698

ANTICIPATED GROWTH BY 2035	
2015 existing housing units	15,600
Additional units by 2035	2,350
2035 total housing units	17,950
% increase in housing units	15% (citywide increase is 25%)

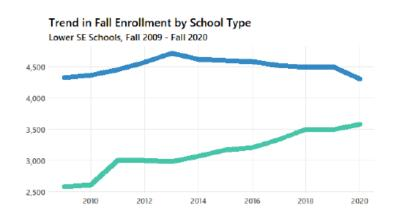






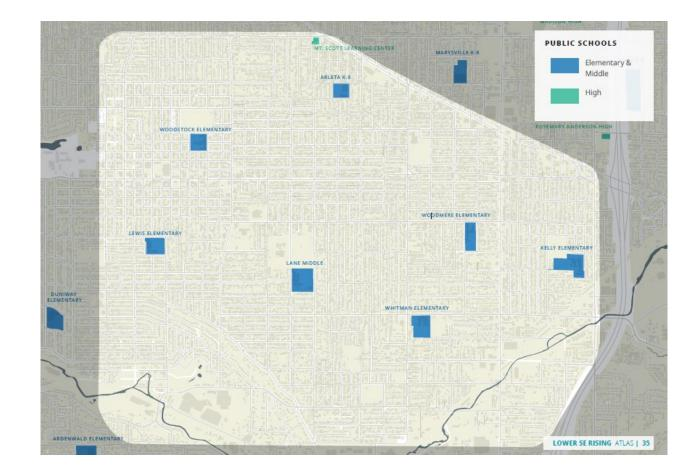
### Lower SE Rising Area Plan





School Type 💻 Elementary or Middle School 💻 High School

Source: Oregon Department of Education.

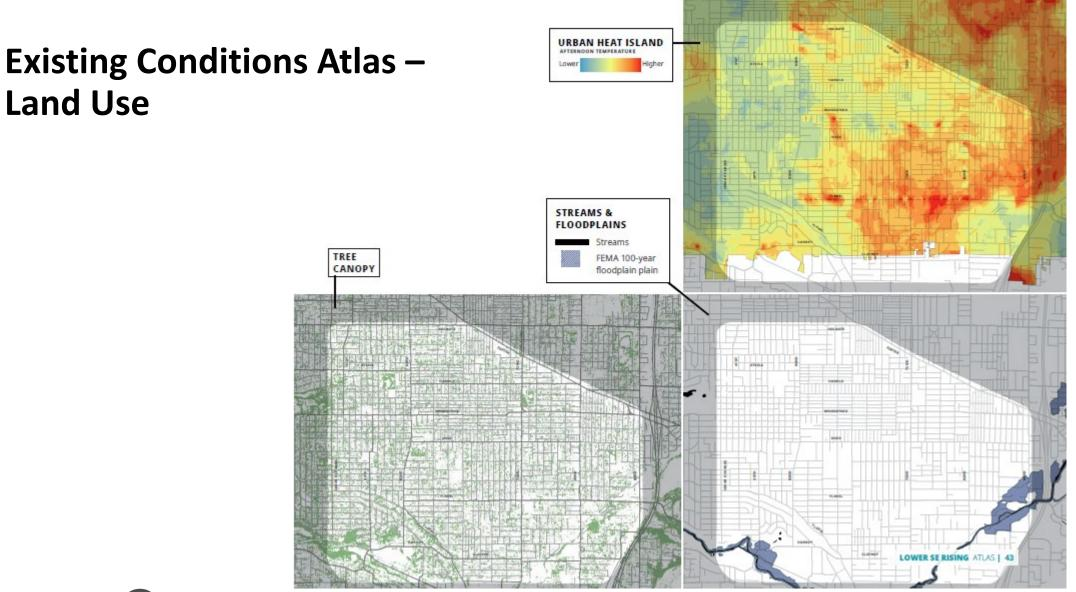




Bureau of Planning and Sustainability Innovation. Collaboration. Practical Solutions.

#### Lower SE Rising Area Plan







Ē

Lower SE Rising Area Plan

June 28, 2021



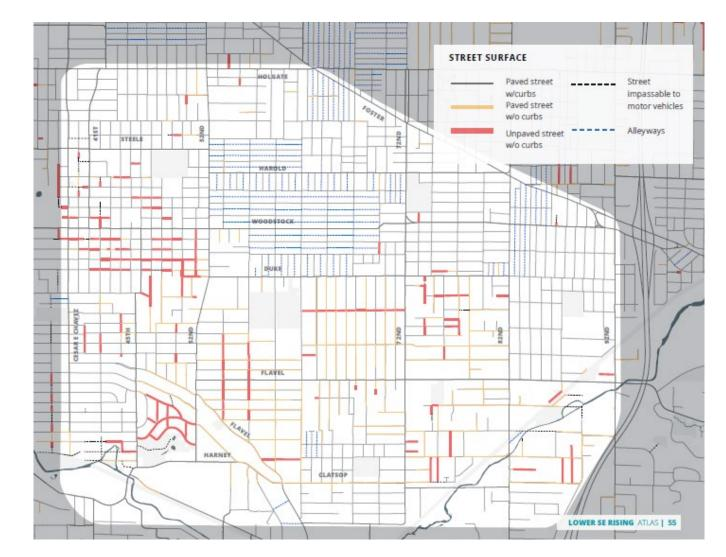
Bureau of Planning and Sustainability Innovation. Collaboration. Practical Solutions.







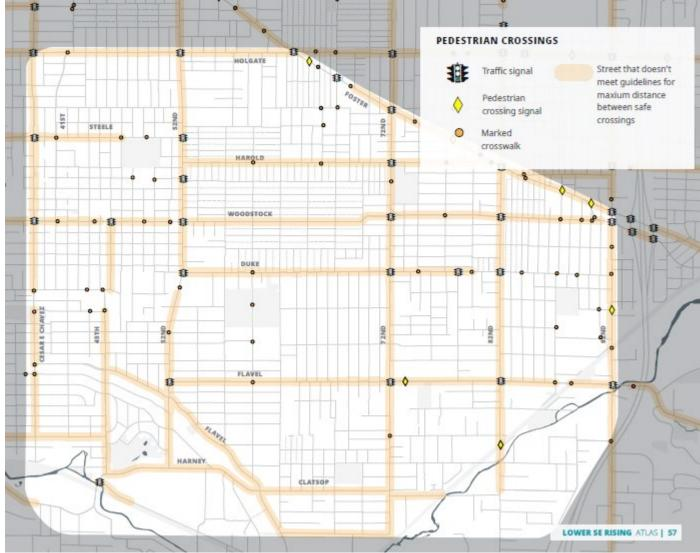
Bureau of Planning and Sustainability Innovation. Collaboration. Practical Solutions.



Lower SE Rising Area Plan









Bureau of Planning and Sustainability Innovation. Collaboration. Practical Solutions.

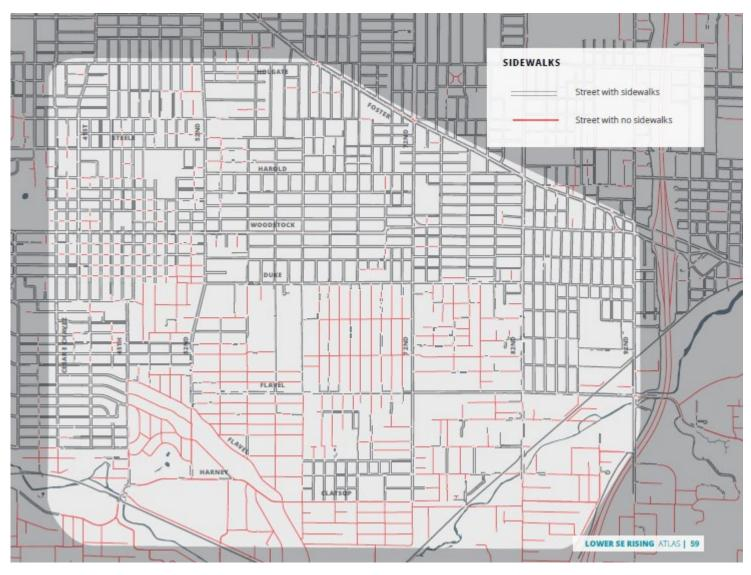
#### Lower SE Rising Area Plan





Ę



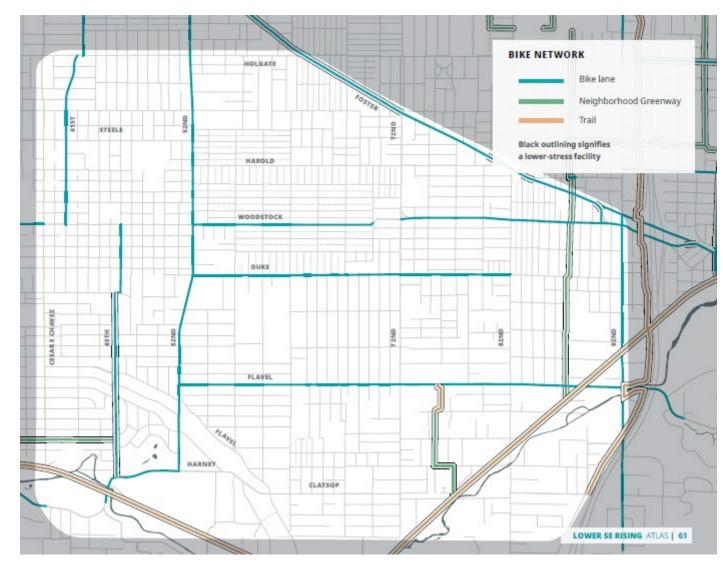




Bureau of Planning and Sustainability Innovation. Collaboration. Practical Solutions.

### Lower SE Rising Area Plan



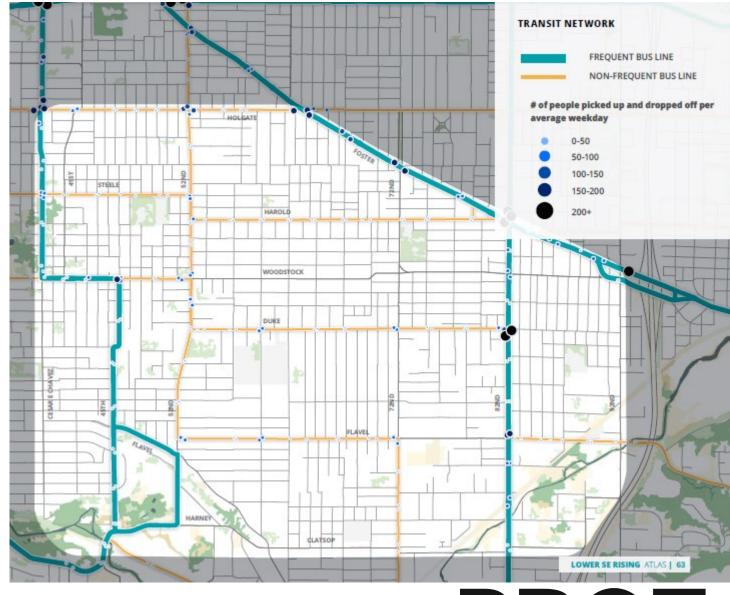




Bureau of Planning and Sustainability Innovation. Collaboration. Practical Solutions.

#### Lower SE Rising Area Plan

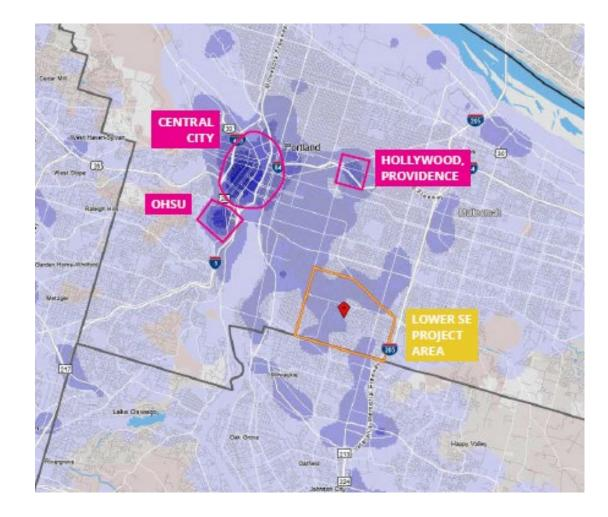




Bureau of Planning and Sustainability Innovation. Collaboration. Practical Solutions.

#### Lower SE Rising Area Plan



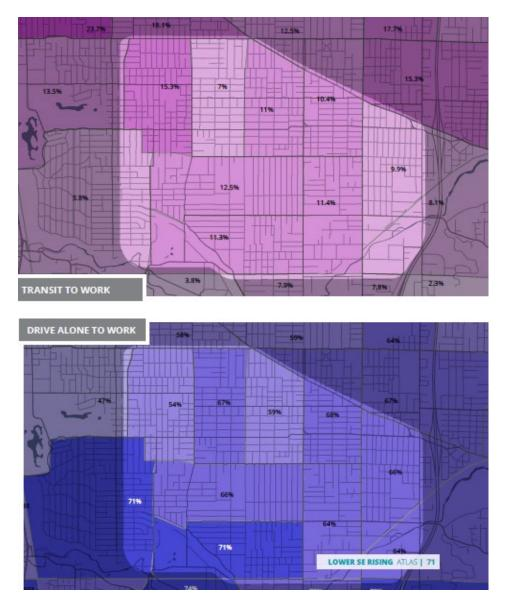


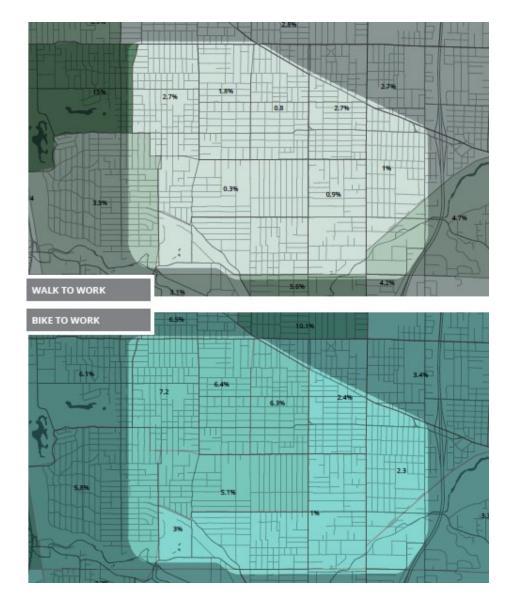


Bureau of Planning and Sustainability Innovation. Collaboration. Practical Solutions.

#### Lower SE Rising Area Plan









Bureau of Planning and Sustainability Innovation. Collaboration. Practical Solutions.

## Lower SE Rising Area Plan



**CRASHES INVOLVING PEOPLE WALKING** 

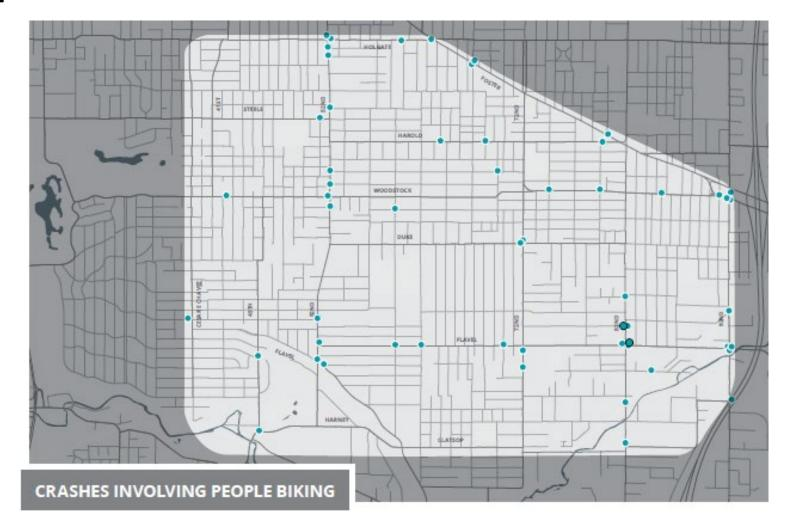


Bureau of Planning and Sustainability Innovation. Collaboration. Practical Solutions.



Lower SE Rising Area Plan





**CRASHES INVOLVING PEOPLE ON BIKES** 



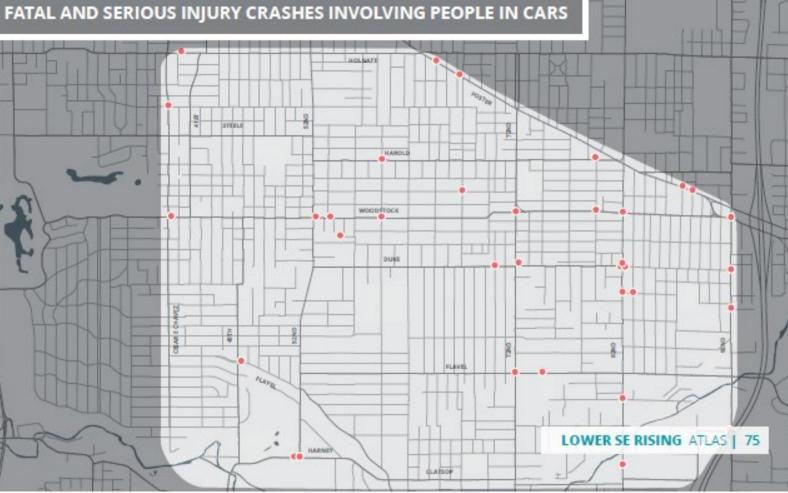
ANY INJURY

Bureau of Planning and Sustainability Innovation. Collaboration. Practical Solutions.

#### **Lower SE Rising Area Plan**



Ē



**CRASHES INVOLVING PEOPLE IN CARS** 



FATALITY

SERIOUS INJURY



Bureau of Planning and Sustainability Innovation. Collaboration. Practical Solutions.

#### Lower SE Rising Area Plan

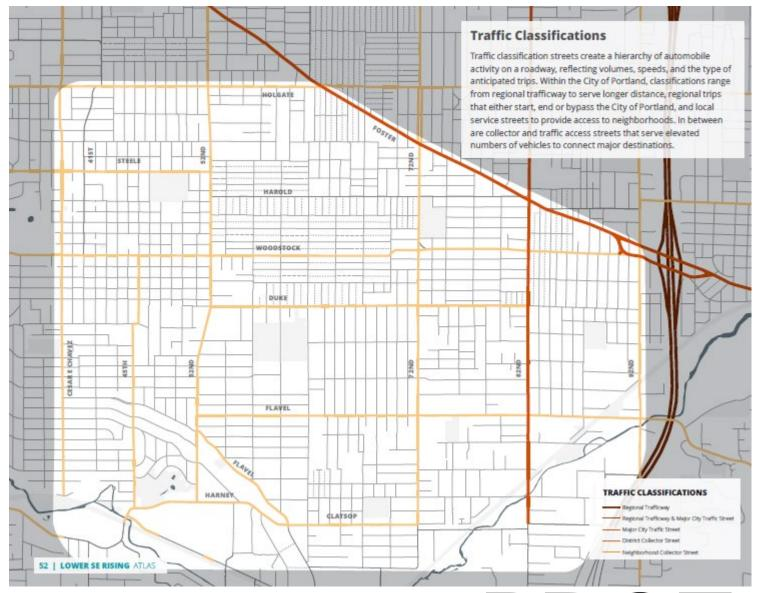


Ę






Bureau of Planning and Sustainability Innovation. Collaboration. Practical Solutions.



#### **Lower SE Rising Area Plan**

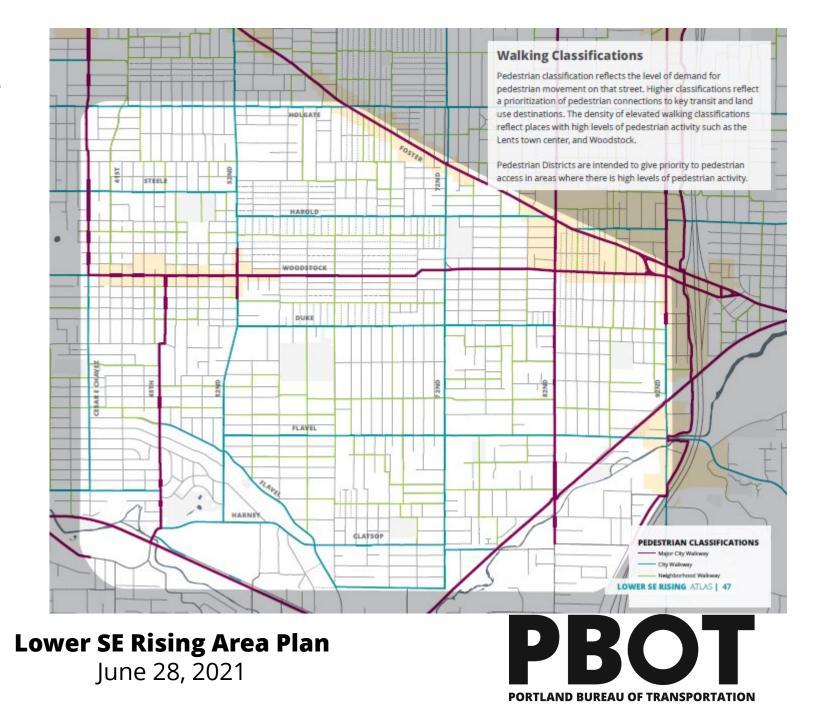


Ę






Bureau of Planning and Sustainability Innovation. Collaboration. Practical Solutions.



Ę






Bureau of Planning and Sustainability Innovation. Collaboration. Practical Solutions.



#### **Lower SE Rising Area Plan**

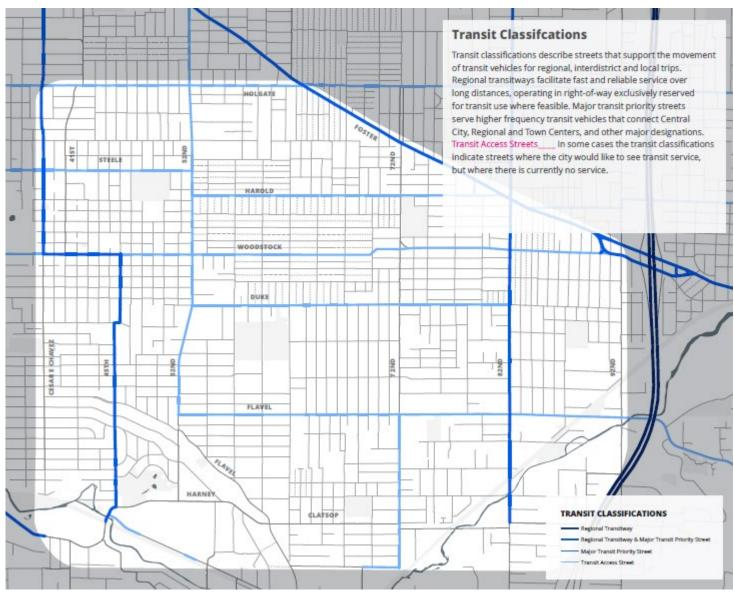


Ę






Bureau of Planning and Sustainability Innovation. Collaboration. Practical Solutions.



#### **Lower SE Rising Area Plan**




Ę





Bureau of Planning and Sustainability Innovation. Collaboration. Practical Solutions.



#### **Lower SE Rising Area Plan**



## **Existing Conditions Atlas – Break Out Group**

- In smaller groups, we invite you to discuss:
  - What was something you learned?
  - What surprised you?
  - Is there other baseline information on existing conditions you want to know?
- You will have 10-15 minutes for discussion, then we will reconvene for each group to share 1-2 key takeaways





Bureau of Planning and Sustainability Innovation. Collaboration. Practical Solutions. Lower SE Rising Area Plan





# **Public Involvement Plan Overview**



Bureau of Planning and Sustainability Innovation. Collaboration. Practical Solutions. Lower SE Rising Area Plan



## **Public Involvement Plan – Table of Contents**

## Public Involvement Plan

- Project area and overview
- Past public outreach
- Equity considerations
- Concurrent efforts and coordination
- Advisory bodies
- Public involvement process

Appendices

- Community stakeholders
- Applicable City policy
- Key Priorities Identified by Community-led efforts

Committee to prioritize areas with highlighted text.



Bureau of Planning and Sustainability Innovation. Collaboration. Practical Solutions. **Lower SE Rising Area Plan** 



## **Public Involvement Plan – Equity considerations**

### Benefits and Burdens, page 11-13 – DRAFT

This project is scoped to consider **land use and zoning code, transportation improvements and other public actions** that may have significant impacts that directly and indirectly benefit and burden different stakeholders and communities. These include:

- Changes in the zoning code and/or map that may provide benefit to some parties or potentially create burdens for others, depending on the outcomes. This may include additional development requirements that have variable benefits and burdens.
- Transportation improvements that may directly benefit some communities while burdening others. This may include costs and benefits associated with different transportation modes and costs of infrastructure.
- Other public actions or improvements that may result in variable effects.



Bureau of Planning and Sustainability Innovation. Collaboration. Practical Solutions. **Lower SE Rising Area Plan** 



## **Public Involvement Plan – Equity considerations**

## Key Equity Goals, pages 13 – DRAFT

- Expand active and green transportation access.
- Increase commercial opportunities and neighborhood-serving businesses.
- Reduced household costs.
- Improve public amenities in deficient areas accompanied with antidisplacement strategies.
- Collaboration is welcomed for policy, technical expertise, and funding.
- The process and the approach are as important as the result.



Bureau of Planning and Sustainability Innovation. Collaboration. Practical Solutions. Lower SE Rising Area Plan



## **Public Involvement Plan – Advisory Bodies**

### **Technical Advisory Committee**

- Who: Agency and City bureau representatives
- What: Review drafts and key decisions to this advisory group throughout the project to obtain feedback and recommendations

## **Project Advisory Committee**

- Who: community members serving on a committee during the project process
- What:
  - Assist with development of the Public Involvement Plan
  - Provide input to staff about the project area and its existing conditions
  - Review plans on land use and transportation alternatives
  - Provide feedback on implementation strategies, including affordable housing, economic development, and business stabilization



Bureau of Planning and Sustainability Innovation. Collaboration. Practical Solutions. **Lower SE Rising Area Plan** 



## **Public Involvement Plan – Advisory Bodies**

## Planning and Sustainability Commission (PSC)

- Who: PSC Commissioners are community members appointed by City Council
- What: To hold a PSC public hearing on long-range planning projects, receive testimony, discuss issues and proposals, and then the PSC develops recommendations to share with City Council.

# **City Council**

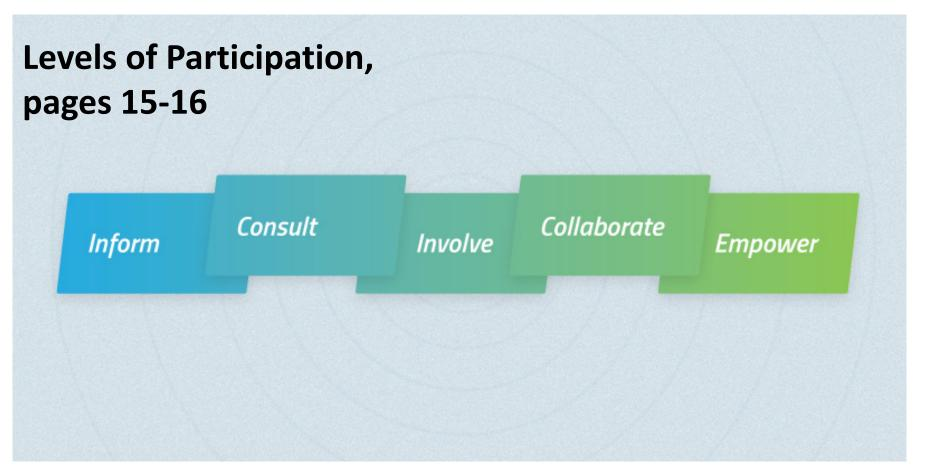
- Who: City Commissioners are community members voted in by the public
- What: To hold a Council public hearing on long-range planning projects, receive testimony, discuss issues and proposals, and then the Council has the sole authority and discretion to amend City policy and the City Code.



Bureau of Planning and Sustainability Innovation. Collaboration. Practical Solutions. Lower SE Rising Area Plan



## **Public Involvement Plan – Levels of Participation**





Innovation. Collaboration. Practical Solutions.

**Lower SE Rising Area Plan** 



## Public Involvement Plan – Activities with Levels of Participation

Level of Participation	Inform	Consult	Involve	Collaborate
Goal of Participation	To raise awareness and visibility of the project	To gather feedback from the public that will impact the project	To gather new ideas, understand concerns, and consider input	To gather direct advice and innovation from the public
Tool for Participation	<ul> <li>Web page</li> <li>Public</li> <li>Presentations</li> <li>Handouts /Fact</li> <li>sheets</li> </ul>	<ul><li>Online interactive map tool</li><li>Print surveys</li></ul>	<ul> <li>Interviews of community stakeholders (equity priority communities)</li> </ul>	<ul> <li>Project Advisory Committee engagement</li> <li>Hold workshops</li> </ul>
	<ul> <li>Email notifications</li> <li>Social media</li> <li>Canvassing</li> <li>Media releases</li> </ul>	<ul> <li>Community tabling events</li> </ul>	<ul> <li>Focus groups (e.g., language-based engagement)</li> </ul>	<ul> <li>Secondary interviews on proposed concept options</li> </ul>



Bureau of Planning and Sustainability Innovation. Collaboration. Practical Solutions.

### Lower SE Rising Area Plan



## Public Involvement Plan – Process Schedule (July-Sept 2021)

### • Public Information (Inform)

- Website
- Emails to distribution list
- Canvas priority areas (if feasible due to COVID-19 precautions)
- Table at community events (if feasible due to COVID-19 precautions) and explore community event sponsorship opportunities

### • Online Interactive Map Tool/Survey (Consult)

- Translate into Spanish, Chinese and Vietnamese
- Fund community partners to help get survey responses and/or provide participation incentives
- Key Stakeholder Interviews (Involve)
  - Prioritize individuals from equity priority communities
- Public Engagement (Collaborate)
  - Hold Project Advisory Committee meeting (September)
  - Work with neighborhoods to develop walk/bike/bus tours



Bureau of Planning and Sustainability Innovation. Collaboration. Practical Solutions. **Lower SE Rising Area Plan** 



## **Public Involvement Plan – Process Schedule**

#### Phase 1

May: Kick-off June/July: Public Involvement and Existing Conditions

**Outcome:** Public Involvement Plan and Existing Conditions Atlas

#### Phase 2

September: What we heard November: What are the possible solutions

*Outcome:* Alternatives Analysis

#### Phase 3

January – March: How can we make this happen

*Outcome:* Implementing strategies

#### Phase 4

May – July: Recommendation development; 1st Draft of the Plan

**Outcome:** Draft Plan



Bureau of Planning and Sustainability Innovation. Collaboration. Practical Solutions.

### Lower SE Rising Area Plan



# **Jamboard Link**



Bureau of Planning and Sustainability Innovation. Collaboration. Practical Solutions. Lower SE Rising Area Plan



# Wrap up and next steps



Bureau of Planning and Sustainability Innovation. Collaboration. Practical Solutions. Lower SE Rising Area Plan



# **Next Steps**

#### Next meeting:

 September 27, 2021, from 6:00 – 8:00 p.m.

Next meeting topics:

- What we've heard during summer outreach
- Shifting into the alternatives analysis phase of the project

#### Action items:

 Review draft Public Involvement Plan and send comments via email by Monday, July 12th









Bureau of Planning and Sustainability Innovation. Collaboration. Practical Solutions.

### Lower SE Rising Area Plan

