R/W # 9191-1 NE 97TH LID 1N2E33DC-100 TEMPORARY CONSTRUCTION EASEMENT

EXHIBIT A

A portion of that tract of land conveyed by deed to Thomas L Boyer, LLC and David K Karlin, LLC, recorded in Document Number 2017-152371, Multnomah County Deed Records, situated in the Southeast One-Quarter of Section 33, Township 1 North, Range 2 East of the Willamette Meridian, City of Portland, County of Multnomah, State of Oregon, being more particularly described as follows:

BEGINNING at the intersection of the Westerly Right-of-Way line of NE 97th Avenue (25.00 feet from centerline) and the Southerly Right-of-Way line of E Burnside Street (50.00 feet from centerline);

Thence, along said Westerly Right-of-Way line, South 00°55'22" West, a distance of 16.70 feet;

Thence, leaving said Right-of-Way line, North 89°04'38" West, a distance of 5.00 feet;

Thence, North 00°55'22" East, a distance of 16.65 feet to a point on the Southerly Right-of-Way line of E Burnside Street (50.00 feet from centerline);

Thence, along said Southerly Right-of-Way line, South 89°36'31" East, a distance of 5.00 feet to the POINT OF BEGINNING.

Containing 83 square feet.

Job # 40903 May 4, 2021

REGISTERED PROFESSIONAL LAND SURVEYOR

asi

OREGON MAY 26, 2015 CHRISTOPHER A. BROWN 87332PLS

B

SURVEY SECTION 1120 S.W. 5TH AVE., SUITE 1331 PORTLAND, OREGON 97204

PHONE 503-823-7150

TEMPORARY CONSTRUCTION EASEMENT THOMAS L. BOYER, LLC & DAVID K. KARLIN, LLC 7 SE 97TH AVE. 1N2E33DC-100



R/W # 9191-2 NE 97TH LID 1N2E33DB-1201 EASEMENT FOR RIGHT-OF-WAY PURPOSES

EXHIBIT A

A portion of that tract of land conveyed by deed to TRI-COUNTY METROPOLITAN TRANSPORTATION DISTRICT OF OREGON, recorded in Document Number 2002-075792, Multnomah County Deed Records, situated in the Southeast One-Quarter of Section 33, Township 1 North, Range 2 East of the Willamette Meridian, City of Portland, County of Multnomah, State of Oregon, being more particularly described as follows:

BEGINNING at the intersection of the Westerly Right-of-Way line of NE 97th Avenue (25.00 feet from centerline) and the Northerly Right-of-Way line of E Burnside Street (47.00 feet from centerline);

Thence, along said Northerly Right-of-Way line, North 89°36'31" West, a distance of 19.98 feet to the point of a non-tangent curve to the right, of which the radius point lies North 29°55'32" East, a radial distance of 175.00 feet;

Thence, leaving said Right-of-Way line and Northwesterly along the arc, through a central angle of 26°31'47", a distance of 81.03 feet with a chord bearing North 46°48'35" West and a chord distance of 80.31 feet;

Thence, South 65°41'31" East, a distance of 86.55 feet to the Westerly Right-of-Way line of NE 97th Avenue:

Thence, along said Westerly Right-of-Way line, South 01°00'29" West, a distance of 19.48 feet to the Northerly Right-of-Way line of E Burnside Street, also being the POINT OF BEGINNING.

Containing 1,570 square feet.

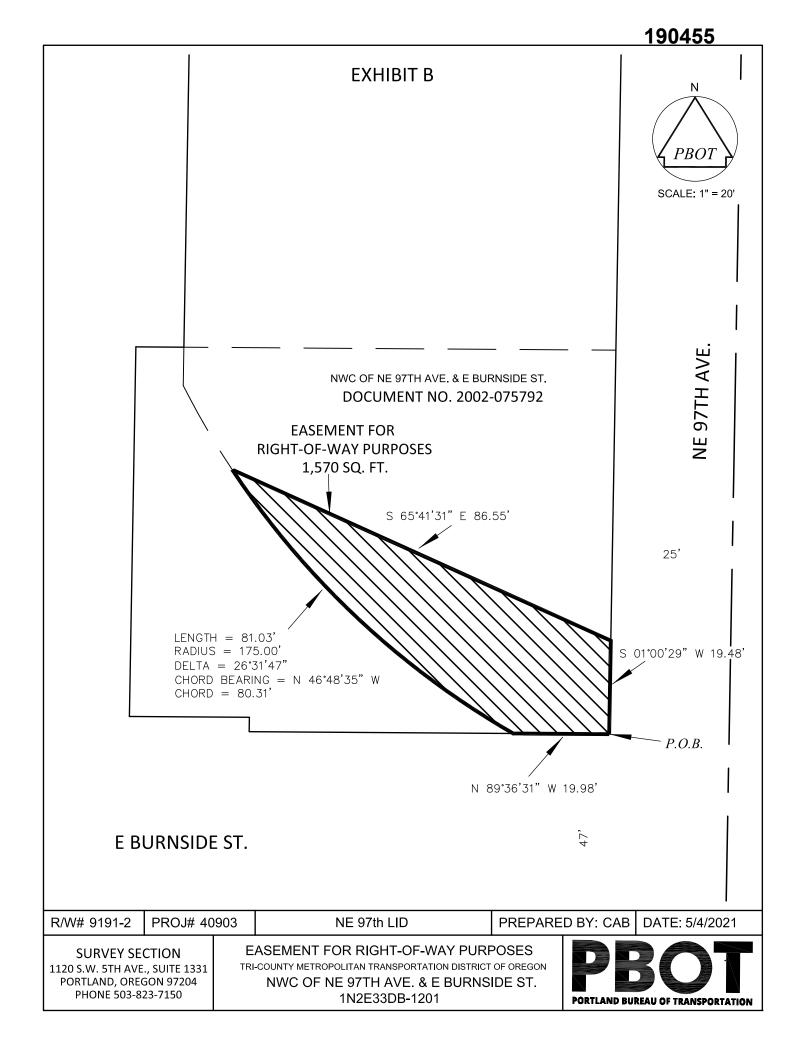
Job # 40903 May 4, 2021

REGISTERED
PROFESSIONAL
LAND SURVEYOR

(Dec

OREGON MAY 26, 2015 CHRISTOPHER A. BROWN 87332PLS

B



R/W # 9191-2 NE 97TH LID 1N2E33DB-1201 TEMPORARY CONSTRUCTION EASEMENT

EXHIBIT A

A portion of that tract of land conveyed by deed to TRI-COUNTY METROPOLITAN TRANSPORTATION DISTRICT OF OREGON, recorded in Document Number 2002-075792, Multnomah County Deed Records, situated in the Southeast One-Quarter of Section 33, Township 1 North, Range 2 East of the Willamette Meridian, City of Portland, County of Multnomah, State of Oregon, being more particularly described as follows:

BEGINNING at the Northeast corner of said tract, also being a poin on the Westerly Right-of-Way line of NE 97th Avenue (25.00 feet from centerline);

Thence, along said Westerly Right-of-Way line, South 01°00'29" West, a distance of 60.53 feet;

Thence, leaving said Right-of-Way line, North 65°41'31" West, a distance of 86.55 feet to the point of a non-tangent curve to the right, of which the radius point lies North 56°27'18" East, a radial distance of 175.00 feet;

Thence, Northwesterly along the arc, through a central angle of 02°40'16", a distance of 8.16 feet with a chord bearing North 32°12'34" West and a chord distance of 8.16 feet;

Thence, South 65°41'01" East, a distance of 87.57 feet;

Thence, North 01°00'29" East, a distance of 54.09 feet to the North property line of said tract;

Thence, along said North line, South 89°36'31" East, a distance of 3.53 feet to the Westerly Right-of-Way line of NE 97th Avenue, also being the POINT OF BEGINNING.

Containing 594 square feet.

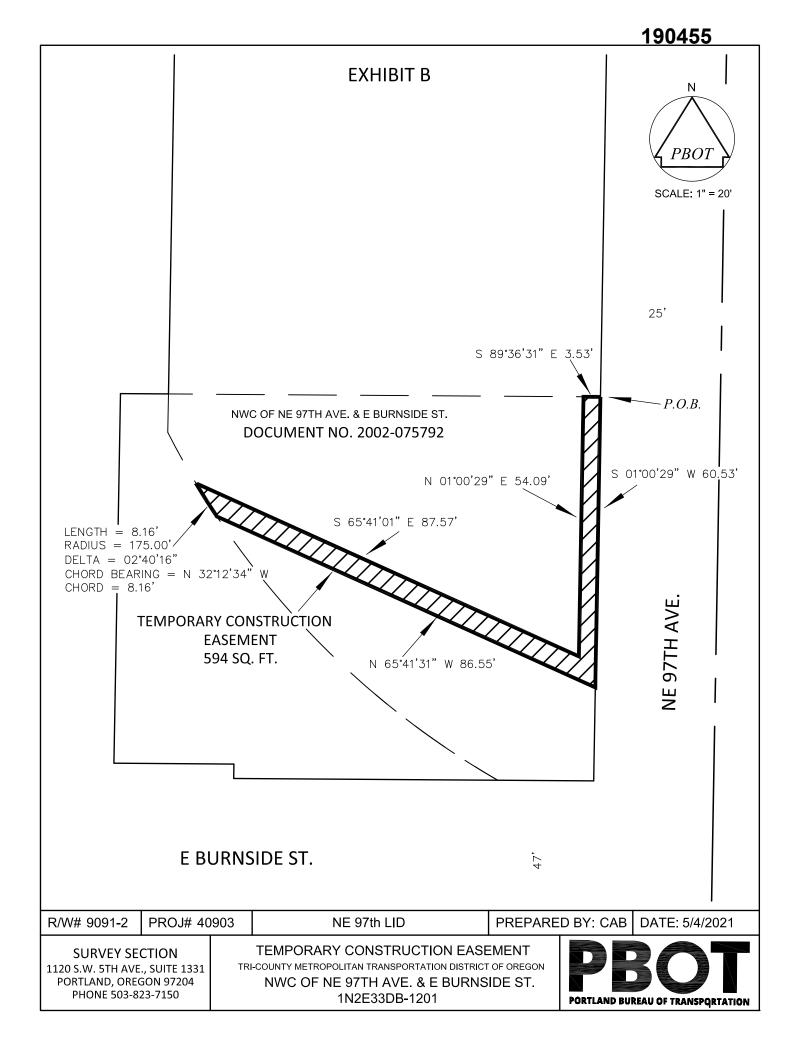
Job # 40903 May 4, 2021

REGISTERED
PROFESSIONAL
LAND SURVEYOR

(arc

OREGON MAY 26, 2015 CHRISTOPHER A. BROWN 87332PLS

B



R/W # 9191-3 NE 97TH LID 1N2E33DB-900 TEMPORARY CONSTRUCTION EASEMENT

EXHIBIT A

A portion of that tract of land conveyed by deed to Randall J. Borho and Tania E. Thompson-Borho, recorded in Document Number 2016-107663, Multnomah County Deed Records, situated in the Southeast One-Quarter of Section 33, Township 1 North, Range 2 East of the Willamette Meridian, City of Portland, County of Multnomah, State of Oregon, being more particularly described as follows:

BEGINNING at the Southeast corner of said tract, also being a point on the Westerly Right-of-Way line of NE 97th Avenue (25.00 feet from centerline);

Thence, leaving said Right-of-Way line and along the South property line of said tract, North 89°36'31" West, a distance of 3.50 feet;

Thence, North 01°00'29" East, a distance of 100.00 feet to the North property line of said tract, also being a point of the Southerly Right-of-Way line of NE Couch Street (50.00 feet in width);

Thence, along said Southerly Right-of-Way line, South 89°36'31" East, a distance of 3.50 feet to the Westerly Right-of-Way line of NE 97th Avenue;

Thence, along said Westerly Right-of-Way line, South 01°00'29" West, a distance of 100.00 feet to the POINT OF BEGINNING.

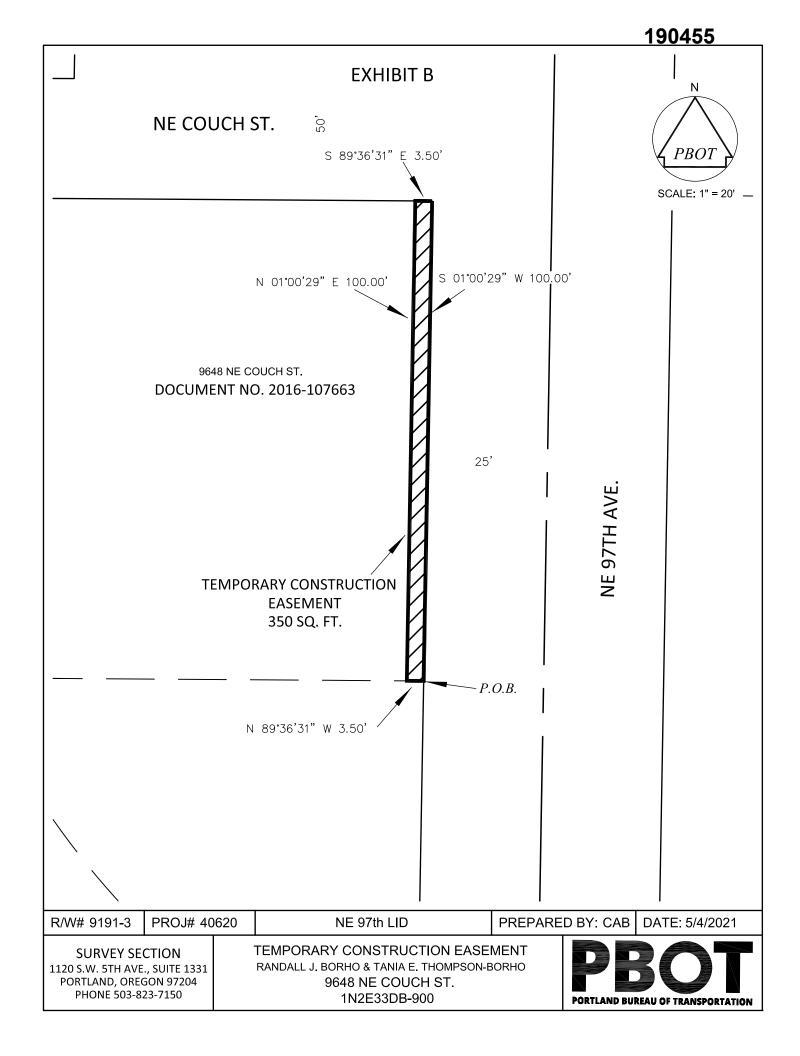
Containing 1,000 square feet.

Job # 40903 May 4, 2021

REGISTERED PROFESSIONAL LAND SURVEYOR

(ali

OREGON MAY 26, 2015 CHRISTOPHER A. BROWN 87332PLS



R/W # 9191-4 NE 97TH LID 1N2E33DB-600 TEMPORARY CONSTRUCTION EASEMENT

EXHIBIT A

A portion of that tract of land conveyed by deed to Randall J. Borho and Tania E. Thompson-Borho, recorded in Document Number 2016-107664, Multnomah County Deed Records, situated in the Southeast One-Quarter of Section 33, Township 1 North, Range 2 East of the Willamette Meridian, City of Portland, County of Multnomah, State of Oregon, being more particularly described as follows:

BEGINNING at the Northeast corner of said tract, also being a point on the Westerly Right-of-Way line of NE 97th Avenue (25.00 feet from centerline);

Thence, along said Westerly Right-of-Way line, South 01°00'29" West, a distance of 100.00 feet to the intersection of said Westerly Right-of-Way line and the Northerly Right-of-Way line of NE Couch Street (50.00 feet in width);

Thence, along said Northerly Right-of-Way line, North 89°36'31" West, a distance of 5.00 feet;

Thence, leaving said Right-of-Way line, North 01°00'29" East, a distance of 100.00 feet to the North property line of said tract;

Thence, along said North property line, South 89°36'31" East, a distance of 5.00 feet to the Westerly Right-of-Way line of NE 97th Avenue, also being the POINT OF BEGINNING.

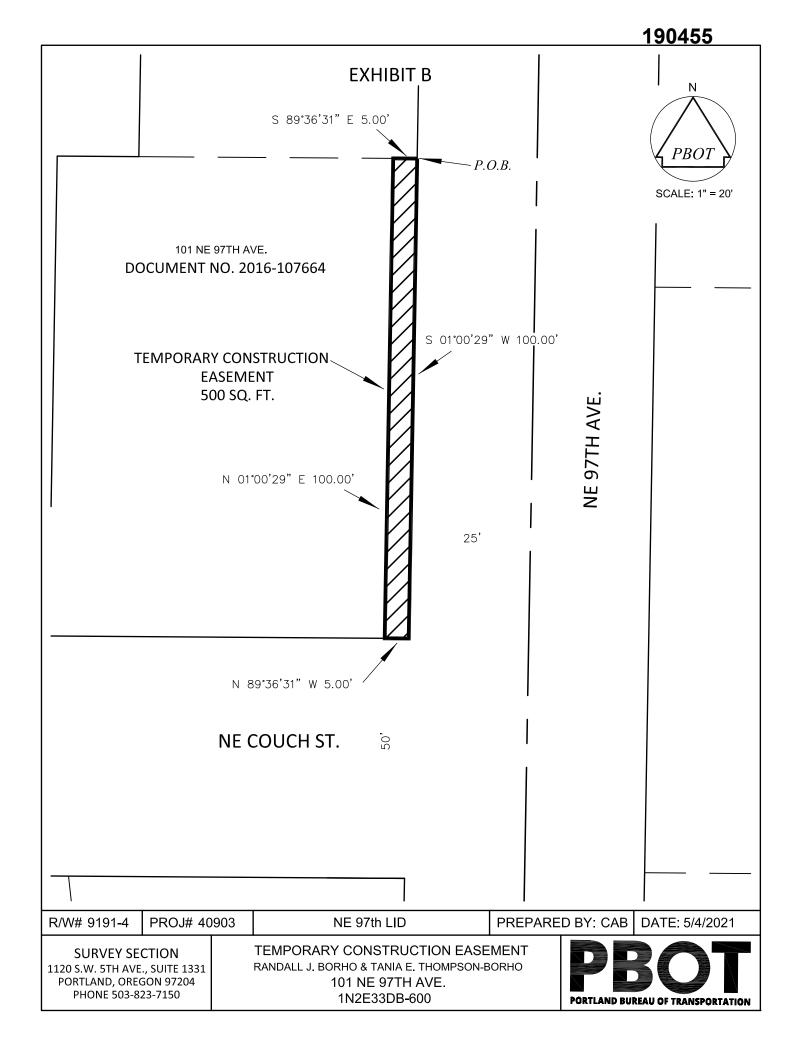
Containing 500 square feet.

Job # 40903 May 4, 2021

REGISTERED PROFESSIONAL LAND SURVEYOR

(ali

OREGON MAY 26, 2015 CHRISTOPHER A. BROWN 87332PLS



R/W # 9191-5 NE 97TH LID 1N2E33DB-500 TEMPORARY CONSTRUCTION EASEMENT

EXHIBIT A

A portion of that tract of land conveyed by deed to Robert Bothwell, recorded in Document Number 2017-115101, Multnomah County Deed Records, situated in the Southeast One-Quarter of Section 33, Township 1 North, Range 2 East of the Willamette Meridian, City of Portland, County of Multnomah, State of Oregon, being more particularly described as follows:

BEGINNING at the Southeast corner of said tract, also being a point on the Westerly Right-of-Way line of NE 97th Avenue (25.00 feet from centerline);

Thence, leaving said Right-of-Way line and along the South property line of said tract, North 89°36'31" West, a distance of 5.00 feet;

Thence, North 01°00'29" East, a distance of 48.00 feet to the North property line of said tract;

Thence, along said North line, South 89°36'31" East, a distance of 5.00 feet to the Westerly Right-of-Way line of NE 97th Avenue (25.00 feet from centerline);

Thence, along said Westerly Right-of-Way line, South 01°00'29" West, a distance of 48.00 feet to the POINT OF BEGINNING.

Containing 240 square feet.

Job # 40903 May 4, 2021

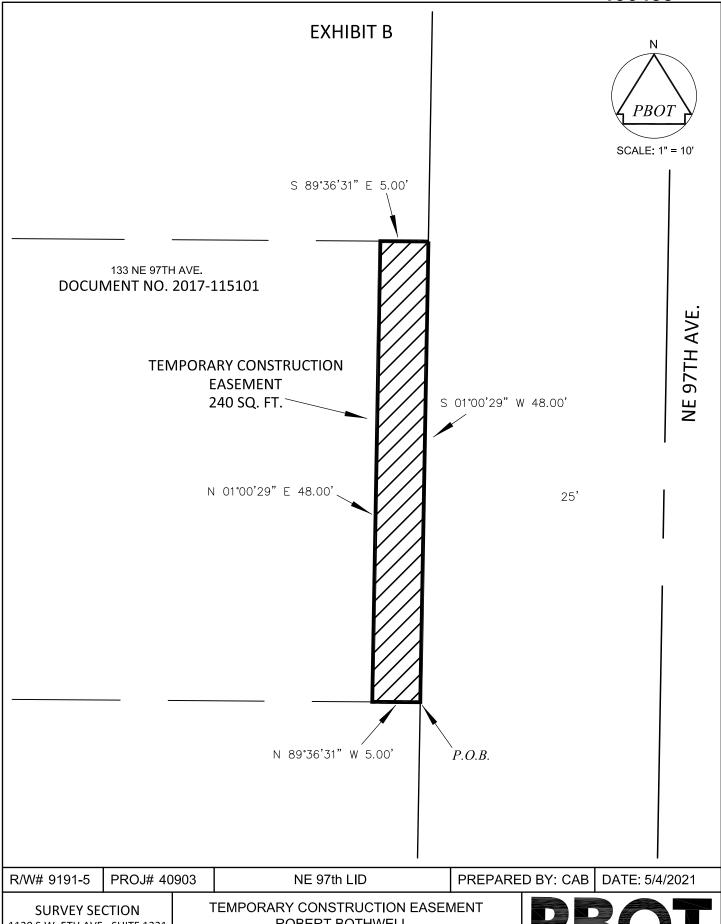
REGISTERED PROFESSIONAL LAND SURVEYOR

(ali

OREGON MAY 26, 2015 CHRISTOPHER A. BROWN 87332PLS

B

190455



SURVEY SECTION 1120 S.W. 5TH AVE., SUITE 1331 PORTLAND, OREGON 97204 PHONE 503-823-7150 TEMPORARY CONSTRUCTION EASEMENT ROBERT BOTHWELL 133 NE 97TH AVE. 1N2E33DB-500



R/W # 9191-6 NE 97TH LID 1N2E33DB-400 TEMPORARY CONSTRUCTION EASEMENT

EXHIBIT A

A portion of that tract of land conveyed by deed to Randall J. Borho and Tania E. Thompson-Borho, recorded in Document Number 2019-090860, Multnomah County Deed Records, situated in the Southeast One-Quarter of Section 33, Township 1 North, Range 2 East of the Willamette Meridian, City of Portland, County of Multnomah, State of Oregon, being more particularly described as follows:

BEGINNING at the Southeast corner of said tract, also being a point on the Westerly Right-of-Way line of NE 97th Avenue (25.00 feet from centerline);

Thence, leaving said Right-of-Way line and along the South property line of said tract, North 89°36'31" West, a distance of 5.00 feet;

Thence, North 01°00'29" East, a distance of 52.00 feet to a point on the Southerly Right-of-Way line of NE Davis Street (50.00 feet in width);

Thence, along said Southerly Right-of-Way line, South 89°36'31" East, a distance of 5.00 feet to the Westerly Right-of-Way line of NE 97th Avenue (25.00 feet from centerline);

Thence, along said Westerly Right-of-Way line, South 01°00'29" West, a distance of 52.00 feet to the POINT OF BEGINNING.

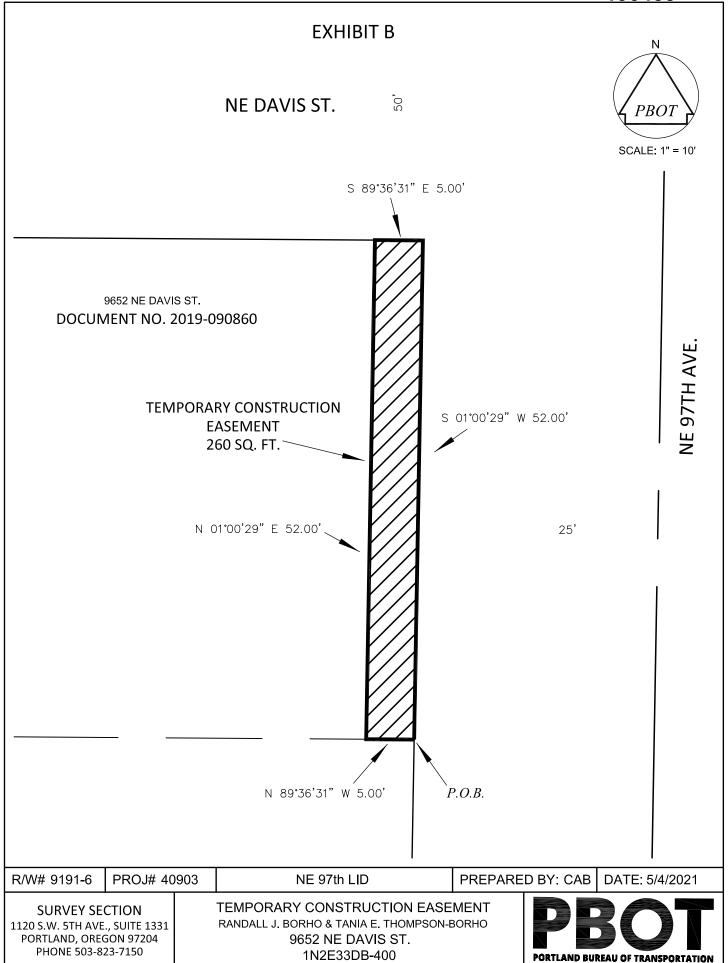
Containing 260 square feet.

Job # 40903 May 4, 2021

REGISTERED PROFESSIONAL LAND SURVEYOR

(ali

OREGON MAY 26, 2015 CHRISTOPHER A. BROWN 87332PLS



R/W # 9191-7 NE 97TH LID 1N2E33DB-300 TEMPORARY CONSTRUCTION EASEMENT

EXHIBIT A

A portion of that tract of land conveyed by deed to Kurt Chiapuzio and Ted James Kukula, recorded in Document Number 2011-145655, Multnomah County Deed Records, situated in the Southeast One-Quarter of Section 33, Township 1 North, Range 2 East of the Willamette Meridian, City of Portland, County of Multnomah, State of Oregon, being more particularly described as follows:

BEGINNING at the Northeast corner of said tract, also being a point on the Westerly Right-of-Way line of NE 97th Avenue (25.00 feet from centerline);

Thence, along said Westerly Right-of-Way line, South 01°00'29" West, a distance of 99.99 feet to the intersection of said Westerly Right-of-Way line and the Northerly Right-of-Way line of NE Davis Street (50.00 feet in width);

Thence, along said Northerly Right-of-Way line, North 89°36'31" West, a distance of 5.00 feet;

Thence, leaving said Right-of-Way line, North 01°00'29" East, a distance of 99.99 feet to the North property line of said tract;

Thence, along said North line, South 89°36'31" East, a distance of 5.00 feet to the Westerly Right-of-Way line of NE 97th Avenue, also being the POINT OF BEGINNING.

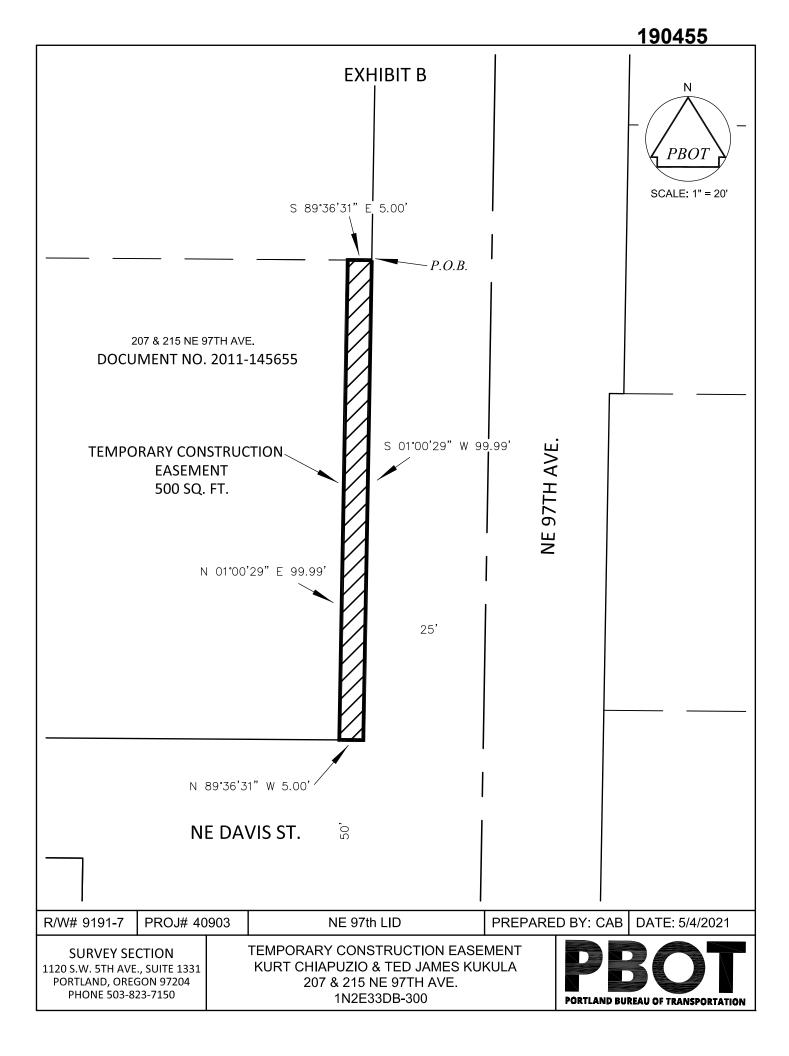
Containing 500 square feet.

Job # 40903 May 4, 2021

REGISTERED PROFESSIONAL LAND SURVEYOR

(ali

OREGON MAY 26, 2015 CHRISTOPHER A. BROWN 87332PLS



R/W # 9191-8 NE 97TH LID 1N2E33DA-8800 TEMPORARY CONSTRUCTION EASEMENT

EXHIBIT A

A portion of that tract of land conveyed by deed to Joe M Westerman, recorded in Document Number 2013-053869, Multnomah County Deed Records, situated in the Southeast One-Quarter of Section 33, Township 1 North, Range 2 East of the Willamette Meridian, City of Portland, County of Multnomah, State of Oregon, being more particularly described as follows:

BEGINNING at the Southwest corner of said tract, also being a point on the Easterly Right-of-Way line of NE 97th Avenue (28.00 feet from centerline), also being an angle point of said Right-of-Way line;

Thence, along said Right-of-Way line, North 01°00'29" East, a distance of 11.50 feet;

Thence, leaving said Right-of-Way line, South 89°59'31" East, a distance of 5.00 feet;

Thence, South 01°00'29" West, a distance of 11.45 feet to the Southerly property line of said tract;

Thence, along said Southerly line, North 89°32'21" West, a distance of 5.00 feet to a point on said Easterly Right-of-Way line, also being the POINT OF BEGINNING.

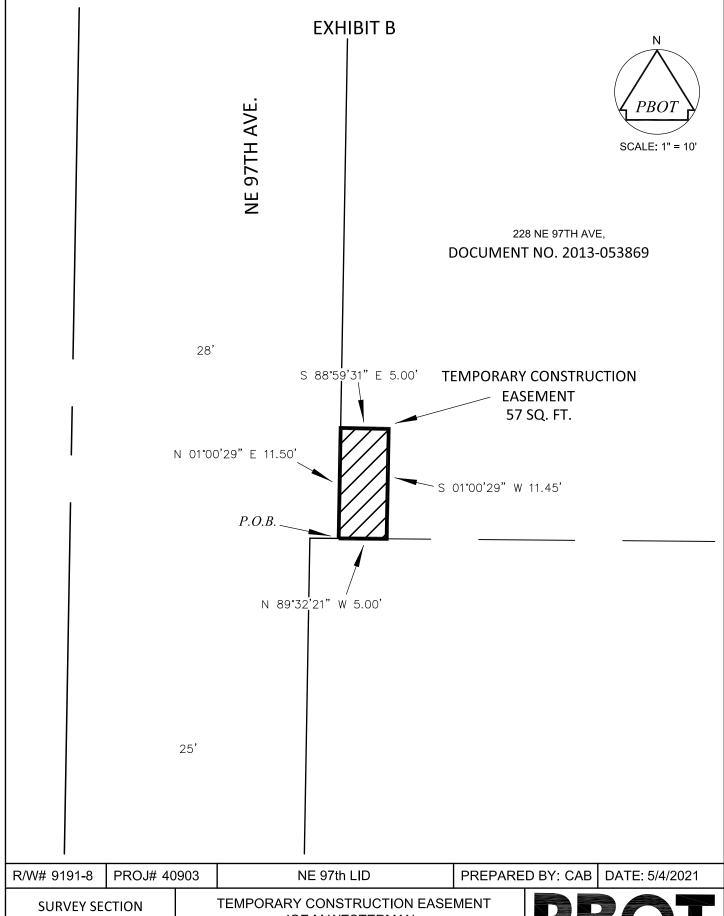
Containing 57 square feet.

Job # 40903 May 4, 2021

REGISTERED PROFESSIONAL LAND SURVEYOR

(ali

OREGON MAY 26, 2015 CHRISTOPHER A. BROWN 87332PLS



SURVEY SECTION 1120 S.W. 5TH AVE., SUITE 1331 PORTLAND, OREGON 97204 PHONE 503-823-7150 TEMPORARY CONSTRUCTION EASEMENT
JOE M WESTERMAN
228 NE 97TH AVE.
1N2E33DA-8800



Exhibit 19

R/W # 9191-9 NE 97TH AVENUE PHASE II LID 1N2E33DA-7501 & 8700 FEE TITLE

EXHIBIT A

A portion of that tract of land conveyed by deed to WISTARIA HEIGHTS APARTMENTS LLC, recorded in Document Number 2019-143350 and 2019-143495, Multnomah County Deed Records, situated in the Southeast One-Quarter of Section 33, Township 1 North, Range 2 East of the Willamette Meridian, City of Portland, County of Multnomah, State of Oregon, being more particularly described as follows:

BEGINNING at the Northwest corner of the tract of land described in Document Number 2019-143350, also being a point on the Easterly Right-of-Way line of NE 97th Avenue (25.00 feet from centerline), also being an angle point on said Right-of-Way line;

Thence, along said Easterly Right-of-Way line, South 89°32'21" East, a distance of 3.00 feet;

Thence, leaving said Right-of-Way line, South 01°00'29" West, a distance of 5.00 feet;

Thence, South 89°32'21" East, a distance of 297.65 feet to the Northeast corner of the tract of land described in Document Number 2019-143495, also being a point on the Westerly Right-of-Way line of NE 99th Avenue (25.00 from centerline);

Thence, along said Westerly Right-of-Way line, South 01°08'14" West, a distance of 61.00 feet to the Southeast corner of said tract;

Thence, along said Southerly property line of the tracts of land described in Document Number 2019-143495 and 2019-143350, North 89°32'21" West, a distance of 300.51 feet to the Southwest corner of the tract of land described in Document number 2019-143350, also being a point on said Easterly Right-of-Way line;

Thence, along said Right-of-Way line, North 01°00'29" East, a distance of 66.00 feet to the POINT OF BEGINNING.

Containing 18,350 square feet.

Job # 40903 May 4, 2021

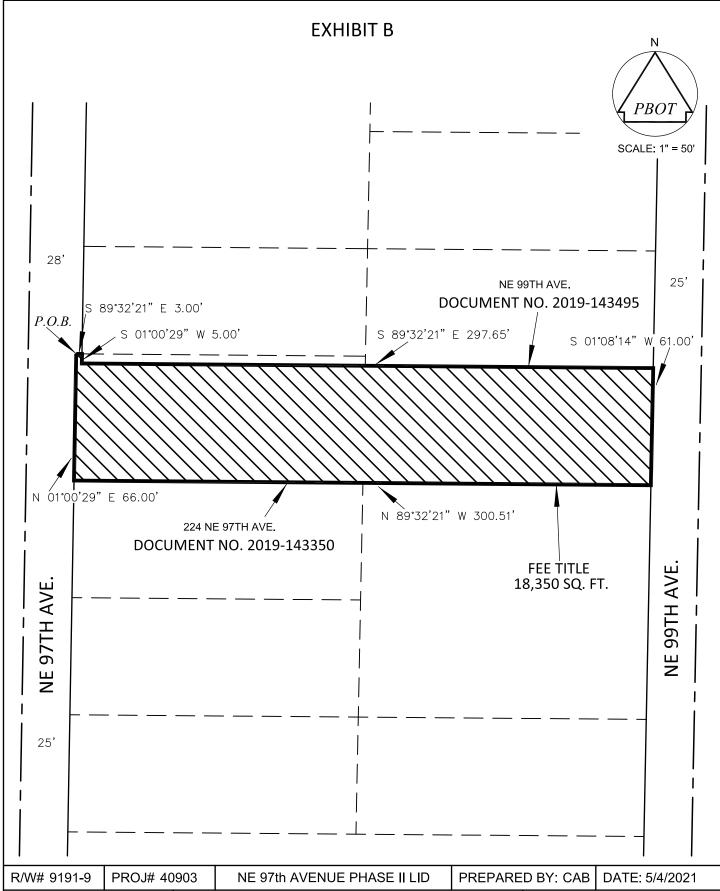
REGISTERED
PROFESSIONAL
LAND SURVEYOR

(ali

OREGON MAY 26, 2015 CHRISTOPHER A. BROWN 87332PLS

B

190455



SURVEY SECTION

1120 S.W. 5TH AVE., SUITE 1331 PORTLAND, OREGON 97204 PHONE 503-823-7150 FEE TITLE
WISTARIA HEIGHTS APARTMENTS LLC
224 NE 97TH AVE. & NE 99TH AVE.
1N2E33DA-7501&8700



R/W # 9191-9 NE 97TH LID 1N2E33DA-8700 TEMPORARY CONSTRUCTION EASEMENT

EXHIBIT A

A portion of that tract of land conveyed by deed to WISTARIA HEIGHTS APARTMENTS LLC, recorded in Document Number 2019-143350, Multnomah County Deed Records, situated in the Southeast One-Quarter of Section 33, Township 1 North, Range 2 East of the Willamette Meridian, City of Portland, County of Multnomah, State of Oregon, being more particularly described as follows:

COMMENCING at the Northwest corner of said tract, also being a point on the Easterly Right-of-Way line of NE 97th Avenue (25.00 feet from centerline), also being an angle point of said Right-of-Way line;

Thence, along said Right-of-Way line, South 89°32'21" East, a distance of 3.00 feet to an angle point on said Right-of-Way line, also being the POINT OF BEGINNING;

Thence, leaving said Right-of-Way line, and continuing along the Northerly property line of said tract, South 89°32'21" East, a distance of 147.65 feet to the Easterly property line of said tract;

Thence, along said Easterly property line, South 01°08'14" West, a distance of 5.00 feet;

Thence, North 89°32'21" West, a distance of 147.64 feet;

Thence, North 01°00'29" East, a distance of 5.00 feet to the POINT OF BEGINNING.

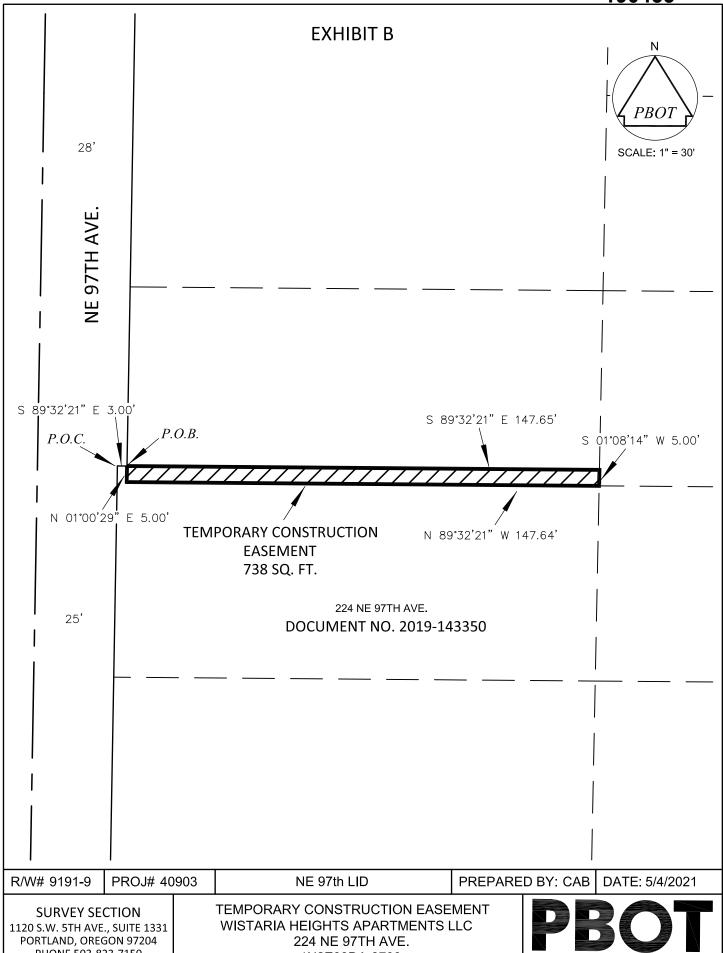
Containing 738 square feet.

Job # 40903 May 4, 2021

REGISTERED PROFESSIONAL LAND SURVEYOR

ari

OREGON MAY 26, 2015 CHRISTOPHER A. BROWN 87332PLS



PHONE 503-823-7150

1N2E33DA-8700



R/W # 9191-10 NE 97TH LID 1N2E33DA-7300 TEMPORARY CONSTRUCTION EASEMENT

EXHIBIT A

A portion of that tract of land conveyed by deed to Gateway Area Apartments LLC, recorded in Document Number 2015-132778, Multnomah County Deed Records, situated in the Southeast One-Quarter of Section 33, Township 1 North, Range 2 East of the Willamette Meridian, City of Portland, County of Multnomah, State of Oregon, being more particularly described as follows:

BEGINNING at the Southeast corner of said tract, also being a point on the Westerly Right-of-Way line of NE 99th Avenue (25.00 feet from centerline);

Thence, leaving said Right-of-Way line and along the Southerly property line of said tract, North 89°32'21" West, a distance of 13.94 feet;

Thence, North 01°08'05" East, a distance of 18.47 feet;

Thence, South 88°51'46" East, a distance of 13.94 feet to a point on said Westerly Right-of-Way line;

Thence, along said Right-of-Way line, South 01°08'14" West, a distance of 18.31 feet to the POINT OF BEGINNING.

Containing 256 square feet.

Job # 40903 May 4, 2021

REGISTERED PROFESSIONAL LAND SURVEYOR

asi

OREGON MAY 26, 2015 CHRISTOPHER A. BROWN 87332PLS

1N2E33DA-7300

PORTLAND BUREAU OF TRANSPORTATION

PHONE 503-823-7150

R/W # 9191-11 NE 97TH LID 1N2E33DA-7500 TEMPORARY CONSTRUCTION EASEMENT

EXHIBIT A

A portion of that tract of land conveyed by deed to Wayne J. Felder and Catherine Y. Felder, recorded in Document Number 2005-203040, Multnomah County Deed Records, situated in the Southeast One-Quarter of Section 33, Township 1 North, Range 2 East of the Willamette Meridian, City of Portland, County of Multnomah, State of Oregon, being more particularly described as follows:

BEGINNING at the Northeast corner of said tract, also being a point on the Westerly Right-of-Way line of NE 99th Avenue (25.00 feet from centerline);

Thence, along said Right-of-Way line, South 01°08'14" West, a distance of 28.79 feet;

Thence, leaving said Right-of-Way line, North 88°51'46" West, a distance of 14.00 feet;

Thence, North 01°08'14" East, a distance of 23.96 feet;

Thence, North 89°36'19" West, a distance of 136.01 feet;

Thence, North 01°08'14" East, a distance of 4.83 feet to the Northerly property line of said tract;

Thence, along said Northerly line, South 89°32'21" East, a distance of 150.01 feet to a point on said Westerly Right-of-Way line, also being the POINT OF BEGINNING.

Containing 1,048 square feet.

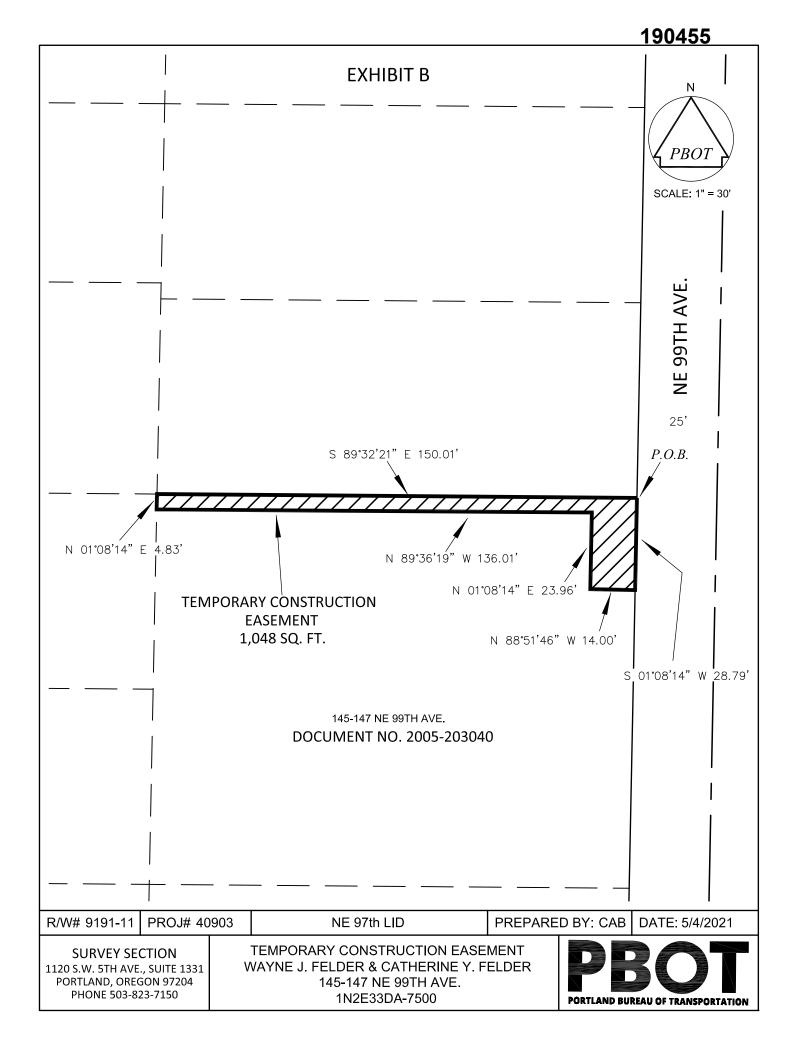
Job # 40903 May 4, 2021

REGISTERED PROFESSIONAL LAND SURVEYOR

(ari

OREGON MAY 26, 2015 CHRISTOPHER A. BROWN 87332PLS

B



$\begin{array}{c} {\rm R/W}~\#\,9191\text{-}12 \\ {\rm NE}~97^{\rm TH}~{\rm LID} \\ {\rm 1N2E33DA\text{-}}3700~\&~5600 \\ {\rm EASEMENT}~{\rm FOR}~{\rm RIGHT\text{-}OF\text{-}WAY}~{\rm PURPOSES} \end{array}$

EXHIBIT A

A portion of that tract of land conveyed by deed to Gateway Area Apartments, LLC, recorded in Document Number 2008-115557 and 2008-094859, Multnomah County Deed Records, situated in the Southeast One-Quarter of Section 33, Township 1 North, Range 2 East of the Willamette Meridian, City of Portland, County of Multnomah, State of Oregon, being more particularly described as follows:

BEGINNING at the Southwest corner of the tract of land described in Document Number 2008-115557, also being a point on the Easterly Right-of-Way line of NE 99th Avenue (25.00 feet from centerline);

Thence, along said Easterly Right-of-Way line, North 01°08'14" East, a distance of 19.67 feet;

Thence, leaving said Right-of-Way line, South 88°50'55" East, a distance of 9.00 feet;

Thence, parallel with said Right-of-Way line, South 01°08'49" West, a distance of 15.72 feet;

Thence, South 89°36'19" East, a distance of 290.88 feet to a point on the Westerly Right-of-Way line of NE 100th Avenue (50.00 feet in width);

Thence, along said Westerly Right-of-Way line, South 01°08'14" West, a distance of 4.17 feet to the Southeast corner of the tract of land described in Document Number 2008-094859:

Thence, along the Southerly property line of the tracts of land described in Document Number 2008-115557 and 2008-094859, North 89°32'21" West, a distance of 299.87 feet to a point on said Easterly Right-of-Way line, also being the POINT OF BEGINNING.

Containing 1,341 square feet.

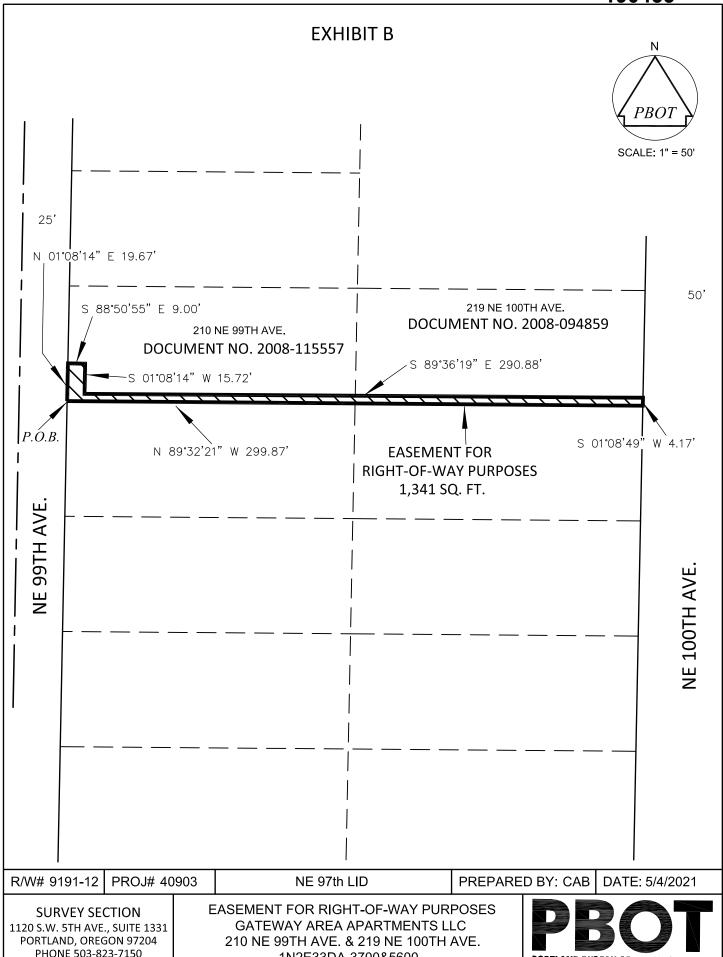
Job # 40903 May 4, 2021

REGISTERED
PROFESSIONAL
LAND SURVEYOR

(arc

OREGON MAY 26, 2015 CHRISTOPHER A. BROWN 87332PLS

190455



PHONE 503-823-7150

1N2E33DA-3700&5600



R/W # 9191-12 NE 97^{TH} LID 1N2E33DA-3700 & 5600 TEMPORARY CONSTRUCTION EASEMENT

EXHIBIT A

A portion of that tract of land conveyed by deed to Gateway Area Apartments, LLC, recorded in Document Number 2008-115557 and 2008-094859, Multnomah County Deed Records, situated in the Southeast One-Quarter of Section 33, Township 1 North, Range 2 East of the Willamette Meridian, City of Portland, County of Multnomah, State of Oregon, being more particularly described as follows:

COMMENCING at the Southwest corner of the tract of land described in Document number 2008-115557, also being a point on the Easterly Right-of-Way line of NE 99th Avenue (25.00 feet from centerline);

Thence, along said Right-of-Way line, North 01°08'14" East, a distance of 19.67 feet to the POINT OF BEGINNING;

Thence, continuing along said Right-of-Way line, North 01°08'14" East, a distance of 5.00 feet;

Thence, leaving said Right-of-Way line, South 88°51'46" East, a distance of 14.00 feet;

Thence, South 01°08'14" West, a distance of 15.66 feet;

Thence, South 89°36'19" East, a distance of 222.24 feet;

Thence, South 00°23'41" West, a distance of 2.06 feet;

Thence, South 89°36'19" East, a distance of 27.43 feet;

Thence, North 00°23'41" East, a distance of 2.06 feet;

Thence, South 89°36'19" East, a distance of 31.21 feet;

Thence, North 01°08'49" East, a distance of 16.55 feet;

Thence, South 88°51'11" East, a distance of 5.00 feet to a point on the Westerly Right-of-Way line of NE 100th Avenue (50.00 feet in width);

Thence, along said Westerly Right-of-Way line, South 01°08'49" West, a distance of 21.48 feet;

Thence, North 89°36'19" West, a distance of 290.88 feet;

Thence North 01°08'14" East, a distance of 15.72 feet;

Thence North 88°50'55" West, a distance of 9.00 feet to a point on said Right-of-Way line, also being the POINT OF BEGINNING.

Containing 1,604 square feet.

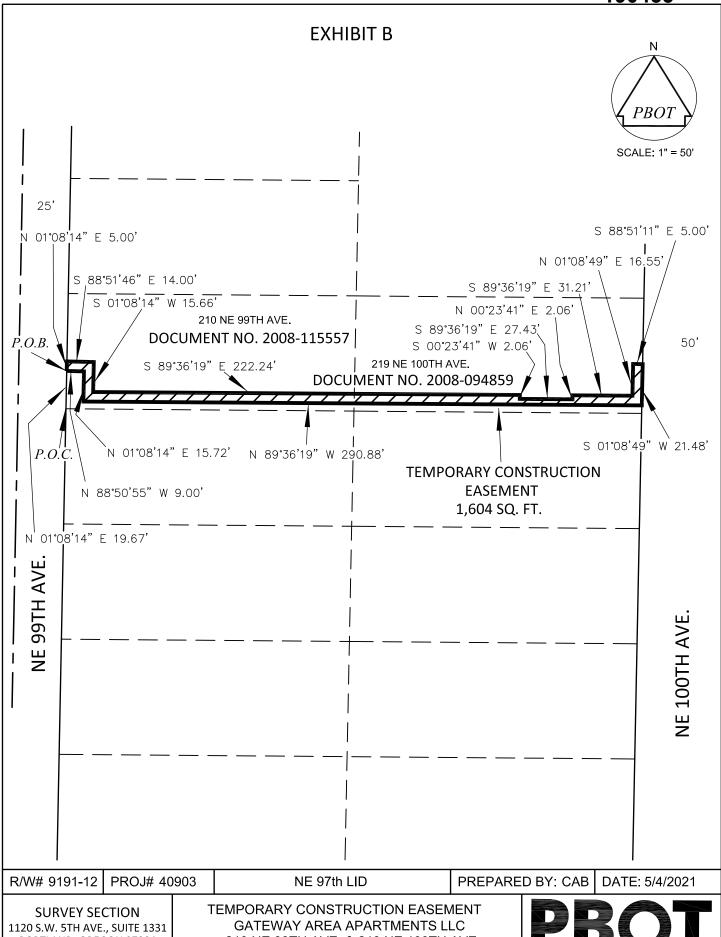
Job # 40903 May 4, 2021

REGISTERED PROFESSIONAL LAND SURVEYOR

ari Bu

OREGON MAY 26, 2015 CHRISTOPHER A. BROWN 87332PLS

190455



PORTLAND, OREGON 97204 PHONE 503-823-7150

210 NE 99TH AVE. & 219 NE 100TH AVE. 1N2E33DA-3700&5600



Exhibit 31

R/W # 9191-13NE 97^{TH} AVENUE PHASE II LID 1N2E33DA-5500FEE TITLE

EXHIBIT A

A portion of that tract of land conveyed by deed to WISTARIA HEIGHTS APARTMENTS LLC, recorded in Document Number 2019-143277, Multnomah County Deed Records, situated in the Southeast One-Quarter of Section 33, Township 1 North, Range 2 East of the Willamette Meridian, City of Portland, County of Multnomah, State of Oregon, being more particularly described as follows:

BEGINNING at the Northwest corner of said tract, also being a point on the Easterly Right-of-Way line of NE 99th Avenue (25.00 feet from centerline);

Thence, leaving said Right-of-Way line and along the Northerly property line of said tract, South 89°32'21" East, a distance of 150.01 feet to the Northeast corner of said tract;

Thence, along the Easterly property line of said tract, South 01°08'14" West, a distance of 60.00 feet to the Southeast corner;

Thence, along the Southerly property line of said tract, North 89°32'21" West, a distance of 150.01 feet to a point on said Easterly Right-of-Way line;

Thence, along said Right-of-Way line, North 01°08'14" East, a distance of 60.00 feet to the POINT OF BEGINNING.

Containing 9,001 square feet.

Job # 40903 May 4, 2021

REGISTERED PROFESSIONAL LAND SURVEYOR

asi

OREGON MAY 26, 2015 CHRISTOPHER A. BROWN 87332PLS

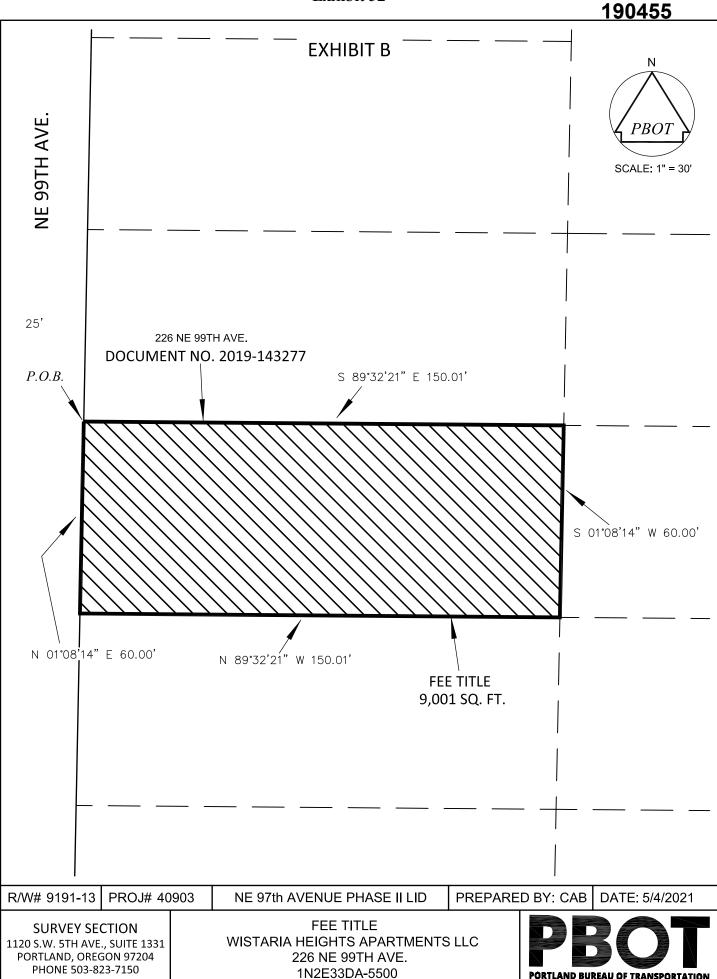




Exhibit 33

R/W # 9191-14 NE 97TH AVENUE PHASE II LID 1N2E33DA-3800 FEE TITLE

EXHIBIT A

A portion of that tract of land conveyed by deed to Michael P Joseph, recorded in Document Number 99-221348, Multnomah County Deed Records, situated in the Southeast One-Quarter of Section 33, Township 1 North, Range 2 East of the Willamette Meridian, City of Portland, County of Multnomah, State of Oregon, being more particularly described as follows:

BEGINNING at the Southeast corner of said tract, also being a point on the Westerly Right-of-Way line of NE 100th Avenue (50.00 feet in width);

Thence, leaving said Right-of-Way line and along the Southerly property line of said tract, North 89°32'21" West, a distance of 149.85 feet to the Southwest corner of said tract;

Thence, along the Westerly property line of said tract, North 01°08'14" East, a distance of 60.00 feet to the Northwest corner of said tract;

Thence, along the Northerly property line of said tract, South 89°32'21" East, a distance of 149.86 feet to the Northeast corner of said tract, also being a point on said Westerly Right-of-Way line;

Thence, along said Right-of-Way line, South 01°08'49" West, a distance of 60.00 feet to the Southeast corner of said tract, also being the POINT OF BEGINNING.

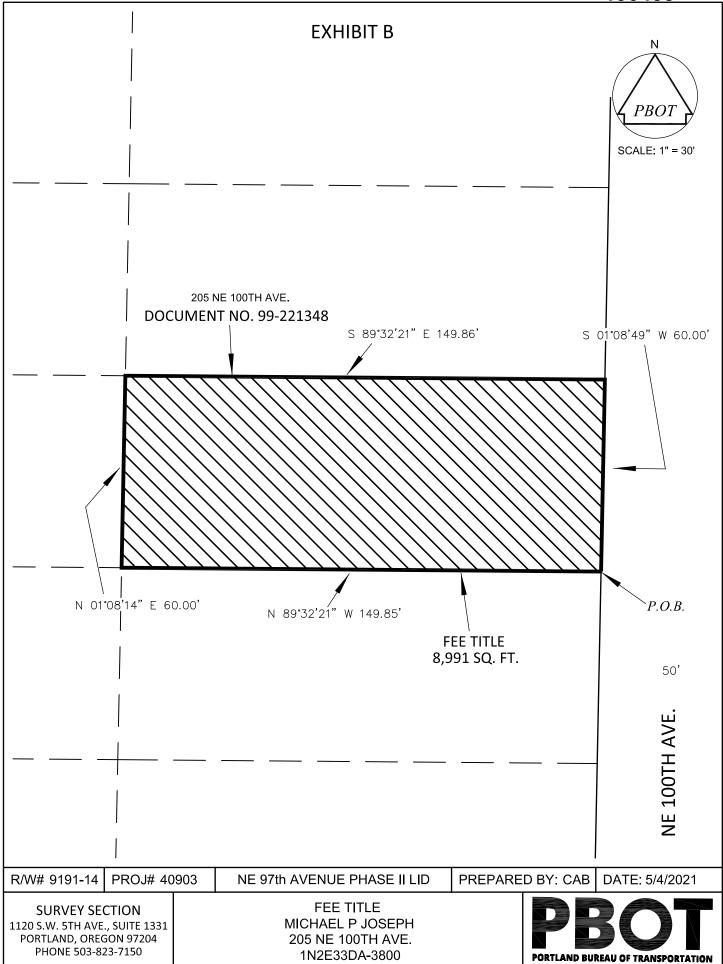
Containing 8,991 square feet.

Job # 40903 May 4, 2021

REGISTERED PROFESSIONAL LAND SURVEYOR

(ali

OREGON MAY 26, 2015 CHRISTOPHER A. BROWN 87332PLS



R/W # 9191-15 NE 97TH LID 1N2E33DA-2000 TEMPORARY CONSTRUCTION EASEMENT

EXHIBIT A

A portion of that tract of land conveyed by deed to AARK, LLC, recorded in Document Number 2004-058871, Multnomah County Deed Records, situated in the Southeast One-Quarter of Section 33, Township 1 North, Range 2 East of the Willamette Meridian, City of Portland, County of Multnomah, State of Oregon, being more particularly described as follows:

COMMENCING at the Northwest corner of said tract, also being a point on the Easterly Right-of-Way line of NE 100th Avenue (50.00 feet in width);

Thence, along said Right-of-Way line, South 01°08'49" West, a distance of 28.63 feet to the POINT OF BEGINNING;

Thence, leaving said Right-of-Way line, South 88°51'11" East, a distance of 5.00 feet;

Thence, South 01°08'49" West, a distance of 75.07 feet;

Thence, North 88°51'11" West, a distance of 5.00 feet to a point on said Right-of-Way line;

Thence, along said Right-of-Way line, North 01°08'49" East, a distance of 75.07 feet to the POINT OF BEGINNING.

Containing 375 square feet.

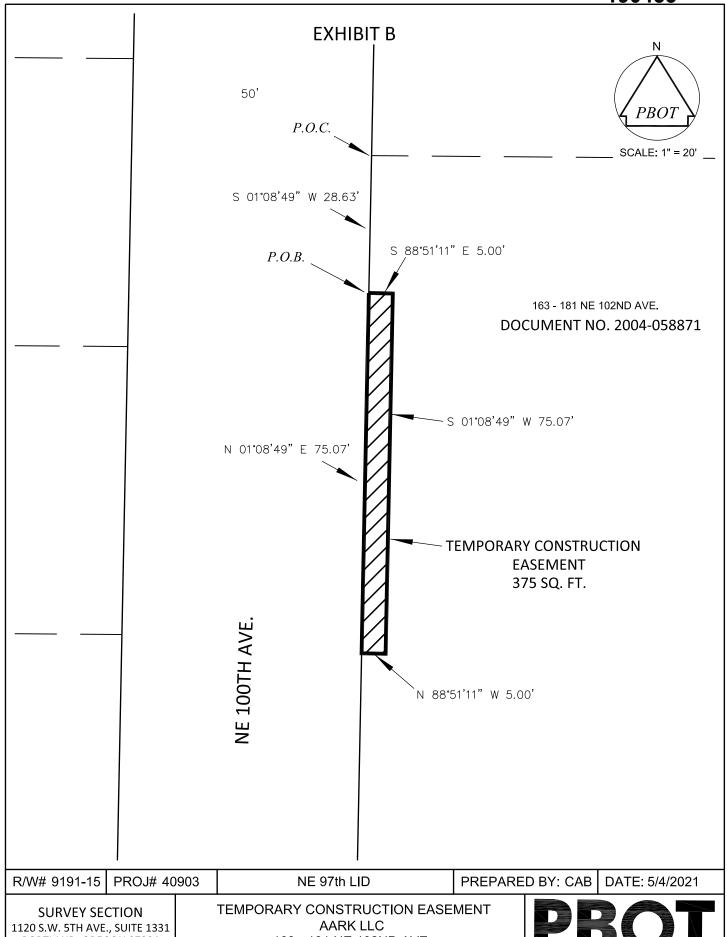
Job # 40903 May 4, 2021

REGISTERED PROFESSIONAL LAND SURVEYOR

asi

OREGON MAY 26, 2015 CHRISTOPHER A. BROWN 87332PLS

B~



PORTLAND, OREGON 97204 PHONE 503-823-7150

163 - 181 NE 102ND AVE. 1N2E33DA-2000



R/W # 9191-16 $NE 97^{TH} LID$ 1N2E33DA-3900TEMPORARY CONSTUCTION EASEMENT

EXHIBIT A

A portion of that tract of land conveyed by deed to Green Castle Properties, LLC, an Oregon limited liability company, recorded in Document Number 2018-015634, Multnomah County Deed Records, situated in the Southeast One-Quarter of Section 33, Township 1 North, Range 2 East of the Willamette Meridian, City of Portland, County of Multnomah, State of Oregon, being more particularly described as follows:

BEGINNING at the Northeast corner of said tract, also being a point on the Westerly Right-of-Way line of NE 100th Avenue (50.00 in width);

Thence, along said Right-of-Way line, South 01°08'49" West, a distance of 17.19 feet;

Thence, leaving said Right-of-Way line, North 88°51'11" West, a distance of 5.00 feet;

Thence, North 01°08'49" East, a distance of 16.29 feet;

Thence, North 89°36'19" West, a distance of 144.85 feet to the Westerly property line of said tract;

Thence, along said property line, North 01°08'14" East, a distance of 1.00 feet to the Northwest corner of said tract;

Thence, along the Northerly property line of said tract, South 89°32'21" East, a distance of 149.87 feet to said Northeast corner, also being the POINT OF BEGINNING

Containing 219 square feet.

Job # 40903 May 4, 2021

REGISTERED PROFESSIONAL LAND SURVEYOR

ari

OREGON MAY 26, 2015 CHRISTOPHER A. BROWN 87332PLS

B

R/W # 9191-17 NE 97 TH LID 1N2E33DA-5400 EASEMENT FOR RIGHT-OF-WAY PURPOSES

EXHIBIT A

A portion of that tract of land conveyed by deed to Green Castle Properties, LLC, recorded in Document Number 2017-039113, Multnomah County Deed Records, situated in the Southeast One-Quarter of Section 33, Township 1 North, Range 2 East of the Willamette Meridian, City of Portland, County of Multnomah, State of Oregon, being more particularly described as follows:

BEGINNING at the Northwest corner of said tract, also being a point on the Easterly Right-of-Way line of NE 97th Avenue (25.00 feet from centerline);

Thence, leaving said Right-of-Way line and along the Northerly property line of said tract, South 89°32'21" East, a distance of 9.00 feet;

Thence, South 01°08'14" West, a distance of 10.46 feet;

Thence, North 88°51'46" West, a distance of 9.00 feet to a point on said Right-of-Way line;

Thence, along said Right-of-Way line, North 01°08'14" East, a distance of 10.36 feet to the POINT OF BEGINNING.

Containing 94 square feet.

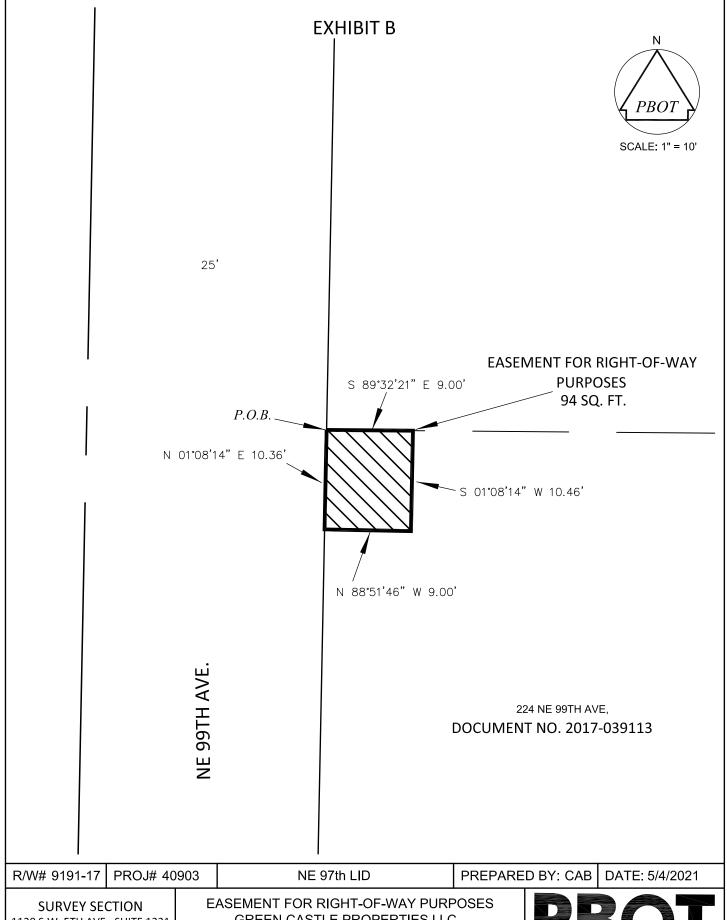
Job # 40903 May 4, 2021

REGISTERED PROFESSIONAL LAND SURVEYOR

asi

OREGON MAY 26, 2015 CHRISTOPHER A. BROWN 87332PLS

B



SURVEY SECTION 1120 S.W. 5TH AVE., SUITE 1331 PORTLAND, OREGON 97204 PHONE 503-823-7150 GREEN CASTLE PROPERTIES LLC

224 NE 99TH AVE.

1N2E33DA-5400



R/W # 9191-17 NE 97TH LID 1N2E33DA-5400 TEMPORARY CONSTRUCTION EASEMENT

EXHIBIT A

A portion of that tract of land conveyed by deed to Green Castle Properties, LLC, recorded in Document Number 2017-039113, Multnomah County Deed Records, situated in the Southeast One-Quarter of Section 33, Township 1 North, Range 2 East of the Willamette Meridian, City of Portland, County of Multnomah, State of Oregon, being more particularly described as follows:

COMMENCING at the Northwest corner of said tract, also being a point on the Easterly Right-of-Way line of NE 97th Avenue (25.00 feet from centerline);

Thence, leaving said Right-of-Way line and along the Northerly property line of said tract, South 89°32'21" East, a distance of 9.00 feet to the POINT OF BEGINNING;

Thence continuing Easterly along said property line, South 89°32'21" East, a distance of 141.01 feet to the Northeast corner of said tract;

Thence, along the Easterly property line of said tract, South 01°8'14" West, a distance of 1.00 feet:

Thence, leaving said Easterly property line, North 89°36'19" West, a distance of 136.02 feet;

Thence, South 01°08'14" West, a distance of 14.36 feet;

Thence, North 88°51'46" West, a distance of 14.00 feet to a point on said Easterly Right-of-Way line;

Thence, along said Right-of-Way line, North 01°08'14" East, a distance of 5.00 feet;

Thence, South 88°51'46" East, a distance of 9.00 feet;

Thence, North 01°08'14" East, a distance of 10.46 feet to the POINT OF BEGINNING.

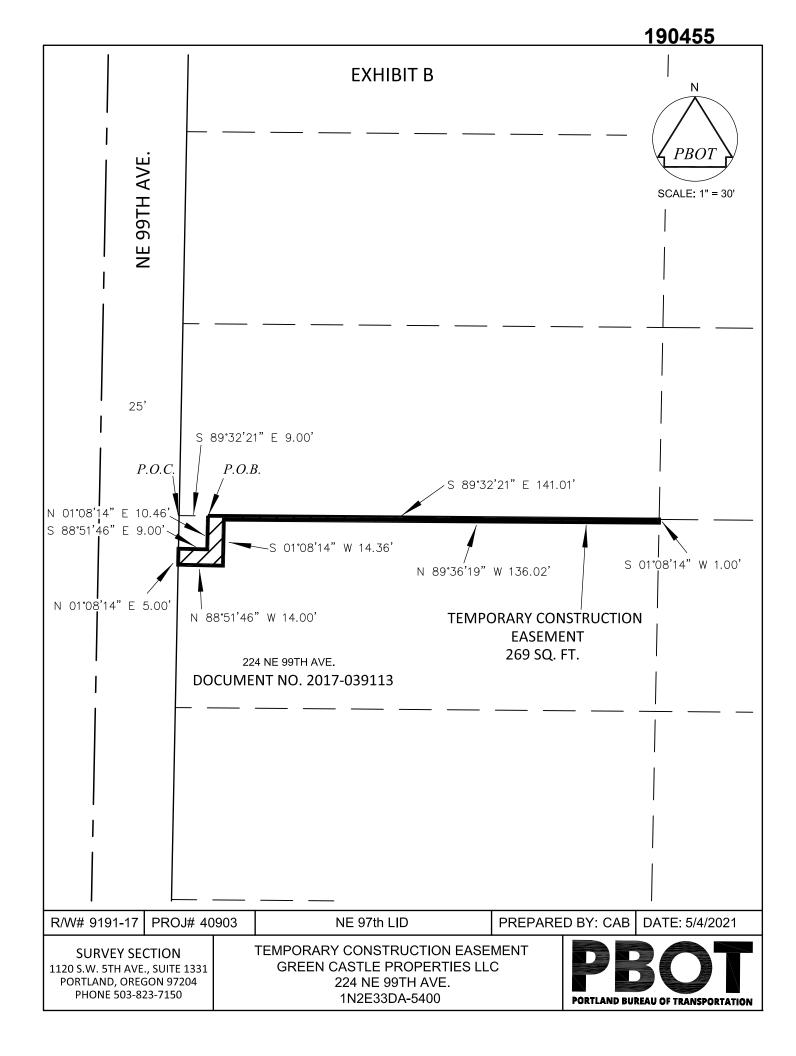
Containing 269 square feet.

Job # 40903 May 4, 2021

REGISTERED PROFESSIONAL LAND SURVEYOR

(ari

OREGON MAY 26, 2015 CHRISTOPHER A. BROWN 87332PLS



R/W # 9191-18 NE 97^{TH} LID 1N2E33DA-5000 & 5100 TEMPORARY CONSTRUCTION EASEMENT

EXHIBIT A

A portion of that tract of land conveyed by deed to MPJC Ventures, LLC, recorded in Document Number 2014-113562, Multnomah County Deed Records, situated in the Southeast One-Quarter of Section 33, Township 1 North, Range 2 East of the Willamette Meridian, City of Portland, County of Multnomah, State of Oregon, being more particularly described as follows:

COMMENCING at the Southwest corner of said tract, also being a point on the Easterly Right-of-Way line of NE 99th Avenue (34.00 feet from centerline);

Thence, along said Right-of-Way line, North 01°08'14" East, a distance of 28.74 feet to the POINT OF BEGINNING;

Thence, continuing Northerly along said Right-of-Way line, North 01°08'14" East, a distance of 72.48 feet;

Thence, leaving said Right-of-Way line, South 88°51'46" East, a distance of 5.00 feet;

Thence, South 01°08'14" West, a distance of 72.48 feet;

Thence, North 88°51'46" West, a distance of 5.00 feet to a point on said Right-of-Way line, also being the POINT OF BEGINNING.

Containing 362 square feet.

Job # 40903 May 4, 2021

REGISTERED PROFESSIONAL LAND SURVEYOR

(ari

OREGON MAY 26, 2015 CHRISTOPHER A. BROWN 87332PLS

Ba

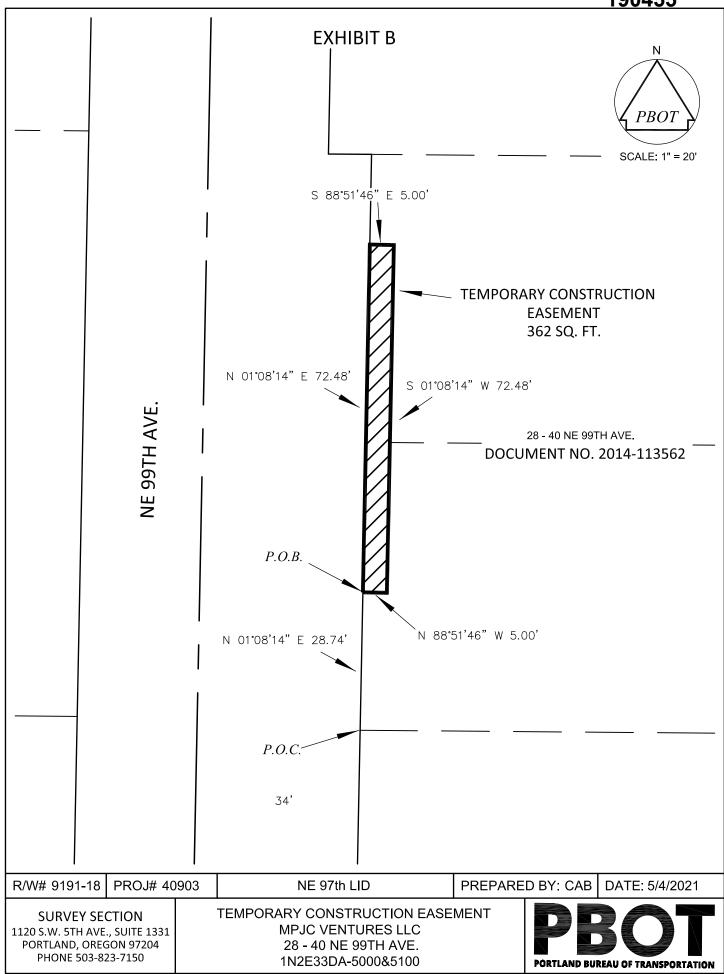


Exhibit 45

R/W # 9191-19 NE 97TH AVENUE PHASE II LID 1N2E33DA-7800 & 8100 FEE TITLE

EXHIBIT A

A portion of that tract of land conveyed by deed to Baltz Family Holdings, LLC, recorded in Document Number 2017-115304, Multnomah County Deed Records, situated in the Southeast One-Quarter of Section 33, Township 1 North, Range 2 East of the Willamette Meridian, City of Portland, County of Multnomah, State of Oregon, being more particularly described as follows:

BEGINNING at the Northwest corner of said tract, also being a point on the Easterly Right-of-Way line of NE 97th Avenue (25.00 feet from centerline);

Thence, leaving said Right-of-Way line an along the Northerly property line of said tract, South 89°32'21" East, a distance of 7.50 feet;

Thence, parallel with said Easterly Right-of-Way line, South 01°00'29" West, a distance of 27.53 feet;

Thence, South 89°36'19" East, a distance of 283.54 feet;

Thence, parallel with the Westerly Right-of-Way line of NE 99th Avenue (25.00 feet from centerline) North 01°08'14" East, a distance of 15.19 feet;

Thence, South 88°51'46" East, a distance of 9.00 feet to a point on the Westerly Right-of-Way line of NE 99th Avenue (25.00 feet from centerline);

Thence, along said Westerly Right-of-Way line, South 01°08'14" West, a distance of 90.00 feet;

Thence, leaving said Westerly Right-of-Way line, North 88°51'46" West, a distance of 9.00 feet:

Thence, parallel with said Westerly Right-of-Way line, North 01°08'14" East, a distance of 14.80 feet;

Thence North 89°36'19" West, a distance of 285.40 feet;

Thence, parallel with said Easterly Right-of-Way line of NE 97th Avenue, South 01°00'29" West, a distance of 207.01 feet;

Thence, South 44°17'55" East, a distance of 8.44 feet to a point on the Northerly Right-of-Way line of E Burnside Street (40.00 feet from centerline);

Thence, along said Northerly Right-of-Way line, North 89°36'19" West, a distance of 11.50 feet to the Easterly Right-of-Way line of NE 97th Avenue (25.00 feet from centerline);

Thence, along said Easterly Right-of-Way line, North 01°00'29" East, a distance of 300.55 feet to the POINT OF BEGINNING.

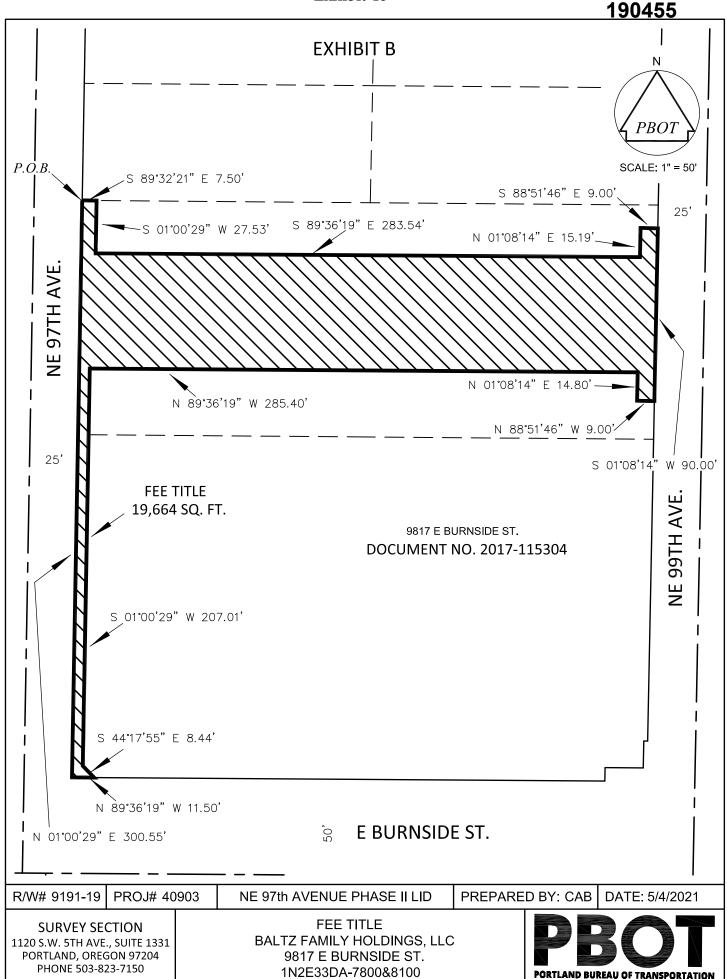
Containing 19,664 square feet.

Job # 40903 May 4, 2021

REGISTERED PROFESSIONAL LAND SURVEYOR

(ari

OREGON MAY 26, 2015 CHRISTOPHER A. BROWN 87332PLS



1N2E33DA-7800&8100

R/W # 9191-19NE 97^{TH} LID 1N2E33DA-7800 & 8100TEMPORARY CONSTRUCTION EASEMENT

EXHIBIT A

A portion of that tract of land conveyed by deed to Baltz Family Holdings, LLC, recorded in Document Number 2017-115304,, Multnomah County Deed Records, situated in the Southeast One-Quarter of Section 33, Township 1 North, Range 2 East of the Willamette Meridian, City of Portland, County of Multnomah, State of Oregon, being more particularly described as follows:

Parcel 1:

COMMENCING at the Northwest corner of said tract, also being a point on the Easterly Right-of-Way line of NE 97th Avenue (25.00 feet from centerline);

Thence, leaving said Right-of-Way line and along the Northerly property line of said tract, South 89°32'21" East, a distance of 7.50 feet to the POINT OF BEGINNING;

Thence, continuing along said property line, South 89°32'21" East, a distance of 5.00 feet;

Thence, South 01°00'29" West, a distance of 22.52 feet;

Thence, South 89°36'19" East, a distance of 273.55 feet;

Thence, North 00°16'37" East, a distance of 15.42 feet;

Thence, South 89°36'19" East, a distance of 14.23 feet to a point on the Westerly Right-of-Way line of NE 99th Avenue (25.00 feet from centerline);

Thence, along said Westerly Right-of-Way line, South 01°08'14" West, a distance of 5.35 feet to a point herein after known as POINT "A";

Thence, North 88°51'46" West, a distance of 9.00 feet;

Thence, South 01°08'14" West, a distance of 15.19 feet;

Thence, North 89°36'19" West, a distance of 283.54 feet;

Thence, North 01°00'29" East, a distance of 27.53 feet to a point on said Northerly property line, also being the POINT OF BEGINNING.

Containing 1,657 square feet.

TOGETHER WITH:

Parcel 2:

COMMENCING at said POINT "A"

Thence, along the Westerly Right-of-Way line of NE 99th Avenue (25.00 feet from centerline), South 01°08'14" West, a distance of 90.00 feet to the POINT OF BEGINNING;

Thence, continuing along said Westerly Right-of-Way line, South 01°08'14" West, a distance of 6.55 feet;

Thence, leaving said Right-of-Way line, North 88°51'46" West, a distance of 14.00 feet;

Thence, North 01°08'14" East, a distance of 16.29 feet;

Thence, North 89°36'19" West, a distance of 275.39 feet;

Thence, South 01°00'29" West, a distance of 189.76 feet;

Thence, South 44°17'55" East, a distance of 18.64 feet;

Thence, South 89°36'19" East, a distance of 30.11 feet;

Thence, South 00°23'41" West, a distance of 5.00 feet to the Northerly Right-of-Way line of E Burnside Street (40.00 feet from centerline);

Thence, along said Right-of-Way line, North 89°36'19" West, a distance of 42.42 feet;

Thence, leaving said Right-of-Way line, North 44°17'55" West, a distance of 8.44 feet;

Thence, North 01°00'29" East, a distance of 207.01 feet;

Thence, South 89°36'19" East, a distance of 285.40 feet;

Thence, South 01°08'14" West, a distance of 14.80 feet;

Thence, South 88°51'46" East, a distance of 9.00 feet, to a point on said Easterly Right-of-Way line of NE 99th Avenue, also being the POINT OF BEGINNING.

Containing 2,894 square feet.

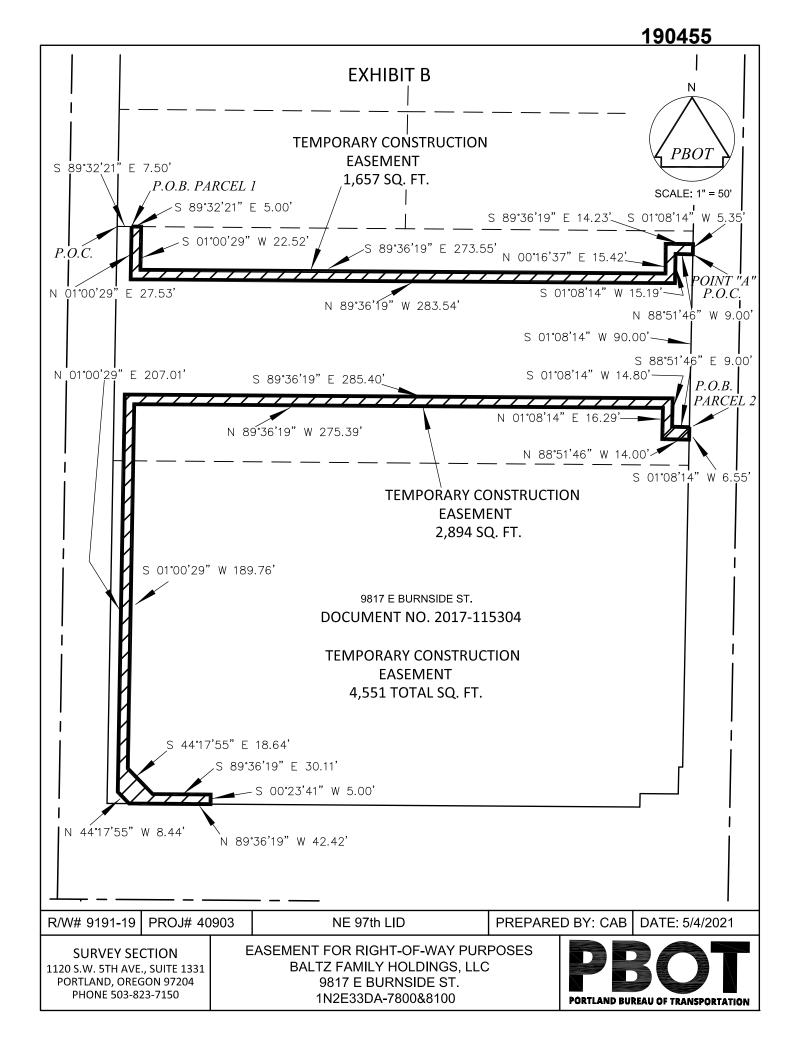
Containing 4,551 total square feet.

Job # 40903 May 4, 2021

REGISTERED PROFESSIONAL LAND SURVEYOR

(ali

OREGON MAY 26, 2015 CHRISTOPHER A. BROWN 87332PLS



R/W # 9191-20 NE 97^{TH} LID 1N2E33DA-8400 & 8500 EASEMENT FOR RIGHT-OF-WAY PURPOSES

EXHIBIT A

A portion of that tract of land conveyed by deed to Baltz Burnside Holdings, LLC, recorded in Document Number 2017-115304, Multnomah County Deed Records, situated in the Southeast One-Quarter of Section 33, Township 1 North, Range 2 East of the Willamette Meridian, City of Portland, County of Multnomah, State of Oregon, being more particularly described as follows:

BEGINNING at the Northwest corner of said tract, also being a point on the Easterly Right-of-Way line of NE 97th Avenue (25.00 feet from centerline);

Thence, leaving said Right-of-Way line and along the Northerly property line of said tract, South 89°32'21" East, a distance of 7.50 feet;

Thence, South 01°00'29" West, a distance of 122.01 feet to the Southerly property line of said tract;

Thence, along said Southerly property line, North 89°32'21" West, a distance of 7.50 feet to a point on said Easterly Right-of-Way line;

Thence, along said Right-of-Way line, North 01°00'29" East, a distance of 122.01 feet to the POINT OF BEGINNING.

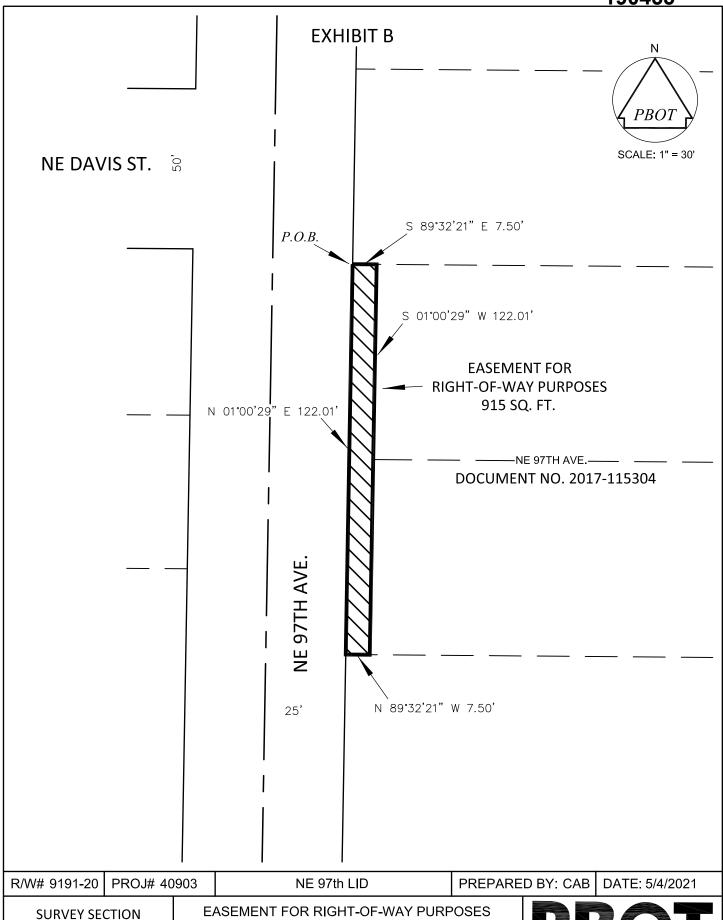
Containing 915 square feet.

Job # 40903 May 4, 2021

REGISTERED PROFESSIONAL LAND SURVEYOR

(ali

OREGON MAY 26, 2015 CHRISTOPHER A. BROWN 87332PLS



SURVEY SECTION 1120 S.W. 5TH AVE., SUITE 1331 PORTLAND, OREGON 97204 PHONE 503-823-7150 EASEMENT FOR RIGHT-OF-WAY PURPOSES
BALTZ FAMILY HOLDINGS, LLC
NE 97TH AVE.
1N2E33DA-8400&8500



R/W # 9191-20 NE 97 TH LID 1N2E33DA-8400 & 8500 TEMPORARY CONSTRUCTION EASEMENT

EXHIBIT A

A portion of that tract of land conveyed by deed to Baltz Burnside Holdings, LLC, recorded in Document Number 2017-115304, Multnomah County Deed Records, situated in the Southeast One-Quarter of Section 33, Township 1 North, Range 2 East of the Willamette Meridian, City of Portland, County of Multnomah, State of Oregon, being more particularly described as follows:

COMMENCING at the Northwest corner of said tract, also being a point on the Easterly Right-of-Way line of NE 97th Avenue (25.00 feet from centerline);

Thence, leaving said Right-of-Way line and along the Northerly property line of said tract, South 89°32'21" East, a distance of 7.50 feet to the POINT OF BEGINNING;

Thence, continuing along said line, South 89°32'21" East, a distance of 5.00 feet;

Thence, South 01°00'29" West, a distance of 122.01 feet;

Thence, North 89°32'21" West, a distance of 5.00 feet;

Thence, North 01°00'29" East, a distance of 122.01 feet to the POINT OF BEGINNING.

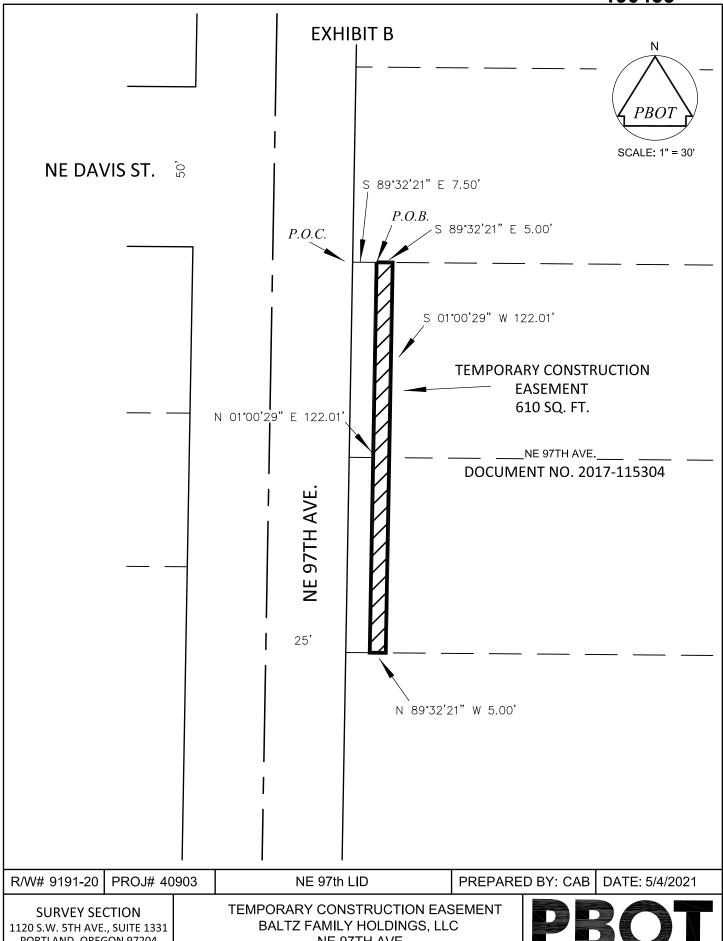
Containing 610 square feet.

Job # 40903 May 4, 2021

REGISTERED PROFESSIONAL LAND SURVEYOR

asi

OREGON MAY 26, 2015 CHRISTOPHER A. BROWN 87332PLS



PORTLAND, OREGON 97204 PHONE 503-823-7150

NE 97TH AVE. 1N2E33DA-8400&8500



R/W # 9191-21 NE 97^{TH} LID 1N2E33DA-8600 EASEMENT FOR RIGHT-OF-WAY PURPOSES

EXHIBIT A

A portion of that tract of land conveyed by deed to Joe M. Westerman and Gordon Jones, recorded in Document Number 2019-034637, Multnomah County Deed Records, situated in the Southeast One-Quarter of Section 33, Township 1 North, Range 2 East of the Willamette Meridian, City of Portland, County of Multnomah, State of Oregon, being more particularly described as follows:

BEGINNING at the Northwest corner of said tract, also being a point on the Easterly Right-of-Way line of NE 97th Avenue (25.00 feet from centerline);

Thence, leaving said Right-of-Way line and along the Northerly property line of said tract, South 89°32'21" East, a distance of 7.50 feet;

Thence, South 01°00'29" West, a distance of 61.00 feet to the Southerly property line of said tract;

Thence, along said Southerly property line, North 89°32'21" West, a distance of 7.50 feet to a point on said Easterly Right-of-Way line;

Thence, along said Right-of-Way line, North 01°00'29" East, a distance of 61.00 feet to the POINT OF BEGINNING.

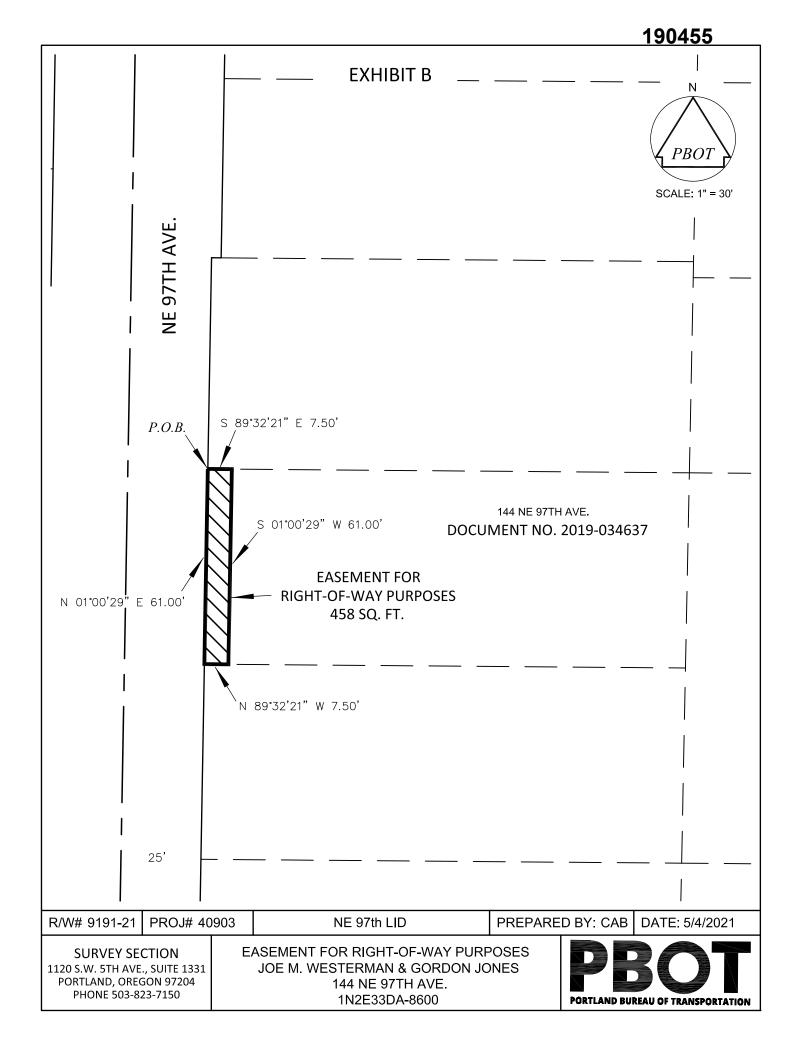
Containing 458 square feet.

Job # 40903 May 4, 2021

REGISTERED
PROFESSIONAL
LAND SURVEYOR

(ali

OREGON MAY 26, 2015 CHRISTOPHER A. BROWN 87332PLS



R/W # 9191-21 NE 97TH LID 1N2E33DA-8600 TEMPORARY CONSTRUCTION EASEMENT

EXHIBIT A

A portion of that tract of land conveyed by deed to Joe M. Westerman and Gordon Jones, recorded in Document Number 2019-034637, Multnomah County Deed Records, situated in the Southeast One-Quarter of Section 33, Township 1 North, Range 2 East of the Willamette Meridian, City of Portland, County of Multnomah, State of Oregon, being more particularly described as follows:

COMMENCING at the Northwest corner of said tract, also being a point on the Easterly Right-of-Way line of NE 97th Avenue (25.00 feet from centerline);

Thence, leaving said Right-of-Way line and along the Northerly property line of said tract, South 89°32'21" East, a distance of 7.50 feet to the POINT OF BEGINNING;

Thence, continuing Easterly along said Northerly line, a distance of 143.00 feet to the Easterly property line of said tract;

Thence, along said Easterly line, South 01°08'14" West, a distance of 4.83 feet;

Thence, North 89°36'19" West, a distance of 137.99 feet;

Thence, South 01°00'29" West, a distance of 56.02 feet to the Southerly property line of said tract;

Thence, along said Southerly line, North 89°32'21" West, a distance of 5.00 feet;

Thence, North 01°00'29" East, a distance of 61.00 feet to said Northerly line, also being the POINT OF BEGINNING.

Containing 982 square feet.

Job # 40903 May 4, 2021

REGISTERED PROFESSIONAL LAND SURVEYOR

(ari

OREGON MAY 26, 2015 CHRISTOPHER A. BROWN 87332PLS

B

