



# **Environmental Overlay Zone Map Correction Project**

**Water Features** 

3322 SW Evergreen Ter

### Legend

taxlots

---- piped stream segment

open stream channel

Wetlands

building footprints

**DRAFT** 

October 19, 2020

The information on the map was derived from digital databases Care was taken in the creation of this map but it is provided "as is". The City of Portland ensures meaningful access to city programs, services, and activities to comply with Civil Rights Title VI and ADA Title II laws and reasonably provides: translation, interpretation, modifications, accommodations, alternative formats, auxiliary aids and services. To request these services, contact 503-823-7700, City TTY 503-823-6868, Relay Service: 711.

25 50 Feet









Innovation. Collaboration. Practical Solutions.

City of Portland, Oregon

## **Environmental Overlay Zone Map Correction Project**

Natural Resources - After 3322 SW Evergreen Ter R305061

Explanation: Delete segments of stream where no water was present in stream channel during site visit.

#### Legend

StreamEdit\_3322SWEvergre

laxiois

---- piped stream segment

open stream channel

Wetlands

building footprints

forest

woodland

shrubland

herbaceous

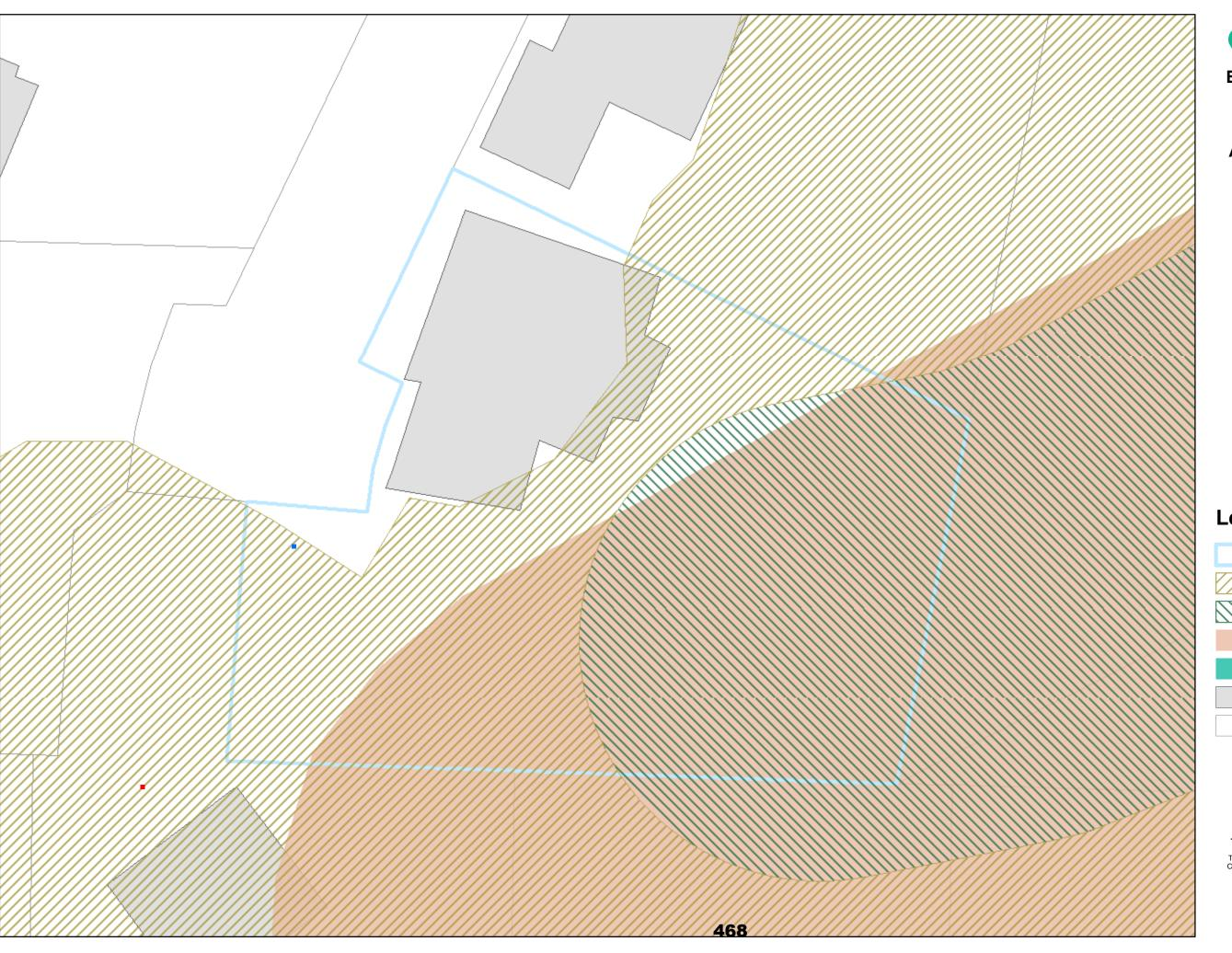
### **DRAFT**

October 21, 2020

The information on the map was derived from digital databases Care was taken in the creation of this map but it is provided "as is". The City of Portland ensures meaningful access to city programs, services, and activities to comply with Civil Rights Title VI and ADA Title II laws and reasonably provides: translation, interpretation, modifications, accommodations, alternative formats, auxiliary aids and services. To request these services, contact 503-823-7700, City TTY 503-823-6868, Relay Service: 711.

25 50 Feet








# **Environmental Overlay Zone Map Correction Project**

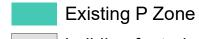
#### Address:

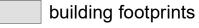
3322 SW EVERGREEN TER R305061

## Legend

Site Visit Tax Lot
Draft C Zones - 4/21/21
Draft P Zones - 4/21/21
Existing C Zono



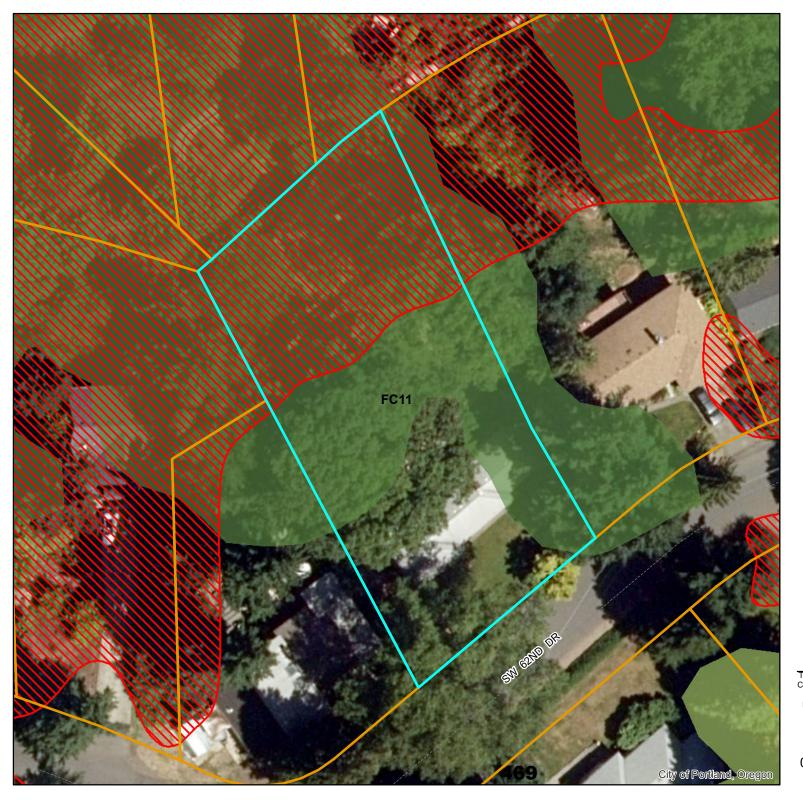






## **DRAFT**

April 5, 2021





# **Environmental Overlay Zone Map Correction Project**

**Vegetation and Slope** 

9460 SW 62nd Dr

### Legend

taxlots

steep slopes (25% or more)

forest

woodland

shrubland

herbaceous

**DRAFT** 

October 19, 2020

The information on the map was derived from digital databases Care was taken in the creation of this map but it is provided "as is". The City of Portland ensures meaningful access to city programs, services, and activities to comply with Civil Rights Title VI and ADA Title II laws and reasonably provides: translation, interpretation, modifications, accommodations, alternative formats, auxiliary aids and services. To request these services, contact 503-823-7700, City TTY 503-823-6868, Relay Service: 711.

25 50 Feet









Innovation. Collaboration. Practical Solutions.

City of Portland, Oregon

# **Environmental Overlay Zone Map Correction Project**

Natural Resources - After 9460 SW 62nd Dr R291176

Explanation: Remap forest vegetation exclude isolated grove of trees that is not part of larger forest patch.

#### Legend

taxlots

forest

woodland

shrubland

herbaceous

**DRAFT** 

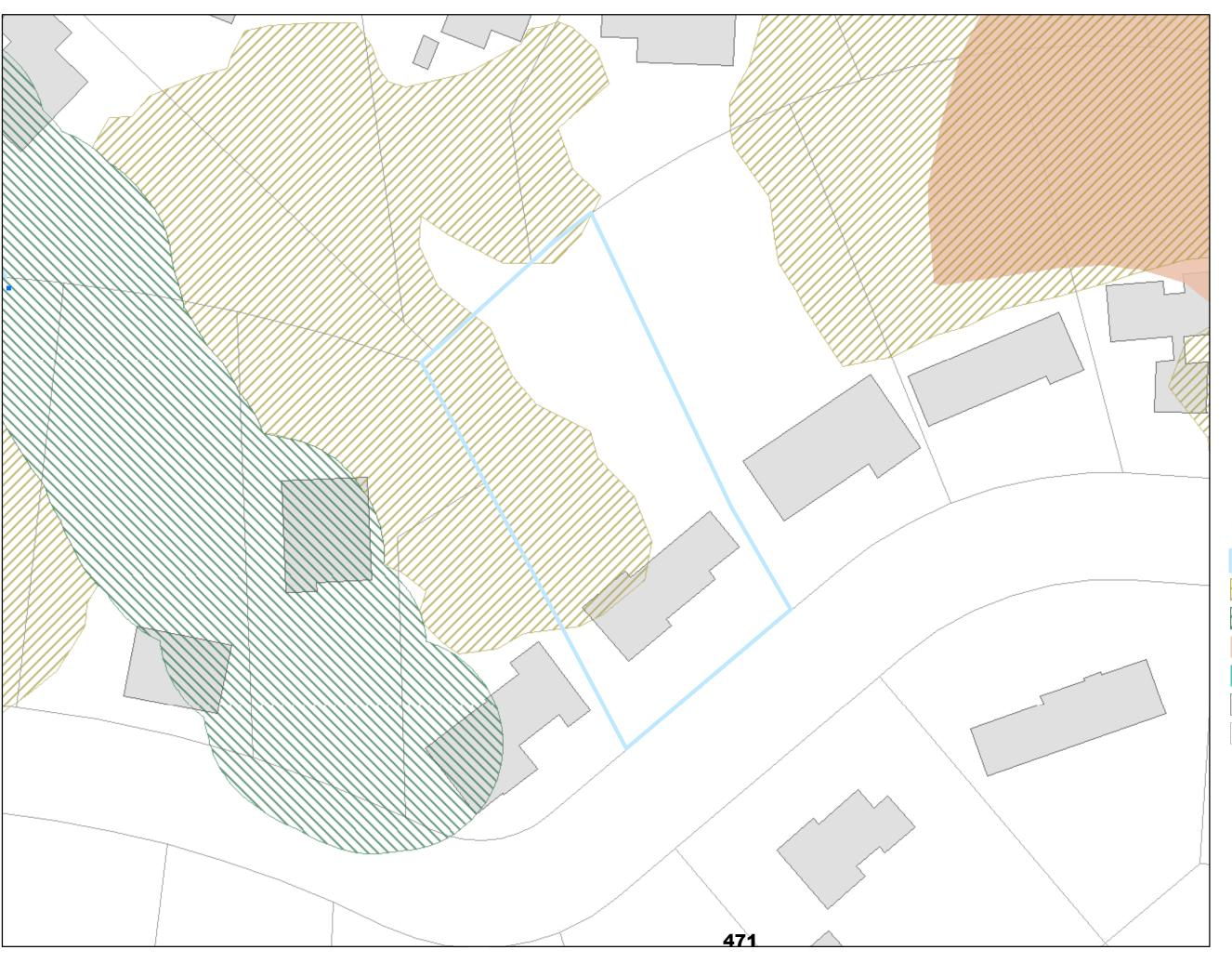
October 21, 2020

The information on the map was derived from digital databases Care was taken in the creation of this map but it is provided "as is". The City of Portland ensures meaningful access to city programs, services, and activities to comply with Civil Rights Title VI and ADA Title II laws and reasonably provides: translation, interpretation, modifications, accommodations, alternative formats, auxiliary aids and services. To request these services, contact 503-823-7700, City TTY 503-823-6868, Relay Service: 711.

75 Feet

37.5







# **Environmental Overlay Zone Map Correction Project**

### Address:

9460 SW 62nd Dr R291176

## Legend

Site Visit Tax Lot

Draft C Zones - 4/21/21

Draft P Zones - 4/21/21

Existing C Zone

Existing P Zone

building footprints

Taxlots

### **DRAFT**

April 5, 2021





# **Environmental Overlay Zone Map Correction Project**

**Vegetation and Slope** 

10401 SW Lancaster Rd

### Legend

taxlots

steep slopes (25% or more)

forest

woodland

. . . .

shrubland

herbaceous


**DRAFT** 

October 19, 2020

The information on the map was derived from digital databases Care was taken in the creation of this map but it is provided "as is". The City of Portland ensures meaningful access to city programs, services, and activities to comply with Civil Rights Title VI and ADA Title II laws and reasonably provides: translation, interpretation, modifications, accommodations, alternative formats, auxiliary aids and services. To request these services, contact 503-823-7700, City TTY 503-823-6868, Relay Service: 711.

25 50 Feet









Innovation. Collaboration. Practical Solutions.

City of Portland, Oregon

# **Environmental Overlay Zone Map Correction Project**

Natural Resources - After 10401 SW Lancaster Rd R154185

Explanation: Remap forest vegetation to better follow dripline of trees and to exclude trees that are not contiguous to the larger forest patch.

### Legend

taxlots

forest

woodland

shrubland

herbaceous

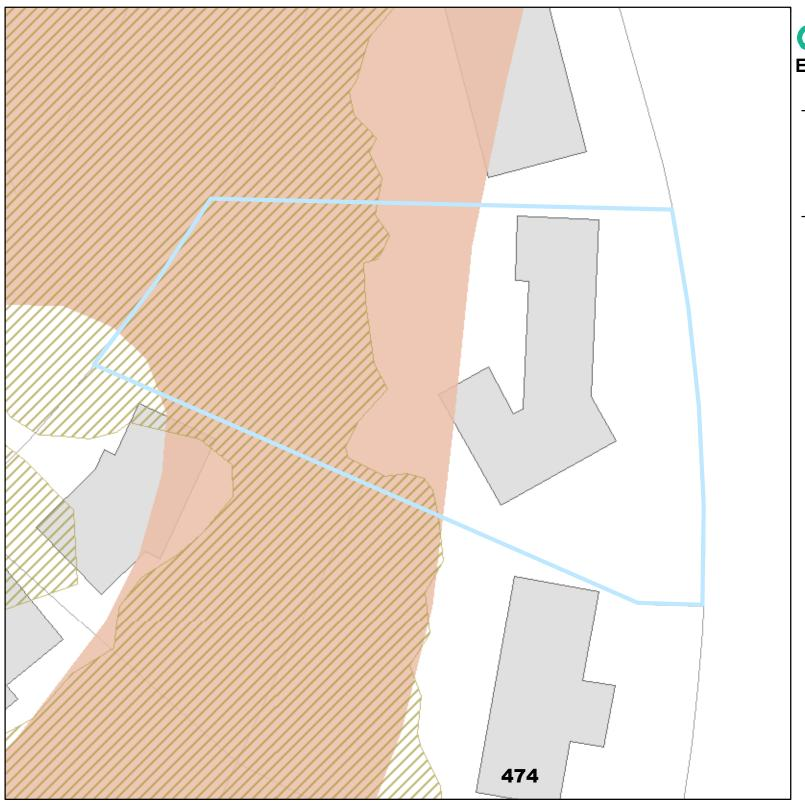
**DRAFT** 

October 21, 2020

The information on the map was derived from digital databases Care was taken in the creation of this map but it is provided "as is". The City of Portland ensures meaningful access to city programs, services, and activities to comply with Civil Rights Title VI and ADA Title II laws and reasonably provides: translation, interpretation, modifications, accommodations, alternative formats, auxiliary aids and services. To request these services, contact 503-823-7700, City TTY 503-823-6868, Relay Service: 711.

30 60 Feet







#### Address:

10401 SW Lancaster Rd R154185

### Legend

Draft P Zone - 4-23-2021

Draft C Zone - 4-23-2021

Existing C Zone

Existing P Zone

building footprints

Taxlots

### **DRAFT**

April 23, 2021





# **Environmental Overlay Zone Map Correction Project**

Natural Resources - Before 4233 NW Twilight Ter (R532869)

**Explanation:** 

#### Legend

----- Urban Service Boundary

site

taxlots

forest

woodland

shrubland

herbaceous

### **DRAFT**

October 20, 2020

The information on the map was derived from digital databases Care was taken in the creation of this map but it is provided "as is". The City of Portland ensures meaningful access to city programs, services, and activities to comply with Civil Rights Title VI and ADA Title II laws and reasonably provides: translation, interpretation, modifications, accommodations, alternative formats, auxiliary aids and services. To request these services, contact 503-823-7700, City TTY 503-823-6868, Relay Service: 711.

75 Feet

37.5









Innovation. Collaboration. Practical Solutions.

City of Portland, Oregon

# **Environmental Overlay Zone Map Correction Project**

Natural Resources - After 4233 NW Twilight Ter (R532869)

Explanation: Remapped forest patch to exclude lower structure shrubland vegetation

#### Legend

	Urban	Service	Bound	lary
--	-------	---------	-------	------

site

taxlots

forest

woodland

shrubland

herbaceous

### **DRAFT**

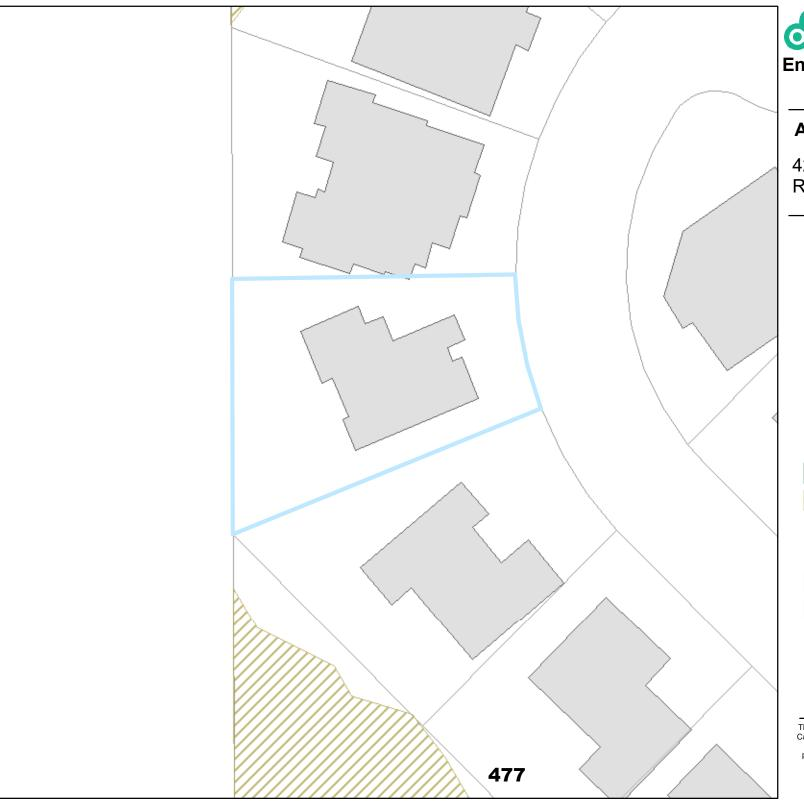
October 20, 2020

The information on the map was derived from digital databases Care was taken in the creation of this map but it is provided "as is". The City of Portland ensures meaningful access to city programs, services, and activities to comply with Civil Rights Title VI and ADA Title II laws and reasonably provides: translation, interpretation, modifications, accommodations, alternative formats, auxiliary aids and services. To request these services, contact 503-823-7700, City TTY 503-823-6868, Relay Service: 711.

37.5

75 Feet







#### Address:

4233 SW Twilight Ter R532869

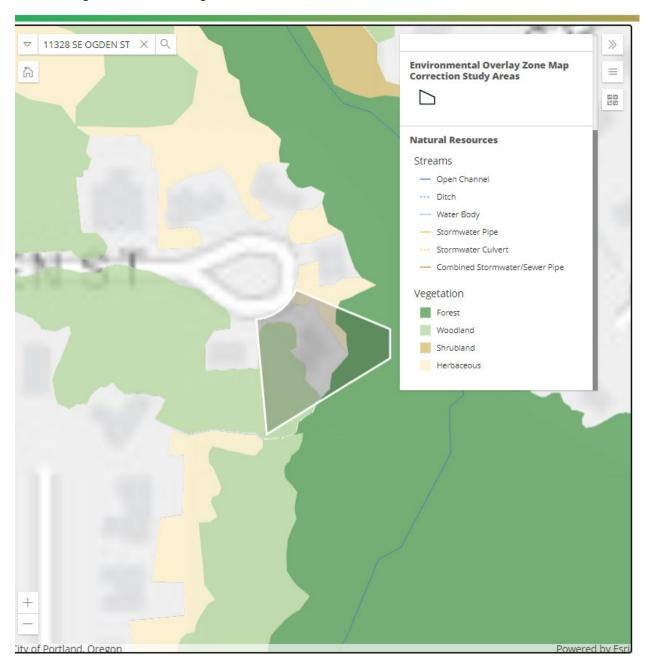
## Legend

- Draft P Zone 4-23-2021
- Draft C Zone 4-23-2021
- Existing C Zone
- Existing P Zone
- building footprints
- Taxlots

### **DRAFT**

April 23, 2021

11328 SE Ogden St – Before Vegetation









Innovation. Collaboration. Practical Solutions.

City of Portland, Oregon

#### **Environmental Overlay Zone Map Correction Project**

**Natural Resources - After** 11328 SE Ogden St (R227805)

**Explanation: Remapped forest** and woodland patches to follow tree canopy

#### Legend

site

taxlots

piped stream segment

open stream channel

forest

woodland

shrubland

herbaceous

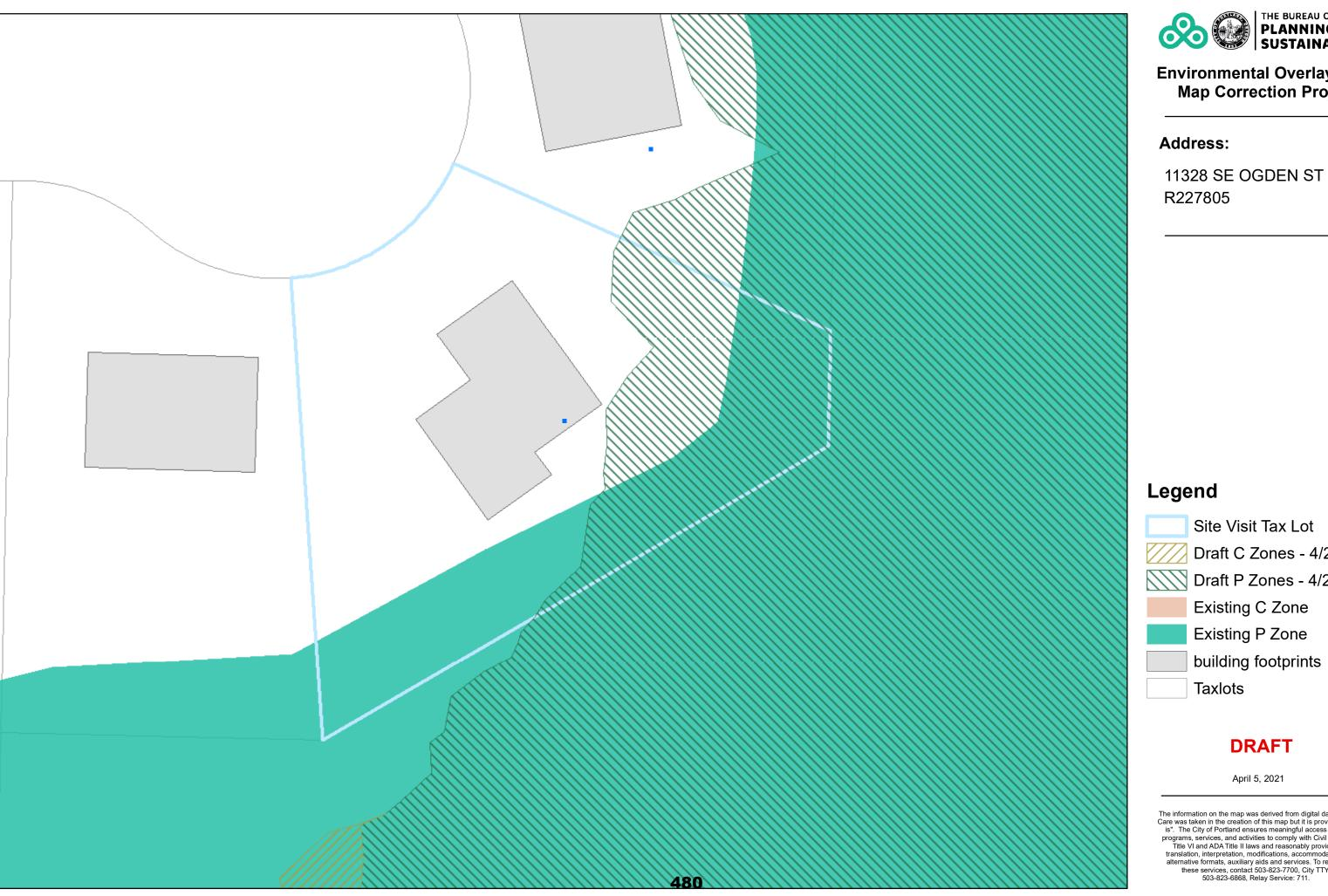
### **DRAFT**

October 20, 2020

The information on the map was derived from digital databases Care was taken in the creation of this map but it is provided "as is". The City of Portland ensures meaningful access to city programs, services, and activities to comply with Civil Rights Title VI and ADA Title II laws and reasonably provides: translation, interpretation, modifications, accommodations, alternative formats, auxiliary aids and services. To request these services, contact 503-823-7700, City TTY 503-823-6868, Relay Service: 711.

55 110 Feet





THE BUREAU OF PLANNING & SUSTAINABILITY

### **Environmental Overlay Zone Map Correction Project**

Draft C Zones - 4/21/21 Draft P Zones - 4/21/21

Existing C Zone

Existing P Zone





# **Environmental Overlay Zone Map Correction Project**

Natural Resources - Before 155 NW Miller Rd (R324726)

**Explanation:** 

#### Legend

----- Urban Service Boundary

site

taxlots

---- piped stream segment

open stream channel

forest

woodland

shrubland

herbaceous

### **DRAFT**

October 20, 2020

The information on the map was derived from digital databases Care was taken in the creation of this map but it is provided "as is". The City of Portland ensures meaningful access to city programs, services, and activities to comply with Civil Rights Title VI and ADA Title II laws and reasonably provides: translation, interpretation, modifications, accommodations, alternative formats, auxiliary aids and services. To request these services, contact 503-823-7700, City TTY 503-823-6868, Relay Service: 711.

60 120 Feet









Innovation. Collaboration. Practical Solutions.

City of Portland, Oregon

## **Environmental Overlay Zone Map Correction Project**

Natural Resources - After 155 NW Miller Rd (R324726)

Explanation: Remapped the forest vegetation to break the patch at the road (mapping could continue outside of the USB.)

#### Legend

 Urban	Service	Bounda	arv
Ulbali	OCI VICE	Doullus	עוג

site

taxlots

---- piped stream segment

open stream channel

forest

woodland

shrubland

herbaceous

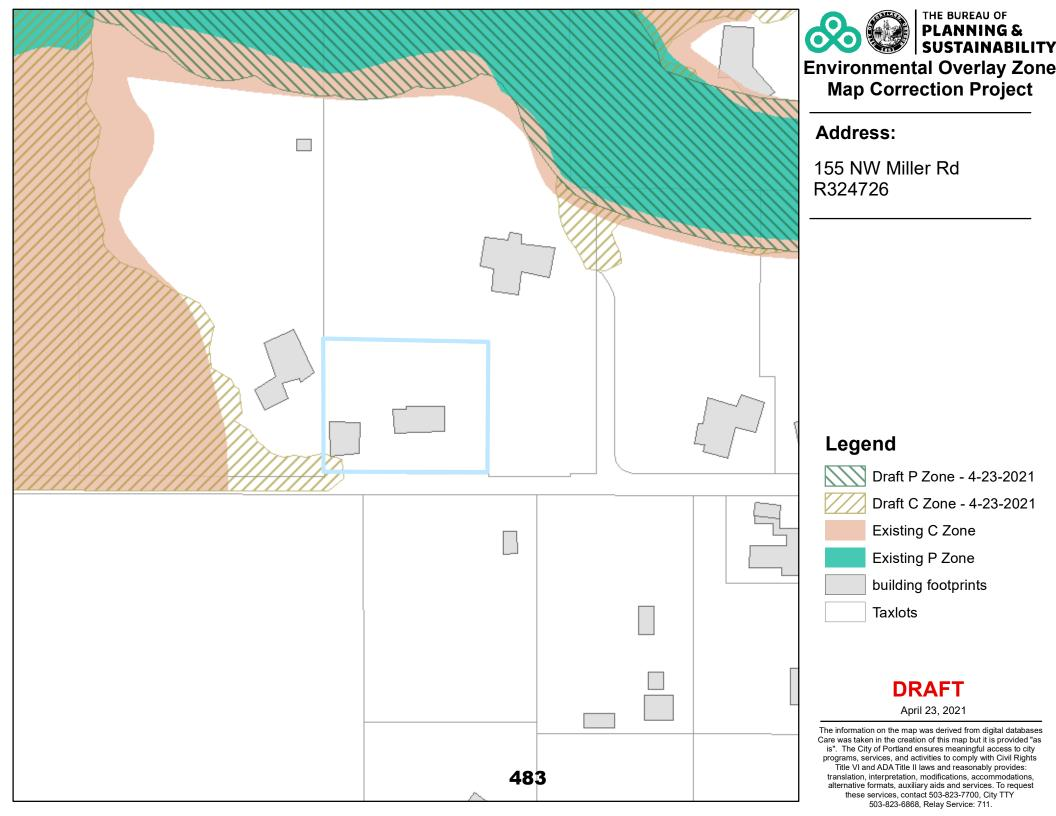
### **DRAFT**

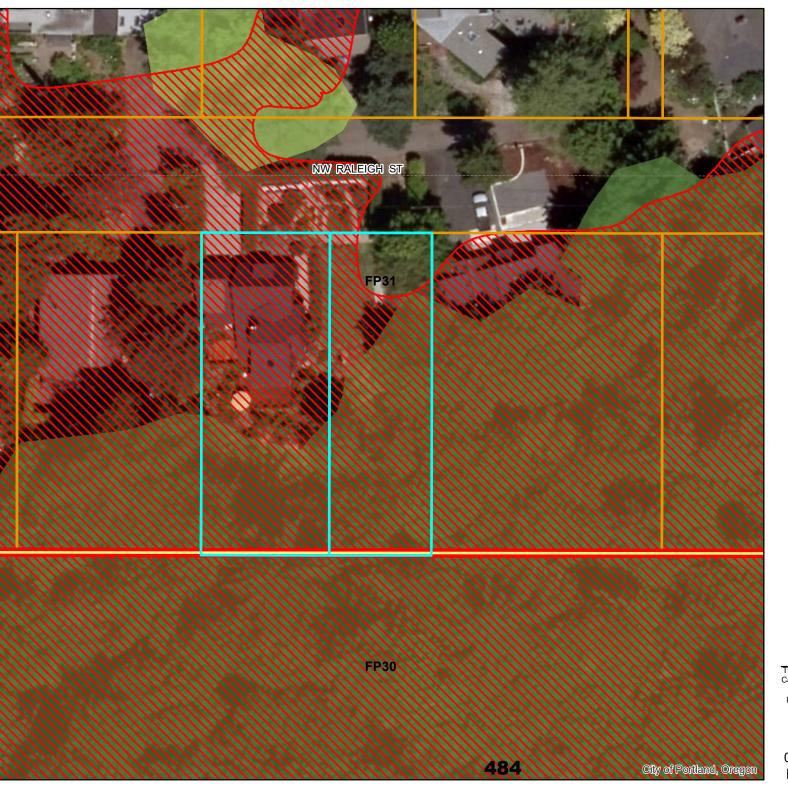
October 20, 2020

The information on the map was derived from digital databases Care was taken in the creation of this map but it is provided "as is". The City of Portland ensures meaningful access to city programs, services, and activities to comply with Civil Rights Title VI and ADA Title II laws and reasonably provides: translation, interpretation, modifications, accommodations, alternative formats, auxiliary aids and services. To request these services, contact 503-823-7700, City TTY 503-823-6868, Relay Service: 711.

60 120 Feet









#### **Environmental Overlay Zone Map Correction Project**

**Vegetation and Slope** 

3450 NW Raleigh St

#### Legend

taxlots

steep slopes (25% or more)

forest

woodland

shrubland

herbaceous

**DRAFT** 


October 6, 2020

The information on the map was derived from digital databases Care was taken in the creation of this map but it is provided "as is". The City of Portland ensures meaningful access to city programs, services, and activities to comply with Civil Rights Title VI and ADA Title II laws and reasonably provides: translation, interpretation, modifications, accommodations, alternative formats, auxiliary aids and services. To request these services, contact 503-823-7700, City TTY 503-823-6868, Relay Service: 711.

25

50 Feet









Innovation. Collaboration. Practical Solutions.

City of Portland, Oregon

# **Environmental Overlay Zone Map Correction Project**

Natural Resources - After 3450 NW Raleigh St R528440

Explanation: Remap forest vegetation to follow dripline of trees.

### Legend

taxlots forest

woodland

shrubland

herbaceous

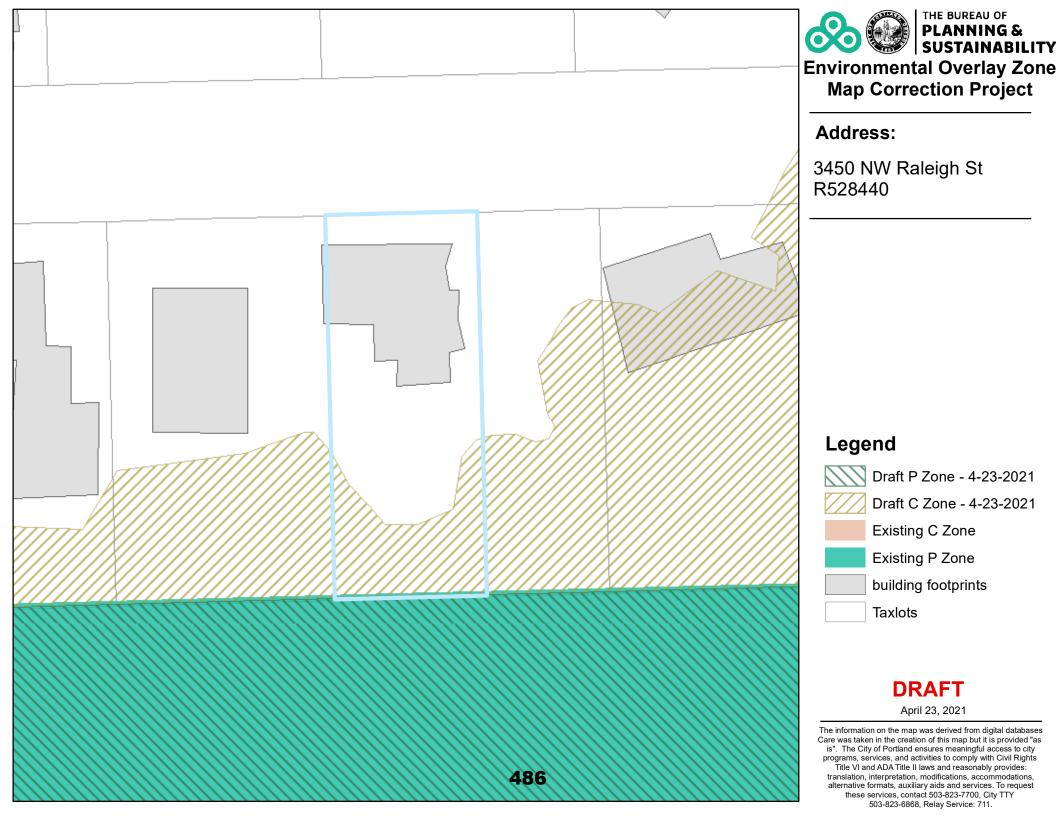
**DRAFT** 

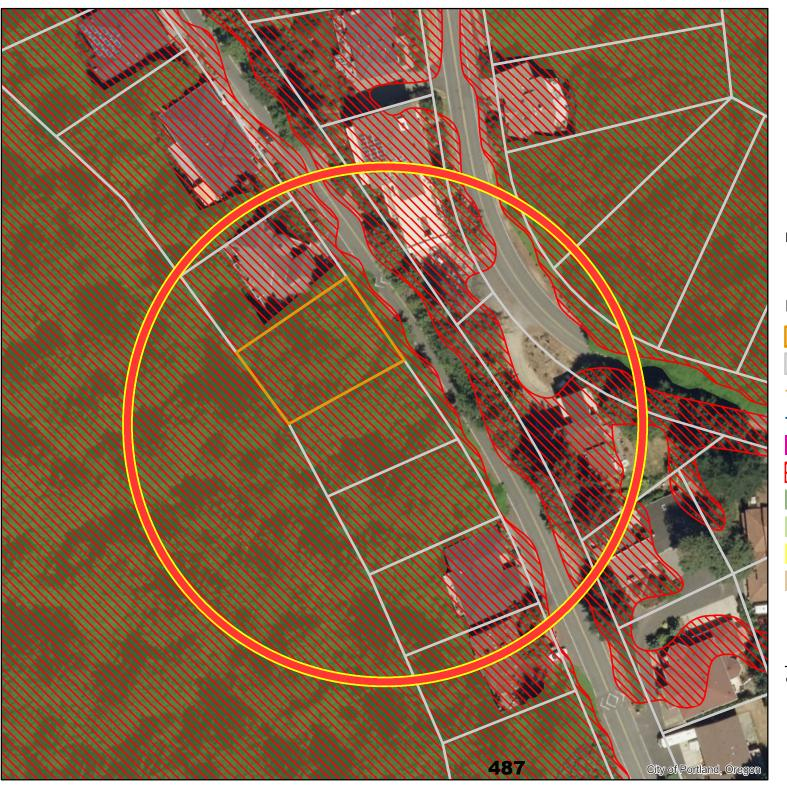
October 20, 2020

The information on the map was derived from digital databases Care was taken in the creation of this map but it is provided "as is". The City of Portland ensures meaningful access to city programs, services, and activities to comply with Civil Rights Title VI and ADA Title II laws and reasonably provides: translation, interpretation, modifications, accommodations, alternative formats, auxiliary aids and services. To request these services, contact 503-823-7700, City TTY 503-823-6868, Relay Service: 711.

15 30 Feet









#### **Environmental Overlay Zone Map Correction Project**

**Natural Resources - Before** 2918 NE Rocky Butte Rd (R230418)

**Explanation:** 

#### Legend

site

taxlots

piped stream segment

open stream channel

Wetlands

steep slopes (25% or more)

forest

woodland

shrubland

herbaceous

### **DRAFT**

October 15, 2020

The information on the map was derived from digital databases Care was taken in the creation of this map but it is provided "as is". The City of Portland ensures meaningful access to city programs, services, and activities to comply with Civil Rights Title VI and ADA Title II laws and reasonably provides: translation, interpretation, modifications, accommodations, alternative formats, auxiliary aids and services. To request these services, contact 503-823-7700, City TTY 503-823-6868, Relay Service: 711.

50

100 Feet







Innovation. Collaboration. Practical Solutions.

City of Portland, Oregon

## **Environmental Overlay Zone Map Correction Project**

Natural Resources - After 2918 NE Rocky Butte Rd (R230418)

Explanation: Remove 40% slope designation from area highlighted in blue; remap forest patch to follow tree canopy

#### Legend

site

5110

taxlots

steep slopes (25% or more)

forest

woodland

shrubland

herbaceous

LiDAR Hillshade (2014)

- High : 254

Low: 0

#### **DRAFT**

October 20, 2020

The information on the map was derived from digital databases Care was taken in the creation of this map but it is provided "as is". The City of Portland ensures meaningful access to city programs, services, and activities to comply with Civil Rights Title VI and ADA Title II laws and reasonably provides: translation, interpretation, modifications, accommodations, alternative formats, auxiliary aids and services. To request these services, contact 503-823-7700, City TTY 503-823-6868, Relay Service: 711.

37.5

75 Fee

e: 711. Feet





#### Address:

2918 NE Rocky Butte Rd R230418

## Legend

Draft P Zone - 4-23-2021

Draft C Zone - 4-23-2021

Existing C Zone

Existing P Zone

building footprints

Taxlots

#### **DRAFT**

April 23, 2021





# **Environmental Overlay Zone Map Correction Project**

**Vegetation and Slope** 

237 NW Skyline Blvd

### Legend

taxlots

steep slopes (25% or more)

forest

woodland

shrubland

herbaceous

**DRAFT** 

September 29, 2020

The information on the map was derived from digital databases Care was taken in the creation of this map but it is provided "as is". The City of Portland ensures meaningful access to city programs, services, and activities to comply with Civil Rights Title VI and ADA Title II laws and reasonably provides: translation, interpretation, modifications, accommodations, alternative formats, auxiliary aids and services. To request these services, contact 503-823-7700, City TTY 503-823-6868, Relay Service: 711.

87.5 175 Feet









Innovation. Collaboration. Practical Solutions.

City of Portland, Oregon

# **Environmental Overlay Zone Map Correction Project**

Natural Resources - After 237 NW Skyline Blvd R324598

Explanation: Reclassify strip of vegetation along south lot line. This is woodland vegetation, not forest vegetation.

#### Legend

taxlots

ιαλίσιο

forest

woodland

shrubland

herbaceous

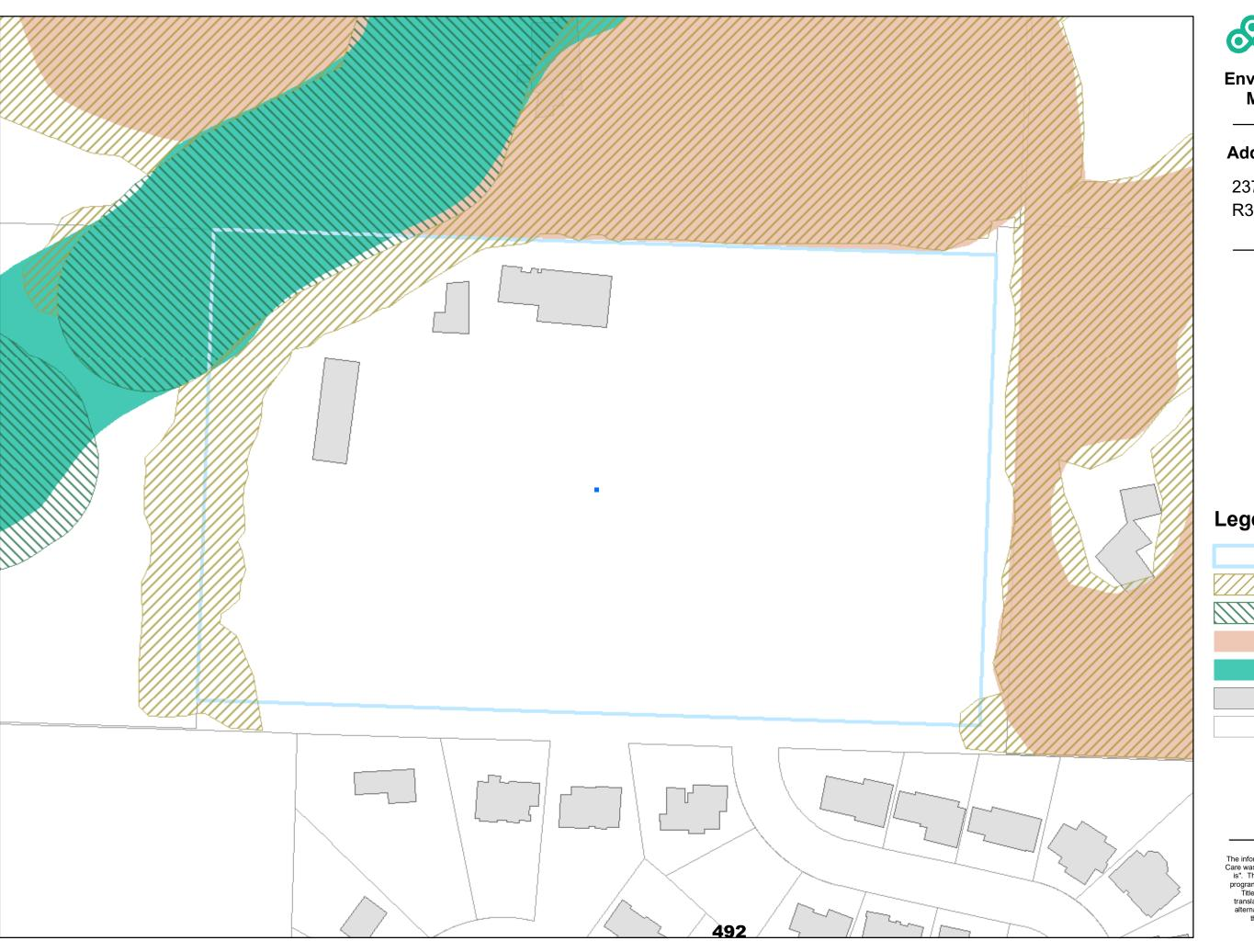
**DRAFT** 

October 19, 2020

The information on the map was derived from digital databases Care was taken in the creation of this map but it is provided "as is". The City of Portland ensures meaningful access to city programs, services, and activities to comply with Civil Rights Title VI and ADA Title II laws and reasonably provides: translation, interpretation, modifications, accommodations, alternative formats, auxiliary aids and services. To request these services, contact 503-823-7700, City TTY 503-823-6868, Relay Service: 711.

80 160 Feet







### **Environmental Overlay Zone Map Correction Project**

### Address:

237 NW SKYLINE BLVD R324598

## Legend

- Site Visit Tax Lot Draft C Zones - 4/21/21 Draft P Zones - 4/21/21 Existing C Zone
- Existing P Zone
- building footprints
  - **Taxlots**

### **DRAFT**

April 5, 2021





# **Environmental Overlay Zone Map Correction Project**

Natural Resources - Before 2132 SW Arnold St (R140293)

**Explanation:** 

#### Legend

site

taxlots

---- piped stream segment

open stream channel

Wetlands

forest

woodland

. . . .

shrubland

herbaceous

### **DRAFT**

October 15, 2020

The information on the map was derived from digital databases Care was taken in the creation of this map but it is provided "as is". The City of Portland ensures meaningful access to city programs, services, and activities to comply with Civil Rights Title VI and ADA Title II laws and reasonably provides: translation, interpretation, modifications, accommodations, alternative formats, auxiliary aids and services. To request these services, contact 503-823-7700, City TTY 503-823-6868, Relay Service: 711.

40 80 Feet







## **Environmental Overlay Zone Map Correction Project**

Natural Resources - After 2132 SW Arnold St (R140293)

Explanation: Minor remapping to follow tree canopy and exclude lower shrub vegetation

#### Legend

site

taxlots

---- piped stream segment

open stream channel

Wetlands

forest

woodland

shrubland

herbaceous

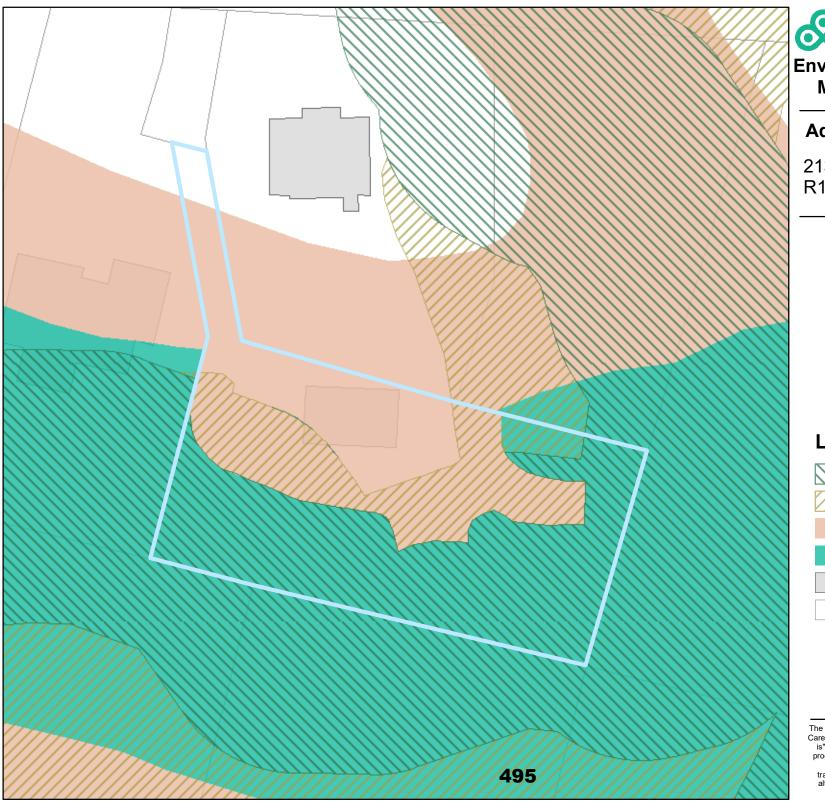
### **DRAFT**

October 15, 2020

The information on the map was derived from digital databases Care was taken in the creation of this map but it is provided "as is". The City of Portland ensures meaningful access to city programs, services, and activities to comply with Civil Rights Title VI and ADA Title II laws and reasonably provides: translation, interpretation, modifications, accommodations, alternative formats, auxiliary aids and services. To request these services, contact 503-823-7700, City TTY 503-823-6868, Relay Service: 711.

40 80 Feet







**Environmental Overlay Zone Map Correction Project** 

#### Address:

2132 SW Arnold St R140293

### Legend

Draft P Zone - 4-23-2021

Draft C Zone - 4-23-2021

Existing C Zone

Existing P Zone

building footprints

Taxlots

### **DRAFT**

April 23, 2021





## **Environmental Overlay Zone Map Correction Project**

**Vegetation and Slope** 

**4600 SW NORTHWOOD AVE** 

#### Legend

taxlots

steep slopes (25% or more)

forest

woodland

shrubland

herbaceous

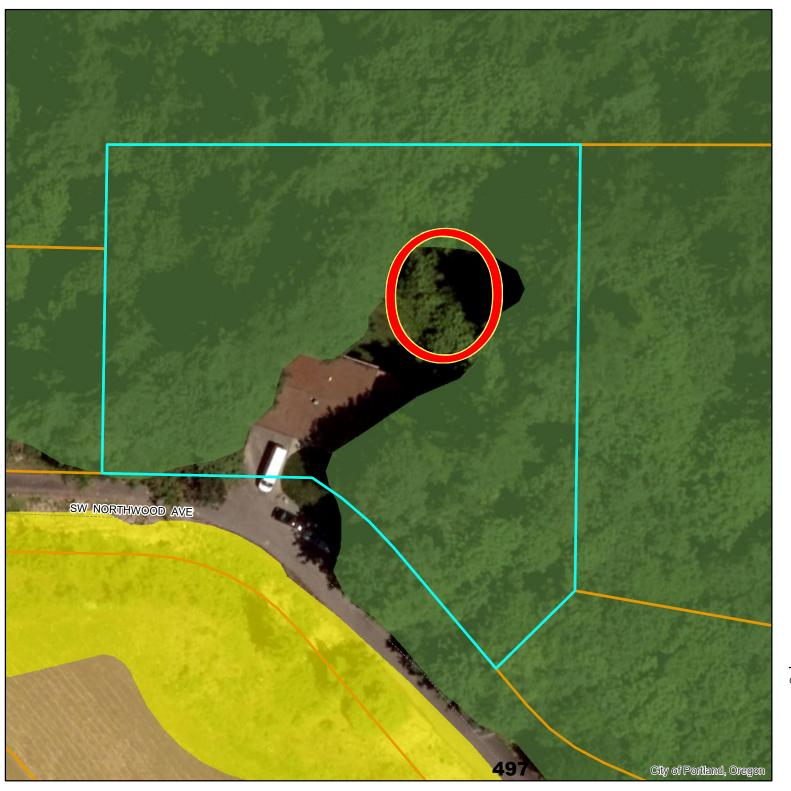
**DRAFT** 

October 9, 2020

The information on the map was derived from digital databases Care was taken in the creation of this map but it is provided "as is". The City of Portland ensures meaningful access to city programs, services, and activities to comply with Civil Rights Title VI and ADA Title II laws and reasonably provides: translation, interpretation, modifications, accommodations, alternative formats, auxiliary aids and services. To request these services, contact 503-823-7700, City TTY 503-823-6868, Relay Service: 711.

25 50 Feet









Innovation. Collaboration. Practical Solutions.

City of Portland, Oregon

# **Environmental Overlay Zone Map Correction Project**

Natural Resources - After 4600 SW Northwood Ave R328620

Explanation: Remap forest vegetation to exclude areas of low structure vegetation in front and behind house.

### Legend

taxlots forest

woodland

shrubland herbaceous

**DRAFT** 

October 12, 2020

The information on the map was derived from digital databases Care was taken in the creation of this map but it is provided "as is". The City of Portland ensures meaningful access to city programs, services, and activities to comply with Civil Rights Title VI and ADA Title II laws and reasonably provides: translation, interpretation, modifications, accommodations, alternative formats, auxiliary aids and services. To request these services, contact 503-823-7700, City TTY 503-823-6868, Relay Service: 711.

30 60 Feet









Innovation. Collaboration. Practical Solutions.

City of Portland, Oregon

## **Environmental Overlay Zone Map Correction Project**

Natural Resources - After 4600 SW NORTHWOOD AVE R328620

Explanation: Remap forest vegetation to follow the dripline of high structure canopy. Edge of canopy determined by referring to Lidar feature height mapping. All features greater than 30 feet in height determined to be forest. Some trees that are apparent in the Lidar were no longer standing at the time of the site visit.

#### Legend

taxlots

forest

woodland

shrubland

herbaceous

2014 LiDAR Watershed Feature Height Model (2ft Reclassified)

- High : 986.578

Low: -127.29

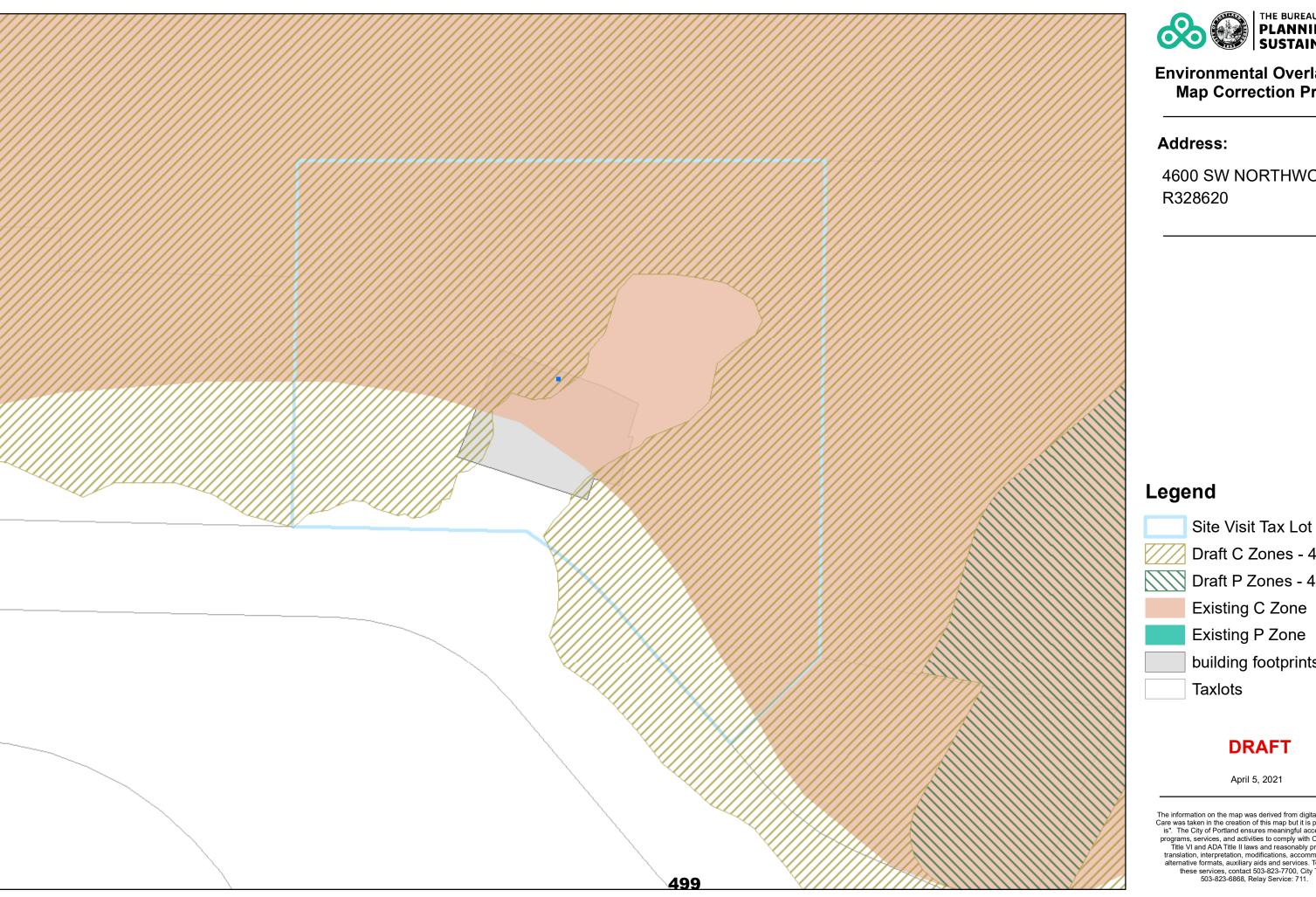
DRAFT

October 15, 2020

The information on the map was derived from digital databases Care was taken in the creation of this map but it is provided "as is". The City of Portland ensures meaningful access to city programs, services, and activities to comply with Civil Rights Title VI and ADA Title II laws and reasonably provides: translation, interpretation, modifications, accommodations, alternative formats, auxiliary aids and services. To request these services, contact 503-823-7700, City TTY 503-823-6868, Relay Service: 711.

) 30 60 Feet



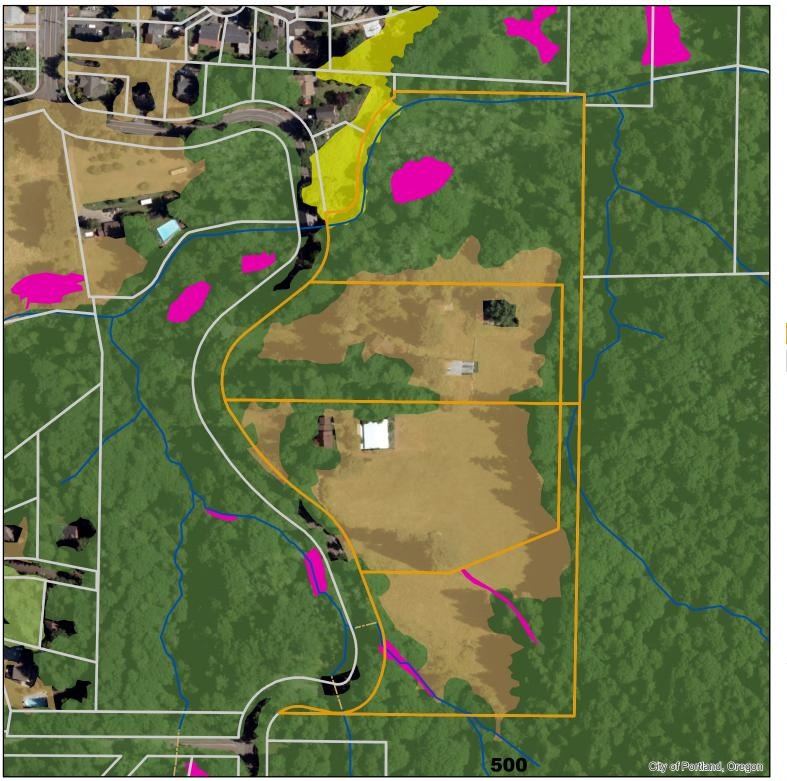


THE BUREAU OF PLANNING & SUSTAINABILITY

### **Environmental Overlay Zone Map Correction Project**

4600 SW NORTHWOOD AVE

OILE VISIT TAX LOT
Draft C Zones - 4/21/21
Draft P Zones - 4/21/21
Existing C Zone
Existing P Zone
building footprints





#### **Environmental Overlay Zone Map Correction Project**

**Natural Resources - Before** 7144 SE Deardorff Rd (R626117)

**Explanation:** 

#### Legend

site

taxlots

piped stream segment

open stream channel

Wetlands

forest

woodland

shrubland

herbaceous

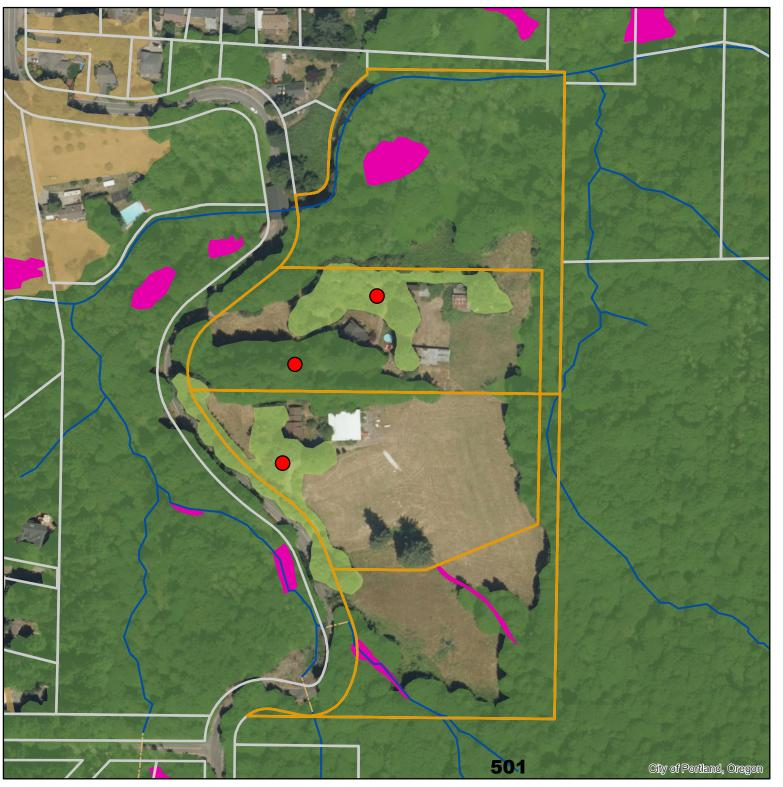
### **DRAFT**

October 15, 2020

The information on the map was derived from digital databases Care was taken in the creation of this map but it is provided "as is". The City of Portland ensures meaningful access to city programs, services, and activities to comply with Civil Rights Title VI and ADA Title II laws and reasonably provides: translation, interpretation, modifications, accommodations, alternative formats, auxiliary aids and services. To request these services, contact 503-823-7700, City TTY 503-823-6868, Relay Service: 711.

130 260 Feet







#### **Environmental Overlay Zone Map Correction Project**

**Natural Resources - After** 7144 SE Deardorff Rd (R626117)

**Explanation: Remapped forest** canopy to follow breaks between contiguous patches; reclassified some patches as woodland

#### Legend

tayl	O.

piped stream segment

open stream channel

Wetlands

forest

woodland

shrubland

herbaceous

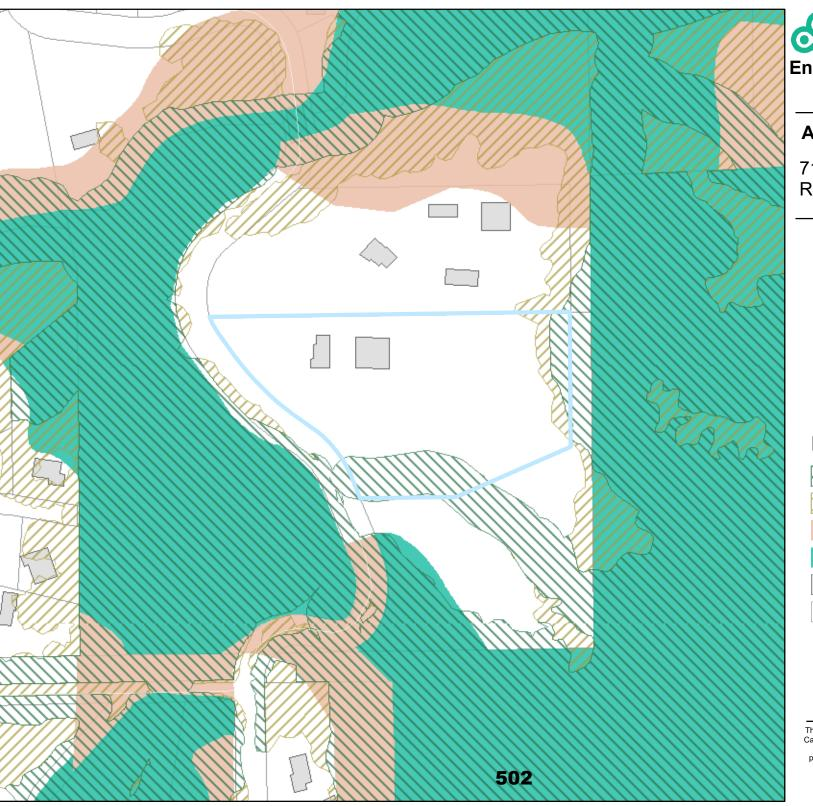
### **DRAFT**

October 15, 2020

The information on the map was derived from digital databases Care was taken in the creation of this map but it is provided "as is". The City of Portland ensures meaningful access to city programs, services, and activities to comply with Civil Rights Title VI and ADA Title II laws and reasonably provides: translation, interpretation, modifications, accommodations, alternative formats, auxiliary aids and services. To request these services, contact 503-823-7700, City TTY 503-823-6868, Relay Service: 711.

125 250 Feet







#### Address:

7144 SE Deardorff Rd R626117

### Legend

Draft P Zone - 4-23-2021

Draft C Zone - 4-23-2021

Existing C Zone

Existing P Zone

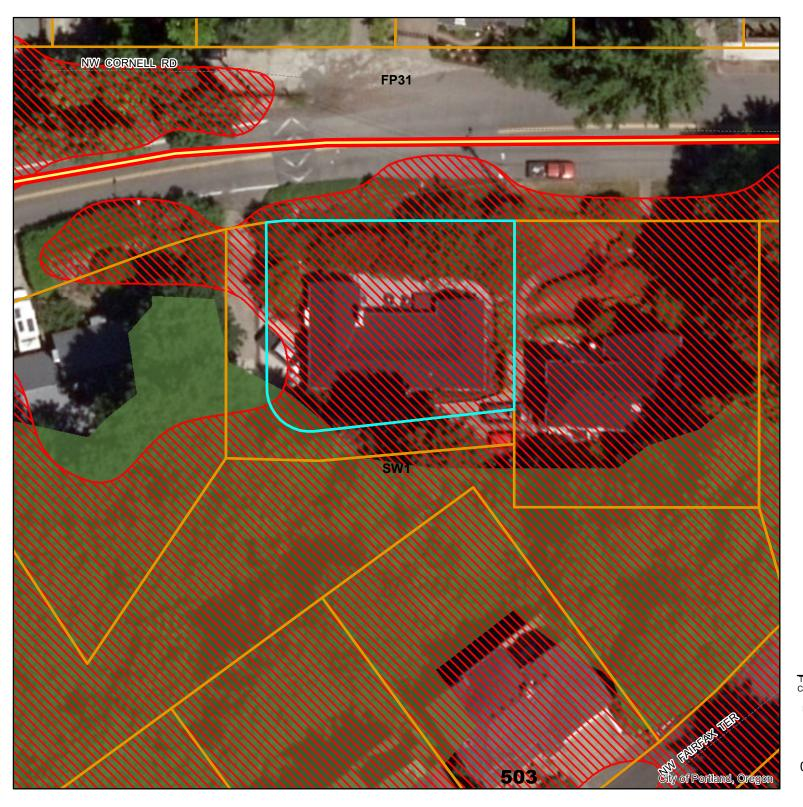
building footprints

Taxlots

#### **DRAFT**

April 23, 2021

The information on the map was derived from digital databases Care was taken in the creation of this map but it is provided "as is". The City of Portland ensures meaningful access to city programs, services, and activities to comply with Civil Rights Title VI and ADA Title II laws and reasonably provides: translation, interpretation, modifications, accommodations, alternative formats, auxiliary aids and services. To request these services, contact 503-823-7700, City TTY 503-823-6868, Relay Service: 711.





City of Portland, Oregon

# **Environmental Overlay Zone Map Correction Project**

**Vegetation and Slope** 

3000 NW Cornell Rd

#### Legend

taxlots

steep slopes (25% or more)

forest

woodland

shrubland

herbaceous

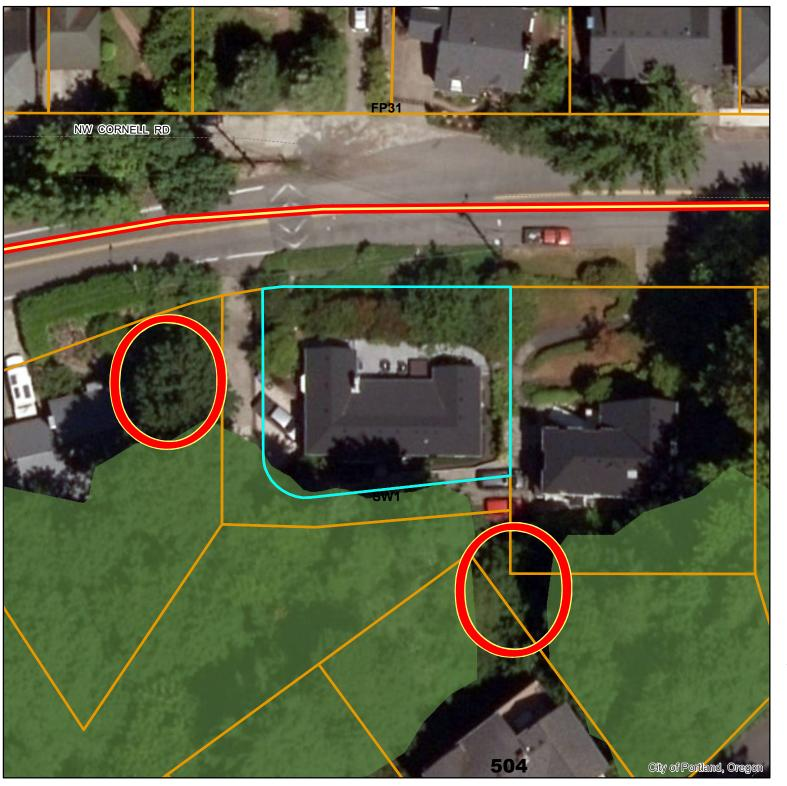
**DRAFT** 

October 13, 2020

The information on the map was derived from digital databases Care was taken in the creation of this map but it is provided "as is". The City of Portland ensures meaningful access to city programs, services, and activities to comply with Civil Rights Title VI and ADA Title II laws and reasonably provides: translation, interpretation, modifications, accommodations, alternative formats, auxiliary aids and services. To request these services, contact 503-823-7700, City TTY 503-823-6868, Relay Service: 711.

20 40 Feet









Innovation. Collaboration. Practical Solutions.

City of Portland, Oregon

# **Environmental Overlay Zone Map Correction Project**

Natural Resources - After 3000 NW Cornell Rd R316691

Explanation: Remap forest vegetation to exclude tree that is separate from forest, to reflect breaks in the forest canopy and to better follow the drip line of trees.

#### Legend

taxlots

forest

woodland

shrubland

herbaceous

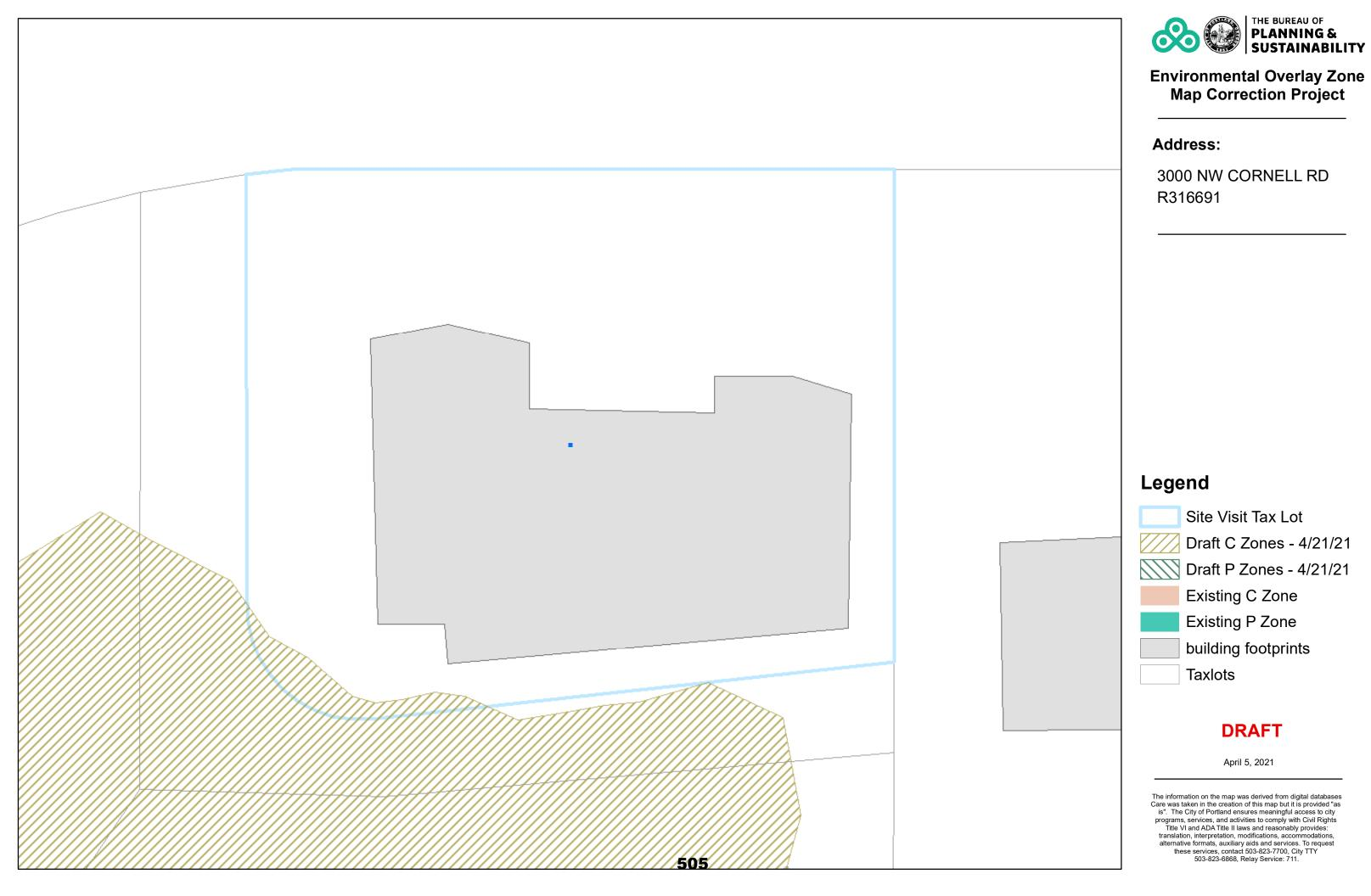
**DRAFT** 

October 15, 2020

The information on the map was derived from digital databases Care was taken in the creation of this map but it is provided "as is". The City of Portland ensures meaningful access to city programs, services, and activities to comply with Civil Rights Title VI and ADA Title II laws and reasonably provides: translation, interpretation, modifications, accommodations, alternative formats, auxiliary aids and services. To request these services, contact 503-823-7700, City TTY 503-823-6868, Relay Service: 711.

20 40 Feet











Innovation. Collaboration. Practical Solutions.

City of Portland, Oregon

#### **Environmental Overlay Zone Map Correction Project**

**Natural Resources - Before** 7012 SW 49th Ave (R208379)

**Explanation:** 

#### Legend

site

taxlots

piped stream segment

open stream channel

forest

woodland

shrubland

herbaceous

#### **DRAFT**

October 8, 2020

The information on the map was derived from digital databases Care was taken in the creation of this map but it is provided "as is". The City of Portland ensures meaningful access to city programs, services, and activities to comply with Civil Rights Title VI and ADA Title II laws and reasonably provides: translation, interpretation, modifications, accommodations, alternative formats, auxiliary aids and services. To request these services, contact 503-823-7700, City TTY 503-823-6868, Relay Service: 711.

155 310 Feet









Innovation. Collaboration. Practical Solutions.

City of Portland, Oregon

#### **Environmental Overlay Zone Map Correction Project**

**Natural Resources - After** 7012 SW 49th Ave (R208379)

**Explanation: Updated tree canopy** mapping to create a break between patches and reclassify as woodland vegetation

#### Legend

_
5

site

taxlots

piped stream segment

open stream channel

forest

woodland

shrubland

herbaceous

#### **DRAFT**

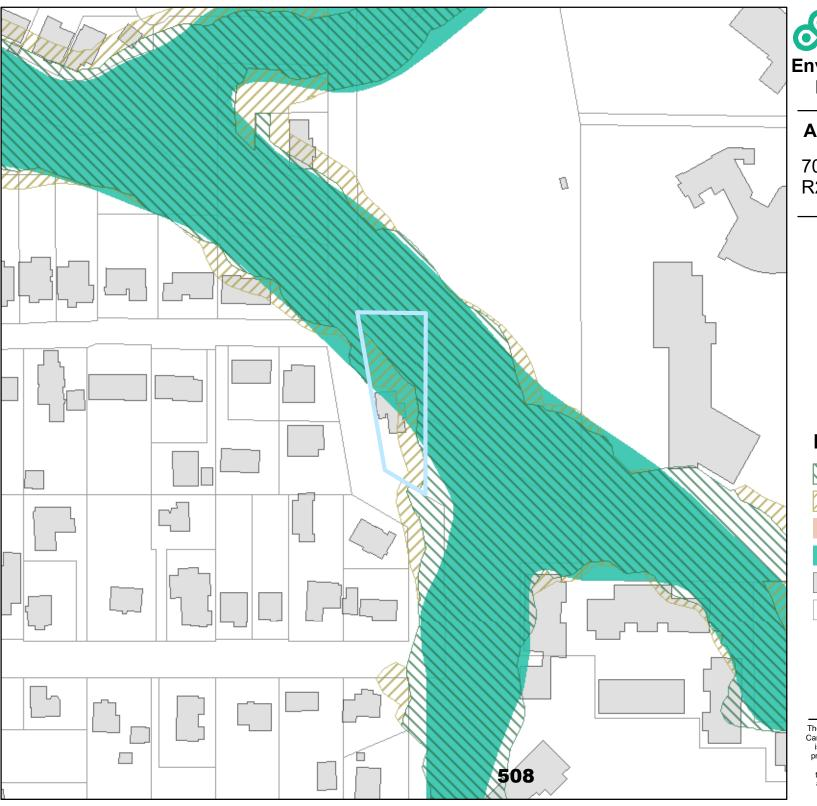
October 8, 2020

The information on the map was derived from digital databases Care was taken in the creation of this map but it is provided "as is". The City of Portland ensures meaningful access to city programs, services, and activities to comply with Civil Rights Title VI and ADA Title II laws and reasonably provides: translation, interpretation, modifications, accommodations, alternative formats, auxiliary aids and services. To request these services, contact 503-823-7700, City TTY 503-823-6868, Relay Service: 711.

155

310 Fee







#### Address:

7012 SW 49th Ave R208379

### Legend

Draft P Zone - 4-23-2021

Draft C Zone - 4-23-2021

Existing C Zone

Existing P Zone


building footprints

Taxlots

#### **DRAFT**

April 23, 2021

The information on the map was derived from digital databases Care was taken in the creation of this map but it is provided "as is". The City of Portland ensures meaningful access to city programs, services, and activities to comply with Civil Rights Title VI and ADA Title II laws and reasonably provides: translation, interpretation, modifications, accommodations, alternative formats, auxiliary aids and services. To request these services, contact 503-823-7700, City TTY 503-823-6868, Relay Service: 711.





City of Portland, Oregon

#### **Environmental Overlay Zone Map Correction Project**

**Vegetation and Slope** 

11010 S Tryon Ave

#### Legend

taxlots

steep slopes (25% or more)

forest

woodland

shrubland

herbaceous

**DRAFT** 

October 12, 2020

The information on the map was derived from digital databases Care was taken in the creation of this map but it is provided "as is". The City of Portland ensures meaningful access to city programs, services, and activities to comply with Civil Rights Title VI and ADA Title II laws and reasonably provides: translation, interpretation, modifications, accommodations, alternative formats, auxiliary aids and services. To request these services, contact 503-823-7700, City TTY 503-823-6868, Relay Service: 711.

40 Feet 20









Innovation. Collaboration. Practical Solutions.

City of Portland, Oregon

# **Environmental Overlay Zone Map Correction Project**

Natural Resources - After 11010 S Tryon Ave R232960

Explanation: Remap forest vegetation to exclude maple tree that is part of a line of trees that extend away from forest and which are not part of the forest.

#### Legend

taxlots

forest

woodland

shrubland

herbaceous

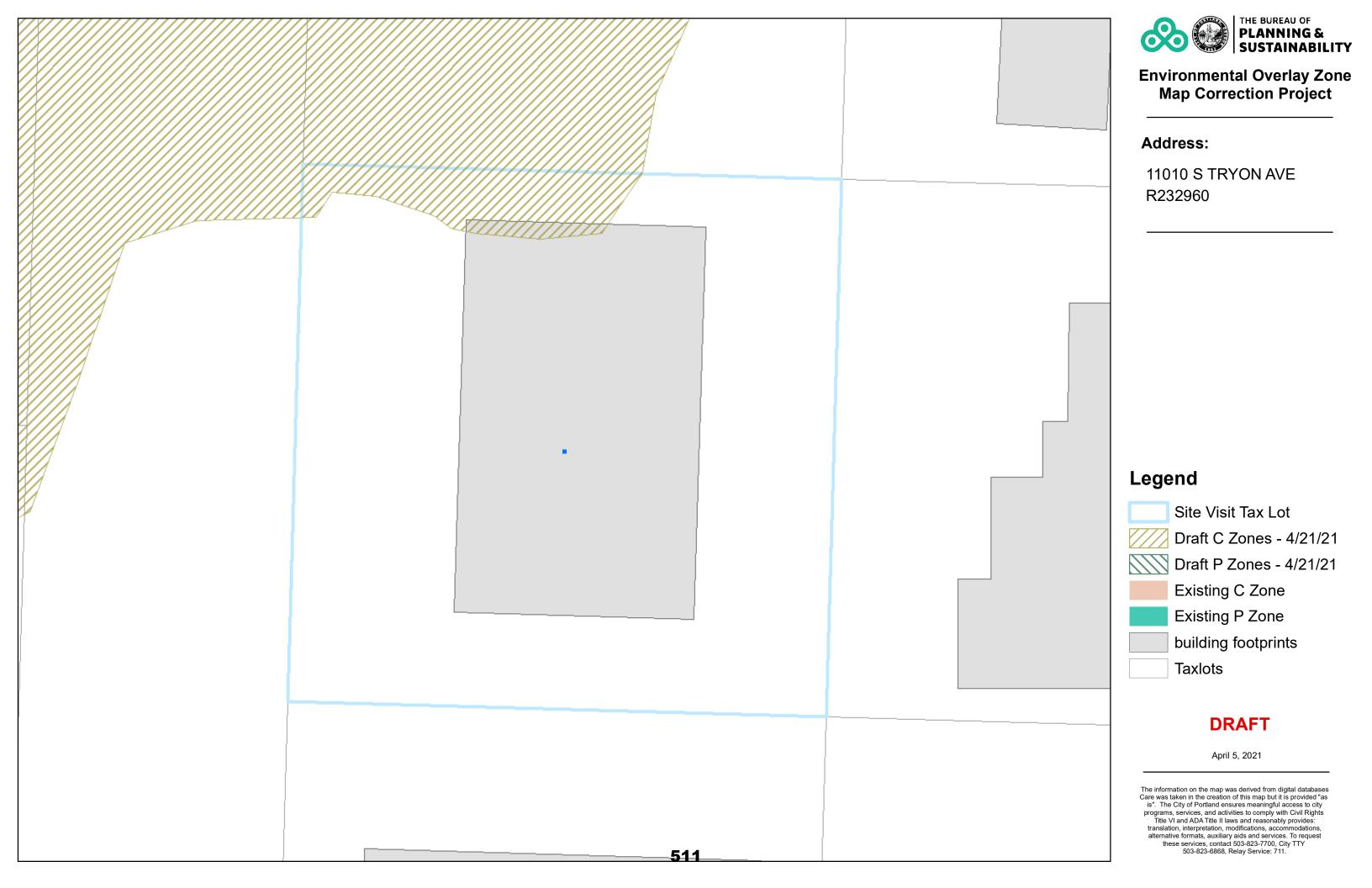
**DRAFT** 

October 14, 2020

The information on the map was derived from digital databases Care was taken in the creation of this map but it is provided "as is". The City of Portland ensures meaningful access to city programs, services, and activities to comply with Civil Rights Title VI and ADA Title II laws and reasonably provides: translation, interpretation, modifications, accommodations, alternative formats, auxiliary aids and services. To request these services, contact 503-823-7700, City TTY 503-823-6868, Relay Service: 711.

) 15 30 Feet









City of Portland, Oregon

#### Environmental Overlay Zone Map Correction Project

**Vegetation and Slope** 

7718 SE 114th Ct

#### Legend

taxlots

steep slopes (25% or more)

forest

woodland

shrubland

herbaceous

**DRAFT** 

October 12, 2020

The information on the map was derived from digital databases Care was taken in the creation of this map but it is provided "as is". The City of Portland ensures meaningful access to city programs, services, and activities to comply with Civil Rights Title VI and ADA Title II laws and reasonably provides: translation, interpretation, modifications, accommodations, alternative formats, auxiliary aids and services. To request these services, contact 503-823-7700, City TTY 503-823-6868, Relay Service: 711.

25 50 Feet









Innovation. Collaboration. Practical Solutions.

City of Portland, Oregon

## **Environmental Overlay Zone Map Correction Project**

Natural Resources - After 7718 SE 114th Ct R274689

Explanation: Remap forest vegetation to exclude areas where trees were cut and where there is no forest vegetation. Remap steep slopes to exclude relatively level and gradually sloping areas.

#### Legend

SlopeEdit\_7718SE114thCt
taxlots
steep slopes (25% or more)
forest

woodland

shrubland

herbaceous

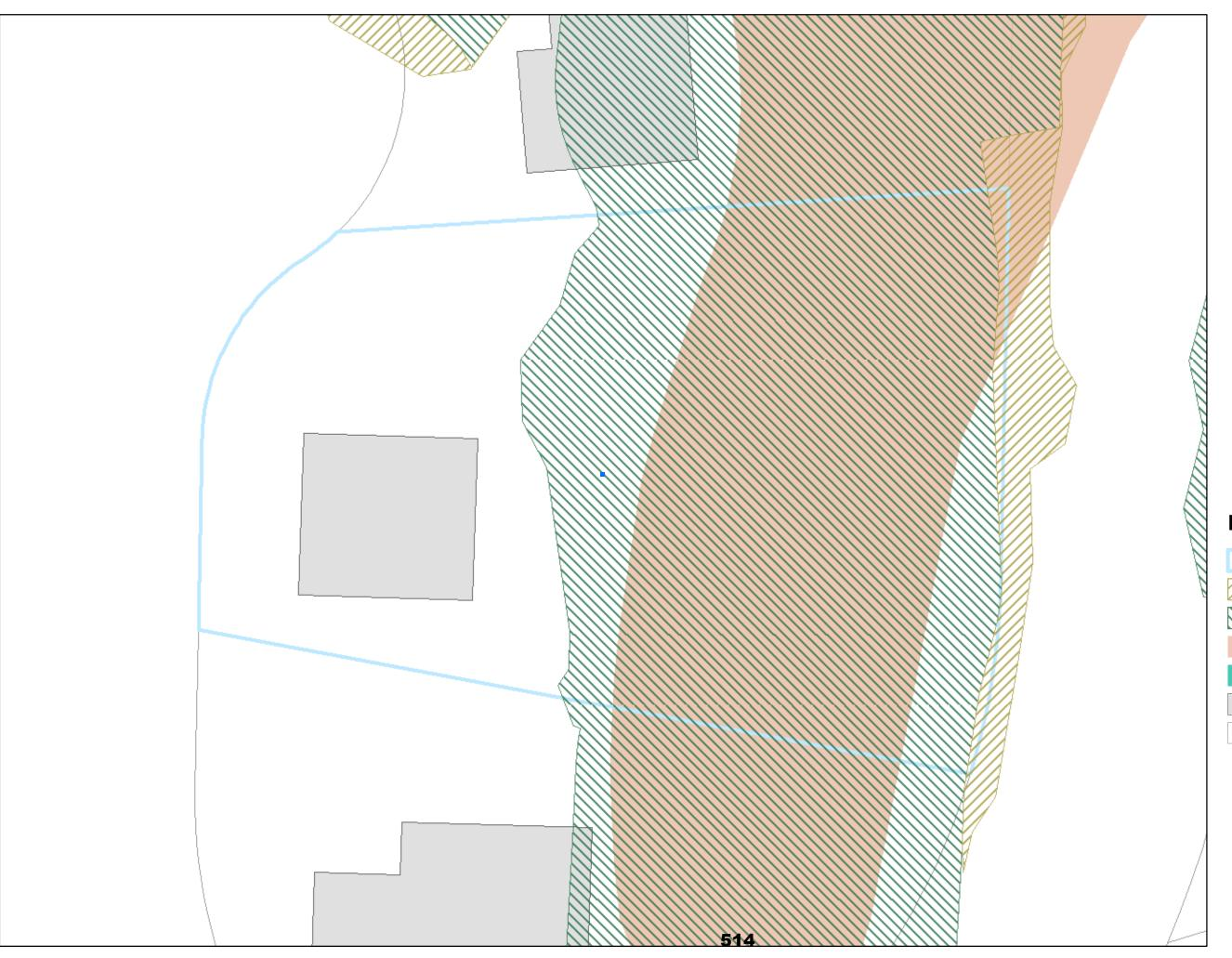
**DRAFT** 

October 13, 2020

The information on the map was derived from digital databases Care was taken in the creation of this map but it is provided "as is". The City of Portland ensures meaningful access to city programs, services, and activities to comply with Civil Rights Title VI and ADA Title II laws and reasonably provides: translation, interpretation, modifications, accommodations, alternative formats, auxiliary aids and services. To request these services, contact 503-823-7700, City TTY 503-823-6868, Relay Service: 711.

30 60 Feet







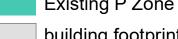
# **Environmental Overlay Zone Map Correction Project**

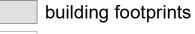
#### Address:

7718 SE 114TH CT R274689

### Legend

	Site Visit Tax Lot
	Draft C Zones - 4/21/2
	Draft P Zones - 4/21/2
Existing C Zone	
	Existing P Zone







### **DRAFT**

April 5, 2021

The information on the map was derived from digital databases Care was taken in the creation of this map but it is provided "as is". The City of Portland ensures meaningful access to city programs, services, and activities to comply with Civil Rights Title VI and ADA Title II laws and reasonably provides: translation, interpretation, modifications, accommodations, alternative formats, auxiliary aids and services. To request these services, contact 503-823-7700, City TTY 503-823-6868, Relay Service: 711.