



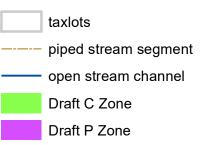
City of Portland, Oregon

### Environmental Overlay Zone Map Correction Project

Natural Resources - Before 5151 NW Cornell Rd (R316628)

**Explanation: Audubon Care Center** 

### Legend



# DRAFT

### October 20, 2020

 The information on the map was derived from digital databases

 Care was taken in the creation of this map but it is provided "as

 is". The City of Portland ensures meaningful access to city

 programs, services, and activities to comply with Civil Rights

 Title VI and ADA Title II laws and reasonably provides:

 translation, interpretation, modifications, accommodations,

 alternative formats, auxiliary aids and services. To request

 these services, contact 503-823-7700, City TTY

 503-823-6868, Relay Service: 711.

 0
 65





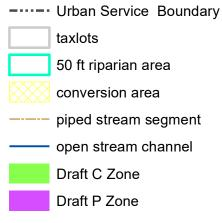
City of Portland, Oregon

### Environmental Overlay Zone Map Correction Project

Natural Resources - After 5151 NW Cornell Rd (R316628)

Explanation: Audubon Care Center Convert area shown in yellow hatch from 'p' zone to 'c' zone - maintain 50 feet of 'p' zone around stream

### Legend



# DRAFT

October 20, 2020

 The information on the map was derived from digital databases

 Care was taken in the creation of this map but it is provided "as

 is". The City of Portland ensures meaningful access to city

 programs, services, and activities to comply with Civil Rights

 Title VI and ADA Title II laws and reasonably provides:

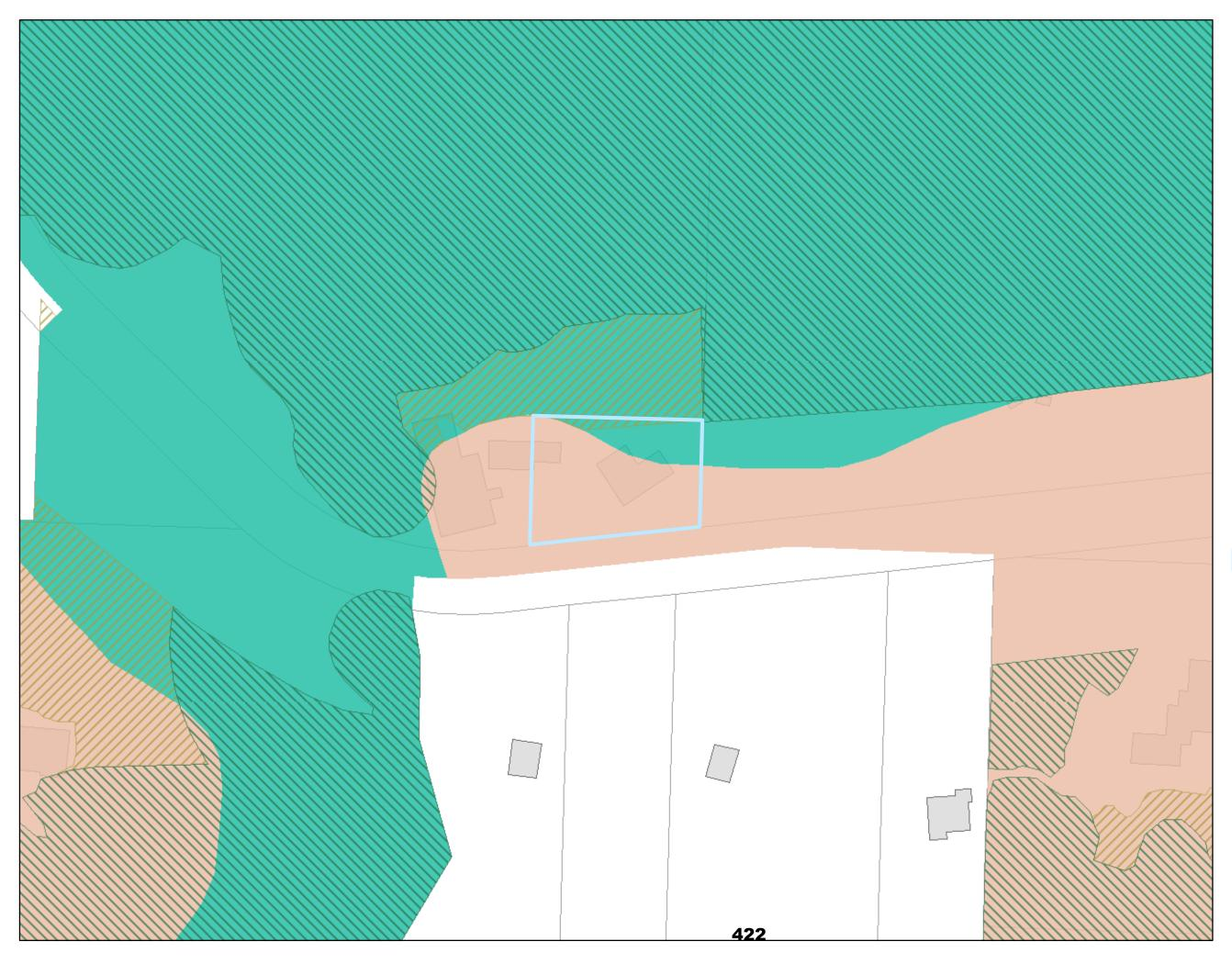
 translation, interpretation, modifications, accommodations,

 alternative formats, auxiliary aids and services. To request

 these services, contact 503-823-7700, City TTY

 503-823-6868, Relay Service: 711.

 0
 65





# Environmental Overlay Zone Map Correction Project

Address:

5151 NW Cornell Rd R316628

# Legend



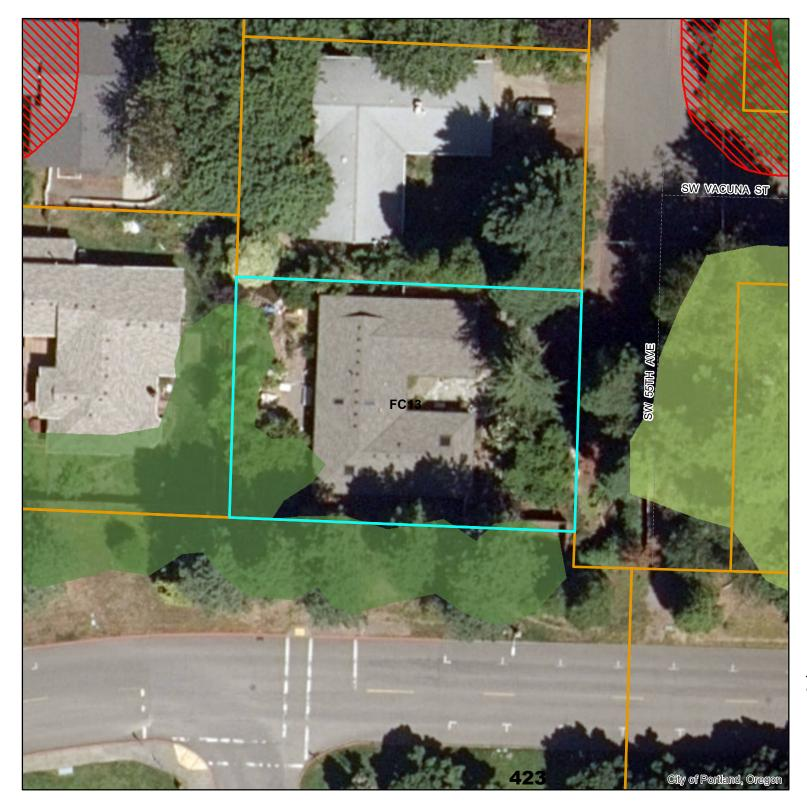
Site Visit Tax Lot Draft C Zones - 4/21/21

- Draft P Zones 4/21/21
  - Existing C Zone
  - Existing P Zone
  - building footprints

# Taxlots

# DRAFT

April 5, 2021





City of Portland, Oregon


### Environmental Overlay Zone Map Correction Project

**Vegetation and Slope** 

11611 SW 55TH AVE



### October 26, 2020





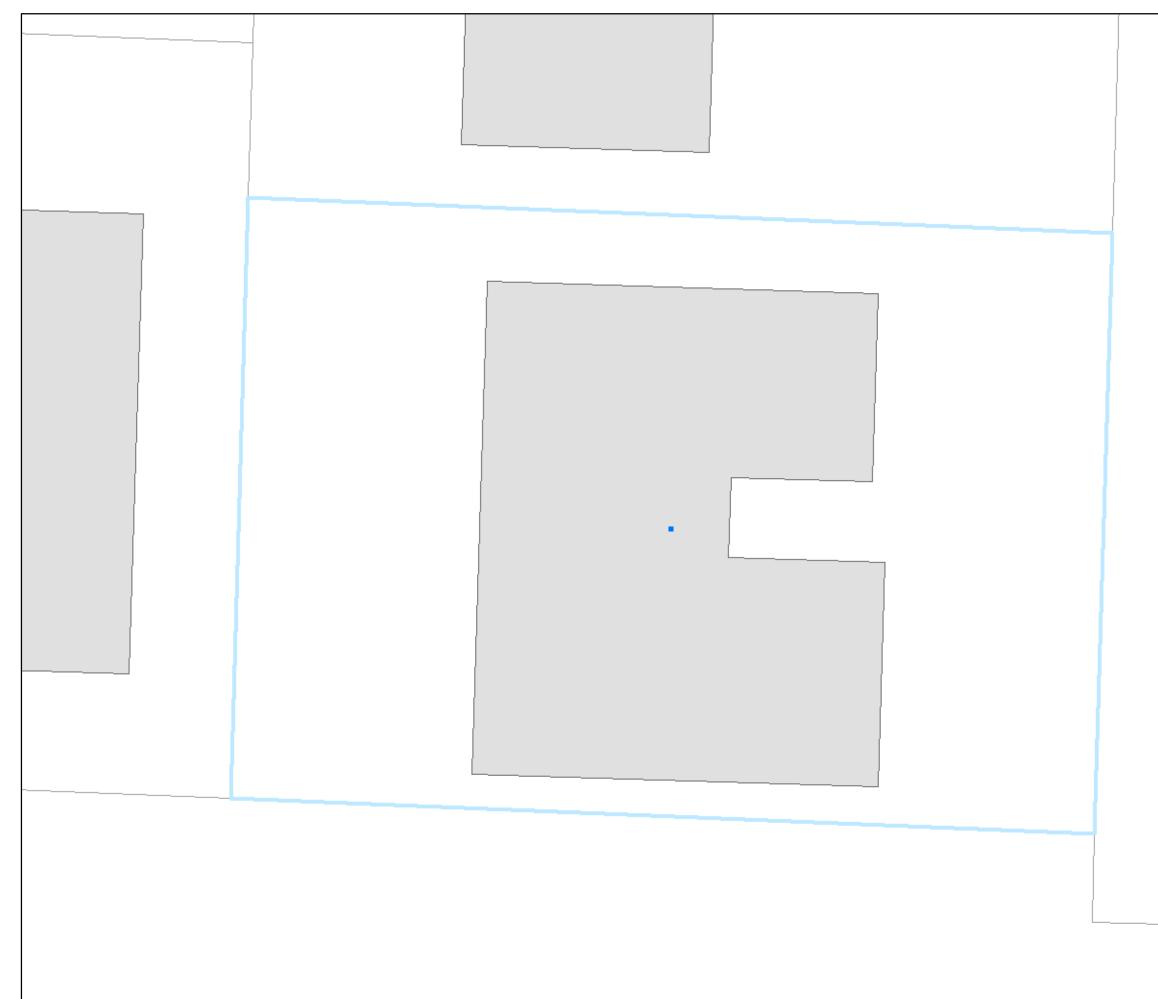
City of Portland, Oregon

Environmental Overlay Zone Map Correction Project

Natural Resources - After 11611 SW 55th Ave R294829

Explanation: Remap forest vegetation to exclude ornamental maple and bamboo that is not part of forest.







# Environmental Overlay Zone Map Correction Project

## Address:

11611 SW 55TH AVE R294829

# Legend



Site Visit Tax Lot

Draft C Zones - 4/21/21

Draft P Zones - 4/21/21

Existing C Zone

Existing P Zone

building footprints

Taxlots

# DRAFT

April 5, 2021






City of Portland, Oregon

### Environmental Overlay Zone Map Correction Project

**Vegetation and Slope** 

10211 SW 55th Ave









City of Portland, Oregon

Environmental Overlay Zone Map Correction Project

Natural Resources - After 10211 SW 55th Ave R331072

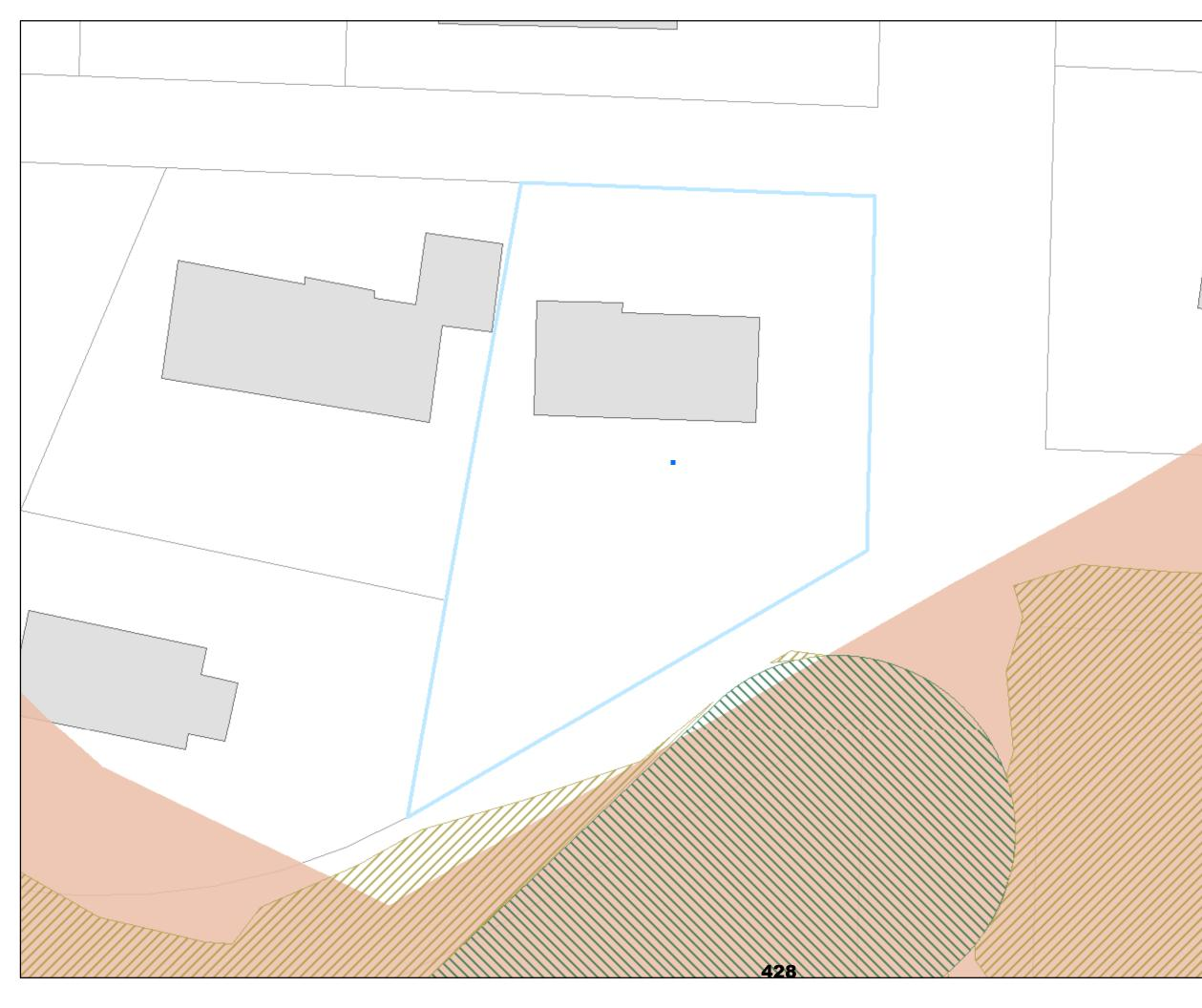
Explanation: Remap forest vegetation to exclude trees that are separated from the larger forest patch and which are not contiguous to the stream.



translation, interpretation, modifications, accommodations, alternative formats, auxiliary aids and services. To request these services, contact 503-823-7700, City TTY 503-823-6868, Relay Service: 711.

40 Feet

20





# **Environmental Overlay Zone** Map Correction Project

# Address:

10211 SW 55TH AVE R331072

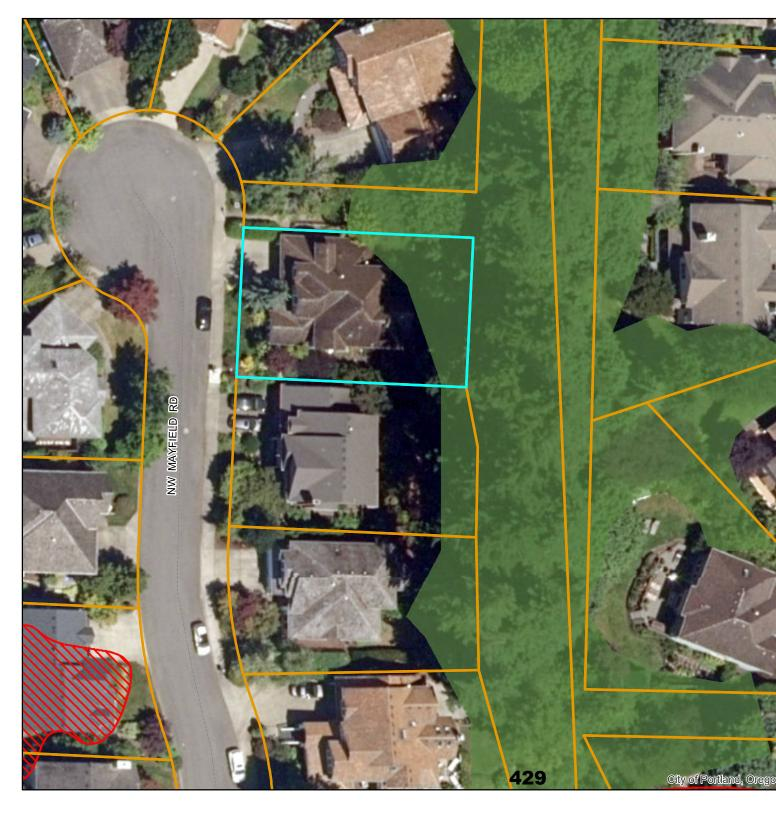
# Legend



Site Visit Tax Lot Draft C Zones - 4/21/21 Draft P Zones - 4/21/21 Existing C Zone Existing P Zone building footprints Taxlots

# DRAFT

April 5, 2021





Bureau of Planning and Sustainability Innovation. Collaboration. Practical Solutions. City of Portland, Oregon

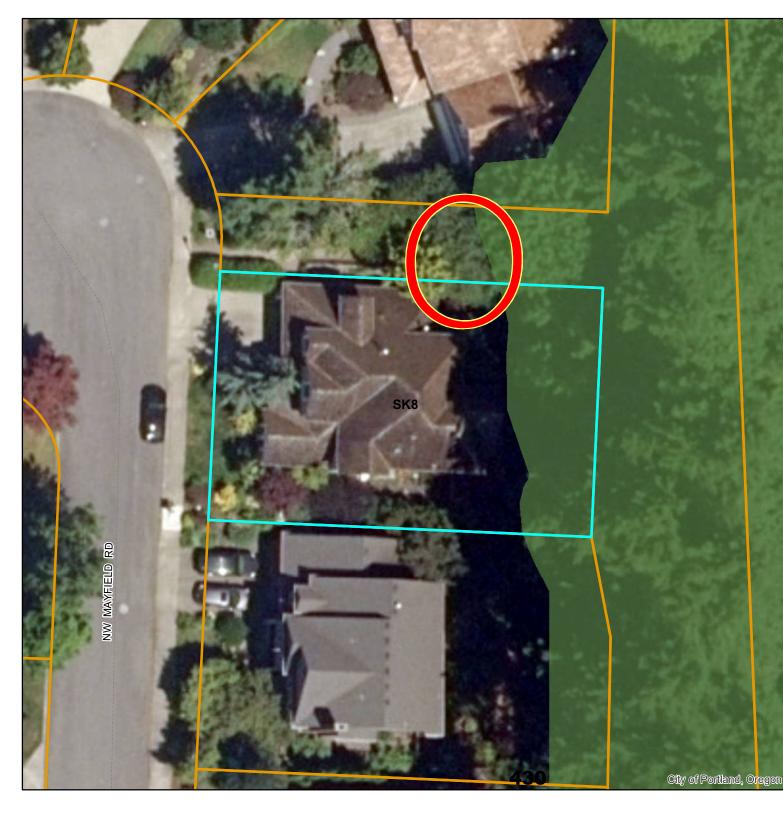
## Environmental Overlay Zone Map Correction Project

**Vegetation and Slope** 

1139 NW Mayfield Rd



### October 23, 2020





City of Portland, Oregon

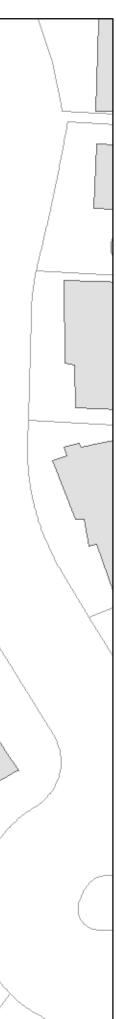
Environmental Overlay Zone Map Correction Project

Natural Resources - After 1139 NW Mayfield R2050146

Explanation: Remap forest vegetation to exclude low structure vegetation and ornamental trees that are not part of forest patch.









# Environmental Overlay Zone Map Correction Project

# Address:

1139 NW Mayfield Rd W337104

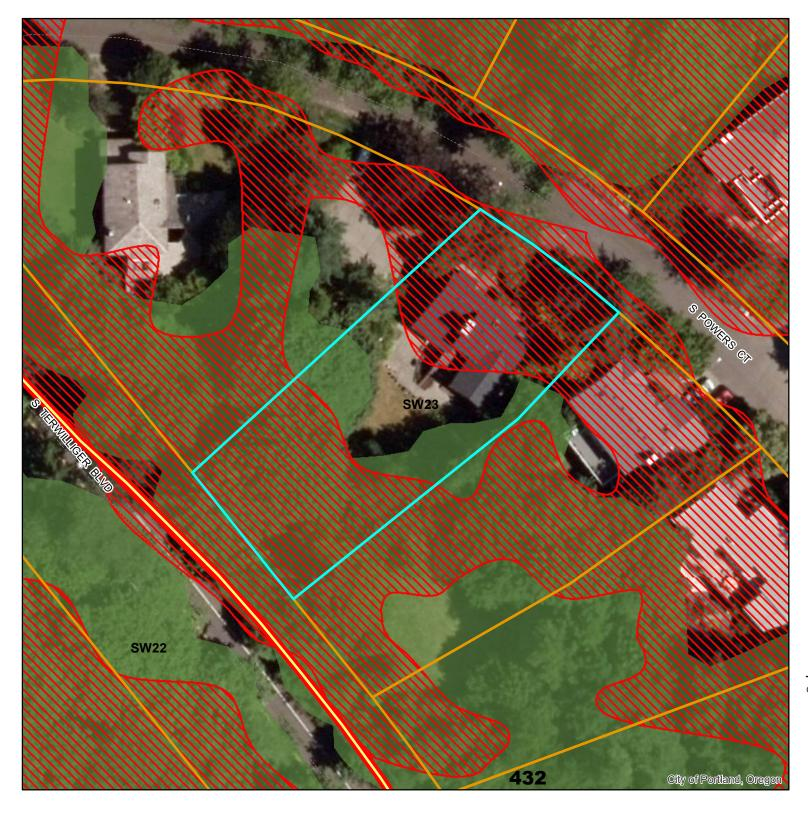
# Legend



Site Visit Tax Lot Draft C Zones - 4/21/21 Draft P Zones - 4/21/21 Existing C Zone Existing P Zone building footprints Taxlots

# DRAFT

April 5, 2021





City of Portland, Oregon


### Environmental Overlay Zone Map Correction Project


**Vegetation and Slope** 

920 S Powers Ct



### October 23, 2020







City of Portland, Oregon

Environmental Overlay Zone Map Correction Project

Natural Resources - After 920 S Powers Ct R301336

Explanation: Remap forest vegetation to better follow the dripline of the canopy.



 The information on the map was derived from digital databases

 Care was taken in the creation of this map but it is provided "as

 is". The City of Portland ensures meaningful access to city

 programs, services, and activities to comply with Civil Rights

 Title VI and ADA Title II laws and reasonably provides:

 translation, interpretation, modifications, accommodations,

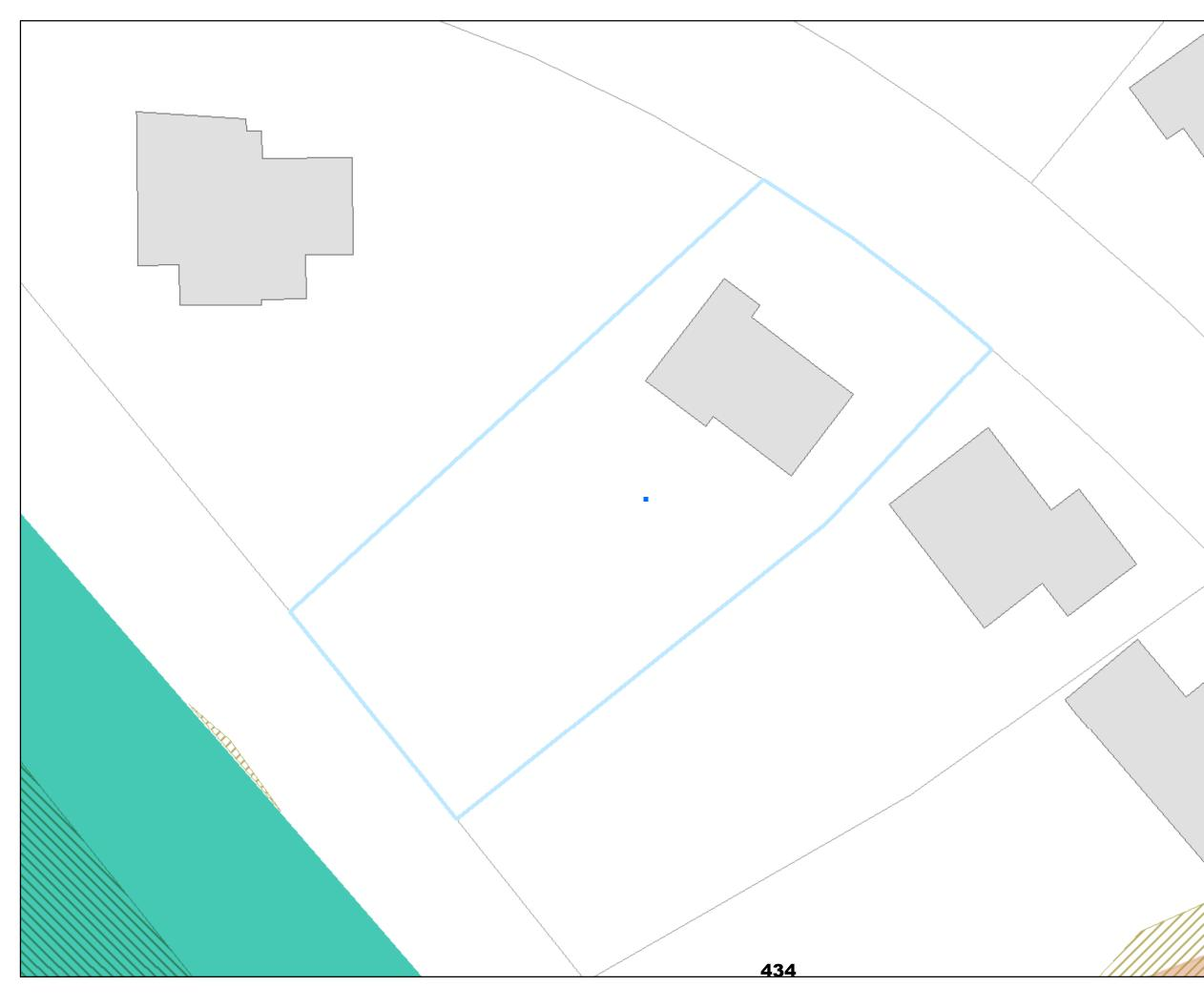
 alternative formats, auxiliary aids and services. To request

 these services, contact 503-823-7700, City TTY

 503-823-6868, Relay Service: 711.

 0
 20

 40





# Environmental Overlay Zone Map Correction Project

# Address:

920 S POWERS CT R301336

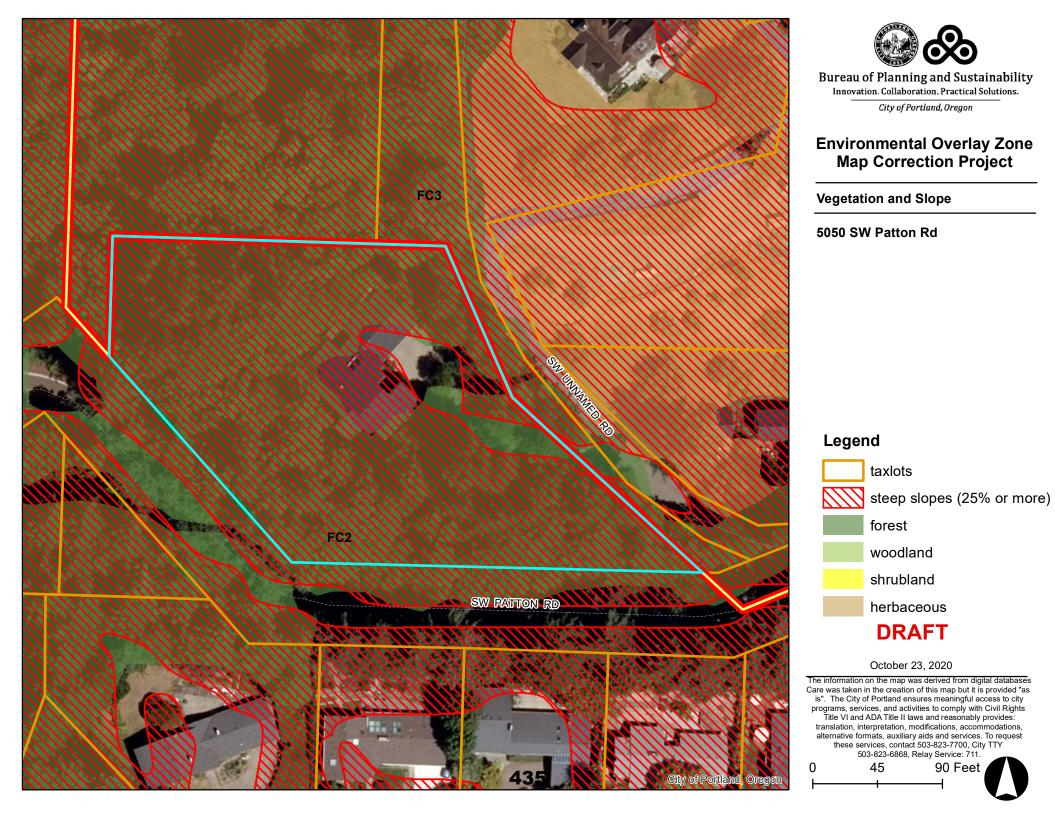
# Legend

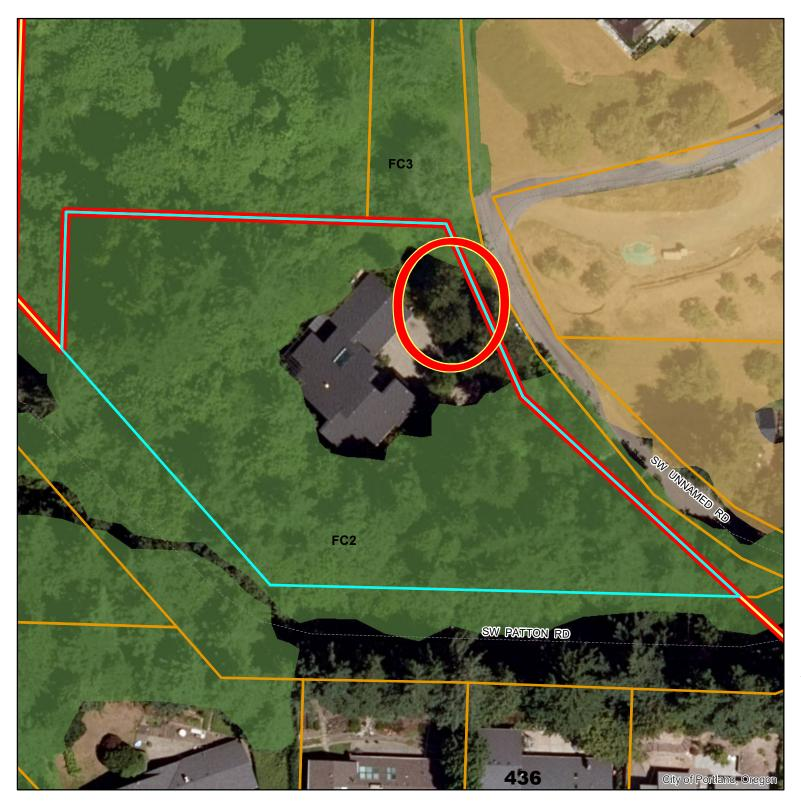


Site Visit Tax Lot Draft C Zones - 4/21/21 Draft P Zones - 4/21/21 Existing C Zone Existing P Zone building footprints Taxlots

# DRAFT

April 5, 2021







City of Portland, Oregon

Environmental Overlay Zone Map Correction Project

Natural Resources - After 5050 SW Patton Rd R327363

Explanation: Remap forest vegetation to exclude disconnected grove and to better follow dripline of canopy.







# Environmental Overlay Zone Map Correction Project

# Address:

5050 SW PATTON RD R327363

# Legend



Site Visit Tax Lot

Draft C Zones - 4/21/21

Draft P Zones - 4/21/21

Existing C Zone

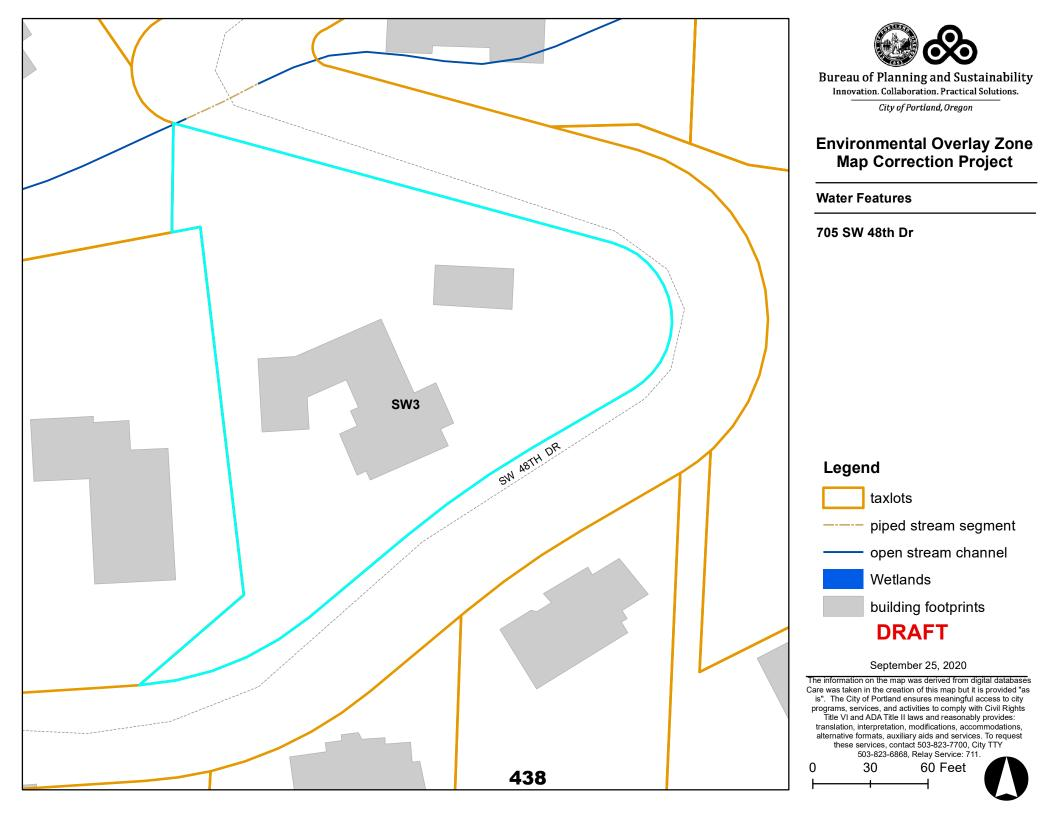
Existing P Zone

building footprints

Taxlots

# DRAFT

April 5, 2021







City of Portland, Oregon

### Environmental Overlay Zone Map Correction Project

Natural Resources - After 705 SW 48th Dr R312570

Explanation: Delete segment of stream.



these services, contact 503-823-7700, City TTY 503-823-6868, Relay Service: 711.

40

80 Fee





# Environmental Overlay Zone Map Correction Project

Address:

705 SW 48TH DR R312570

# Legend



Site Visit Tax Lot Draft C Zones - 4/21/21

Draft P Zones - 4/21/21

Existing C Zone

Existing P Zone

building footprints

Taxlots

# DRAFT

April 5, 2021





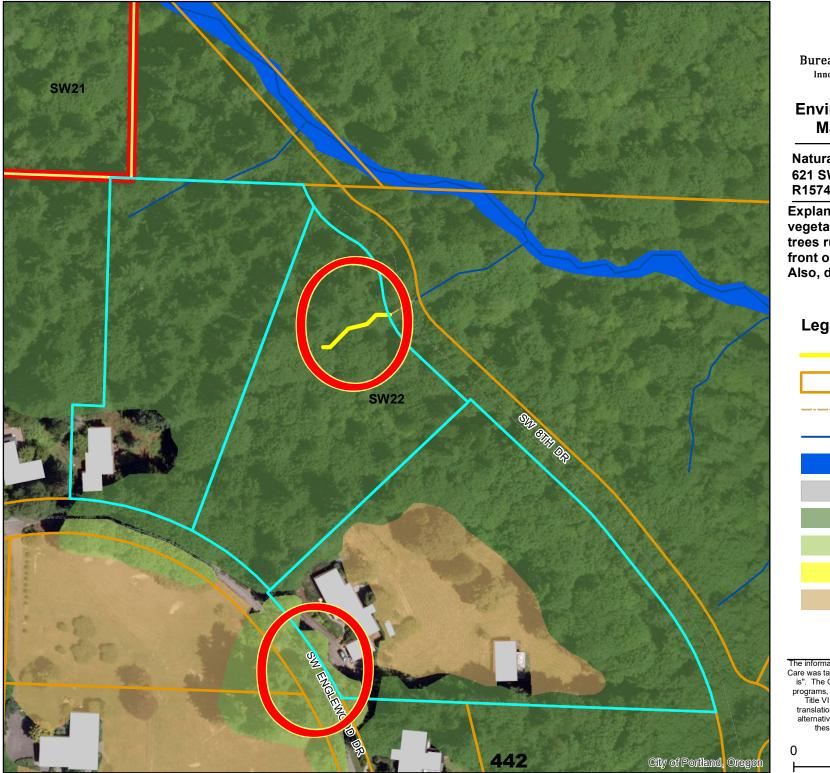
City of Portland, Oregon

### Environmental Overlay Zone Map Correction Project

Vegetation and Slope

621 and 777 SW Englewood Dr







City of Portland, Oregon


Environmental Overlay Zone Map Correction Project

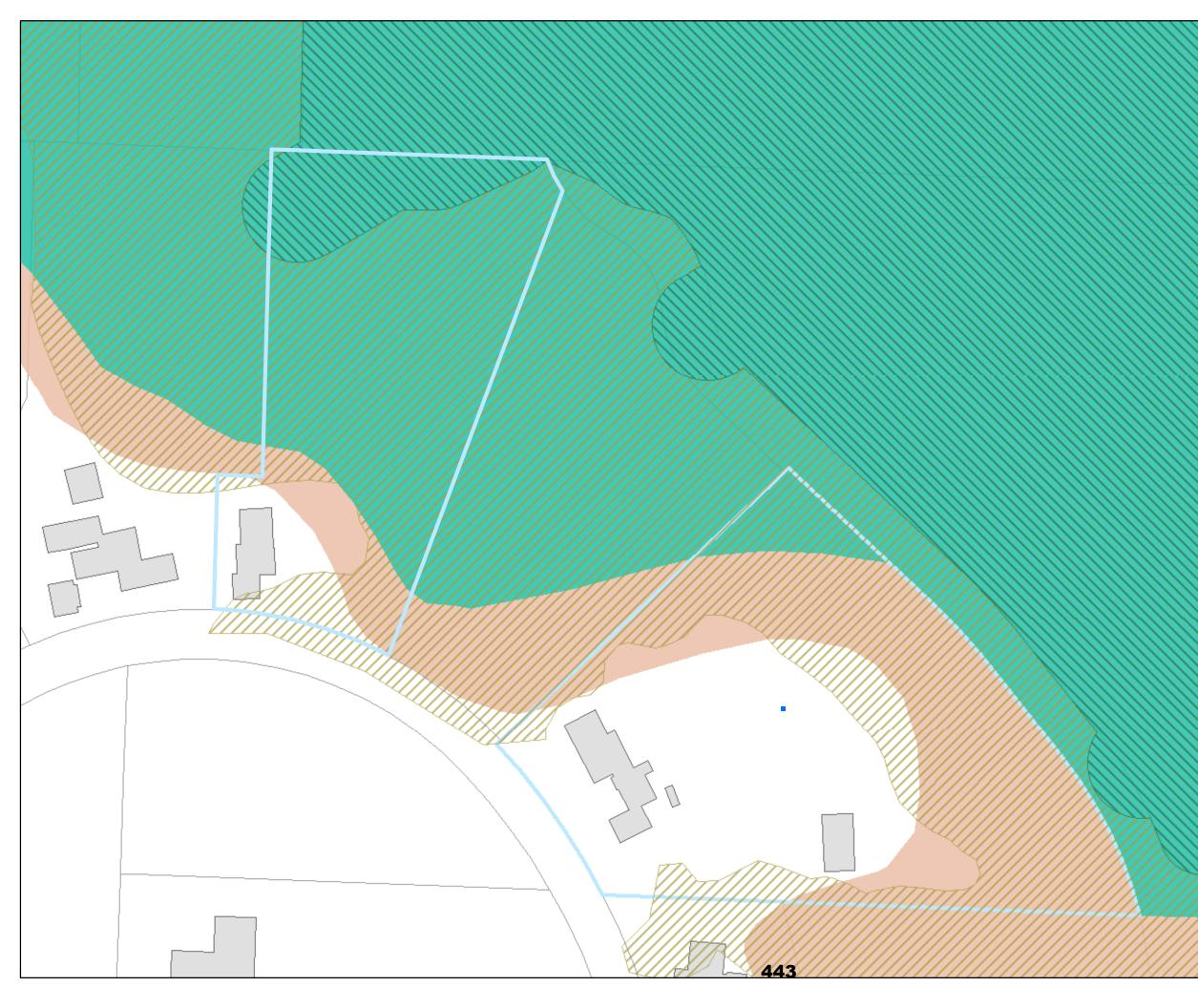
Natural Resources - After 621 SW Englewood R157459

Explanation: Remap forest vegetation to exclude line of trees running along street in front of 621 SW Englewood. Also, delete segments of stream.











# **Environmental Overlay Zone** Map Correction Project

## Address:

777 SW Englewood Dr R157459

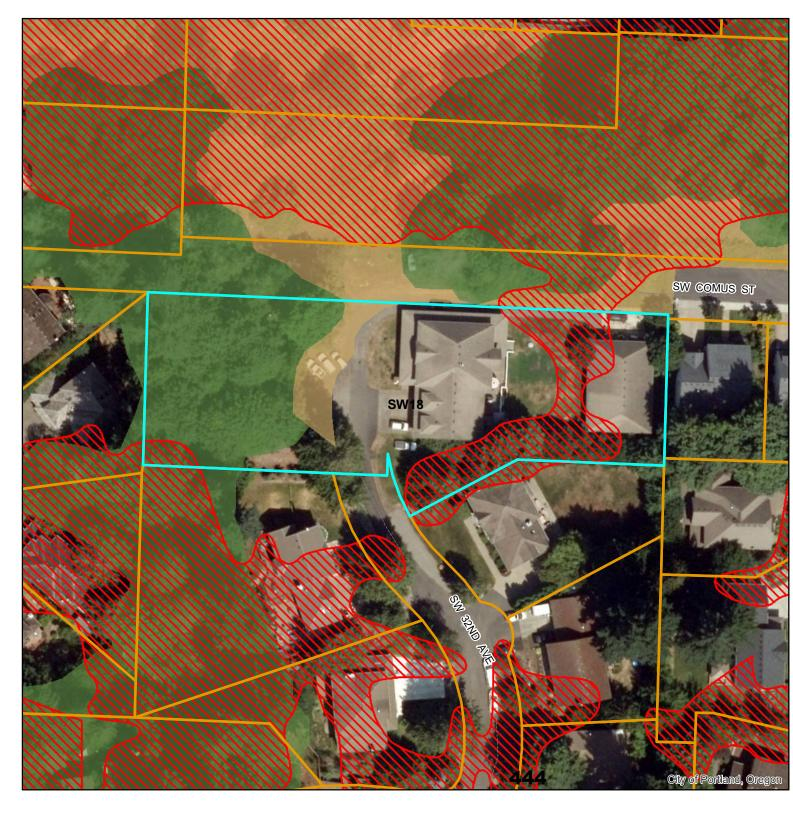
# Legend



Site Visit Tax Lot Draft C Zones - 4/21/21 Draft P Zones - 4/21/21 Existing C Zone Existing P Zone building footprints Taxlots

# DRAFT

April 5, 2021





City of Portland, Oregon


### Environmental Overlay Zone Map Correction Project

Vegetation and Slope

11007 SW 32nd Ave



### September 30, 2020







City of Portland, Oregon

Environmental Overlay Zone Map Correction Project

Natural Resources - After 11007 SW 32nd Ave R331352

Explanation: Remap forest vegetation to exclude area of sparse and widely separated tree canopy.







# Environmental Overlay Zone Map Correction Project

## Address:

11007 SW 32ND AVE R331352

# Legend

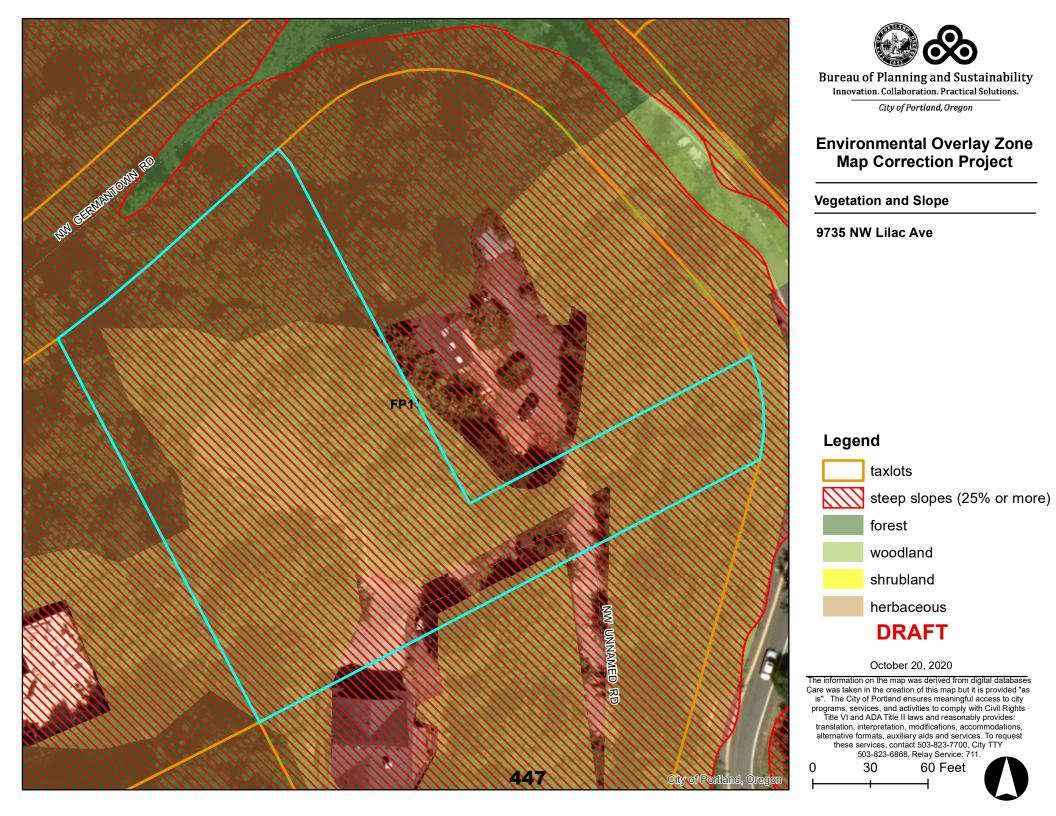


Site Visit Tax Lot Draft C Zones - 4/21/21

- Draft P Zones 4/21/21
  - Existing C Zone
  - Existing P Zone
  - building footprints
  - Taxlots

# DRAFT

April 5, 2021







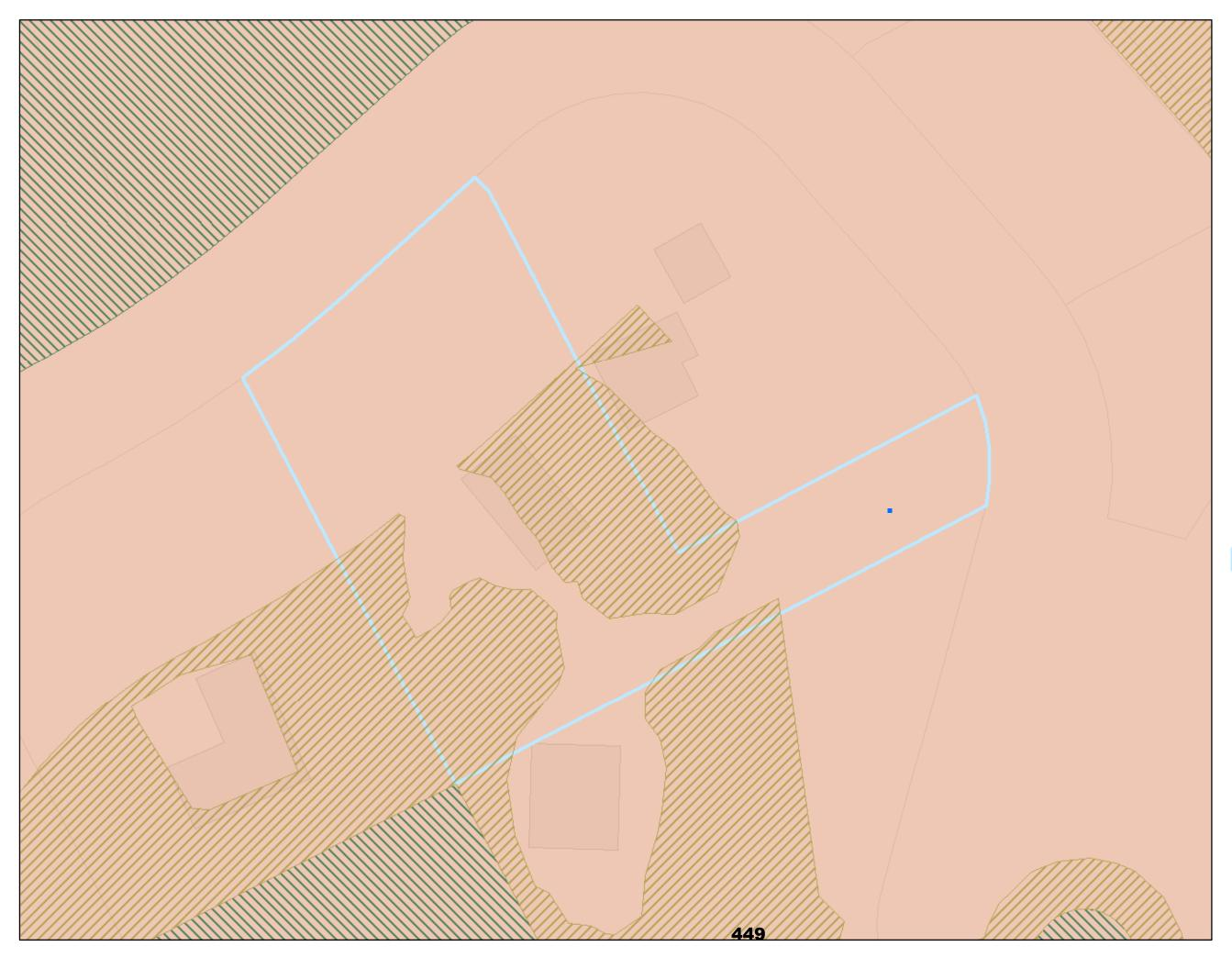
City of Portland, Oregon

Environmental Overlay Zone Map Correction Project

Natural Resources - After 9735 NW Lilac Ave R169479

Explanation: Remap woodland vegetation to exclude areas that were cleared when home was built.







# Environmental Overlay Zone Map Correction Project

# Address:

9735 NW LILAC AVE R169479

# Legend



Site Visit Tax Lot

Draft C Zones - 4/21/21

Draft P Zones - 4/21/21

Existing C Zone

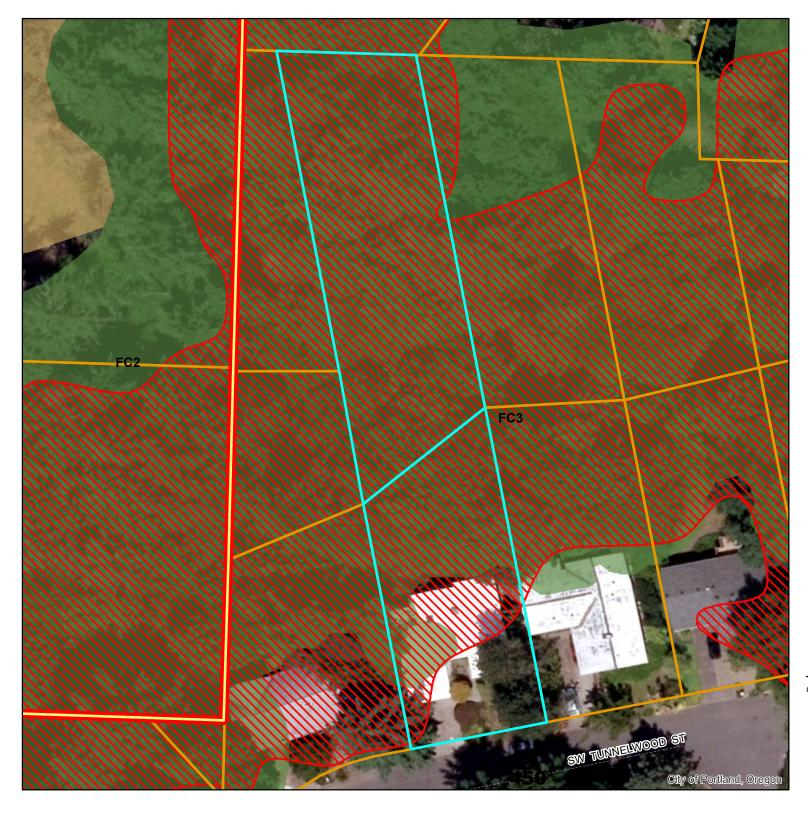
Existing P Zone

building footprints

Taxlots

# DRAFT

April 5, 2021





City of Portland, Oregon

### Environmental Overlay Zone Map Correction Project

**Vegetation and Slope** 

4429 SW Tunnelwood St





October 20, 2020

 The information on the map was derived from digital databases

 Care was taken in the creation of this map but it is provided "as

 is". The City of Portland ensures meaningful access to city

 programs, services, and activities to comply with Civil Rights

 Title VI and ADA Title II laws and reasonably provides:

 translation, interpretation, modifications, accommodations,

 alternative formats, auxiliary aids and services. To request

 these services, contact 503-823-7700, City TTY

 503-823-6868, Relay Service: 711.

 0
 30

 60





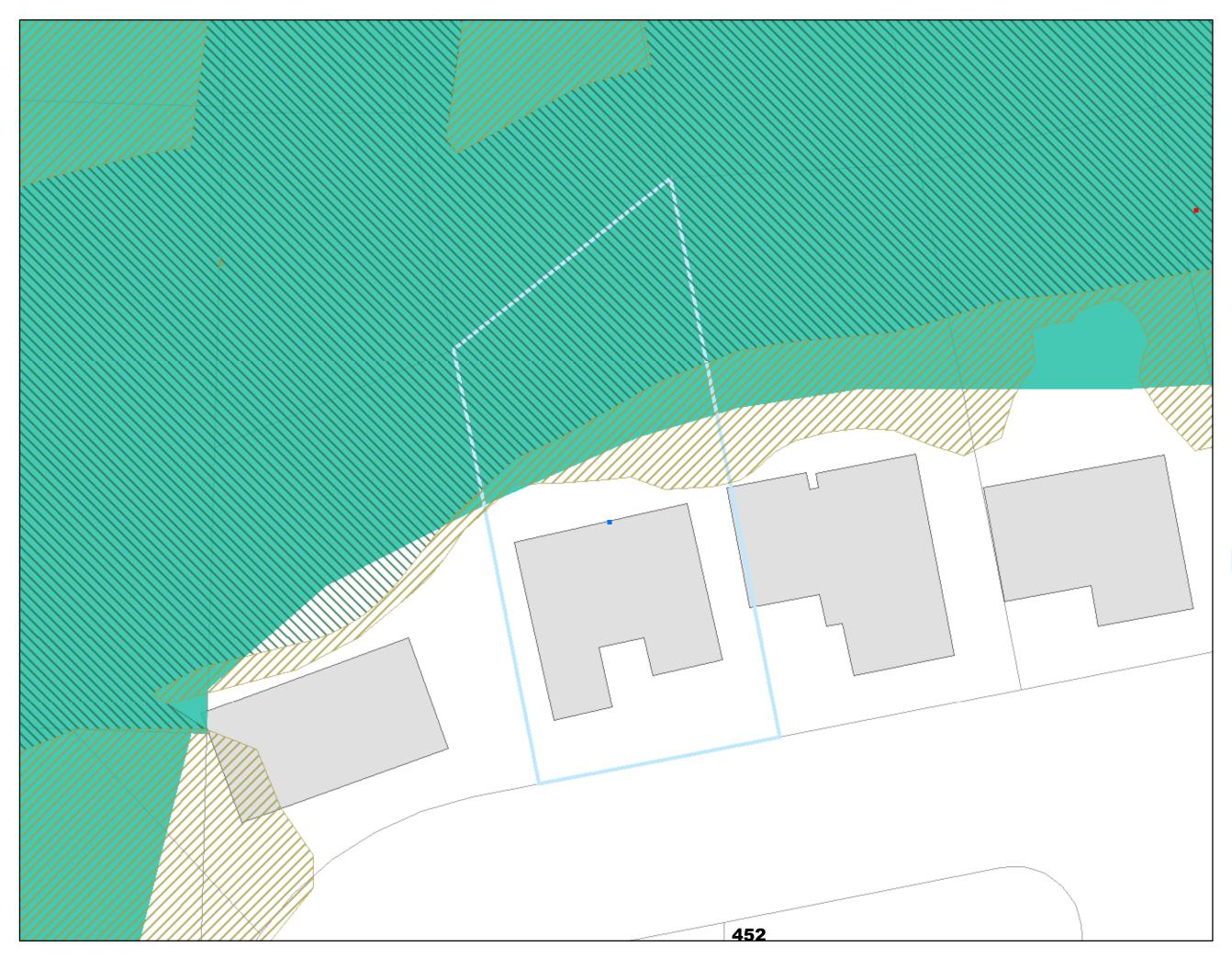
City of Portland, Oregon

Environmental Overlay Zone Map Correction Project

Natural Resources - After 4429 SW Tunnelwood R327660

Explanation: Remap forest vegetation to follow dripline of trees and to exclude trees that are not part of forest patch.









# Environmental Overlay Zone Map Correction Project

# Address:

4429 SW TUNNELWOOD ST R327660

# Legend



Site Visit Tax Lot

Draft C Zones - 4/21/21

Draft P Zones - 4/21/21

Existing C Zone

Existing P Zone

building footprints

Taxlots

# DRAFT

April 5, 2021





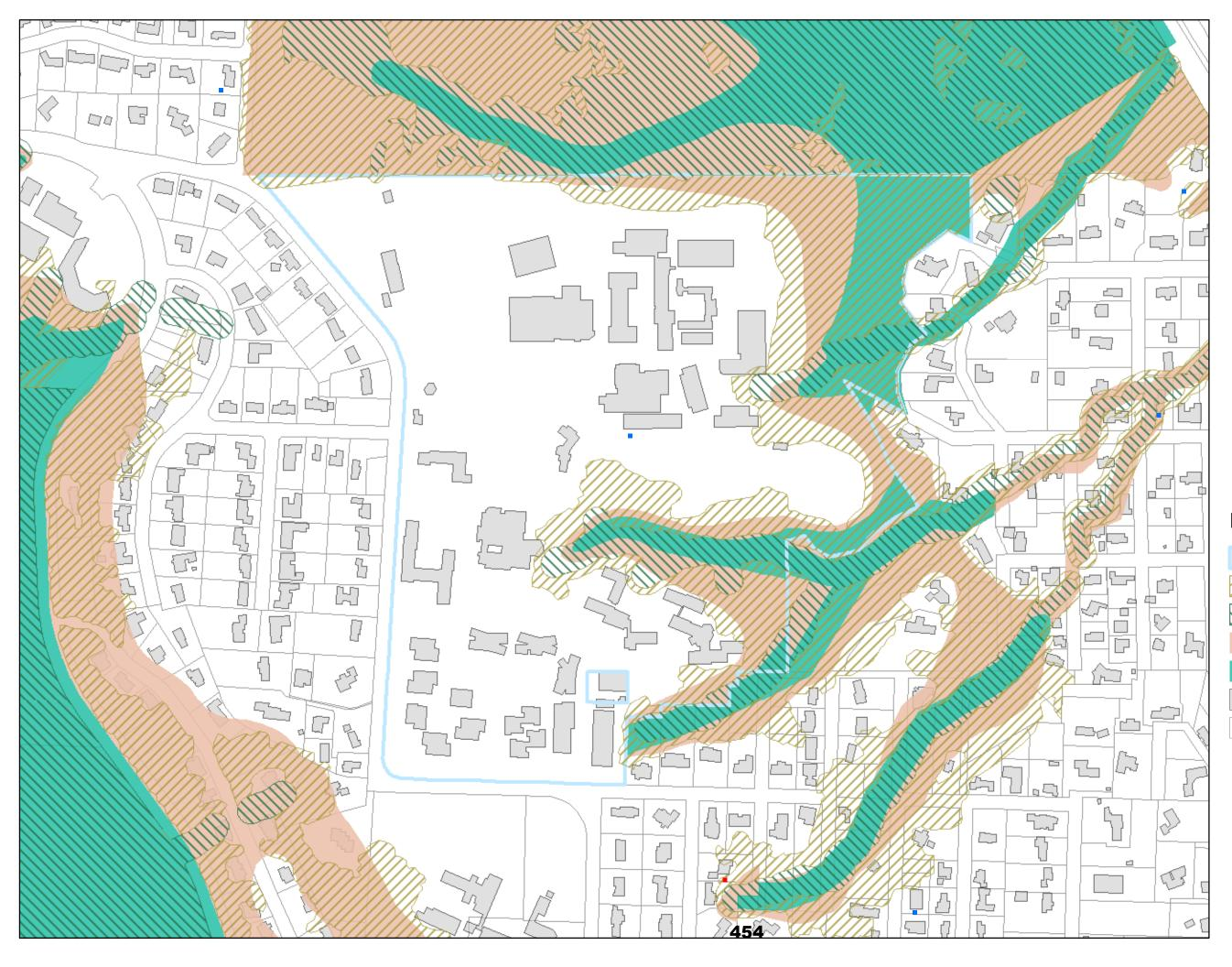
City of Portland, Oregon

Environmental Overlay Zone Map Correction Project

Natural Resources - After 615 S Palatine Hill R330624

Explanation: Remap forest vegetation to exclude groves of trees and isolated trees that are not contiguous to the larger forest patch.







# **Environmental Overlay Zone** Map Correction Project

# Address:

615 S PALATINE HILL RD R330624

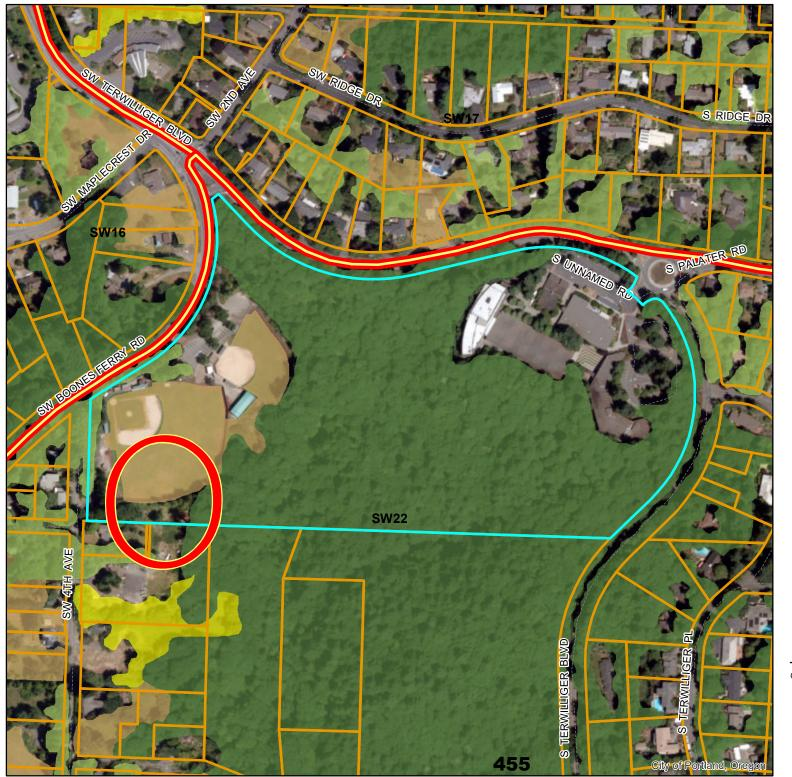
# Legend



Site Visit Tax Lot Draft C Zones - 4/21/21 Draft P Zones - 4/21/21 Existing C Zone Existing P Zone building footprints Taxlots

# DRAFT

April 5, 2021





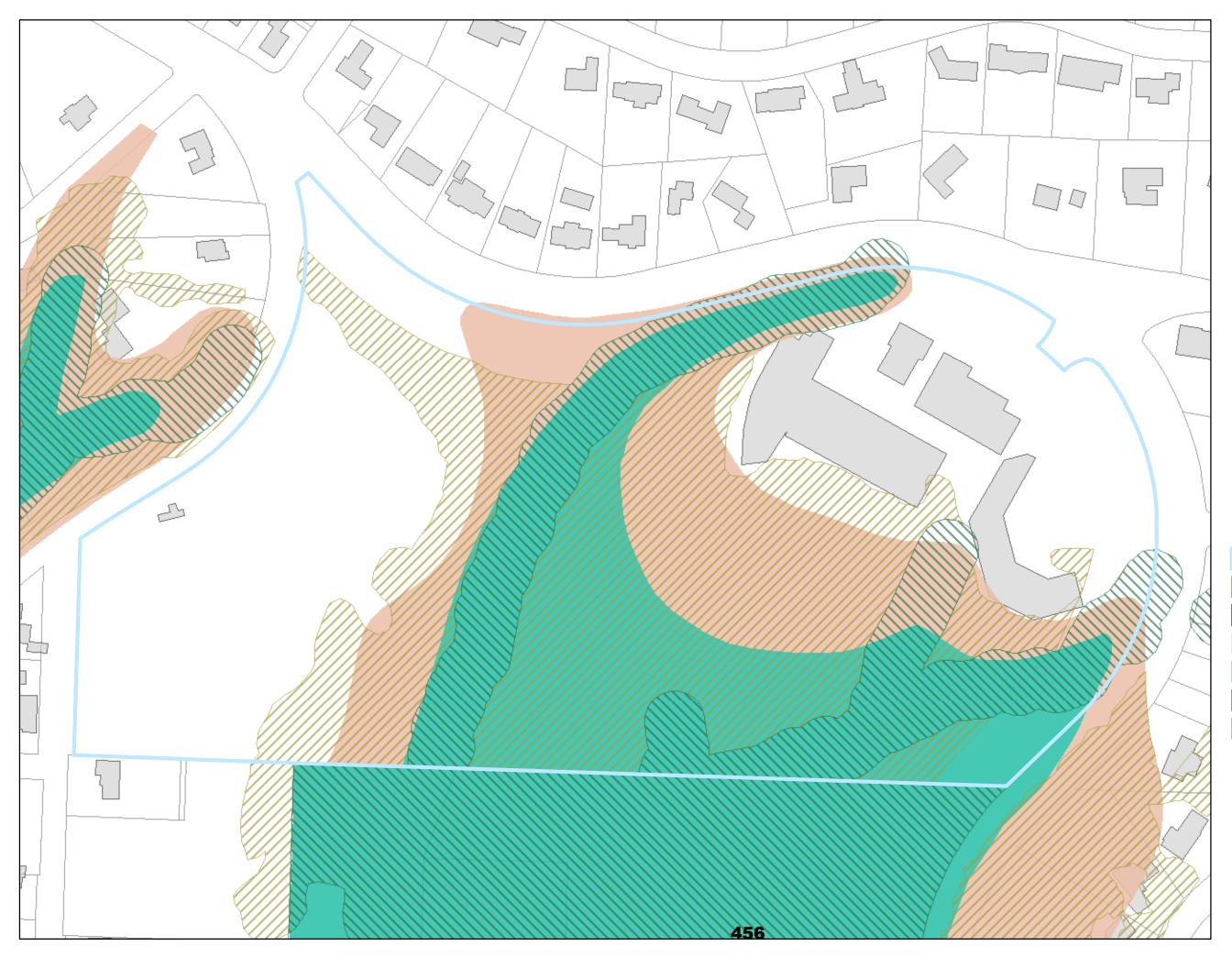
City of Portland, Oregon

### Environmental Overlay Zone Map Correction Project

Natural Resources - After 10101 S Terwilliger Blvd R330653

Explanation: Remap forest vegetation to exclude line of trees along south edge of baseball field.







# Environmental Overlay Zone Map Correction Project

Address:

10101 S Terwilliger Blvd R330653

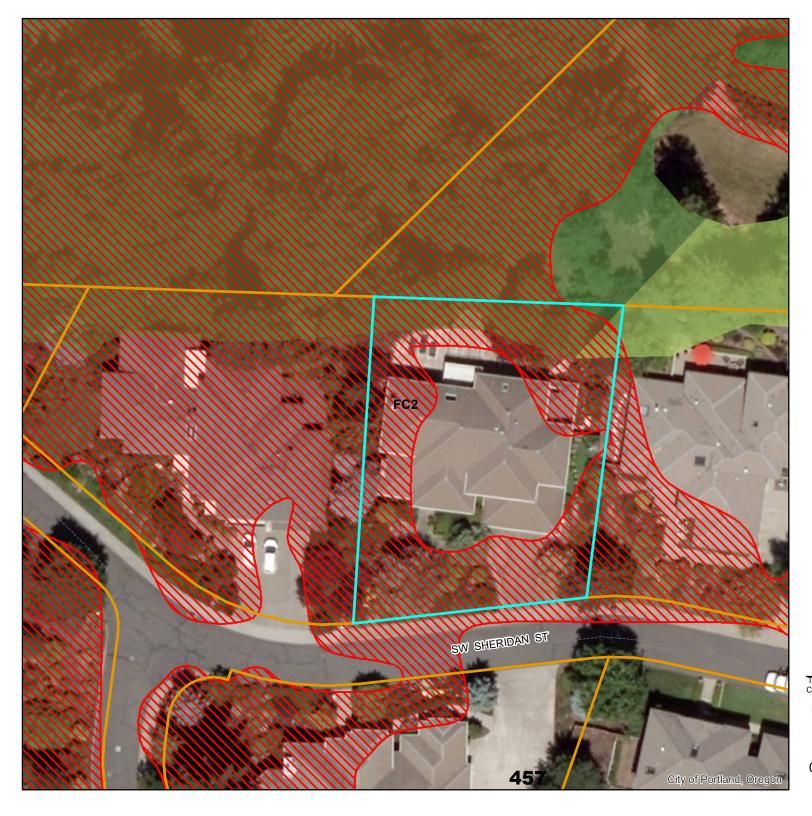
# Legend



Site Visit Tax Lot Draft C Zones - 4/21/21 Draft P Zones - 4/21/21 Existing C Zone Existing P Zone building footprints Taxlots

# DRAFT

April 5, 2021





City of Portland, Oregon

### Environmental Overlay Zone Map Correction Project

Vegetation and Slope

6123 SW Sheridan St







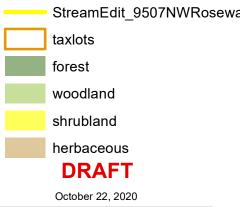
City of Portland, Oregon

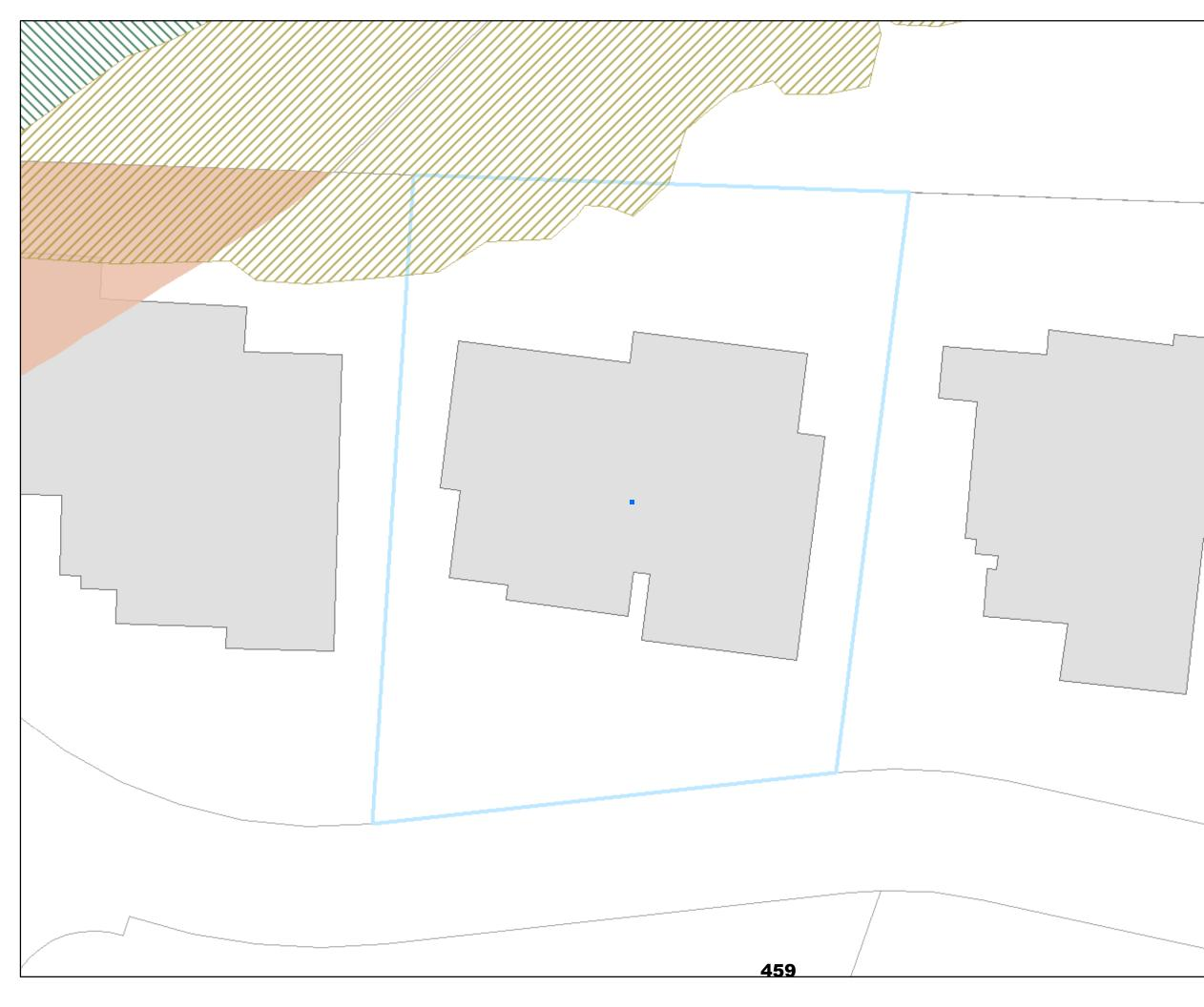
Environmental Overlay Zone Map Correction Project

Natural Resources - After 6123 SW Sheridan St R126594

Explanation: Remap vegetation to redefine boundary between forest and woodland patches. Reduce portion of lot that is covered by forest.

### Legend







# **Environmental Overlay Zone** Map Correction Project

## Address:

6123 SW SHERIDAN ST R126594

# Legend



Site Visit Tax Lot

Draft C Zones - 4/21/21



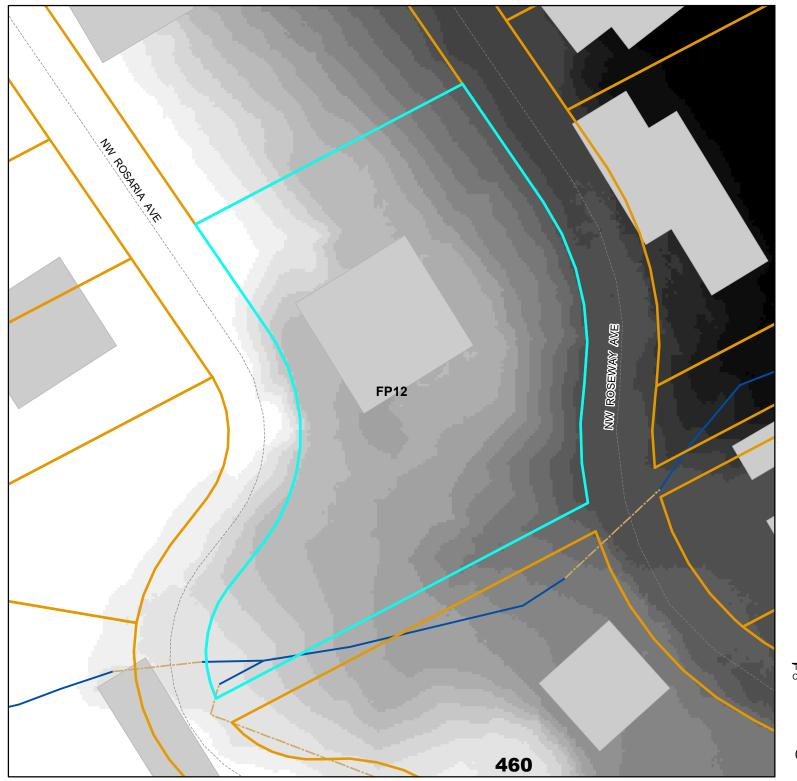
Draft P Zones - 4/21/21

- Existing C Zone
- Existing P Zone
- building footprints



# DRAFT

April 5, 2021





City of Portland, Oregon

### Environmental Overlay Zone Map Correction Project

Water Features

9507 NW Roseway Ave









City of Portland, Oregon

Environmental Overlay Zone Map Correction Project

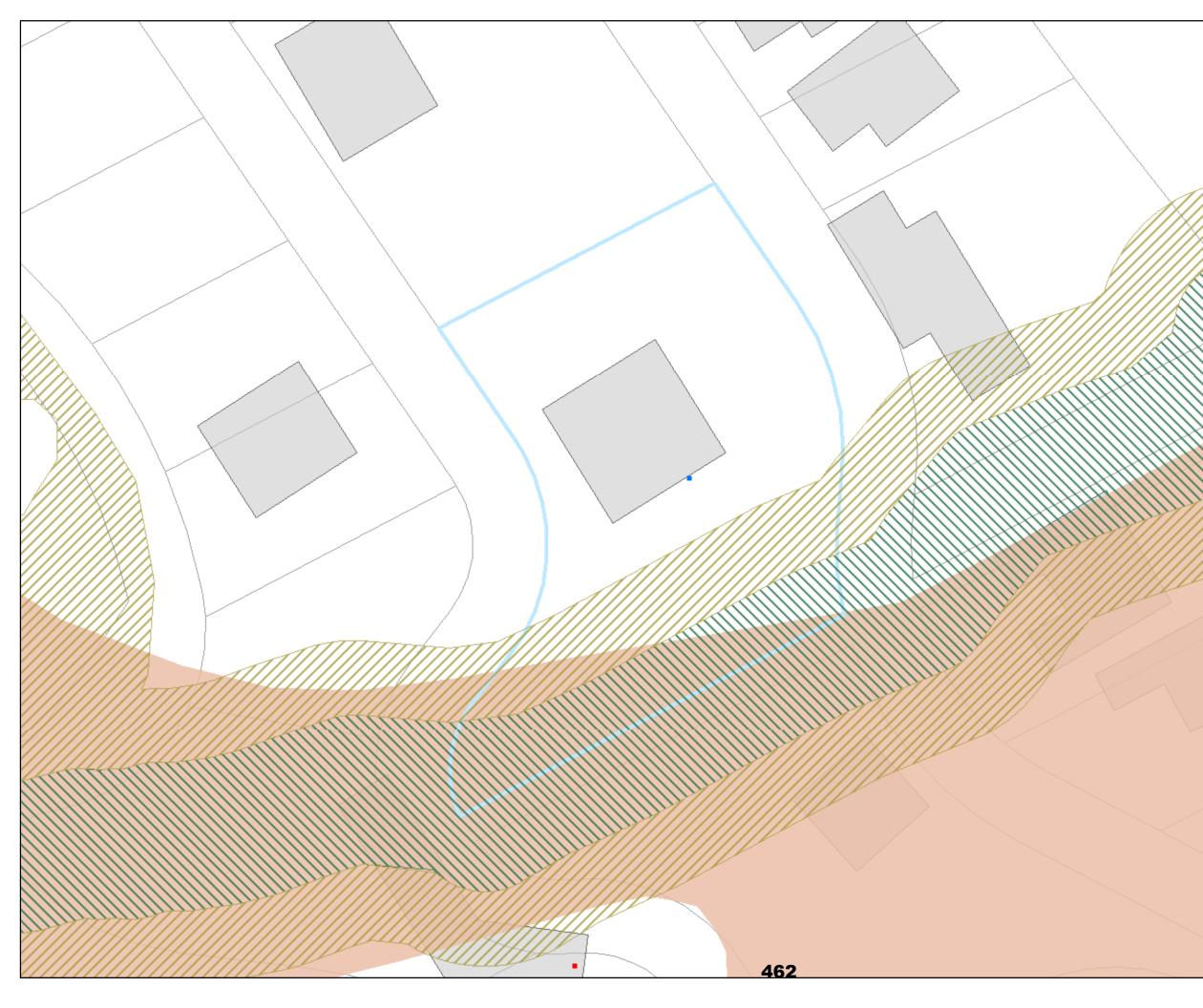
Natural Resources - After 9507 NW Roseway Ave R169421

Explanation: Edit stream mapping to align with stream channel that was observed during the site visit.





hative formats, auxiliary aids and services. To request these services, contact 503-823-7700, City TTY 503-823-6868, Relay Service: 711. 20 40 Feet





# Environmental Overlay Zone Map Correction Project

# Address:

9507 NW ROSEWAY AVE R169421

# Legend



Site Visit Tax Lot Draft C Zones - 4/21/21 Draft P Zones - 4/21/21 Existing C Zone Existing P Zone building footprints

# Taxlots

# DRAFT

April 5, 2021






City of Portland, Oregon

### Environmental Overlay Zone Map Correction Project

Vegetation and Slope

4307 SW Lobelia St







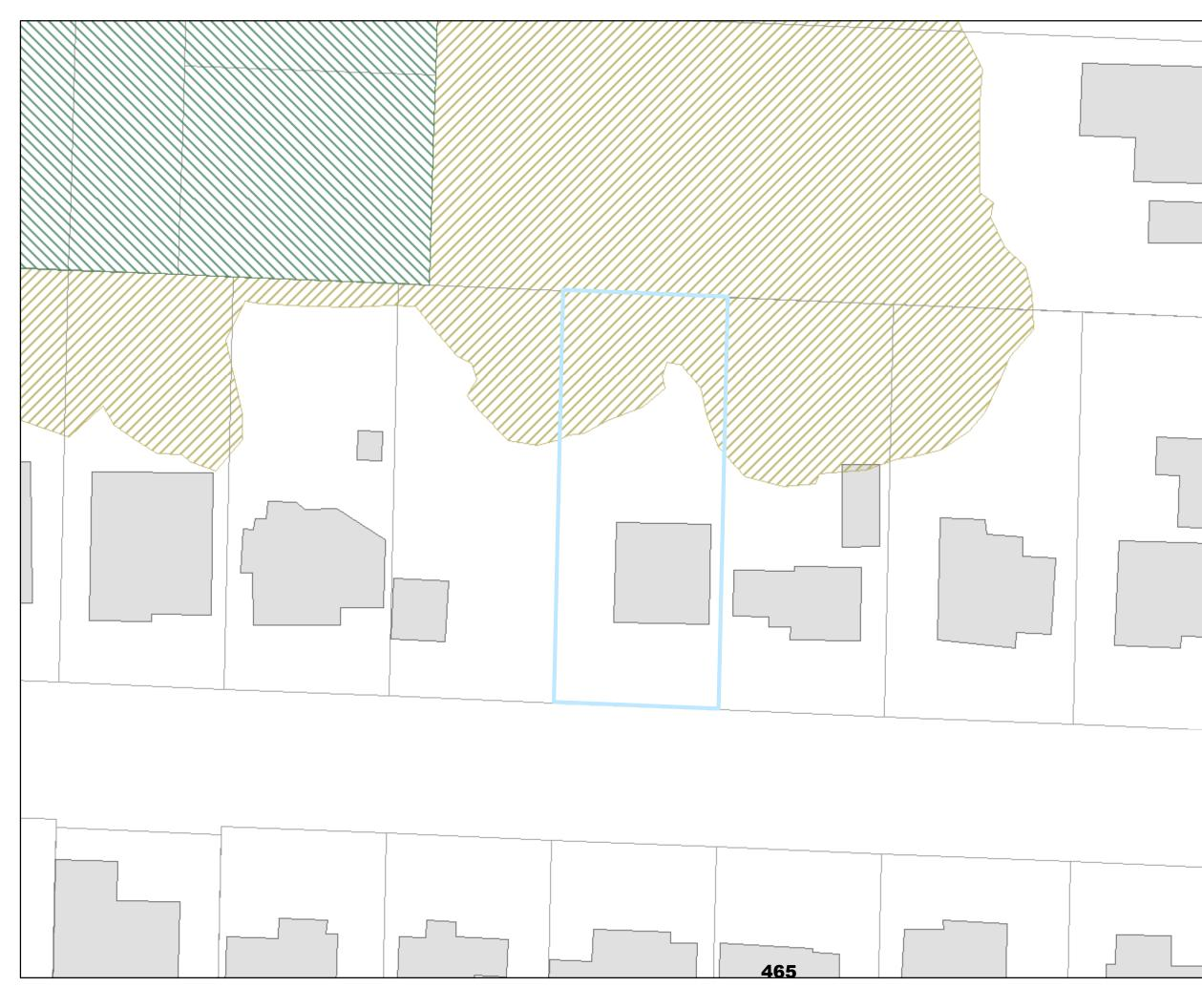
City of Portland, Oregon

Environmental Overlay Zone Map Correction Project

Natural Resources - After 4307 SW Lobelia St R304847

Explanation: Remap forest canopy to exclude low structure vegetation and trees that are not connected to larger forest patch.







# **Environmental Overlay Zone** Map Correction Project

Address:

4307 SW Lobelia St R304847

# Legend



Site Visit Tax Lot

Draft C Zones - 4/21/21



Draft P Zones - 4/21/21

Existing C Zone

Existing P Zone

building footprints

Taxlots

# DRAFT

April 5, 2021