



Environmental Overlay Zone Map Correction Project

Vegetation and Slope

2235 SW Marigold St

Legend

taxlots

steep slopes (25% or more)

forest

woodland

shrubland

herbaceous

DRAFT

November 10, 2020

The information on the map was derived from digital databases Care was taken in the creation of this map but it is provided "as is". The City of Portland ensures meaningful access to city programs, services, and activities to comply with Civil Rights Title VI and ADA Title II laws and reasonably provides: translation, interpretation, modifications, accommodations, alternative formats, auxiliary aids and services. To request these services, contact 503-823-7700, City TTY 503-823-6868, Relay Service: 711.

60 Feet 30









Innovation. Collaboration. Practical Solutions.

City of Portland, Oregon

Environmental Overlay Zone Map Correction Project

Natural Resources - After 2235 SW Marigold St R114813

Explanation: Remap forest vegetation to better follow drip line of forest canopy.

Legend

taxlots

---- piped stream segment

open stream channel

Wetlands

forest

woodland

shrubland

herbaceous

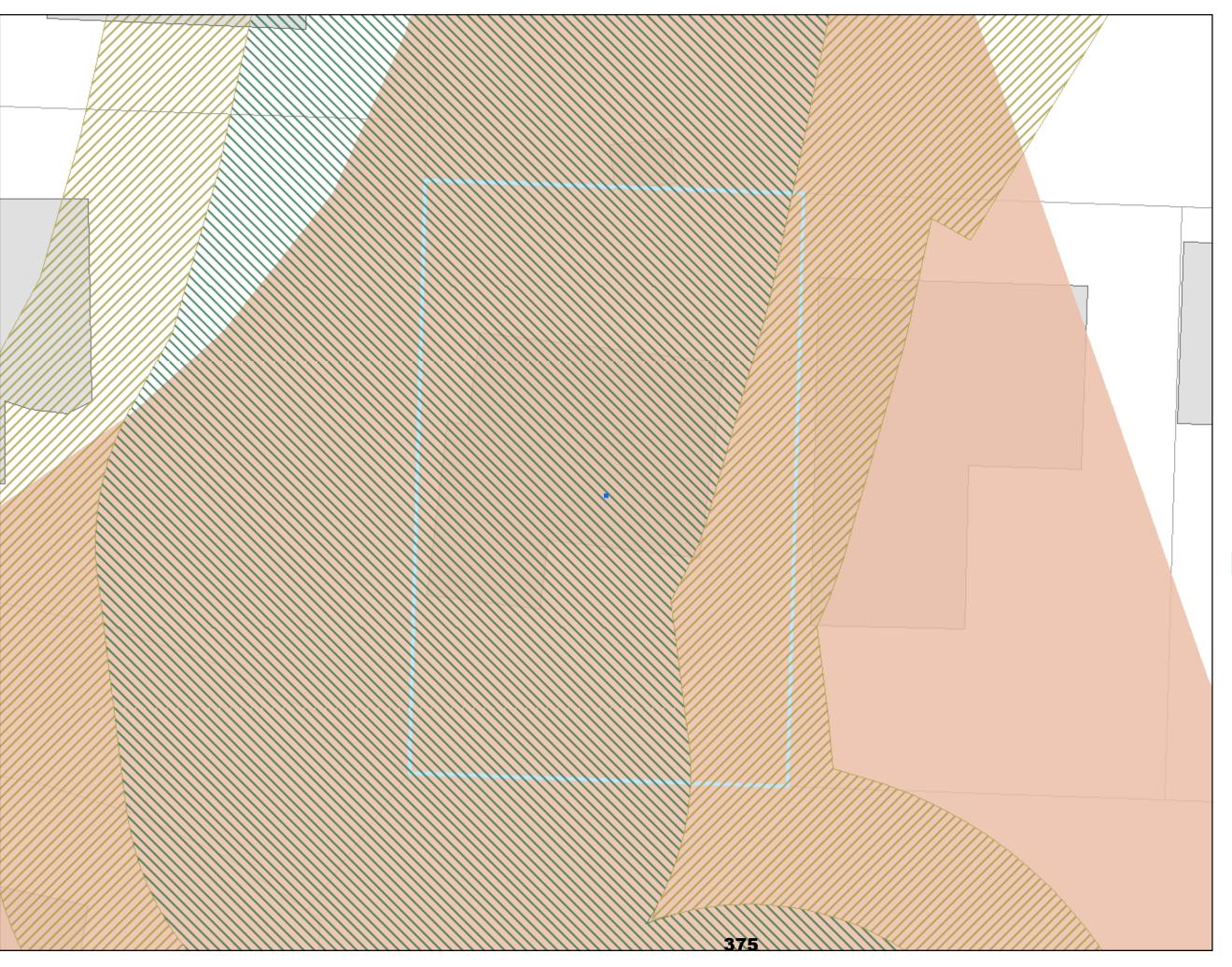
DRAFT

November 10, 2020

The information on the map was derived from digital databases Care was taken in the creation of this map but it is provided "as is". The City of Portland ensures meaningful access to city programs, services, and activities to comply with Civil Rights Title VI and ADA Title II laws and reasonably provides: translation, interpretation, modifications, accommodations, alternative formats, auxiliary aids and services. To request these services, contact 503-823-7700, City TTY

503-823-6868, Relay Service: 711. 20 40 Feet







Address:

2235 SW MARIGOLD ST R114813

Legend

- Site Visit Tax Lot

 Draft C Zones 4/21/21
- Draft P Zones 4/21/21
- Existing C Zone
- Existing P Zone
- building footprints
- Taxlots

DRAFT

April 5, 2021







Innovation. Collaboration. Practical Solutions.

City of Portland, Oregon

Environmental Overlay Zone Map Correction Project

Natural Resources - Before 5431 SW 63rd Ave R329112

Explanation:

Legend

taxlots

---- piped stream segment

open stream channel

WIP Wetlands

Wetlands

forest

woodland

shrubland

herbaceous

DRAFT

November 10, 2020

The information on the map was derived from digital databases Care was taken in the creation of this map but it is provided "as is". The City of Portland ensures meaningful access to city programs, services, and activities to comply with Civil Rights Title VI and ADA Title II laws and reasonably provides: translation, interpretation, modifications, accommodations, alternative formats, auxiliary aids and services. To request these services, contact 503-823-7700, City TTY 503-823-6868, Relay Service: 711.

30 60 Feet









Innovation. Collaboration. Practical Solutions.

City of Portland, Oregon

Environmental Overlay Zone Map Correction Project

Natural Resources - Before 5431 SW 63rd Ave R329112

Explanation: Exclude trees that are extending away from forest patch. They are isolated from the forest.

Legend

taxlots

---- piped stream segment

open stream channel

WIP Wetlands

Wetlands

forest

woodland

shrubland

herbaceous

DRAFT

November 10, 2020

The information on the map was derived from digital databases Care was taken in the creation of this map but it is provided "as is". The City of Portland ensures meaningful access to city programs, services, and activities to comply with Civil Rights Title VI and ADA Title II laws and reasonably provides: translation, interpretation, modifications, accommodations, alternative formats, auxiliary aids and services. To request these services, contact 503-823-7700, City TTY 503-823-6868, Relay Service: 711.

30 60 Feet



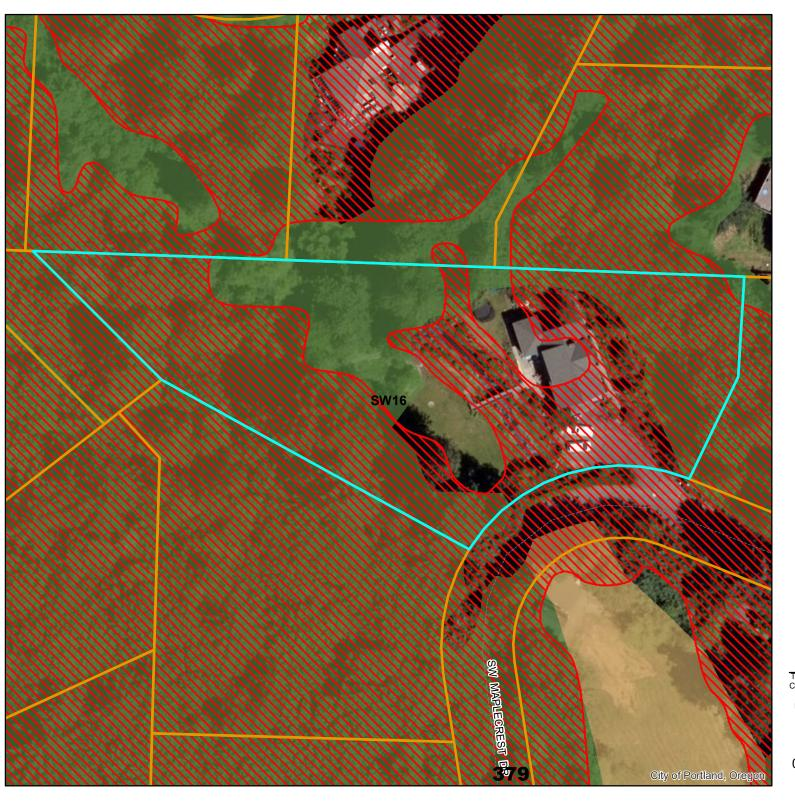


THE BUREAU OF PLANNING & SUSTAINABILITY

Environmental Overlay Zone Map Correction Project

Site Visit Tax Lot
Draft C Zones - 4/21/2
Draft P Zones - 1/21/2

building footprints





Environmental Overlay Zone Map Correction Project

Vegetation and Slope

1222 SW Maplecrest Dr

Legend

taxlots

steep slopes (25% or more)

forest

woodland

shrubland

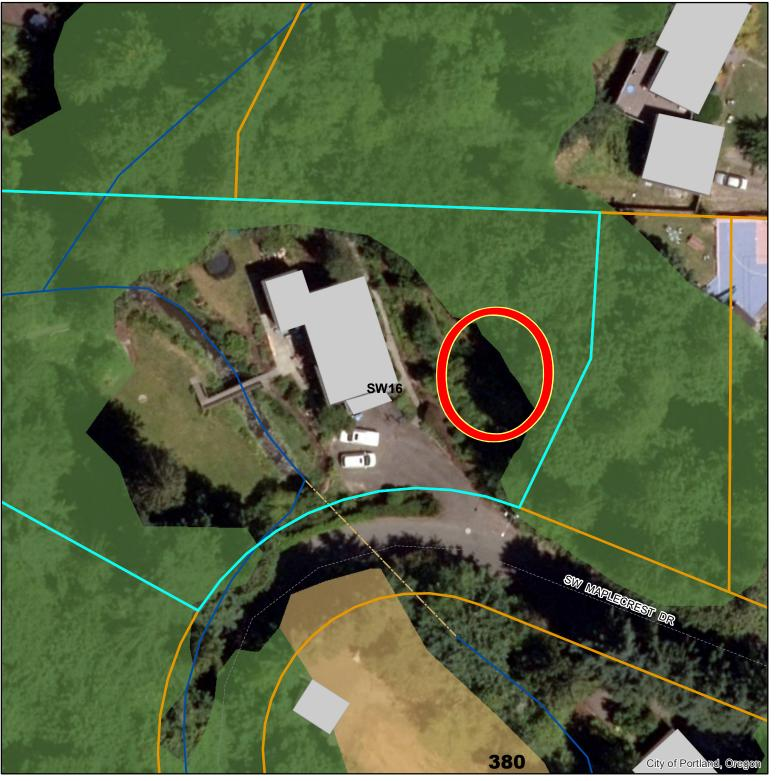
herbaceous

DRAFT

November 6, 2020

The information on the map was derived from digital databases Care was taken in the creation of this map but it is provided "as is". The City of Portland ensures meaningful access to city programs, services, and activities to comply with Civil Rights Title VI and ADA Title II laws and reasonably provides: translation, interpretation, modifications, accommodations, alternative formats, auxiliary aids and services. To request these services, contact 503-823-7700, City TTY 503-823-6868, Relay Service: 711.

45 90 Feet







Innovation. Collaboration. Practical Solutions.

City of Portland, Oregon

Environmental Overlay Zone Map Correction Project

Natural Resources - After 1222 SW Maplecrest R212426

Explanation: Remap forest vegetation to better follow the dripline of the forest canopy at the east end of the lot.

Legend

taxlots
----- piped stream segment

open stream channel

Wetlands

building footprints

forest

woodland

shrubland

herbaceous

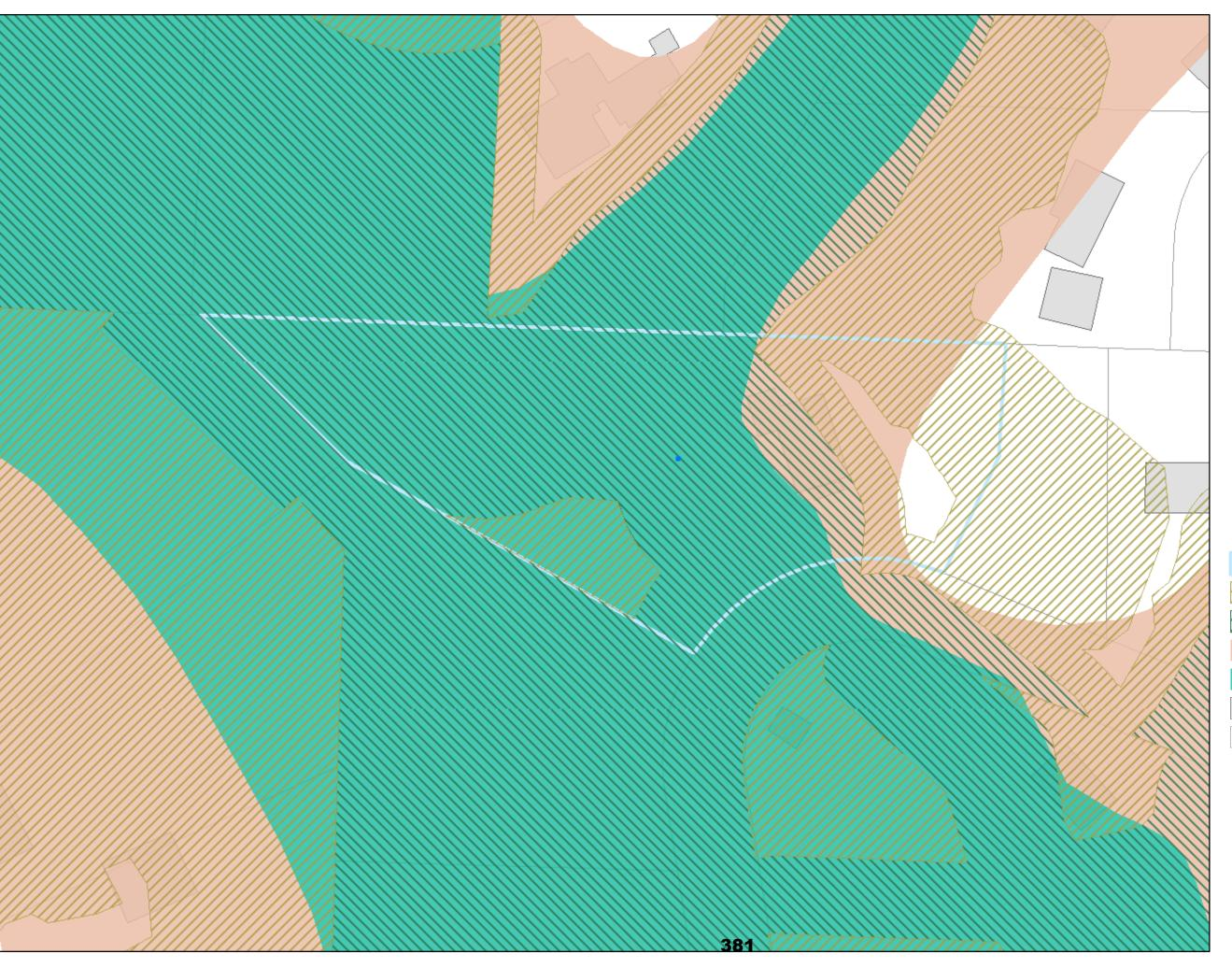
DRAFT

November 10, 2020

The information on the map was derived from digital databases Care was taken in the creation of this map but it is provided "as is". The City of Portland ensures meaningful access to city programs, services, and activities to comply with Civil Rights Title VI and ADA Title II laws and reasonably provides: translation, interpretation, modifications, accommodations, alternative formats, auxiliary aids and services. To request these services, contact 503-823-7700, City TTY 503-823-6868, Relay Service: 711.

30 60 Feet







Address:

1222 SW MAPLECREST DR R212426

Legend

Site Visit Tax Lot
Draft C Zones - 4/21/21
Draft P Zones - 4/21/21
Existing C Zone
Existing P Zone
building footprints
Taxlots

DRAFT

April 5, 2021





Environmental Overlay Zone Map Correction Project

Vegetation and Slope

11546 SW 61st Ave

Legend

taxlots

steep slopes (25% or more)

forest

woodland

shrubland

herbaceous

DRAFT

November 6, 2020

The information on the map was derived from digital databases Care was taken in the creation of this map but it is provided "as is". The City of Portland ensures meaningful access to city programs, services, and activities to comply with Civil Rights Title VI and ADA Title II laws and reasonably provides: translation, interpretation, modifications, accommodations, alternative formats, auxiliary aids and services. To request these services, contact 503-823-7700, City TTY 503-823-6868, Relay Service: 711.

25 50 Feet









Innovation. Collaboration. Practical Solutions.

City of Portland, Oregon

Environmental Overlay Zone Map Correction Project

Natural Resources - After 11546 SW 61st Ave R489126

Explanation: Remap forest vegetation to exclude narrow row of trees that extends between houses and which is disconnected from larger forest patch.

Legend

taxlots

forest

woodland

shrubland

herbaceous

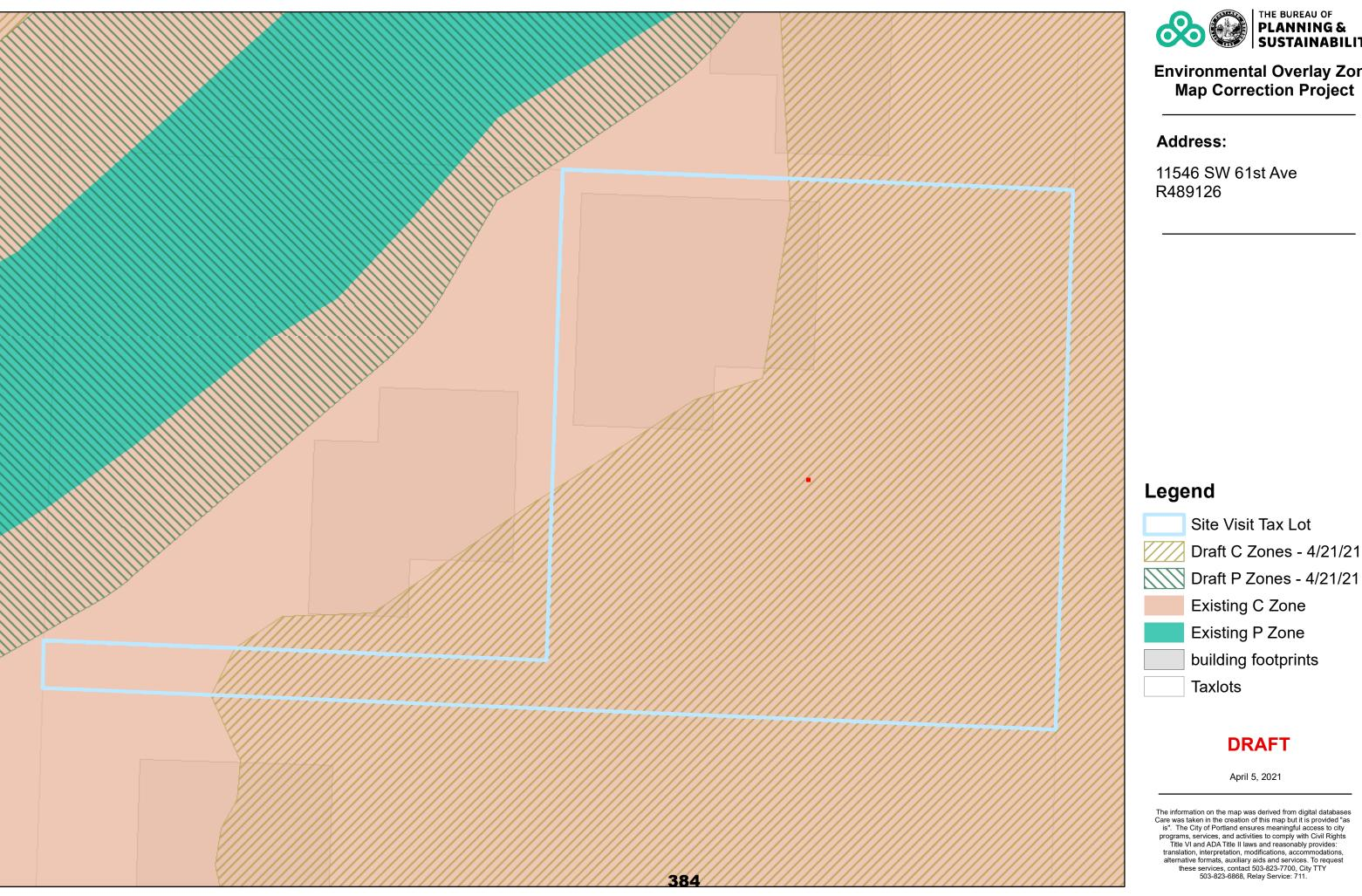
DRAFT

November 9, 2020

The information on the map was derived from digital databases Care was taken in the creation of this map but it is provided "as is". The City of Portland ensures meaningful access to city programs, services, and activities to comply with Civil Rights Title VI and ADA Title II laws and reasonably provides: translation, interpretation, modifications, accommodations, alternative formats, auxiliary aids and services. To request these services, contact 503-823-7700, City TTY 503-823-6868, Relay Service: 711.

20 40 Feet





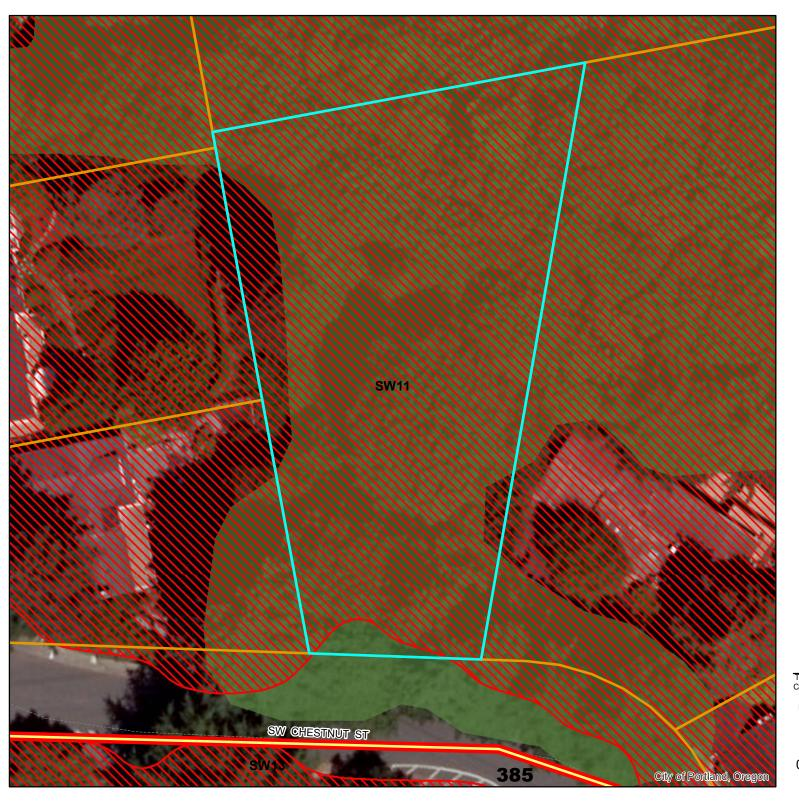


Site Visit Tax Lot	
Draft C Zones	- 4/21/21
Droft D Zonos	1/21/21











Environmental Overlay Zone Map Correction Project

Vegetation and Slope

815 SW Chestnut St

Legend

taxlots

steep slopes (25% or more)

forest

woodland

shrubland

herbaceous

DRAFT

November 5, 2020

The information on the map was derived from digital databases Care was taken in the creation of this map but it is provided "as is". The City of Portland ensures meaningful access to city programs, services, and activities to comply with Civil Rights Title VI and ADA Title II laws and reasonably provides: translation, interpretation, modifications, accommodations, alternative formats, auxiliary aids and services. To request these services, contact 503-823-7700, City TTY 503-823-6868, Relay Service: 711.

20 40 Feet









Innovation. Collaboration. Practical Solutions.

City of Portland, Oregon

Environmental Overlay Zone Map Correction Project

Natural Resources - After 815 SW Chestnut R124218

Explanation: Remap forest vegetation to exclude areas that are disconnected from the forest patch.

Legend

taxlots

forest

woodland

shrubland

herbaceous

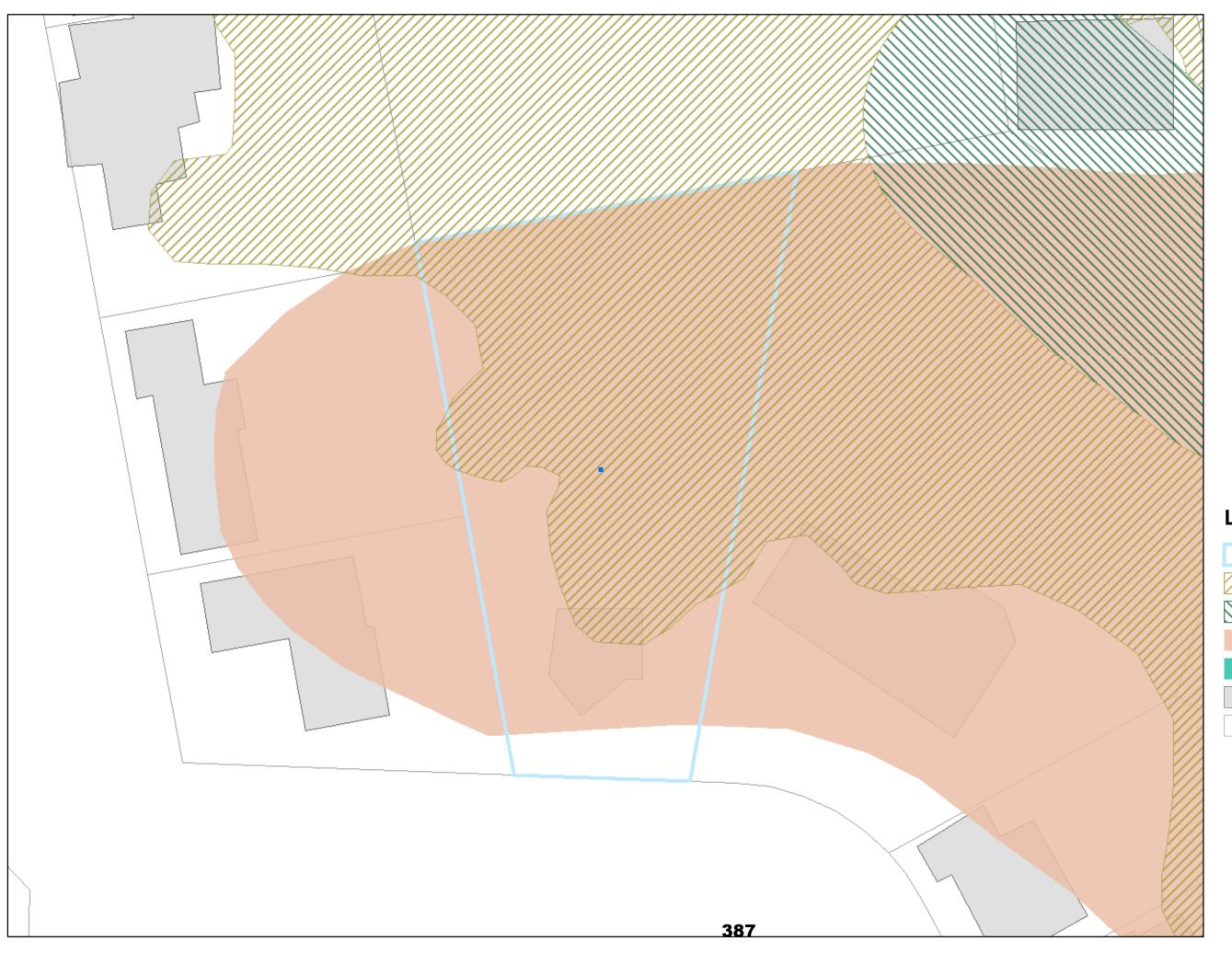
DRAFT

November 9, 2020

The information on the map was derived from digital databases Care was taken in the creation of this map but it is provided "as is". The City of Portland ensures meaningful access to city programs, services, and activities to comply with Civil Rights Title VI and ADA Title II laws and reasonably provides: translation, interpretation, modifications, accommodations, alternative formats, auxiliary aids and services. To request these services, contact 503-823-7700, City TTY 503-823-6868, Relay Service: 711.

25 50 Feet







Address:

815 SW CHESTNUT ST R124218

Legend


- Site Visit Tax Lot

 Draft C Zones 4/21/21

 Draft P Zones 4/21/21
- Existing C Zone
- Existing P Zone
- building footprints
 - Taxlots

DRAFT

April 5, 2021





Environmental Overlay Zone Map Correction Project

Vegetation and Slope

12631 NW Creston Rd

Legend

taxlots

steep slopes (25% or more)

forest

woodland

shrubland

. .

herbaceous

DRAFT

November 5, 2020

The information on the map was derived from digital databases Care was taken in the creation of this map but it is provided "as is". The City of Portland ensures meaningful access to city programs, services, and activities to comply with Civil Rights Title VI and ADA Title II laws and reasonably provides: translation, interpretation, modifications, accommodations, alternative formats, auxiliary aids and services. To request these services, contact 503-823-7700, City TTY 503-823-6868, Relay Service: 711.

25 50 Feet









Innovation. Collaboration. Practical Solutions.

City of Portland, Oregon

Environmental Overlay Zone Map Correction Project

Natural Resources - After 12631 NW Creston Rd R175877

Explanation: Remap forest vegetation to close gap and to exclude areas of low structure canopy.

Legend

taxlots
forest
woodland
shrubland
herbaceous

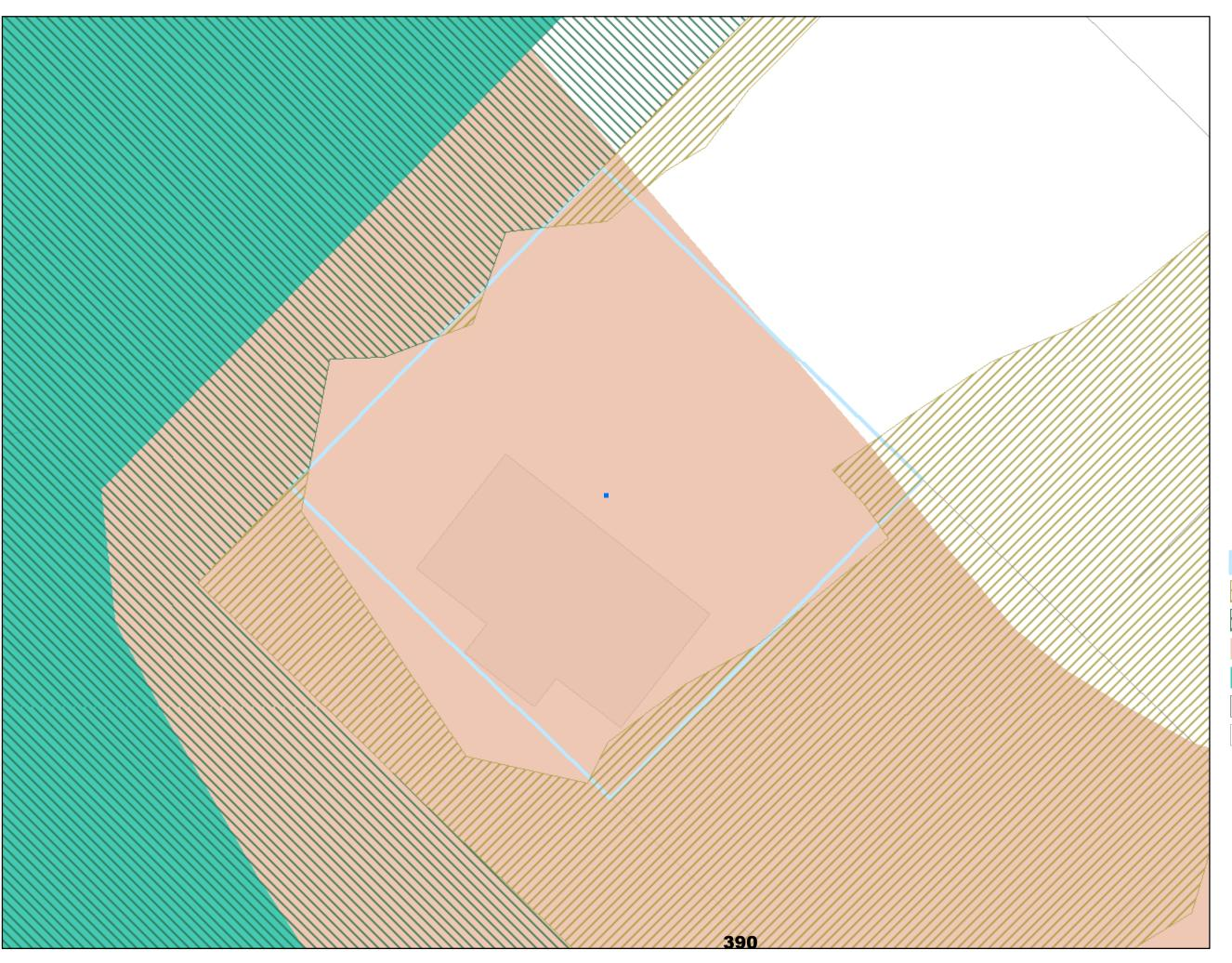
DRAFT

November 3, 2020

The information on the map was derived from digital databases Care was taken in the creation of this map but it is provided "as is". The City of Portland ensures meaningful access to city programs, services, and activities to comply with Civil Rights Title VI and ADA Title II laws and reasonably provides: translation, interpretation, modifications, accommodations, alternative formats, auxiliary aids and services. To request these services, contact 503-823-7700, City TTY 503-823-6868, Relay Service: 711.

20 40 Feet







Address:

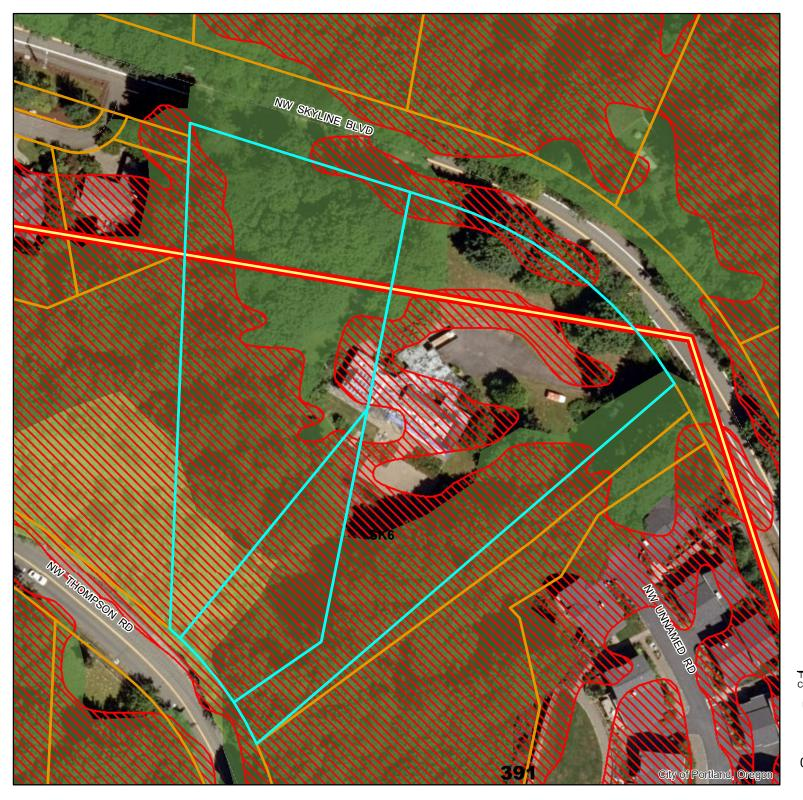
12631 NW CRESTON RD R175877

Legend

Site Visit Tax Lot
/// Draft C Zones - 4/21/21
Draft P Zones - 4/21/21
Existing C Zone
Existing P Zone
building footprints
Taxlots

DRAFT

April 5, 2021





Environmental Overlay Zone Map Correction Project

Vegetation and Slope

3325 NW Skyline Blvd

Legend

taxlots

steep slopes (25% or more)

forest

woodland

shrubland

herbaceous

DRAFT

November 5, 2020

The information on the map was derived from digital databases Care was taken in the creation of this map but it is provided "as is". The City of Portland ensures meaningful access to city programs, services, and activities to comply with Civil Rights Title VI and ADA Title II laws and reasonably provides: translation, interpretation, modifications, accommodations, alternative formats, auxiliary aids and services. To request these services, contact 503-823-7700, City TTY 503-823-6868, Relay Service: 711.

50 100 Feet









Innovation. Collaboration. Practical Solutions.

City of Portland, Oregon

Environmental Overlay Zone Map Correction Project

Natural Resources - After 3325 NW Skyline Blvd R324456

Explanation: Add stream to NRI. Exclude area from mapped forest vegetation that is composed of sparse vegetation and fruit trees.

Legend

StreamEdit_3325NWSkylinel

taxlots

piped stream segment

open stream channel

Wetlands

building footprints

forest

woodland
shrubland
herbaceous

DRAFT

November 3, 2020

The information on the map was derived from digital databases Care was taken in the creation of this map but it is provided "as is". The City of Portland ensures meaningful access to city programs, services, and activities to comply with Civil Rights Title VI and ADA Title II laws and reasonably provides: translation, interpretation, modifications, accommodations, alternative formats, auxiliary aids and services. To request these services, contact 503-823-7700, City TTY 503-823-6868, Relay Service: 711.

45 90 Feet





Address:

3325 NW Skyline Blvd R324456

Legend

Site Visit Tax Lot

Draft C Zones - 4/21/21

Draft P Zones - 4/21/21

Existing C Zone

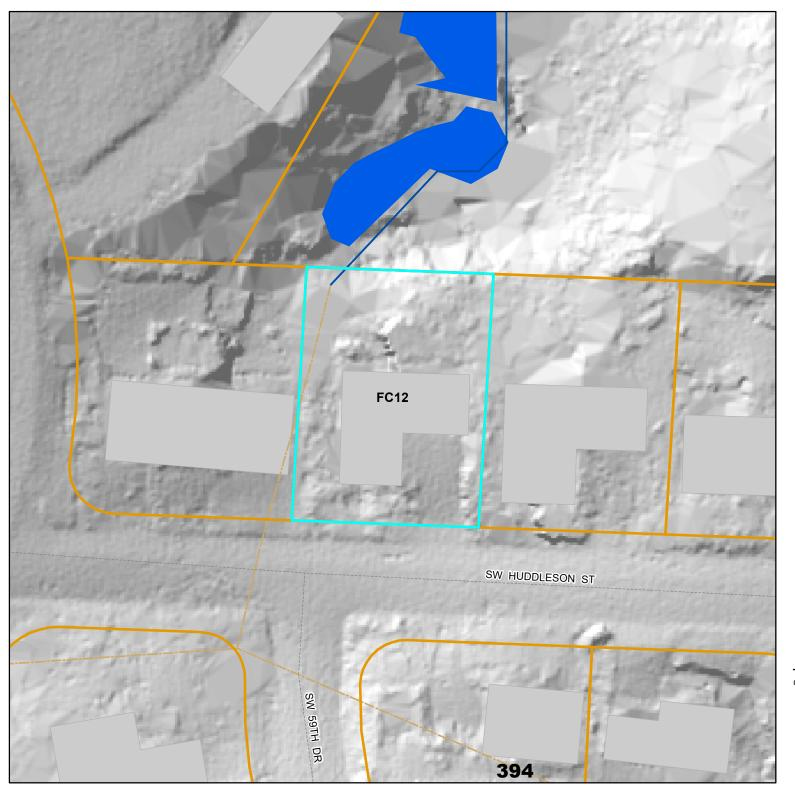
Existing P Zone

building footprints

Taxlots

DRAFT

April 5, 2021





Environmental Overlay Zone Map Correction Project

Water Features

5915 SW Huddleson St

Legend

taxlots

---- piped stream segment

open stream channel

Wetlands

building footprints

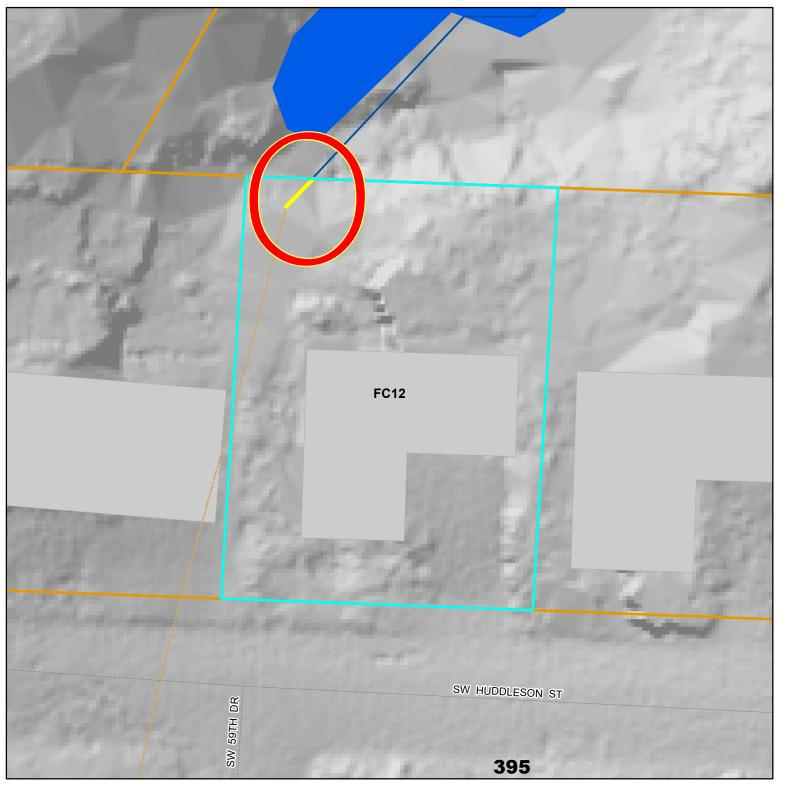
DRAFT

October 30, 2020

The information on the map was derived from digital databases Care was taken in the creation of this map but it is provided "as is". The City of Portland ensures meaningful access to city programs, services, and activities to comply with Civil Rights Title VI and ADA Title II laws and reasonably provides: translation, interpretation, modifications, accommodations, alternative formats, auxiliary aids and services. To request these services, contact 503-823-7700, City TTY 503-823-6868, Relay Service: 711.

25 50 Feet









Innovation. Collaboration. Practical Solutions.

City of Portland, Oregon

Environmental Overlay Zone Map Correction Project

Natural Resources - After 5915 SW Huddleson St R273847

Explanation: Convert segment of stream from open channel to piped.

Legend

StreamEdit_5915SWHuddles

taxlots

--- piped stream segment

open stream channel

Wetlands

building footprints

DRAFT

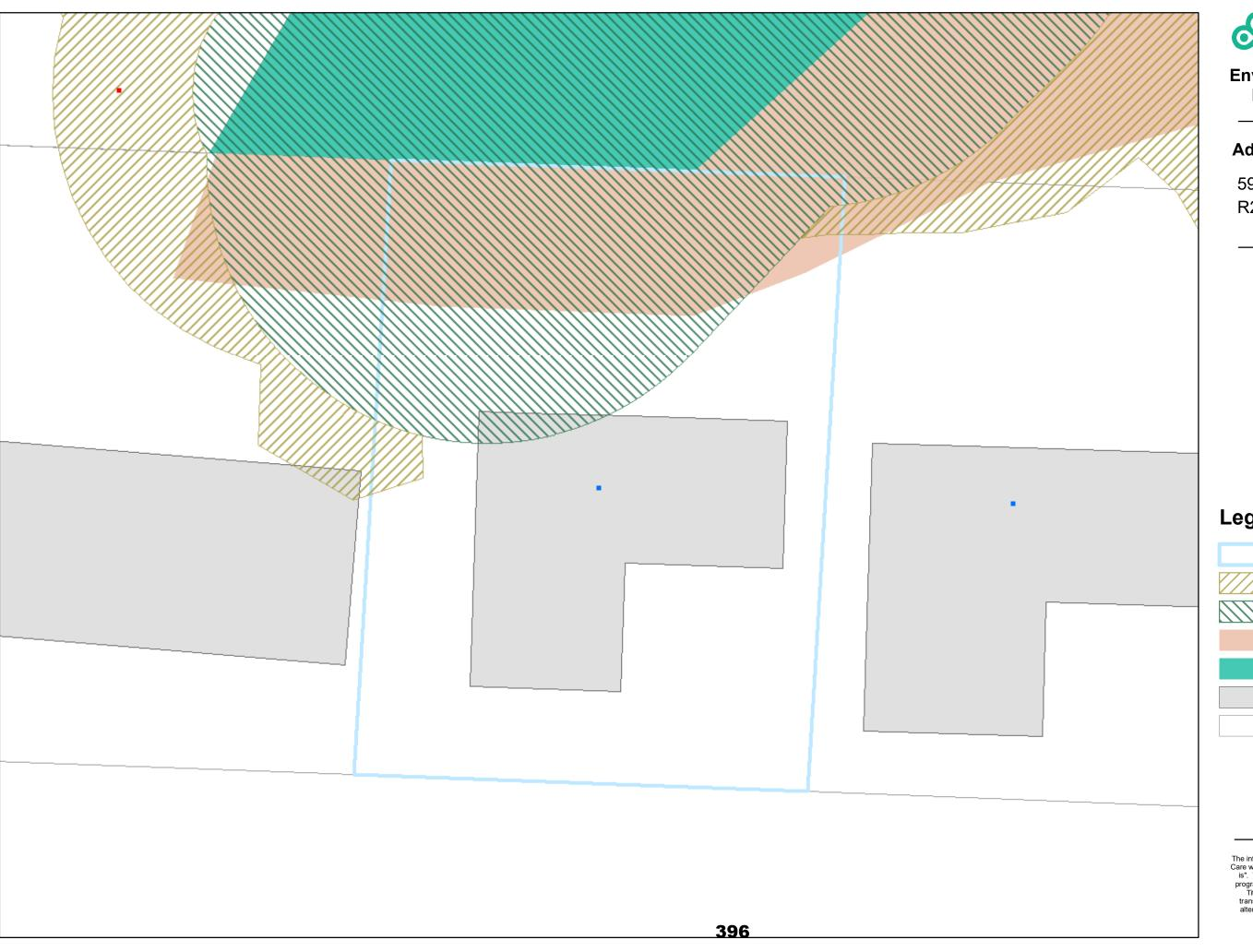
November 3, 2020

The information on the map was derived from digital databases Care was taken in the creation of this map but it is provided "as is". The City of Portland ensures meaningful access to city programs, services, and activities to comply with Civil Rights Title VI and ADA Title II laws and reasonably provides: translation, interpretation, modifications, accommodations, alternative formats, auxiliary aids and services. To request these services, contact 503-823-7700, City TTY

503-823-6868, Relay Service: 711.

15 30 Feet







Address:

5915 SW HUDDLESON ST R273847

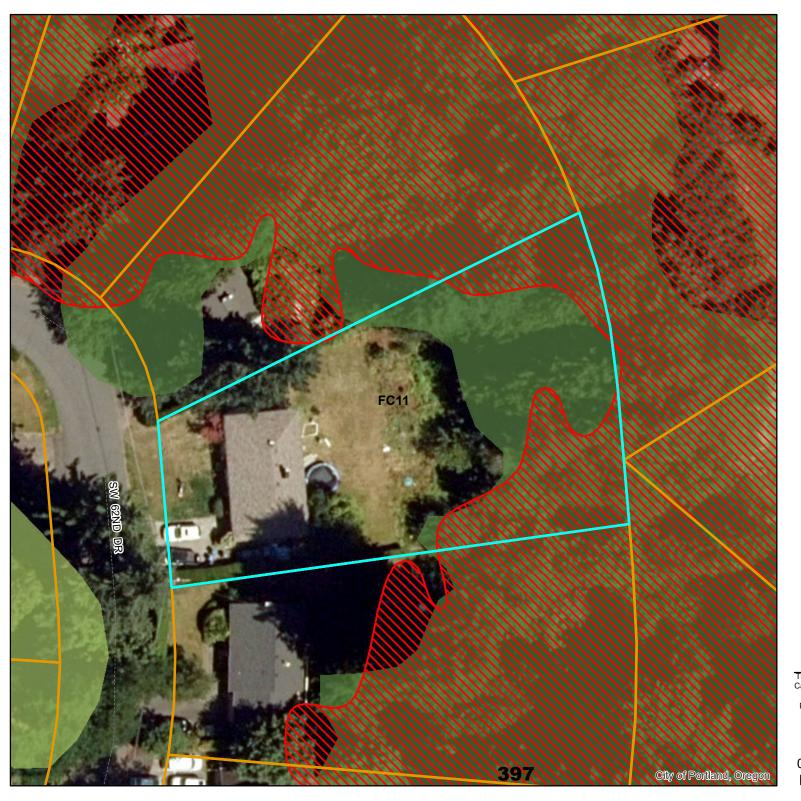
Legend

- Site Visit Tax Lot

 Draft C Zones 4/21/21
- Draft P Zones 4/21/21
- Existing C Zone
- Existing P Zone
- building footprints
 - Taxlots

DRAFT

April 5, 2021





Environmental Overlay Zone Map Correction Project

Vegetation and Slope

9476 SW 62nd Dr

Legend

taxlots

steep slopes (25% or more)

forest

woodland

shrubland

herbaceous

DRAFT

October 30, 2020

The information on the map was derived from digital databases Care was taken in the creation of this map but it is provided "as is". The City of Portland ensures meaningful access to city programs, services, and activities to comply with Civil Rights Title VI and ADA Title II laws and reasonably provides: translation, interpretation, modifications, accommodations, alternative formats, auxiliary aids and services. To request these services, contact 503-823-7700, City TTY 503-823-686, Relay Service: 711.

25 50 Feet









Innovation. Collaboration. Practical Solutions.

City of Portland, Oregon

Environmental Overlay Zone Map Correction Project

Natural Resources - After 9476 SW 62nd Dr R291169

Explanation: Remap forest vegetation to better follow dripline of forest canopy.

Legend

taxlots

forest

woodland

shrubland

herbaceous

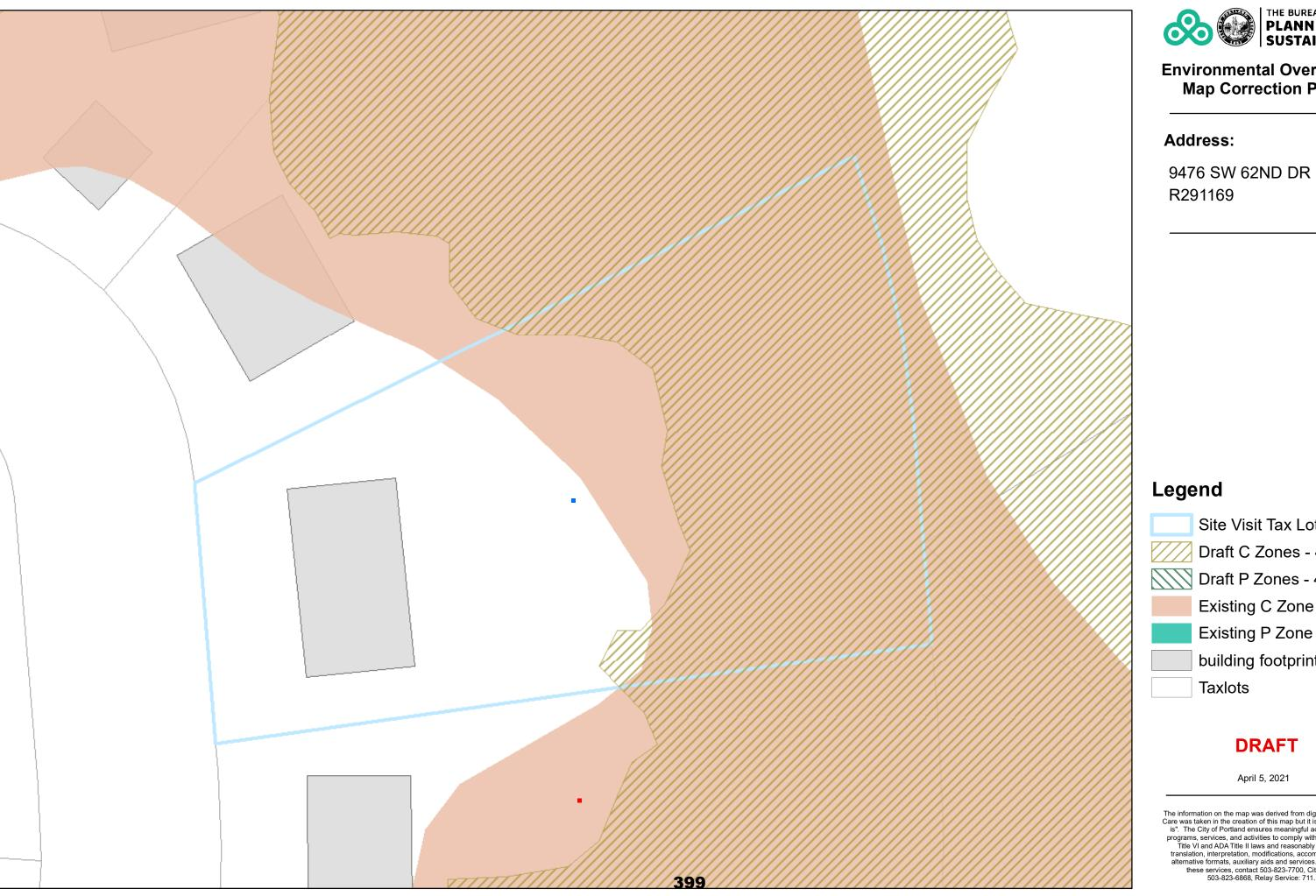
DRAFT

November 3, 2020

The information on the map was derived from digital databases Care was taken in the creation of this map but it is provided "as is". The City of Portland ensures meaningful access to city programs, services, and activities to comply with Civil Rights Title VI and ADA Title II laws and reasonably provides: translation, interpretation, modifications, accommodations, alternative formats, auxiliary aids and services. To request these services, contact 503-823-7700, City TTY 503-823-6868, Relay Service: 711.

25 50 Feet



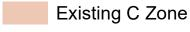


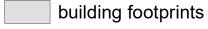
THE BUREAU OF PLANNING & SUSTAINABILITY

Environmental Overlay Zone Map Correction Project

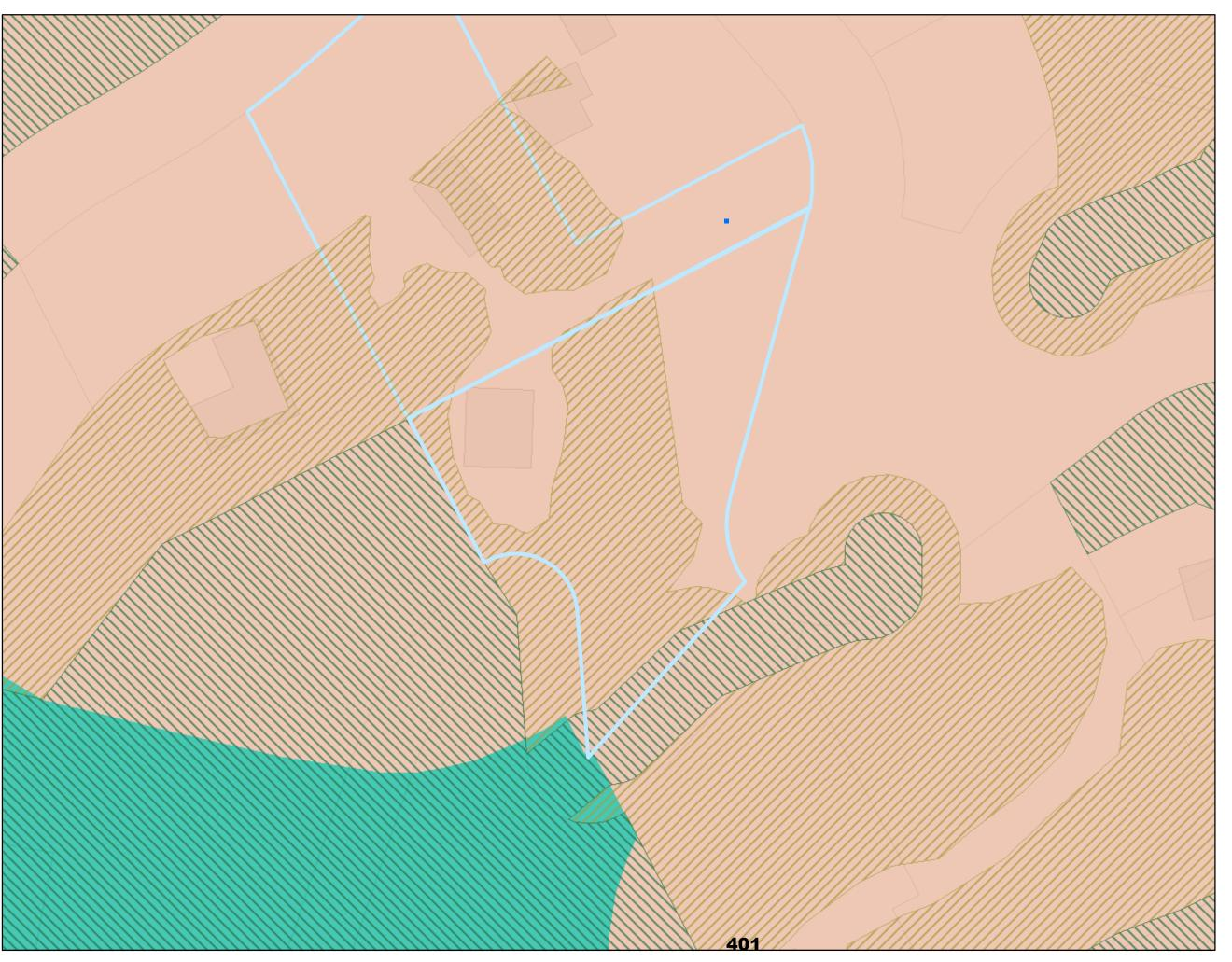
Site Visit Tax Lot
Draft C Zones - 4/21/21

Draft P Zones - 4/21/21











Address:

9729 NW Lilac Ave R169481

Legend

Site Visit Tax Lot	
Draft C Zones	- 4/21/21
Droft D. Zanas	4/04/04

Draft P Zones - 4/21/21

Existing C Zone

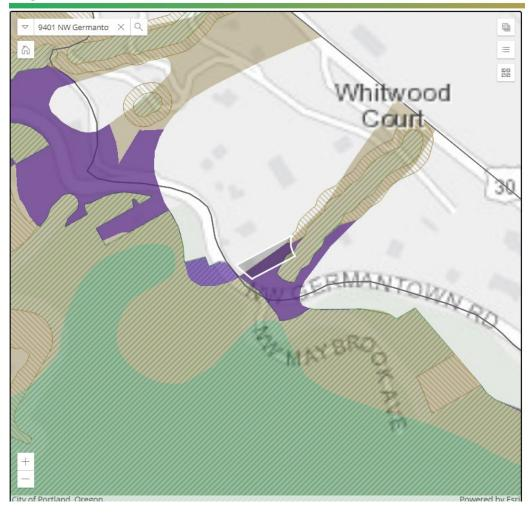
Existing P Zone

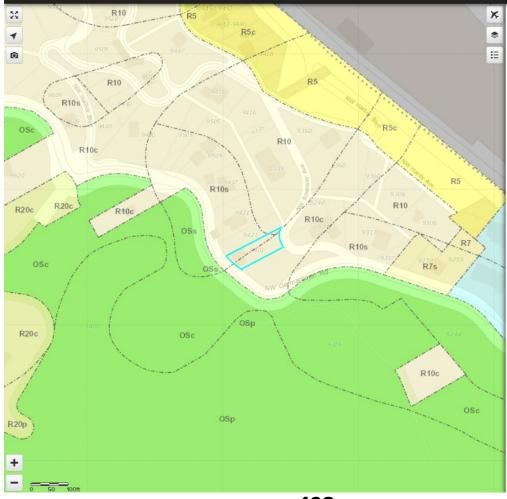
building footprints

Taxlots

DRAFT

April 5, 2021









Address:

9401 NW Germantown R169403

Legend

- Site Visit Tax Lot

 Draft C Zones 4/21/21
- D 6 D 7
- Draft P Zones 4/21/21
- Existing C Zone
- Existing P Zone
- building footprints
- Taxlots

DRAFT

April 5, 2021





Environmental Overlay Zone Map Correction Project

Vegetation and Slope

5118 SW RICHENBERG CT

Legend

taxlots

steep slopes (25% or more)

forest

woodland

shrubland

herbaceous

DRAFT

October 30, 2020

The information on the map was derived from digital databases Care was taken in the creation of this map but it is provided "as is". The City of Portland ensures meaningful access to city programs, services, and activities to comply with Civil Rights Title VI and ADA Title II laws and reasonably provides: translation, interpretation, modifications, accommodations, alternative formats, auxiliary aids and services. To request these services, contact 503-823-7700, City TTY 503-823-6868, Relay Service: 711.

20 40 Feet









Innovation. Collaboration. Practical Solutions.

City of Portland, Oregon

Environmental Overlay Zone Map Correction Project

Natural Resources - After 5118 SW Richenberg R254591

Explanation: Remap forest vegetation to better follow dripline of forest canopy.

Legend

taxlots

forest

woodland

shrubland

herbaceous

DRAFT

November 2, 2020

The information on the map was derived from digital databases Care was taken in the creation of this map but it is provided "as is". The City of Portland ensures meaningful access to city programs, services, and activities to comply with Civil Rights Title VI and ADA Title II laws and reasonably provides: translation, interpretation, modifications, accommodations, alternative formats, auxiliary aids and services. To request these services, contact 503-823-7700, City TTY 503-823-6868, Relay Service: 711.

15 30 Feet







5118 SW RICHENBERG CT R254591

Site Visit lax Lot
/// Draft C Zones - 4/21/21
Draft P Zones - 4/21/21
Existing C Zone
Existing P Zone

DRAFT

April 5, 2021





Environmental Overlay Zone Map Correction Project

Vegetation and Slope

5901 SW Huddleston St

Legend

taxlots

steep slopes (25% or more)

forest

woodland

shrubland

Siliabiana

herbaceous

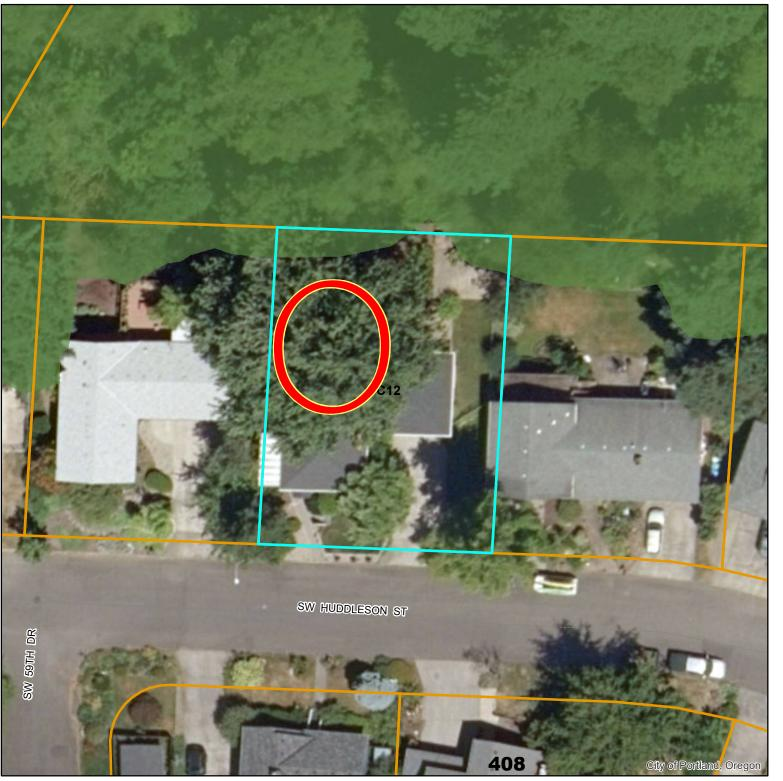
DRAFT

October 30, 2020

The information on the map was derived from digital databases Care was taken in the creation of this map but it is provided "as is". The City of Portland ensures meaningful access to city programs, services, and activities to comply with Civil Rights Title VI and ADA Title II laws and reasonably provides: translation, interpretation, modifications, accommodations, alternative formats, auxiliary aids and services. To request these services, contact 503-823-7700, City TTY 503-823-6868, Relay Service: 711.

20 40 Feet









Innovation. Collaboration. Practical Solutions.

City of Portland, Oregon

Environmental Overlay Zone Map Correction Project

Natural Resources - After 5901 SW Huddleson R273848

Explanation: Remap forest vegetation to exclude maple tree that is not contiguous to larger forest patch.

Legend

taxlots

forest

woodland

shrubland

herbaceous

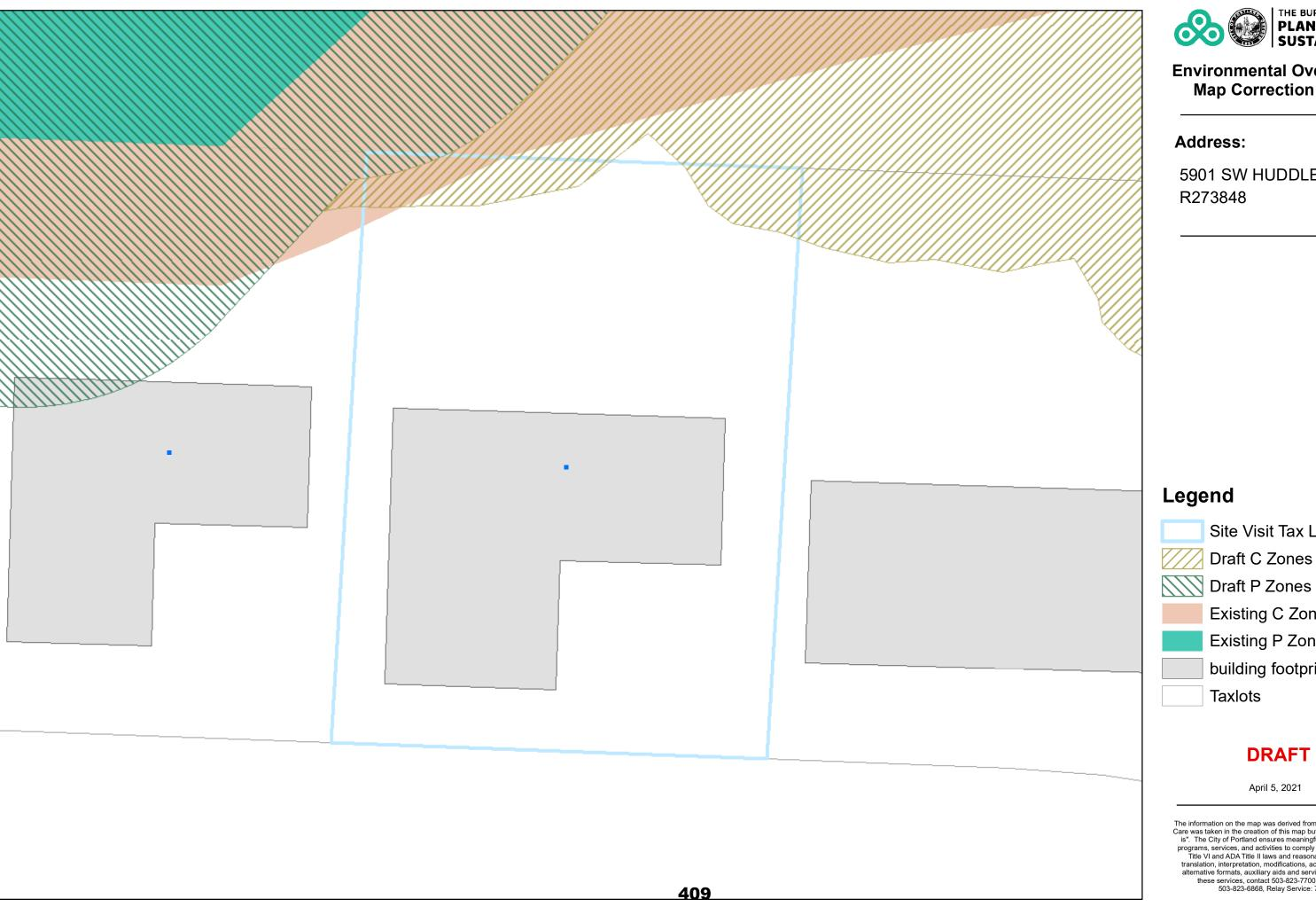
DRAFT

November 2, 2020

The information on the map was derived from digital databases Care was taken in the creation of this map but it is provided "as is". The City of Portland ensures meaningful access to city programs, services, and activities to comply with Civil Rights Title VI and ADA Title II laws and reasonably provides: translation, interpretation, modifications, accommodations, alternative formats, auxiliary aids and services. To request these services, contact 503-823-7700, City TTY 503-823-6868, Relay Service: 711.

20 40 Feet







5901 SW HUDDLESON ST

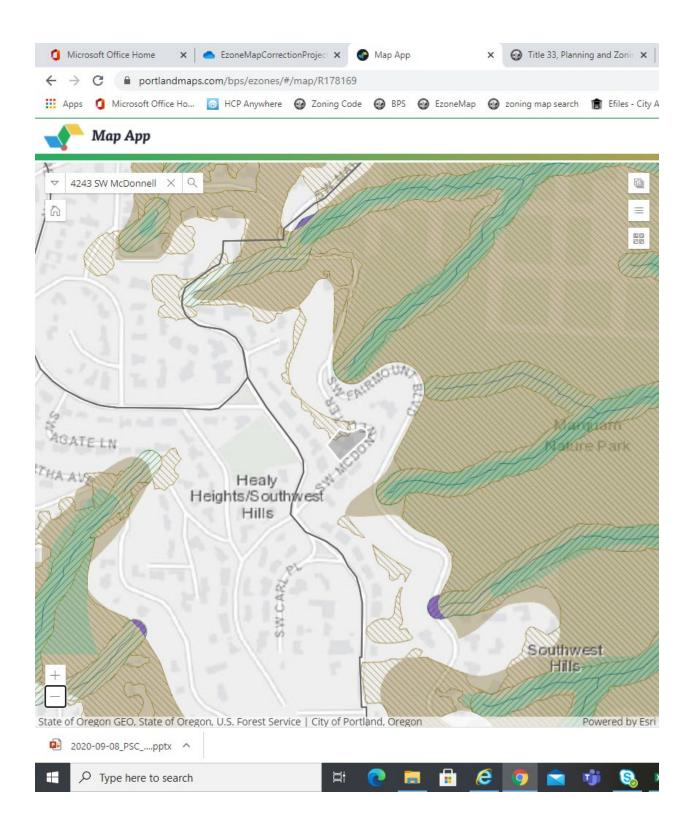
Site Visit Tax Lot Draft C Zones - 4/21/21

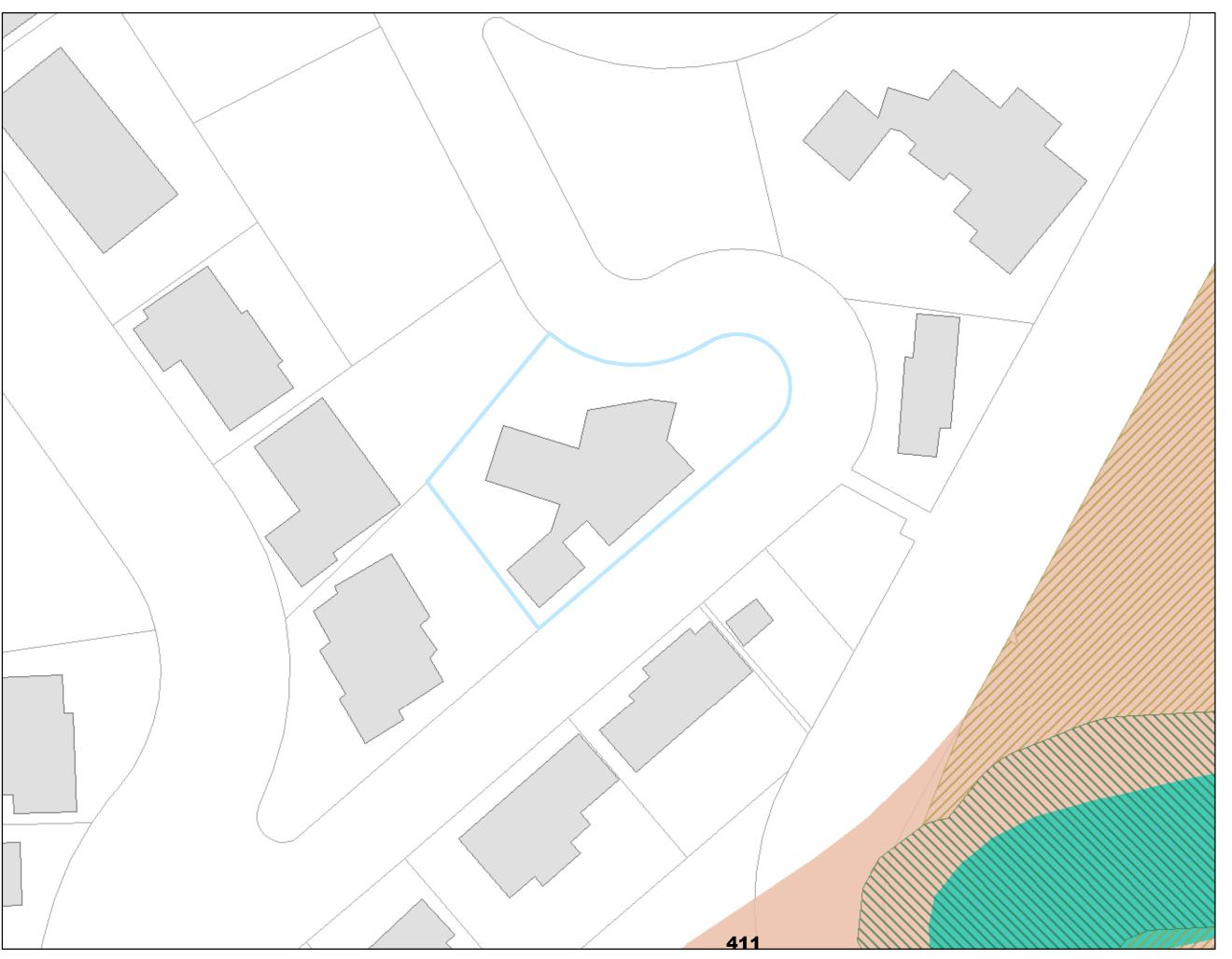
Draft P Zones - 4/21/21

Existing C Zone

Existing P Zone

building footprints







Address:

4243 SW Mcdonnell Ter R178169

Legend

Site Visit Tax Lot

Draft C Zones - 4/21/21

Draft P Zones - 4/21/21

Existing C Zone

Existing P Zone

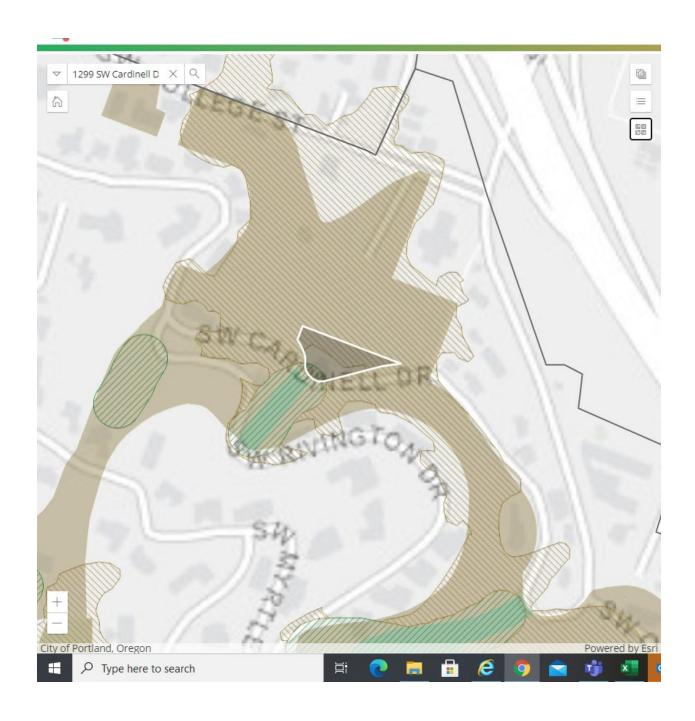
Existing P Zor

building footprints

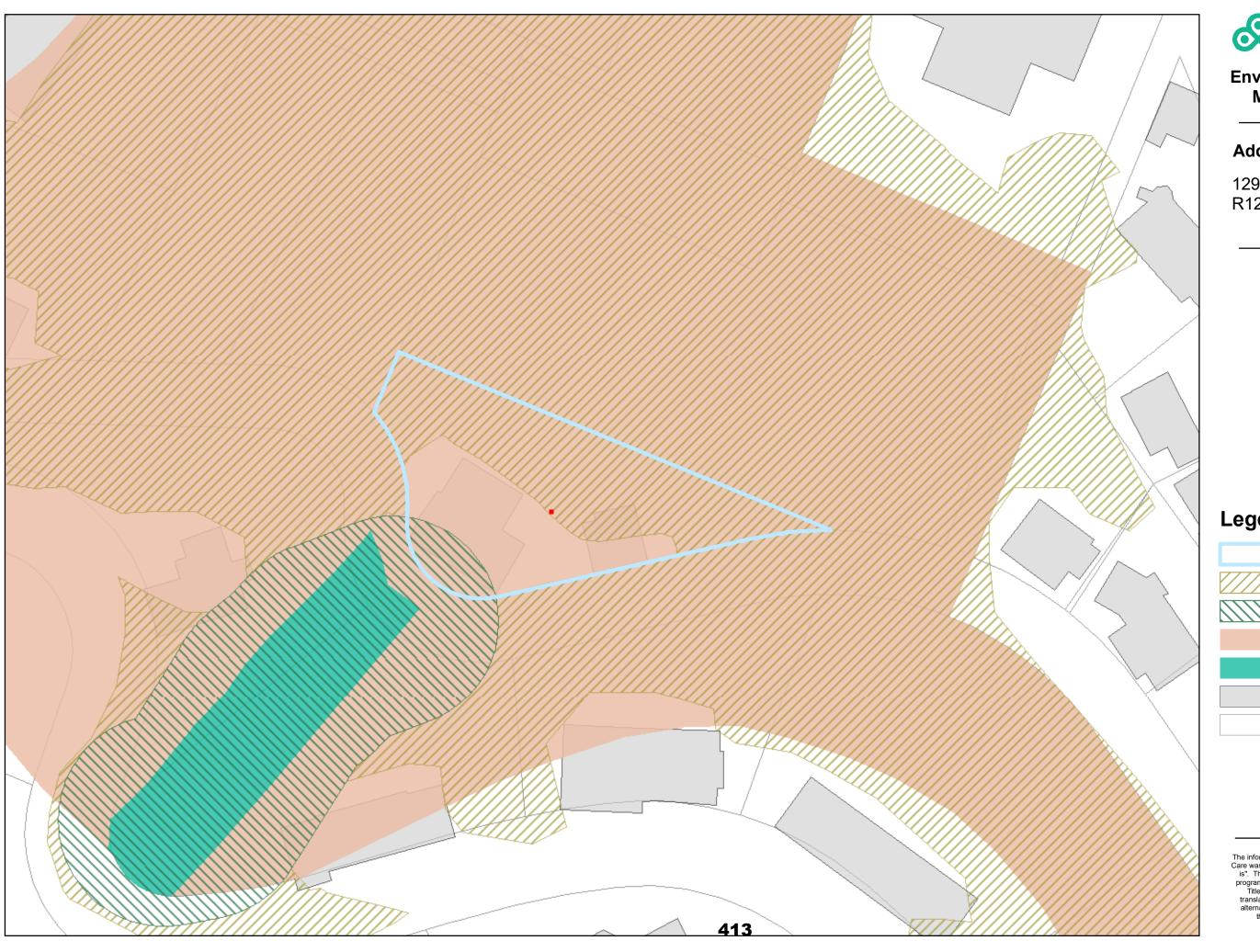
Taxlots

DRAFT

April 5, 2021



No change. Retain the 'c' because of tree removal violation.





Address:

1299 SW Cardinell Dr R127367

Legend

Site Visit Tax Lot

Draft C Zones - 4/21/21

Draft P Zones - 4/21/21

Existing C Zone

Existing P Zone

building footprints

Taxlots

DRAFT

April 5, 2021







Innovation. Collaboration. Practical Solutions.

City of Portland, Oregon

Environmental Overlay Zone Map Correction Project

Natural Resources - Before 3808 SW Mt Adams Dr (R141521)

Explanation: Remove the steep slope designation from the area of dark blue hatching

Legend

site

taxlots

piped stream segment

open stream channel

forest

woodland

shrubland

herbaceous

DRAFT

October 20, 2020

The information on the map was derived from digital databases Care was taken in the creation of this map but it is provided "as is". The City of Portland ensures meaningful access to city programs, services, and activities to comply with Civil Rights Title VI and ADA Title II laws and reasonably provides: translation, interpretation, modifications, accommodations, alternative formats, auxiliary aids and services. To request these services, contact 503-823-7700, City TTY 503-823-6868, Relay Service: 711.

75

150 Feet







Innovation. Collaboration. Practical Solutions.

City of Portland, Oregon

Environmental Overlay Zone Map Correction Project

Natural Resources - After 3808 SW Mt Adams Dr (R141521)

Explanation: Remapped forest vegetation to better follow tree canopy; reclassified lower patch to woodland

Legend

taxlots

piped stream segment

open stream channel

forest

woodland

shrubland

herbaceous

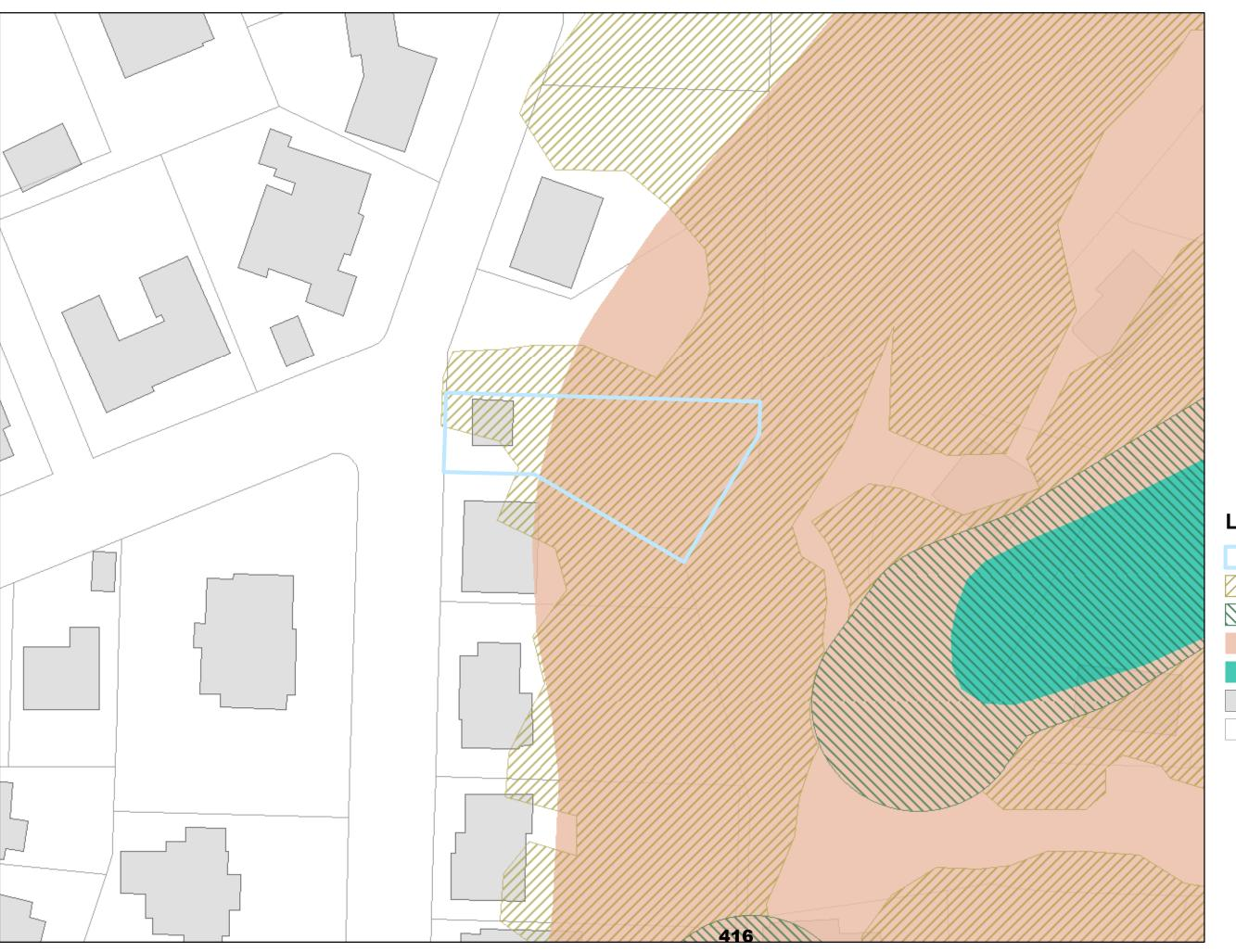
DRAFT

October 20, 2020

The information on the map was derived from digital databases Care was taken in the creation of this map but it is provided "as is". The City of Portland ensures meaningful access to city programs, services, and activities to comply with Civil Rights Title VI and ADA Title II laws and reasonably provides: translation, interpretation, modifications, accommodations, alternative formats, auxiliary aids and services. To request these services, contact 503-823-7700, City TTY 503-823-6868, Relay Service: 711.

> 87.5 175 Feet







Address:

3808 SW Mt Adams Dr R141521

Legend

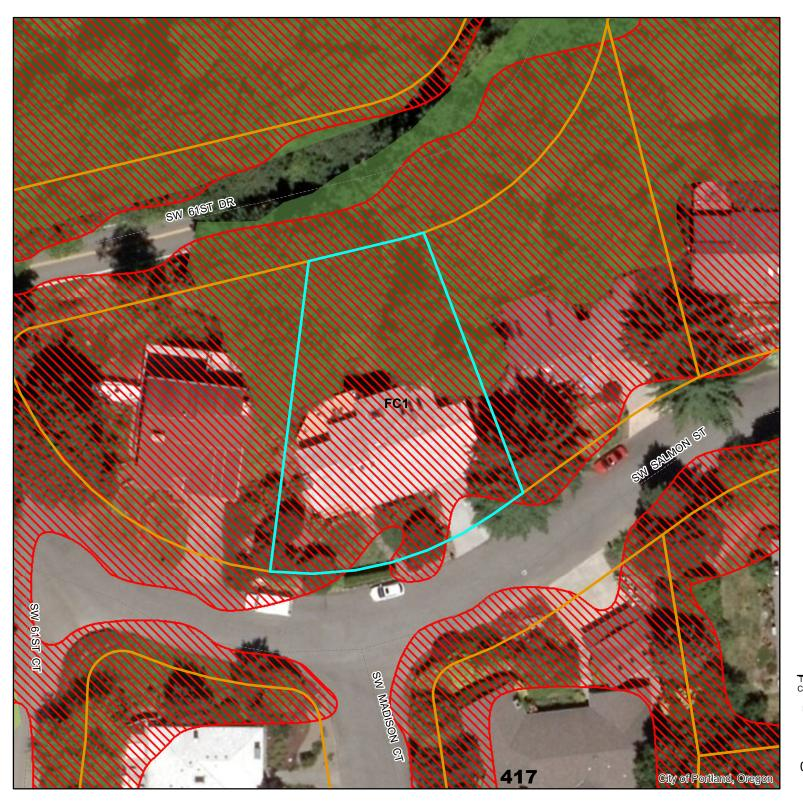
- Site Visit Tax Lot

 Draft C Zones 4/21/21

 Draft D Zones 4/21/21
- Draft P Zones 4/21/21
- Existing C Zone
- Existing P Zone
- building footprints
 - Taxlots

DRAFT

April 5, 2021





Environmental Overlay Zone Map Correction Project

Vegetation and Slope

6129 SW SALMON ST

Legend

taxlots

steep slopes (25% or more)

forest

woodland

shrubland

herbaceous


DRAFT

October 23, 2020

The information on the map was derived from digital databases Care was taken in the creation of this map but it is provided "as is". The City of Portland ensures meaningful access to city programs, services, and activities to comply with Civil Rights Title VI and ADA Title II laws and reasonably provides: translation, interpretation, modifications, accommodations, alternative formats, auxiliary aids and services. To request these services, contact 503-823-7700, City TTY 503-823-6868, Relay Service: 711.

25 50 Feet









Innovation. Collaboration. Practical Solutions.

City of Portland, Oregon

Environmental Overlay Zone Map Correction Project

Natural Resources - After 6129 SW Salmon St R282578

Explanation: Remap forest vegetation to exclude grove of trees that is disconnected from forest patch. Convert area of forest vegetation that is south and west of SW 61st Dr from protection to conservation zone.

Legend

taxlots

forest

woodland

shrubland

herbaceous

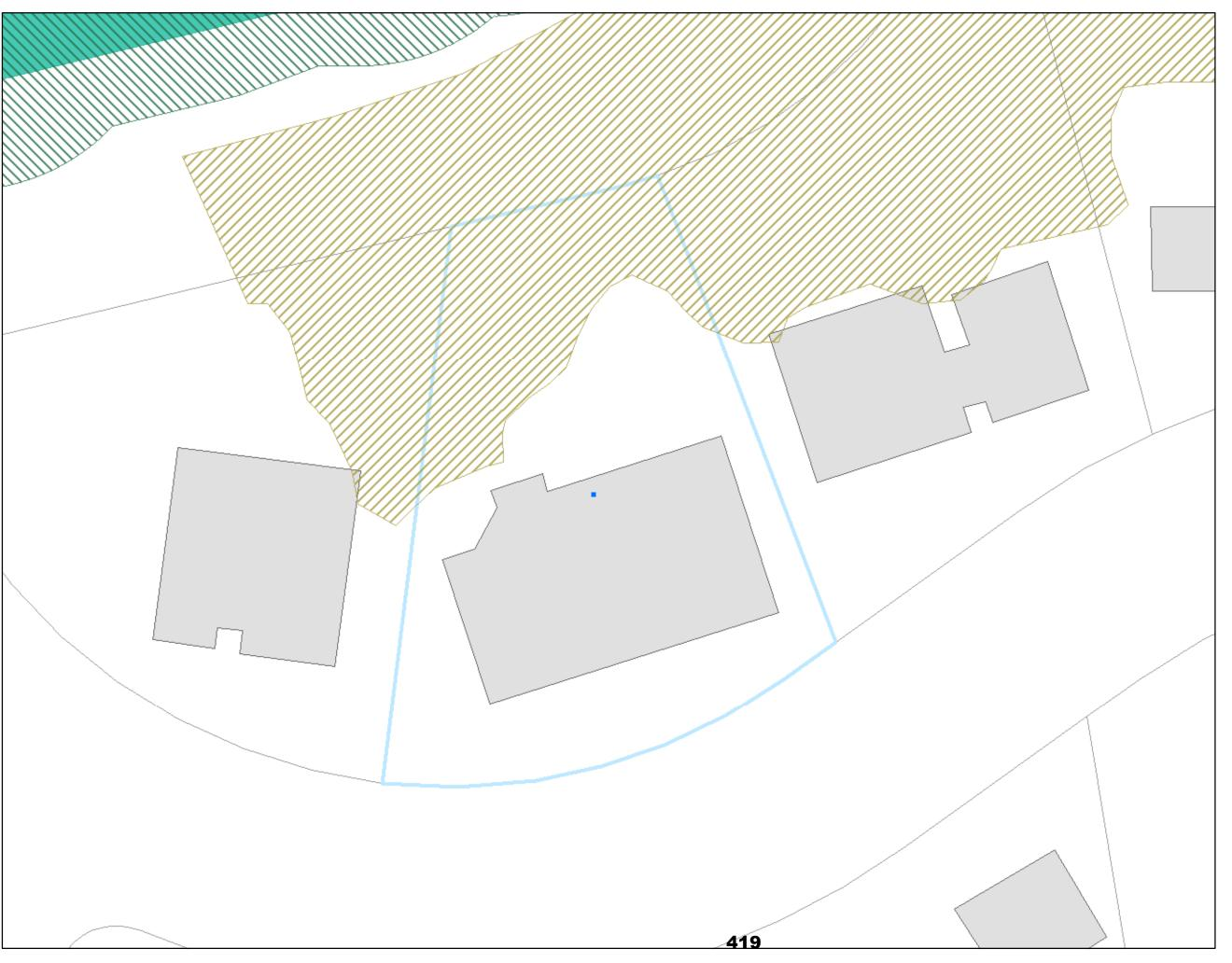
DRAFT

October 29, 2020

The information on the map was derived from digital databases Care was taken in the creation of this map but it is provided "as is". The City of Portland ensures meaningful access to city programs, services, and activities to comply with Civil Rights Title VI and ADA Title II laws and reasonably provides: translation, interpretation, modifications, accommodations, alternative formats, auxiliary aids and services. To request these services, contact 503-823-7700, City TTY 503-823-6868, Relay Service: 711.

20 40 Feet







Address:

6129 SW SALMON ST R282578

Legend

Site Visit Tax Lot

Draft C Zones - 4/21/21

Draft P Zones - 4/21/21

Existing C Zone

Existing P Zone

building footprints

Taxlots

DRAFT

April 5, 2021