



**Natural Resources** 

430 NE Lloyd Blvd R150158

## Legend

taxlots

---- piped stream segment

open stream channel

Wetlands

building footprints

forest

woodland

Woodidiid

shrubland

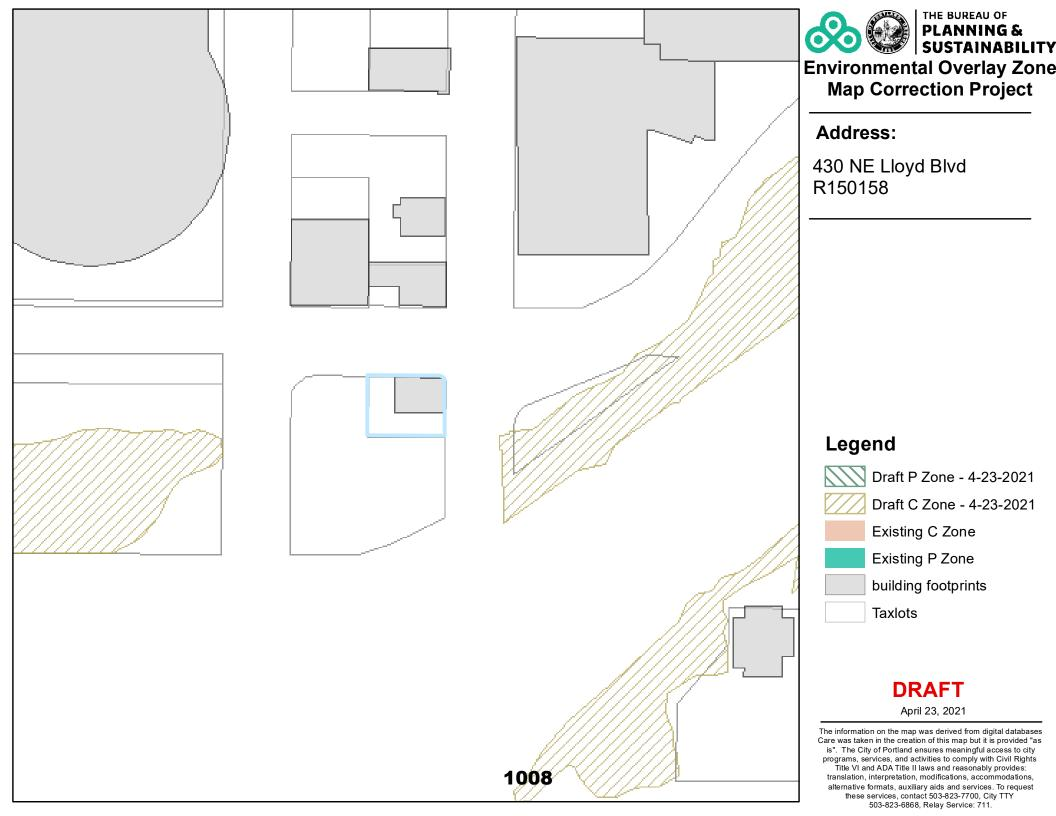
herbaceous

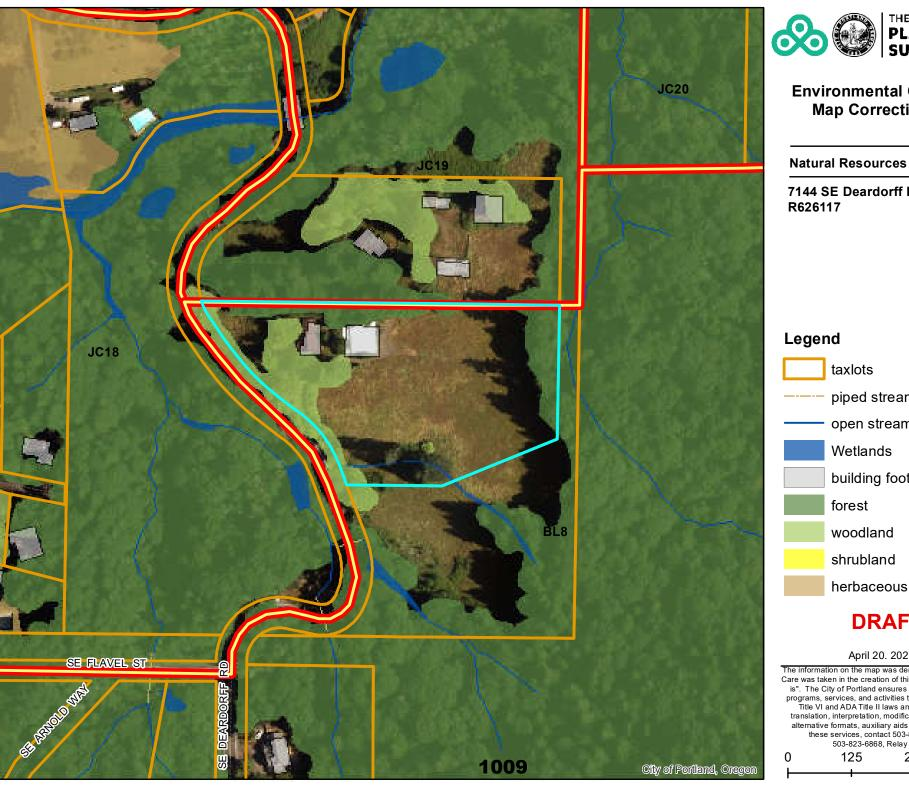
## **DRAFT**

April 20. 2021

The information on the map was derived from digital databases Care was taken in the creation of this map but it is provided "as is". The City of Portland ensures meaningful access to city programs, services, and activities to comply with Civil Rights Title VI and ADA Title II laws and reasonably provides: translation, interpretation, modifications, accommodations, alternative formats, auxiliary aids and services. To request these services, contact 503-823-7700, City TTY 503-823-6868, Relay Service: 711.

75 150 Feet







7144 SE Deardorff Rd

piped stream segment

open stream channel

Wetlands

building footprints

woodland

shrubland

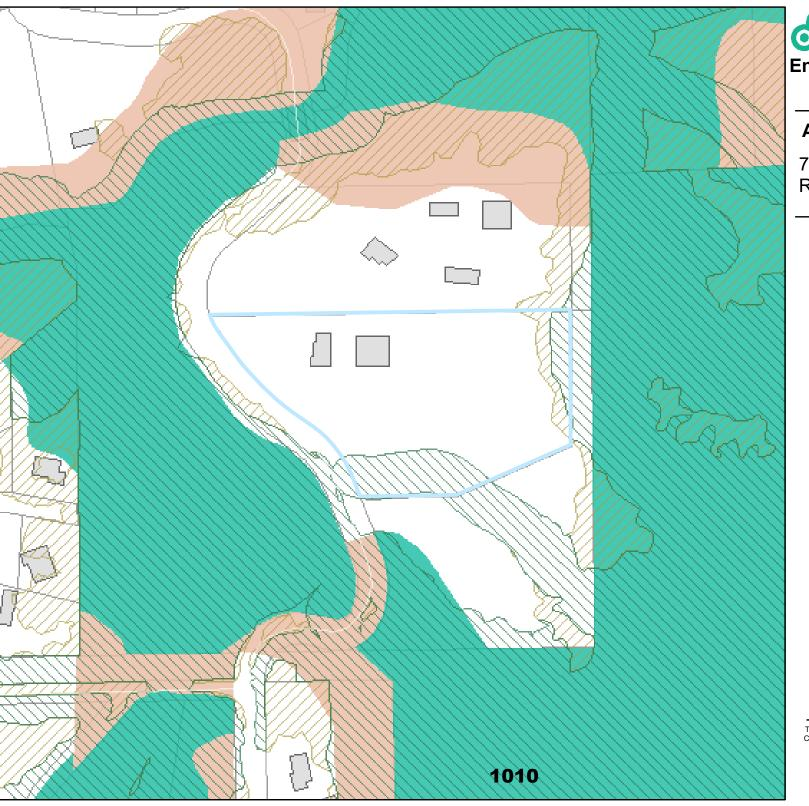
herbaceous

### **DRAFT**

April 20. 2021

The information on the map was derived from digital databases Care was taken in the creation of this map but it is provided "as is". The City of Portland ensures meaningful access to city programs, services, and activities to comply with Civil Rights Title VI and ADA Title II laws and reasonably provides: translation, interpretation, modifications, accommodations, alternative formats, auxiliary aids and services. To request these services, contact 503-823-7700, City TTY 503-823-6868, Relay Service: 711.

250 Fee





7144 SE Deardorff Rd R626117

## Legend

Draft P Zone - 4-23-2021

Draft C Zone - 4-23-2021

Existing C Zone

Existing P Zone

building footprints

Taxlots

## **DRAFT**

April 23, 2021





**Natural Resources** 

7630 SE Arnold Way R336917

## Legend

taxlots

---- piped stream segment

open stream channel

Wetlands

building footprints

forest

woodland

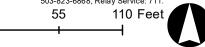
. . . . .

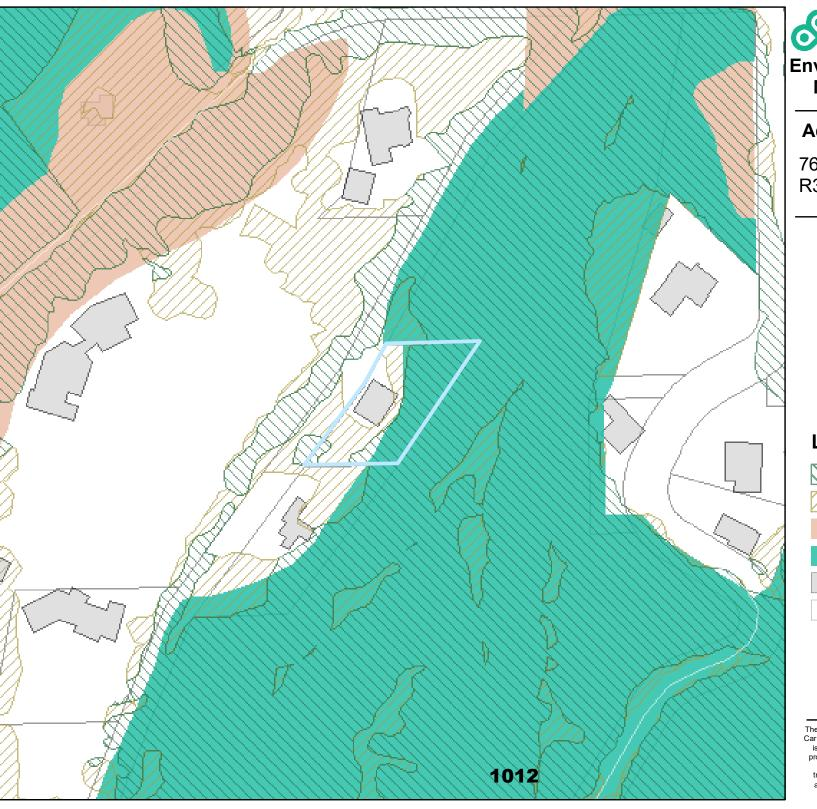
shrubland

herbaceous

## **DRAFT**

April 20. 2021







7630 SE Arnold Way R336917

## Legend

Draft P Zone - 4-23-2021

Draft C Zone - 4-23-2021

Existing C Zone

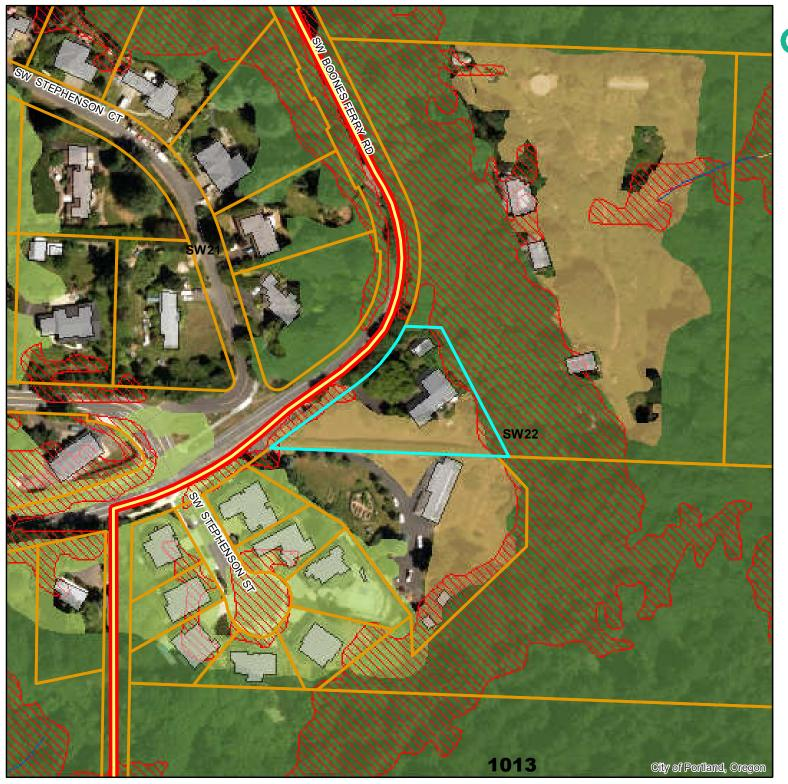
Existing P Zone

building footprints

Taxlots

## **DRAFT**

April 23, 2021





**Natural Resources** 

11744 SW Boones Ferry R331583

### Legend

taxlots

---- piped stream segment

open stream channel

Wetlands

building footprints

steep slopes (25% or more)

forest

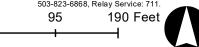
woodland

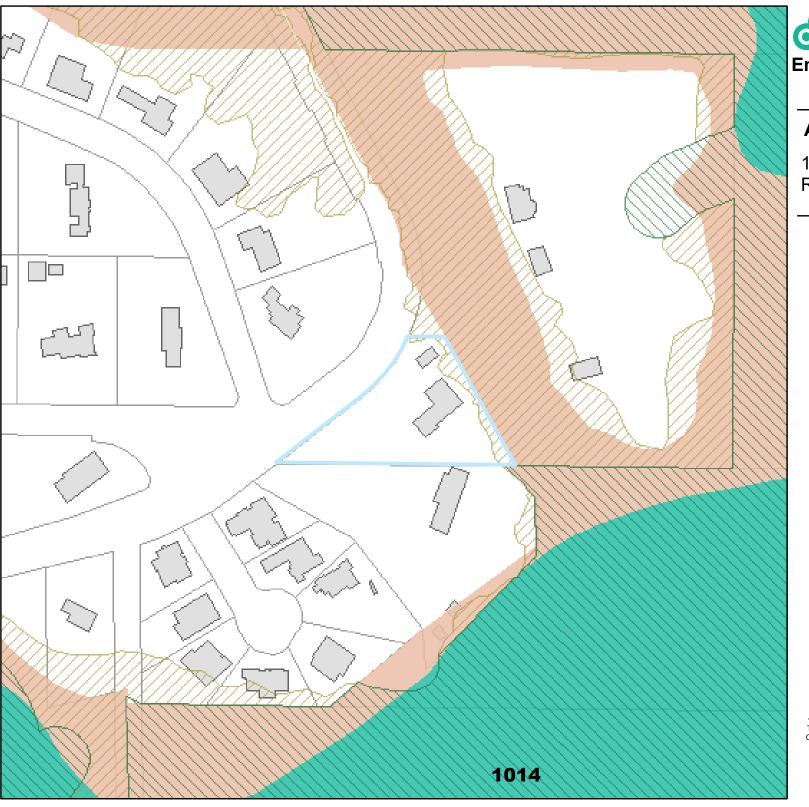
shrubland

herbaceous

### **DRAFT**

April 20. 2021







11744 SW Boones Ferry R331583

## Legend

Draft P Zone - 4-23-2021

Draft C Zone - 4-23-2021

Existing C Zone

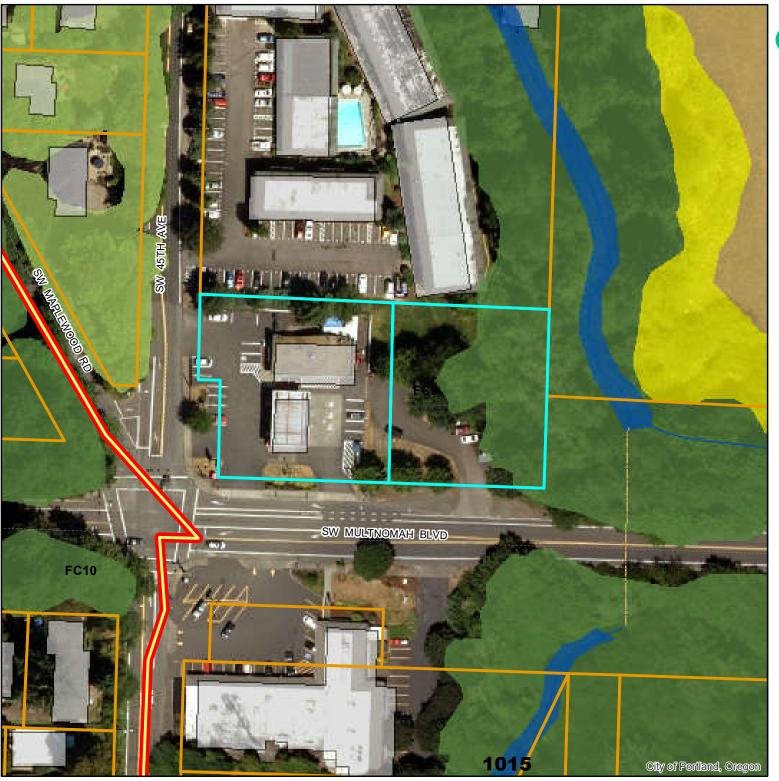
Existing P Zone

building footprints

Taxlots

## **DRAFT**

April 23, 2021





**Natural Resources** 

4419 SW Multnomah R330062 R329809

### Legend

taxlots

---- piped stream segment

open stream channel

Wetlands

building footprints

forest

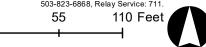
woodland

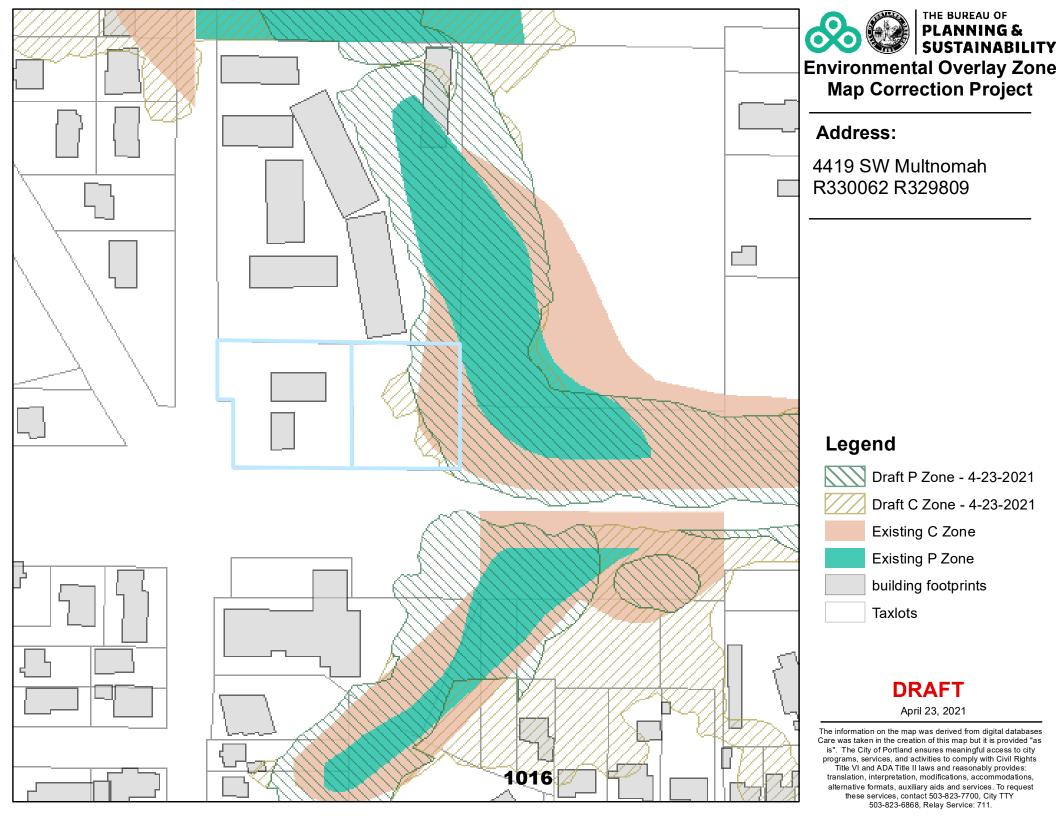
shrubland

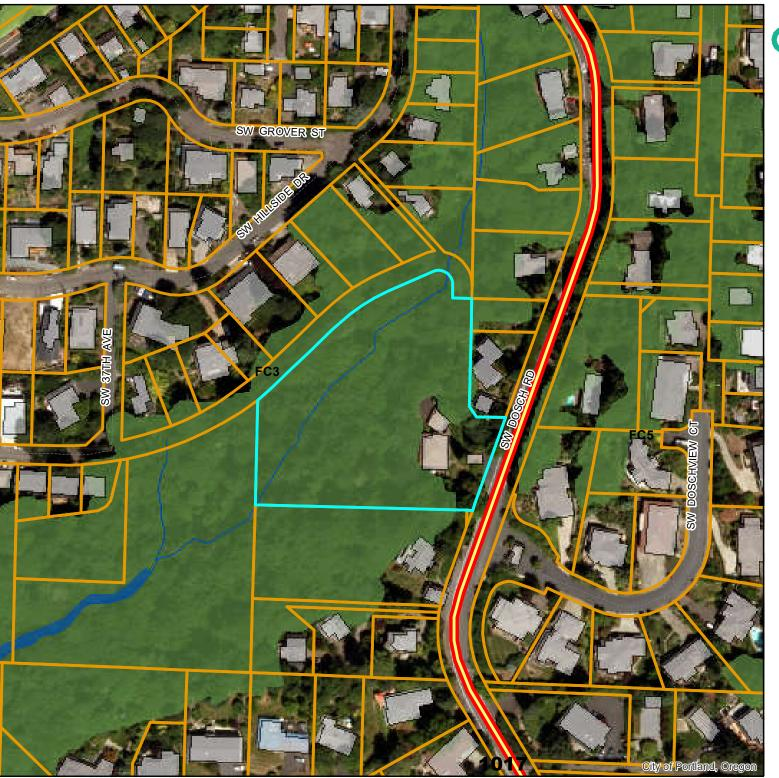
herbaceous

## **DRAFT**

April 20. 2021









**Natural Resources** 

3327 SW Dosch Rd R291295

## Legend

taxlots

---- piped stream segment

open stream channel

Wetlands

building footprints

forest

woodland

shrubland

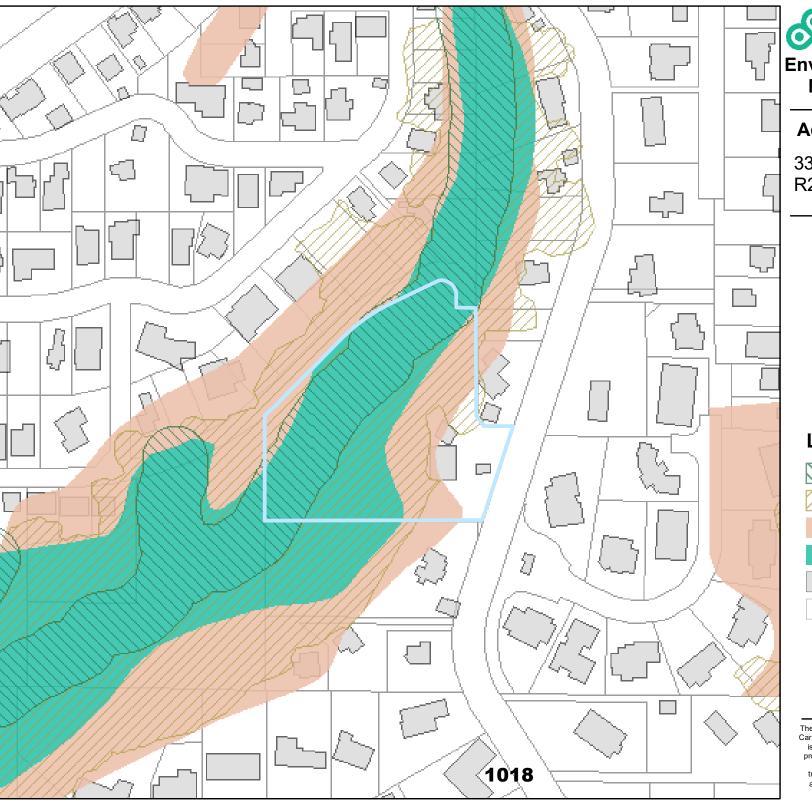
herbaceous

## **DRAFT**

April 20. 2021

The information on the map was derived from digital databases Care was taken in the creation of this map but it is provided "as is". The City of Portland ensures meaningful access to city programs, services, and activities to comply with Civil Rights Title VI and ADA Title II laws and reasonably provides: translation, interpretation, modifications, accommodations, alternative formats, auxiliary aids and services. To request these services, contact 503-823-7700, City TTY 503-823-6868, Relay Service: 711.

100 200 Feet





3327 SW Dosch Rd R291295

## Legend

Draft P Zone - 4-23-2021

Draft C Zone - 4-23-2021

Existing C Zone

Existing P Zone

building footprints

Taxlots

## **DRAFT**

April 23, 2021





**Natural Resources** 

1870 S Military Rd R100297

### Legend

taxlots

---- piped stream segment

open stream channel

Wetlands

building footprints

forest

woodland

shrubland

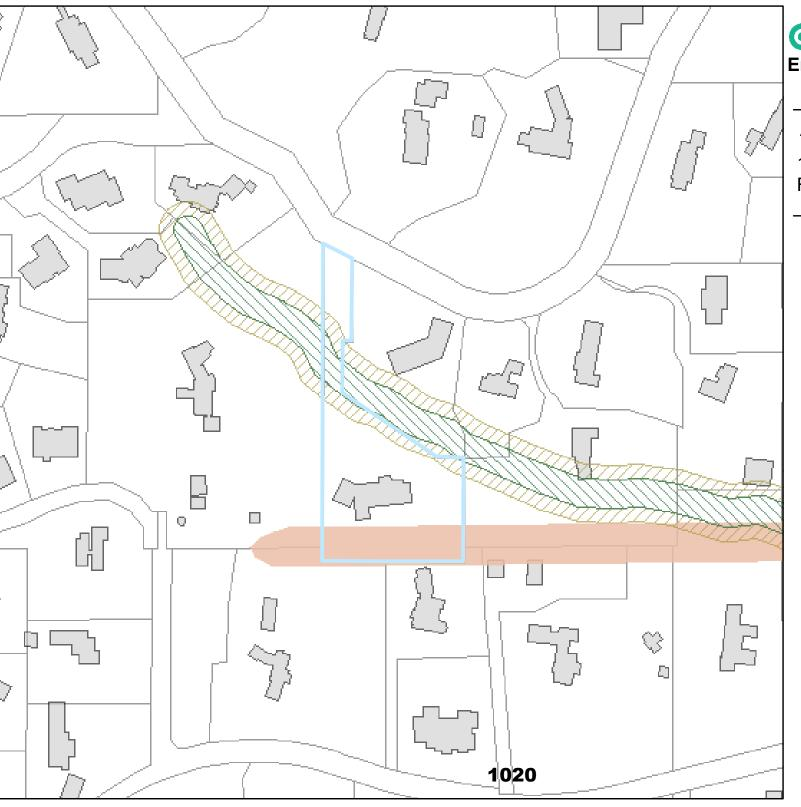
herbaceous

## **DRAFT**

April 20. 2021

The information on the map was derived from digital databases Care was taken in the creation of this map but it is provided "as is". The City of Portland ensures meaningful access to city programs, services, and activities to comply with Civil Rights Title VI and ADA Title II laws and reasonably provides: translation, interpretation, modifications, accommodations, alternative formats, auxiliary aids and services. To request these services, contact 503-823-7700, City TTY 503-823-6868, Relay Service: 711.

80 160 Feet





1872 S Military Rd R100297

## Legend

Draft P Zone - 4-23-2021

Draft C Zone - 4-23-2021

Existing C Zone

Existing P Zone

building footprints

Taxlots

## **DRAFT**

April 23, 2021





#### **Natural Resources**

11357 S Riverwood R578882 R631451 R257958

### Legend

taxlots

---- piped stream segment

open stream channel

Wetlands

building footprints

forest

woodland

. . . . .

shrubland

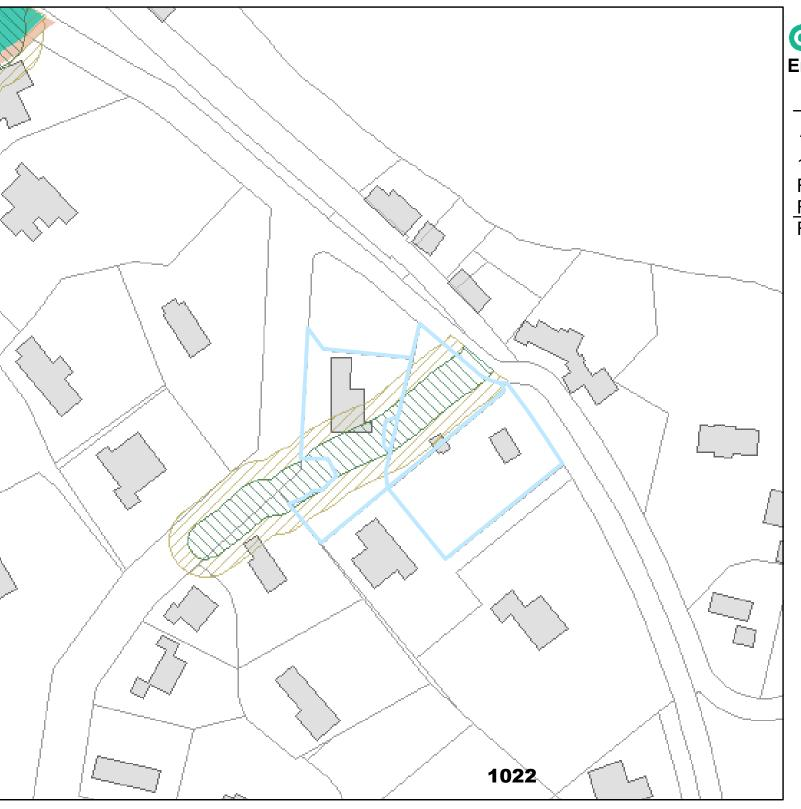
herbaceous

## **DRAFT**

#### April 20. 2021

The information on the map was derived from digital databases Care was taken in the creation of this map but it is provided "as is". The City of Portland ensures meaningful access to city programs, services, and activities to comply with Civil Rights Title VI and ADA Title II laws and reasonably provides: translation, interpretation, modifications, accommodations, alternative formats, auxiliary aids and services. To request these services, contact 503-823-7700, City TTY 503-823-6868, Relay Service: 711.

65 130 Feet





11357 S Riverwood R578882 R631451

R257958

## Legend

Draft P Zone - 4-23-2021

Draft C Zone - 4-23-2021

Existing C Zone

Existing P Zone

building footprints

Taxlots

### **DRAFT**

April 23, 2021





**Natural Resources** 

11627 S Summerville R240323

## Legend

taxlots

--- piped stream segment

open stream channel

Wetlands

building footprints

forest

woodland

shrubland

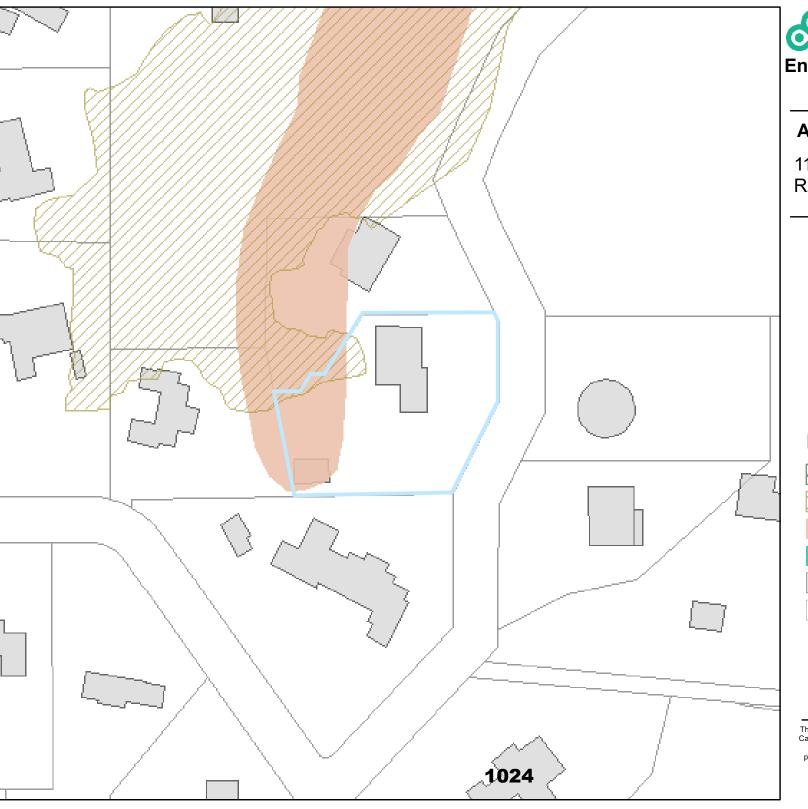
herbaceous

## **DRAFT**

April 20. 2021

The information on the map was derived from digital databases Care was taken in the creation of this map but it is provided "as is". The City of Portland ensures meaningful access to city programs, services, and activities to comply with Civil Rights Title VI and ADA Title II laws and reasonably provides: translation, interpretation, modifications, accommodations, alternative formats, auxiliary aids and services. To request these services, contact 503-823-7700, City TTY 503-823-6868, Relay Service: 711.

87.5 175 Feet





11627 S Summerville R240323

## Legend

Draft P Zone - 4-23-2021

Draft C Zone - 4-23-2021

Existing C Zone

Existing P Zone

building footprints

Taxlots

### **DRAFT**

April 23, 2021





**Natural Resources** 

SE Tenino St R667700

#### Legend

taxlots

---- piped stream segment

open stream channel

Wetlands

building footprints

forest

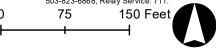
woodland

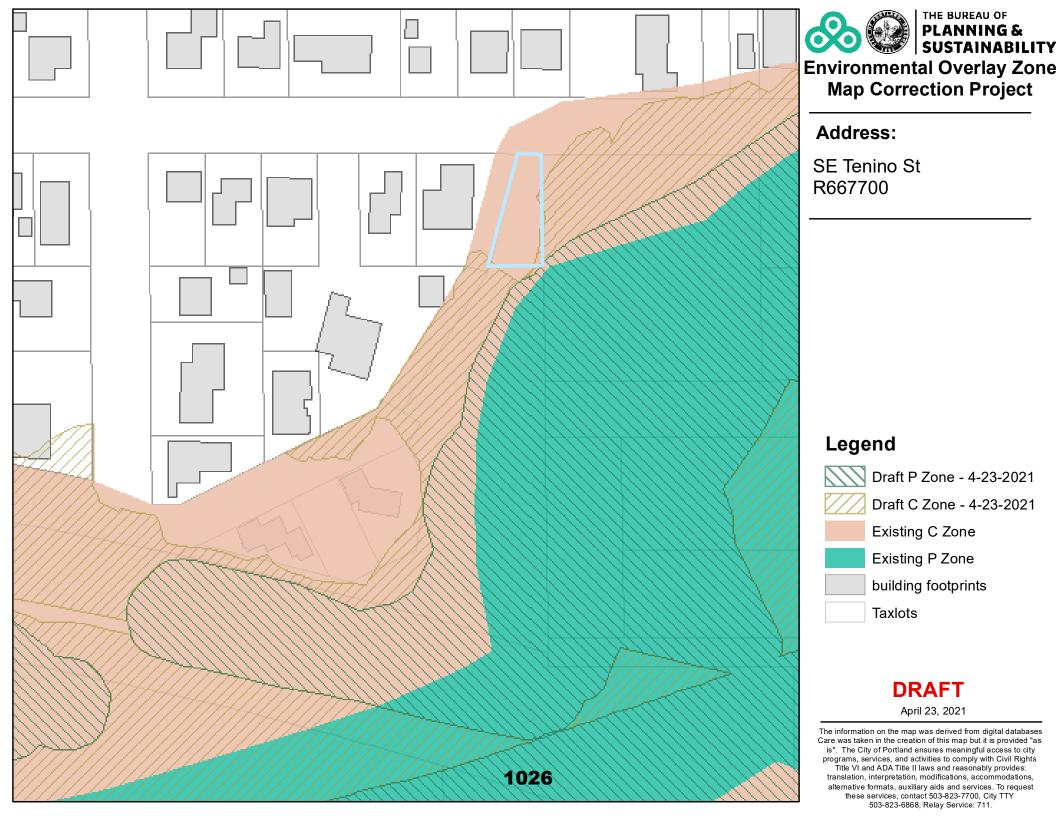
shrubland

herbaceous

## **DRAFT**

April 20. 2021









**Natural Resources** 

6326 NW Manor Dr R263087

### Legend

taxlots

---- piped stream segment

open stream channel

Wetlands

building footprints

forest


woodland

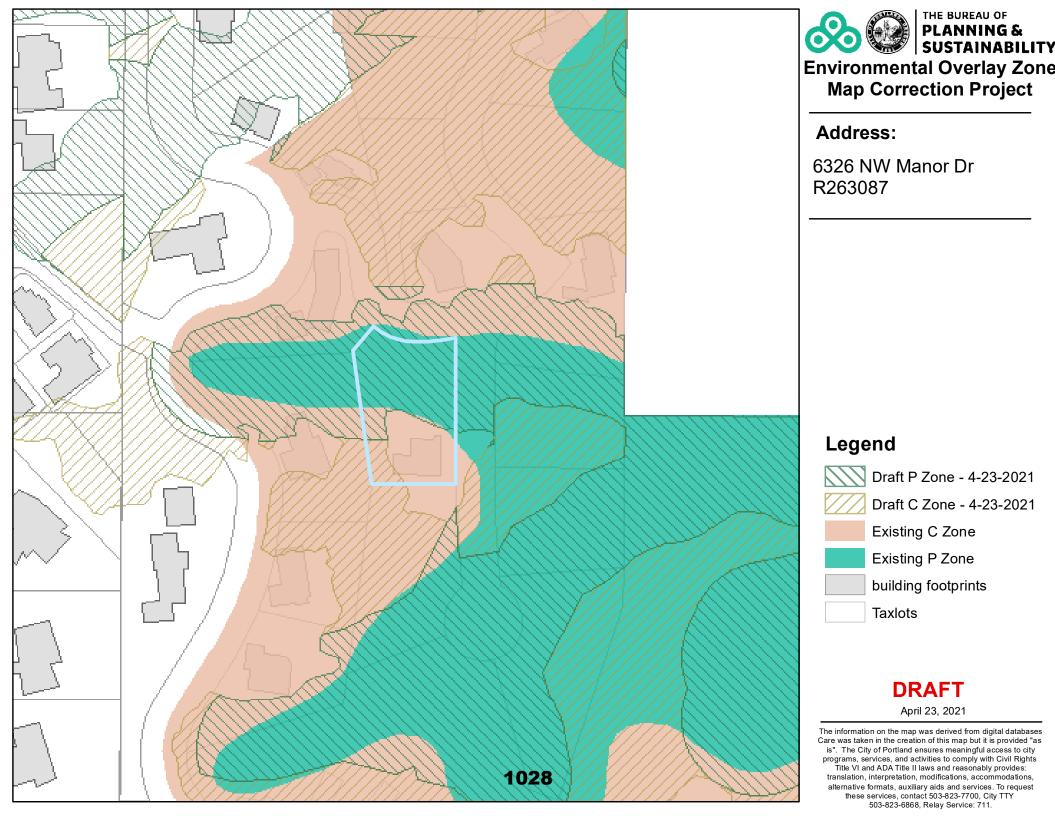
shrubland

herbaceous

## **DRAFT**

April 20. 2021









**Natural Resources** 

2720 SW Scholls Ferry R327301

## Legend

taxlots

---- piped stream segment

open stream channel

Wetlands

building footprints

forest

woodland

Woodiand

shrubland

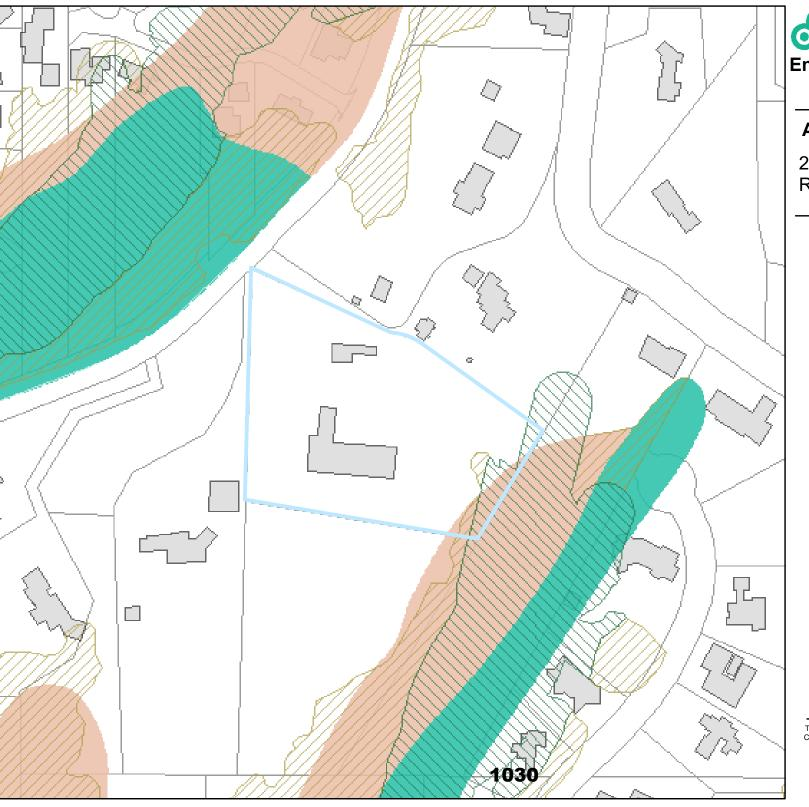
herbaceous

## **DRAFT**

April 20. 2021

The information on the map was derived from digital databases Care was taken in the creation of this map but it is provided "as is". The City of Portland ensures meaningful access to city programs, services, and activities to comply with Civil Rights Title VI and ADA Title II laws and reasonably provides: translation, interpretation, modifications, accommodations, alternative formats, auxiliary aids and services. To request these services, contact 503-823-7700, City TTY 503-823-6868, Relay Service: 711.

110 220 Feet





2720 SW Scholls Ferry R327301

## Legend

Draft P Zone - 4-23-2021

Draft C Zone - 4-23-2021

Existing C Zone

Existing P Zone

building footprints

Taxlots

## **DRAFT**

April 23, 2021





**Natural Resources** 

8030 NW Skyline Blvd R306449

### Legend

taxlots

--- piped stream segment

open stream channel

Wetlands

building footprints

forest

woodland

. . . . .

shrubland

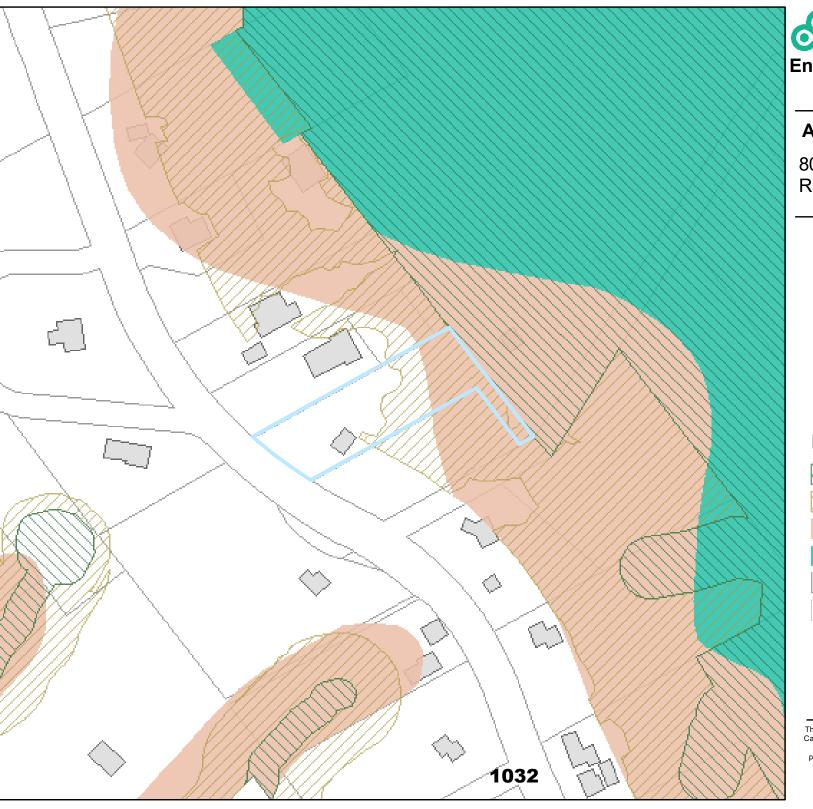
herbaceous

## **DRAFT**

April 20. 2021

The information on the map was derived from digital databases Care was taken in the creation of this map but it is provided "as is". The City of Portland ensures meaningful access to city programs, services, and activities to comply with Civil Rights Title VI and ADA Title II laws and reasonably provides: translation, interpretation, modifications, accommodations, alternative formats, auxiliary aids and services. To request these services, contact 503-823-7700, City TTY 503-823-6868, Relay Service: 711.

105 210 Feet





8030 NW Skyline Blvd R306449

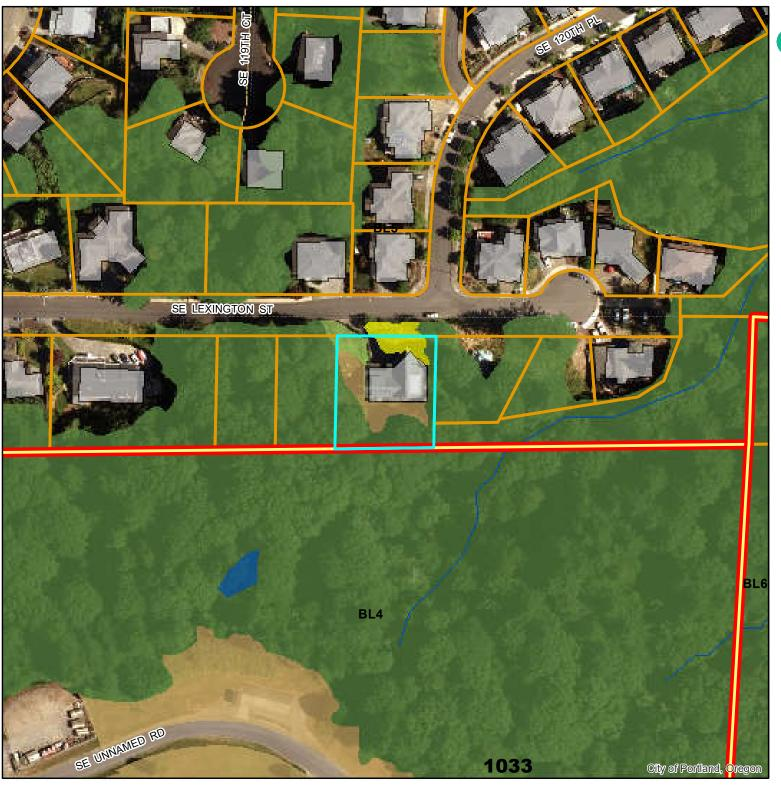
## Legend

- Draft P Zone 4-23-2021

  Draft C Zone 4-23-2021
- Existing C Zone
- Existing P Zone
- building footprints
- Taxlots

### **DRAFT**

April 23, 2021





**Natural Resources** 

11942 SE Lexington R336828

### Legend

taxlots

---- piped stream segment

open stream channel

Wetlands

building footprints

forest

woodland

. . . . . .

shrubland

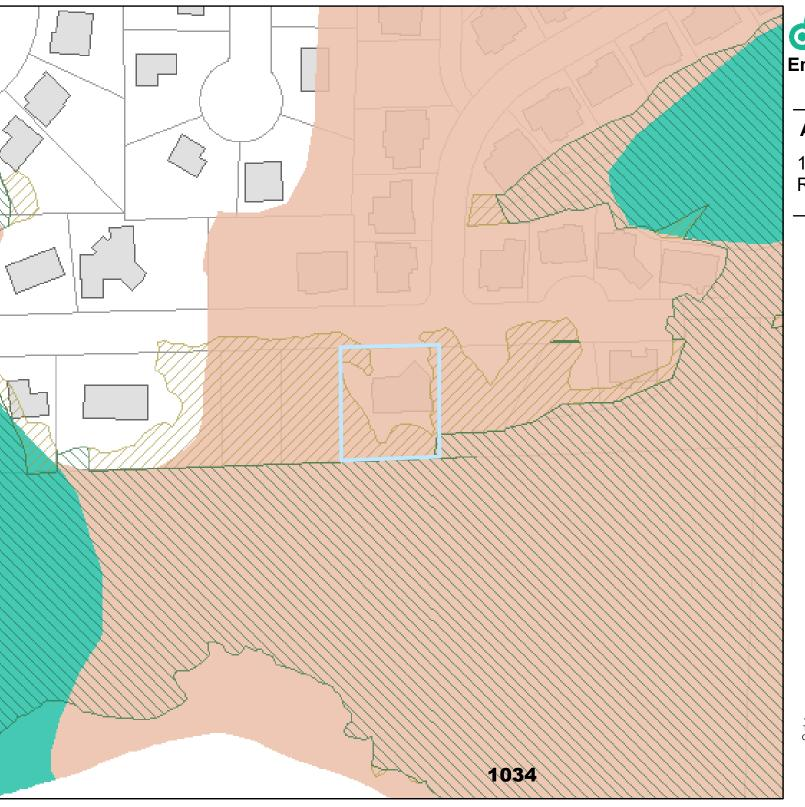
herbaceous

### **DRAFT**

April 20. 2021

The information on the map was derived from digital databases Care was taken in the creation of this map but it is provided "as is". The City of Portland ensures meaningful access to city programs, services, and activities to comply with Civil Rights Title VI and ADA Title II laws and reasonably provides: translation, interpretation, modifications, accommodations, alternative formats, auxiliary aids and services. To request these services, contact 503-823-7700, City TTY 503-823-6868, Relay Service: 711.

75 150 Feet





11942 SE Lexington R336828

## Legend

Draft P Zone - 4-23-2021

Draft C Zone - 4-23-2021

Existing C Zone

Existing P Zone

building footprints

Taxlots

### **DRAFT**

April 23, 2021





**Natural Resources - Before** 

10035 NW Wilark Ave R297558

### Legend

taxlots

--- piped stream segment

open stream channel

Wetlands

building footprints

forest

woodland

woodiand

shrubland

herbaceous

## **DRAFT**

April 20. 2021

The information on the map was derived from digital databases Care was taken in the creation of this map but it is provided "as is". The City of Portland ensures meaningful access to city programs, services, and activities to comply with Civil Rights Title VI and ADA Title II laws and reasonably provides: translation, interpretation, modifications, accommodations, alternative formats, auxiliary aids and services. To request these services, contact 503-823-7700, City TTY 503-823-6868, Relay Service: 711.

75 150 Feet





Natural Resources - After

10035 NW Wilark Ave R297558

### Legend

taxlots

--- piped stream segment

open stream channel

Wetlands

building footprints

forest

woodland

woodiand

shrubland

herbaceous

## **DRAFT**

April 20. 2021

The information on the map was derived from digital databases Care was taken in the creation of this map but it is provided "as is". The City of Portland ensures meaningful access to city programs, services, and activities to comply with Civil Rights Title VI and ADA Title II laws and reasonably provides: translation, interpretation, modifications, accommodations, alternative formats, auxiliary aids and services. To request these services, contact 503-823-7700, City TTY 503-823-6868, Relay Service: 711.

503-823-6868, Relay Service: 711.
75 150 Feet





10035 NW Wilark Ave R297558

## Legend

Draft P Zone - 4-23-2021
Draft C Zone - 4-23-2021
Existing C Zone
Existing P Zone

building footprints

Taxlots

## **DRAFT**

April 23, 2021





**Natural Resources** 

SW Canby St R167275

### Legend

taxlots

---- piped stream segment

open stream channel

Wetlands

building footprints

forest

woodland

shrubland

herbaceous

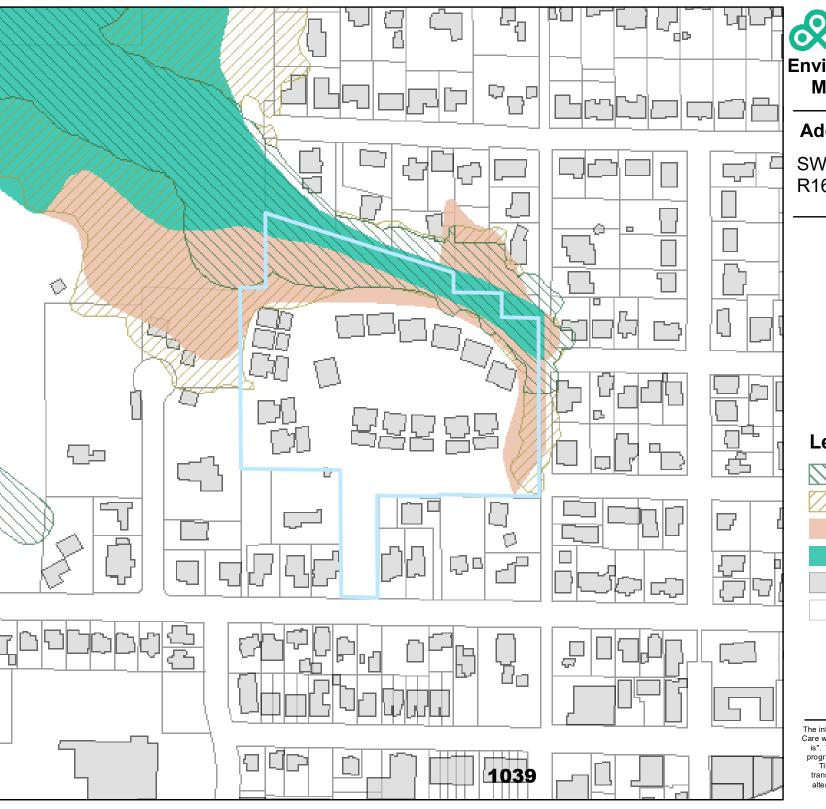
**DRAFT** 

April 20. 2021

The information on the map was derived from digital databases Care was taken in the creation of this map but it is provided "as is". The City of Portland ensures meaningful access to city programs, services, and activities to comply with Civil Rights Title VI and ADA Title II laws and reasonably provides: translation, interpretation, modifications, accommodations, alternative formats, auxiliary aids and services. To request these services, contact 503-823-7700, City TTY 503-823-6868, Relay Service: 711.

130 260 Feet







SW Canby St R167275

## Legend

Draft P Zone - 4-23-2021
Draft C Zone - 4-23-2021
Existing C Zone
Existing P Zone
building footprints

**Taxlots** 

## **DRAFT**

April 23, 2021





**Natural Resources** 

7307 NW Penridge Rd R242501

## Legend

taxlots

---- piped stream segment

— open stream channel

Wetlands

building footprints

forest

woodland

shrubland

Siliubialiu

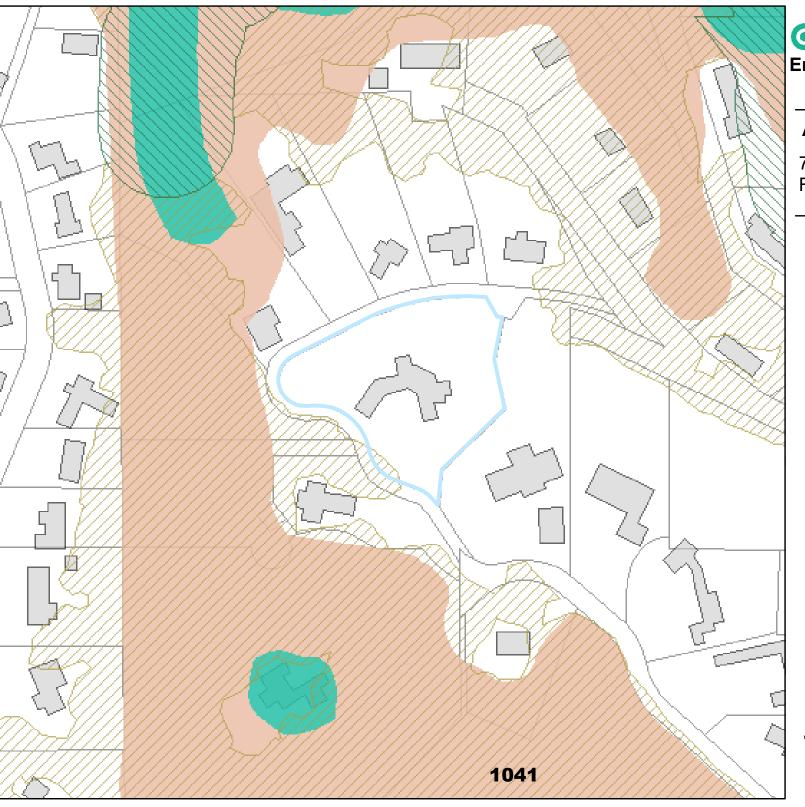
herbaceous

## **DRAFT**

April 20. 2021

The information on the map was derived from digital databases Care was taken in the creation of this map but it is provided "as is". The City of Portland ensures meaningful access to city programs, services, and activities to comply with Civil Rights Title VI and ADA Title II laws and reasonably provides: translation, interpretation, modifications, accommodations, alternative formats, auxiliary aids and services. To request these services, contact 503-823-7700, City TTY

503-823-6868, Relay Service: 711. 90 180 Feet





7307 SW Penridge Rd R242501

## Legend

Draft P Zone - 4-23-2021

Draft C Zone - 4-23-2021

Existing C Zone

Existing P Zone

building footprints

Taxlots

## **DRAFT**

April 23, 2021





**Natural Resources** 

7250 NE Sacramento R209675

### Legend

taxlots

---- piped stream segment

— open stream channel

Wetlands

building footprints

forest

woodland

shrubland

herbaceous

## **DRAFT**

April 20. 2021

The information on the map was derived from digital databases Care was taken in the creation of this map but it is provided "as is". The City of Portland ensures meaningful access to city programs, services, and activities to comply with Civil Rights Title VI and ADA Title II laws and reasonably provides: translation, interpretation, modifications, accommodations, alternative formats, auxiliary aids and services. To request these services, contact 503-623-7700, City TTY 503-623-6868, Relay Service: 711.

75 150 Feet





7250 NE Sacramento R209675

## Legend

Draft P Zone - 4-23-2021

Draft C Zone - 4-23-2021

Existing C Zone

Existing P Zone

building footprints

Taxlots

### **DRAFT**

April 23, 2021





**Natural Resources** 

7636 SE 120th PI R536631

### Legend

taxlots

---- piped stream segment

open stream channel

Wetlands

building footprints

forest

woodland

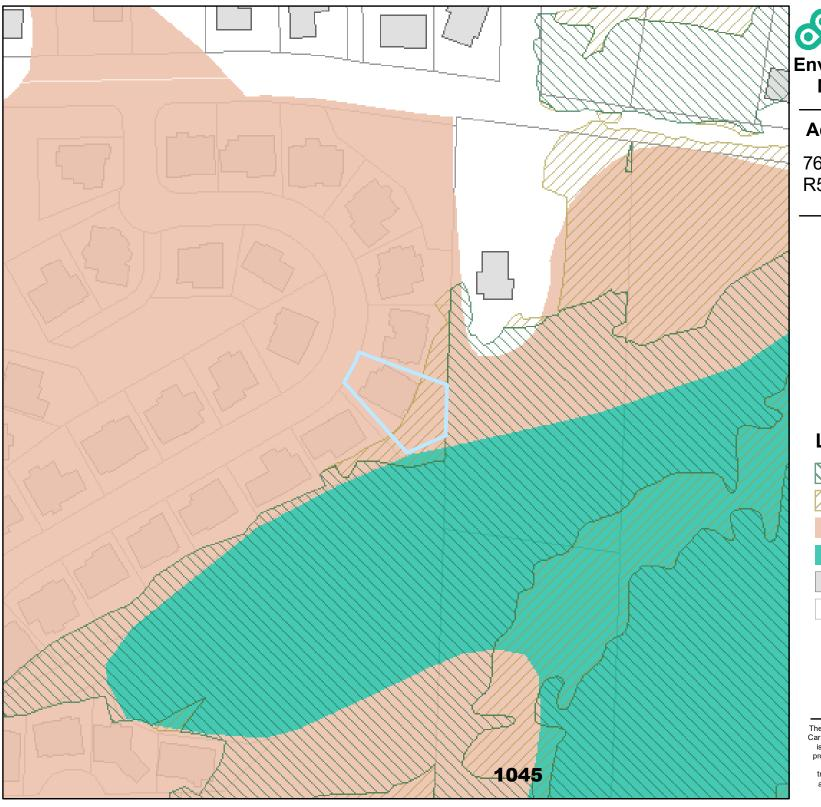
shrubland

herbaceous

## **DRAFT**

April 20. 2021







7636 SE 120th PI R536631

## Legend

Draft P Zone - 4-23-2021

Draft C Zone - 4-23-2021

Existing C Zone

Existing P Zone

building footprints

Taxlots

## **DRAFT**

April 23, 2021





**Natural Resources** 

2231 SW Montgomery R128502

## Legend

taxlots

--- piped stream segment

open stream channel

Wetlands

building footprints

forest

woodland

shrubland

herbaceous

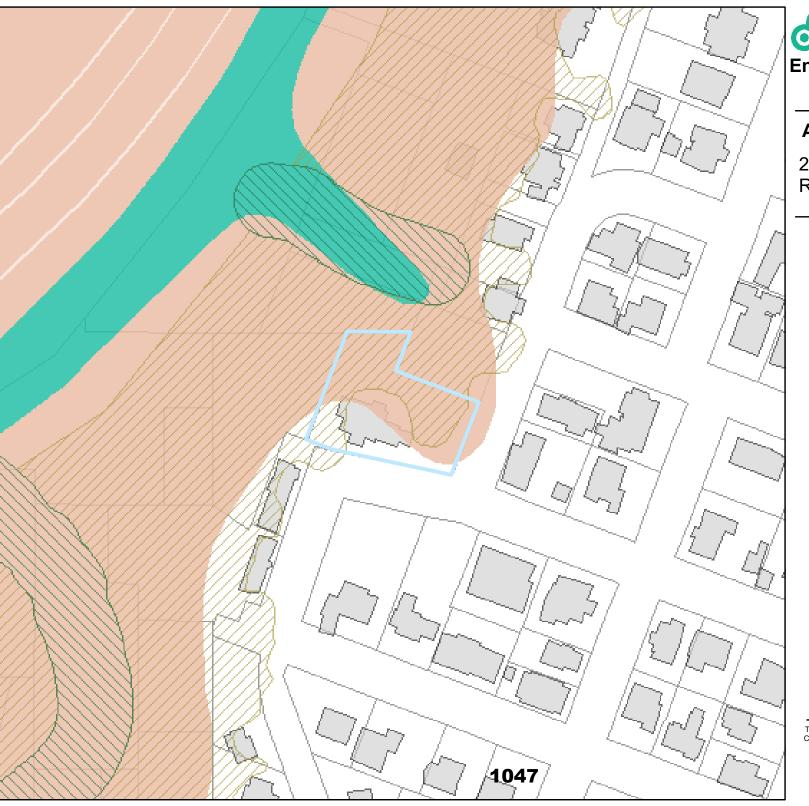
**DRAFT** 

April 20. 2021

The information on the map was derived from digital databases Care was taken in the creation of this map but it is provided "as is". The City of Portland ensures meaningful access to city programs, services, and activities to comply with Civil Rights Title VI and ADA Title II laws and reasonably provides: translation, interpretation, modifications, accommodations, alternative formats, auxiliary aids and services. To request these services, contact 503-823-7700, City TTY 503-823-6868, Relay Service: 711.

85 170 Feet







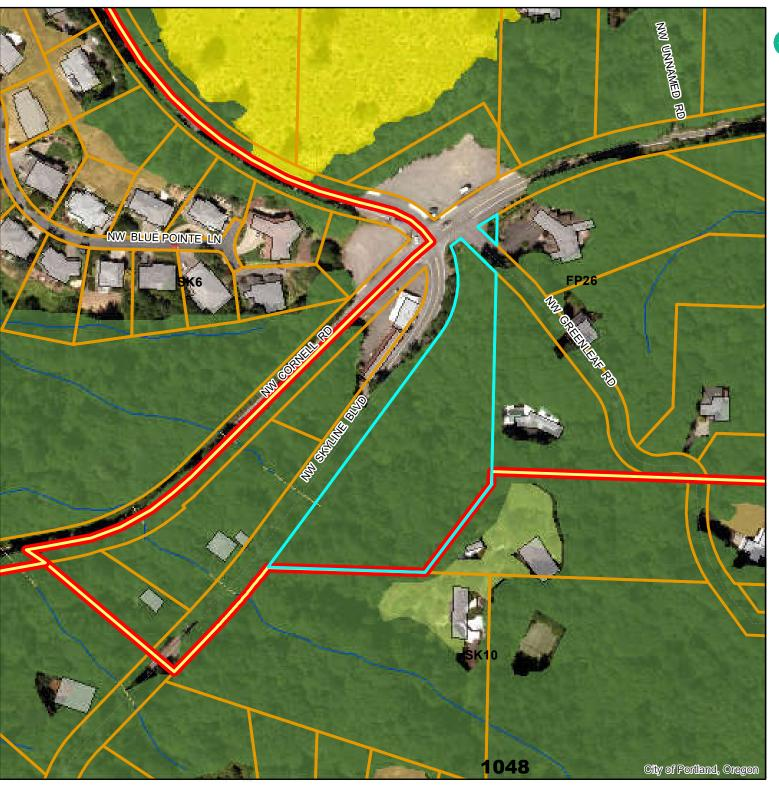
2231 SW Montgomery R128502

## Legend

- Draft P Zone 4-23-2021
- Draft C Zone 4-23-2021
- Existing C Zone
- Existing P Zone
- building footprints
- - Taxlots

## **DRAFT**

April 23, 2021





**Natural Resources** 

NW Skyline Blvd R140059

### Legend

taxlots

---- piped stream segment

open stream channel

Wetlands

building footprints

forest

woodland

shrubland

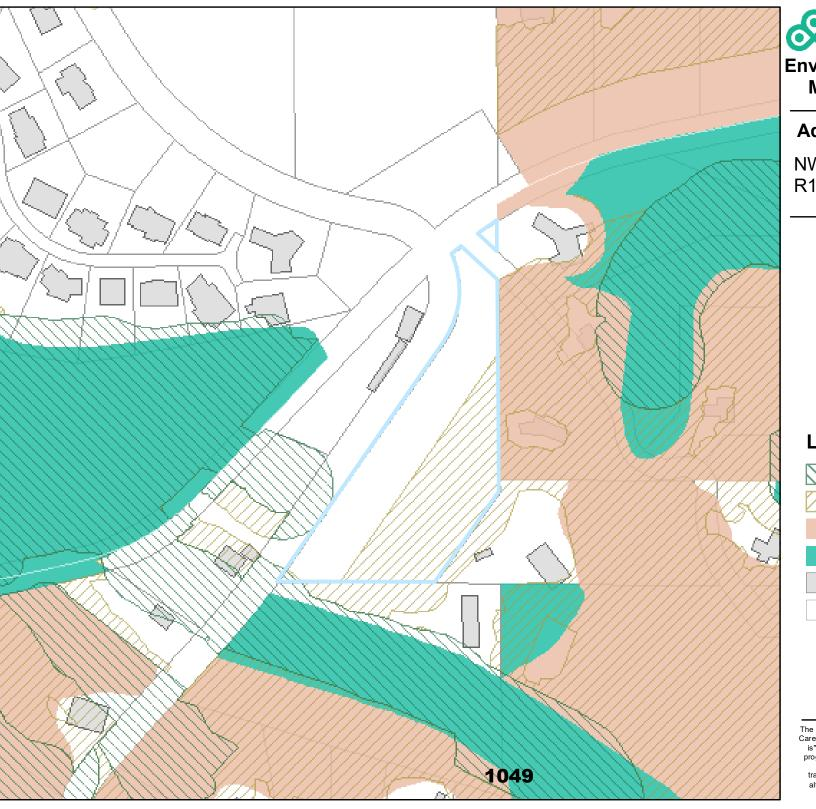
|

herbaceous

## **DRAFT**

April 20. 2021







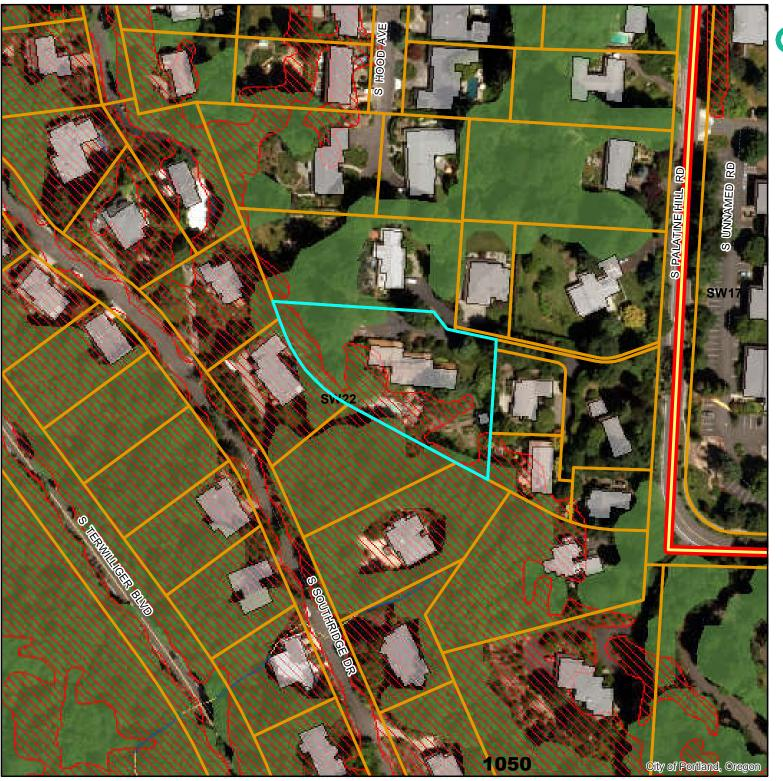
NW Skyline Blvd R140059

## Legend

- Draft P Zone 4-23-2021
- Draft C Zone 4-23-2021
- Existing C Zone
- Existing P Zone
- building footprints
- Taxlots

### **DRAFT**

April 23, 2021





**Natural Resources** 

678 S Palatine Hill R330644

## Legend

taxlots

---- piped stream segment

open stream channel

Wetlands

building footprints

steep slopes (25% or more)

forest

woodland

shrubland

herbaceous

## **DRAFT**

April 20. 2021

