



Natural Resources

9634 NW Skyview Dr R233984

Legend

taxlots

---- piped stream segment

open stream channel

Wetlands

building footprints

forest

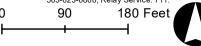
woodland

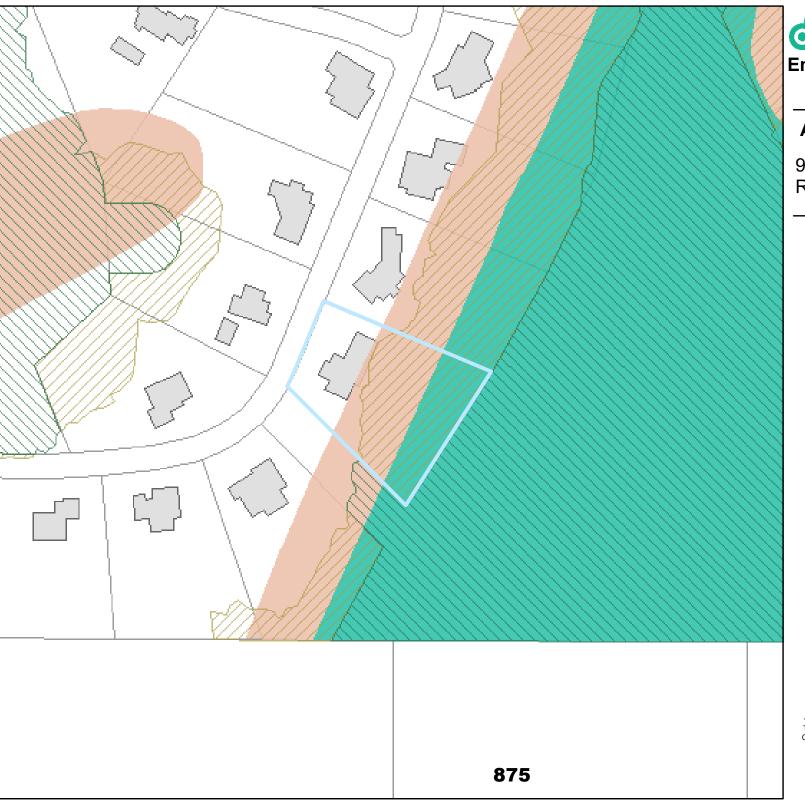
shrubland

herbaceous

DRAFT

April 20. 2021







9634 NW Skyview Dr R233984

Legend

Draft P Zone - 4-23-2021

Draft C Zone - 4-23-2021

Existing C Zone

Existing P Zone

building footprints

Taxlots

DRAFT

April 23, 2021





Natural Resources

10177 SE Powell Blvd R333365

Legend

taxlots

---- piped stream segment

open stream channel

Wetlands

building footprints

forest

woodland

shrubland

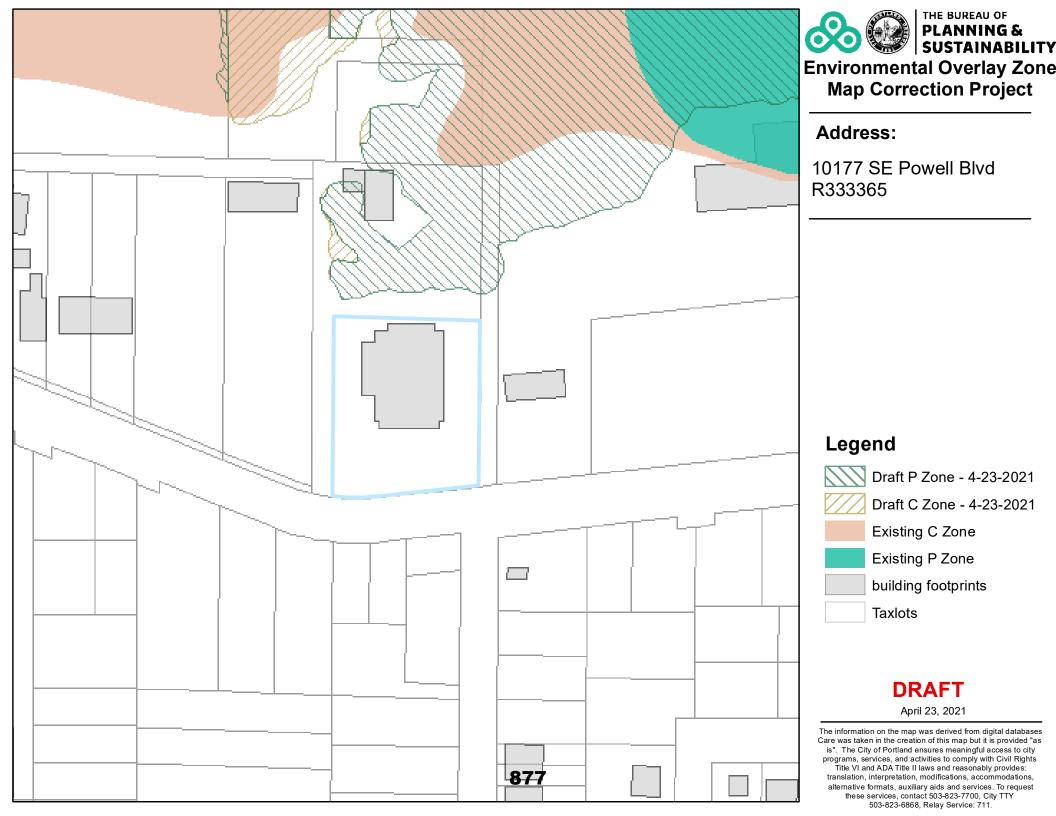
herbaceous

DRAFT

April 20. 2021

The information on the map was derived from digital databases Care was taken in the creation of this map but it is provided "as is". The City of Portland ensures meaningful access to city programs, services, and activities to comply with Civil Rights Title VI and ADA Title II laws and reasonably provides: translation, interpretation, modifications, accommodations, alternative formats, auxiliary aids and services. To request these services, contact 503-823-7700, City TTY 503-823-6868, Relay Service: 711.

85 170 Feet







Natural Resources

3161 NW Cumberland Rd R304728

Legend

taxlots

---- piped stream segment

— open stream channel

Wetlands

building footprints

forest

woodland

shrubland

herbaceous

DRAFT

April 20. 2021

The information on the map was derived from digital databases Care was taken in the creation of this map but it is provided "as is". The City of Portland ensures meaningful access to city programs, services, and activities to comply with Civil Rights Title VI and ADA Title II laws and reasonably provides: translation, interpretation, modifications, accommodations, alternative formats, auxiliary aids and services. To request these services, contact 503-823-7700, City TTY 503-823-6868, Relay Service: 711.

80 160 Feet





3161 NW Cumberland Rd R304728

Legend

Draft P Zone - 4-23-2021

Draft C Zone - 4-23-2021

Existing C Zone

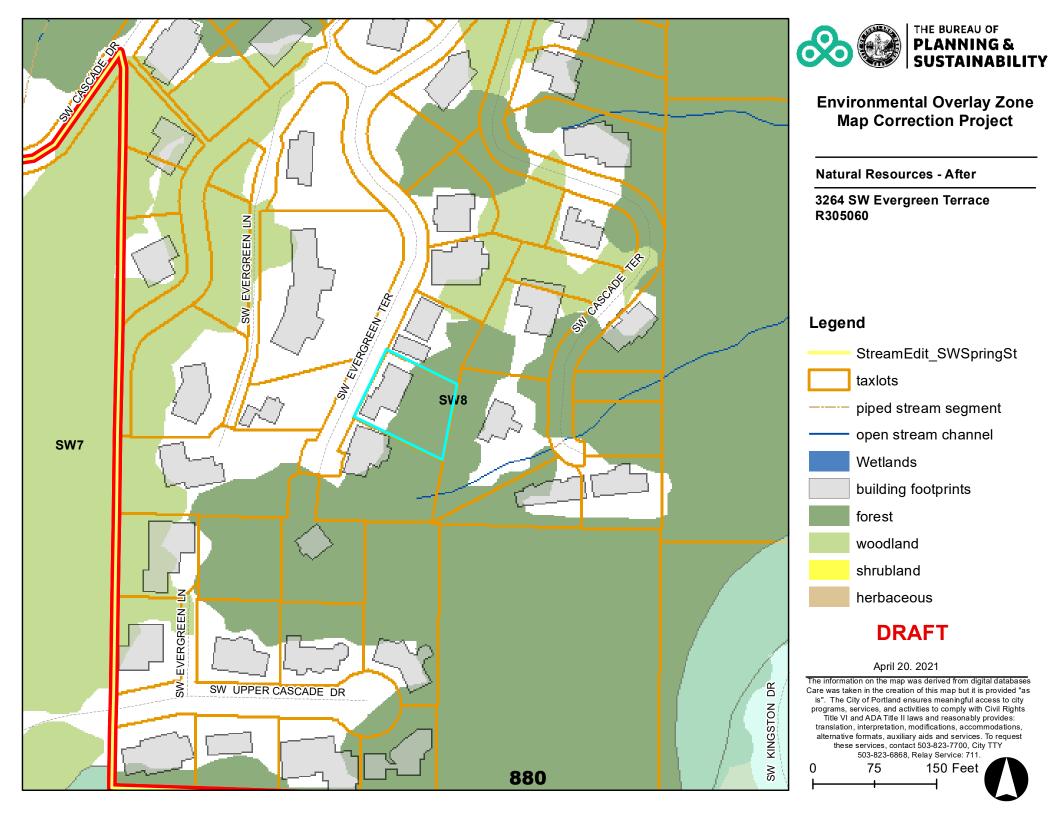
Existing P Zone

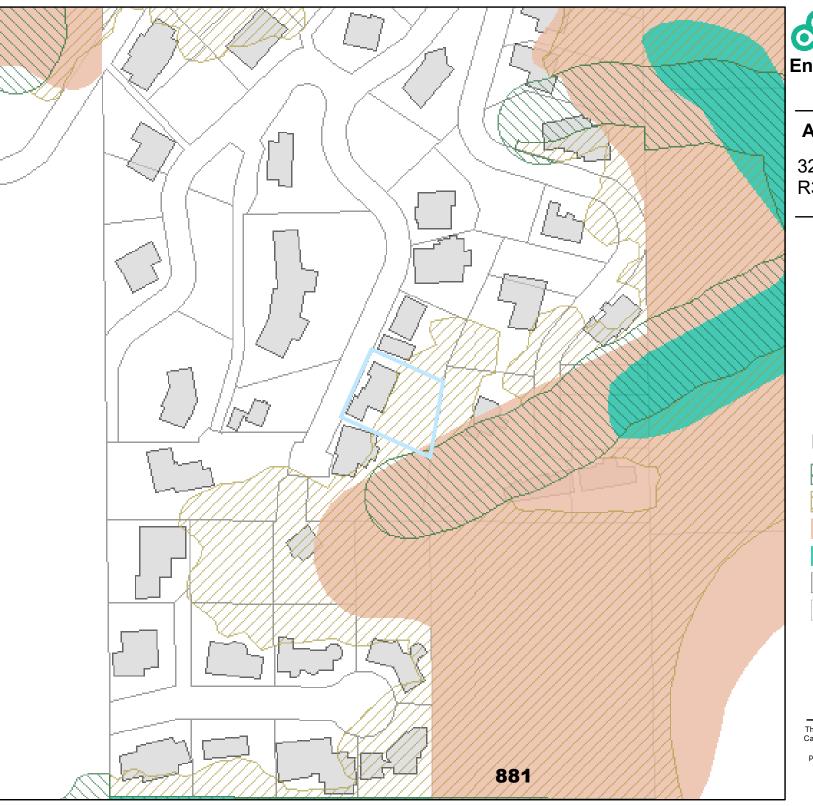
building footprints

Taxlots

DRAFT

April 23, 2021







3264 SW Evergreen Terrace R305060

Legend

Draft P Zone - 4-23-2021

Draft C Zone - 4-23-2021

Existing C Zone

Existing P Zone

building footprints

Taxlots

DRAFT

April 23, 2021





Natural Resources - After

2340 SW Sherwood Dr R173420

Legend

taxlots

---- piped stream segment

open stream channel

Wetlands

building footprints

forest


woodland

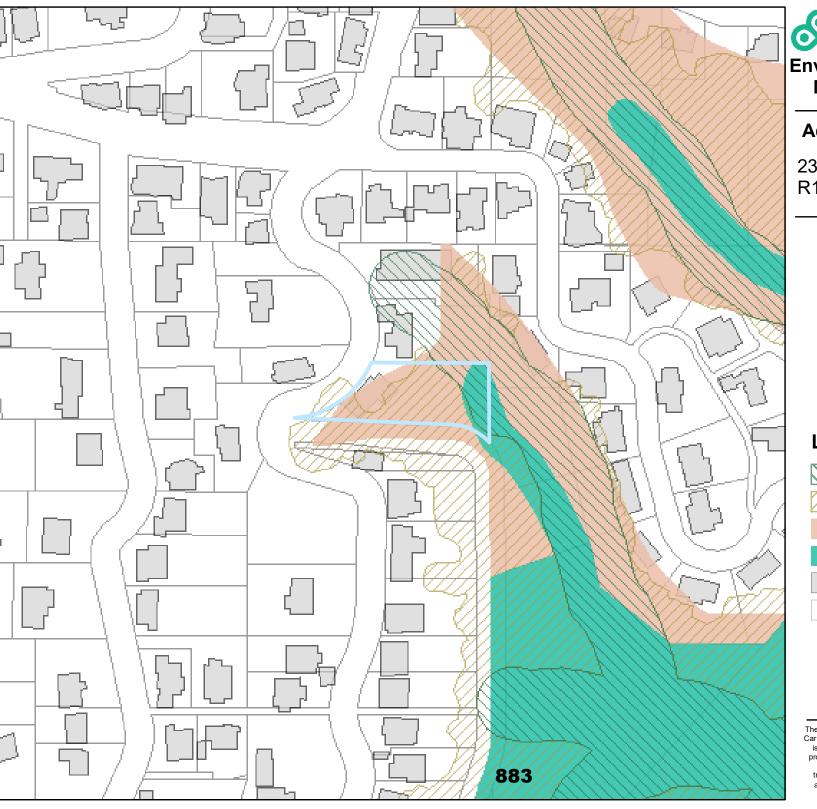
shrubland

herbaceous

DRAFT

April 20. 2021







2340 SW Sherwood Dr R173420

Legend

- Draft P Zone 4-23-2021
- Draft C Zone 4-23-2021
- Existing C Zone
- Existing P Zone
- building footprints
- Taxlots

DRAFT

April 23, 2021





Natural Resources

Riverview Abbey R330288

Legend

taxlots

piped stream segment

open stream channel

Wetlands

building footprints

forest

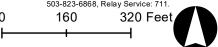
woodland

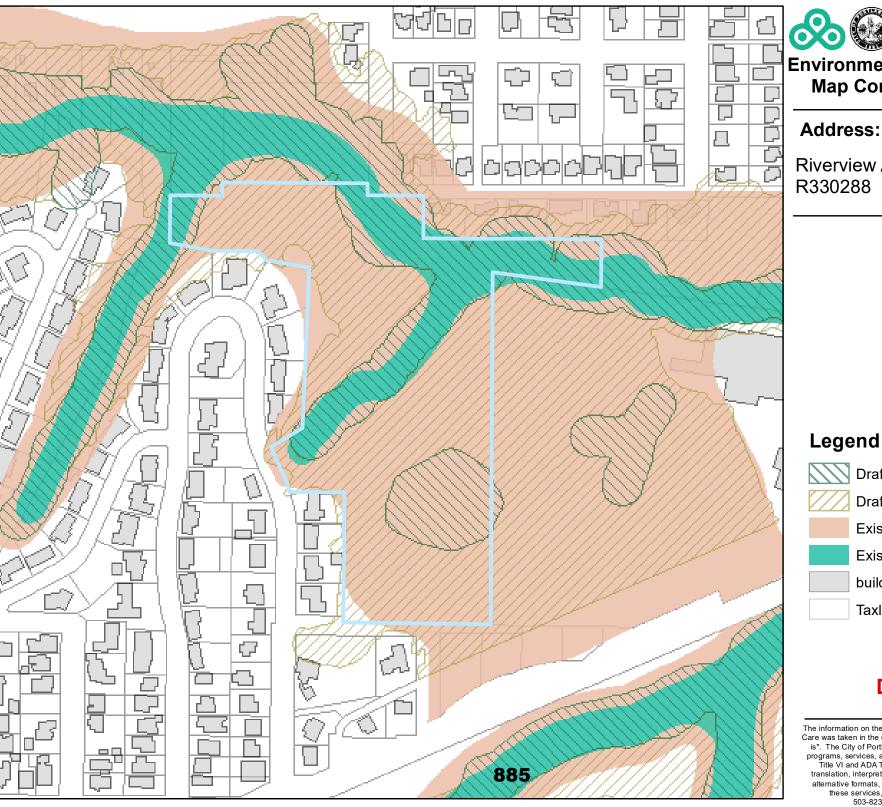
shrubland

herbaceous

DRAFT

April 20. 2021





THE BUREAU OF PLANNING & SUSTAINABILITY **Environmental Overlay Zone Map Correction Project**

Riverview Abbey

- Draft P Zone 4-23-2021
- Draft C Zone 4-23-2021
- Existing C Zone
- Existing P Zone
- building footprints
- **Taxlots**

DRAFT

April 23, 2021





Natural Resources

3344 SW Evergreen Terrace R184200

Legend

taxlots

---- piped stream segment

— open stream channel

Wetlands

building footprints

forest

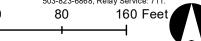
woodland

shrubland

herbaceous

DRAFT

April 20. 2021







3344 SW Evergreen Terrace R184200

Legend

Draft P Zone - 4-23-2021

Draft C Zone - 4-23-2021

Existing C Zone

Existing P Zone

building footprints

Taxlots

DRAFT

April 23, 2021





Natural Resources

1299 SW Cardinell Dr R127367

Legend

taxlots

---- piped stream segment

open stream channel

Wetlands

building footprints

forest

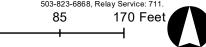
woodland

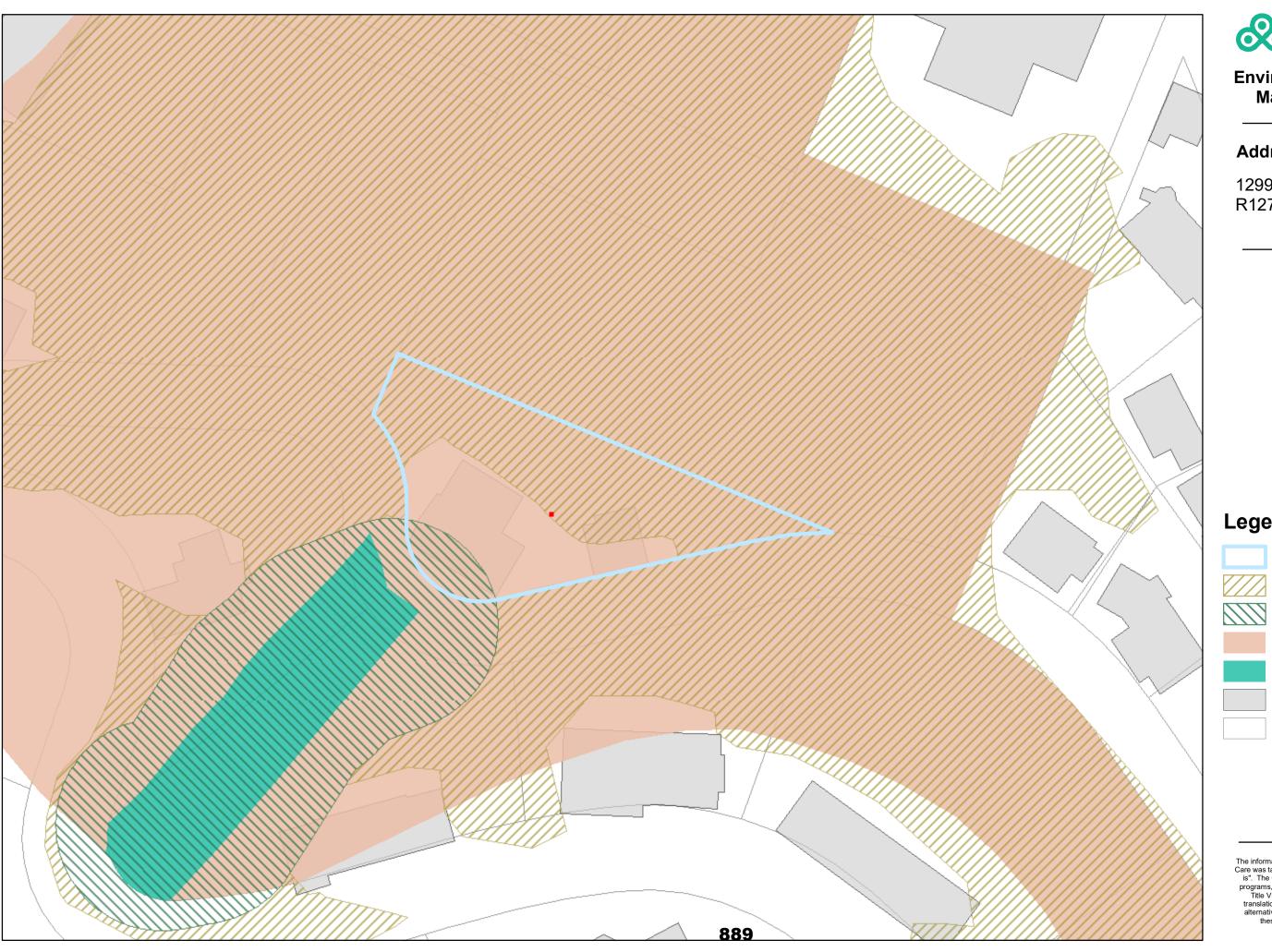
shrubland

herbaceous

DRAFT

April 20. 2021







Address:

1299 SW Cardinell Dr R127367

Legend

- Site Visit Tax Lot
- Draft C Zones 4/21/21
- Draft P Zones 4/21/21
- Existing C Zone
- Existing P Zone
- building footprints
 - **Taxlots**

DRAFT

April 5, 2021





Natural Resources

9721 NW Caxton Ln R2066078

Legend

taxlots

---- piped stream segment

open stream channel

Wetlands

building footprints

forest

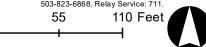
woodland

shrubland

herbaceous

DRAFT

April 20. 2021







9721 NW Caxton Ln R2066078

Legend

Draft P Zone - 4-23-2021

Draft C Zone - 4-23-2021

Existing C Zone

Existing P Zone

building footprints

Taxlots

DRAFT

April 23, 2021





Natural Resources

14845 NW Newberry R211035

Legend

taxlots

---- piped stream segment

open stream channel

Wetlands

building footprints

forest

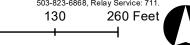
woodland

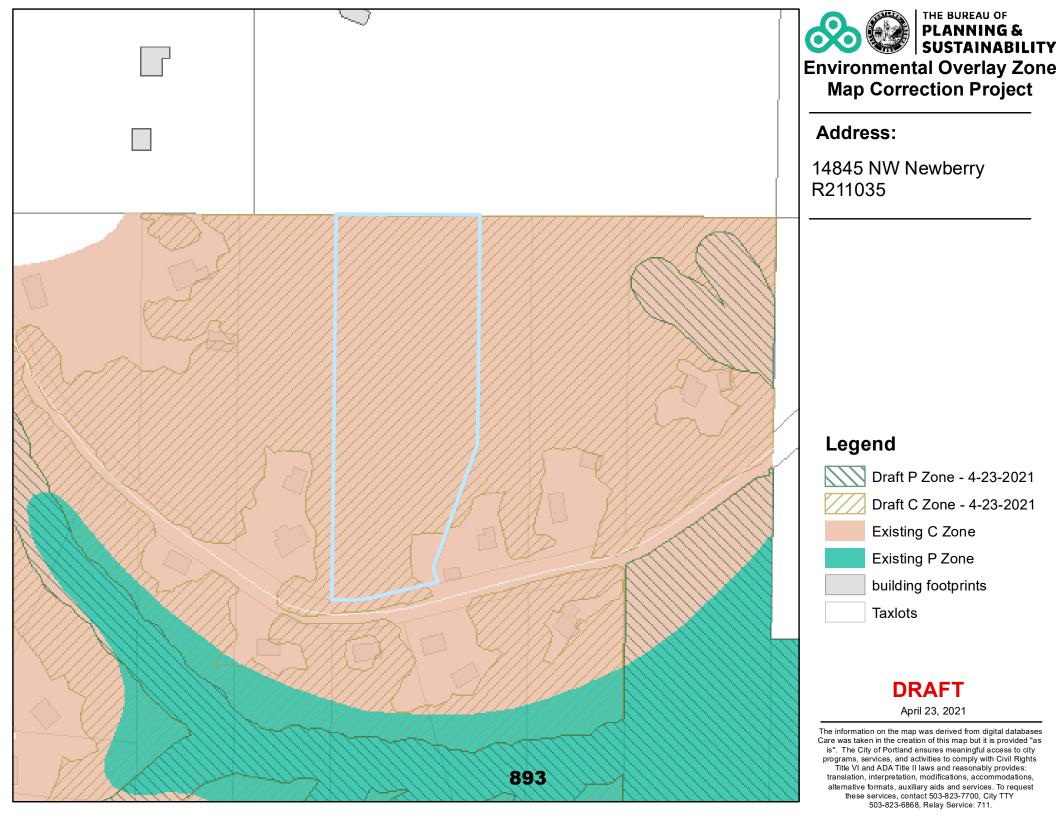
shrubland

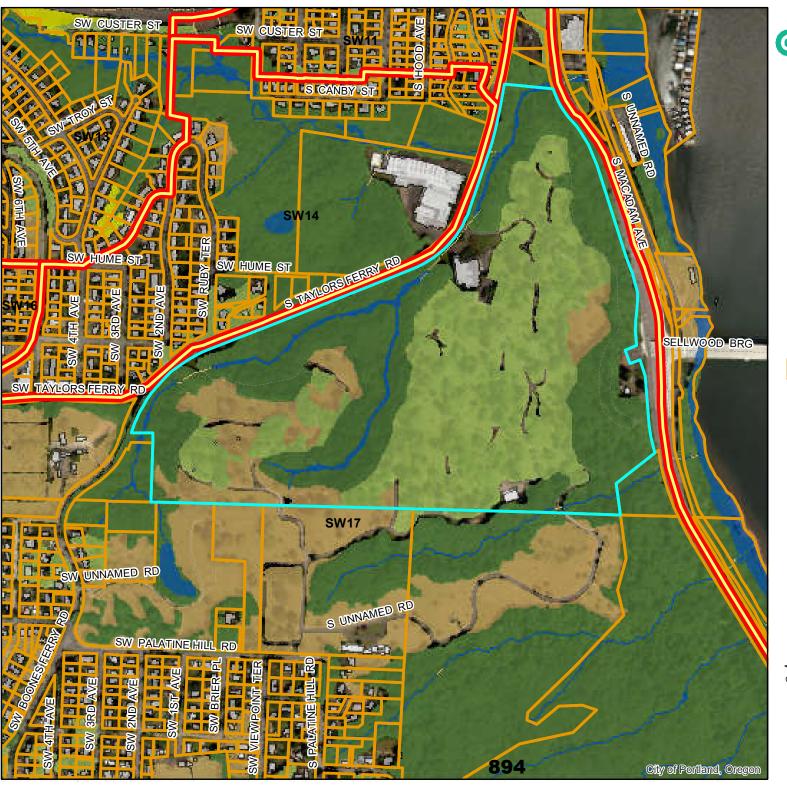
herbaceous

DRAFT

April 20. 2021









Natural Resources

River View Cemetery R330294

Legend

taxlots

--- piped stream segment

open stream channel

Wetlands

building footprints

forest

woodland

shrubland

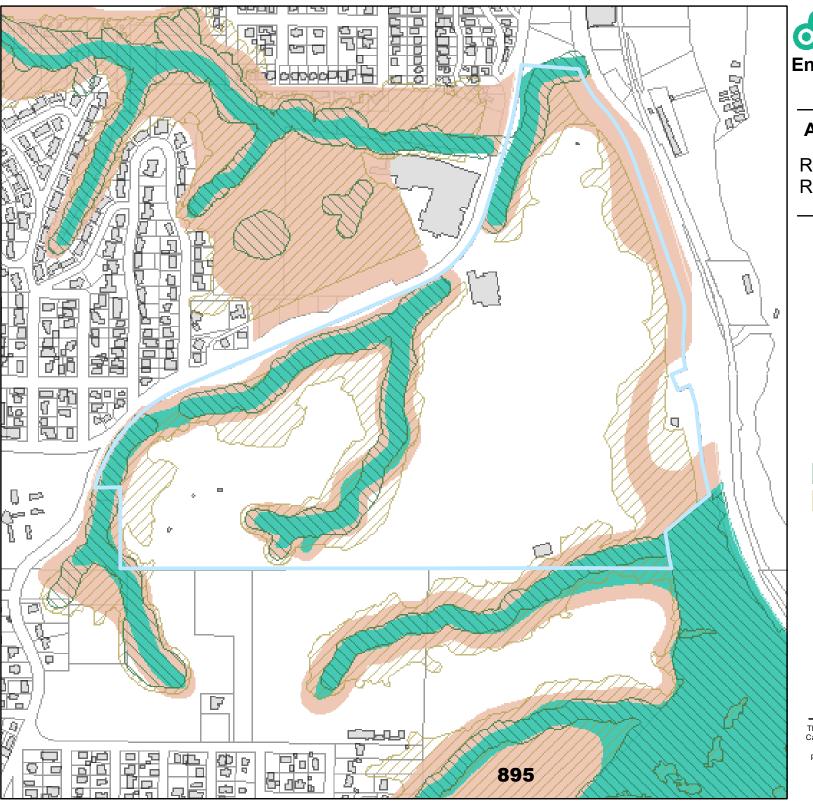
herbaceous

DRAFT

April 20. 2021

The information on the map was derived from digital databases Care was taken in the creation of this map but it is provided "as is". The City of Portland ensures meaningful access to city programs, services, and activities to comply with Civil Rights Title VI and ADA Title II laws and reasonably provides: translation, interpretation, modifications, accommodations, alternative formats, auxiliary aids and services. To request these services, contact 503-823-7700, City TTY 503-823-6868, Relay Service: 711.

390 780 Feet





River View Cemetery R330294

Legend

Draft P Zone - 4-23-2021

Draft C Zone - 4-23-2021

Existing C Zone

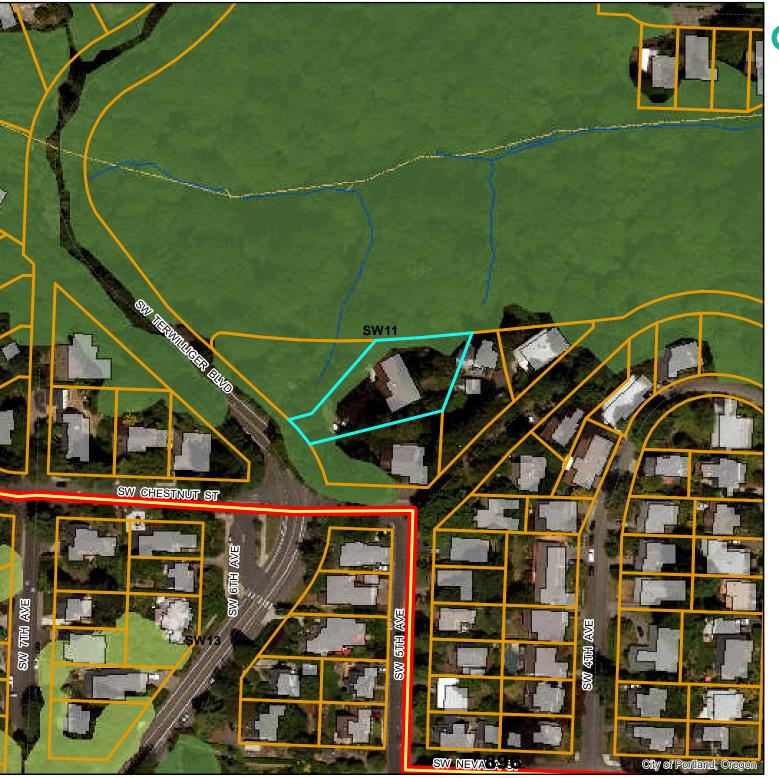
Existing P Zone

building footprints

Taxlots

DRAFT

April 23, 2021





Natural Resources

6868 SW Terwilliger Blvd R124126

Legend

taxlots

---- piped stream segment

open stream channel

Wetlands

building footprints

forest

woodland

.

shrubland

herbaceous

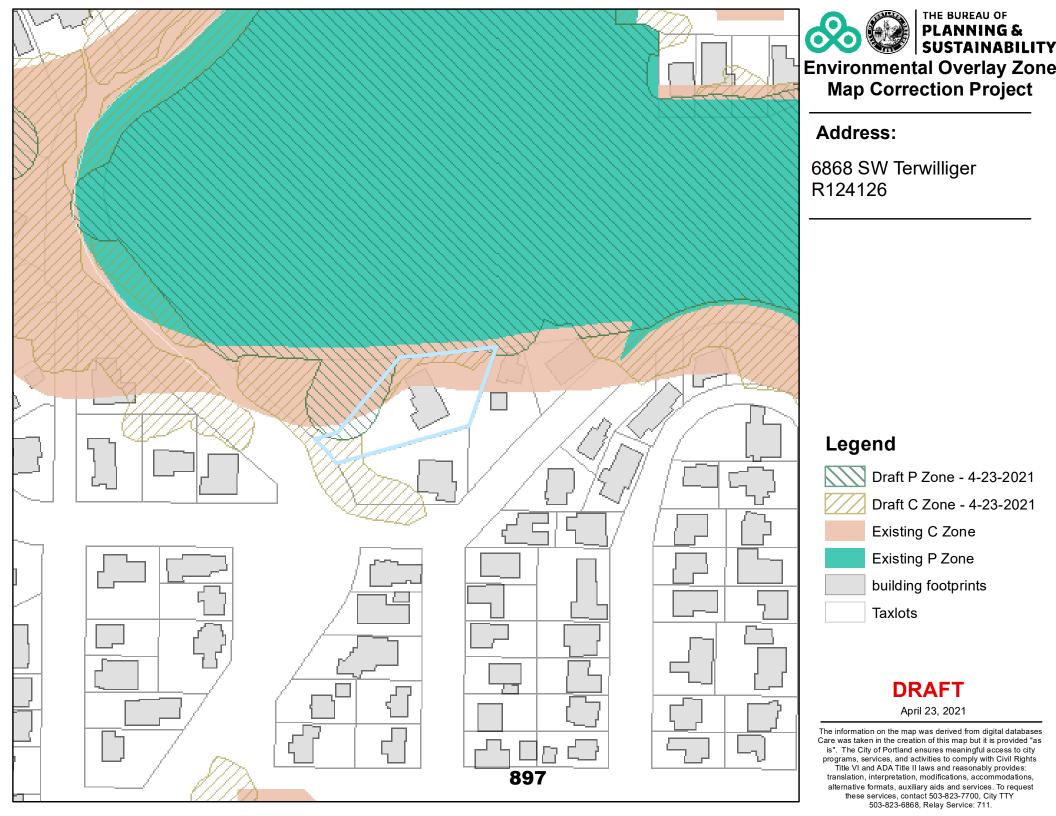
DRAFT

April 20. 2021

The information on the map was derived from digital databases Care was taken in the creation of this map but it is provided "as is". The City of Portland ensures meaningful access to city programs, services, and activities to comply with Civil Rights Title VI and ADA Title II laws and reasonably provides: translation, interpretation, modifications, accommodations, alternative formats, auxiliary aids and services. To request these services, contact 503-823-7700, City TTY 503-823-6868, Relay Service: 711.

87.5 175 Fee









Natural Resources

7494 SW 48th Ave R329486

Legend

taxlots

---- piped stream segment

open stream channel

Wetlands

building footprints

forest

woodland

shrubland

herbaceous

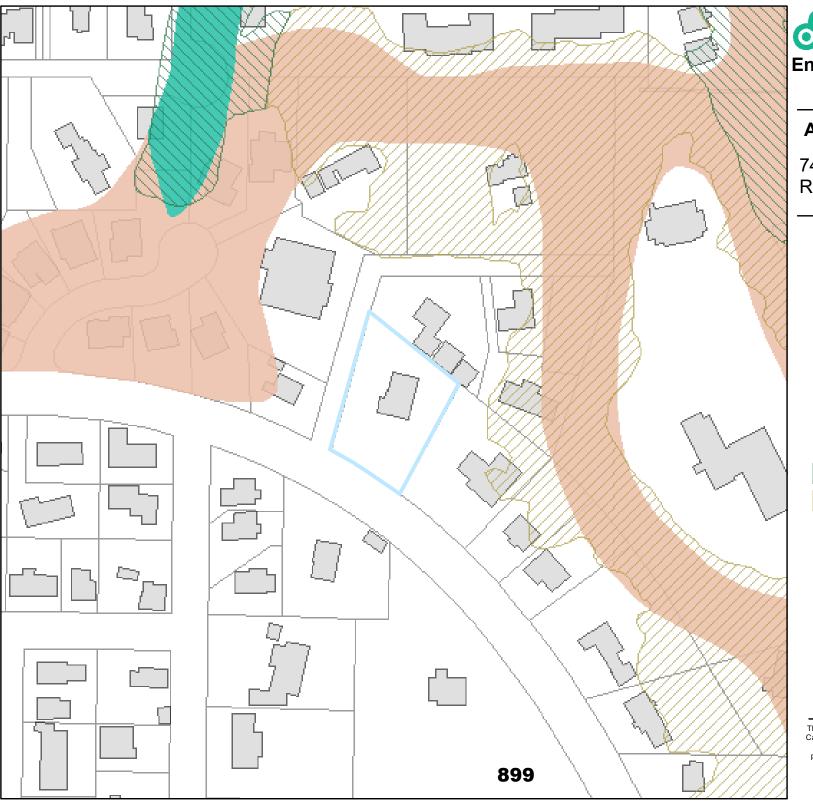
DRAFT

April 20. 2021

The information on the map was derived from digital databases Care was taken in the creation of this map but it is provided "as is". The City of Portland ensures meaningful access to city programs, services, and activities to comply with Civil Rights Title VI and ADA Title II laws and reasonably provides: translation, interpretation, modifications, accommodations, alternative formats, auxiliary aids and services. To request these services, contact 503-823-7700, City TTY 503-823-6868, Relay Service: 711.

87.5







7494 SW 48th Ave R329486

Legend

Draft P Zone - 4-23-2021

Draft C Zone - 4-23-2021

Existing C Zone

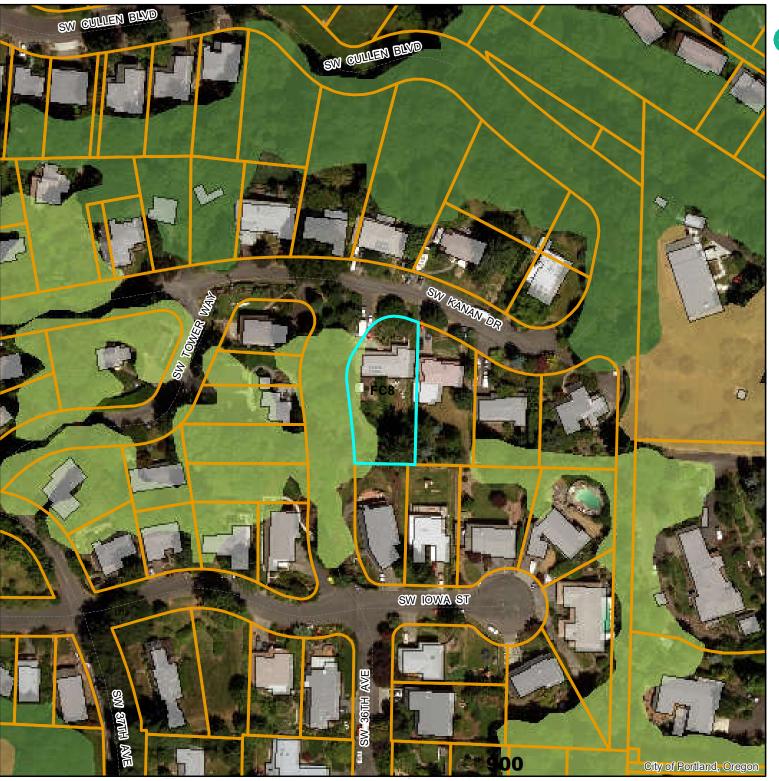
Existing P Zone

building footprints

Taxlots

DRAFT

April 23, 2021





Natural Resources

3550 SW Kanan Dr R146913

Legend

taxlots

---- piped stream segment

open stream channel

Wetlands

building footprints

forest

woodland

shrubland

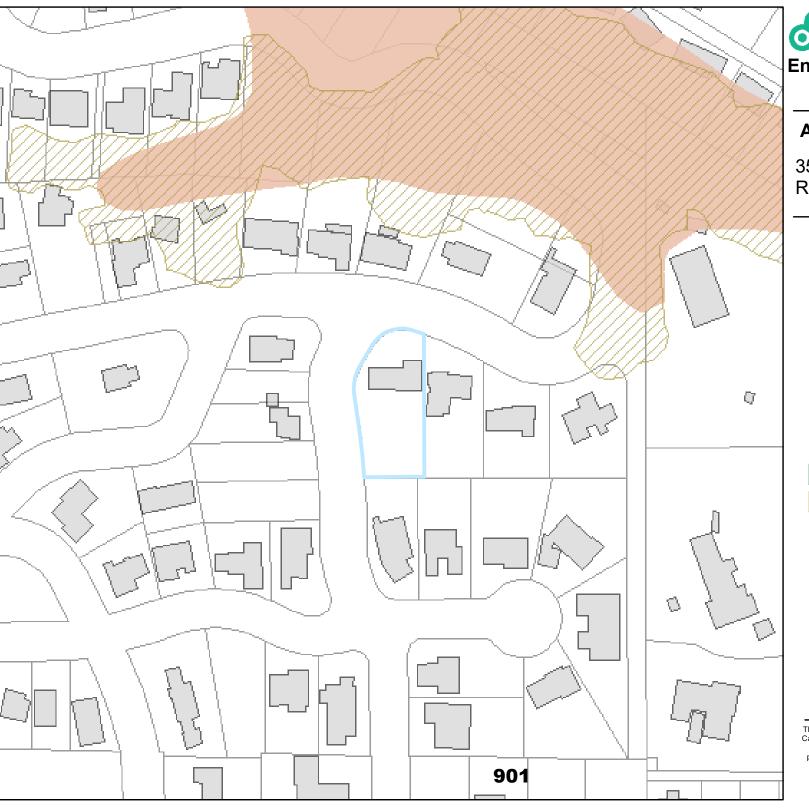
herbaceous

DRAFT

April 20. 2021

The information on the map was derived from digital databases Care was taken in the creation of this map but it is provided "as is". The City of Portland ensures meaningful access to city programs, services, and activities to comply with Civil Rights Title VI and ADA Title II laws and reasonably provides: translation, interpretation, modifications, accommodations, alternative formats, auxiliary aids and services. To request these services, contact 503-823-7700, City TTY 503-823-6868, Relay Service: 711.

503-823-6868, Relay Service: 711. 80 160 Feet





3550 SW Kanan Dr R146913

Legend

Draft P Zone - 4-23-2021

Draft C Zone - 4-23-2021

Existing C Zone

Existing P Zone

building footprints

Taxlots

DRAFT

April 23, 2021





Natural Resources

8213 SW Woods Creek Ct R126574

Legend

taxlots

---- piped stream segment

open stream channel

Wetlands

building footprints

forest

woodland

Woodiana

shrubland

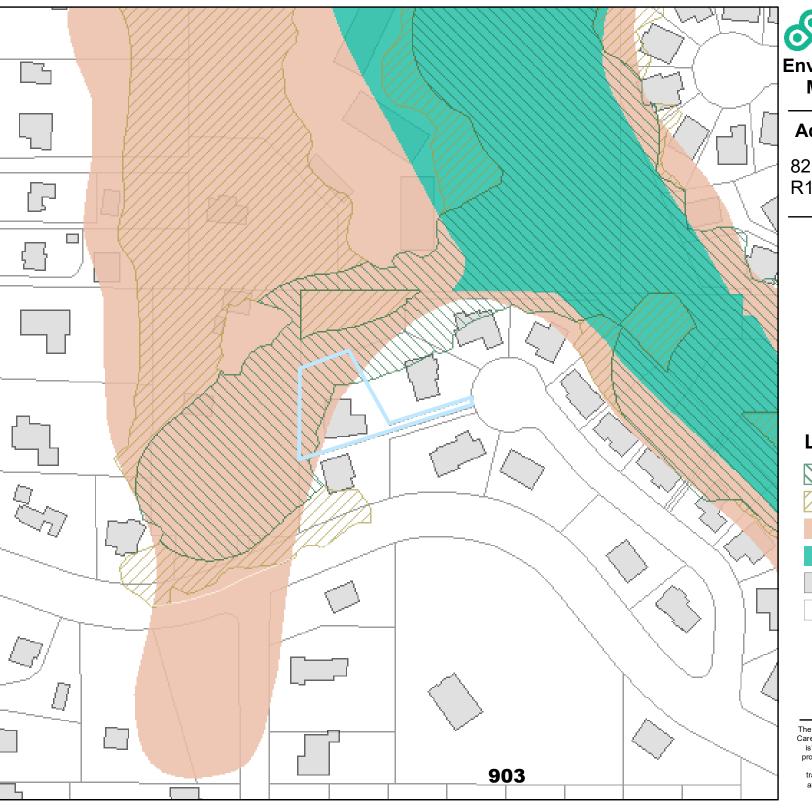
herbaceous

DRAFT

April 20. 2021

The information on the map was derived from digital databases Care was taken in the creation of this map but it is provided "as is". The City of Portland ensures meaningful access to city programs, services, and activities to comply with Civil Rights Title VI and ADA Title II laws and reasonably provides: translation, interpretation, modifications, accommodations, alternative formats, auxiliary aids and services. To request these services, contact 503-823-7700, City TTY 503-823-6868, Relay Service: 711.

85 170 Feet





8213 SW Woods Creek Ct R126574

Legend

Draft P Zone - 4-23-2021

Draft C Zone - 4-23-2021

Existing C Zone

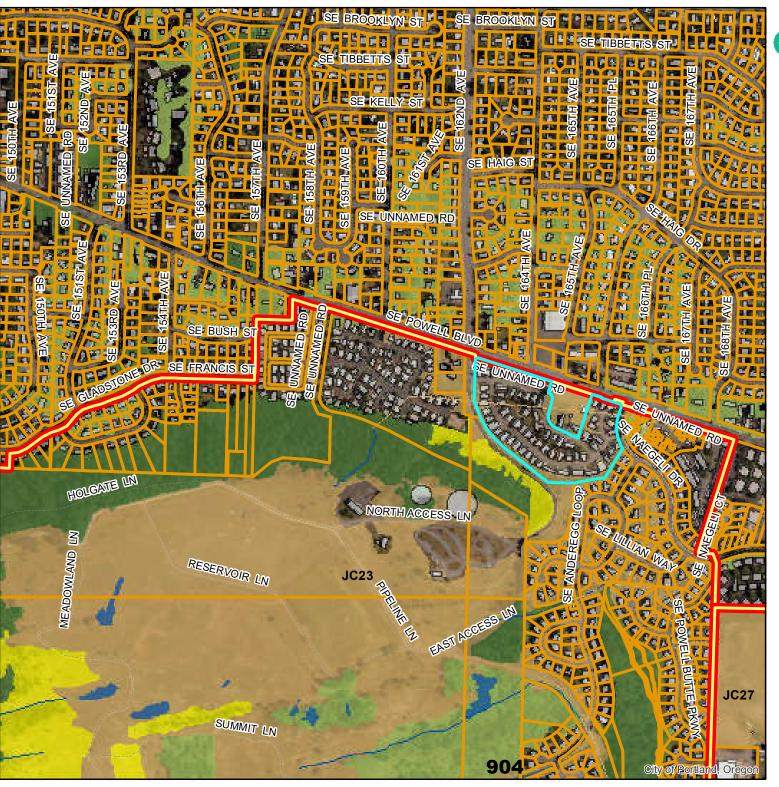
Existing P Zone

building footprints

Taxlots

DRAFT

April 23, 2021





Natural Resources

3930 SE 162nd Ave R237765

Legend

taxlots

---- piped stream segment

open stream channel

Wetlands

building footprints

_____ building lootprints

forest


woodland

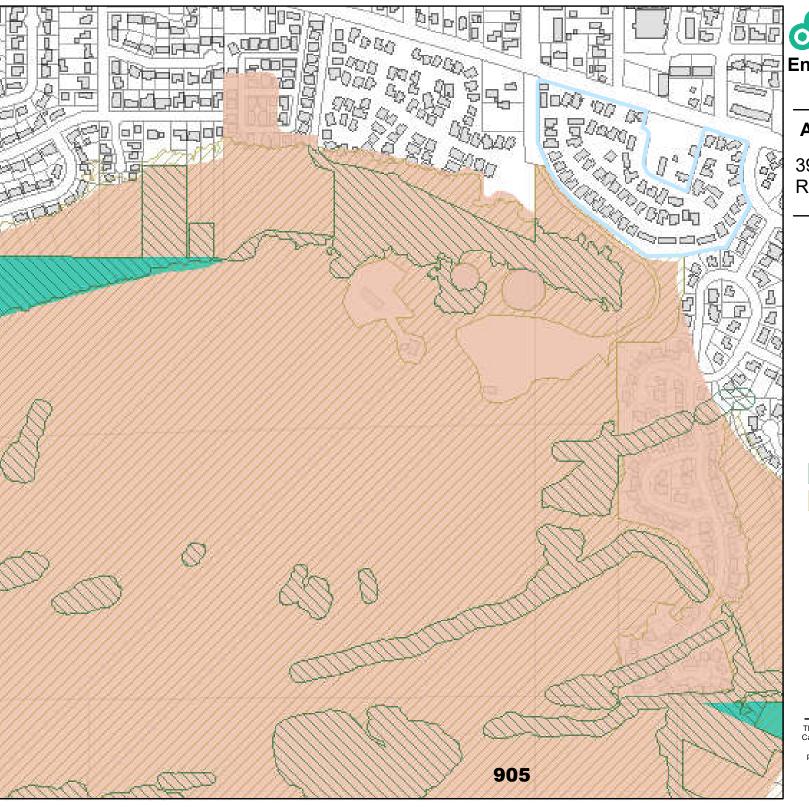
shrubland

herbaceous

DRAFT

April 20, 202







3930 SE 162nd Ave R237765

Legend

Draft P Zone - 4-23-2021

Draft C Zone - 4-23-2021

Existing C Zone

Existing C Zone

Existing P Zone

building footprints

Taxlots

DRAFT

April 23, 2021





Natural Resources

5420 SW Alfred St R142910

Legend

taxlots

---- piped stream segment

open stream channel

Wetlands

building footprints

forest

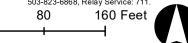
woodland

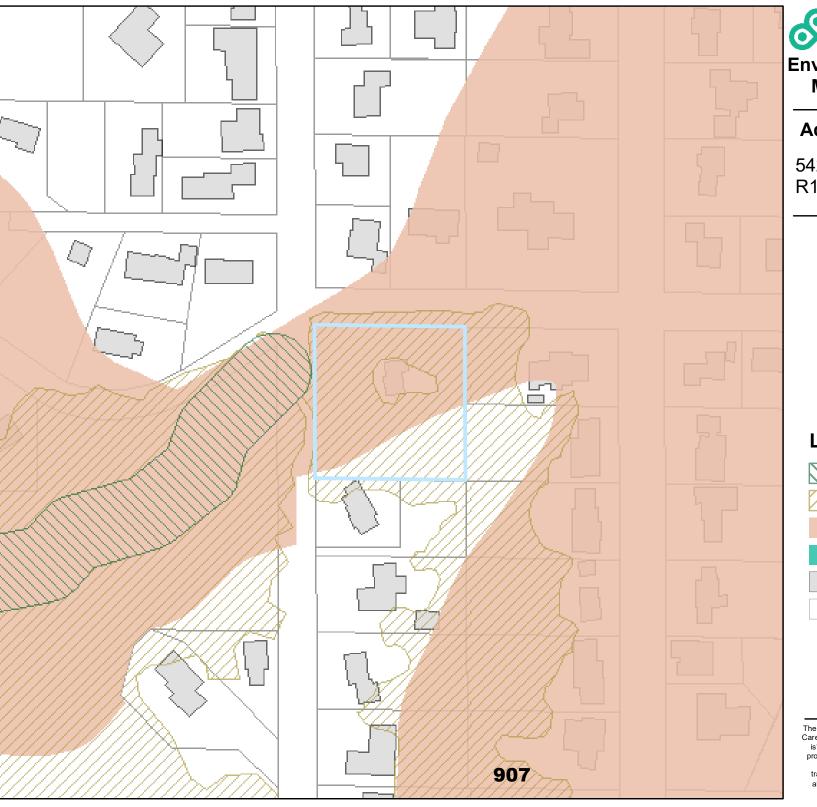
shrubland

herbaceous

DRAFT

April 20. 2021







5420 SW Alfred St R142910

Legend

Draft P Zone - 4-23-2021

Draft C Zone - 4-23-2021

Existing C Zone

Existing P Zone

building footprints

Taxlots

DRAFT

April 23, 2021





Natural Resources

2918 NE Rocky Butte R230417

Legend

taxlots

--- piped stream segment

open stream channel

Wetlands

building footprints

forest

woodland

.

shrubland

herbaceous

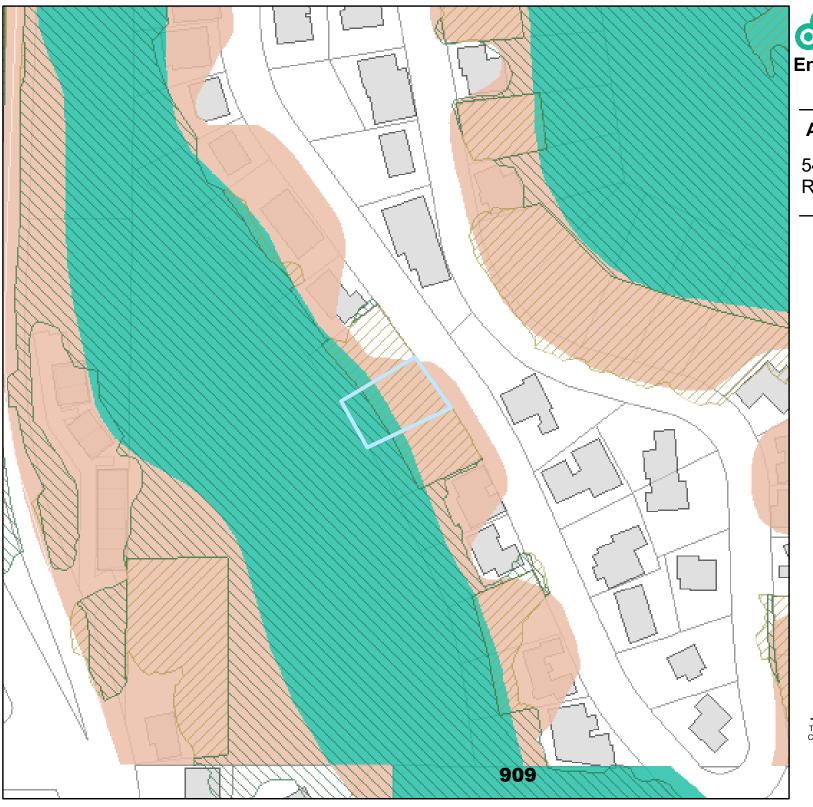
DRAFT

April 20. 2021

The information on the map was derived from digital databases Care was taken in the creation of this map but it is provided "as is". The City of Portland ensures meaningful access to city programs, services, and activities to comply with Civil Rights Title VI and ADA Title II laws and reasonably provides: translation, interpretation, modifications, accommodations, alternative formats, auxiliary aids and services. To request these services, contact 503-823-7700, City TTY 503-823-6868, Relay Service: 711.

75 150 Feet







5420 SW Alfred St R142910

Legend

Draft P Zone - 4-23-2021

Draft C Zone - 4-23-2021

Existing C Zone

Existing P Zone

building footprints

Taxlots

DRAFT

April 23, 2021





Natural Resources

684 SW Maplecrest R212401

Legend

taxlots

---- piped stream segment

open stream channel

Wetlands

building footprints

forest

woodland


shrubland

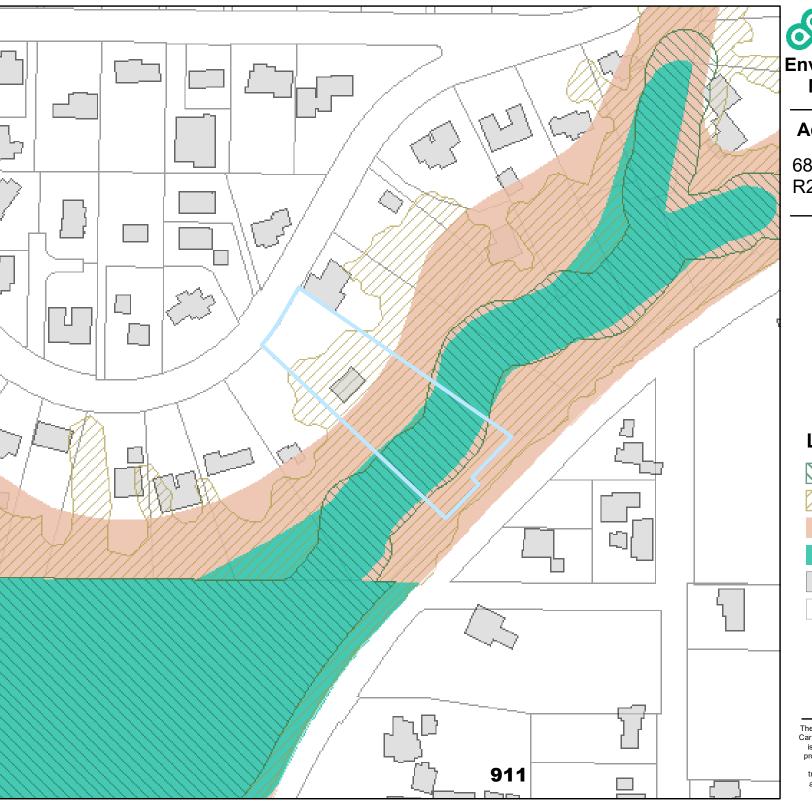
snrubiand

herbaceous

DRAFT

April 20. 2021







684 SW Maplecrest R212401

Legend

Draft P Zone - 4-23-2021

Draft C Zone - 4-23-2021

Existing C Zone

Existing P Zone

building footprints

Taxlots

DRAFT

April 23, 2021





Natural Resources

Macleay Overlook HOA R617501

Legend

taxlots

---- piped stream segment

open stream channel

Wetlands

building footprints

forest

woodland

.

shrubland

herbaceous

DRAFT

April 20. 2021

The information on the map was derived from digital databases Care was taken in the creation of this map but it is provided "as is". The City of Portland ensures meaningful access to city programs, services, and activities to comply with Civil Rights Title VI and ADA Title II laws and reasonably provides: translation, interpretation, modifications, accommodations, alternative formats, auxiliary aids and services. To request these services, contact 503-823-7700, City TTY 503-823-6868, Relay Service: 711.

112.5







Macleay Overlook HOA R617501

Legend

Draft P Zone - 4-23-2021

Draft C Zone - 4-23-2021

Existing C Zone

Existing P Zone

building footprints

Taxlots

DRAFT

April 23, 2021





Natural Resources

706 SW Maplecrest Dr R212402

Legend

taxlots

---- piped stream segment

open stream channel

Wetlands

building footprints

forest

woodland

Woodidiid

shrubland

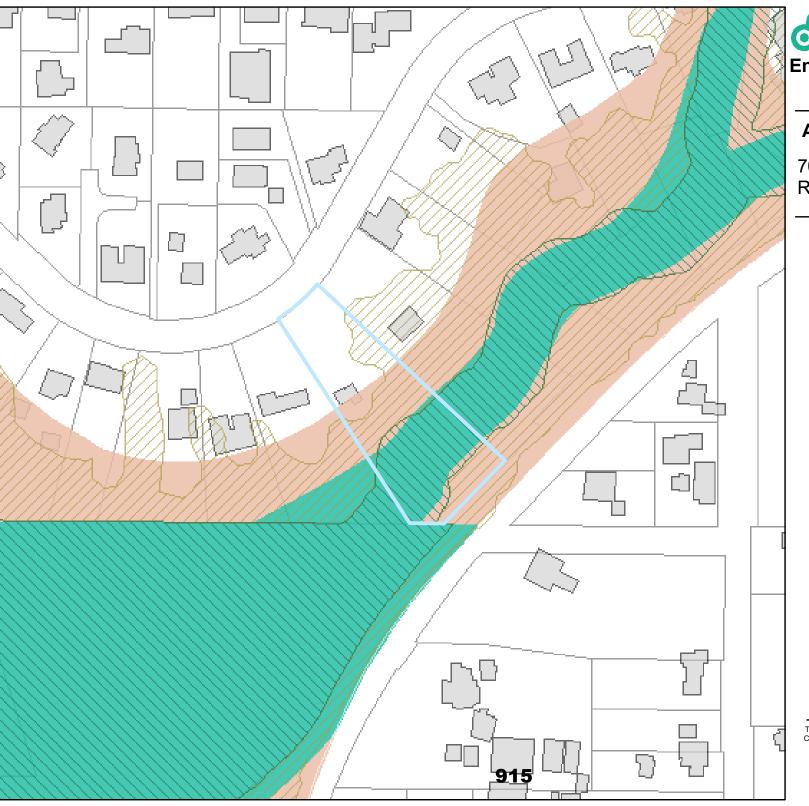
herbaceous

DRAFT

April 20. 2021

The information on the map was derived from digital databases Care was taken in the creation of this map but it is provided "as is". The City of Portland ensures meaningful access to city programs, services, and activities to comply with Civil Rights Title VI and ADA Title II laws and reasonably provides: translation, interpretation, modifications, accommodations, alternative formats, auxiliary aids and services. To request these services, contact 503-823-7700, City TTY 503-823-6868, Relay Service: 711.

95 190 Feet





706 SW Maplecrest R212402

Legend

Draft P Zone - 4-23-2021

Draft C Zone - 4-23-2021

Existing C Zone

Existing P Zone

building footprints

Taxlots

DRAFT

April 23, 2021





Natural Resources

13153 SE Flavel R178532

Legend

taxlots

---- piped stream segment

open stream channel

Wetlands

building footprints

forest

woodland

shrubland

Siliubialiu

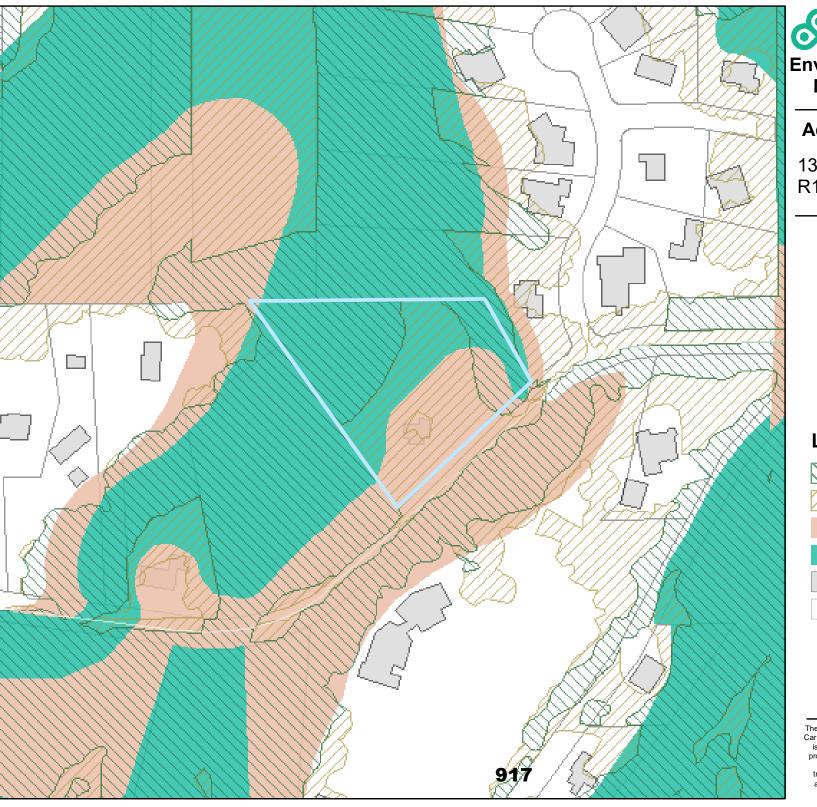
herbaceous

DRAFT

April 20. 2021

The information on the map was derived from digital databases Care was taken in the creation of this map but it is provided "as is". The City of Portland ensures meaningful access to city programs, services, and activities to comply with Civil Rights Title VI and ADA Title II laws and reasonably provides: translation, interpretation, modifications, accommodations, alternative formats, auxiliary aids and services. To request these services, contact 503-823-7700, City TTY 503-823-6868, Relay Service: 711.

105 210 Feet





13153 SE Flavel St R178532

Legend

Draft P Zone - 4-23-2021

Draft C Zone - 4-23-2021

Existing C Zone

Existing P Zone

building footprints

Taxlots

DRAFT

April 23, 2021