





Innovation. Collaboration. Practical Solutions.

City of Portland, Oregon

Environmental Overlay Zone Map Correction Project

Natural Resources - Before

4020 SW Kelly Ave R129336

Legend

taxlots

--- piped stream segment

open stream channel

forest

woodland

shrubland

herbaceous

DRAFT

March 12, 2021

The information on the map was derived from digital databases Care was taken in the creation of this map but it is provided "as is". The City of Portland ensures meaningful access to city programs, services, and activities to comply with Civil Rights Title VI and ADA Title II laws and reasonably provides: translation, interpretation, modifications, accommodations, alternative formats, auxiliary aids and services. To request these services, contact 503-823-7700, City TTY 503-823-6868, Relay Service: 711.

25 50 Feet









Innovation. Collaboration. Practical Solutions.

City of Portland, Oregon

Environmental Overlay Zone Map Correction Project

Natural Resources - After

4020 SW Kelly Ave R129336

Legend

taxlots

--- piped stream segment

— open stream channel

forest

woodland

shrubland

herbaceous

DRAFT

March 12, 2021

The information on the map was derived from digital databases Care was taken in the creation of this map but it is provided "as is". The City of Portland ensures meaningful access to city programs, services, and activities to comply with Civil Rights Title VI and ADA Title II laws and reasonably provides: translation, interpretation, modifications, accommodations, alternative formats, auxiliary aids and services. To request these services, contact 503-823-7700, City TTY 503-823-6868, Relay Service: 711.

25

50 Feet

eet





4020 S Kelly Ave R129336

Legend

Draft P Zone - 4-23-2021
Draft C Zone - 4-23-2021
Existing C Zone

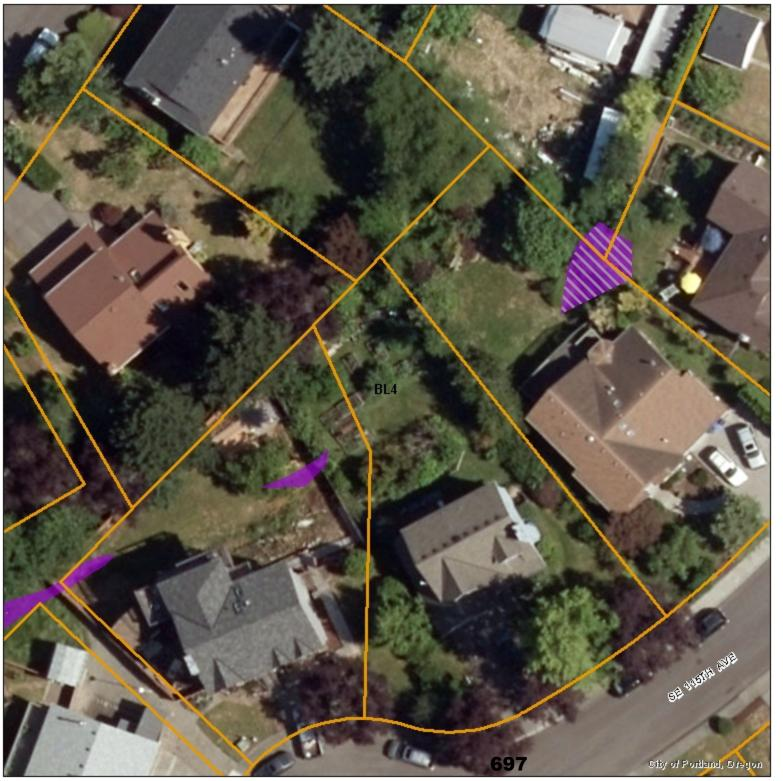
Existing P Zone

building footprints

Taxlots

DRAFT

April 23, 2021





Innovation. Collaboration. Practical Solutions.

City of Portland, Oregon

Environmental Overlay Zone Map Correction Project

Draft Ezones - Before

SE 115th Ave

Legend

taxlots

---- piped stream segment

open stream channel

Existing C Zone

Transition Area

- Harrondon Hod

Draft C Zone

Draft P Zone

DRAFT

March 12, 2021

The information on the map was derived from digital databases. Calle was taken in the creation of this map but it is prouded fasity. The City of Portland ensures meaning full access to obying gams, semices, and activities to comply with Chill Rights. The Viviand ADA fittle library and reasonably proudes: translation, interpretation, modifications, accommodations, after attue formats, any liany acts and semices. To request these semices, contacts 03-823-7000, City TTY SU3-823-6368, Reby Semice: 711.









Innovation. Collaboration. Practical Solutions.

City of Portland, Oregon

Environmental Overlay Zone Map Correction Project

Draft Ezones - After

SE 115th Ave

Maually remove Ezone slivers in areas where mapped patch of woodland vegetation intersects with mapped steep slopes.

Legend

taxlots

--- piped stream segment

---- open stream channel

Transition Area

Draft C Zone

Draft P Zone

DRAFT

March 12, 2021

The Information on the map was derived from digital databases.
Calle was taken in the creation of this map but it is provided "as is". The City of Portian diens resimeaning in laccess to city programs, services, and activities to comply with Citil Rights. The Villand ADA The II laws and reasonably provides: translation, interpretation, modifications, accommodations, afternative formats, any lany aids and services. To request these services, contacts 03-823-7000, City TTY.

S03-823-6368, Reby Service: 711.







6931 SE 115th Ave R227751

Legend

Draft P Zone - 4-23-2021

Draft C Zone - 4-23-2021

Existing C Zone

Existing P Zone

building footprints

Taxlots

DRAFT

April 23, 2021





Environmental Overlay Zone Map Correction Project

Vegetation and Slope

636 SW Maplecrest Dr

Legend

taxlots

steep slopes (25% or more)

forest

woodland

shrubland

Siliubialia

herbaceous

DRAFT

February 19, 2021

The information on the map was derived from digital databases Care was taken in the creation of this map but it is provided "as is". The City of Portland ensures meaningful access to city programs, services, and activities to comply with Civil Rights Title VI and ADA Title II laws and reasonably provides: translation, interpretation, modifications, accommodations, alternative formats, auxiliary aids and services. To request these services, contact 503-823-7700, City TTY 503-823-686, Relay Service: 711.

25 50 Feet









Innovation. Collaboration. Practical Solutions.

City of Portland, Oregon

Environmental Overlay Zone Map Correction Project

Natural Resources - After

636 SW Maplecrest R212397

Remap forest vegetation to exclude trees that are not contiguous to larger forest patch.

Legend

taxlots

---- piped stream segment

open stream channel

Wetlands

forest

woodland

shrubland

herbaceous

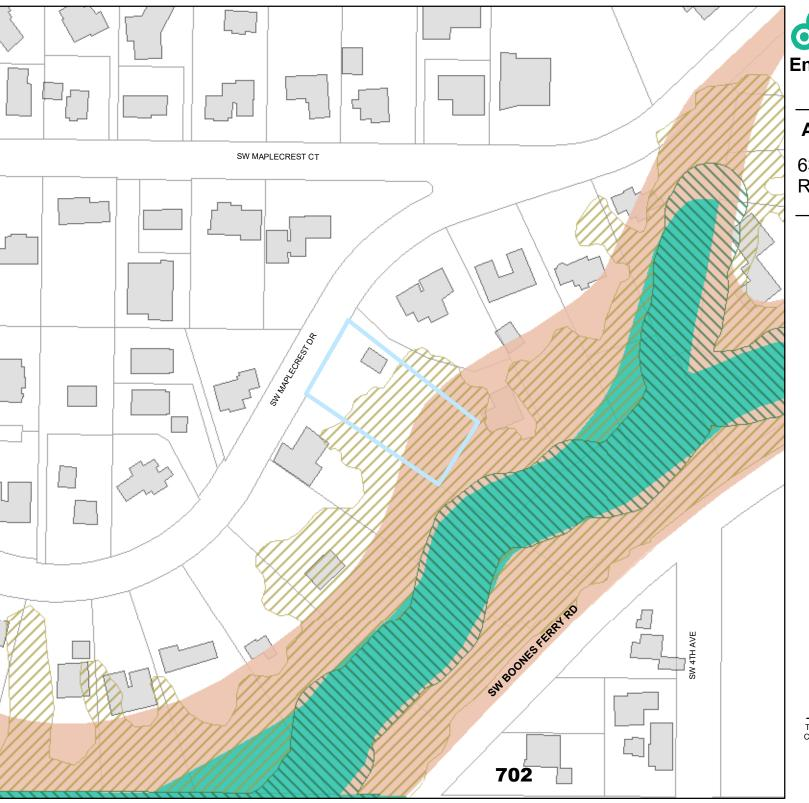
DRAFT

March 18, 2021

The information on the map was derived from digital databases Care was taken in the creation of this map but it is provided "as is". The City of Portland ensures meaningful access to city programs, services, and activities to comply with Civil Rights Title VI and ADA Title II laws and reasonably provides: translation, interpretation, modifications, accommodations, alternative formats, auxiliary aids and services. To request these services, contact 503-823-7700, City TTY 503-823-6868, Relay Service: 711.

25 50 Feet







636 SW Maplecrest Dr R212397

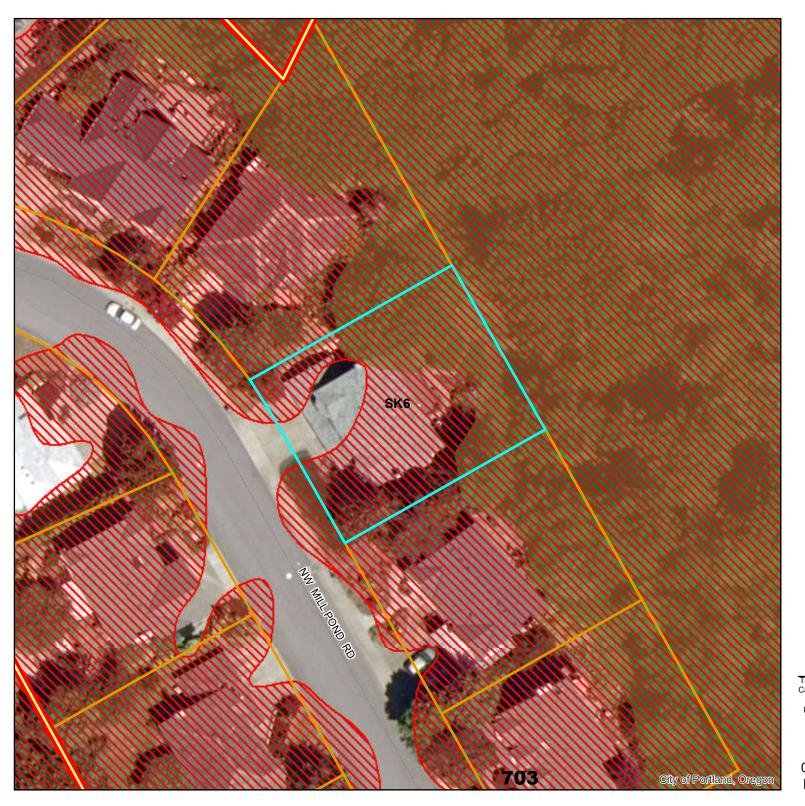
Legend

_	
	Draft P Zone - 4-23-2021
	Draft C Zone - 4-23-2021
	Existing C Zone
	Existing P Zone
	building footprints

Taxlots

DRAFT

April 23, 2021





Environmental Overlay Zone Map Correction Project

Vegetation and Slope

2734 NW Mill Pond Rd

Legend

taxlots

steep slopes (25% or more)

forest

woodland

shrubland

herbaceous

DRAFT

January 4, 2021

The information on the map was derived from digital databases Care was taken in the creation of this map but it is provided "as is". The City of Portland ensures meaningful access to city programs, services, and activities to comply with Civil Rights Title VI and ADA Title II laws and reasonably provides: translation, interpretation, modifications, accommodations, alternative formats, auxiliary aids and services. To request these services, contact 503-823-7700, City TTY 503-823-686, Relay Service: 711.

25 50 Feet







 $\frac{\text{Innovation. Collaboration. Practical Solutions.}}{\textit{City of Portland, Oregon}}$

Environmental Overlay Zone Map Correction Project

Natural Resources - After

2734 NW Mill Pond Rd R218756

Remap forest vegetation to follow the drip line of the vegetation and to exclude trees that are not contiguous.

Legend

taxlots

---- piped stream segment

open stream channel

Wetlands

forest

woodland

shrubland

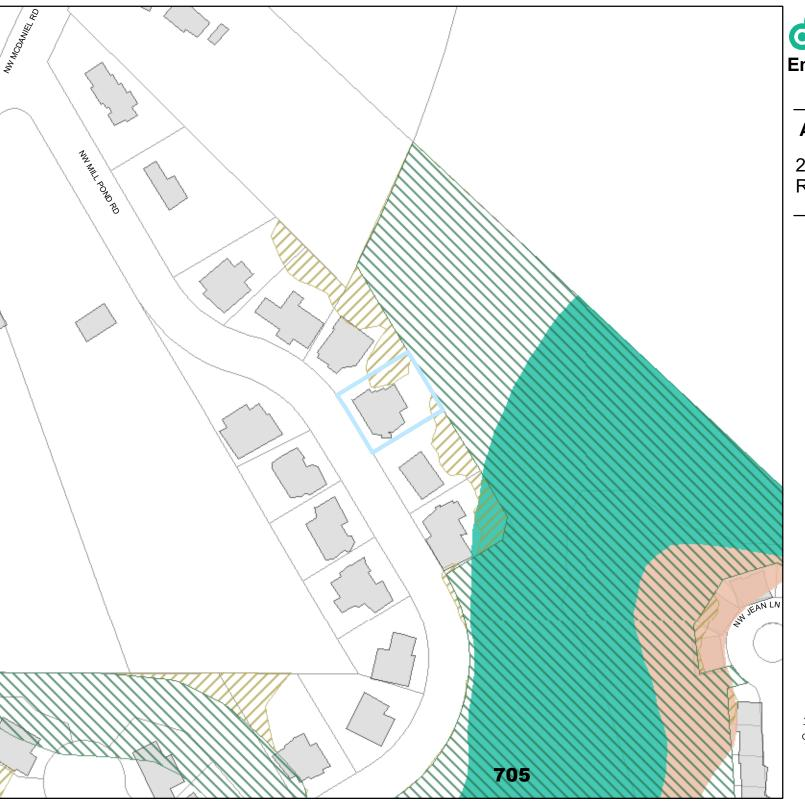
herbaceous

DRAFT

March 18, 2021

The information on the map was derived from digital databases Care was taken in the creation of this map but it is provided "as is". The City of Portland ensures meaningful access to city programs, services, and activities to comply with Civil Rights Title VI and ADA Title II laws and reasonably provides: translation, interpretation, modifications, accommodations, alternative formats, auxiliary aids and services. To request these services, contact 503-823-7700, City TTY 503-823-6868, Relay Service: 711.







2734 NW Milll Pond Rd R218756

Legend

Draft P Zone - 4-23-2021

Draft C Zone - 4-23-2021

Existing C Zone

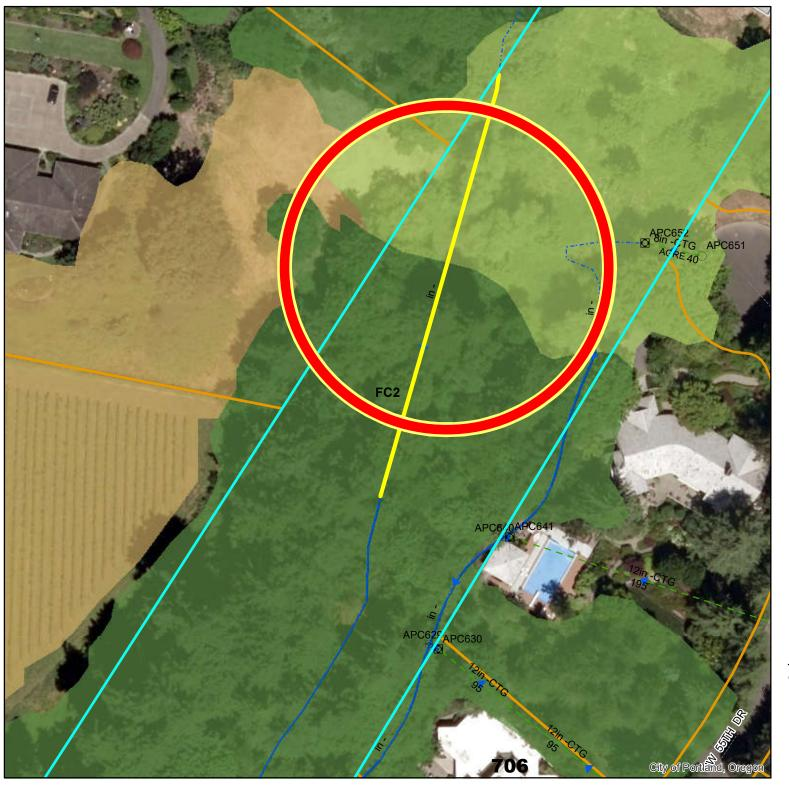
Existing P Zone

building footprints

Taxlots

DRAFT

April 23, 2021







Innovation. Collaboration. Practical Solutions.

City of Portland, Oregon

Environmental Overlay Zone Map Correction Project

Natural Resources - After

5514 SW Hewett Blvd R327235

Add stream segment that was observed by a BDS staff member during a recent site visit.

Legend

StreamEdit 5514SWHewett

taxlots

----- piped stream segment

open stream channel

Wetlands

vveiland

forest

woodland

shrubland

herbaceous

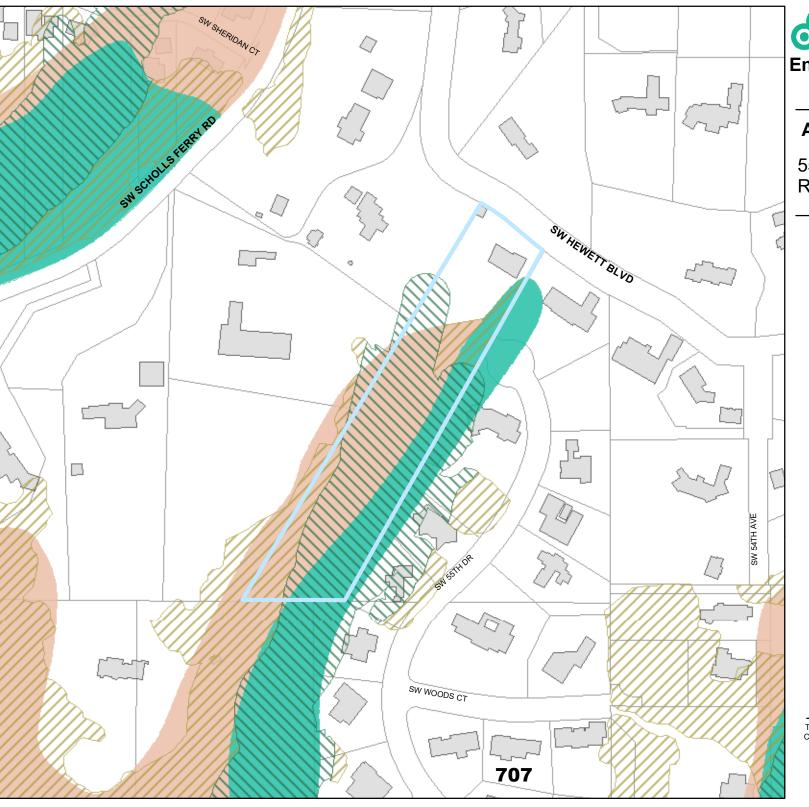
DRAFT

March 18, 2021

The information on the map was derived from digital databases Care was taken in the creation of this map but it is provided "as is". The City of Portland ensures meaningful access to city programs, services, and activities to comply with Civil Rights Title VI and ADA Title II laws and reasonably provides: translation, interpretation, modifications, accommodations, alternative formats, auxiliary aids and services. To request these services, contact 503-823-7700, City TTY 503-823-6868, Relay Service: 711.

45 90 Feet







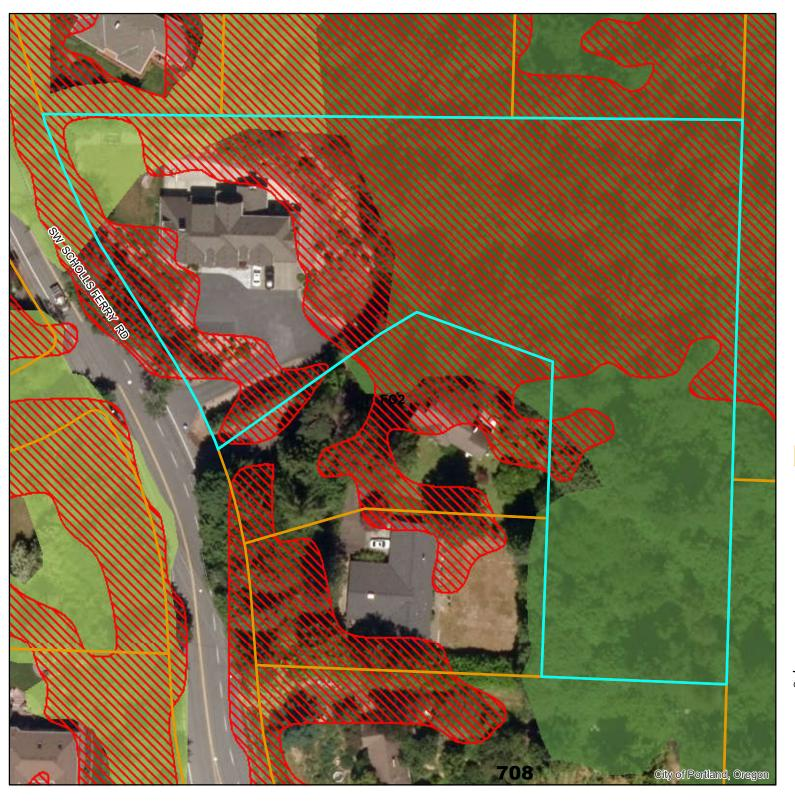
5514 SW Hewett Blvd R327235

Legend

- Draft P Zone 4-23-2021
- Draft C Zone 4-23-2021
- Existing C Zone
- Existing P Zone
- building footprints
- Taxlots

DRAFT

April 23, 2021







Innovation. Collaboration. Practical Solutions.

City of Portland, Oregon

Environmental Overlay Zone Map Correction Project

Vegetation and Slope

3306 SW Scholls Ferry Rd

Legend

taxlots

steep slopes (25% or more)

forest

woodland

shrubland

herbaceous

DRAFT

February 24, 2021

The information on the map was derived from digital databases Care was taken in the creation of this map but it is provided "as is". The City of Portland ensures meaningful access to city programs, services, and activities to comply with Civil Rights Title VI and ADA Title II laws and reasonably provides: translation, interpretation, modifications, accommodations, alternative formats, auxiliary aids and services. To request these services, contact 503-823-7700, City TTY 503-823-6868, Relay Service: 711.

45 90 Feet





Bureau of Planning and Sustainability Innovation. Collaboration. Practical Solutions.

City of Portland, Oregon

Environmental Overlay Zone Map Correction Project

Natural Resources - After 3306 SW Scholls Ferry R327367


Remap edge of forest to exclude woodland vegetation near the edge of the forest near SE corner of the lot.

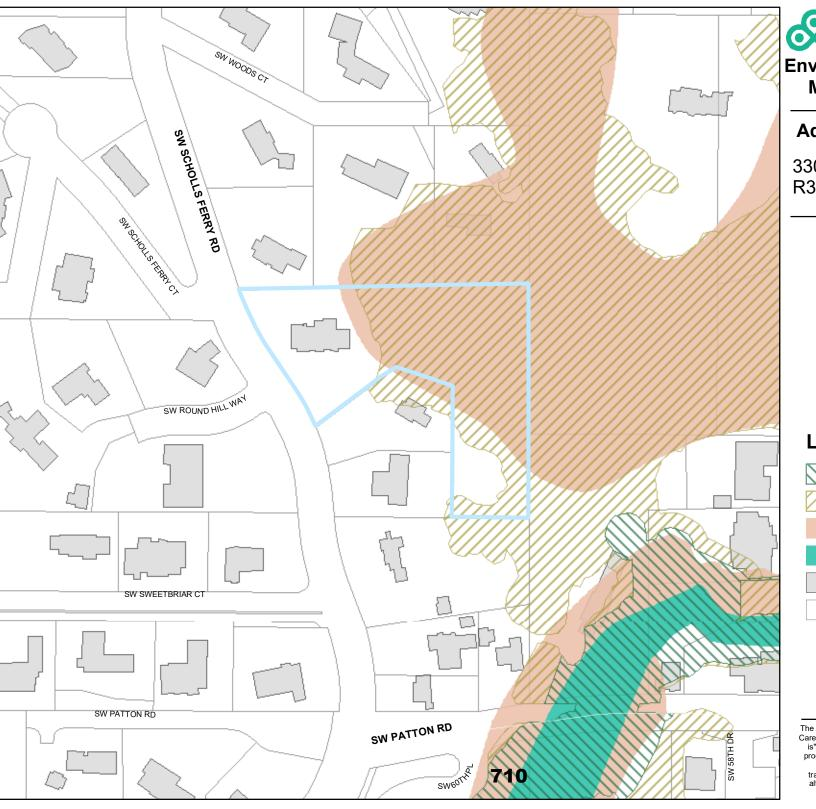
Legend

taxlots
forest
woodland
shrubland
herbaceous

DRAFT

March 23, 2021







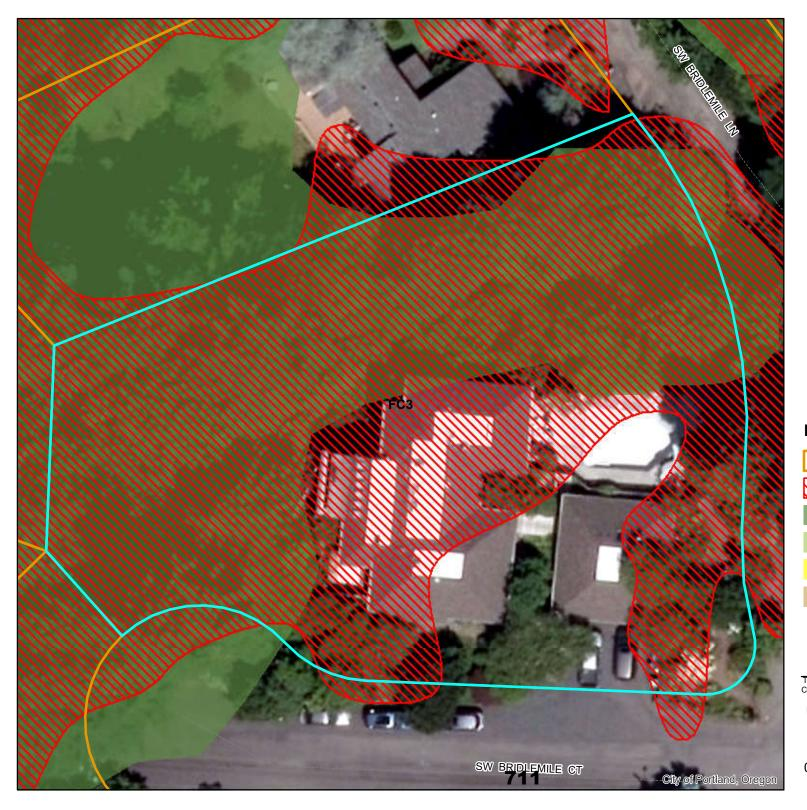
3306 SW Scholls Ferry R327367

Legend

- Draft P Zone 4-23-2021
- Draft C Zone 4-23-2021
- Existing C Zone
- Existing P Zone
- building footprints
- Taxlots

DRAFT

April 23, 2021





Environmental Overlay Zone Map Correction Project

Vegetation and Slope

3901 SW Bridlemile Ct

Legend

taxlots

steep slopes (25% or more)

forest

woodland

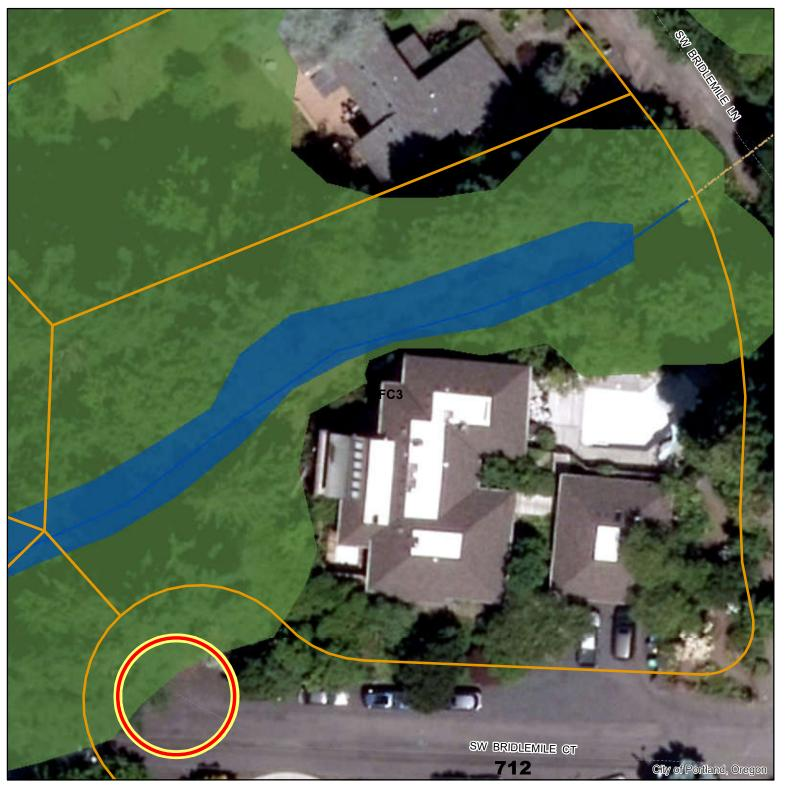
shrubland

herbaceous

DRAFT

March 23, 2021

The information on the map was derived from digital databases Care was taken in the creation of this map but it is provided "as is". The City of Portland ensures meaningful access to city programs, services, and activities to comply with Civil Rights Title VI and ADA Title II laws and reasonably provides: translation, interpretation, modifications, accommodations, alternative formats, auxiliary aids and services. To request these services, contact 503-823-7700, City TTY 503-823-6868, Relay Service: 711.





Environmental Overlay Zone Map Correction Project

Natural Resources - After

3901 SW Bridlemile Ct R327599

Remap edge of forest canopy.

Legend

taxlots

piped stream segment

open stream channel

Wetlands

forest

woodland

woodiand

shrubland

herbaceous

DRAFT

March 23, 2021

The information on the map was derived from digital databases Care was taken in the creation of this map but it is provided "as is". The City of Portland ensures meaningful access to city programs, services, and activities to comply with Civil Rights Title VI and ADA Title II laws and reasonably provides: translation, interpretation, modifications, accommodations, alternative formats, auxiliary aids and services. To request these services, contact 503-823-7700, City TTY 503-823-6868, Relay Service: 711.





3901 SW Bridlemile Ct R327599

Legend

Draft P Zone - 4-23-2021

Draft C Zone - 4-23-2021

Existing C Zone

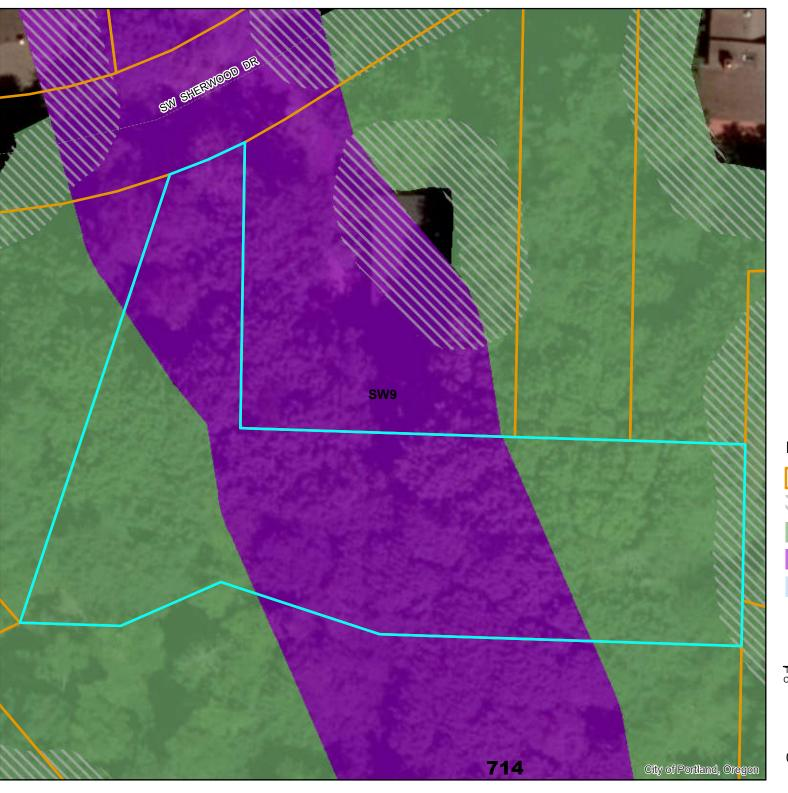
Existing P Zone

building footprints

Taxlots

DRAFT

April 23, 2021





Environmental Overlay Zone Map Correction Project

Draft Ezones

SW Sherwood Dr R300182

Legend

taxlots

Transition Area

Draft C Zone

Draft P Zone

Draft S Zone

DRAFT

March 23, 2021

The information on the map was derived from digital databases Care was taken in the creation of this map but it is provided "as is". The City of Portland ensures meaningful access to city programs, services, and activities to comply with Civil Rights Title VI and ADA Title II laws and reasonably provides: translation, interpretation, modifications, accommodations, alternative formats, auxiliary aids and services. To request these services, contact 503-823-7700, City TTY 503-823-6868, Relay Service: 711.







Environmental Overlay Zone Map Correction Project

SW Nottingham and SW Sherwood Convert area of protection zone to conservation to preserve buildable area and delete stream segments uphill of stream headwater that was located during site visit.

Legend

StreamEdit_SWNottinghamDr

taxlots

Carve_Outs_2019_1_9

--- piped stream segment

open stream channel

Wetlands

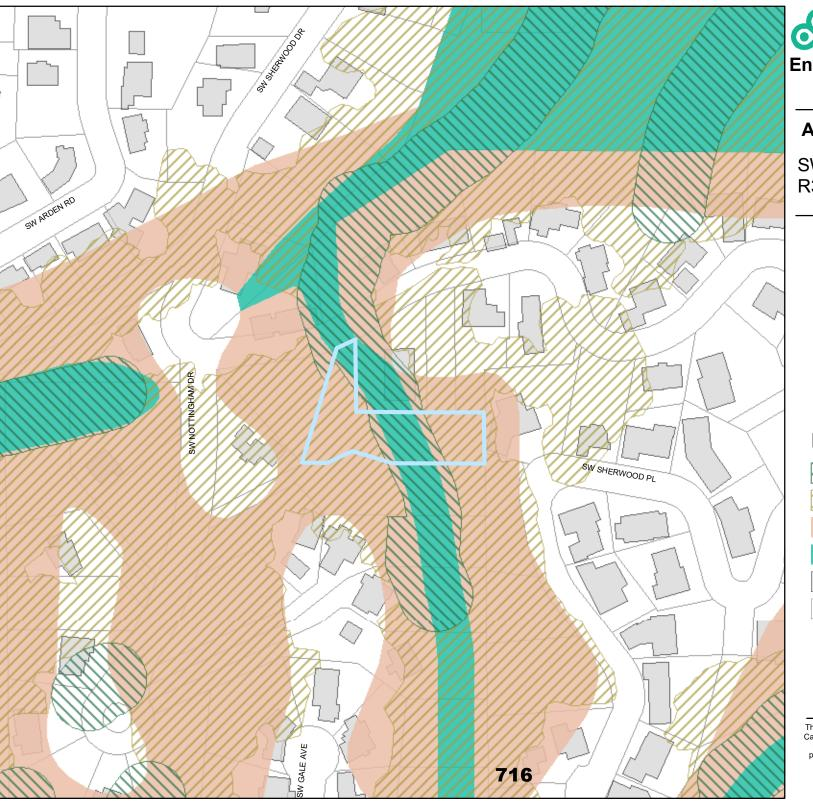
DRAFT

March 23, 2021

The information on the map was derived from digital databases Care was taken in the creation of this map but it is provided "as is". The City of Portland ensures meaningful access to city programs, services, and activities to comply with Civil Rights Title VI and ADA Title II laws and reasonably provides: translation, interpretation, modifications, accommodations, alternative formats, auxiliary aids and services. To request these services, contact 503-823-7700, City TTY 503-823-6868, Relay Service: 711.

40 80 Feet







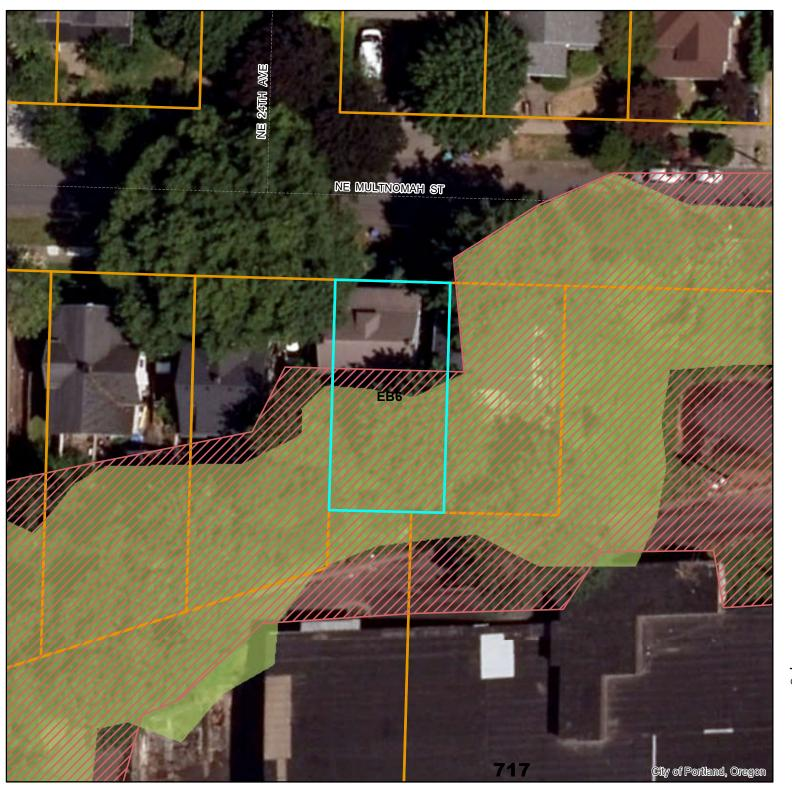
SW Nottingham Dr R300182

Legend

- Draft P Zone 4-23-2021
- Draft C Zone 4-23-2021
- Existing C Zone
- Existing P Zone
- building footprints
- Taxlots

DRAFT

April 23, 2021





Environmental Overlay Zone Map Correction Project

Vegetation

2404 NE Multnomah St

Legend

Special Habitat Areas (SHAs

taxlots

forest

woodland

shrubland

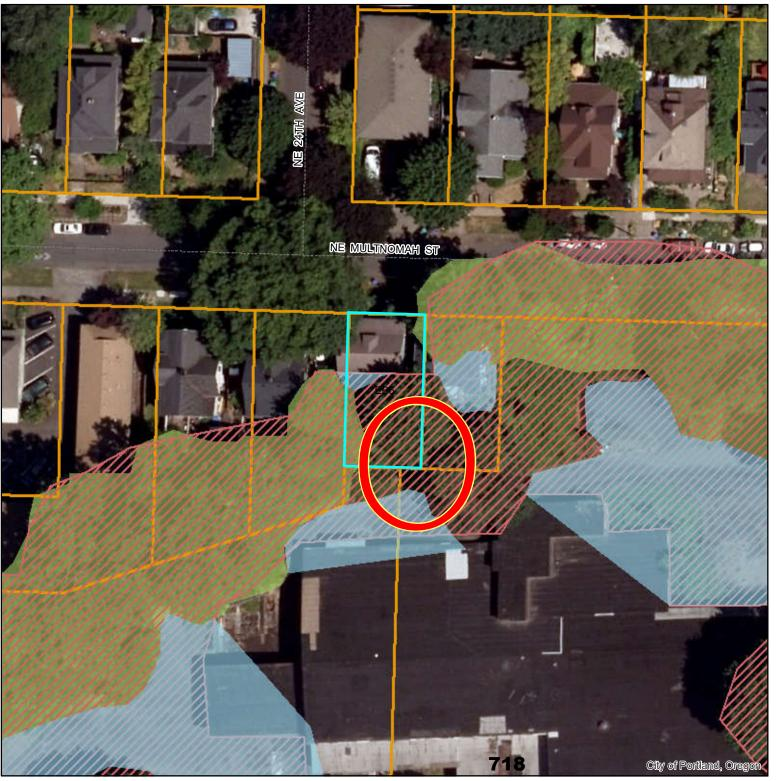
herbaceous

DRAFT

January 4, 2021

The information on the map was derived from digital databases Care was taken in the creation of this map but it is provided "as is". The City of Portland ensures meaningful access to city programs, services, and activities to comply with Civil Rights Title VI and ADA Title II laws and reasonably provides: translation, interpretation, modifications, accommodations, alternative formats, auxiliary aids and services. To request these services, contact 503-823-7700, City TTY 503-823-6868, Relay Service: 711.









Innovation. Collaboration. Practical Solutions.

City of Portland, Oregon

Environmental Overlay Zone Map Correction Project

Natural Resources - After 2404 NE Multnomah St R182000

Remap woodland vegetation. Edit Sullivan's Gulch SHA to exclude non-vegetated areas, such as pavement and buildings.

Legend

SHAEdit_Sullivans

Special Habitat Areas (SHAs)

taxlots

forest

woodland

shrubland

herbaceous

DRAFT

January 11, 2021

The information on the map was derived from digital databases Care was taken in the creation of this map but it is provided "as is". The City of Portland ensures meaningful access to city programs, services, and activities to comply with Civil Rights Title VI and ADA Title II laws and reasonably provides: translation, interpretation, modifications, accommodations, alternative formats, auxiliary aids and services. To request these services, contact 503-823-7700, City TTY 503-823-6868, Relay Service: 711.

30 60 Feet





Environmental Overlay Zone Map Correction Project

Address:

2404 NE Multnomah St R182000

Legend

Draft P Zone - 4-23-2021
Draft C Zone - 4-23-2021
Existing C Zone
Existing P Zone
building footprints
Taxlots

DRAFT

April 23, 2021





Environmental Overlay Zone Map Correction Project

Vegetation and Slope

3144 SW Cascade Terrace

Legend

taxlots

steep slopes (25% or more)

forest

woodland

shrubland

herbaceous

DRAFT

January 12, 2021

The information on the map was derived from digital databases Care was taken in the creation of this map but it is provided "as is". The City of Portland ensures meaningful access to city programs, services, and activities to comply with Civil Rights Title VI and ADA Title II laws and reasonably provides: translation, interpretation, modifications, accommodations, alternative formats, auxiliary aids and services. To request these services, contact 503-823-7700, City TTY 503-823-686, Relay Service: 711.









Innovation. Collaboration. Practical Solutions.

City of Portland, Oregon

Environmental Overlay Zone Map Correction Project

Natural Resources - After 319 NW Royal Blvd R111978

Remap vegetation to exclude areas of shadow from the mapped forest patch.

Legend

taxlots

---- piped stream segment

open stream channel

Wetlands

forest

woodland

shrubland

herbaceous

DRAFT

January 15, 2021

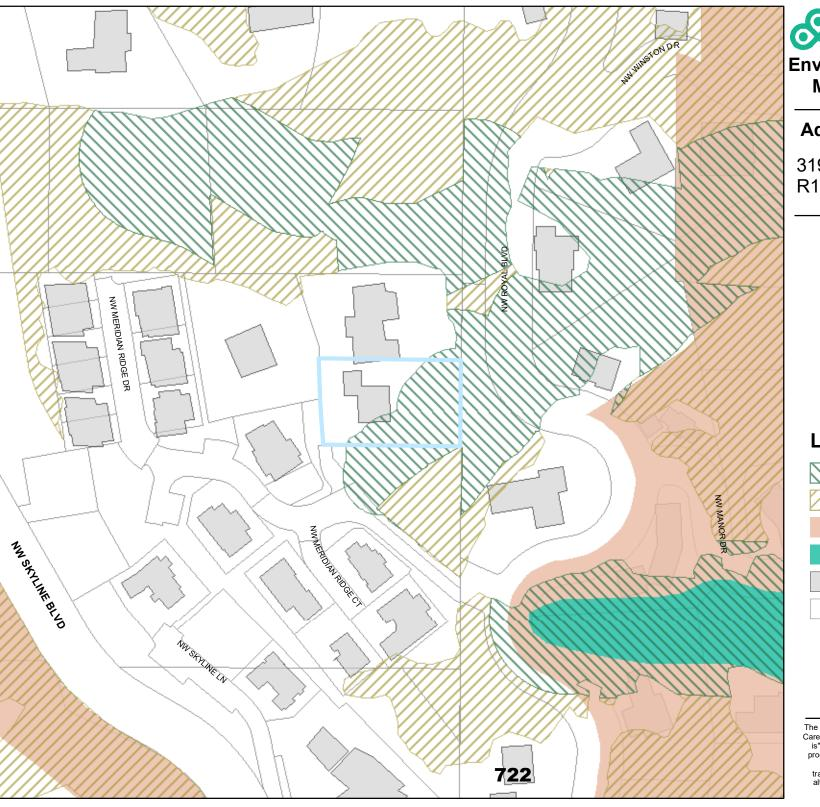
The information on the map was derived from digital databases.

Cale was taken in the creation of this map but it is prouded fasity. The City of Portland ensures meaning full access to obying gams, semices, and activities to comply with Chill Rights. The Viviand ADA fittle library and reasonably proudes: translation, interpretation, modifications, accommodations, after attue formats, any liany acts and semices. To request these semices, contacts CIS-8-23-7000, City TTY.

SIS-8-23-6368, Reby Semice: 711.

303-023-0000, Relay Sellince: n D 20 40 Feet







319 NW Royal Blvd R111978

Legend

Draft P Zone - 4-23-2021 Draft C Zone - 4-23-2021

Existing C Zone

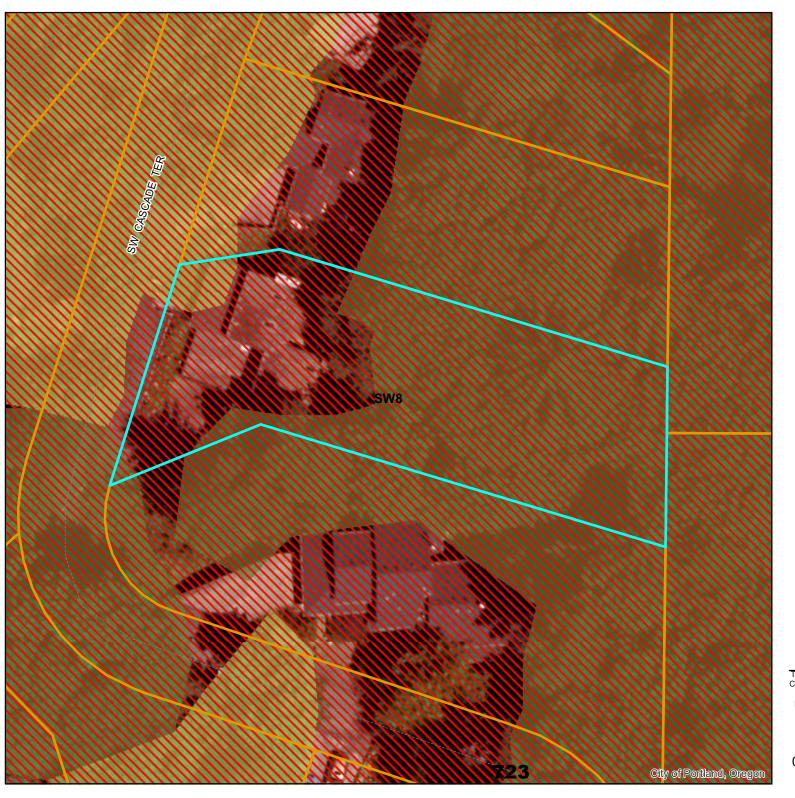
Existing P Zone

building footprints

Taxlots

DRAFT

April 23, 2021





Environmental Overlay Zone Map Correction Project

Vegetation and Slope

3144 SW Cascade Terrace

Legend

taxlots

steep slopes (25% or more)

forest

woodland

shrubland

herbaceous

DRAFT

January 12, 2021

The information on the map was derived from digital databases Care was taken in the creation of this map but it is provided "as is". The City of Portland ensures meaningful access to city programs, services, and activities to comply with Civil Rights Title VI and ADA Title II laws and reasonably provides: translation, interpretation, modifications, accommodations, alternative formats, auxiliary aids and services. To request these services, contact 503-823-7700, City TTY 503-823-6868, Relay Service: 711.









Innovation. Collaboration. Practical Solutions.

City of Portland, Oregon

Environmental Overlay Zone Map Correction Project

Natural Resources - After 3144 SW Cascade Terrace R305038

Delete segment of stream. Head water of stream was located at a point that is parallel to the western edge of the house. Remap edge of forest to follow drip line of trees.

Legend

StreamEdit 3144CascadeTer

taxlots

--- piped stream segment

open stream channel

Wetlands

forest

woodland

shrubland

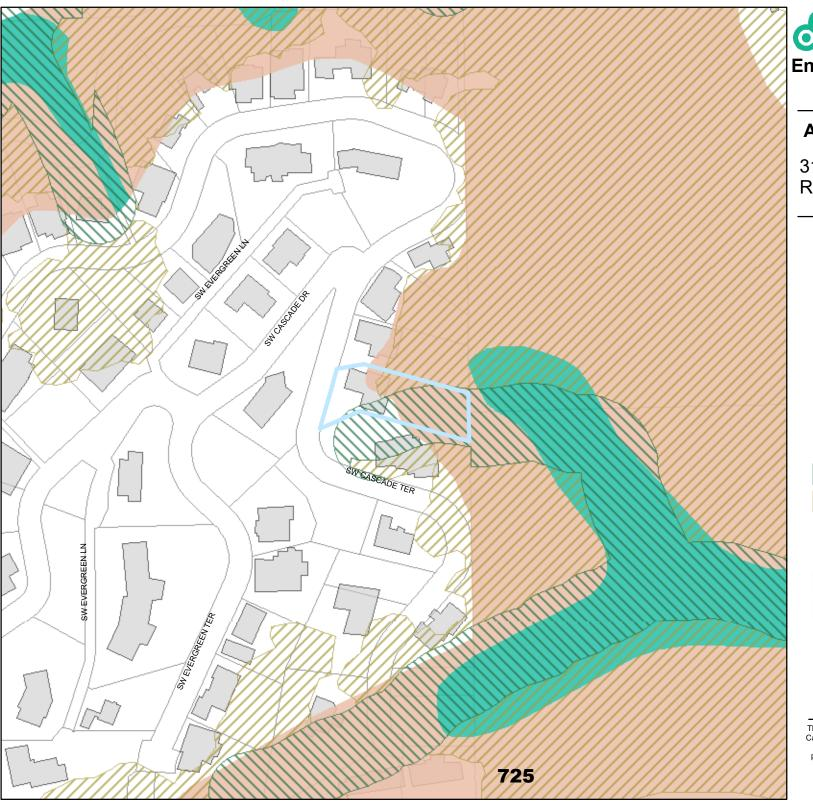
herbaceous

DRAFT

January 15, 2021

The information on the map was derived from digital databases Care was taken in the creation of this map but it is provided "as is". The City of Portland ensures meaningful access to city programs, services, and activities to comply with Civil Rights Title VI and ADA Title II laws and reasonably provides: translation, interpretation, modifications, accommodations, alternative formats, auxiliary aids and services. To request these services, contact 503-823-7700, City TTY 503-823-6868, Relay Service: 711.







3144 SW Cascade Ter R305038

Legend

Draft P Zone - 4-23-2021

Draft C Zone - 4-23-2021

Existing C Zone

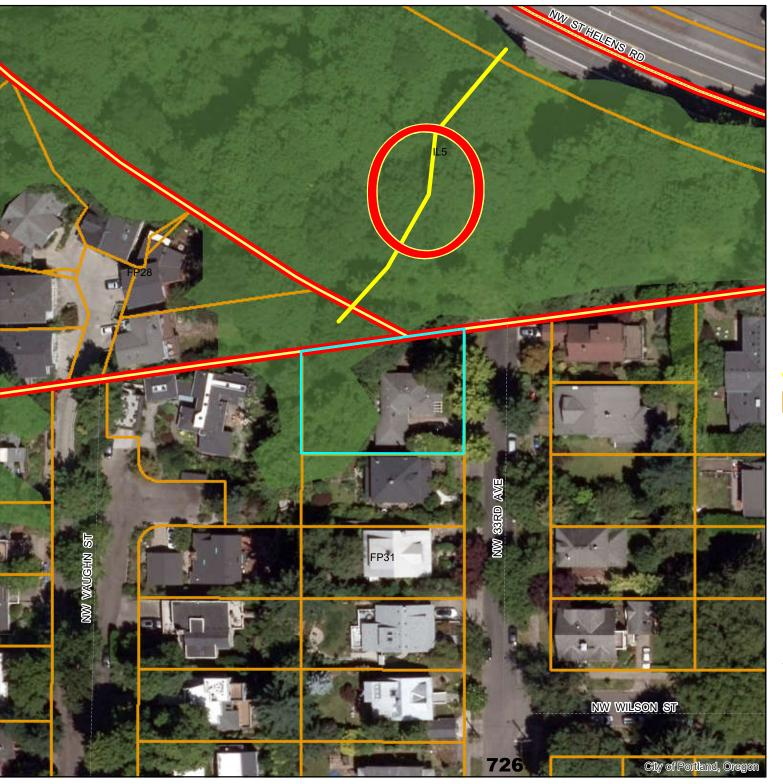
Existing P Zone

building footprints

Taxlots

DRAFT

April 23, 2021





 $\frac{\text{Innovation. Collaboration. Practical Solutions.}}{\textit{City of Portland, Oregon}}$

Environmental Overlay Zone Map Correction Project

Natural Resources - After 2133 NW 33rd Ave R307918

Add previously unmapped stream to inventory.

Legend

StreamEdit 2425NWStHelens

taxlots

---- piped stream segment

open stream channel

Wetlands

forest

woodland

shrubland

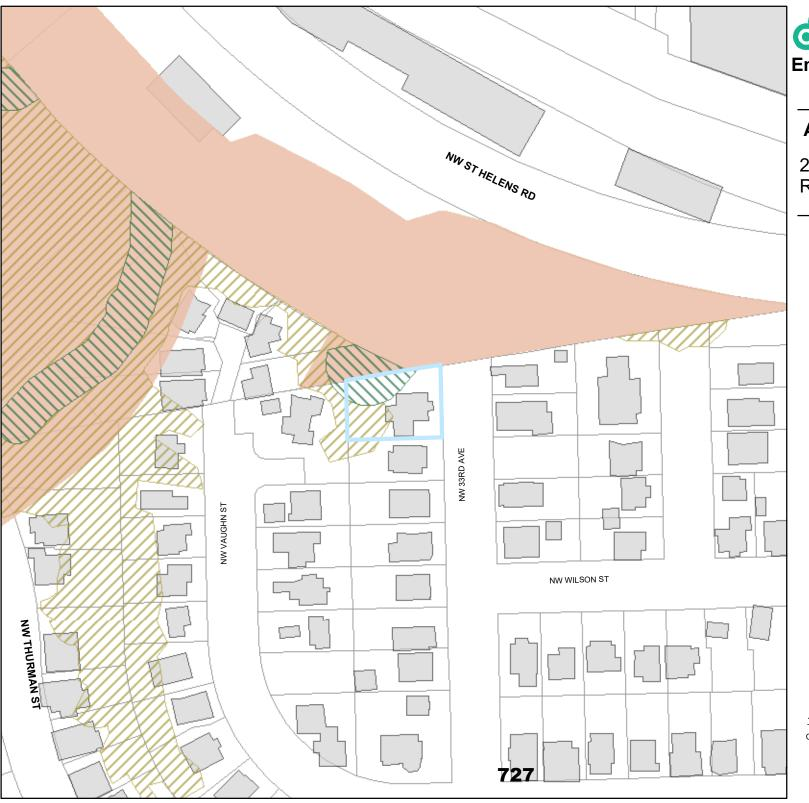
herbaceous

DRAFT

January 15, 2021

The information on the map was derived from digital databases Care was taken in the creation of this map but it is provided "as is". The City of Portland ensures meaningful access to city programs, services, and activities to comply with Civil Rights Title VI and ADA Title II laws and reasonably provides: translation, interpretation, modifications, accommodations, alternative formats, auxiliary aids and services. To request these services, contact 503-823-7700, City TTY 503-823-6868, Relay Service: 711.

45 90 Feet





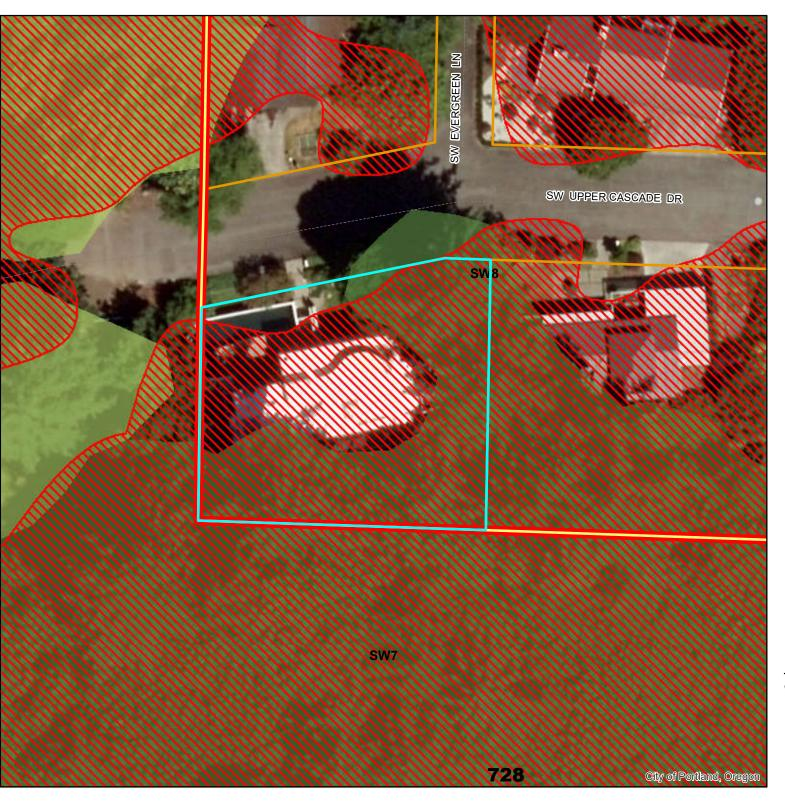
2133 NW 33rd Ave R307918

Legend

Draft P Zone - 4-23-2021
Draft C Zone - 4-23-2021
Existing C Zone
Existing P Zone
building footprints
Taxlots

DRAFT

April 23, 2021





Environmental Overlay Zone Map Correction Project

Vegetation and Slope

3232 SW Upper Cascade Dr

Legend

taxlots

steep slopes (25% or more)

forest

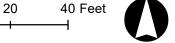
woodland

shrubland

herbaceous

DRAFT

January 4, 2021









Innovation. Collaboration. Practical Solutions.

City of Portland, Oregon

Environmental Overlay Zone Map Correction Project

Natural Resources - After

3232 SW Upper Cascade Dr

Exclude trees from mapped forest patch.

Legend

taxlots

forest

woodland

shrubland

herbaceous

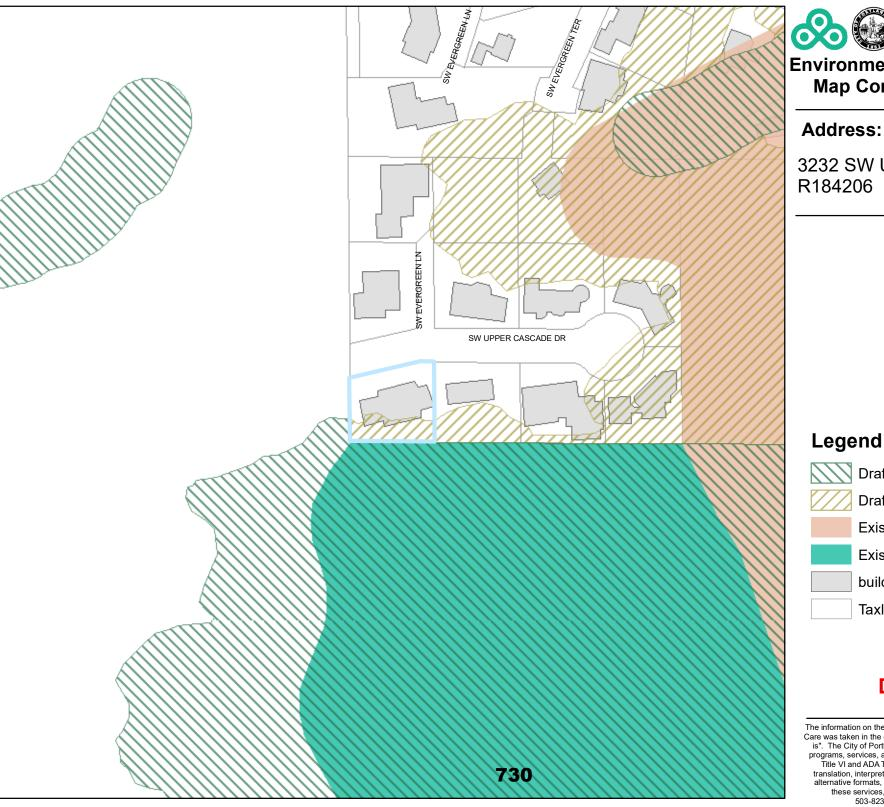
DRAFT

January 27, 2021

The information on the map was derived from digital databases Care was taken in the creation of this map but it is provided "as is". The City of Portland ensures meaningful access to city programs, services, and activities to comply with Civil Rights Title VI and ADA Title II laws and reasonably provides: translation, interpretation, modifications, accommodations, alternative formats, auxiliary aids and services. To request these services, contact 503-823-7700, City TTY 503-823-686, Relay Service: 711.

15 30 Feet





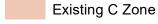


3232 SW Upper Cascade Dr R184206

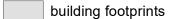
Legend

////	Draft P Zone - 4-23-202
///	Draft C Zone - 4-23-202











DRAFT

April 23, 2021





Environmental Overlay Zone Map Correction Project

Vegetation and Slope

11904 SW 12TH PL

Legend

taxlots

steep slopes (25% or more)

forest

woodland

shrubland

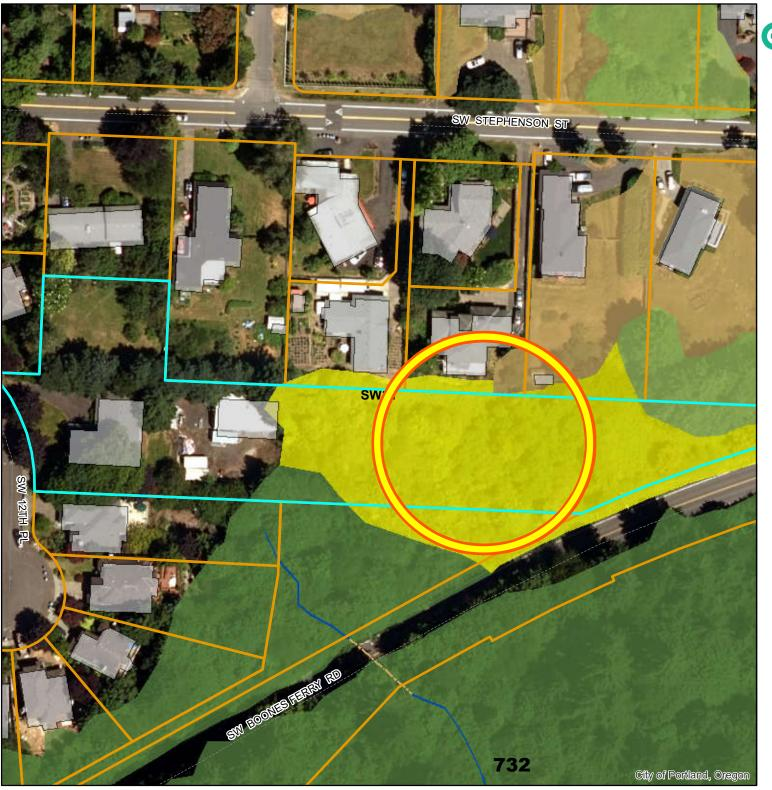
herbaceous

DRAFT

April 6. 2021

The information on the map was derived from digital databases Care was taken in the creation of this map but it is provided "as is". The City of Portland ensures meaningful access to city programs, services, and activities to comply with Civil Rights Title VI and ADA Title II laws and reasonably provides: translation, interpretation, modifications, accommodations, alternative formats, auxiliary aids and services. To request these services, contact 503-823-7700, City TTY 503-823-6868, Relay Service: 711.

60 120 Feet





Environmental Overlay Zone Map Correction Project

Natural Resources - After 11904 SW 12th PI R331608

Reclassify vegetation as shrubland.

Legend

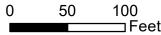
Wetlands
----- piped stream segment
---- open stream channel
building footprints
forest
woodland
shrubland

DRAFT

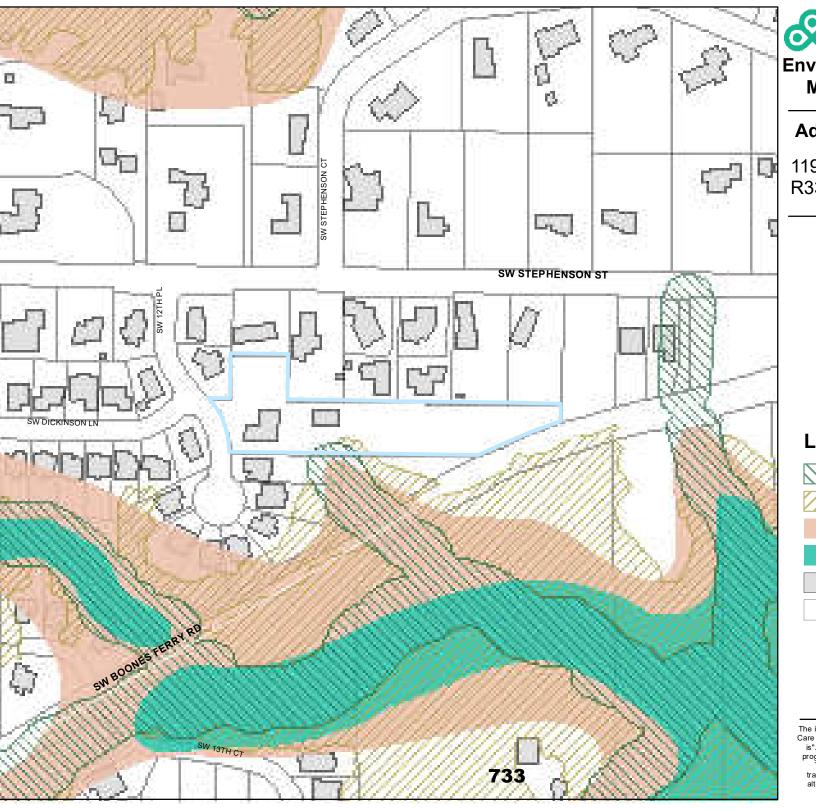
April 9, 2021

herbaceous

taxlots









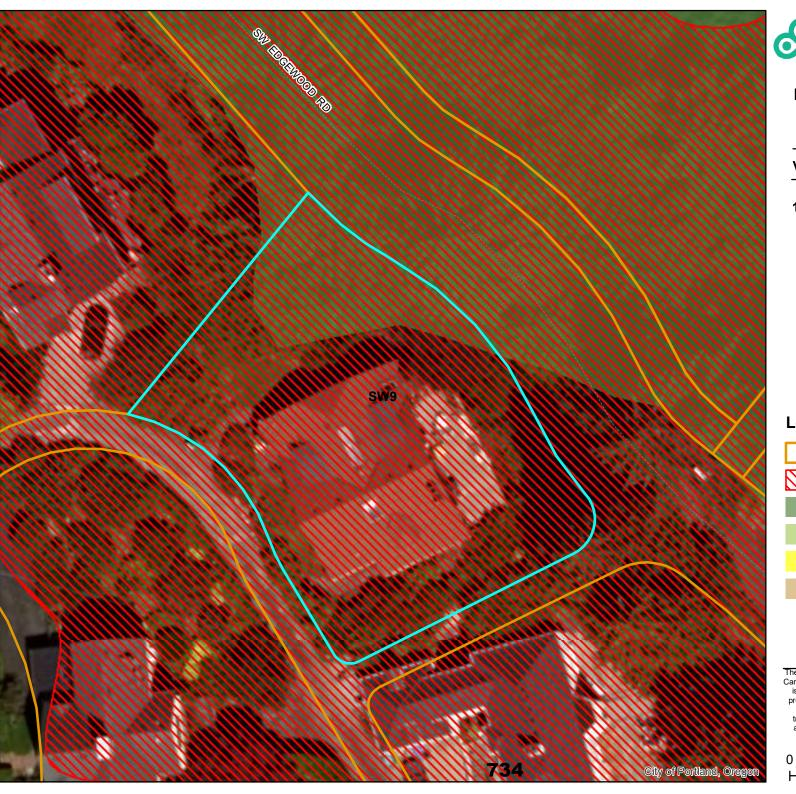
11904 SW 12th PI R331608

Legend

- Draft P Zone 4-23-2021
- Draft C Zone 4-23-2021
- Existing C Zone
- Existing P Zone
- building footprints
- Taxlots

DRAFT

April 23, 2021





Environmental Overlay Zone Map Correction Project

Vegetation and Slope

1831 SW Edgewood

Legend

taxlots

steep slopes (25% or more)

2000 Siopes (2070

forest

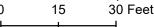
woodland

shrubland

herbaceous

DRAFT

April 6. 2021









Environmental Overlay Zone Map Correction Project

Natural Resources - After

1831 SW Edgewood R269466

Remap edge of forest to better follow dripline of trees.

Legend

taxlots

forest

woodland

shrubland

herbaceous

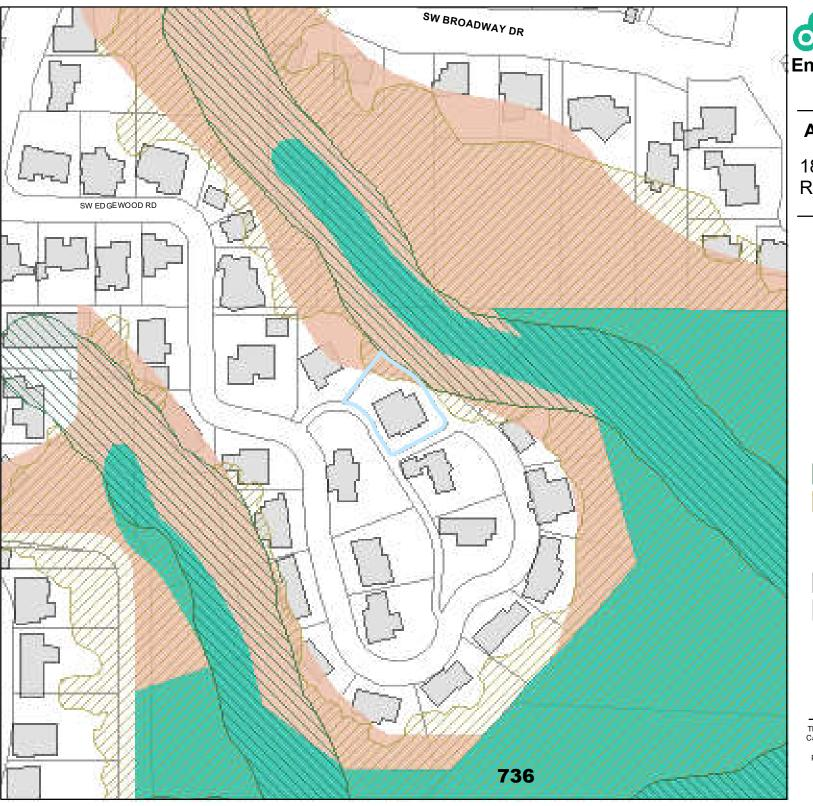
DRAFT

April 6. 2021

The information on the map was derived from digital databases Care was taken in the creation of this map but it is provided "as is". The City of Portland ensures meaningful access to city programs, services, and activities to comply with Civil Rights Title VI and ADA Title II laws and reasonably provides: translation, interpretation, modifications, accommodations, alternative formats, auxiliary aids and services. To request these services, contact 503-823-7700, City TTY 503-823-6868, Relay Service: 711.

) 20 40 Feet







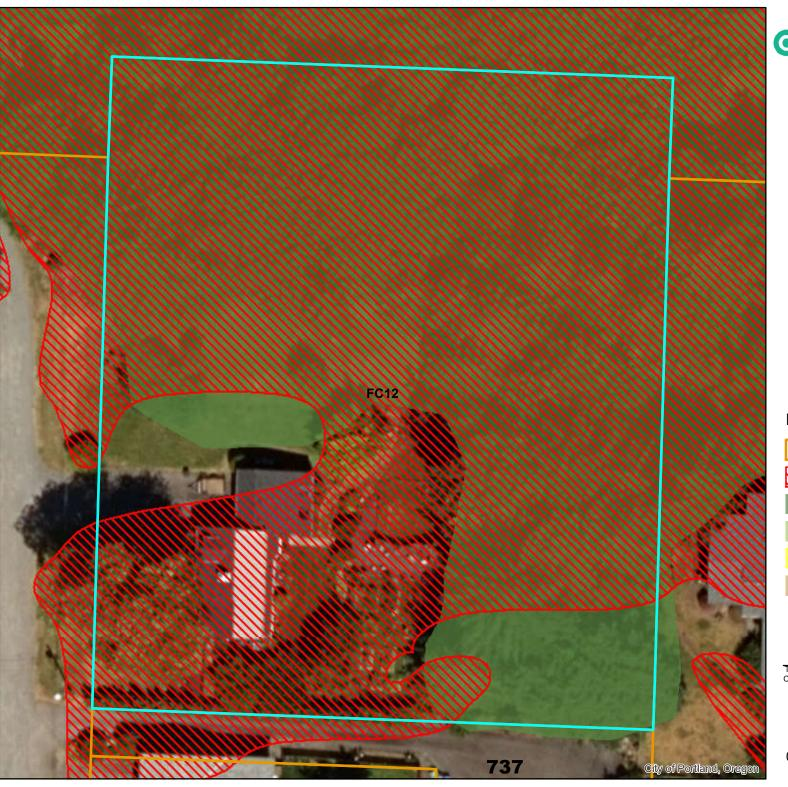
1831 SW Edgewood Rd R269466

Legend

- Draft P Zone 4-23-2021
- Draft C Zone 4-23-2021
- Existing C Zone
- Existing P Zone
- building footprints
- Taxlots

DRAFT

April 23, 2021





Environmental Overlay Zone Map Correction Project

Vegetation and Slope

10824 SW 57th Ave

Legend

taxlots

steep slopes (25% or more)

forest

woodland

shrubland

herbaceous

DRAFT

April 6. 2021

The information on the map was derived from digital databases Care was taken in the creation of this map but it is provided "as is". The City of Portland ensures meaningful access to city programs, services, and activities to comply with Civil Rights Title VI and ADA Title II laws and reasonably provides: translation, interpretation, modifications, accommodations, alternative formats, auxiliary aids and services. To request these services, contact 503-823-7700, City TTY 503-823-6868, Relay Service: 711.

40 Feet 20







Environmental Overlay Zone Map Correction Project

Natural Resources - After 10824 SW 57th Ave R145692

Remap forest vegetation to follow the dripline of the forest canopy.

Legend

Wetlands

piped stream segment

open stream channel

building footprints

forest

woodland
shrubland
herbaceous

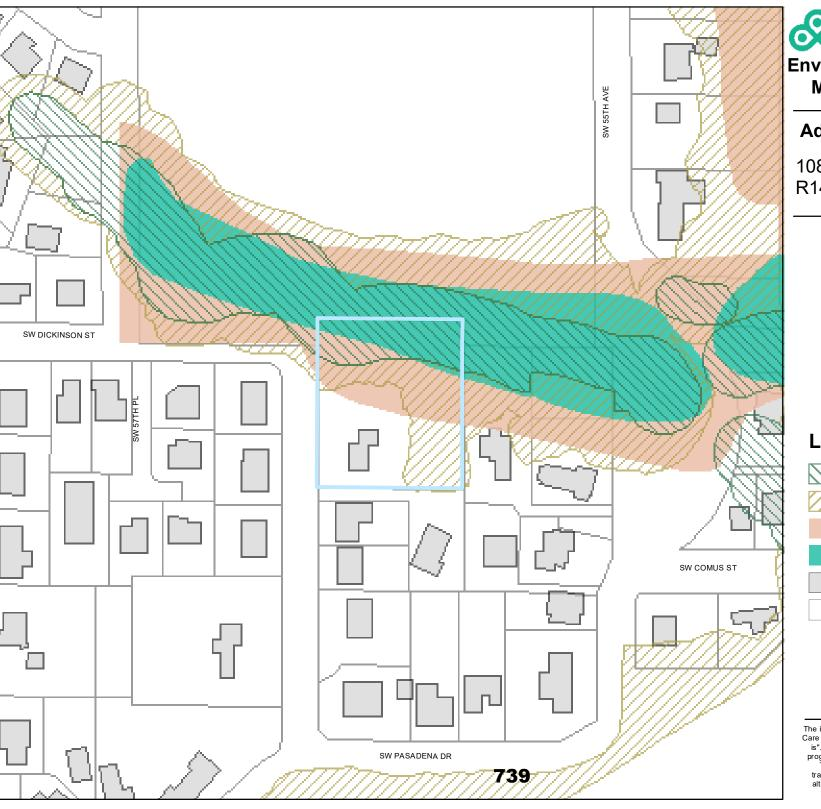
taxlots

DRAFT

April 9, 2021







THE BUREAU OF PLANNING & SUSTAINABILITY Environmental Overlay Zone Map Correction Project

Address:

10824 SW 57th Ave R145692

Legend

Draft P Zone - 4-23-2021

Draft C Zone - 4-23-2021

Existing C Zone

Existing P Zone

building footprints

Taxlots

DRAFT

April 23, 2021