



# **Environmental Overlay Zone Map Correction Project**

**Vegetation and Slope** 

5115 SW Westwood Ln

### Legend

taxlots

steep slopes (25% or more)

forest

woodland

shrubland

herbaceous

**DRAFT** 

September 8, 2020

The information on the map was derived from digital databases Care was taken in the creation of this map but it is provided "as is". The City of Portland ensures meaningful access to city programs, services, and activities to comply with Civil Rights Title VI and ADA Title II laws and reasonably provides: translation, interpretation, modifications, accommodations, alternative formats, auxiliary aids and services. To request these services, contact 503-823-7700, City TTY 503-823-6868, Relay Service: 711.

45 90 Feet







Innovation. Collaboration. Practical Solutions.

City of Portland, Oregon

# **Environmental Overlay Zone Map Correction Project**

Natural Resources - After 5115 SW Westwood Ln R179367

Explanation: Remap vegetation to exclude areas of low structure vegetation.

### Legend

taxlots

forest

woodland

shrubland

herbaceous

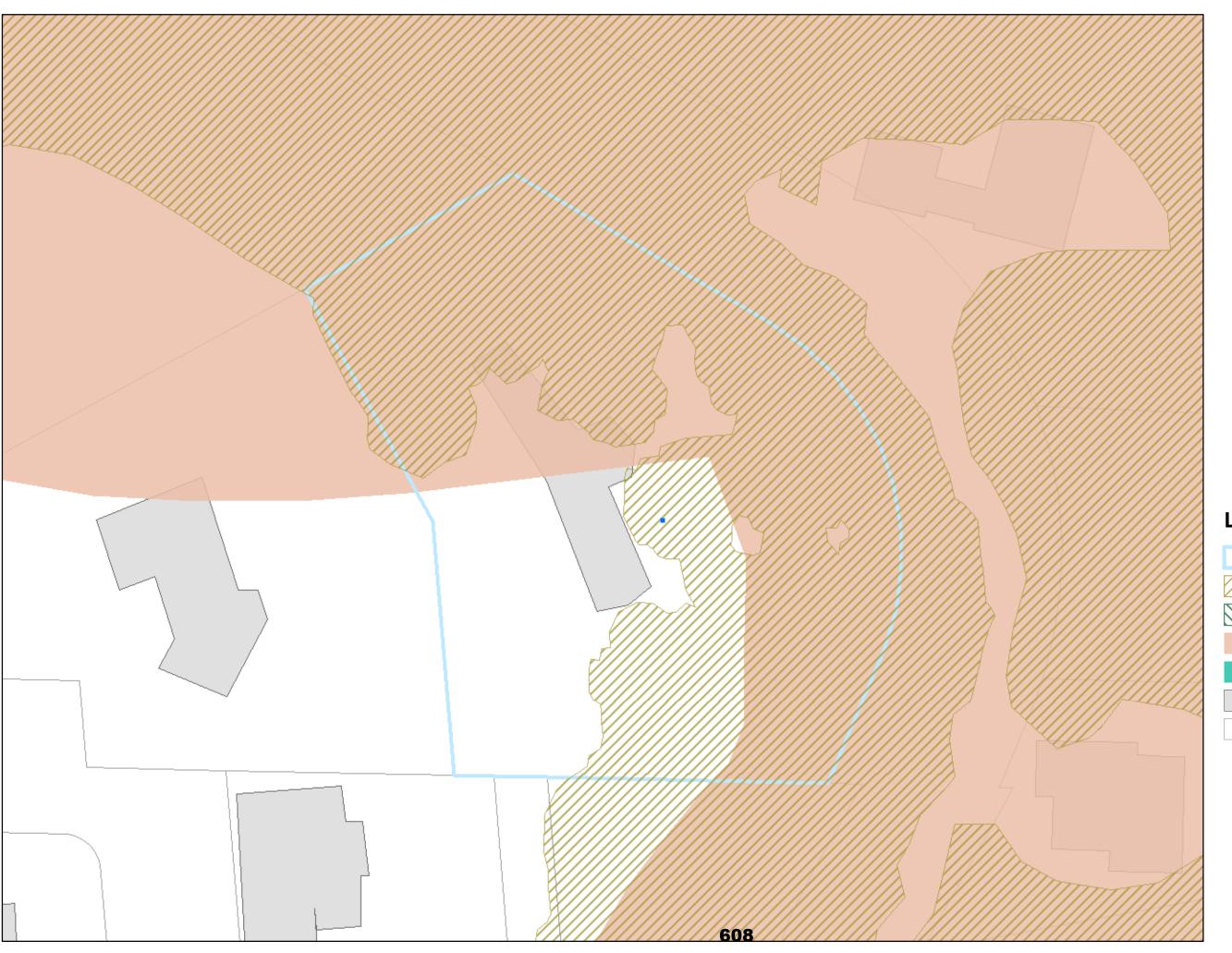
**DRAFT** 

September 11, 2020

The information on the map was derived from digital databases Care was taken in the creation of this map but it is provided "as is". The City of Portland ensures meaningful access to city programs, services, and activities to comply with Civil Rights Title VI and ADA Title II laws and reasonably provides: translation, interpretation, modifications, accommodations, alternative formats, auxiliary aids and services. To request these services, contact 503-823-7700, City TTY

503-823-6868, Relay Service: 711. 45 90 Feet







### Address:

5115 SW WESTWOOD LN R179367

### Legend

Site Visit Tax Lot

Draft C Zones - 4/21/21

Draft P Zones - 4/21/21

Existing C Zone

Existing P Zone




building footprints





April 5, 2021





## **Environmental Overlay Zone Map Correction Project**

**Vegetation and Slope** 

5631 SW Hamilton St

### Legend

taxlots

steep slopes (25% or more)

forest

woodland

shrubland

herbaceous

**DRAFT** 

September 8, 2020

The information on the map was derived from digital databases Care was taken in the creation of this map but it is provided "as is". The City of Portland ensures meaningful access to city programs, services, and activities to comply with Civil Rights Title VI and ADA Title II laws and reasonably provides: translation, interpretation, modifications, accommodations, alternative formats, auxiliary aids and services. To request these services, contact 503-823-7700, City TTY 503-823-6868, Relay Service: 711.

40 80 Feet









Innovation. Collaboration. Practical Solutions.

City of Portland, Oregon

## **Environmental Overlay Zone Map Correction Project**

Natural Resources - After 5631 SW Hamilton St R327264

Explanation: Remap forest vegetation. Exclude isolated trees, low structure vegetation and invasive shrubs from mapped forest patch.

### Legend

taxlots

forest

woodland

shrubland

herbaceous

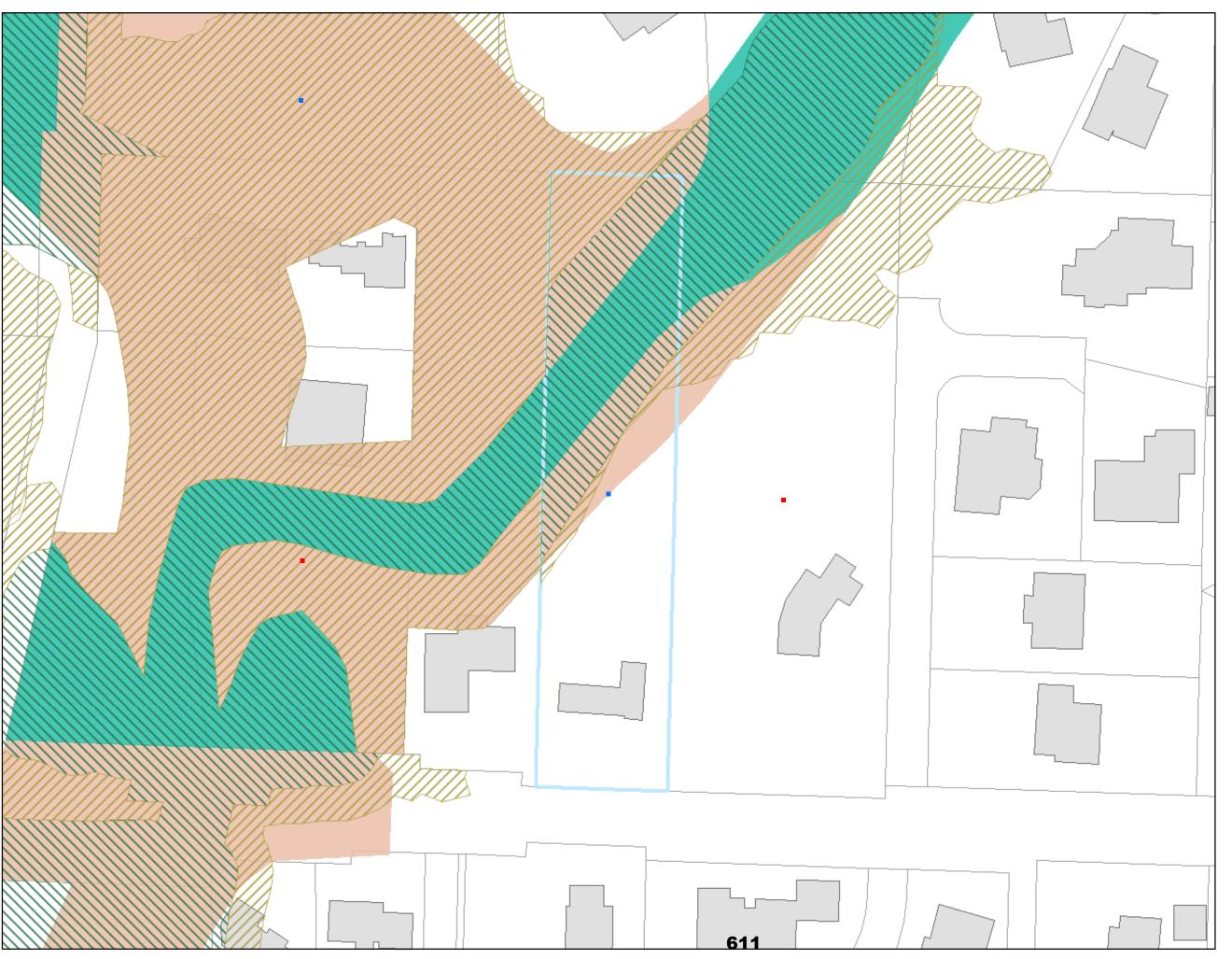
**DRAFT** 

September 10, 2020

The information on the map was derived from digital databases Care was taken in the creation of this map but it is provided "as is". The City of Portland ensures meaningful access to city programs, services, and activities to comply with Civil Rights Title VI and ADA Title II laws and reasonably provides: translation, interpretation, modifications, accommodations, alternative formats, auxiliary aids and services. To request these services, contact 503-823-7700, City TTY

503-823-6868, Relay Service: 711. 45 90 Feet







### Address:

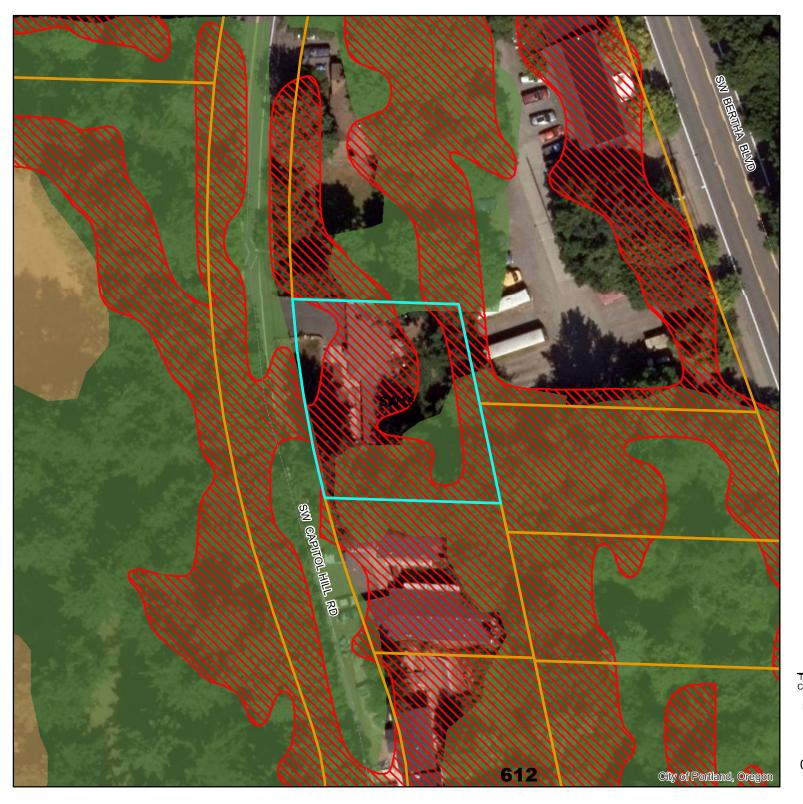
5631 SW HAMILTON ST R327264

### Legend

- Site Visit Tax Lot
- Draft C Zones 4/21/21
- Draft P Zones 4/21/21
- Existing C Zone
- Existing P Zone
  - building footprints
  - Taxlots

### **DRAFT**

April 5, 2021





# **Environmental Overlay Zone Map Correction Project**

**Vegetation and Slope** 

7008 SW Capitol Hill Rd

### Legend

taxlots

steep slopes (25% or more)

forest

woodland

shrubland

herbaceous

**DRAFT** 

September 8, 2020

The information on the map was derived from digital databases Care was taken in the creation of this map but it is provided "as is". The City of Portland ensures meaningful access to city programs, services, and activities to comply with Civil Rights Title VI and ADA Title II laws and reasonably provides: translation, interpretation, modifications, accommodations, alternative formats, auxiliary aids and services. To request these services, contact 503-823-7700, City TTY 503-823-6868, Relay Service: 711.

40 80 Feet







Innovation. Collaboration. Practical Solutions.

City of Portland, Oregon

## **Environmental Overlay Zone Map Correction Project**

Natural Resources - After 7008 SW Capitol Hill Rd R330067

Explanation: Remap forest vegetation. Walnut and cedar trees are not part of the forest and they should be excluded.

#### Legend

taxlots
---- piped stream segment
---- open stream channel
Wetlands
building footprints
forest
woodland
shrubland
herbaceous

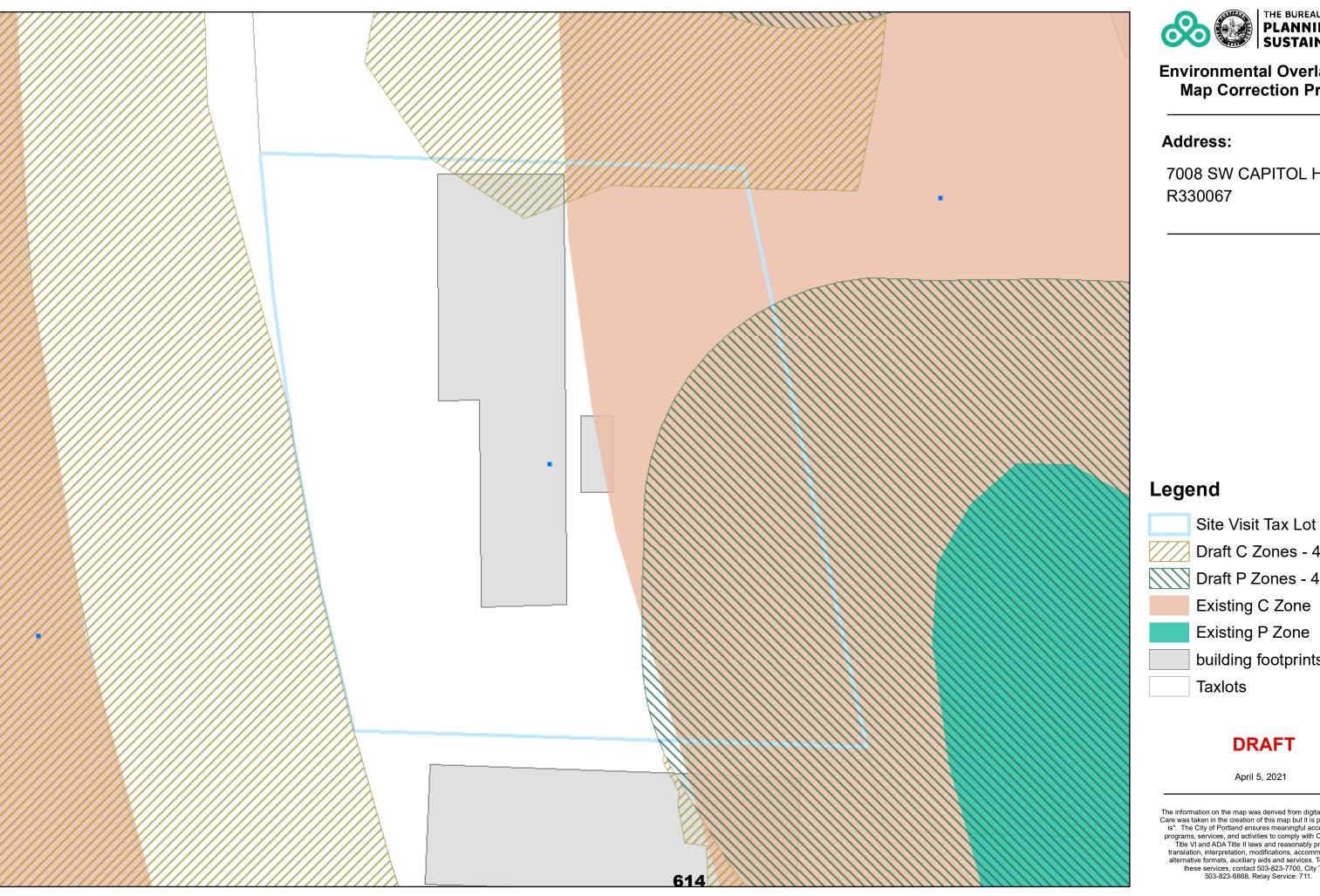
**DRAFT** 

September 9, 2020

The information on the map was derived from digital databases Care was taken in the creation of this map but it is provided "as is". The City of Portland ensures meaningful access to city programs, services, and activities to comply with Civil Rights Title VI and ADA Title II laws and reasonably provides: translation, interpretation, modifications, accommodations, alternative formats, auxiliary aids and services. To request these services, contact 503-823-7700, City TTY 503-823-6868, Relay Service: 711.

20 40 Feet





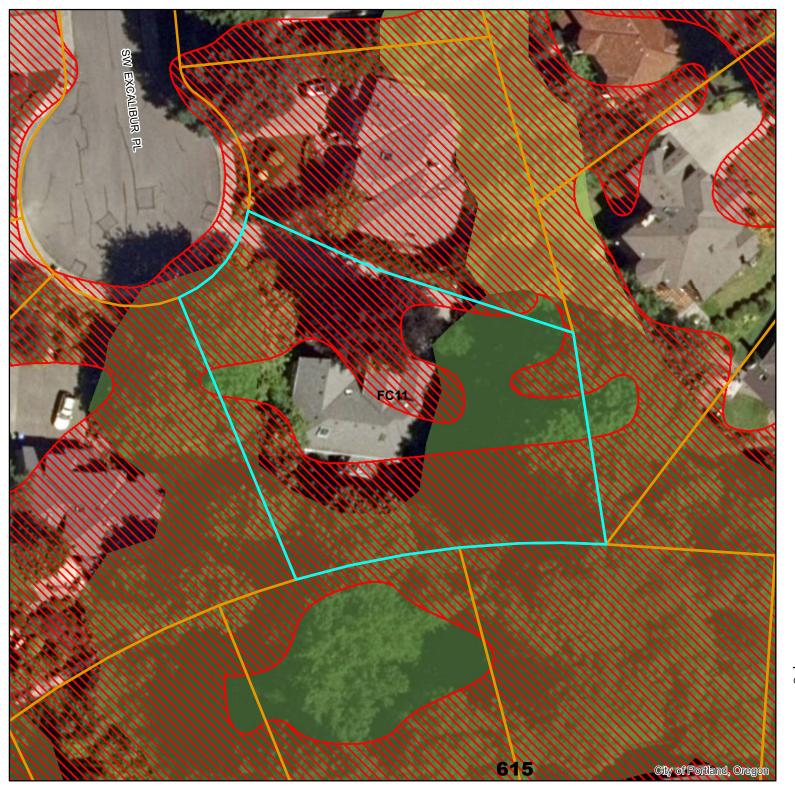


7008 SW CAPITOL HILL RD

Site visit lax Lot
Draft C Zones - 4/21/21
Draft P Zones - 4/21/21
Existing C Zone
Existing P Zone
building footprints

### **DRAFT**

April 5, 2021





## **Environmental Overlay Zone Map Correction Project**

**Vegetation and Slope** 

9112 SW Excalibur PI

### Legend

taxlots

steep slopes (25% or more)

forest

woodland

shrubland

herbaceous

**DRAFT** 

September 1, 2020

The information on the map was derived from digital databases Care was taken in the creation of this map but it is provided "as is". The City of Portland ensures meaningful access to city programs, services, and activities to comply with Civil Rights Title VI and ADA Title II laws and reasonably provides: translation, interpretation, modifications, accommodations, alternative formats, auxiliary aids and services. To request these services, contact 503-823-7700, City TTY 503-823-6868, Relay Service: 711.









Innovation. Collaboration. Practical Solutions.

City of Portland, Oregon

## **Environmental Overlay Zone Map Correction Project**

Natural Resources - After 9112 SW Excalibur PI R109955

Explanation: Remap forest to follow dripline of tree canopy and to exclude patch along east lot line that is not actually forest vegetation.

#### Legend

StreamEcit\_635SW6thCt taxlots

---- piped stream segment

open stream channel

Wetlands

building footprints

forest

woodland

shrubland

herbaceous

**DRAFT** 

September 3, 2020

The information on the map was derived from digital databases Care was taken in the creation of this map but it is provided "as is". The City of Portland ensures meaningful access to city programs, services, and activities to comply with Civil Rights Title VI and ADA Title II laws and reasonably provides: translation, interpretation, modifications, accommodations, alternative formats, auxiliary aids and services. To request these services, contact 503-823-7700, City TTY 503-823-6868, Relay Service: 711.







### Address:

9112 SW Excalibur PI R109955

### Legend

- Draft P Zone 4-23-2021
- Draft C Zone 4-23-2021
- Existing C Zone
- Existing P Zone
- building footprints
- Taxlots

### **DRAFT**

April 23, 2021





# **Environmental Overlay Zone Map Correction Project**

**Water Features** 

635 SW 6th Ct

### Legend

taxlots

---- piped stream segment

—— open stream channel

Wetlands

1996 Flood Area

FEMA 100-year floodplain

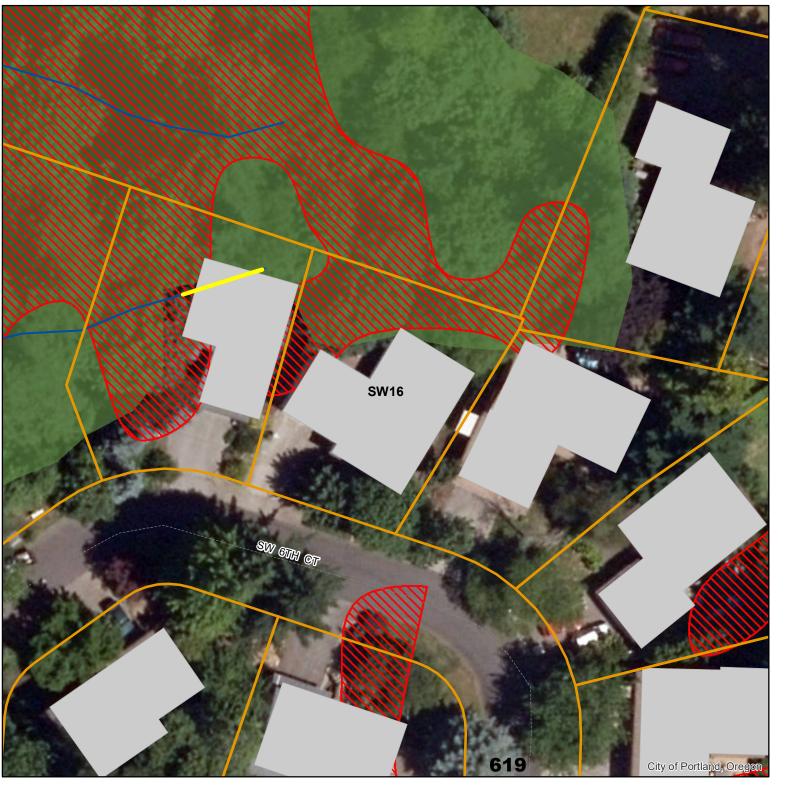
building footprints

DRAFT

September 1, 2020

The information on the map was derived from digital databases Care was taken in the creation of this map but it is provided "as is". The City of Portland ensures meaningful access to city programs, services, and activities to comply with Civil Rights Title VI and ADA Title II laws and reasonably provides: translation, interpretation, modifications, accommodations, alternative formats, auxiliary aids and services. To request these services, contact 503-823-7700, City TTY 503-823-6868, Relay Service: 711.









Innovation. Collaboration. Practical Solutions.

City of Portland, Oregon

# **Environmental Overlay Zone Map Correction Project**

Natural Resources - After 635 SW 6th Ct R118599

Explanation: Remap stream.
Stream starts to the west of the deck on the neighboring lot. Delete segment of stream that is shown passing through structure.
Legend

StreamEcit 635SW6thCt

taxlots

---- piped stream segment

open stream channel

Wetlands

building footprints

steep slopes (25% or more)

forest

woodland

shrubland

herbaceous

### **DRAFT**

September 3, 2020

The information on the map was derived from digital databases Care was taken in the creation of this map but it is provided "as is". The City of Portland ensures meaningful access to city programs, services, and activities to comply with Civil Rights Title VI and ADA Title II laws and reasonably provides: translation, interpretation, modifications, accommodations, alternative formats, auxiliary aids and services. To request these services, contact 503-823-7700, City TTY 503-823-6868, Relay Service: 711.

20 40 Feet







### Address:

635 SW 6TH CT R118599

### Legend

- Site Visit Tax Lot

  Draft C Zones 4/21/21

  Draft P Zones 4/21/21

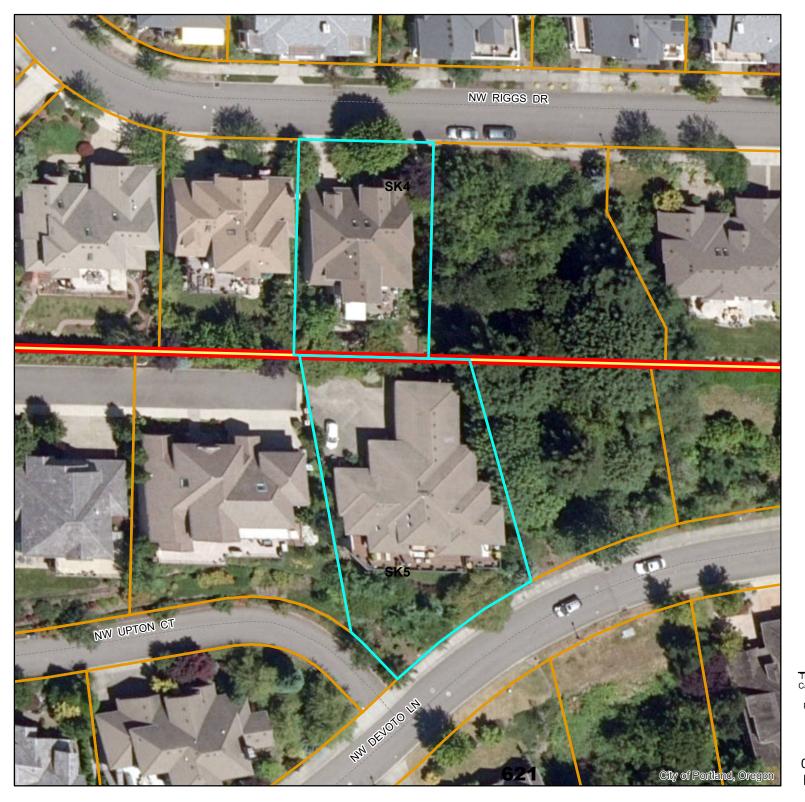
  Existing C Zone

  Existing P Zone
  - building footprints

    Taxlots

### DRAFT

April 5, 2021







Innovation. Collaboration. Practical Solutions.

City of Portland, Oregon

### **Environmental Overlay Zone Map Correction Project**

**Aerial Imagery** 

4031 NW Riggs Dr 9929 NW Upton Ct

### Legend



taxlots

**DRAFT** 

August 28, 2020

The information on the map was derived from digital databases Care was taken in the creation of this map but it is provided "as is". The City of Portland ensures meaningful access to city programs, services, and activities to comply with Civil Rights Title VI and ADA Title II laws and reasonably provides: translation, interpretation, modifications, accommodations, alternative formats, auxiliary aids and services. To request these services, contact 503-823-7700, City TTY 503-823-6868, Relay Service: 711.

30

60 Feet







Innovation. Collaboration. Practical Solutions.

City of Portland, Oregon

### **Environmental Overlay Zone Map Correction Project**

Natural Resources - After 4031 NW RIGGS DR R502657

Explanation: Map vegetation as forest patch. Extend stream to outfall that was found during site visit.

### Legend

StreamEdit\_9929NWUptonC

taxlots

---- piped stream segment

open stream channel

Wetlands

building footprints

forest

woodland

shrubland

herbaceous

### **DRAFT**

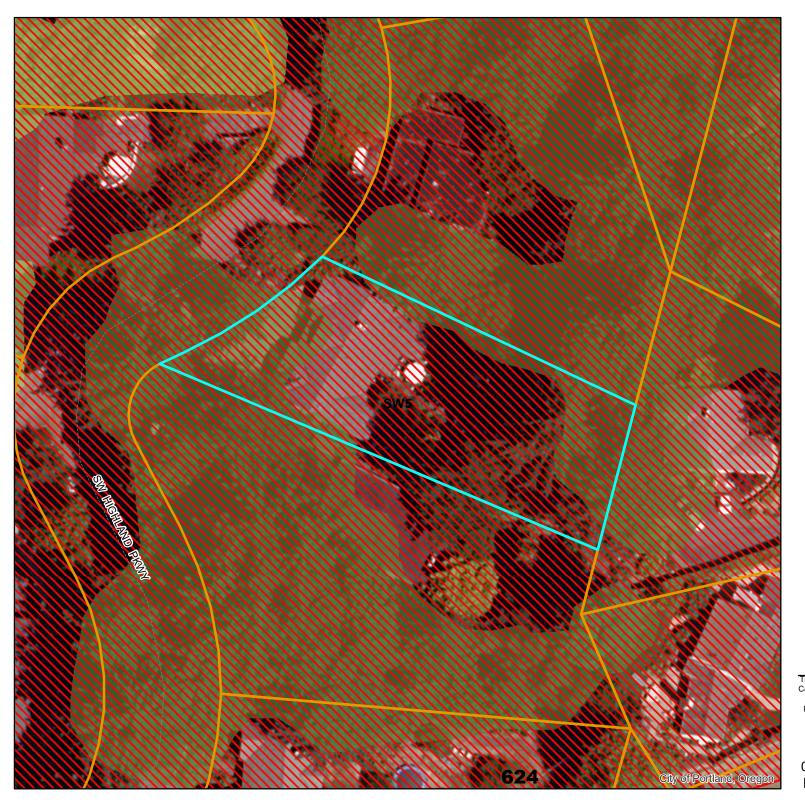
September 2, 2020

The information on the map was derived from digital databases Care was taken in the creation of this map but it is provided "as is". The City of Portland ensures meaningful access to city programs, services, and activities to comply with Civil Rights Title VI and ADA Title II laws and reasonably provides: translation, interpretation, modifications, accommodations, alternative formats, auxiliary aids and services. To request these services, contact 503-823-7700, City TTY 503-823-6868, Relay Service: 711.

30 60 Feet









# **Environmental Overlay Zone Map Correction Project**

**Vegetation and Slope** 

1420 SW Highland Pkwy

### Legend

taxlots

steep slopes (25% or more)

forest

woodland

shrubland


herbaceous

**DRAFT** 

August 31, 2020

The information on the map was derived from digital databases Care was taken in the creation of this map but it is provided "as is". The City of Portland ensures meaningful access to city programs, services, and activities to comply with Civil Rights Title VI and ADA Title II laws and reasonably provides: translation, interpretation, modifications, accommodations, alternative formats, auxiliary aids and services. To request these services, contact 503-823-7700, City TTY 503-823-6868, Relay Service: 711.









Innovation. Collaboration. Practical Solutions.

City of Portland, Oregon

# **Environmental Overlay Zone Map Correction Project**

Natural Resources - After 1420 SW Highland Pkwy R300946

Explanation: Remap forest vegetation. Trees directly in front of house are not part of forest patch.

### Legend

taxlots

forest

woodland

shrubland

herbaceous

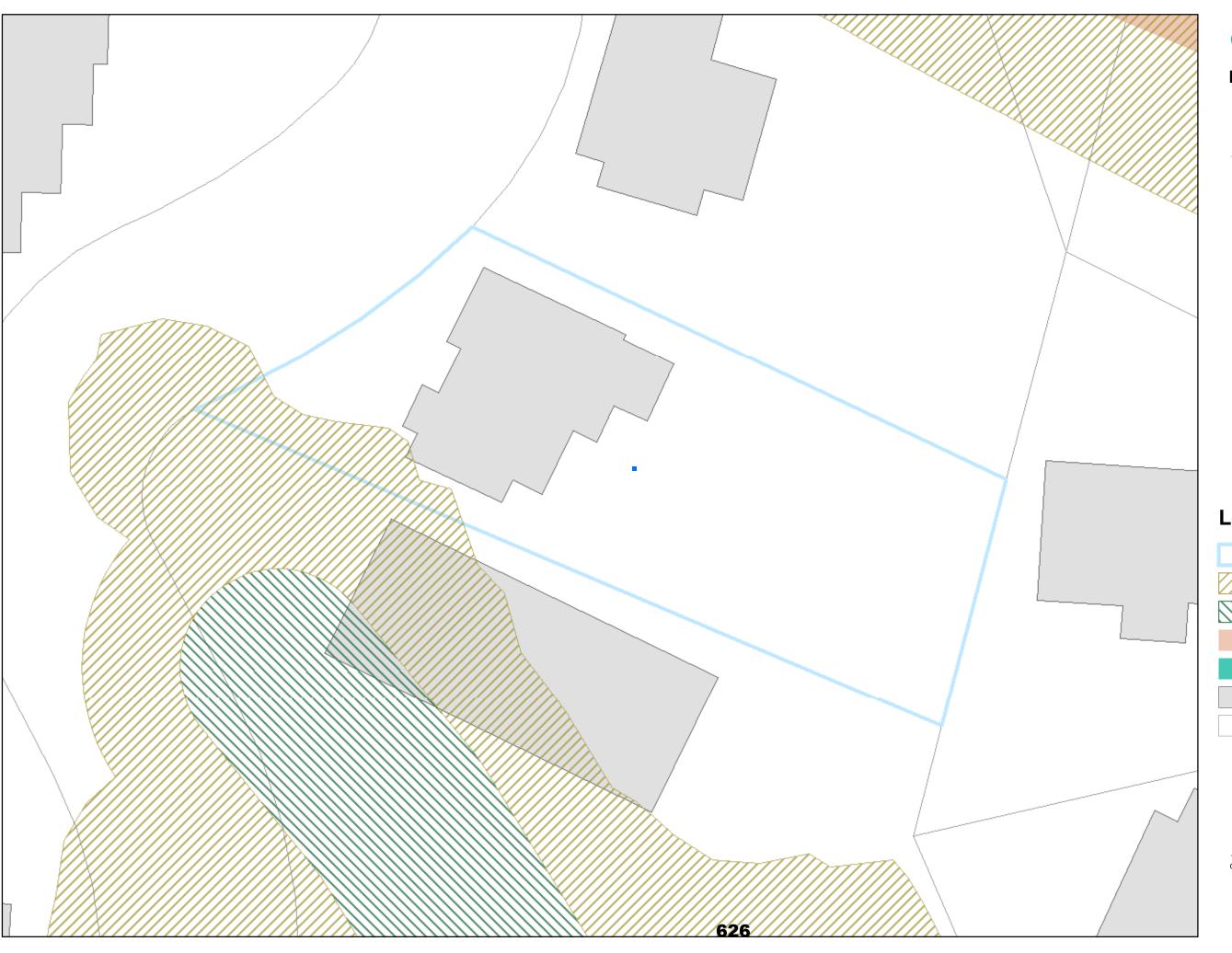
**DRAFT** 

September 2, 2020

The information on the map was derived from digital databases Care was taken in the creation of this map but it is provided "as is". The City of Portland ensures meaningful access to city programs, services, and activities to comply with Civil Rights Title VI and ADA Title II laws and reasonably provides: translation, interpretation, modifications, accommodations, alternative formats, auxiliary aids and services. To request these services, contact 503-823-7700, City TTY 503-823-6868, Relay Service: 711.

) 20 40 Feet







### Address:

1420 SW HIGHLAND PKWY R300946

### Legend

Site Visit Tax Lot

Draft C Zones - 4/21/21

Draft P Zones - 4/21/21

Existing C Zone

Existing P Zone

building footprints

Taxlots

### **DRAFT**

April 5, 2021







Innovation. Collaboration. Practical Solutions.

City of Portland, Oregon

## **Environmental Overlay Zone Map Correction Project**

**Draft Ezones** 

5455 SW Coronado St

### Legend



taxlots



**Transtion Area** 



Draft C Zone



Draft P Zone

**DRAFT** 

August 31, 2020

The information on the map was derived from digital databases Care was taken in the creation of this map but it is provided "as is". The City of Portland ensures meaningful access to city programs, services, and activities to comply with Civil Rights Title VI and ADA Title II laws and reasonably provides: translation, interpretation, modifications, accommodations, alternative formats, auxiliary aids and services. To request these services, contact 503-823-7700, City TTY 503-823-6868, Relay Service: 711.

)

25

50 Feet









Innovation. Collaboration. Practical Solutions.

City of Portland, Oregon

## **Environmental Overlay Zone Map Correction Project**

Natural Resources - After 5455 SW Coronado St R667809

Explanation: Remap forest vegetation. Exclude areas where no trees are present. Edits to vegetation data were made prior to the site visit.

### Legend

taxlots

forest

woodland

shrubland

herbaceous

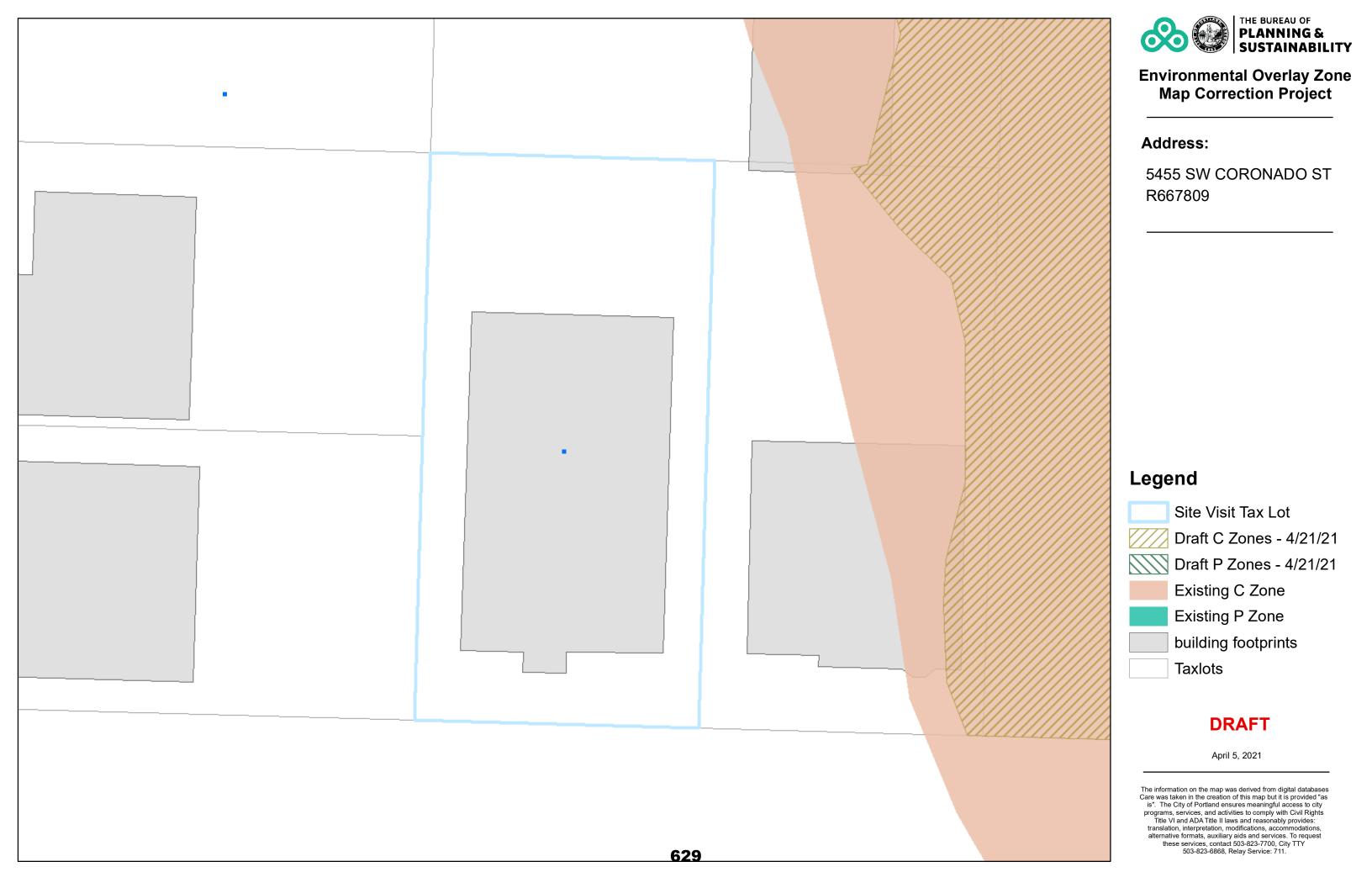
**DRAFT** 

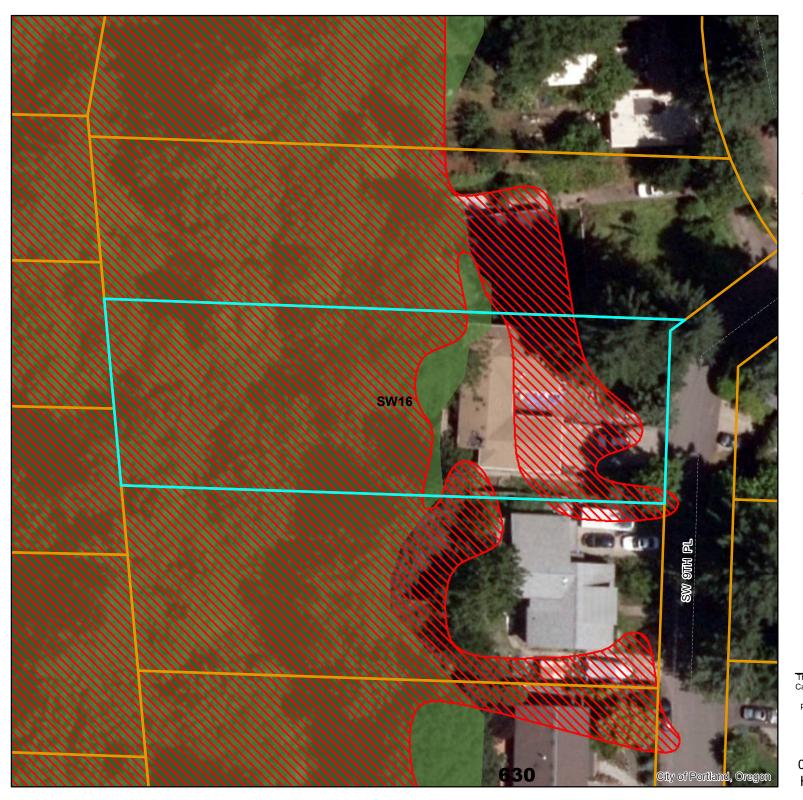
September 2, 2020

The information on the map was derived from digital databases Care was taken in the creation of this map but it is provided "as is". The City of Portland ensures meaningful access to city programs, services, and activities to comply with Civil Rights Title VI and ADA Title II laws and reasonably provides: translation, interpretation, modifications, accommodations, alternative formats, auxiliary aids and services. To request these services, contact 503-823-7700, City TTY

503-823-6868, Relay Service: 711. **37.5 75 Feet** 









# **Environmental Overlay Zone Map Correction Project**

**Vegetation and Slope** 

9017 SW 9th PI

### Legend

taxlots

steep slopes (25% or more)

forest

woodland

shrubland

herbaceous

**DRAFT** 

August 31, 2020

The information on the map was derived from digital databases Care was taken in the creation of this map but it is provided "as is". The City of Portland ensures meaningful access to city programs, services, and activities to comply with Civil Rights Title VI and ADA Title II laws and reasonably provides: translation, interpretation, modifications, accommodations, alternative formats, auxiliary aids and services. To request these services, contact 503-823-7700, City TTY 503-823-6868, Relay Service: 711.









Innovation. Collaboration. Practical Solutions.

City of Portland, Oregon

## **Environmental Overlay Zone Map Correction Project**

Natural Resources - After 9017 SW 9th PI R227910

Explanation: Remap forest vegetation. Walnut tree was removed. Canopy no longer comes close to NW corner of house.

#### Legend

taxlots

---- piped stream segment

open stream channel

Wetlands

building footprints

forest

woodland

shrubland

herbaceous

**DRAFT** 

September 2, 2020

The information on the map was derived from digital databases Care was taken in the creation of this map but it is provided "as is". The City of Portland ensures meaningful access to city programs, services, and activities to comply with Civil Rights Title VI and ADA Title II laws and reasonably provides: translation, interpretation, modifications, accommodations, alternative formats, auxiliary aids and services. To request these services, contact 503-823-7700, City TTY 503-823-6868, Relay Service: 711.

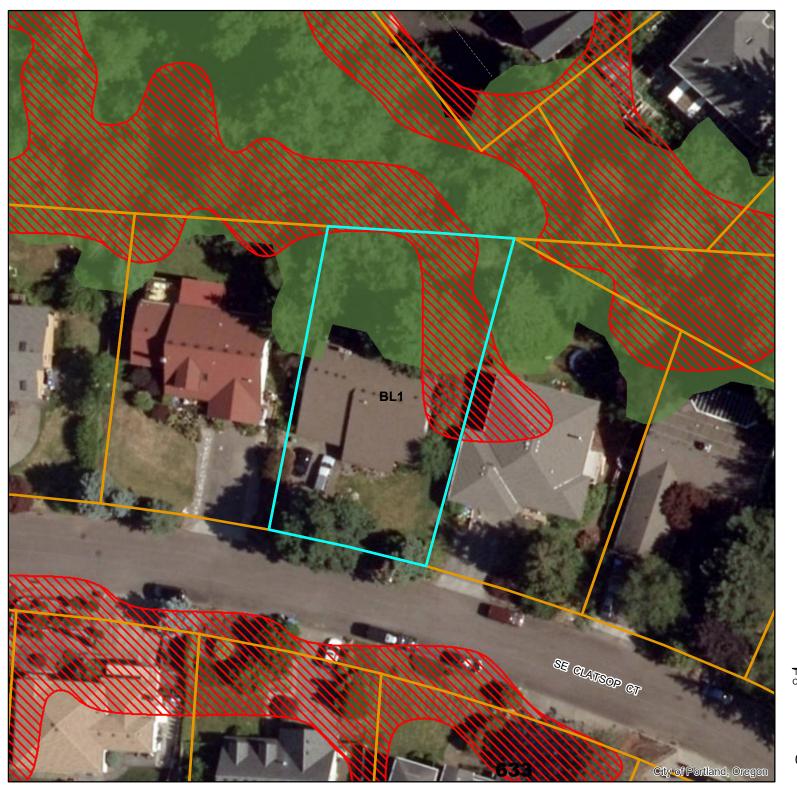
30 60 Feet







Draft C Zones - 4/21/21 Draft P Zones - 4/21/21 Existing C Zone Existing P Zone building footprints





### Environmental Overlay Zone Map Correction Project

**Vegetation and Slope** 

8405 SE Clatsop Ct

### Legend

taxlots

steep slopes (25% or more)

forest

woodland

shrubland

herbaceous

**DRAFT** 

September 1, 2020

The information on the map was derived from digital databases Care was taken in the creation of this map but it is provided "as is". The City of Portland ensures meaningful access to city programs, services, and activities to comply with Civil Rights Title VI and ADA Title II laws and reasonably provides: translation, interpretation, modifications, accommodations, alternative formats, auxiliary aids and services. To request these services, contact 503-823-7700, City TTY 503-823-6868, Relay Service: 711.









Innovation. Collaboration. Practical Solutions.

City of Portland, Oregon

## **Environmental Overlay Zone Map Correction Project**

Natural Resources - After 8405 SE Clatsop Ct R219055

Explanation: Remap forest vegetation. Exclude cedar tree that is not part of forest patch.

#### Legend

taxlots

---- piped stream segment

open stream channel

Wetlands

building footprints

forest

woodland

shrubland

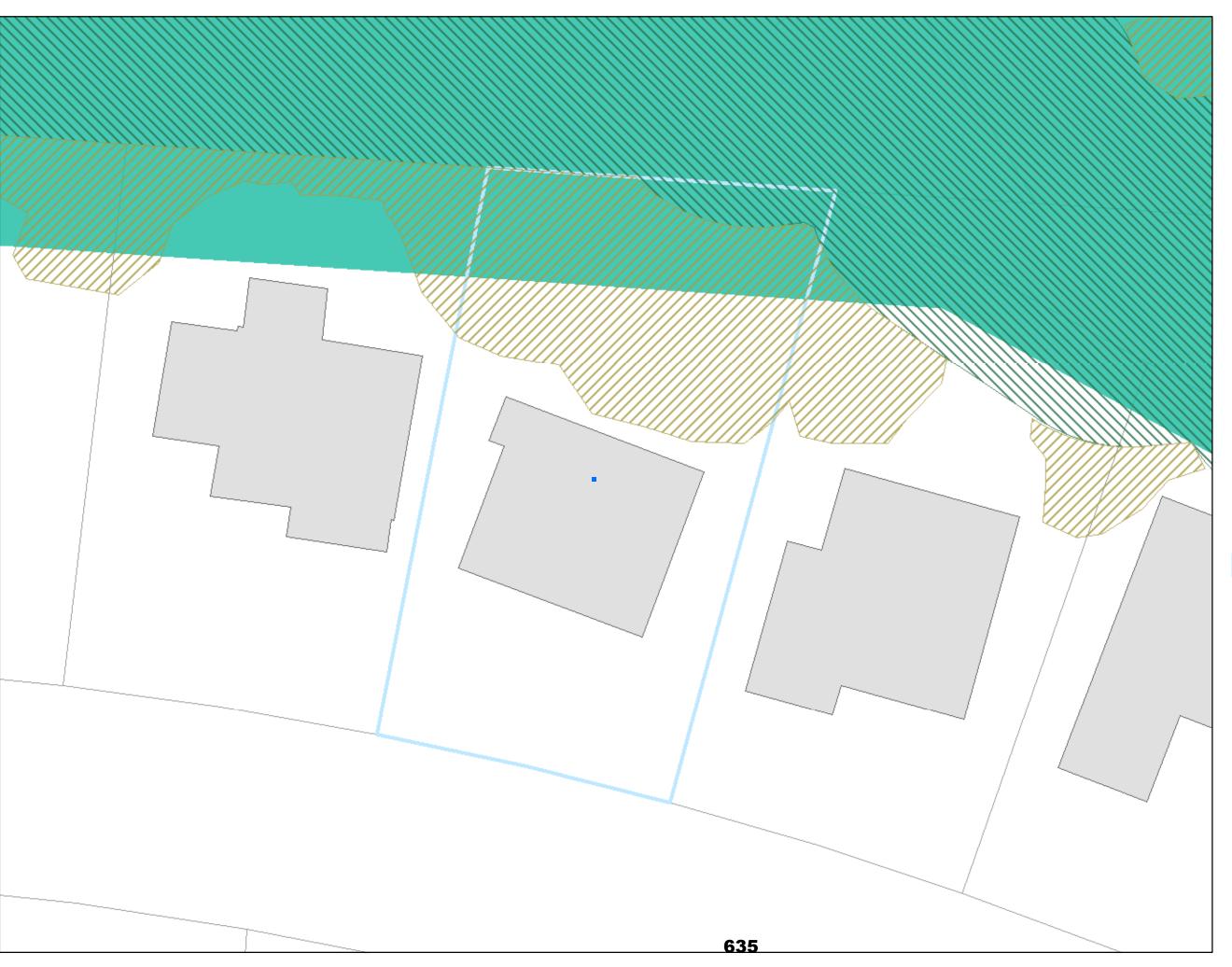
herbaceous

**DRAFT** 

September 2, 2020

The information on the map was derived from digital databases Care was taken in the creation of this map but it is provided "as is". The City of Portland ensures meaningful access to city programs, services, and activities to comply with Civil Rights Title VI and ADA Title II laws and reasonably provides: translation, interpretation, modifications, accommodations, alternative formats, auxiliary aids and services. To request these services, contact 503-823-7700, City TTY 503-823-6868, Relay Service: 711.







### Address:

8405 SE CLATSOP CT R219055

### Legend

Site Visit Tax Lot

Draft C Zones - 4/21/21

Draft P Zones - 4/21/21

Existing C Zone

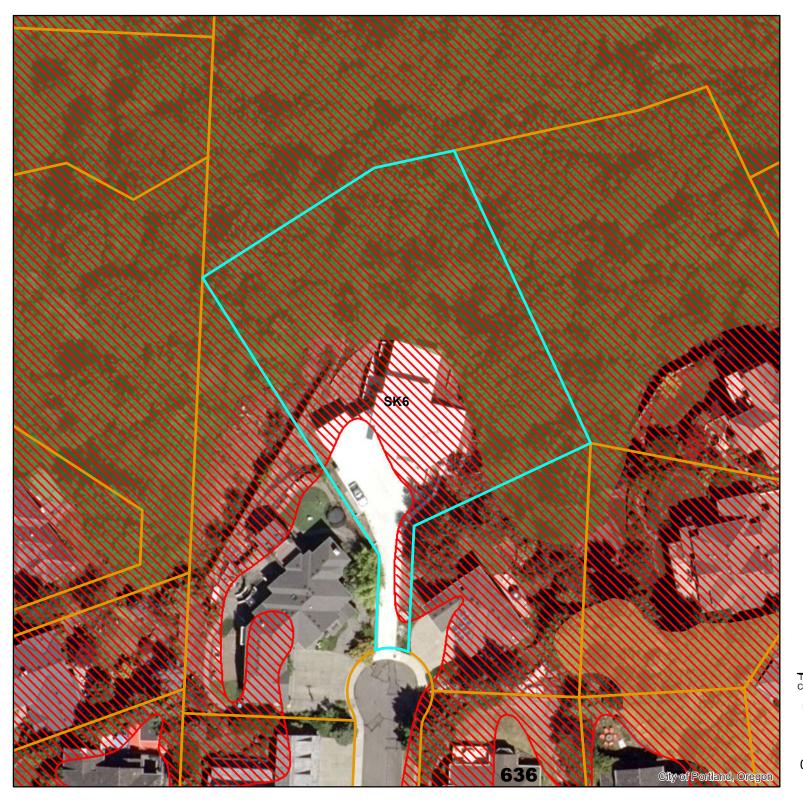
Existing P Zone

building footprints

Taxlots

### **DRAFT**

April 5, 2021





### **Environmental Overlay Zone Map Correction Project**

**Vegetation and Slope** 

2709 NW Bullfinch PI

### Legend

taxlots

steep slopes (25% or more)

forest

woodland

shrubland

herbaceous

**DRAFT** 

August 26, 2020

The information on the map was derived from digital databases Care was taken in the creation of this map but it is provided "as is". The City of Portland ensures meaningful access to city programs, services, and activities to comply with Civil Rights Title VI and ADA Title II laws and reasonably provides: translation, interpretation, modifications, accommodations, alternative formats, auxiliary aids and services. To request these services, contact 503-823-7700, City TTY 503-823-6868, Relay Service: 711.

80 Fee









Innovation. Collaboration. Practical Solutions.

City of Portland, Oregon

### **Environmental Overlay Zone Map Correction Project**

Natural Resources - After 2709 NW Bullfinch PI R481571

**Explanation: Remap forest** vegetation. Several maples, alders and hazel trees are separate from the forest and should no be included in veg mapping.

### Legend

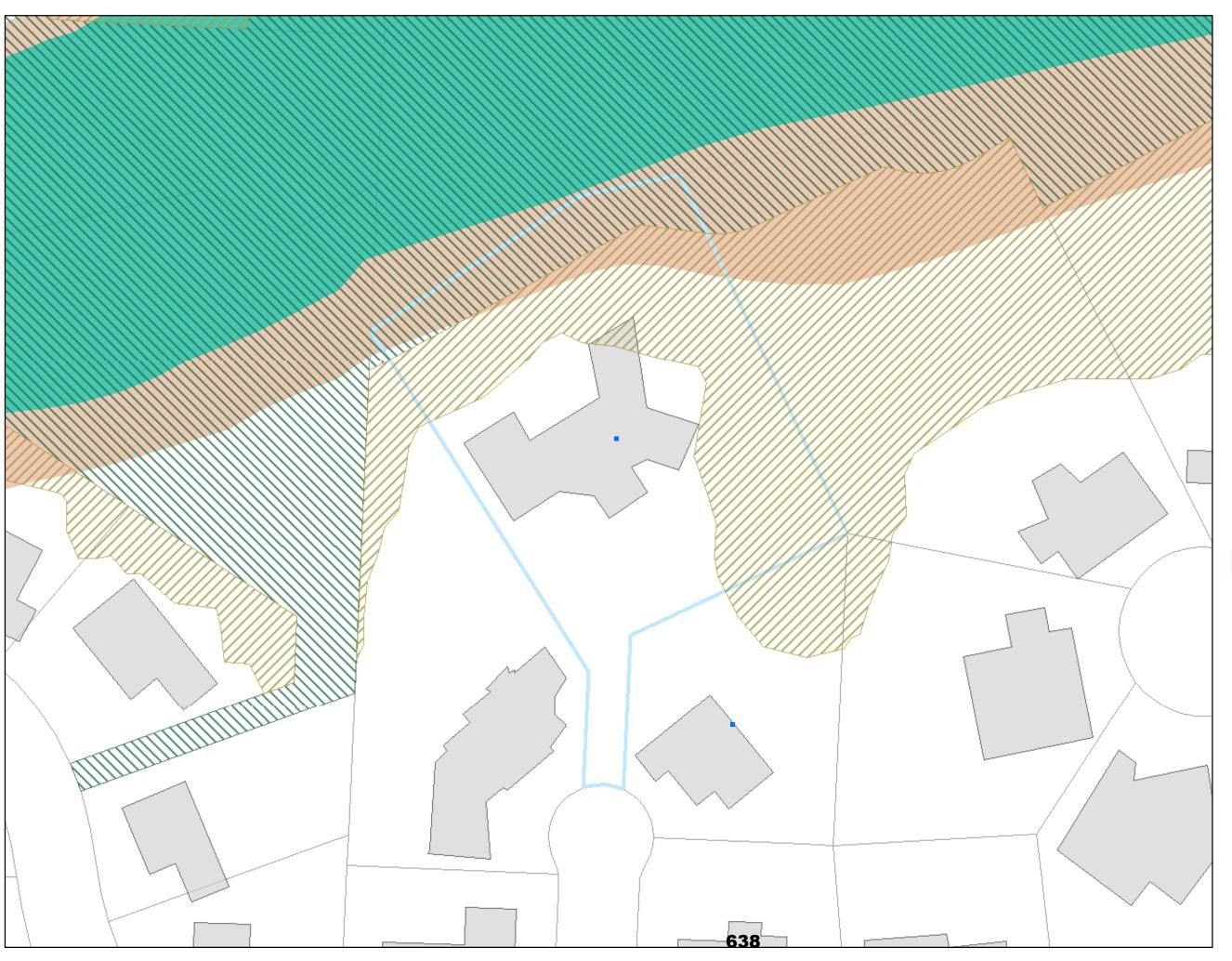
taxlots piped stream segment open stream channel Wetlands forest woodland shrubland herbaceous **DRAFT** 

August 26, 2020

The information on the map was derived from digital databases Care was taken in the creation of this map but it is provided "as is". The City of Portland ensures meaningful access to city programs, services, and activities to comply with Civil Rights Title VI and ADA Title II laws and reasonably provides: translation, interpretation, modifications, accommodations, alternative formats, auxiliary aids and services. To request these services, contact 503-823-7700, City TTY 503-823-6868, Relay Service: 711.

25

50 Feet





### Address:

2709 NW BULLFINCH PL R481571

### Legend

- Site Visit Tax Lot

  Draft C Zones 4/21/21

  Draft P Zones 4/21/21

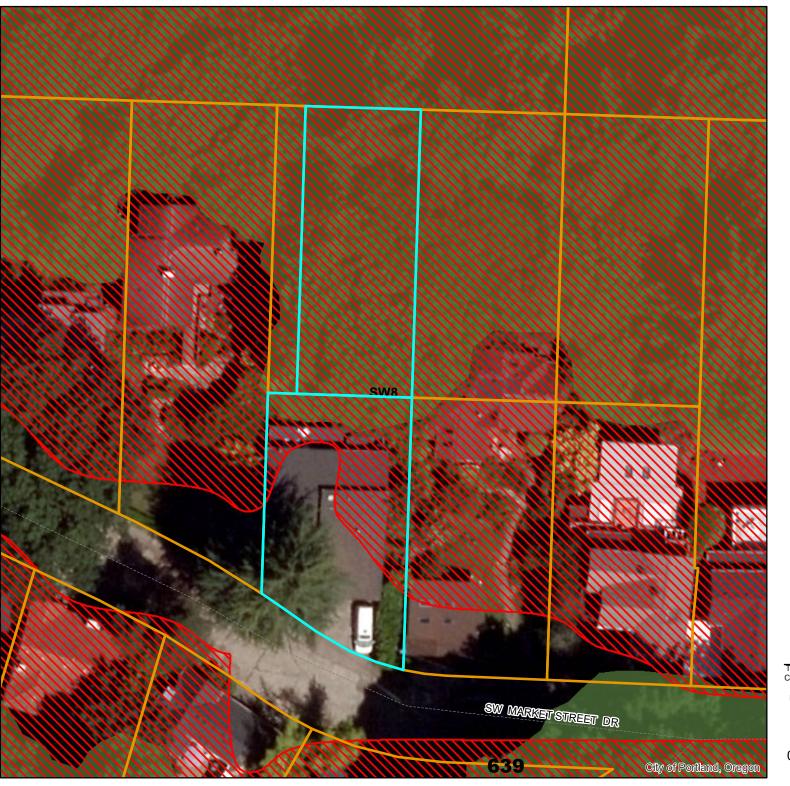
  Existing C Zone

  Existing P Zone

  building footprints
  - Taxlots

### **DRAFT**

April 5, 2021





# **Environmental Overlay Zone Map Correction Project**

**Vegetation and Slope** 

2317 SW Market Street Dr

### Legend

taxlots

steep slopes (25% or more)

forest

woodland

shrubland

herbaceous

**DRAFT** 

August 23, 2020

The information on the map was derived from digital databases Care was taken in the creation of this map but it is provided "as is". The City of Portland ensures meaningful access to city programs, services, and activities to comply with Civil Rights Title VI and ADA Title II laws and reasonably provides: translation, interpretation, modifications, accommodations, alternative formats, auxiliary aids and services. To request these services, contact 503-823-7700, City TTY 503-823-6868, Relay Service: 711.

20 40 Feet









Innovation. Collaboration. Practical Solutions.

City of Portland, Oregon

## **Environmental Overlay Zone Map Correction Project**

Natural Resources - After 2317 SW Market Street Dr R128363

Explanation: No change to natural resource mapping on site. Forest vegetation is mapped correctly.

### Legend

taxlots

forest

woodland

shrubland

herbaceous

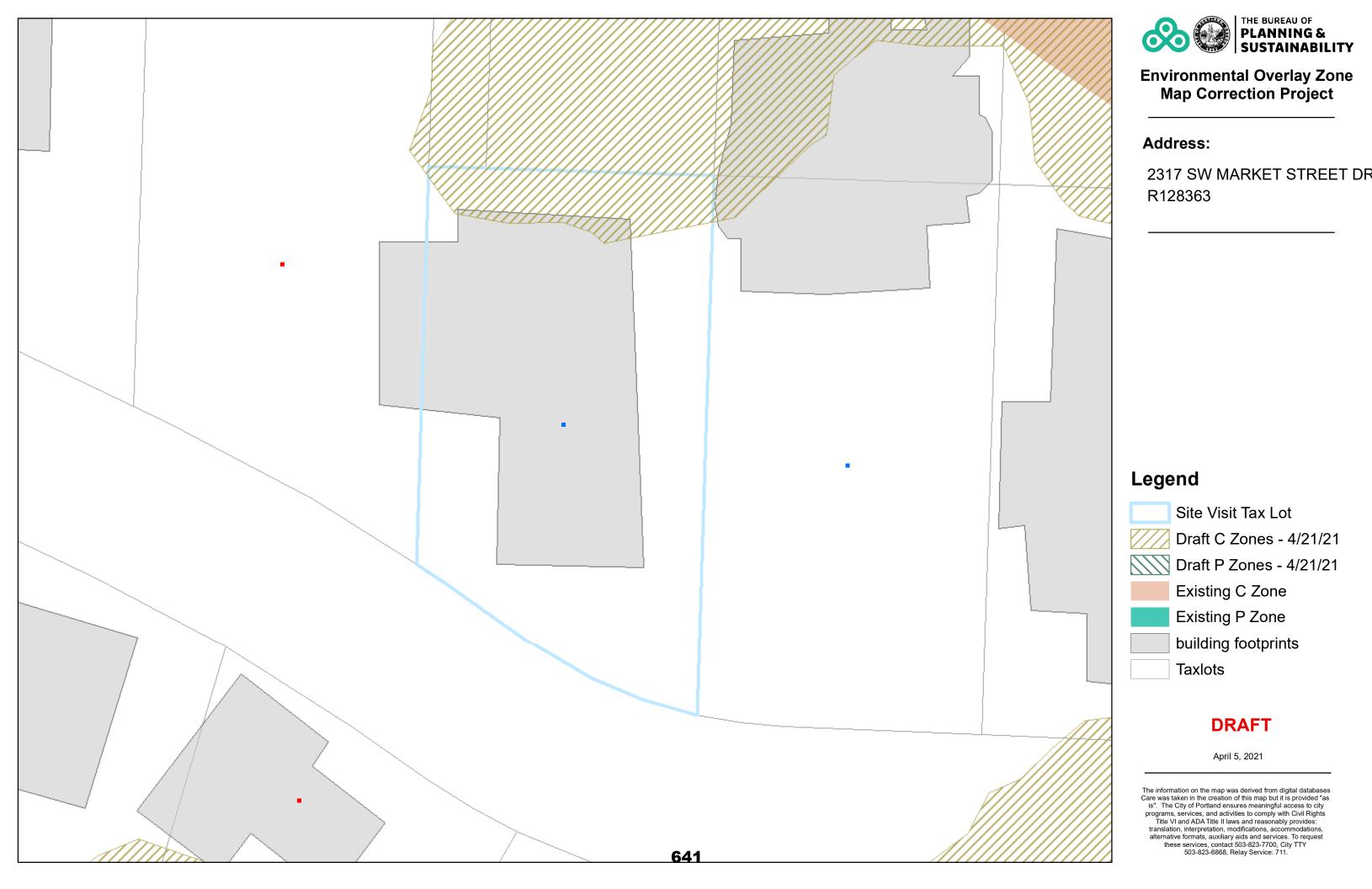
**DRAFT** 

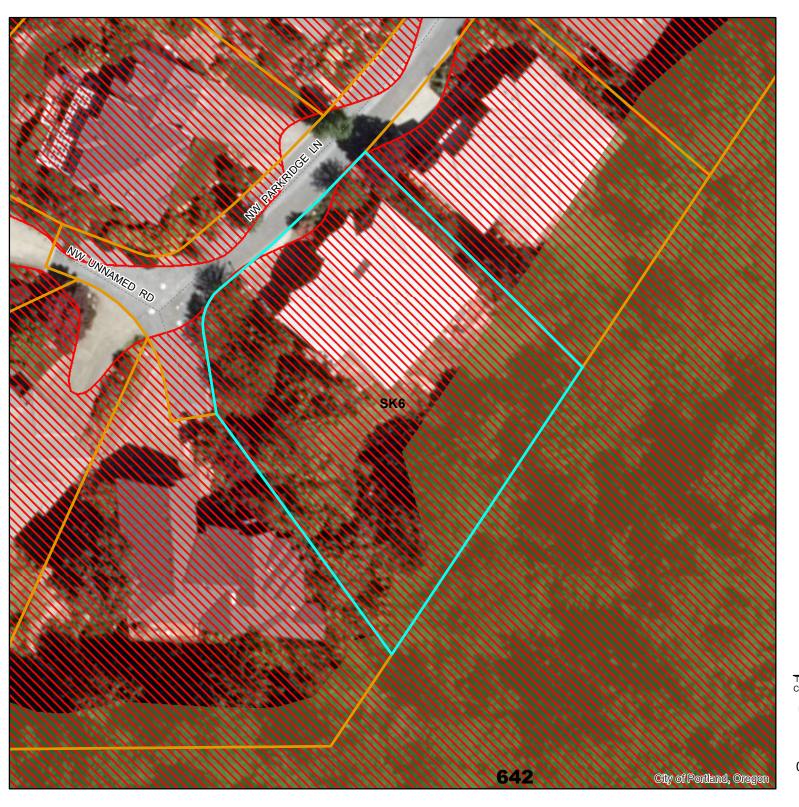
August 26, 2020

The information on the map was derived from digital databases Care was taken in the creation of this map but it is provided "as is". The City of Portland ensures meaningful access to city programs, services, and activities to comply with Civil Rights Title VI and ADA Title II laws and reasonably provides: translation, interpretation, modifications, accommodations, alternative formats, auxiliary aids and services. To request these services, contact 503-823-7700, City TTY 503-823-6868, Relay Service: 711.

20 40 Feet









### **Environmental Overlay Zone Map Correction Project**

**Vegetation and Slope** 

1144 NW Parkridge Ln

### Legend

taxlots

steep slopes (25% or more)

forest

woodland

shrubland

herbaceous

**DRAFT** 

August 23, 2020

The information on the map was derived from digital databases Care was taken in the creation of this map but it is provided "as is". The City of Portland ensures meaningful access to city programs, services, and activities to comply with Civil Rights Title VI and ADA Title II laws and reasonably provides: translation, interpretation, modifications, accommodations, alternative formats, auxiliary aids and services. To request these services, contact 503-823-7700, City TTY 503-823-6868, Relay Service: 711.









Innovation. Collaboration. Practical Solutions.

City of Portland, Oregon

# **Environmental Overlay Zone Map Correction Project**

Natural Resources - After 1144 NW Parkridge Ln R117361

Explanation: Remap forest vegetation. Follow dripline of canopy. Don't include shadows or space between trees.

### Legend

taxlots
forest
woodland
shrubland
herbaceous

**DRAFT** 

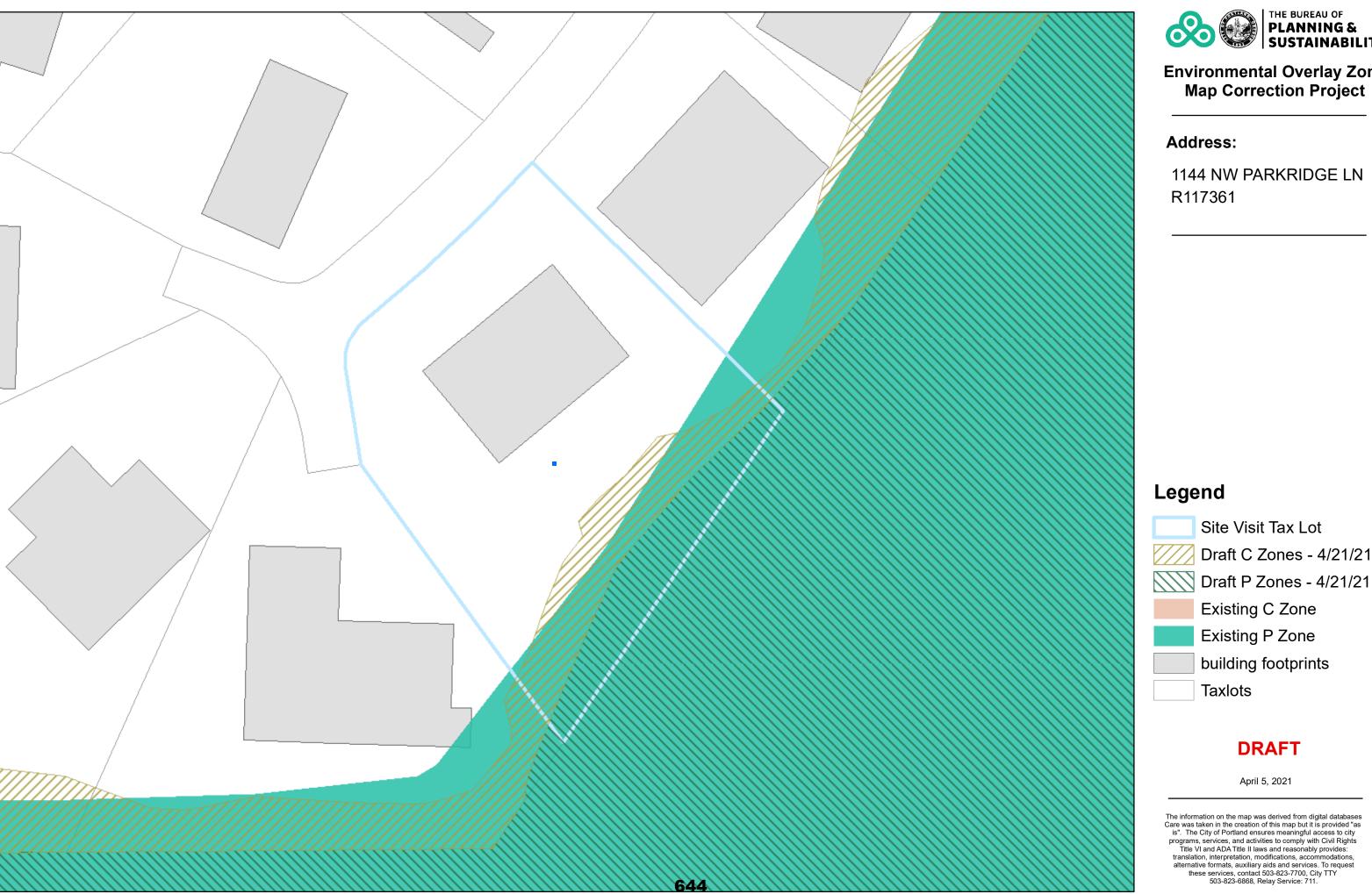
August 26, 2020

The information on the map was derived from digital databases Care was taken in the creation of this map but it is provided "as is". The City of Portland ensures meaningful access to city programs, services, and activities to comply with Civil Rights Title VI and ADA Title II laws and reasonably provides: translation, interpretation, modifications, accommodations, alternative formats, auxiliary aids and services. To request these services, contact 503-823-7700, City TTY 503-823-6868, Relay Service: 711.

25

50 Feet







1144 NW PARKRIDGE LN

Draft C Zones - 4/21/21







Innovation. Collaboration. Practical Solutions.

City of Portland, Oregon

# **Environmental Overlay Zone Map Correction Project**

Natural Resources - Before 12080 S Terwilliger Bllvd R331691

**Explanation:** 

### Legend

taxlots

forest

woodland

shrubland

herbaceous

**DRAFT** 

August 20, 2020

The information on the map was derived from digital databases Care was taken in the creation of this map but it is provided "as is". The City of Portland ensures meaningful access to city programs, services, and activities to comply with Civil Rights Title VI and ADA Title II laws and reasonably provides: translation, interpretation, modifications, accommodations, alternative formats, auxiliary aids and services. To request these services, contact 503-823-7700, City TTY 503-823-6868, Relay Service: 711.

80 160 Feet









Innovation. Collaboration. Practical Solutions.

City of Portland, Oregon

# **Environmental Overlay Zone Map Correction Project**

Natural Resources - After 12080 S Terwilliger Bllvd R331691

Explanation: Divide vegetation patch into parts. One section is clearly forest vegetation, the other has less complete canopy coverage and includes lower structure vegetation. It is a woodland.

### Legend

taxlots

forest

woodland

shrubland

herbaceous

**DRAFT** 

August 20, 2020

The information on the map was derived from digital databases Care was taken in the creation of this map but it is provided "as is". The City of Portland ensures meaningful access to city programs, services, and activities to comply with Civil Rights Title VI and ADA Title II laws and reasonably provides: translation, interpretation, modifications, accommodations, alternative formats, auxiliary aids and services. To request these services, contact 503-823-7700, City TTY 503-823-6868, Relay Service: 711.

80 160 Feet







#### Address:

12080 S Terwilliger Blvd R331691

### Legend

- Draft P Zone 4-23-2021
- Draft C Zone 4-23-2021
- Existing C Zone
- Exioting 6 Zono
- Existing P Zone
- building footprints
  - Taxlots

### **DRAFT**

April 23, 2021







Innovation. Collaboration. Practical Solutions.

City of Portland, Oregon

# **Environmental Overlay Zone Map Correction Project**

Natural Resources - Before 12123 N/SW 59th Ave

**Explanation:** 

### Legend

taxlots

---- piped stream segment

open stream channel

Wetlands

building footprints

forest

woodland

shrubland

herbaceous

**DRAFT** 

August 7, 2020

The information on the map was derived from digital databases Care was taken in the creation of this map but it is provided "as is". The City of Portland ensures meaningful access to city programs, services, and activities to comply with Civil Rights Title VI and ADA Title II laws and reasonably provides: translation, interpretation, modifications, accommodations, alternative formats, auxiliary aids and services. To request these services, contact 503-823-7700, City TTY 503-823-6868, Relay Service: 711.







Innovation. Collaboration. Practical Solutions.

City of Portland, Oregon

#### **Environmental Overlay Zone Map Correction Project**

**Natural Resources - After** 12123 N/SW 59th Ave

**Explanation: Adjust forest mapping** to better follow the edge of the high structure forest canopy and to exclude shrubs.

### Legend

taxlots piped stream segment open stream channel Wetlands building footprints forest woodland shrubland

**DRAFT** 

herbaceous

August 7, 2020

The information on the map was derived from digital databases Care was taken in the creation of this map but it is provided "as is". The City of Portland ensures meaningful access to city programs, services, and activities to comply with Civil Rights Title VI and ADA Title II laws and reasonably provides: translation, interpretation, modifications, accommodations, alternative formats, auxiliary aids and services. To request these services, contact 503-823-7700, City TTY 503-823-6868, Relay Service: 711.

25 50 Feet



