



City of Portland, Oregon

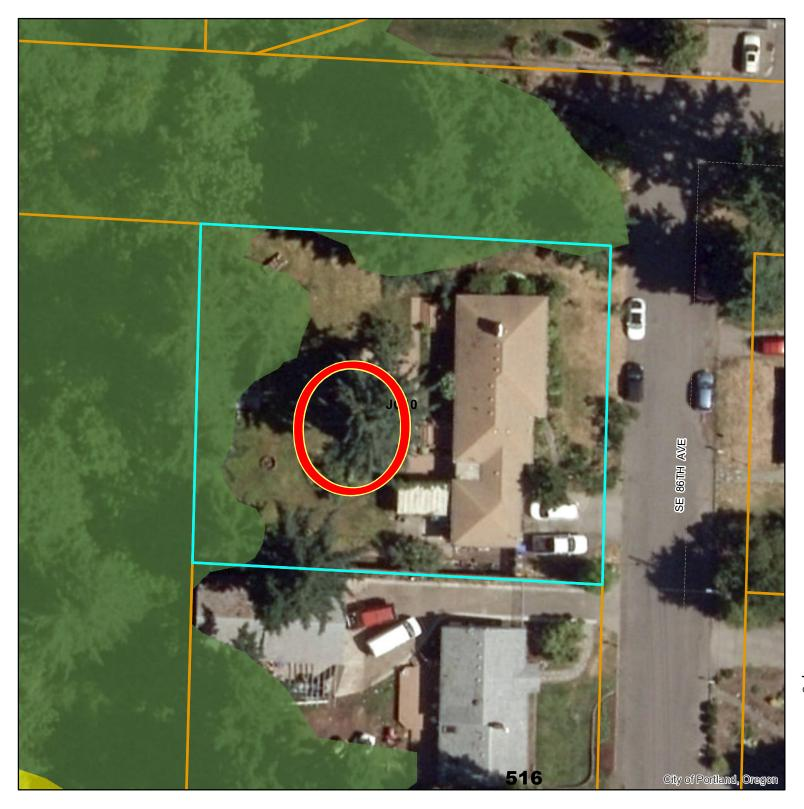
Environmental Overlay Zone Map Correction Project

Vegetation and Slope

8105 SE 86th Ave



October 12, 2020





City of Portland, Oregon

Environmental Overlay Zone Map Correction Project

Natural Resources - After 8105 SE 86th Ave R163008

Explanation: Remap forest vegetation to exclude trees and area that are part of the larger forest patch.







Environmental Overlay Zone Map Correction Project

Address:

8105 SE 86TH AVE R163008

Legend



Site Visit Tax Lot

Draft C Zones - 4/21/21

Draft P Zones - 4/21/21

- Existing C Zone
- Existing P Zone
- building footprints

Taxlots

DRAFT

April 5, 2021





City of Portland, Oregon

Environmental Overlay Zone Map Correction Project

Vegetation and Slope

4432 SW Westdale Dr



October 9, 2020

 The information on the map was derived from digital databases

 Care was taken in the creation of this map but it is provided "as

 is". The City of Portland ensures meaningful access to city

 programs, services, and activities to comply with Civil Rights

 Title VI and ADA Title II laws and reasonably provides:

 translation, interpretation, modifications, accommodations,

 alternative formats, auxiliary aids and services. To request

 these services, contact 503-823-7700, City TTY

 503-823-6868, Relay Service: 711.

 0
 25

 50





City of Portland, Oregon

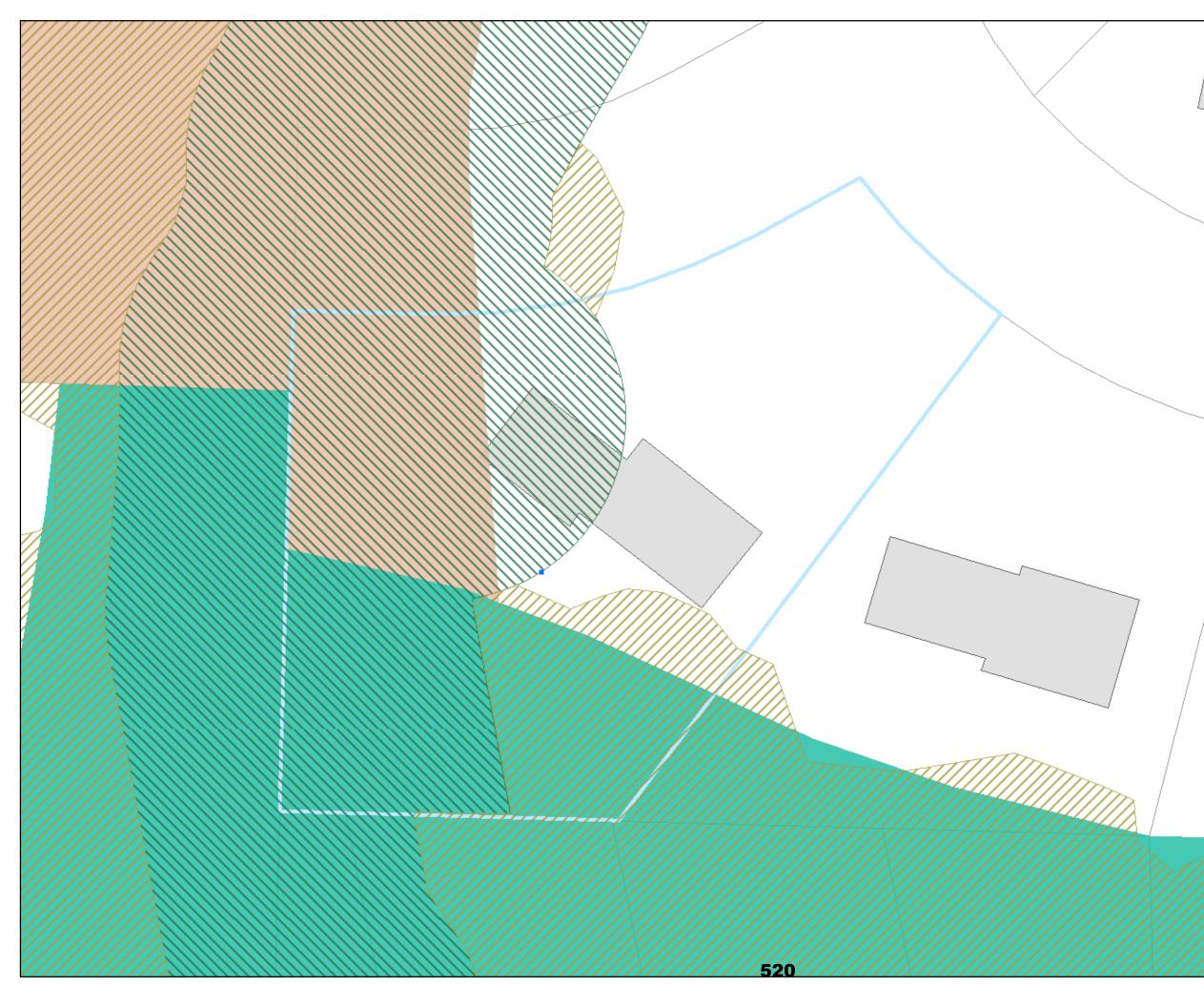
Environmental Overlay Zone Map Correction Project

Natural Resources - After 4432 SW Westdale Dr R220909

Explanation: Remap stream head to match location of outfall observed in ravine behind house. Remap forest vegetation to follow dripline of trees.

Legend







Environmental Overlay Zone Map Correction Project

Address:

4432 SW WESTDALE DR R220909

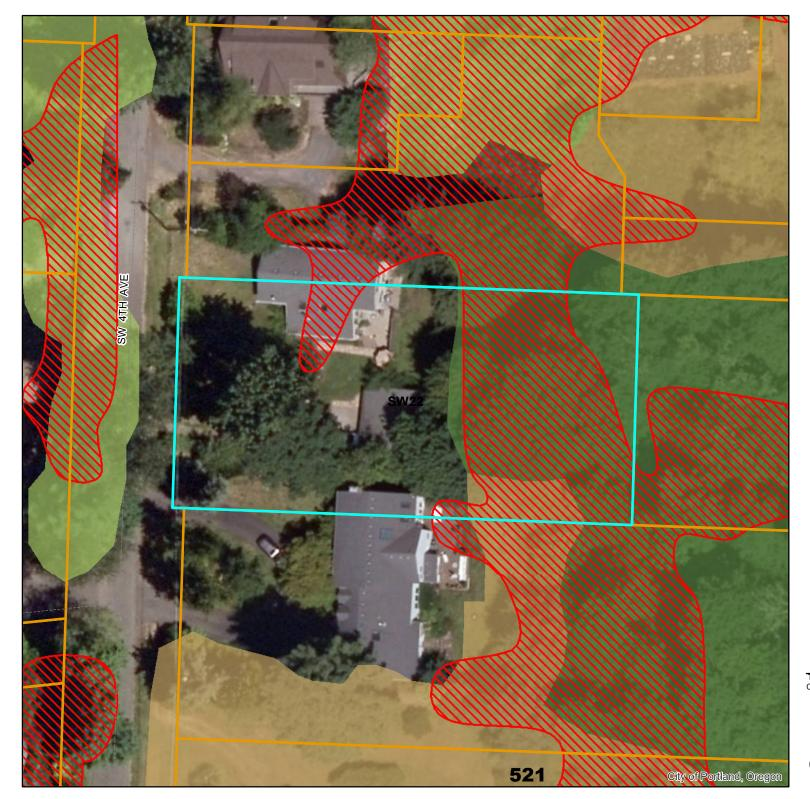
Legend



Site Visit Tax Lot Draft C Zones - 4/21/21 Draft P Zones - 4/21/21 Existing C Zone Existing P Zone building footprints Taxlots

DRAFT

April 5, 2021





City of Portland, Oregon

Environmental Overlay Zone Map Correction Project

Vegetation and Slope

10660 SW 4th Ave



October 9, 2020

 The information on the map was derived from digital databases

 Care was taken in the creation of this map but it is provided "as

 is". The City of Portland ensures meaningful access to city

 programs, services, and activities to comply with Civil Rights

 Title VI and ADA Title II laws and reasonably provides:

 translation, interpretation, modifications, accommodations,

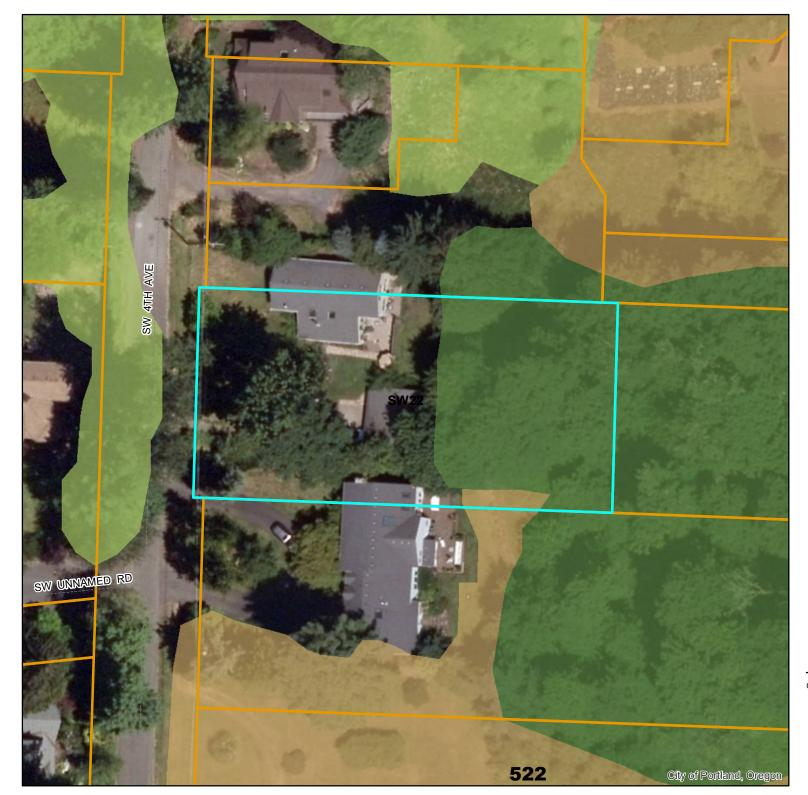
 alternative formats, auxiliary aids and services. To request

 these services, contact 503-823-7700, City TTY

 503-823-6868, Relay Service: 711.

 0
 25

 50





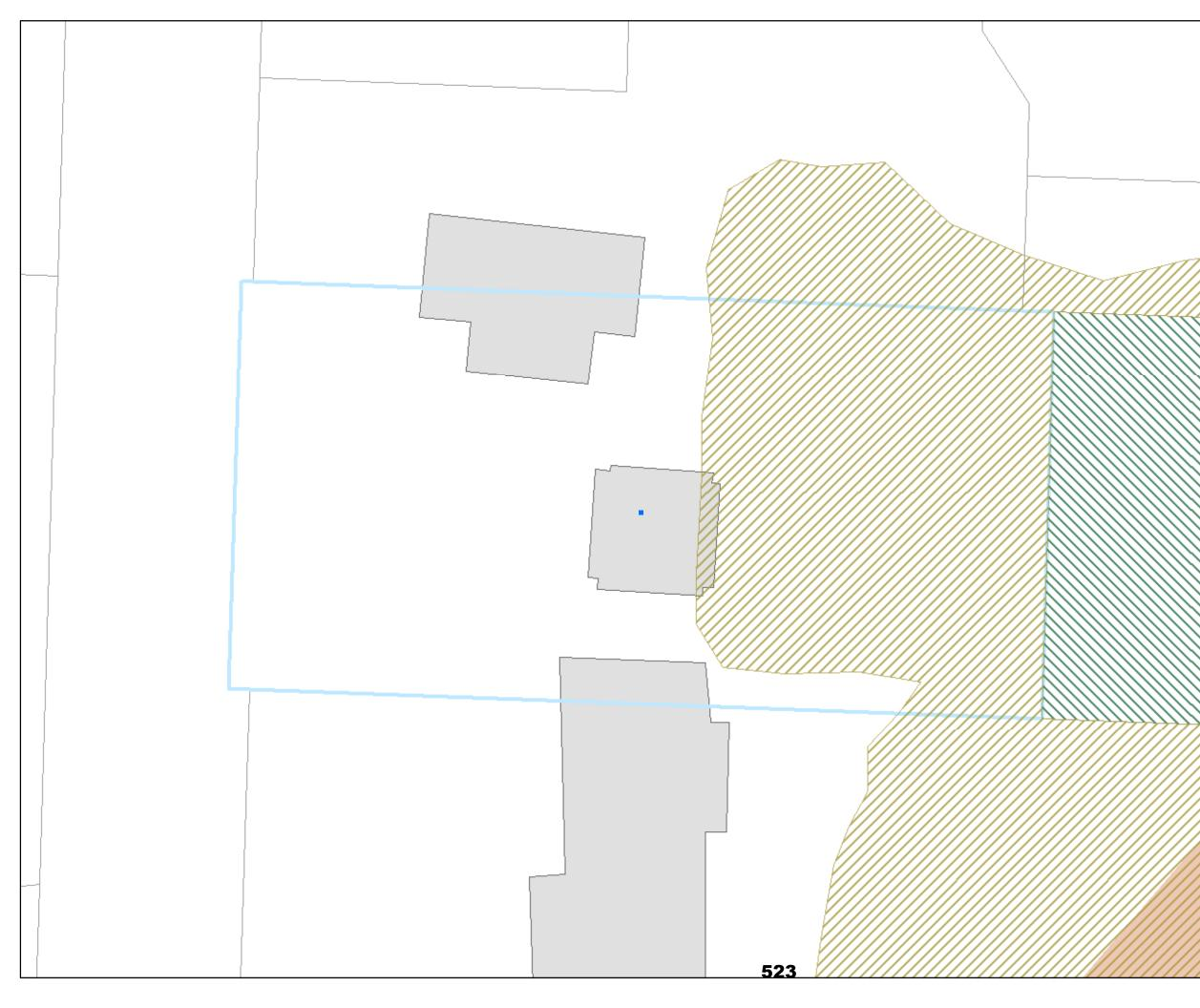
City of Portland, Oregon

Environmental Overlay Zone Map Correction Project

Natural Resources - After 10660 SW 4th Ave R184457

Explanation: Remap forest vegetation along north lot line to exclude single line of trees.







Environmental Overlay Zone Map Correction Project

Address:

10660 SW 4TH AVE R184457

Legend



Site Visit Tax Lot Draft C Zones - 4/21/21 Draft P Zones - 4/21/21 Existing C Zone Existing P Zone building footprints Taxlots

DRAFT

April 5, 2021





City of Portland, Oregon

Environmental Overlay Zone Map Correction Project

Natural Resources - Before 4155 SW Hillsdale Ave (R141687)

Explanation:

Legend

site taxlots piped stream segment open stream channel forest woodland shrubland herbaceous

DRAFT

September 20, 2020






City of Portland, Oregon

Environmental Overlay Zone Map Correction Project

Natural Resources - After 4155 SW Hillsdale Ave (R141687)

Explanation: Updated tree canopy mapping to create a break between patches and reclassify as woodland vegetation

Legend



DRAFT

October 8, 2020

 The information on the map was derived from digital databases

 Care was taken in the creation of this map but it is provided "as

 is". The City of Portland ensures meaningful access to city

 programs, services, and activities to comply with Civil Rights

 Title VI and ADA Title II laws and reasonably provides:

 translation, interpretation, modifications, accommodations,

 alternative formats, auxiliary aids and services. To request

 these services, contact 503-823-7700, City TTY

 503-823-6868, Relay Service: 711.

 0
 90

 180 Feet



Environmental Overlay Zone Map Correction Project

Address:

4155 SW Hillsdale Ave R141687

Legend



DRAFT

April 23, 2021





City of Portland, Oregon

Environmental Overlay Zone Map Correction Project

Natural Resources - Before 3128 NW Verde Vista Ter (R198132)


Explanation:

Legend

site taxlots piped stream segment open stream channel forest woodland shrubland herbaceous

DRAFT

October 8, 2020








City of Portland, Oregon

Environmental Overlay Zone Map Correction Project

Natural Resources - After 3128 NW Verde Vista Ter (R198132)


Explanation: Updated tree canopy mapping to create a break between patches and reclassify as woodland vegetation

Legend



DRAFT

October 8, 2020



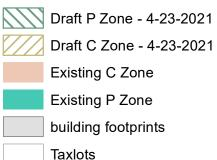


THE BUREAU OF PLANNING & SUSTAINABILITY **Environmental Overlay Zone Map Correction Project**

Address:

3128 NW Verde Vista Ter R198132

Legend



DRAFT

April 23, 2021





City of Portland, Oregon

Environmental Overlay Zone Map Correction Project

Natural Resources - Before 7494 Sw 48th Ave (R329486)


Explanation:

Legend

site taxlots piped stream segment open stream channel forest woodland shrubland herbaceous

DRAFT

October 8, 2020







City of Portland, Oregon

Environmental Overlay Zone Map Correction Project

Natural Resources - After 7494 Sw 48th Ave (R329486)


Explanation: Updated tree canopy mapping to create a break between patches and reclassify as woodland vegetation

Legend

site taxlots piped stream segment open stream channel forest woodland shrubland herbaceous

DRAFT

October 8, 2020







Address:

7494 SW 48th Ave R329486

Legend

Draft P Zone - 4-23-2021

Draft C Zone - 4-23-2021

Existing C Zone

Existing P Zone

building footprints

Taxlots

DRAFT

April 23, 2021





City of Portland, Oregon

Environmental Overlay Zone Map Correction Project

Natural Resources - Before 1735 SW Prospect Dr (R128340)

Explanation:

Legend

site taxlots piped stream segment open stream channel forest woodland shrubland herbaceous

DRAFT

October 8, 2020





Bureau of Planning and Sustainability Innovation. Collaboration. Practical Solutions. City of Portland, Oregon

Environmental Overlay Zone Map Correction Project

Natural Resources - After 1735 SW Prospect Dr (R128340)

Explanation: Updated tree canopy mapping to create a break between patches and reclassify as woodland vegetation

Legend



DRAFT

October 8, 2020

 The information on the map was derived from digital databases

 Care was taken in the creation of this map but it is provided "as

 is". The City of Portland ensures meaningful access to city

 programs, services, and activities to comply with Civil Rights

 Title VI and ADA Title II laws and reasonably provides:

 translation, interpretation, modifications, accommodations,

 alternative formats, auxiliary aids and services. To request

 these services, contact 503-823-7700, City TTY

 503-823-6868, Relay Service: 711.

 0
 50





Address:

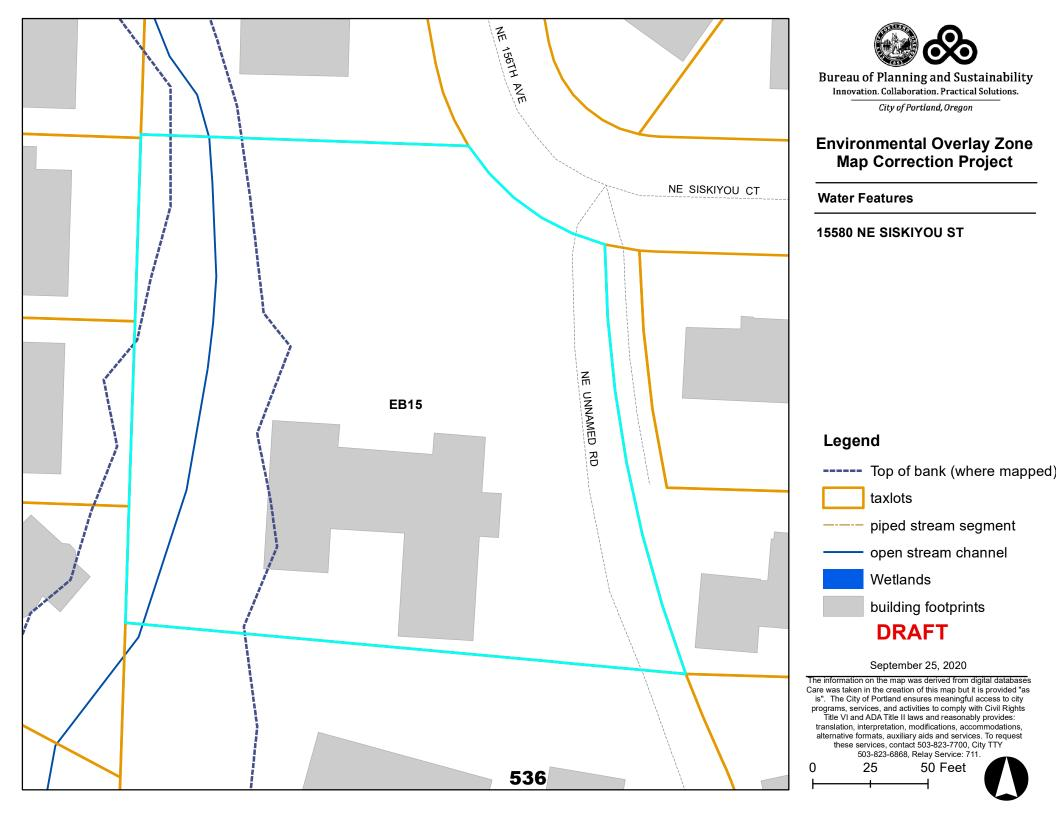
1735 SW Prospect R128340

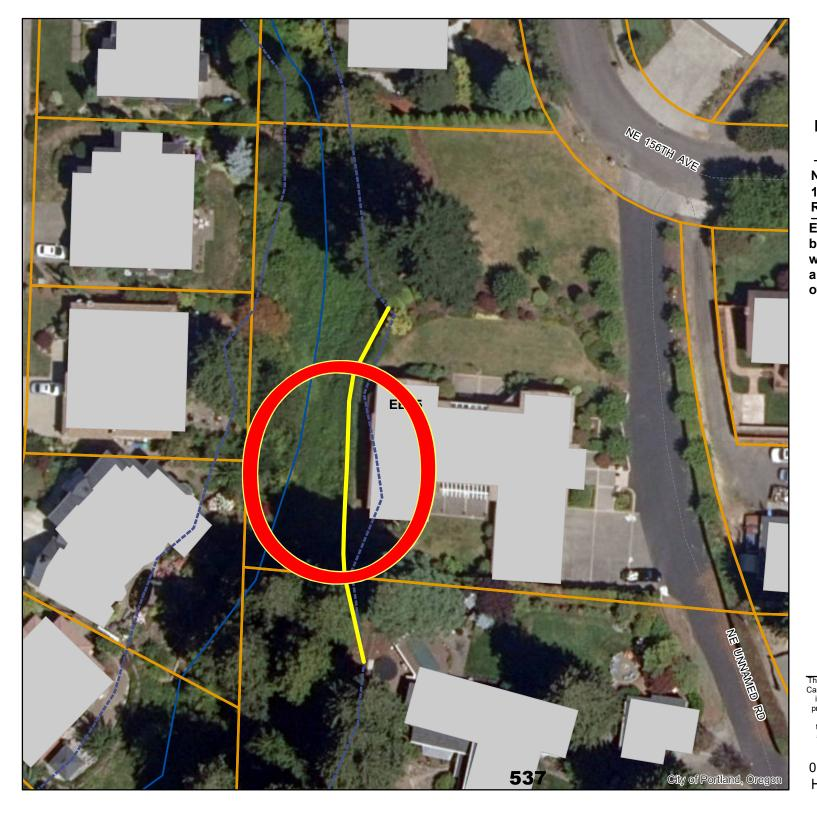
Legend

Draft P Zone - 4-23-2021 Draft C Zone - 4-23-2021 Existing C Zone Existing P Zone building footprints Taxlots

DRAFT

April 23, 2021








City of Portland, Oregon

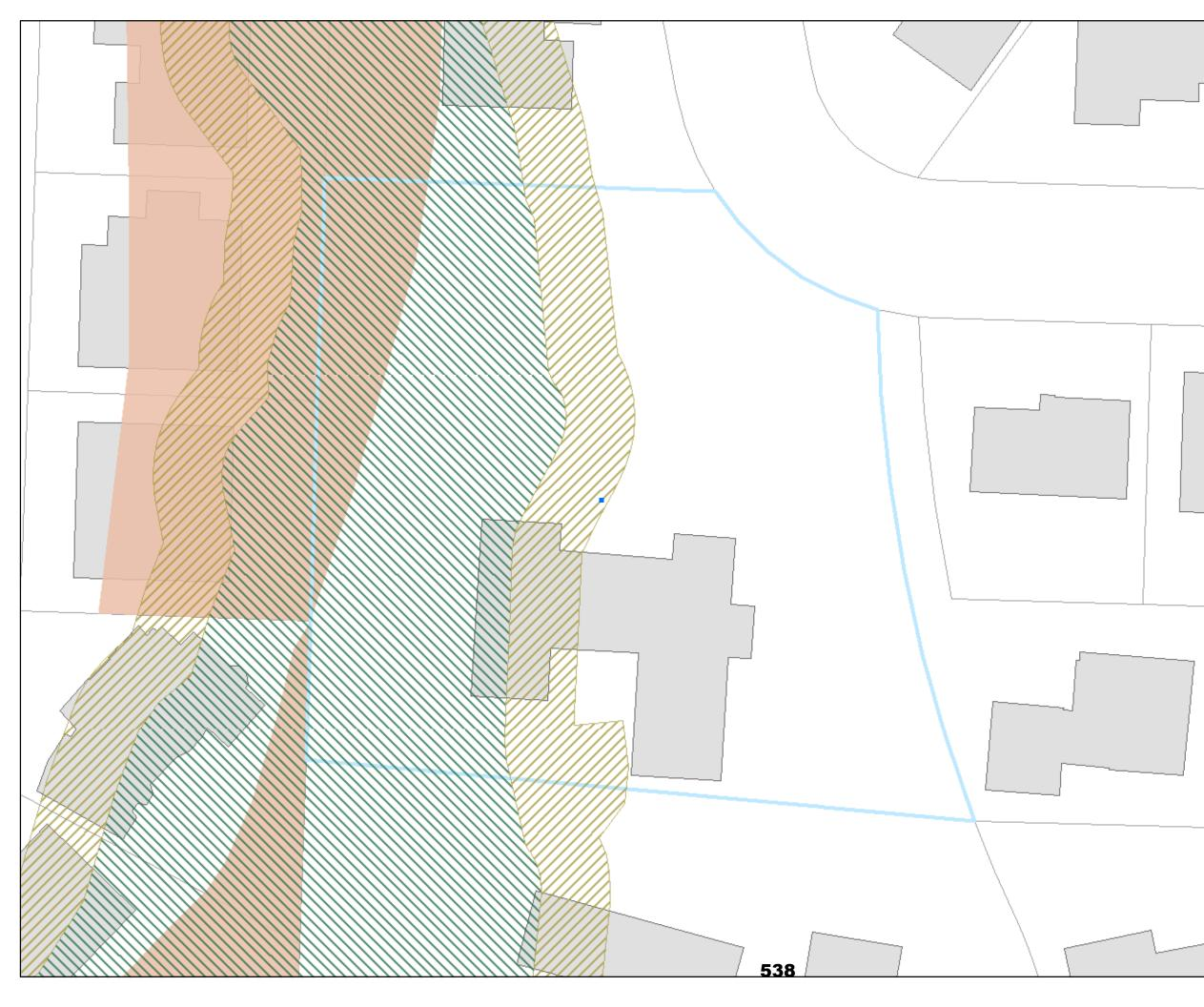
Environmental Overlay Zone Map Correction Project

Natural Resources - After 15580 NE SISKIYOU CT R318673

Explanation: Adjust top of bank mapping to avoid intersection with building and retaining wall and to better follow actual contour of channel.



translation, interpretation, modifications, accommodations, alternative formats, auxiliary aids and services. To request these services, contact 503-823-7700, City TTY 503-823-6868, Relay Service: 711. 30 60 Feet





Environmental Overlay Zone Map Correction Project

Address:

15580 NE SISKIYOU ST R318673

Legend



Site Visit Tax Lot

Draft C Zones - 4/21/21



Draft P Zones - 4/21/21

Existing C Zone

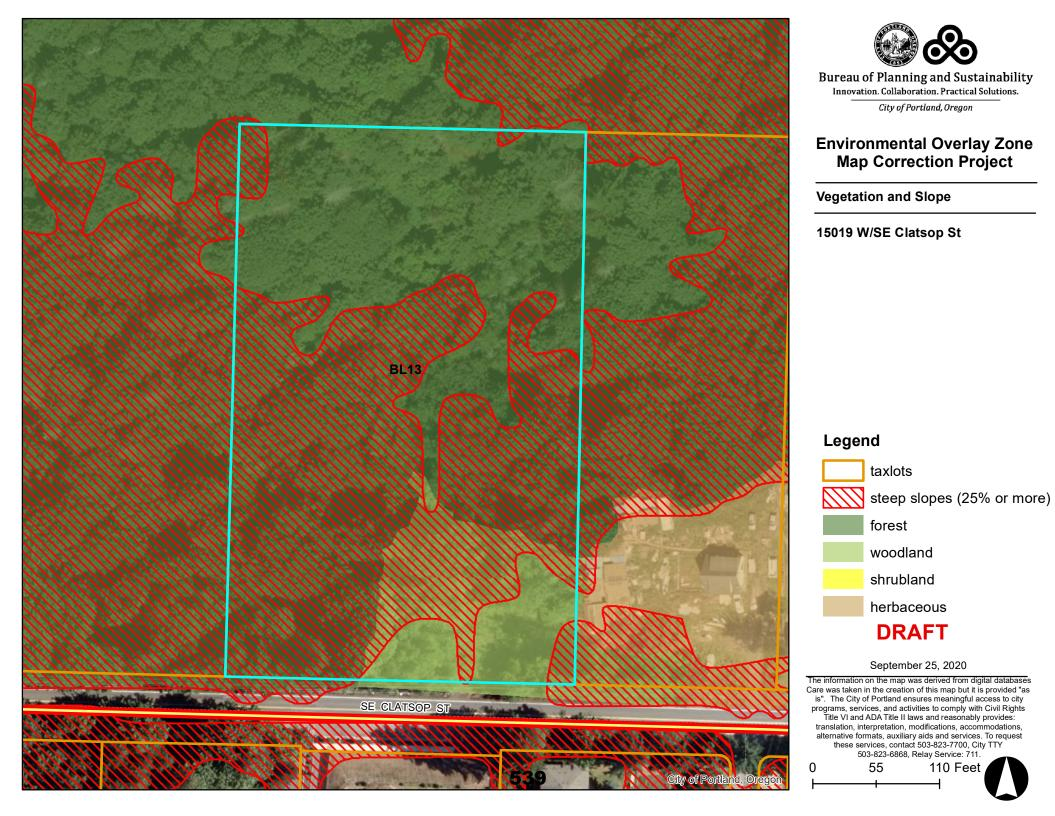
Existing P Zone

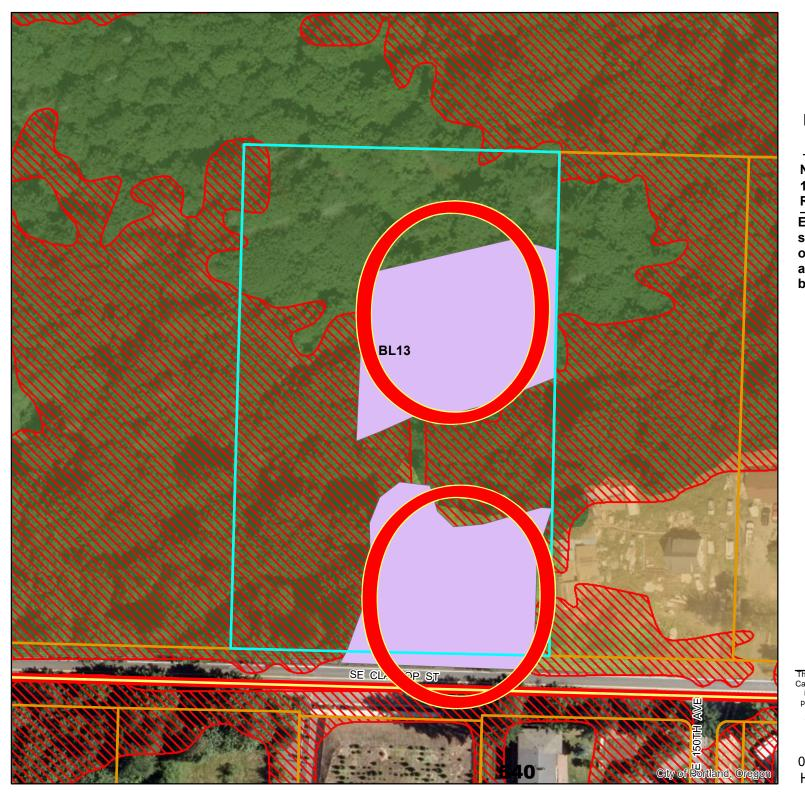
building footprints

Taxlots

DRAFT

April 5, 2021







City of Portland, Oregon

Environmental Overlay Zone Map Correction Project

Natural Resources - After 15019 W/ SE CLATSOP ST R337105

Explanation: Remove steep slope designations from portions of lot in SE corner to the north and south of creek and existing bridge.



 The information on the map was derived from digital databases

 Care was taken in the creation of this map but it is provided "as

 is". The City of Portland ensures meaningful access to city

 programs, services, and activities to comply with Civil Rights

 Title VI and ADA Title II laws and reasonably provides:

 translation, interpretation, modifications, accommodations,

 alternative formats, auxiliary aids and services. To request

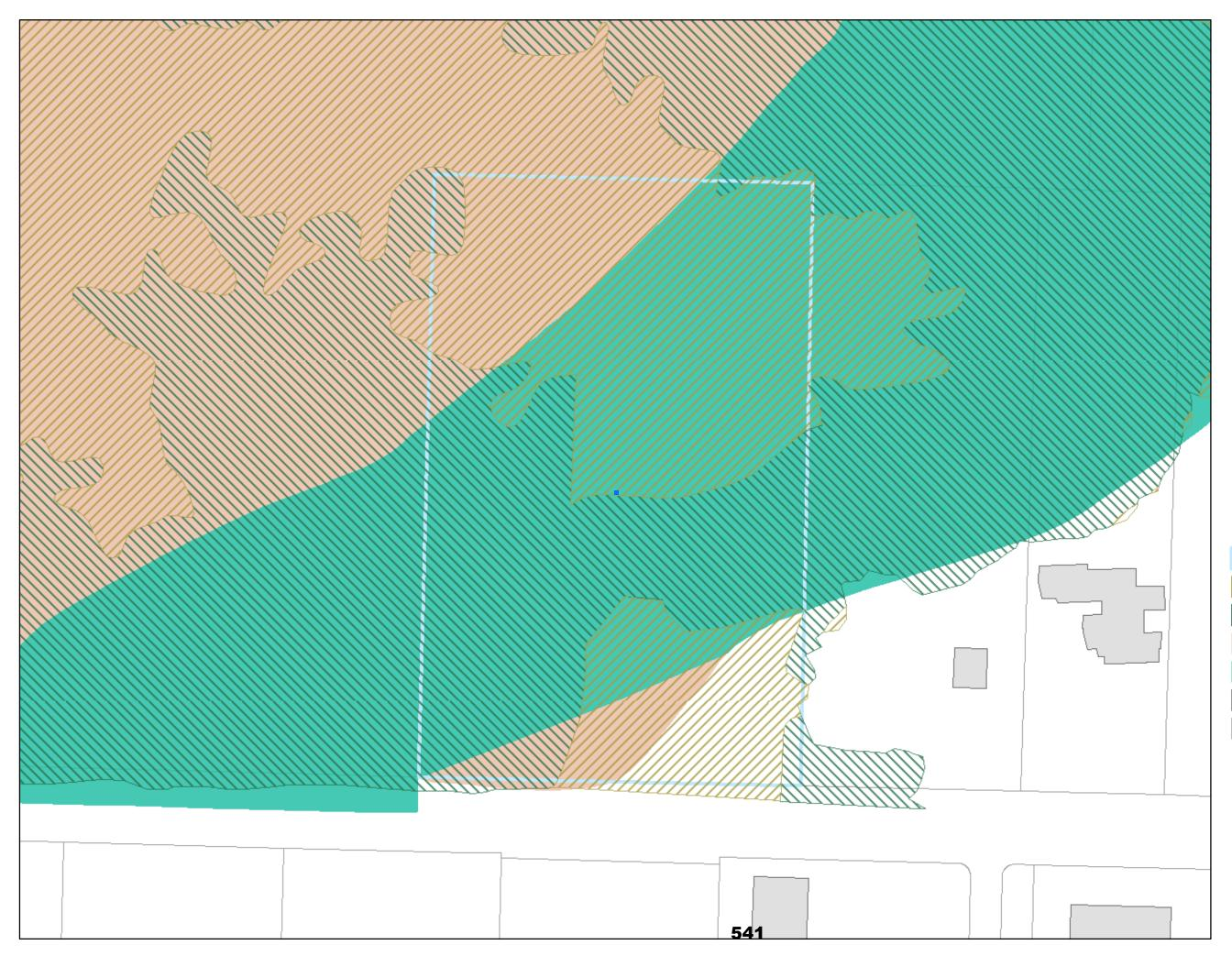
 these services, contact 503-823-7700, City TTY

 503-823-6868, Relay Service: 711.

 0
 60

 120

 Feet





Environmental Overlay Zone Map Correction Project

Address:

15019 W/ SE CLATSOP ST R337105

Legend



Site Visit Tax Lot

Draft C Zones - 4/21/21

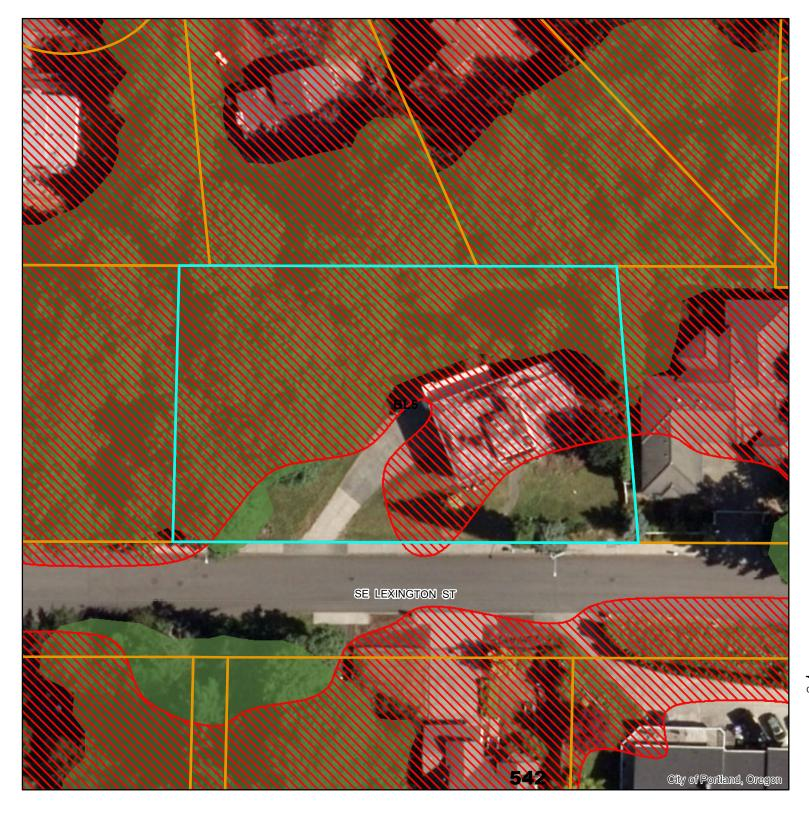
Draft P Zones - 4/21/21

- Existing C Zone
- Existing P Zone
- building footprints

Taxlots

DRAFT

April 5, 2021






City of Portland, Oregon

Environmental Overlay Zone Map Correction Project


Vegetation and Slope

11821 SE Lexington St





September 25, 2020







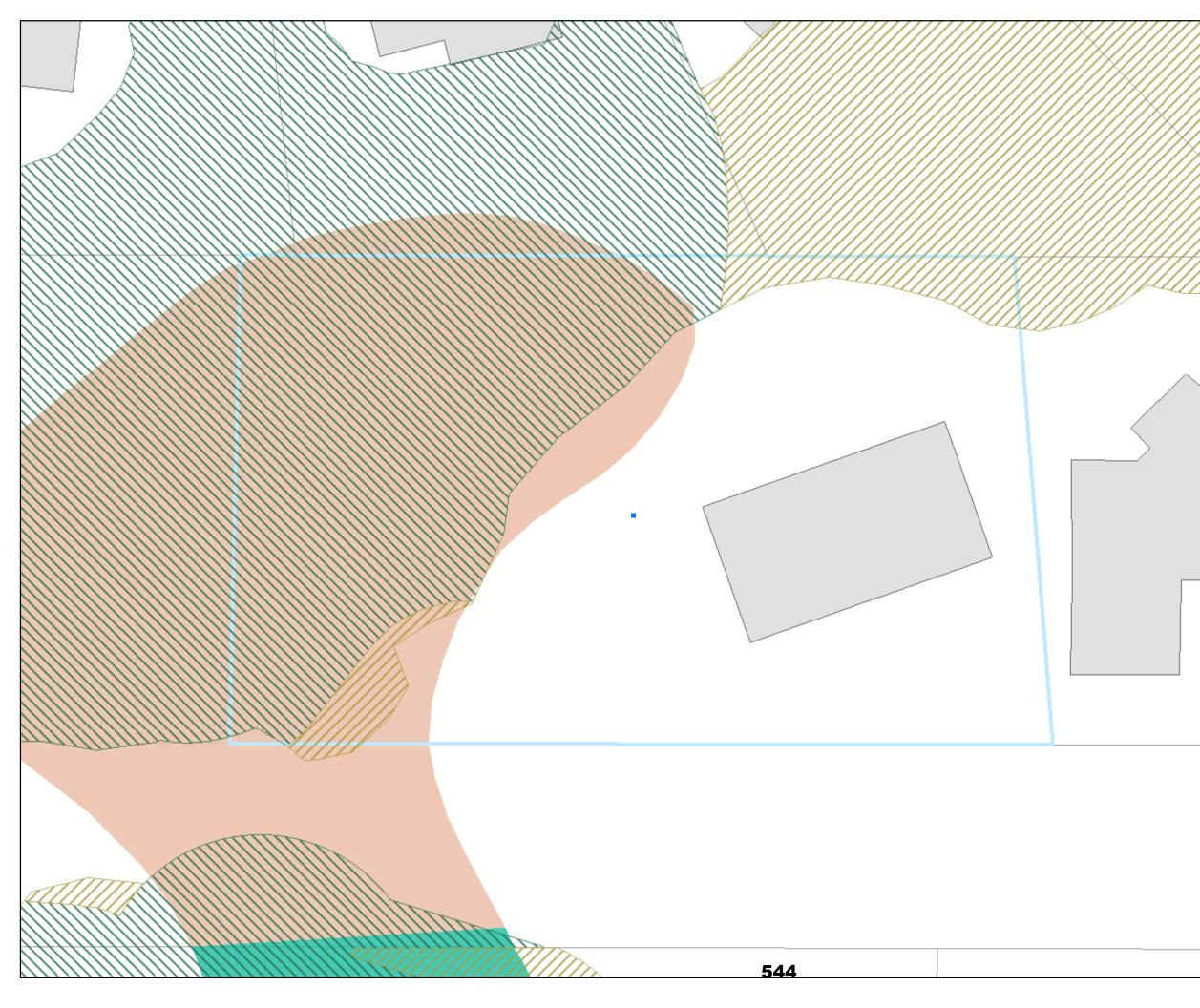
City of Portland, Oregon

Environmental Overlay Zone Map Correction Project

Natural Resources - After 11821 SE Lexington St R153879

Explanation: Remap forest vegetation to exclude low structure vegetation on slope behind house.







Environmental Overlay Zone Map Correction Project

Address:

11821 SE LEXINGTON ST R153879

Legend



Site Visit Tax Lot

Draft C Zones - 4/21/21




Draft P Zones - 4/21/21

- Existing C Zone
- Existing P Zone
- building footprints

Taxlots

DRAFT

April 5, 2021






City of Portland, Oregon

Environmental Overlay Zone Map Correction Project

Vegetation and Slope

1885 N/NW Ramsey Dr









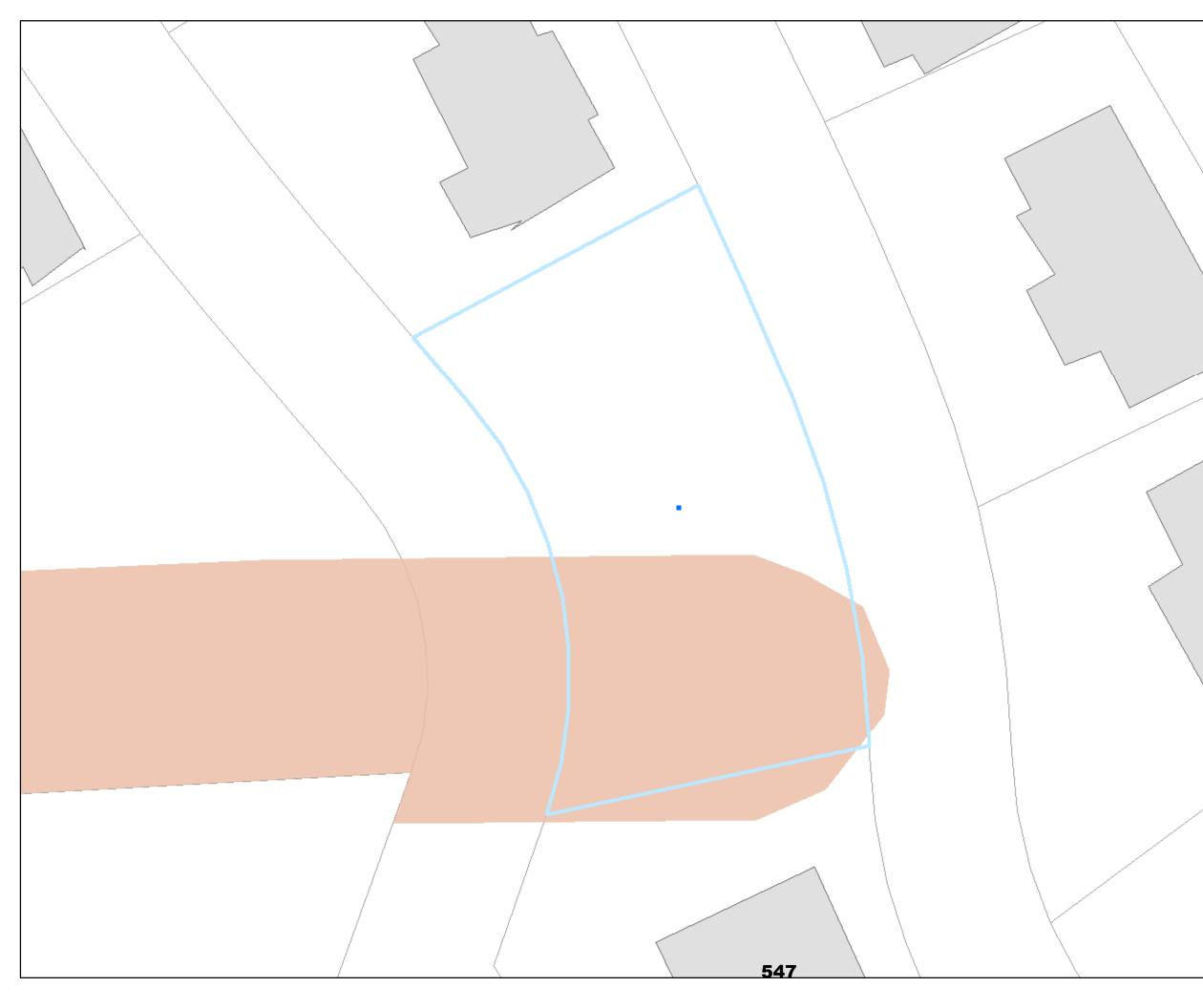
City of Portland, Oregon

Environmental Overlay Zone Map Correction Project

Natural Resources - After 1885 N/NW Ramsey Dr R270731

Explanation: Remap forest vegetation. Trees have been removed from the lot. Also, remove conservation overlay from entire forest patch. Forest is not contiguous to any water resources.







Environmental Overlay Zone Map Correction Project

Address:

1885 N/ NW RAMSEY DR R270731

Legend



Site Visit Tax Lot Draft C Zones - 4/21/21 Draft P Zones - 4/21/21

- Existing C Zone
- Existing P Zone
- building footprints

Taxlots

DRAFT

April 5, 2021





Bureau of Planning and Sustainability Innovation. Collaboration. Practical Solutions. City of Portland, Oregon

Environmental Overlay Zone Map Correction Project

Vegetation and Slope

6210 SW Sheridan St

Legend



October 5, 2020

 The information on the map was derived from digital databases

 Care was taken in the creation of this map but it is provided "as

 is". The City of Portland ensures meaningful access to city

 programs, services, and activities to comply with Civil Rights

 Title VI and ADA Title II laws and reasonably provides:

 translation, interpretation, modifications, accommodations,

 alternative formats, auxiliary aids and services. To request

 these services, contact 503-823-7700, City TTY

 503-823-6868, Relay Service: 711.

 0
 20

 40





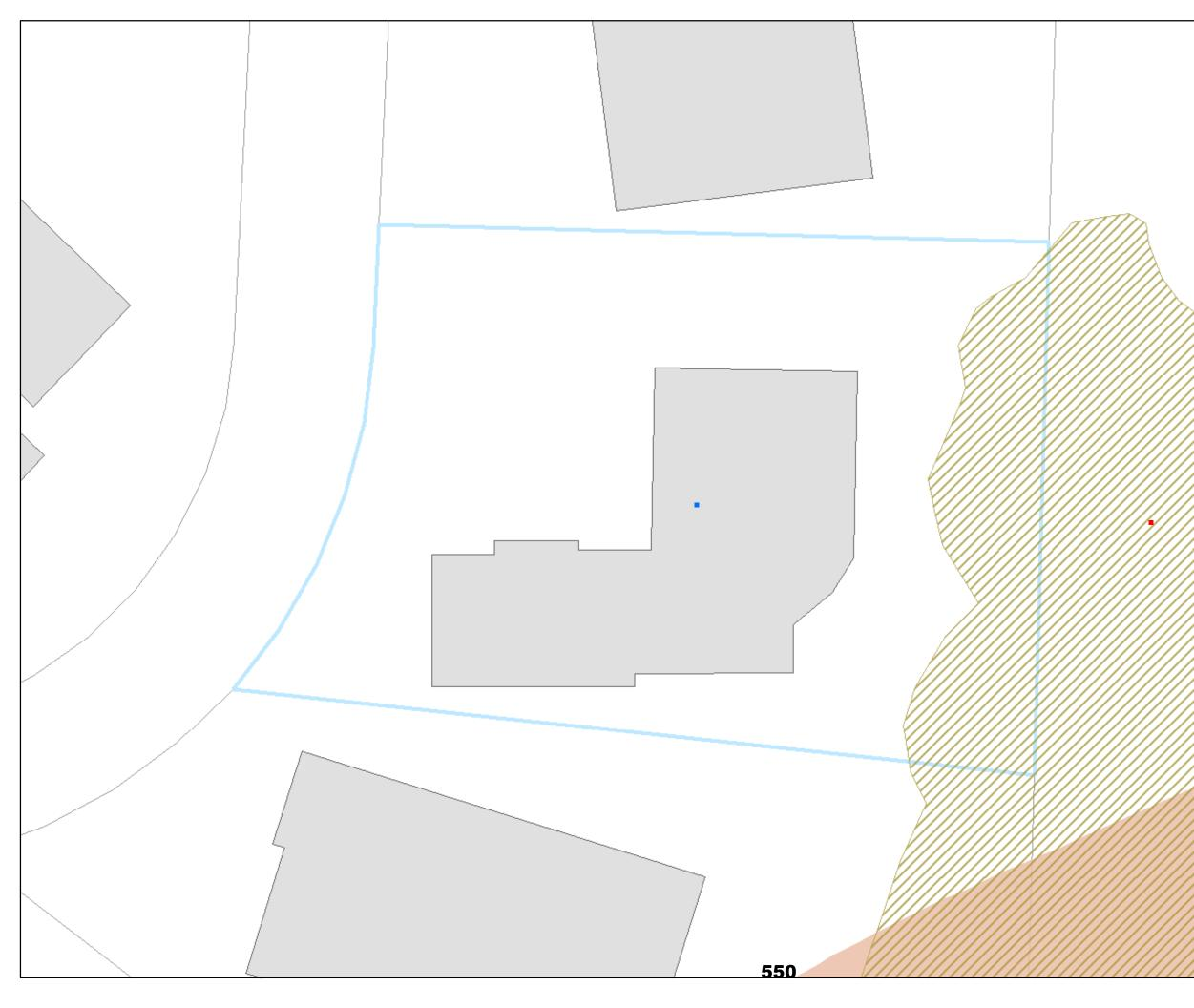
City of Portland, Oregon

Environmental Overlay Zone Map Correction Project

Natural Resources - After 6210 SW Sheridan St R126599

Explanation: Remap forest vegetation to exclude red cedar tree that is disconnected from larger forest patch.







Environmental Overlay Zone Map Correction Project

Address:

6210 SW SHERIDAN ST R126599

Legend

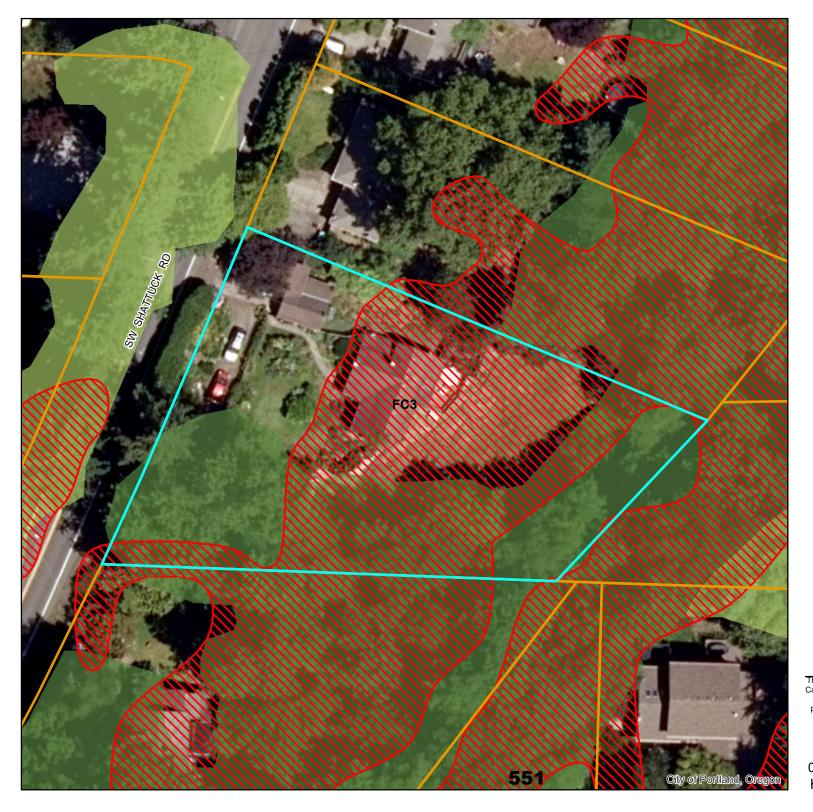


Site Visit Tax Lot Draft C Zones - 4/21/21 Draft P Zones - 4/21/21 Existing C Zone Existing P Zone building footprints

Taxlots

DRAFT

April 5, 2021





City of Portland, Oregon

Environmental Overlay Zone Map Correction Project

Vegetation and Slope

4324 SW Shattuck Rd



The information on the map was derived from digital databases Care was taken in the creation of this map but it is provided "as is". The City of Portland ensures meaningful access to city programs, services, and activities to comply with Civil Rights Title VI and ADA Title II laws and reasonably provides: translation, interpretation, modifications, accommodations,







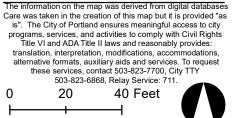
City of Portland, Oregon

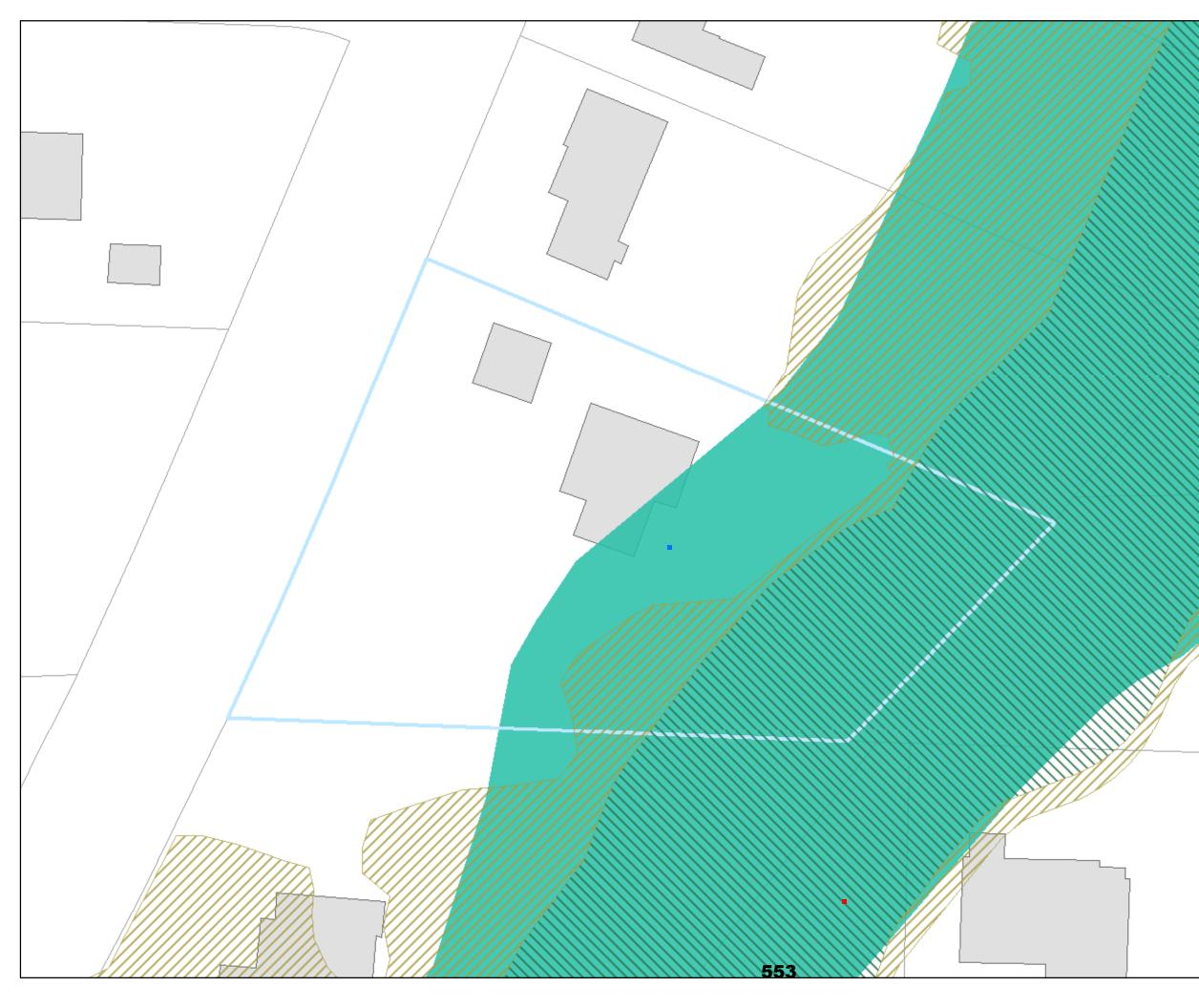
Environmental Overlay Zone Map Correction Project

Natural Resources - After 4324 SW Shattuck Rd R327306

Explanation: Remap forest vegetation to exclude large maple that is not connected to larger forest patch.









THE BUREAU OF PLANNING & SUSTAINABILITY

Environmental Overlay Zone Map Correction Project

Address:

4324 SW SHATTUCK RD R327306

Legend

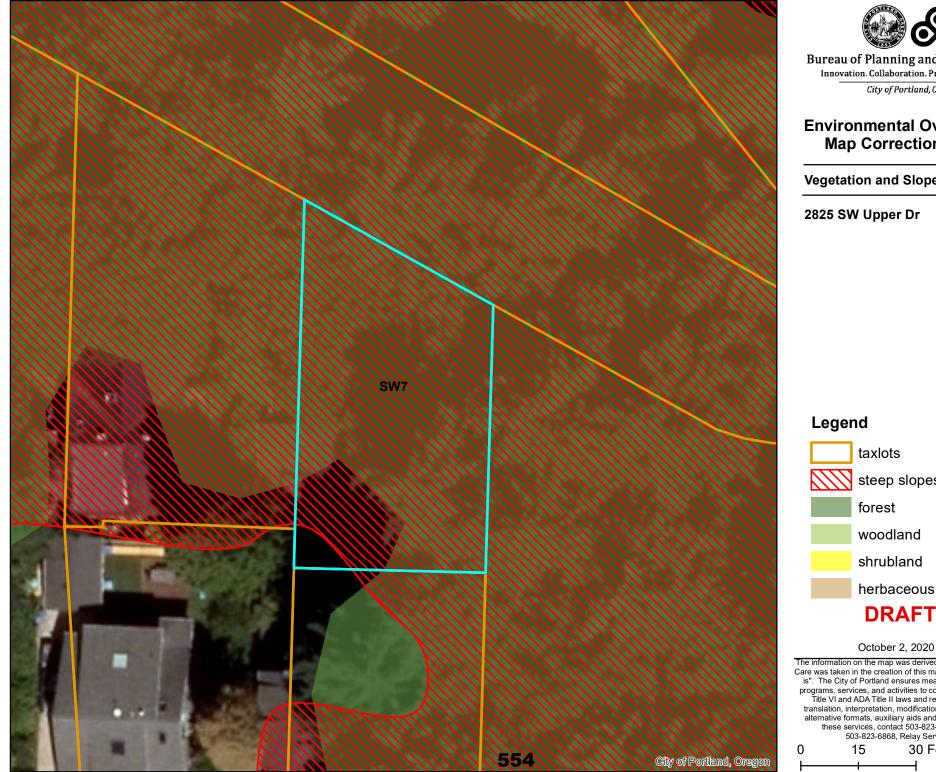


Site Visit Tax Lot Draft C Zones - 4/21/21 Draft P Zones - 4/21/21 Existing C Zone Existing P Zone building footprints Taxlots

DRAFT

April 5, 2021

The information on the map was derived from digital databases Care was taken in the creation of this map but it is provided "as is". The City of Portland ensures meaningful access to city programs, services, and activities to comply with Civil Rights Title VI and ADA Title II laws and reasonably provides: translation, interpretation, modifications, accommodations, alternative formats, auxiliary aids and services. To request these services, contact 503-823-7700, City TTY 503-823-6868, Relay Service: 711.





City of Portland, Oregon

Environmental Overlay Zone Map Correction Project

Vegetation and Slope

2825 SW Upper Dr



The information on the map was derived from digital databases Care was taken in the creation of this map but it is provided "as is". The City of Portland ensures meaningful access to city programs, services, and activities to comply with Civil Rights Title VI and ADA Title II laws and reasonably provides: translation, interpretation, modifications, accommodations, alternative formats, auxiliary aids and services. To request these services, contact 503-823-7700, City TTY 503-823-6868, Relay Service: 711. 30 Feet






City of Portland, Oregon

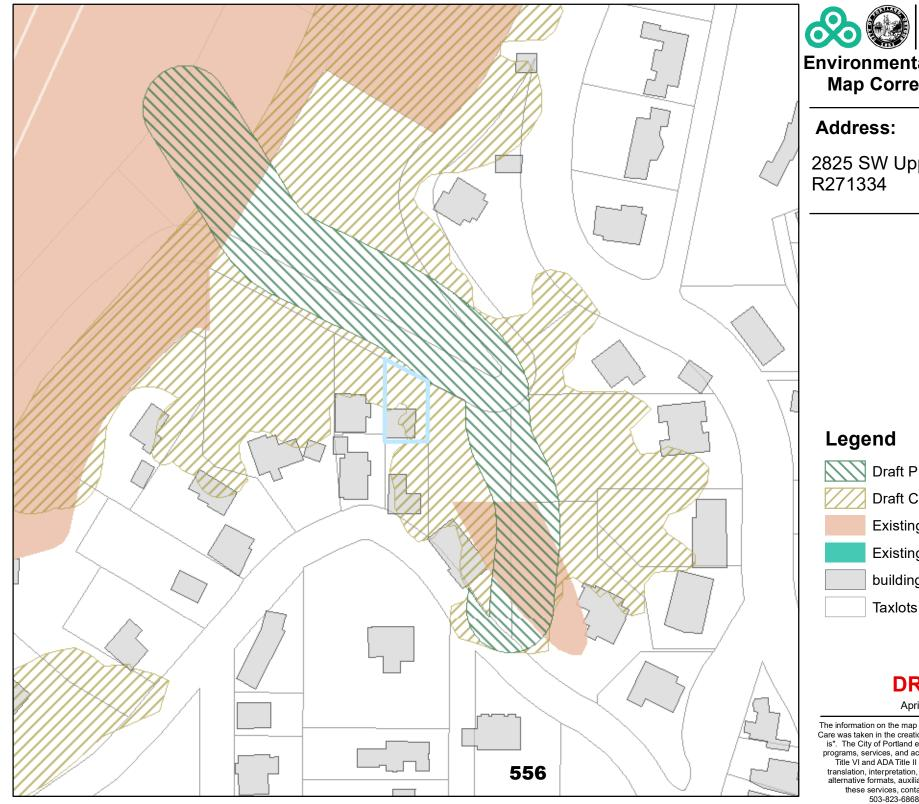
Environmental Overlay Zone Map Correction Project

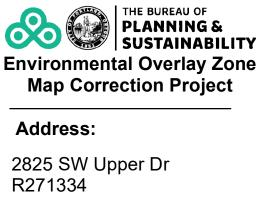
Natural Resources - After 2825 SW Upper Dr R271334

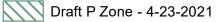
Explanation: Remap forest vegetation to follow drip line of forest on site.









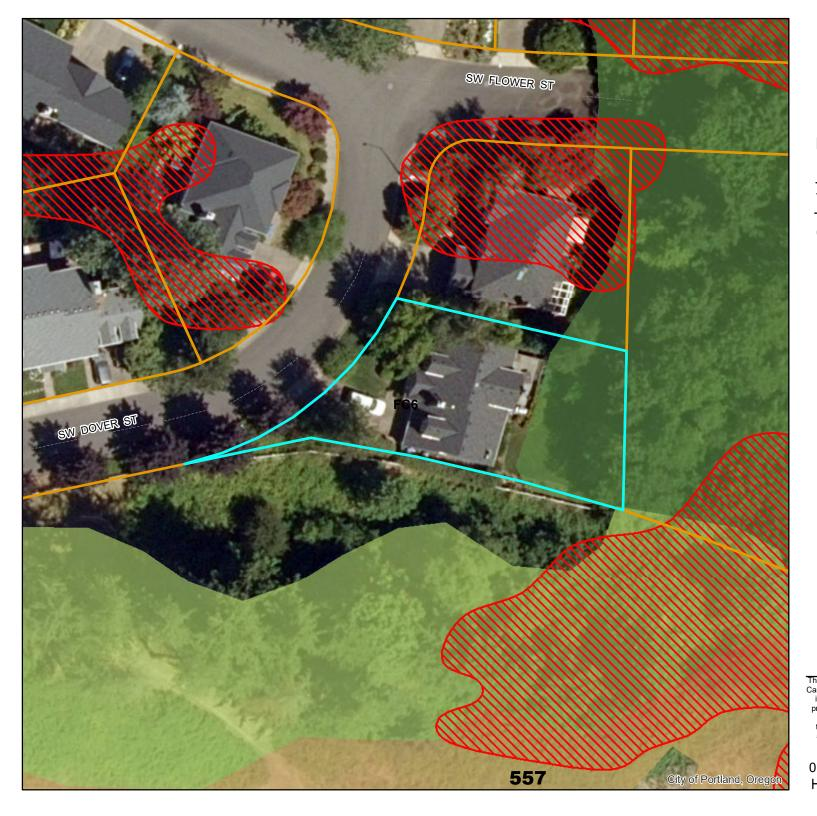


- Draft C Zone 4-23-2021
- Existing C Zone
- Existing P Zone
- building footprints

DRAFT

April 23, 2021

The information on the map was derived from digital databases Care was taken in the creation of this map but it is provided "as is". The City of Portland ensures meaningful access to city programs, services, and activities to comply with Civil Rights Title VI and ADA Title II laws and reasonably provides: translation, interpretation, modifications, accommodations, alternative formats, auxiliary aids and services. To request these services, contact 503-823-7700, City TTY 503-823-6868, Relay Service: 711.





City of Portland, Oregon

Environmental Overlay Zone Map Correction Project

Vegetation and Slope

6338 SW Dover St



The information on the map was derived from digital databases Care was taken in the creation of this map but it is provided "as is". The City of Portland ensures meaningful access to city programs, services, and activities to comply with Civil Rights Title VI and ADA Title II laws and reasonably provides: translation, interpretation, modifications, accommodations, alternative formats, auxiliary aids and services. To request these services, contact 503-823-7700, City TTY 503-823-6868, Relay Service: 711. 0 25 50 Feet






City of Portland, Oregon

Environmental Overlay Zone Map Correction Project

Natural Resources - After 6338 SW Dover St R145591

Explanation: Remap forest vegetation to follow drip line of forest along rear lot line.

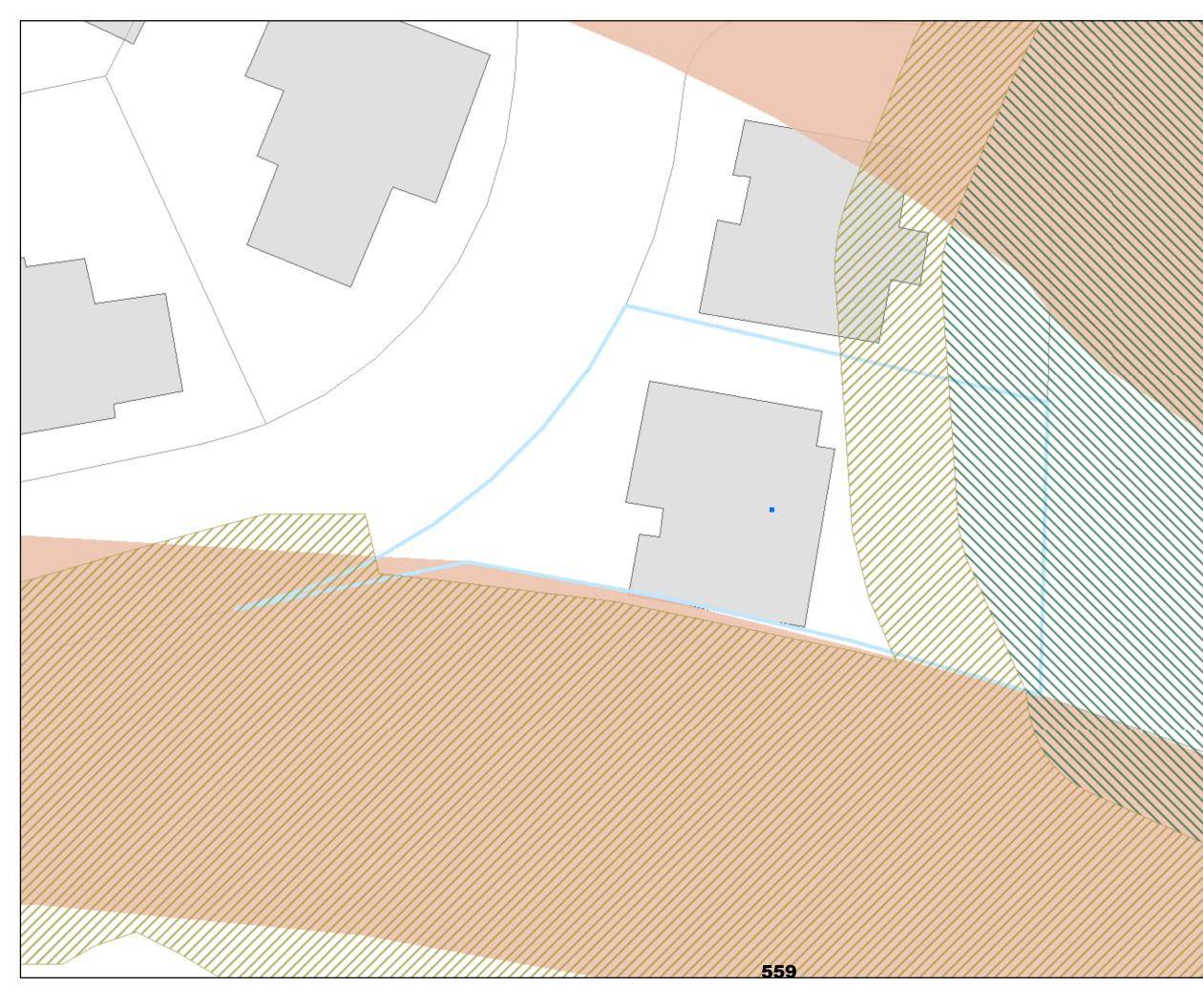
Legend



these services, contact 503-823-7700, City TTY 503-823-6868, Relay Service: 711.

40 Feet

20





THE BUREAU OF PLANNING & SUSTAINABILITY

Environmental Overlay Zone Map Correction Project

Address:

6338 SW DOVER ST R145591

Legend

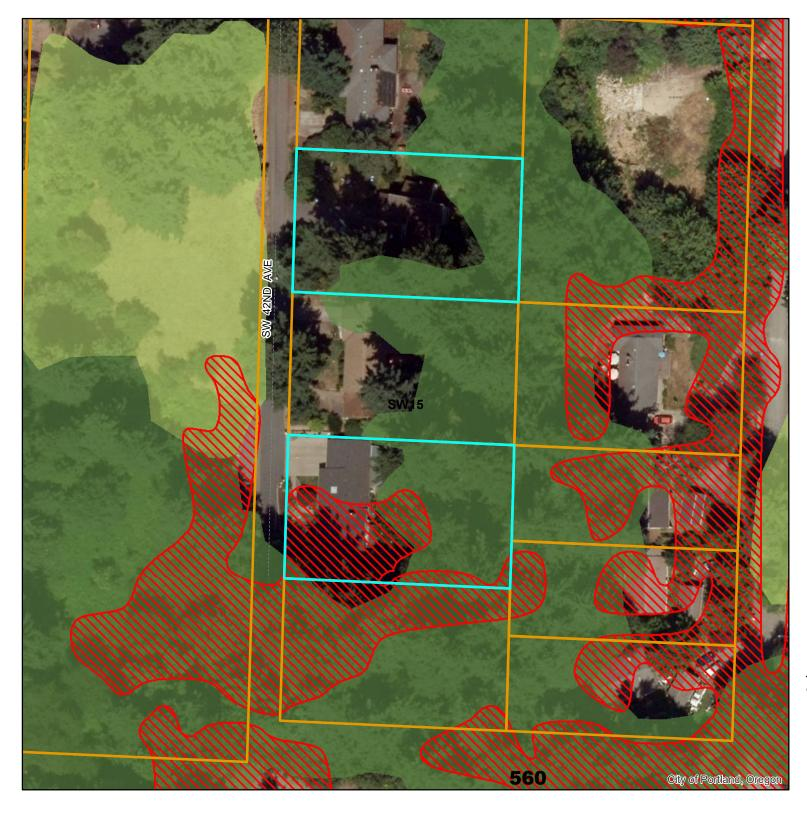


Site Visit Tax Lot Draft C Zones - 4/21/21 Draft P Zones - 4/21/21 Existing C Zone Existing P Zone building footprints Taxlots

DRAFT

April 5, 2021

The information on the map was derived from digital databases Care was taken in the creation of this map but it is provided "as is". The City of Portland ensures meaningful access to city programs, services, and activities to comply with Civil Rights Title VI and ADA Title II laws and reasonably provides: translation, interpretation, modifications, accommodations, alternative formats, auxiliary aids and services. To request these services, contact 503-823-7700, City TTY 503-823-6868, Relay Service: 711.





City of Portland, Oregon


Environmental Overlay Zone Map Correction Project

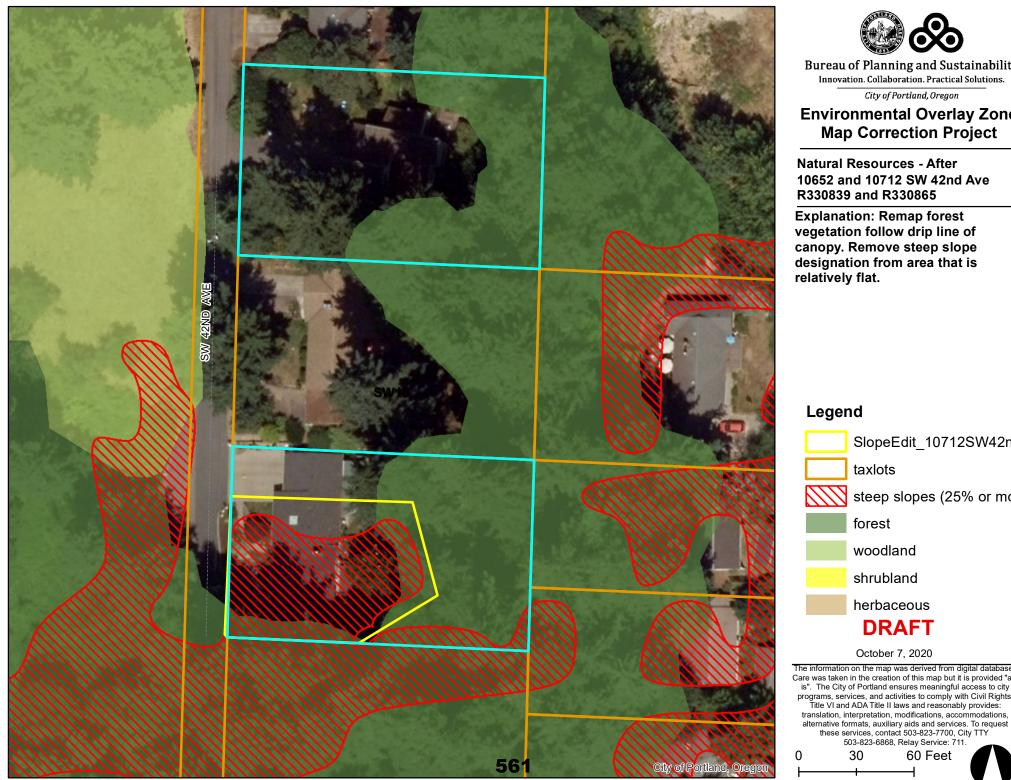
Vegetation and Slope

10652 and 10712 SW 42nd Ave



October 2, 2020





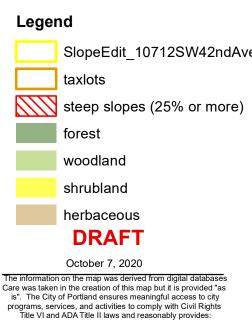


City of Portland, Oregon

Environmental Overlay Zone Map Correction Project

Natural Resources - After 10652 and 10712 SW 42nd Ave R330839 and R330865

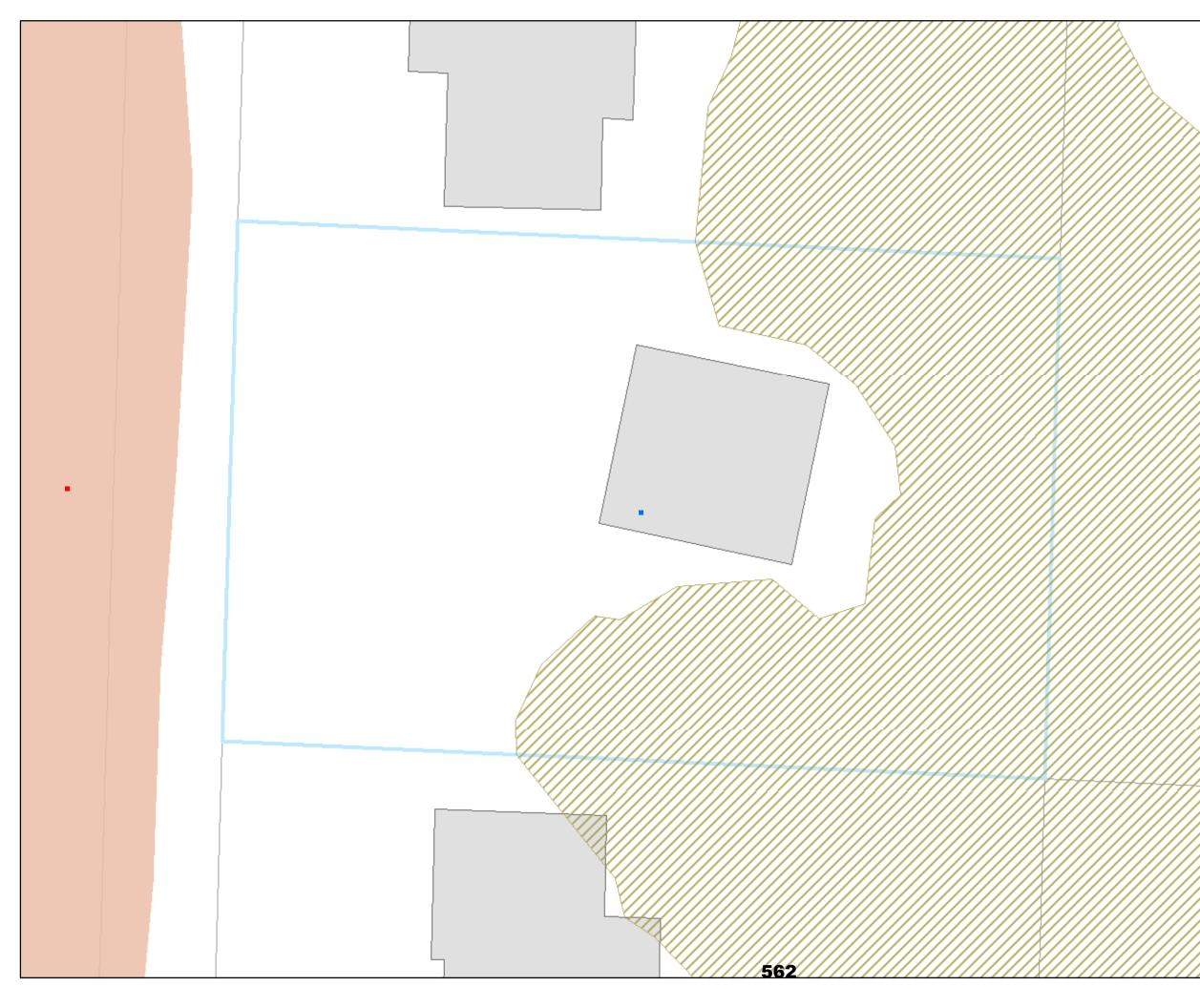
Explanation: Remap forest vegetation follow drip line of canopy. Remove steep slope designation from area that is relatively flat.



these services, contact 503-823-7700, City TTY 503-823-6868, Relay Service: 711.

60 Feet

30





THE BUREAU OF PLANNING & SUSTAINABILITY

Environmental Overlay Zone Map Correction Project

Address:

10652 SW 42ND AVE R330839

Legend



Site Visit Tax Lot Draft C Zones - 4/21/21 Draft P Zones - 4/21/21 Existing C Zone Existing P Zone building footprints Taxlots

DRAFT

April 5, 2021

The information on the map was derived from digital databases Care was taken in the creation of this map but it is provided "as is". The City of Portland ensures meaningful access to city programs, services, and activities to comply with Civil Rights Title VI and ADA Title II laws and reasonably provides: translation, interpretation, modifications, accommodations, alternative formats, auxiliary aids and services. To request these services, contact 503-823-7700, City TTY 503-823-6868, Relay Service: 711.