





Innovation. Collaboration. Practical Solutions.

City of Portland, Oregon

Environmental Overlay Zone Map Correction Project

Natural Resources - Before 3719 SW 12th Ave R247136

Legend

taxlots

forest

woodland

shrubland

herbaceous

DRAFT

December 15, 2020

The information on the map was derived from digital databases Care was taken in the creation of this map but it is provided "as is". The City of Portland ensures meaningful access to city programs, services, and activities to comply with Civil Rights Title VI and ADA Title II laws and reasonably provides: translation, interpretation, modifications, accommodations, alternative formats, auxiliary aids and services. To request these services, contact 503-823-7700, City TTY 503-823-6868, Relay Service: 711.

15 30 Feet









Innovation. Collaboration. Practical Solutions.

City of Portland, Oregon

Environmental Overlay Zone Map Correction Project

Natural Resources - After 3719 SW 12th Ave R247136

Exclude area from forest mapping that was formerly occupied by dying alder trees, for which a tree removal permit has been issued.

Legend

taxlots

forest

woodland

shrubland

herbaceous

DRAFT

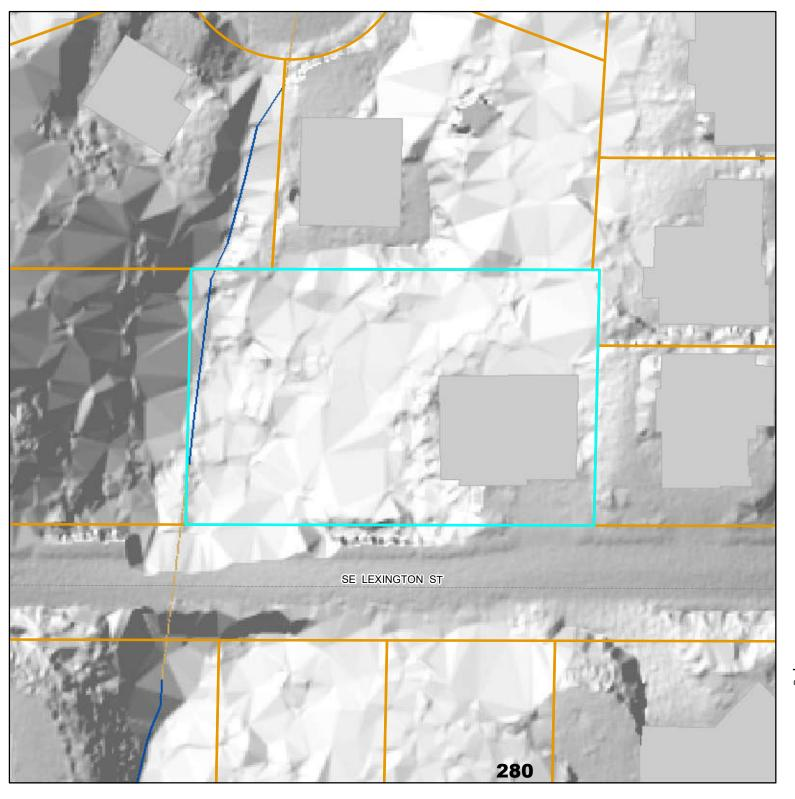
December 15, 2020

The information on the map was derived from digital databases Care was taken in the creation of this map but it is provided "as is". The City of Portland ensures meaningful access to city programs, services, and activities to comply with Civil Rights Title VI and ADA Title II laws and reasonably provides: translation, interpretation, modifications, accommodations, alternative formats, auxiliary aids and services. To request these services, contact 503-823-7700, City TTY 503-823-6868, Relay Service: 711.

15 30 Feet









Innovation. Collaboration. Practical Solutions.

City of Portland, Oregon

Environmental Overlay Zone Map Correction Project

Water Features

11929 SE Lexington St

Legend

taxlots

---- piped stream segment

open stream channel

Wetlands

building footprints

DRAFT

December 9, 2020

The information on the map was derived from digital databases Care was taken in the creation of this map but it is provided "as is". The City of Portland ensures meaningful access to city programs, services, and activities to comply with Civil Rights Title VI and ADA Title II laws and reasonably provides: translation, interpretation, modifications, accommodations, alternative formats, auxiliary aids and services. To request these services, contact 503-823-7700, City TTY 503-823-6868, Relay Service: 711.

25 50 Feet









Innovation. Collaboration. Practical Solutions.

City of Portland, Oregon

Environmental Overlay Zone Map Correction Project

Natural Resources - After 11929 SE Lexington St R153881

Delete stream from inventory.
There was no sign of flowing
or standing water, nor was there
any evidence of a defined bed and
bank or area that was evidently
scoured by flowing water.

Legend

StreamEdit_11929SELexingt taxlots

---- piped stream segment

open stream channel

Wetlands

forest

woodland

shrubland

herbaceous

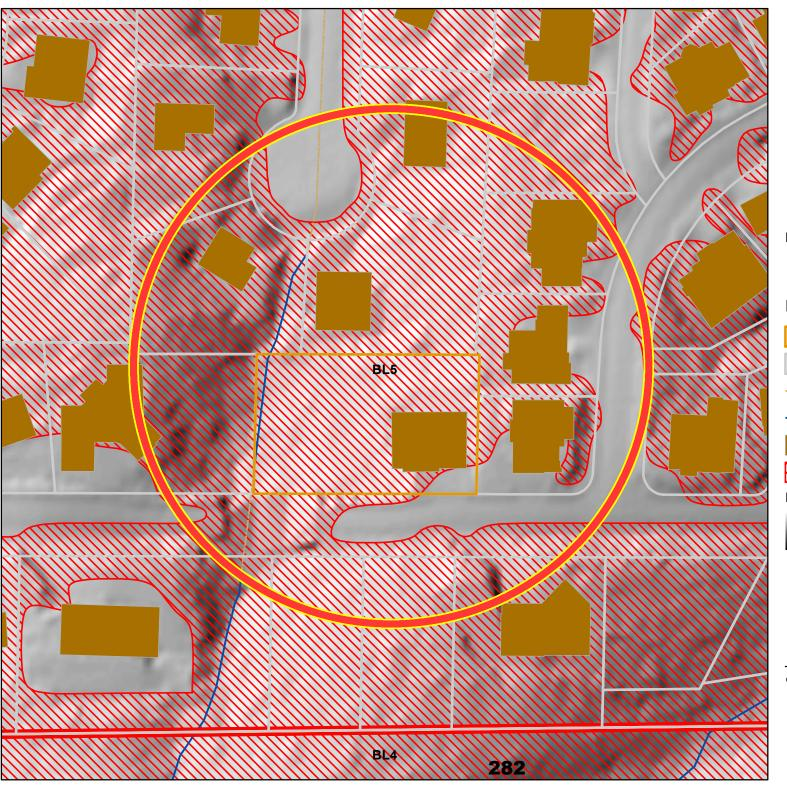
DRAFT

December 10, 2020

The information on the map was derived from digital databases Care was taken in the creation of this map but it is provided "as is". The City of Portland ensures meaningful access to city programs, services, and activities to comply with Civil Rights Title VI and ADA Title II laws and reasonably provides: translation, interpretation, modifications, accommodations, alternative formats, auxiliary aids and services. To request these services, contact 503-823-7700, City TTY 503-823-6868, Relay Service: 711.

20 40 Feet







Innovation. Collaboration. Practical Solutions.

City of Portland, Oregon

Environmental Overlay Zone Map Correction Project

Natural Resources - Before 11929 SE Lexington St (R153881)

Explanation:

Legend

site

taxlots

piped stream segment

open stream channel

Building Footprints

steep slopes (25% or more)

LiDAR Hillshade (2014)

- High : 254

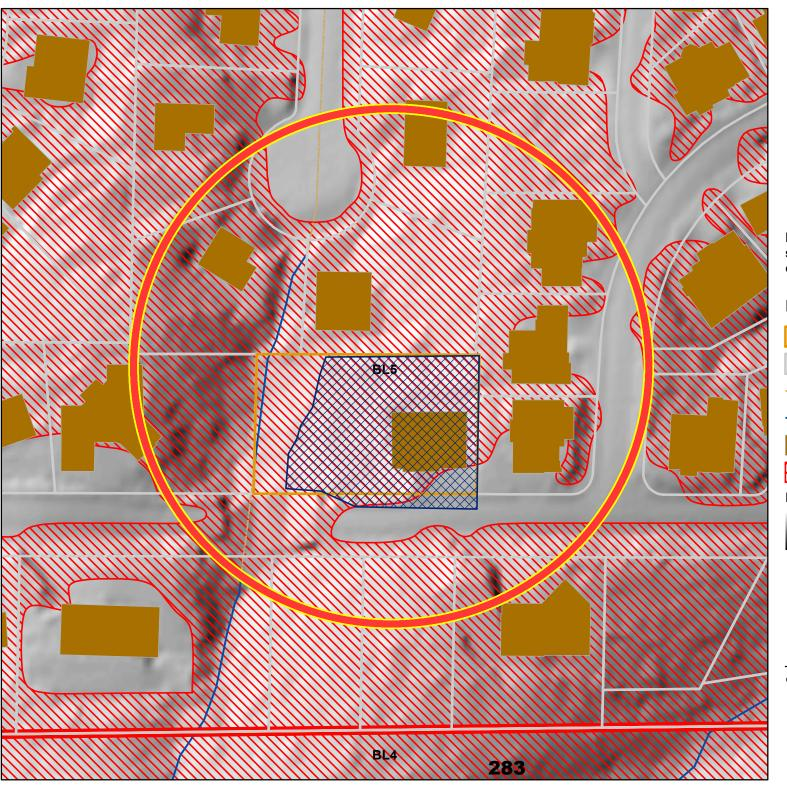
Low: 0

DRAFT

October 20, 2020

The information on the map was derived from digital databases Care was taken in the creation of this map but it is provided "as is". The City of Portland ensures meaningful access to city programs, services, and activities to comply with Civil Rights Title VI and ADA Title II laws and reasonably provides: translation, interpretation, modifications, accommodations, alternative formats, auxiliary aids and services. To request these services, contact 503-823-7700, City TTY 503-823-6868, Relay Service: 711.

100 Feet





Innovation. Collaboration. Practical Solutions.

City of Portland, Oregon

Environmental Overlay Zone Map Correction Project

Natural Resources - After 11929 SE Lexington St (R153881)

Explanation: Remove the steep slope designation from the area of dark blue hatching

Legend

site

taxlots

piped stream segment

open stream channel

Building Footprints

steep slopes (25% or more)

LiDAR Hillshade (2014)

- High : 254

Low: 0

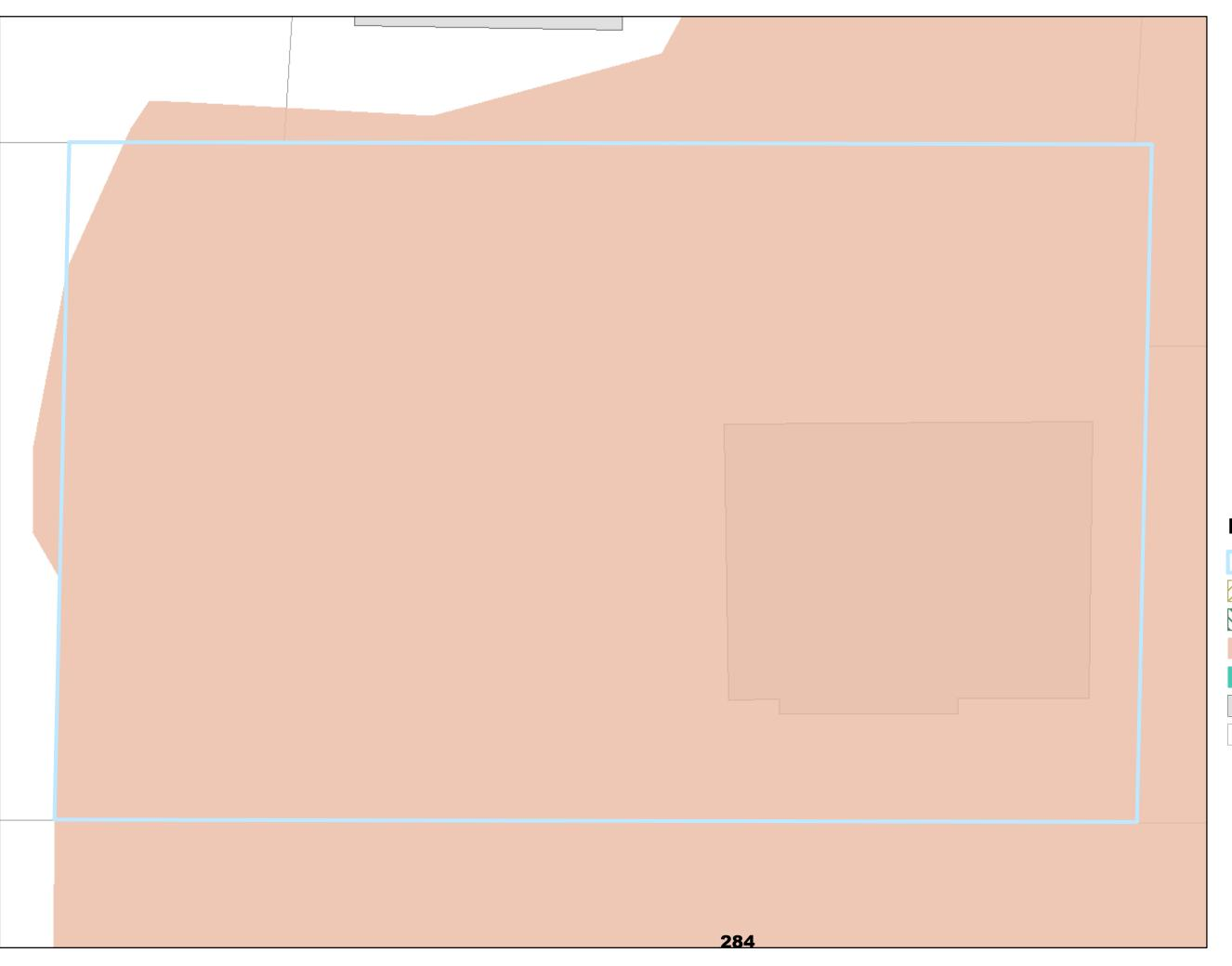
DRAFT

October 20, 2020

The information on the map was derived from digital databases Care was taken in the creation of this map but it is provided "as is". The City of Portland ensures meaningful access to city programs, services, and activities to comply with Civil Rights Title VI and ADA Title II laws and reasonably provides: translation, interpretation, modifications, accommodations, alternative formats, auxiliary aids and services. To request these services, contact 503-823-7700, City TTY 503-823-6868, Relay Service: 711.

100 Feet







Environmental Overlay Zone Map Correction Project

Address:

11929 SE Lexington St R153881

Legend

Site Visit Tax Lot

Draft C Zones - 4/21/21

Draft P Zones - 4/21/21

Existing C Zone

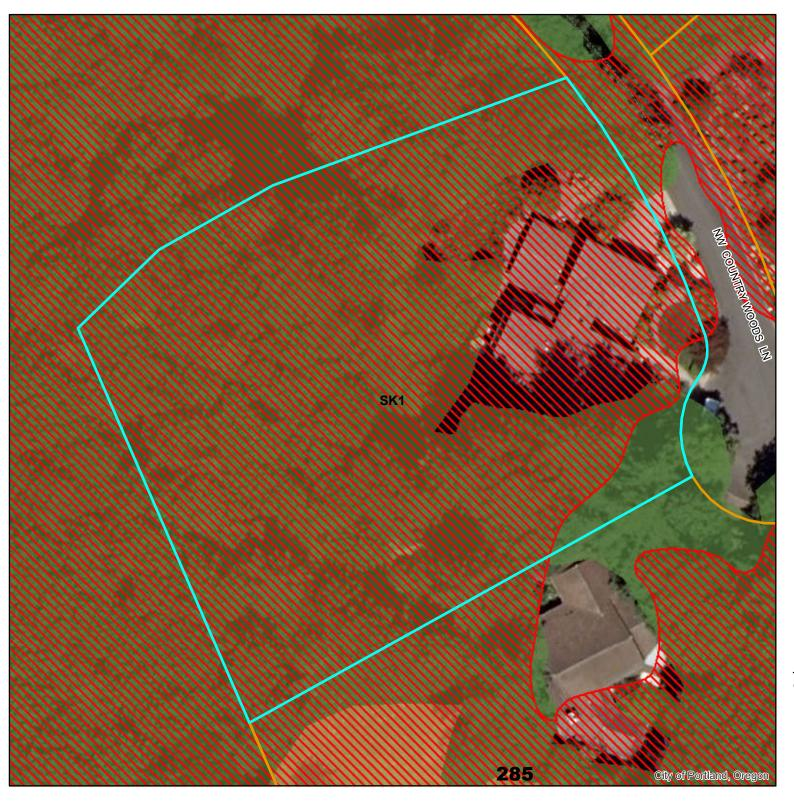
Existing P Zone

building footprints

Taxlots

DRAFT

April 5, 2021





Environmental Overlay Zone Map Correction Project

Vegetation and Slope

13948 NW COUNTRY WOODS LN

Legend

taxlots

steep slopes (25% or more)

forest

woodland

shrubland

herbaceous

DRAFT

November 25, 2020

The information on the map was derived from digital databases Care was taken in the creation of this map but it is provided "as is". The City of Portland ensures meaningful access to city programs, services, and activities to comply with Civil Rights Title VI and ADA Title II laws and reasonably provides: translation, interpretation, modifications, accommodations, alternative formats, auxiliary aids and services. To request these services, contact 503-823-7700, City TTY 503-823-6868, Relay Service: 711.

25 50 Feet









Innovation. Collaboration. Practical Solutions.

City of Portland, Oregon

Environmental Overlay Zone Map Correction Project

Natural Resources - After 13948 NW Country Woods R233978

Further reduce area mapped as forest vegetation to reflect recent reduction of forest canopy cover.

Legend

taxlots

forest

woodland

shrubland

herbaceous

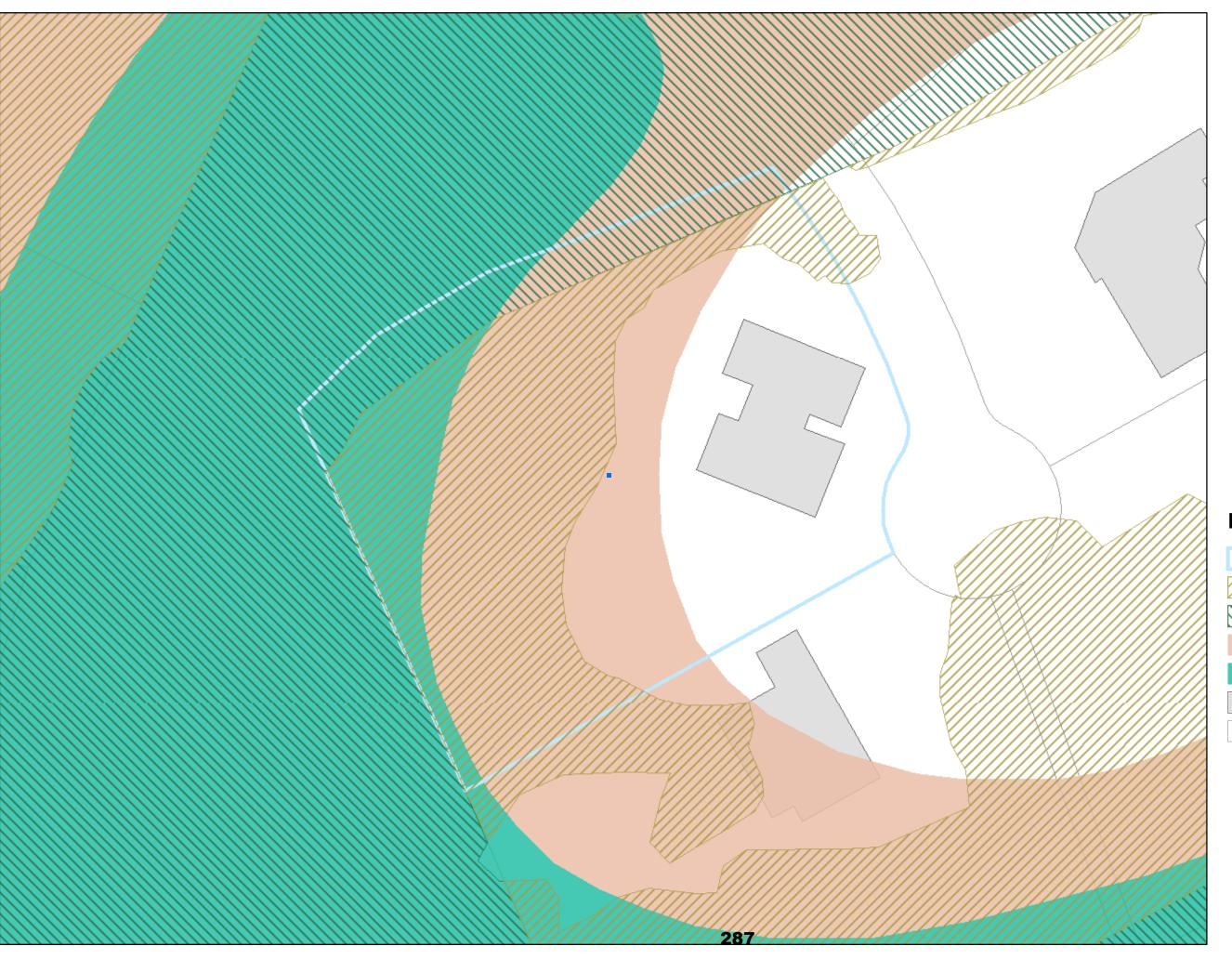
DRAFT

December 3, 2020

The information on the map was derived from digital databases Care was taken in the creation of this map but it is provided "as is". The City of Portland ensures meaningful access to city programs, services, and activities to comply with Civil Rights Title VI and ADA Title II laws and reasonably provides: translation, interpretation, modifications, accommodations, alternative formats, auxiliary aids and services. To request these services, contact 503-823-7700, City TTY 503-823-6868, Relay Service: 711.

20 40 Feet







Environmental Overlay Zone Map Correction Project

Address:

13948 NW COUNTRY WOODS R233978

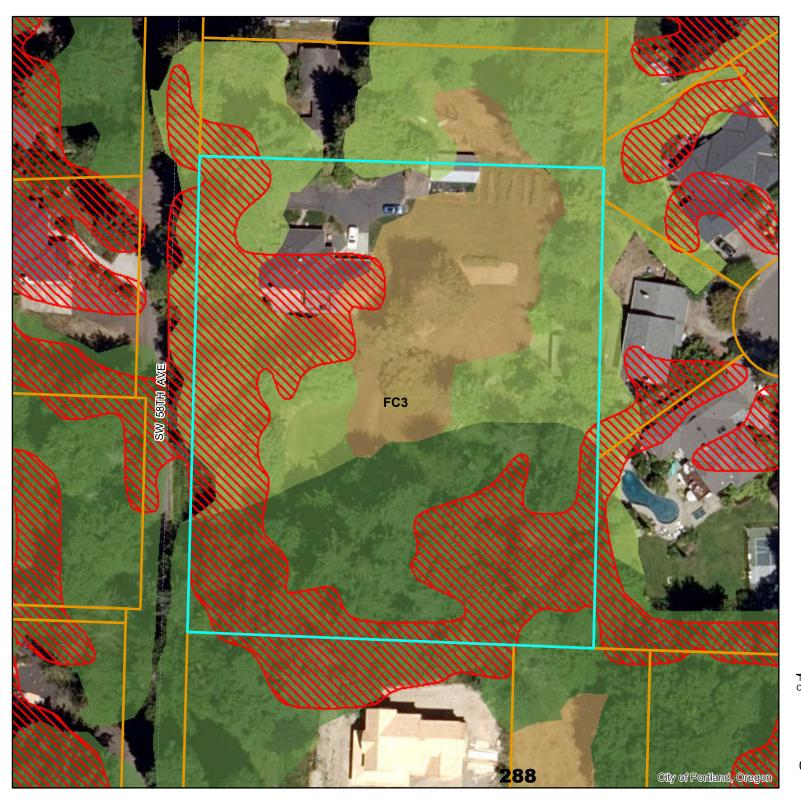
Legend

	Site Visit Tax Lot				
	Draft C Zones - 4/21/21				
Draft P Zones - 4/21/21					
	Existing C Zone				
	Existing P Zone				
	building footprints				

Taxlots

DRAFT

April 5, 2021





Environmental Overlay Zone Map Correction Project

Vegetation and Slope

4260 SW Council Crest Dr

Legend

taxlots

steep slopes (25% or more)

forest

woodland

shrubland

herbaceous

DRAFT

December 1, 2020

The information on the map was derived from digital databases Care was taken in the creation of this map but it is provided "as is". The City of Portland ensures meaningful access to city programs, services, and activities to comply with Civil Rights Title VI and ADA Title II laws and reasonably provides: translation, interpretation, modifications, accommodations, alternative formats, auxiliary aids and services. To request these services, contact 503-823-7700, City TTY 503-823-6868, Relay Service: 711.

45 90 Feet









Innovation. Collaboration. Practical Solutions.

City of Portland, Oregon

Environmental Overlay Zone Map Correction Project

Natural Resources - After 4210 SW 58th Ave R327282

Remap forest vegetation to exclude area where dead trees were recently removed. Area now has characteristics of woodland vegetation, not forest.

Legend

taxlots

forest

woodland

shrubland

herbaceous

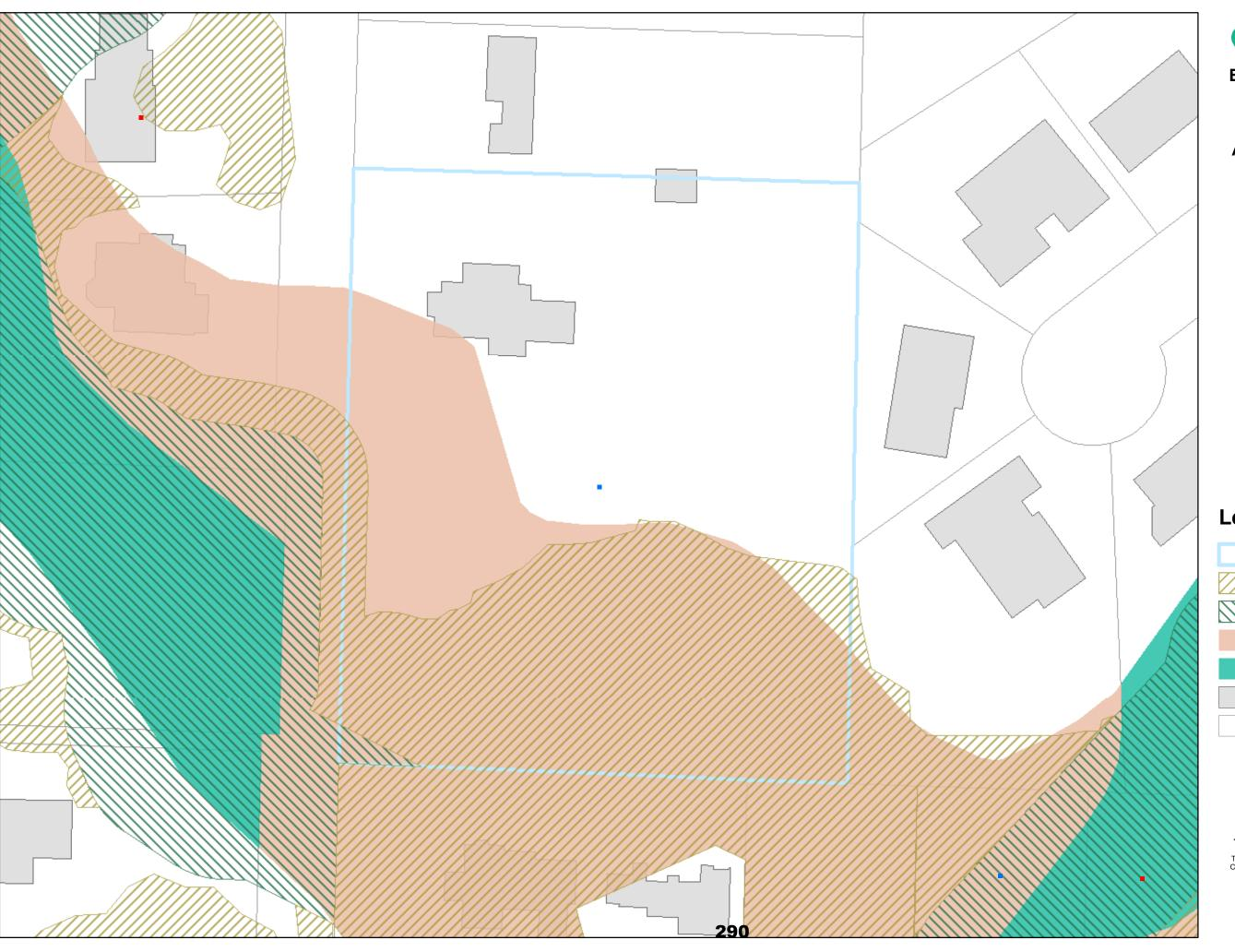
DRAFT

December 3, 2020

The information on the map was derived from digital databases Care was taken in the creation of this map but it is provided "as is". The City of Portland ensures meaningful access to city programs, services, and activities to comply with Civil Rights Title VI and ADA Title II laws and reasonably provides: translation, interpretation, modifications, accommodations, alternative formats, auxiliary aids and services. To request these services, contact 503-823-7700, City TTY 503-823-6868, Relay Service: 711.

30 60 Feet







Environmental Overlay Zone Map Correction Project

Address:

4210 SW 58TH AVE R327282

Legend

Site Visit Tax Lot

Draft C Zones - 4/21/21

Draft P Zones - 4/21/21

Existing C Zone

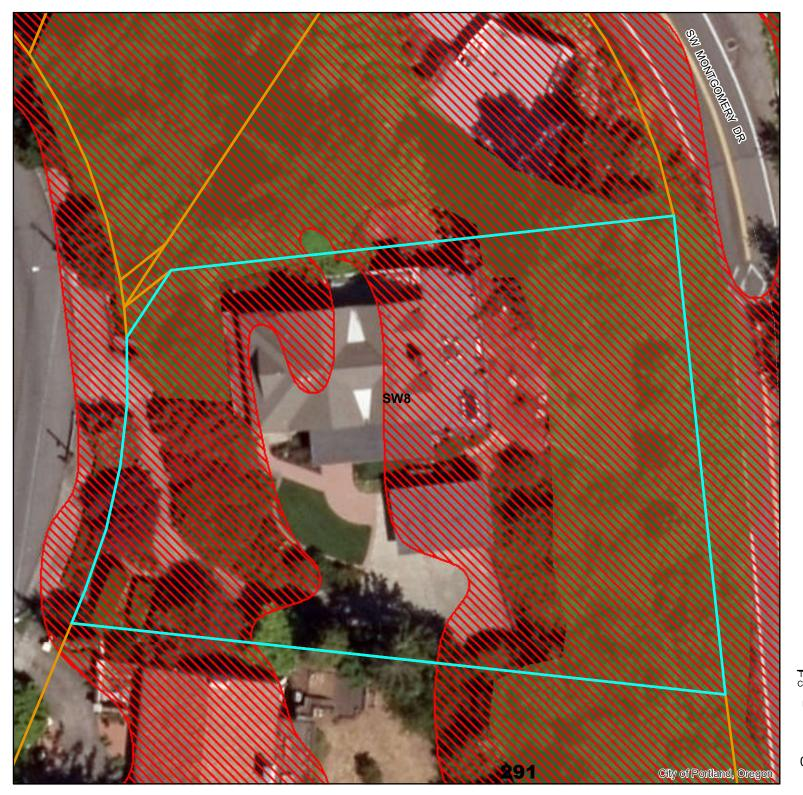
Existing P Zone

building footprints

Taxlots

DRAFT

April 5, 2021





Environmental Overlay Zone Map Correction Project

Vegetation and Slope

1834 SW Vista Ave

Legend

taxlots

steep slopes (25% or more)

forest

woodland

shrubland

herbaceous

DRAFT

December 1, 2020

The information on the map was derived from digital databases Care was taken in the creation of this map but it is provided "as is". The City of Portland ensures meaningful access to city programs, services, and activities to comply with Civil Rights Title VI and ADA Title II laws and reasonably provides: translation, interpretation, modifications, accommodations, alternative formats, auxiliary aids and services. To request these services, contact 503-823-7700, City TTY 503-823-686, Relay Service: 711.

0 15 30 Feet









Innovation. Collaboration. Practical Solutions.

City of Portland, Oregon

Environmental Overlay Zone Map Correction Project

Natural Resources - After 1834 SW Vista Ave R128290

Remap forest to exclude area of forest that wraps around the house to the north and the area between mitigation plantings and deck of the house.

Legend

resource_sites_pdx_EDIT

taxlots

forest

woodland

shrubland

herbaceous

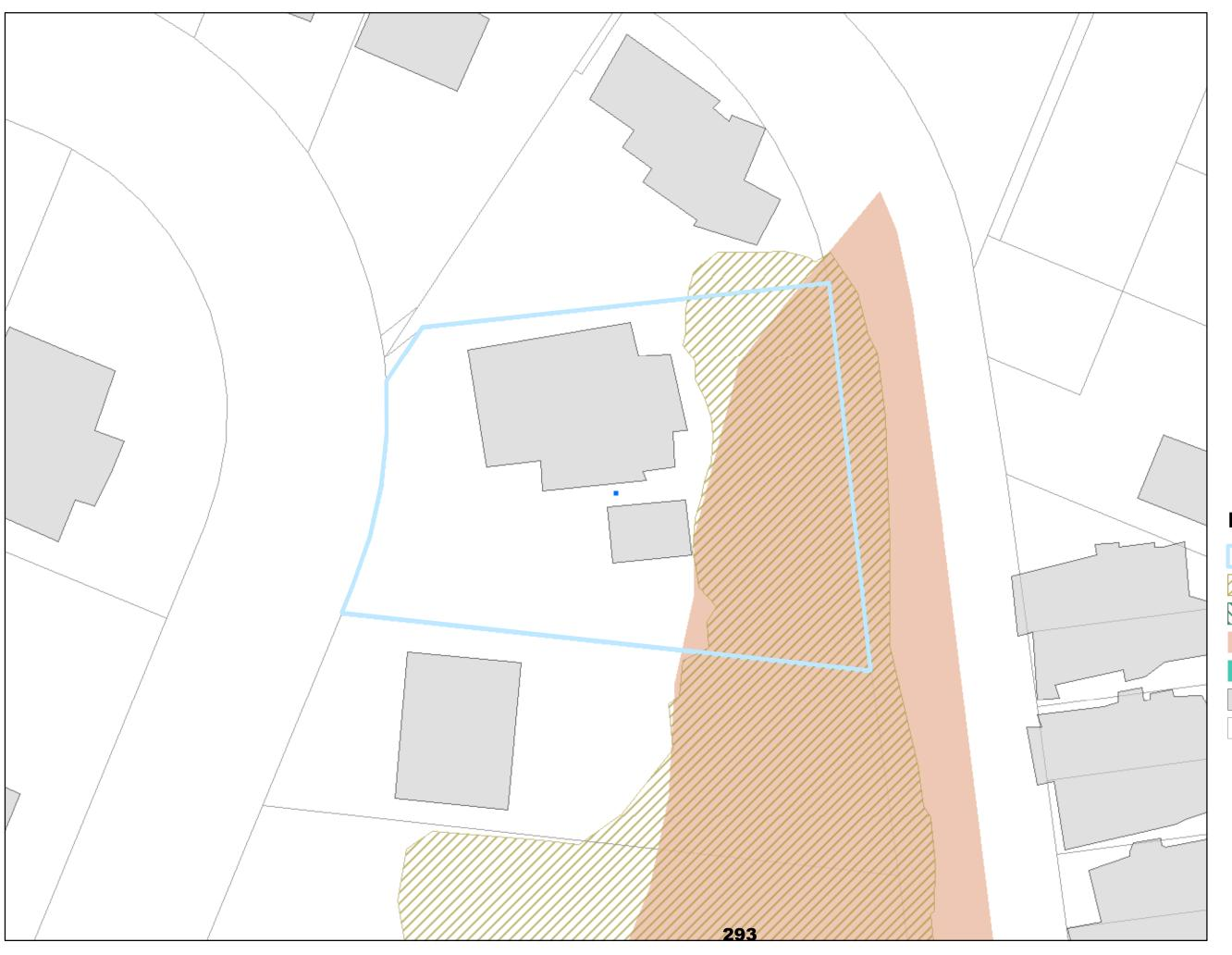
DRAFT

December 2, 2020

The information on the map was derived from digital databases Care was taken in the creation of this map but it is provided "as is". The City of Portland ensures meaningful access to city programs, services, and activities to comply with Civil Rights Title VI and ADA Title II laws and reasonably provides: translation, interpretation, modifications, accommodations, alternative formats, auxiliary aids and services. To request these services, contact 503-823-7700, City TTY 503-823-6868, Relay Service: 711.

15 30 Feet







Environmental Overlay Zone Map Correction Project

Address:

1834 SW Vista Ave R128290

Legend

Site Visit Tax Lot

Draft C Zones - 4/21/21

Draft P Zones - 4/21/21

Existing C Zone


Existing P Zone

building footprints

Taxlots

DRAFT

April 5, 2021





Environmental Overlay Zone Map Correction Project

Vegetation and Slope

3415 SW StonebrookDr

Legend

taxlots

steep slopes (25% or more)

forest

woodland

shrubland

herbaceous

DRAFT

November 30, 2020

The information on the map was derived from digital databases Care was taken in the creation of this map but it is provided "as is". The City of Portland ensures meaningful access to city programs, services, and activities to comply with Civil Rights Title VI and ADA Title II laws and reasonably provides: translation, interpretation, modifications, accommodations, alternative formats, auxiliary aids and services. To request these services, contact 503-823-7700, City TTY 503-823-6868, Relay Service: 711.

25 50 Feet









Innovation. Collaboration. Practical Solutions.

City of Portland, Oregon

Environmental Overlay Zone Map Correction Project

Natural Resources - After 3415 SW Stonebrook Dr R276649

Remap forest to exclude lower structure canopy and shrubbery from forest patch.

Legend

taxlots

forest

woodland

shrubland

herbaceous

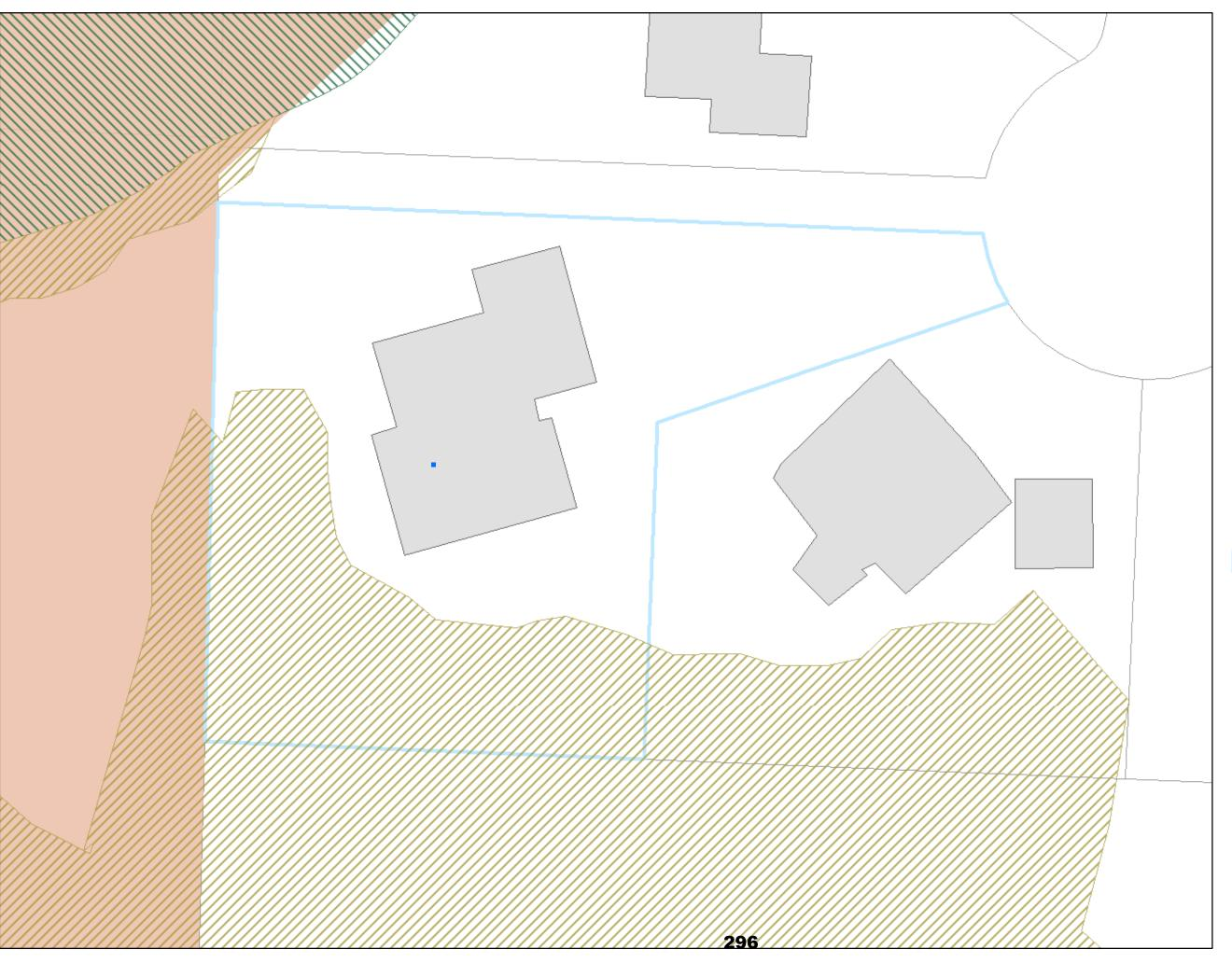
DRAFT

December 2, 2020

The information on the map was derived from digital databases Care was taken in the creation of this map but it is provided "as is". The City of Portland ensures meaningful access to city programs, services, and activities to comply with Civil Rights Title VI and ADA Title II laws and reasonably provides: translation, interpretation, modifications, accommodations, alternative formats, auxiliary aids and services. To request these services, contact 503-823-7700, City TTY 503-823-6868, Relay Service: 711.

) 20 40 Feet







Environmental Overlay Zone Map Correction Project

Address:

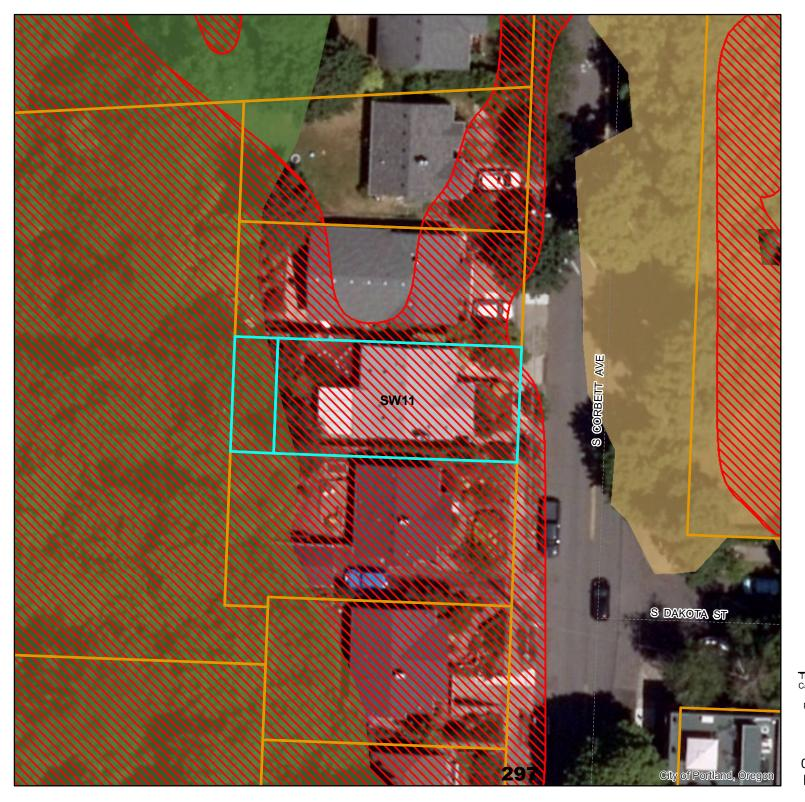
3415 SW STONEBROOK DR R276649

Legend

Site Visit Tax Lot
Draft C Zones - 4/21/2
Draft P Zones - 4/21/2
Existing C Zone
Existing P Zone
building footprints
Taxlots

DRAFT

April 5, 2021





Environmental Overlay Zone Map Correction Project

Vegetation and Slope

6329 S Corbett Ave

Legend

taxlots

steep slopes (25% or more)

forest

woodland

shrubland

herbaceous


DRAFT

November 6, 2020

The information on the map was derived from digital databases Care was taken in the creation of this map but it is provided "as is". The City of Portland ensures meaningful access to city programs, services, and activities to comply with Civil Rights Title VI and ADA Title II laws and reasonably provides: translation, interpretation, modifications, accommodations, alternative formats, auxiliary aids and services. To request these services, contact 503-823-7700, City TTY 503-823-686, Relay Service: 711.

20 40 Feet









Innovation. Collaboration. Practical Solutions.

City of Portland, Oregon

Environmental Overlay Zone Map Correction Project

Natural Resources - After 6329 S Corbett R273384

Remap forest to follow dripline of forest canopy and to exclude birch trees that are not part of the forest.

Legend

taxlots

forest

woodland

shrubland

herbaceous

DRAFT

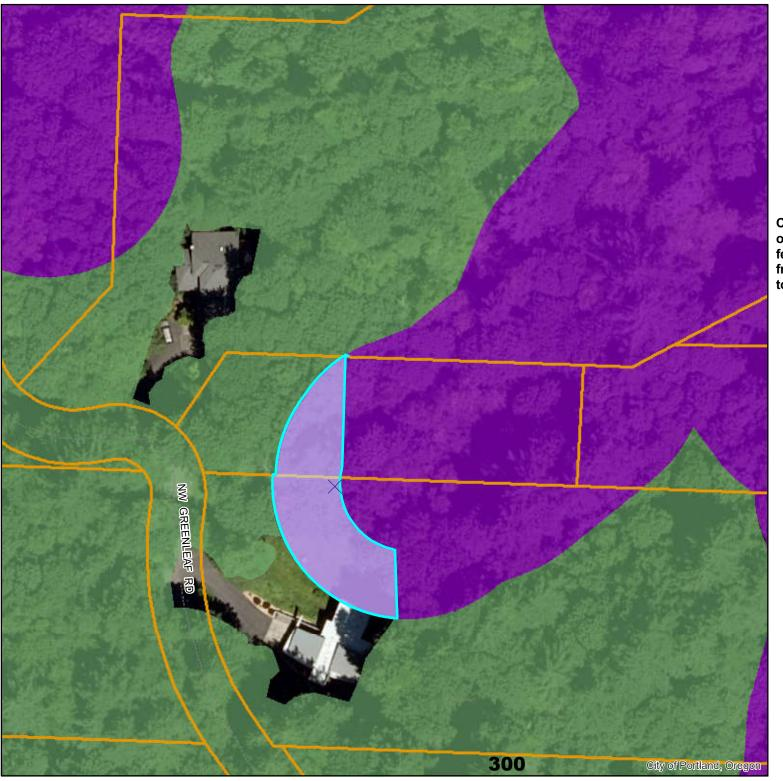
December 2, 2020

The information on the map was derived from digital databases Care was taken in the creation of this map but it is provided "as is". The City of Portland ensures meaningful access to city programs, services, and activities to comply with Civil Rights Title VI and ADA Title II laws and reasonably provides: translation, interpretation, modifications, accommodations, alternative formats, auxiliary aids and services. To request these services, contact 503-823-7700, City TTY 503-823-6868, Relay Service: 711.

5 10 Feet











Innovation. Collaboration. Practical Solutions.

City of Portland, Oregon

Environmental Overlay Zone Map Correction Project

Natural Resources - After 1110 NW Greenleaf Rd R324746

Convert relatively flat portions of lots that are more than 50 feet away from stream headwater from protection to conservation zone to create building site on vacant lot.

Legend

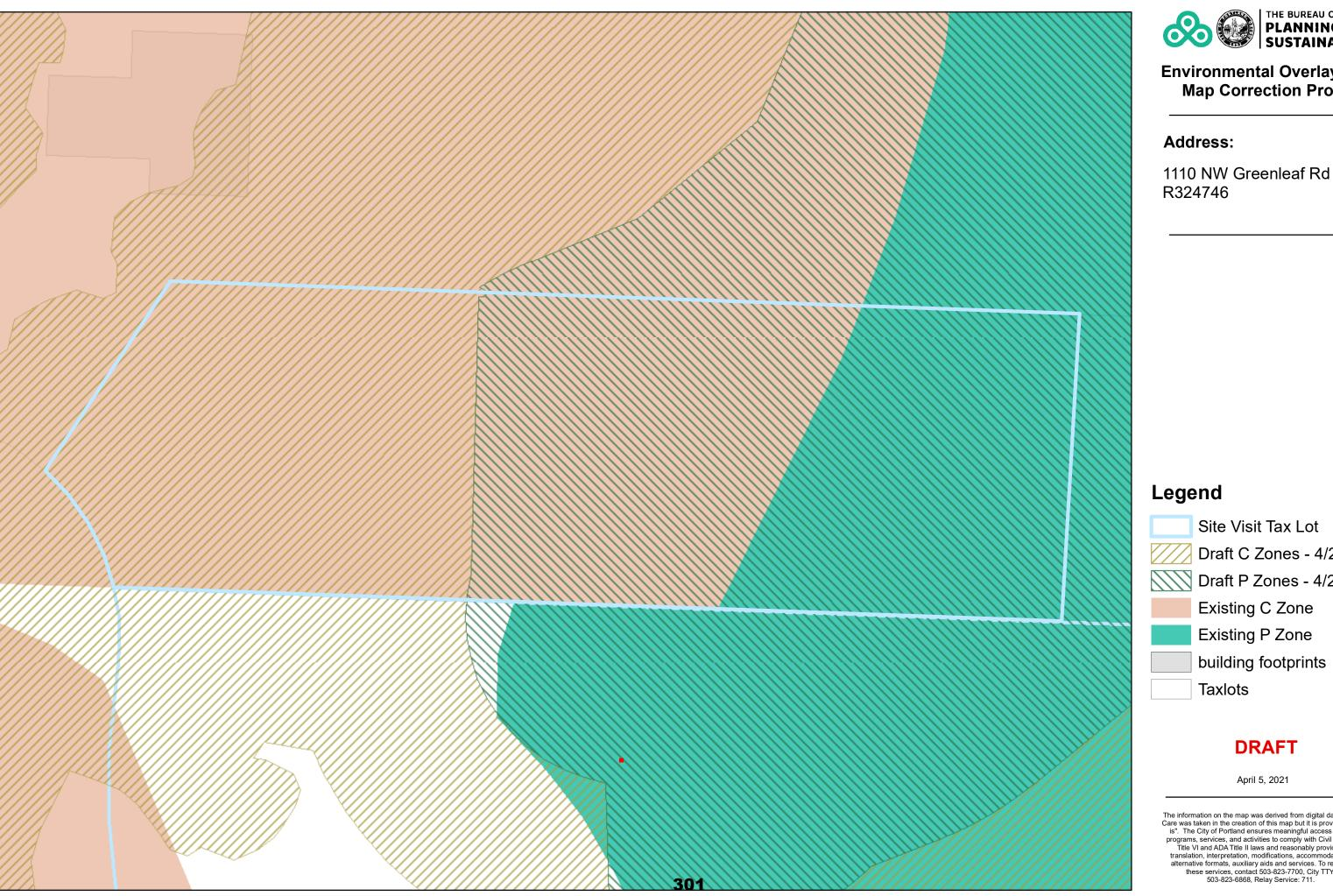
Convert p to c
taxlots
Draft C Zone
Draft P Zone
DRAFT

December 1, 2020

The information on the map was derived from digital databases Care was taken in the creation of this map but it is provided "as is". The City of Portland ensures meaningful access to city programs, services, and activities to comply with Civil Rights Title VI and ADA Title II laws and reasonably provides: translation, interpretation, modifications, accommodations, alternative formats, auxiliary aids and services. To request these services, contact 503-823-7700, City TTY 503-823-6868, Relay Service: 711.

45 90 Feet





THE BUREAU OF PLANNING & SUSTAINABILITY

Environmental Overlay Zone Map Correction Project

Sito	\/ieit	Tay	

Draft C Zones - 4/21/21

Draft P Zones - 4/21/21

Existing P Zone





Environmental Overlay Zone Map Correction Project

Vegetation and Slope

13725 NW GLENDOVEER DR

Legend

taxlots

steep slopes (25% or more)

forest

woodland

shrubland


herbaceous

DRAFT

November 25, 2020

The information on the map was derived from digital databases Care was taken in the creation of this map but it is provided "as is". The City of Portland ensures meaningful access to city programs, services, and activities to comply with Civil Rights Title VI and ADA Title II laws and reasonably provides: translation, interpretation, modifications, accommodations, alternative formats, auxiliary aids and services. To request these services, contact 503-823-7700, City TTY 503-823-6868, Relay Service: 711.

45 90 Feet







Innovation. Collaboration. Practical Solutions.

City of Portland, Oregon

Environmental Overlay Zone Map Correction Project

Natural Resources - After 13725 NW Glendoveer Dr R180581

Remap forest vegetation to exclude area that was previously covered by maple tree.

Legend

taxlots
----- piped stream segment
----- open stream channel
Wetlands
forest
woodland
shrubland
herbaceous
DRAFT

December 1, 2020

The information on the map was derived from digital databases Care was taken in the creation of this map but it is provided "as is". The City of Portland ensures meaningful access to city programs, services, and activities to comply with Civil Rights Title VI and ADA Title II laws and reasonably provides: translation, interpretation, modifications, accommodations, alternative formats, auxiliary aids and services. To request these services, contact 503-823-7700, City TTY 503-823-6868, Relay Service: 711.

20 40 Feet







Environmental Overlay Zone Map Correction Project

Address:

13725 NW GLENDOVEER DR R180581

Legend

Site Visit Tax Lot

Draft C Zones - 4/21/21

Draft P Zones - 4/21/21

Existing C Zone

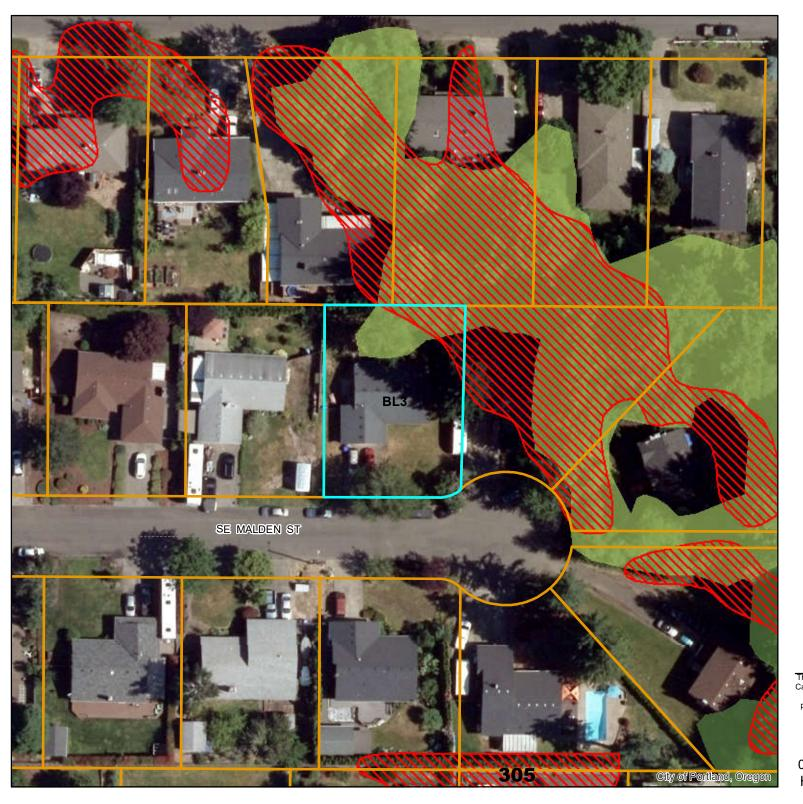
Existing P Zone

building footprints

Taxlots

DRAFT

April 5, 2021





Environmental Overlay Zone Map Correction Project

Vegetation and Slope

10609 SE Malden St

Legend

taxlots

steep slopes (25% or more)

forest


woodland


shrubland

herbaceous

DRAFT

November 30, 2020









Innovation. Collaboration. Practical Solutions.

City of Portland, Oregon

Environmental Overlay Zone Map Correction Project

Natural Resources - After 10609 SE Malden St R147003

Remap woodland vegetation to exclude solitary cherry tree that is separate from the rest of the vegetation patch.

Legend

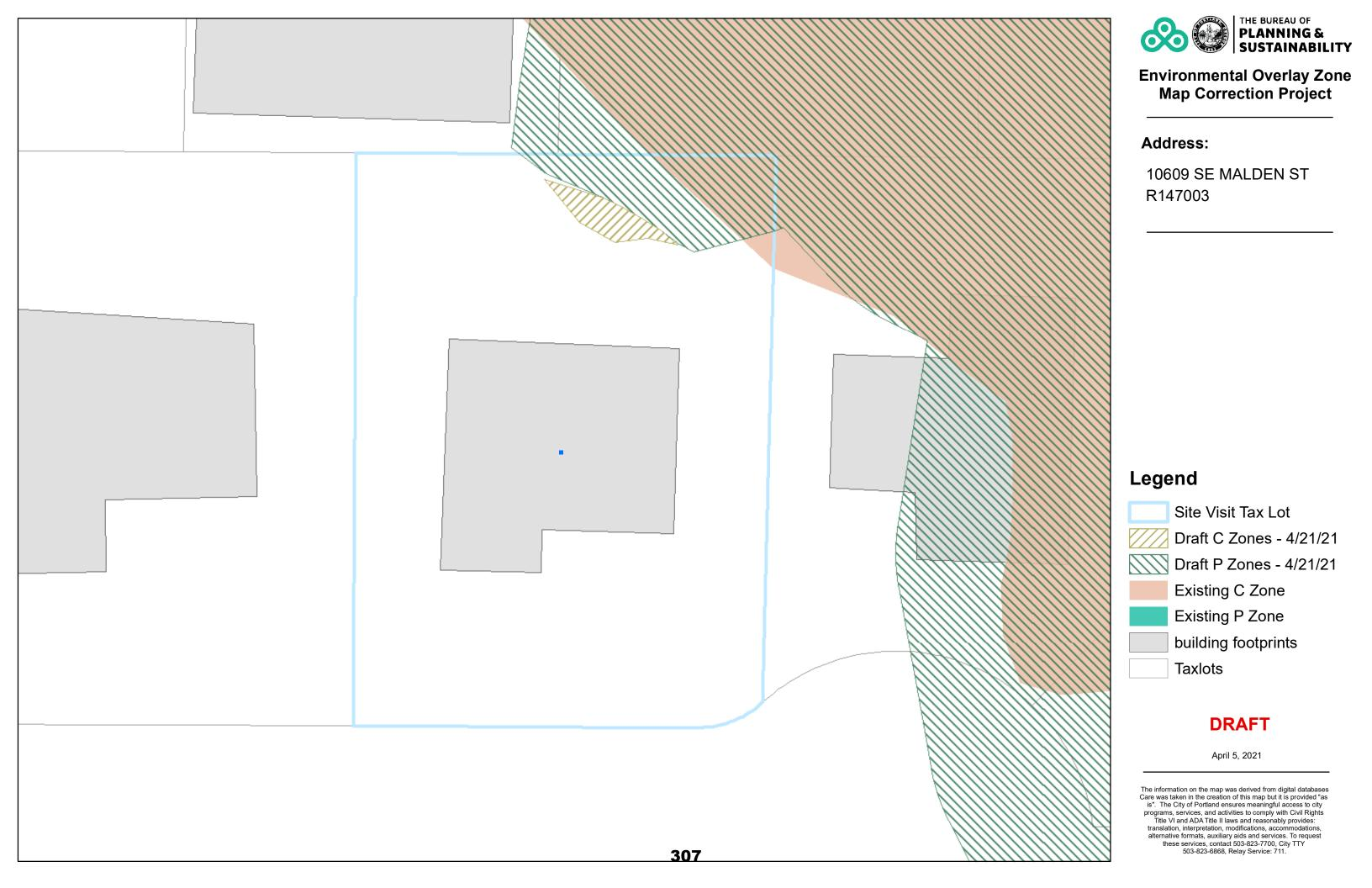
taxlots
----- piped stream segment
----- open stream channel
Wetlands
forest
woodland
shrubland
herbaceous
DRAFT

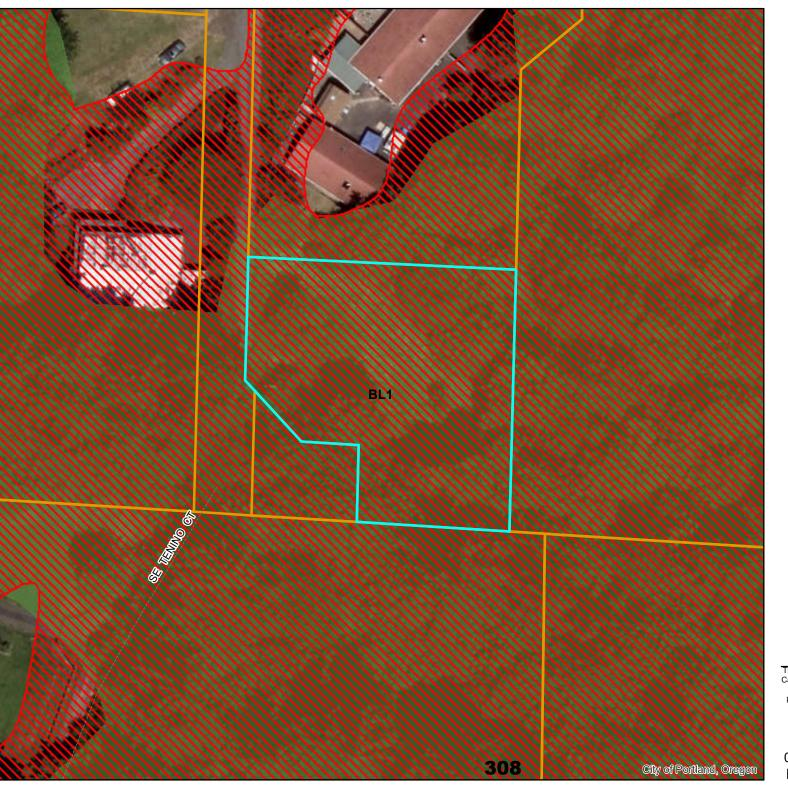
December 1, 2020

The information on the map was derived from digital databases Care was taken in the creation of this map but it is provided "as is". The City of Portland ensures meaningful access to city programs, services, and activities to comply with Civil Rights Title VI and ADA Title II laws and reasonably provides: translation, interpretation, modifications, accommodations, alternative formats, auxiliary aids and services. To request these services, contact 503-823-7700, City TTY 503-823-6868, Relay Service: 711.

20 40 Feet









Environmental Overlay Zone Map Correction Project

Vegetation and Slope

S of 9643 SE Tenino

Legend

taxlots

steep slopes (25% or more)

forest

woodland

shrubland

herbaceous

DRAFT

November 30, 2020

The information on the map was derived from digital databases Care was taken in the creation of this map but it is provided "as is". The City of Portland ensures meaningful access to city programs, services, and activities to comply with Civil Rights Title VI and ADA Title II laws and reasonably provides: translation, interpretation, modifications, accommodations, alternative formats, auxiliary aids and services. To request these services, contact 503-823-7700, City TTY 503-823-6868, Relay Service: 711.

30 60 Feet









Innovation. Collaboration. Practical Solutions.

City of Portland, Oregon

Environmental Overlay Zone Map Correction Project

Natural Resources - After S of 9643 SE Tenino C384620

Remap forest to follow drip line of existing tree canopy. Manually apply conservation zone to existing c zone area on lot.

Legend

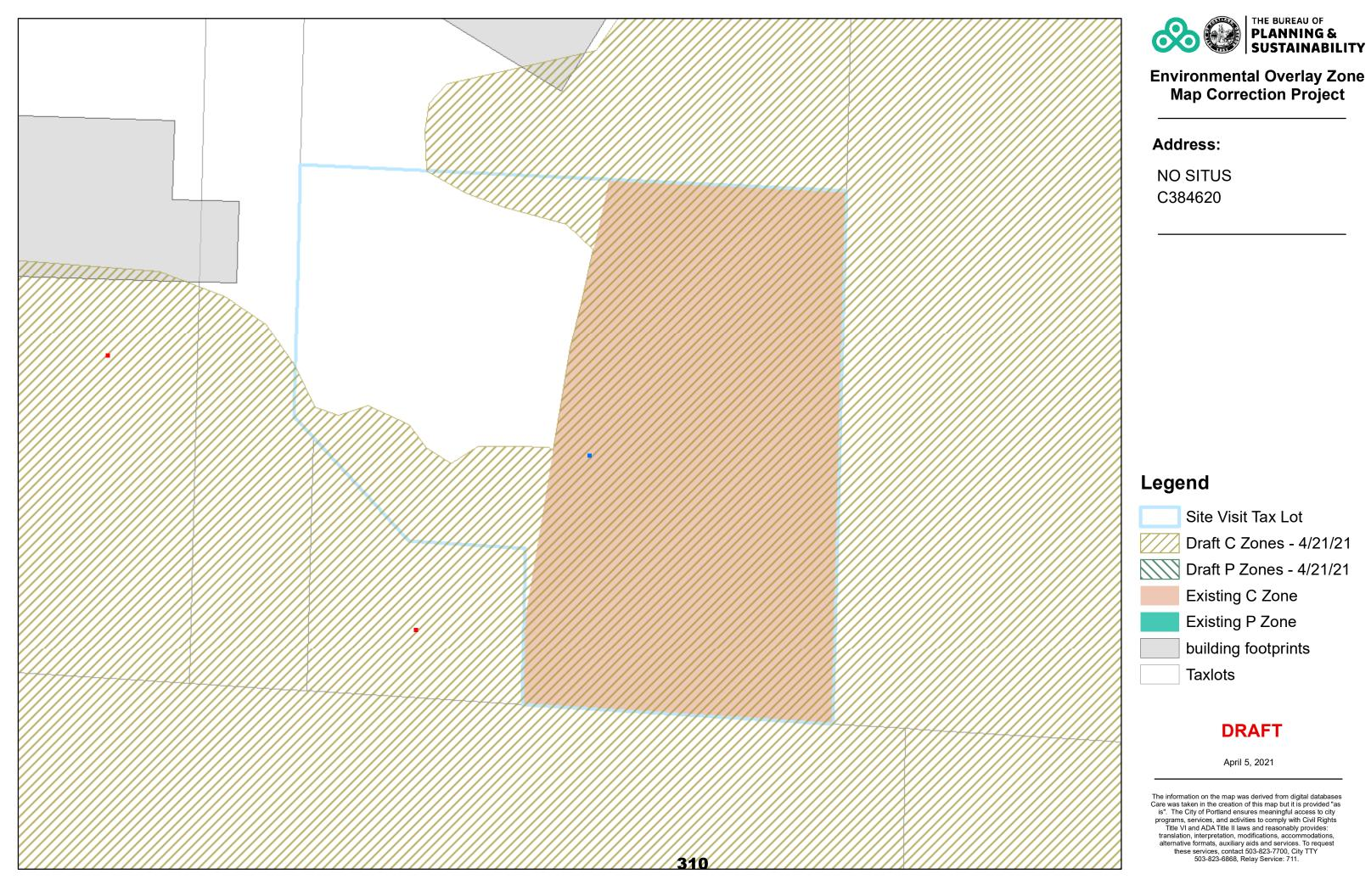
taxlots
----- piped stream segment
----- open stream channel
Wetlands
forest
woodland
shrubland
herbaceous

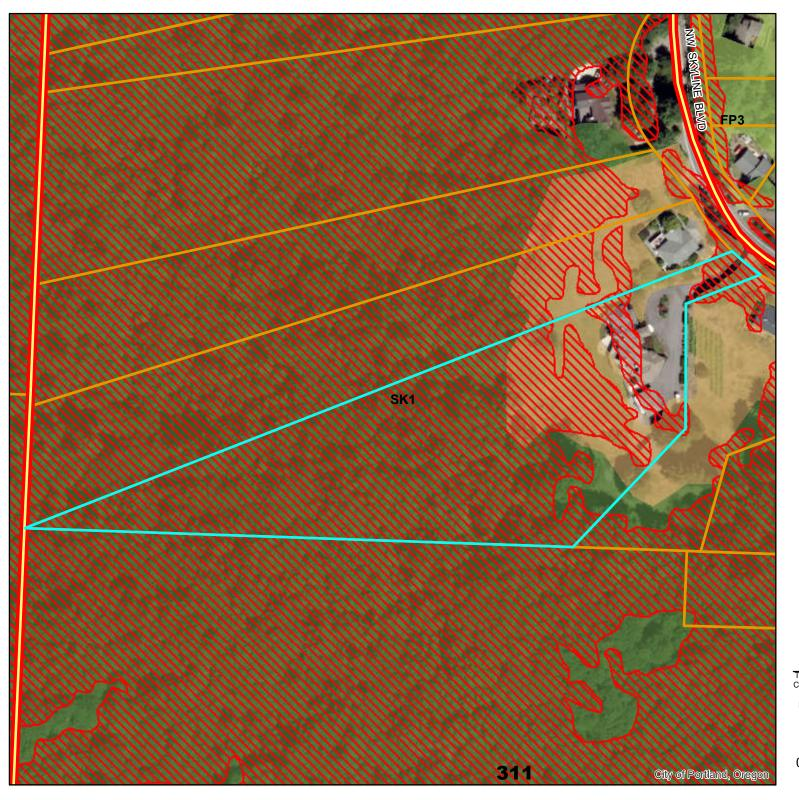
DRAFTDecember 1, 2020

The information on the map was derived from digital databases Care was taken in the creation of this map but it is provided "as is". The City of Portland ensures meaningful access to city programs, services, and activities to comply with Civil Rights Title VI and ADA Title II laws and reasonably provides: translation, interpretation, modifications, accommodations, alternative formats, auxiliary aids and services. To request these services, contact 503-823-7700, City TTY 503-823-6868, Relay Service: 711.

20 40 Feet









Environmental Overlay Zone Map Correction Project

Vegetation and Slope

10601 NW Skyline Blvd

Legend

taxlots

steep slopes (25% or more)

forest

woodland

shrubland

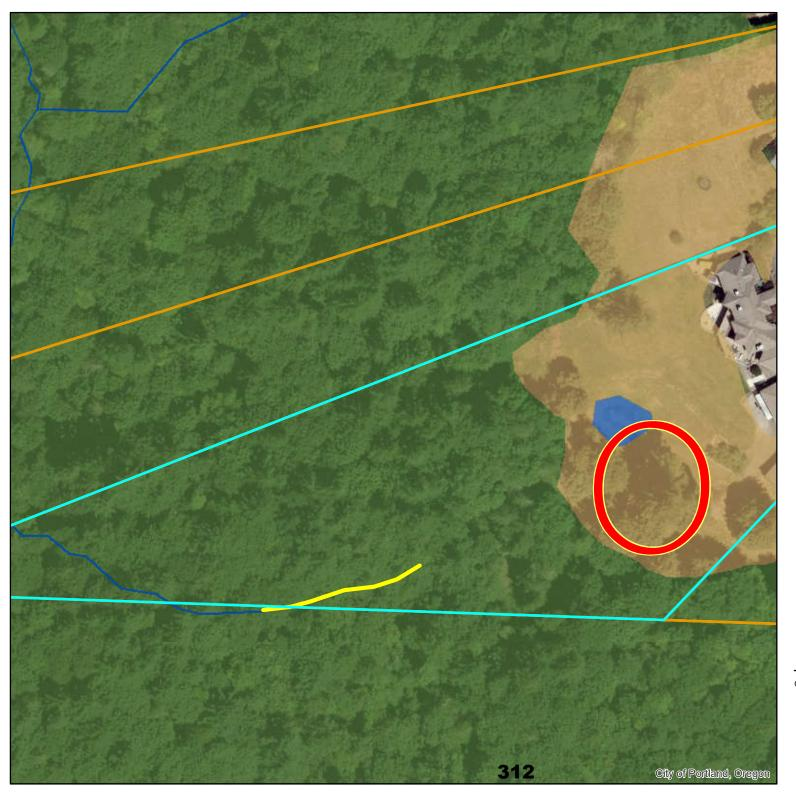
herbaceous

DRAFT

November 23, 2020

The information on the map was derived from digital databases Care was taken in the creation of this map but it is provided "as is". The City of Portland ensures meaningful access to city programs, services, and activities to comply with Civil Rights Title VI and ADA Title II laws and reasonably provides: translation, interpretation, modifications, accommodations, alternative formats, auxiliary aids and services. To request these services, contact 503-823-7700, City TTY 503-823-6868, Relay Service: 711.

100 200 Feet







Innovation. Collaboration. Practical Solutions.

City of Portland, Oregon

Environmental Overlay Zone Map Correction Project

Natural Resources - After 10601 NW Skyline Blvd R237550

Extend stream to point where water was observed to be emerging form seep.
Remap forest vegetation to exclude area of woodland at interface between forest and grassland.

Legend

streamEdit_10601NWSkyline
taxlots

piped stream segment

open stream channel

Wetlands
forest
woodland
shrubland
herbaceous

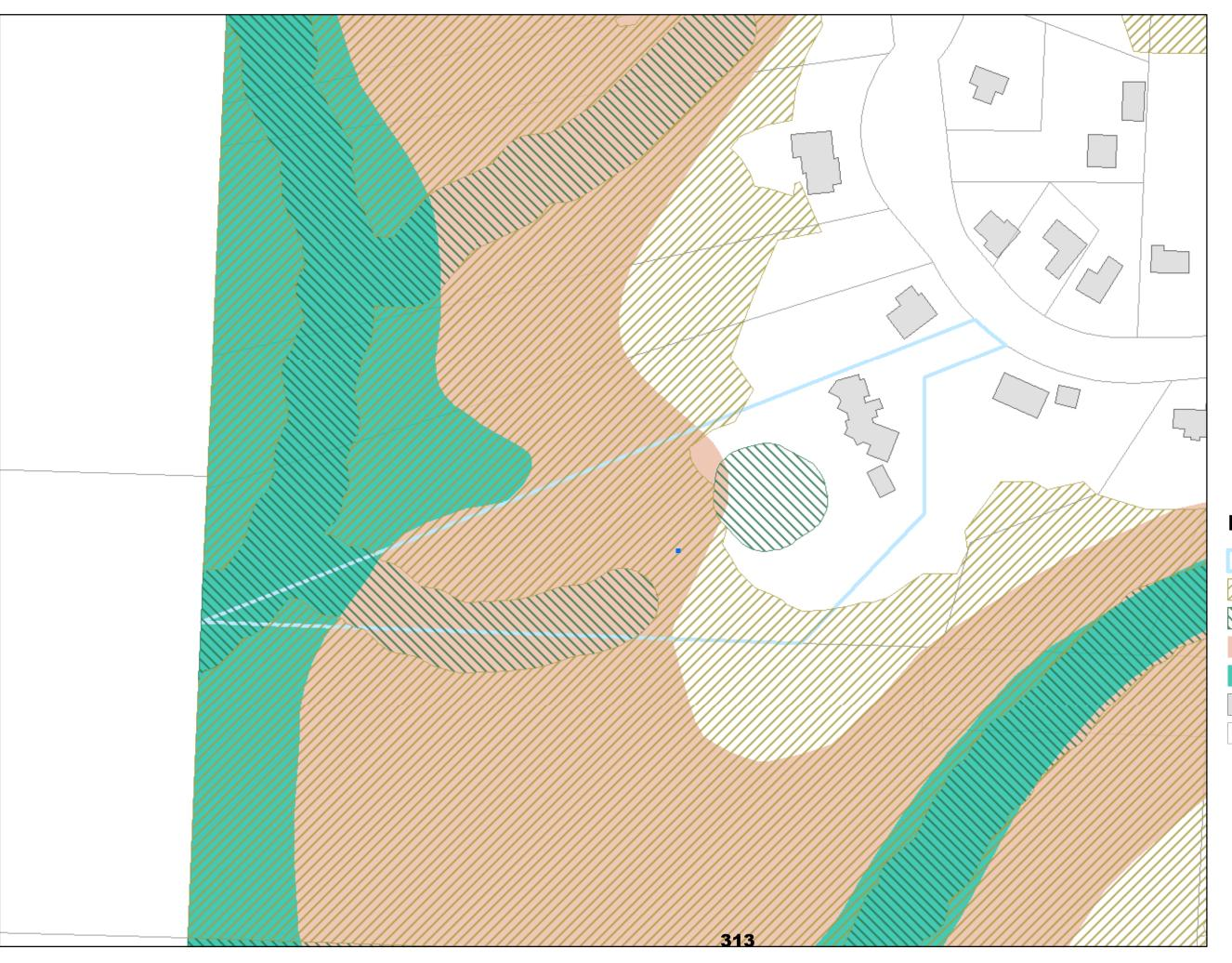
DRAFT

November 25, 2020

The information on the map was derived from digital databases Care was taken in the creation of this map but it is provided "as is". The City of Portland ensures meaningful access to city programs, services, and activities to comply with Civil Rights Title VI and ADA Title II laws and reasonably provides: translation, interpretation, modifications, accommodations, alternative formats, auxiliary aids and services. To request these services, contact 503-823-7700, City TTY 503-823-6868, Relay Service: 711.

65 130 Feet







Address:

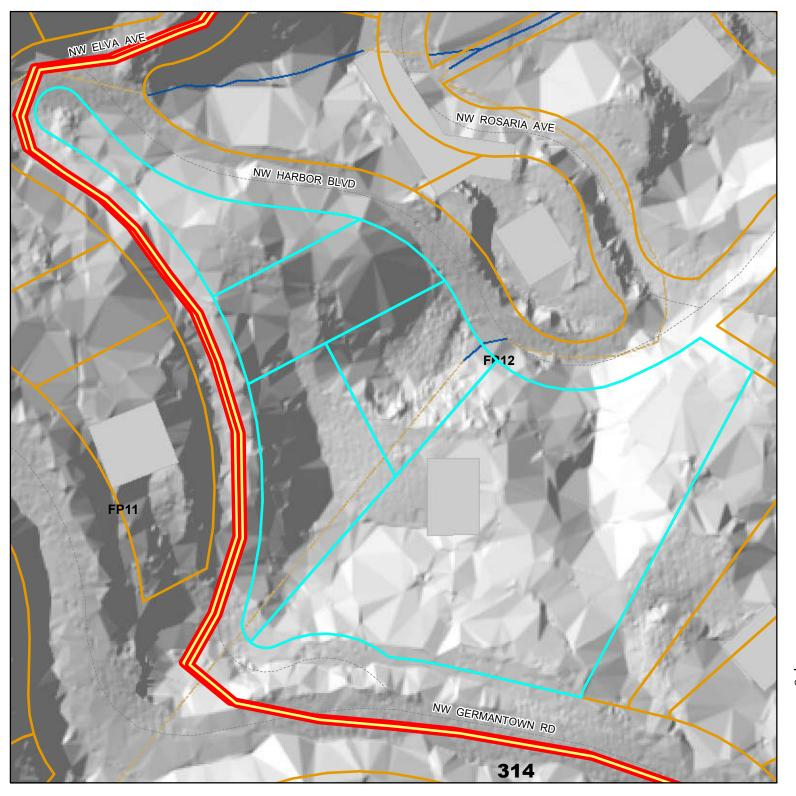
10601 NW SKYLINE BLVD R237550

Legend

Site Visit Tax Lot
Draft C Zones - 4/21/21
Draft P Zones - 4/21/21
Existing C Zone
Existing P Zone
building footprints
Taxlots

DRAFT

April 5, 2021





Environmental Overlay Zone Map Correction Project

Water Features

9440 NW Harbor Blvd

Legend

taxlots

---- piped stream segment

open stream channel

Wetlands

building footprints

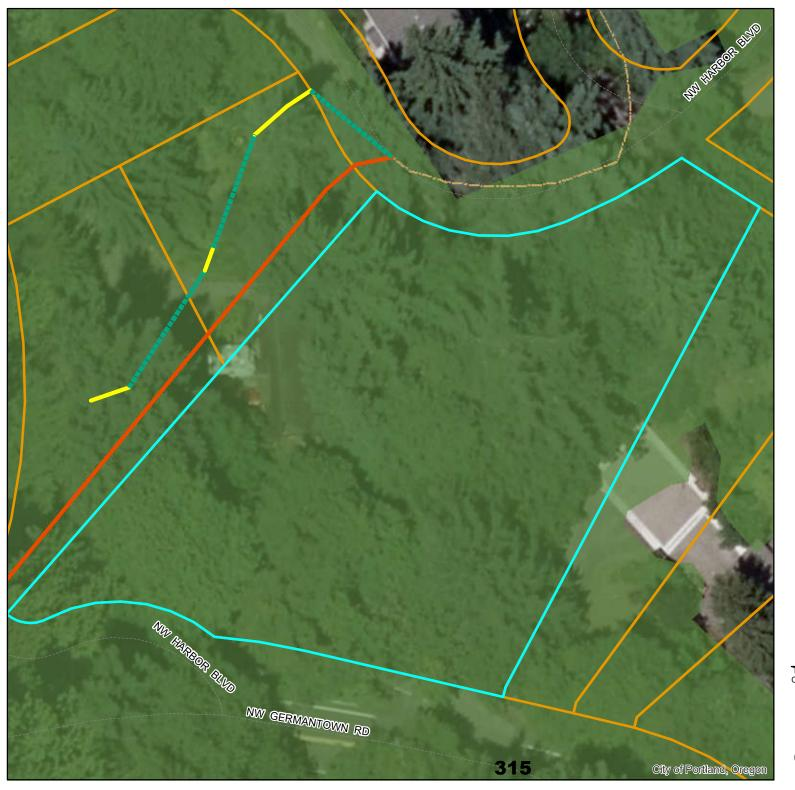
DRAFT

November 23, 2020

The information on the map was derived from digital databases Care was taken in the creation of this map but it is provided "as is". The City of Portland ensures meaningful access to city programs, services, and activities to comply with Civil Rights Title VI and ADA Title II laws and reasonably provides: translation, interpretation, modifications, accommodations, alternative formats, auxiliary aids and services. To request these services, contact 503-823-7700, City TTY 503-823-6868, Relay Service: 711.

30 60 Feet









Innovation. Collaboration. Practical Solutions.

City of Portland, Oregon

Environmental Overlay Zone Map Correction Project

Natural Resources - After 9440 NW Harbor Blvd R169411

Legend

StreamType

— Delete

Open Channel

Pipe

taxlots

---- piped stream segment

open stream channel

Wetlands

forest

woodland

shrubland

herbaceous

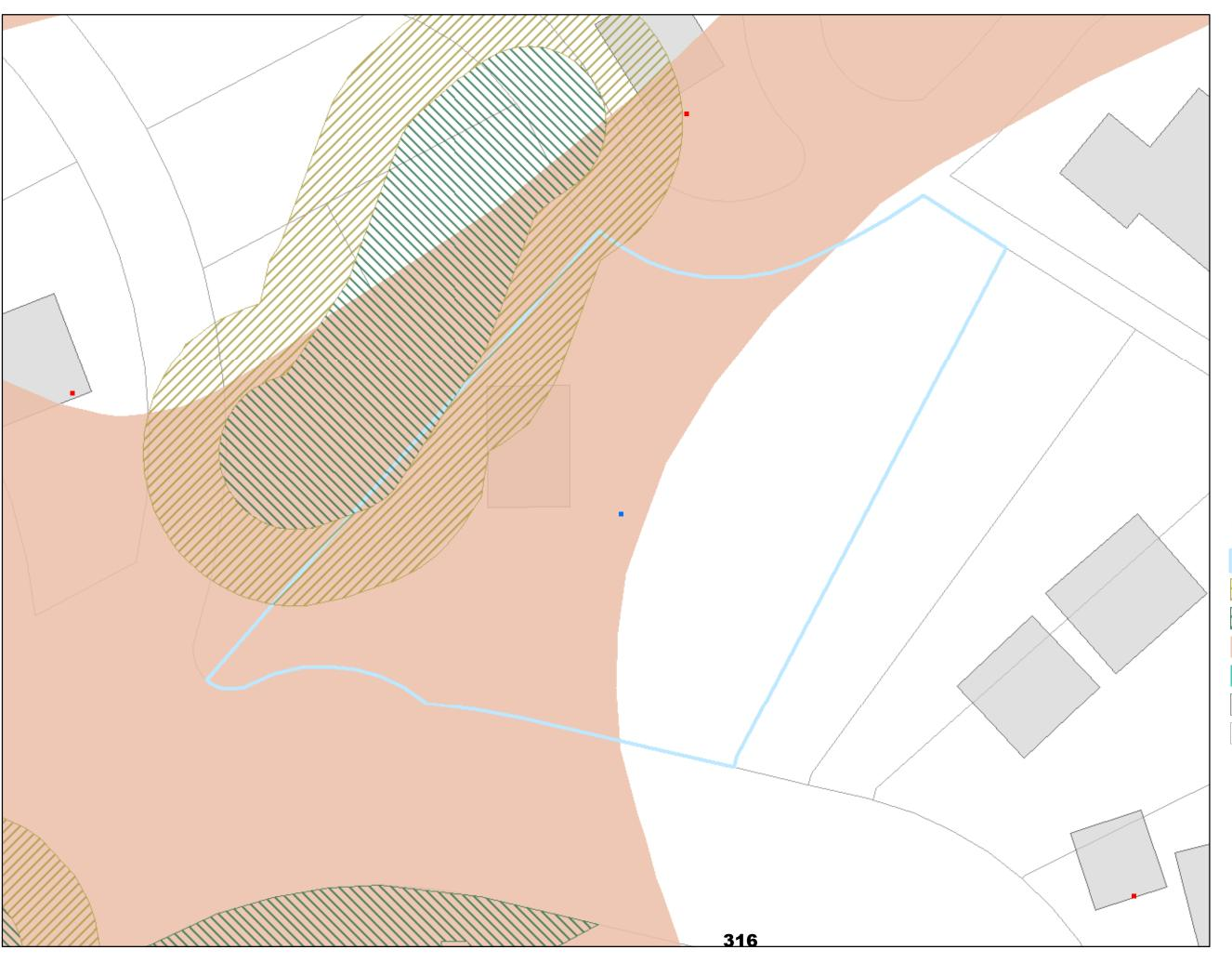
DRAFT

November 25, 2020

The information on the map was derived from digital databases Care was taken in the creation of this map but it is provided "as is". The City of Portland ensures meaningful access to city programs, services, and activities to comply with Civil Rights Title VI and ADA Title II laws and reasonably provides: translation, interpretation, modifications, accommodations, alternative formats, auxiliary aids and services. To request these services, contact 503-823-7700, City TTY 503-823-6868, Relay Service: 711.

20 40 Feet







Address:

9440 NW HARBOR BLVD R169411

Legend

- Site Visit Tax Lot

 Draft C Zones 4/21/21


 Draft P Zones 4/21/21

 Existing C Zone

 Existing P Zone
- building footprints
 - Taxlots

DRAFT

April 5, 2021





Environmental Overlay Zone Map Correction Project

Vegetation and Slope

1736 SW Prospect Dr

Legend

taxlots

steep slopes (25% or more)

forest

woodland

shrubland

herbaceous

DRAFT

November 23, 2020

The information on the map was derived from digital databases Care was taken in the creation of this map but it is provided "as is". The City of Portland ensures meaningful access to city programs, services, and activities to comply with Civil Rights Title VI and ADA Title II laws and reasonably provides: translation, interpretation, modifications, accommodations, alternative formats, auxiliary aids and services. To request these services, contact 503-823-7700, City TTY 503-823-6868, Relay Service: 711.

30 60 Feet









Innovation. Collaboration. Practical Solutions.

City of Portland, Oregon

Environmental Overlay Zone Map Correction Project

Natural Resources - After 1736 SW Prospect Dr R128405

Remap vegetation to exclude trees on site that are disconnected from adjacent forest patch.

Legend

taxlots

--- piped stream segment

open stream channel

forest

woodland

shrubland

herbaceous

DRAFT

November 25, 2020

The information on the map was derived from digital databases Care was taken in the creation of this map but it is provided "as is". The City of Portland ensures meaningful access to city programs, services, and activities to comply with Civil Rights Title VI and ADA Title II laws and reasonably provides: translation, interpretation, modifications, accommodations, alternative formats, auxiliary aids and services. To request these services, contact 503-823-7700, City TTY 503-823-6868, Relay Service: 711.

0 15 30 Feet







Address:

1736 SW PROSPECT DR R128405

Legend

Site Visit Tax Lot

Draft C Zones - 4/21/21

Draft P Zones - 4/21/21

Existing C Zone

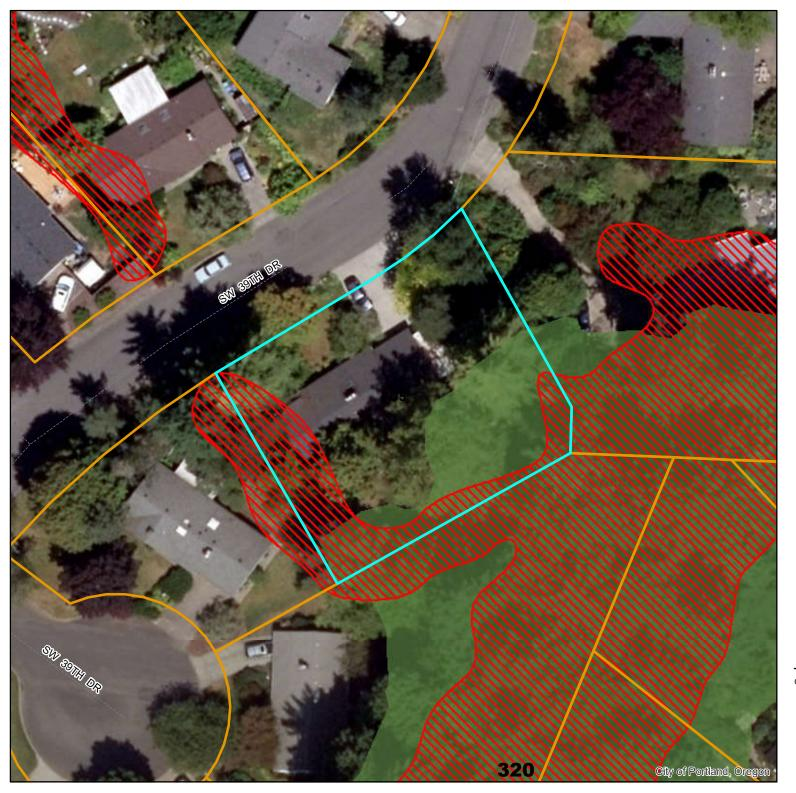
Existing P Zone

building footprints

Taxlots

DRAFT

April 5, 2021





Environmental Overlay Zone Map Correction Project

Vegetation and Slope

4708 SW 39TH DR

Legend

taxlots

steep slopes (25% or more)

forest

woodland

shrubland

herbaceous

DRAFT

November 20, 2020

The information on the map was derived from digital databases Care was taken in the creation of this map but it is provided "as is". The City of Portland ensures meaningful access to city programs, services, and activities to comply with Civil Rights Title VI and ADA Title II laws and reasonably provides: translation, interpretation, modifications, accommodations, alternative formats, auxiliary aids and services. To request these services, contact 503-823-7700, City TTY 503-823-6868, Relay Service: 711.

25 50 Feet









Innovation. Collaboration. Practical Solutions.

City of Portland, Oregon

Environmental Overlay Zone Map Correction Project

Natural Resources - After 4708 SW 39th Ave R122366

Delete areas that are mapped as steep slope that are actually relatively flat. Remap forest vegetation to exclude trees that are disconnected from the forest.

Legend

SlopeEdit_4708SW39th

taxlots

piped stream segment

open stream channel

steep slopes (25% or more)

forest

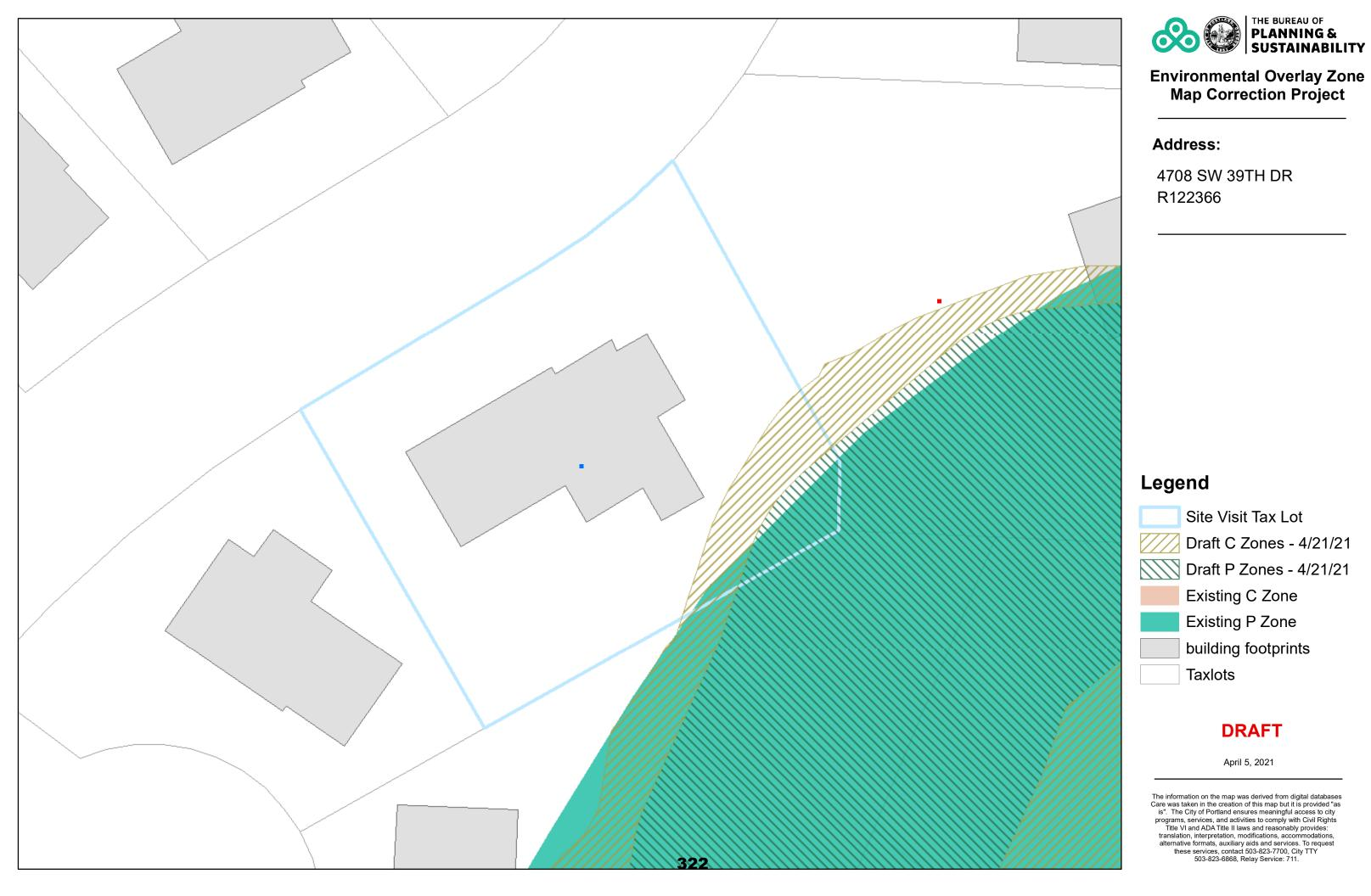
woodland
shrubland
herbaceous

DRAFTNovember 25, 2020

The information on the map was derived from digital databases Care was taken in the creation of this map but it is provided "as is". The City of Portland ensures meaningful access to city programs, services, and activities to comply with Civil Rights Title VI and ADA Title II laws and reasonably provides: translation, interpretation, modifications, accommodations, alternative formats, auxiliary aids and services. To request these services, contact 503-823-7700, City TTY 503-823-6868, Relay Service: 711.

15 30 Feet









Environmental Overlay Zone Map Correction Project

Vegetation and Slope

9726 NW DURRETT ST

Legend

taxlots

steep slopes (25% or more)

forest

woodland

shrubland

herbaceous

DRAFT

November 20, 2020

The information on the map was derived from digital databases Care was taken in the creation of this map but it is provided "as is". The City of Portland ensures meaningful access to city programs, services, and activities to comply with Civil Rights Title VI and ADA Title II laws and reasonably provides: translation, interpretation, modifications, accommodations, alternative formats, auxiliary aids and services. To request these services, contact 503-823-7700, City TTY 503-823-686, Relay Service: 711.

25 50 Feet









Innovation. Collaboration. Practical Solutions.

City of Portland, Oregon

Environmental Overlay Zone Map Correction Project

Natural Resources - After 9726 NW Durrett St R219193

Remap forest vegetation to exclude maples at the SE edge of property that are disconnected from larger forest patch.

Legend

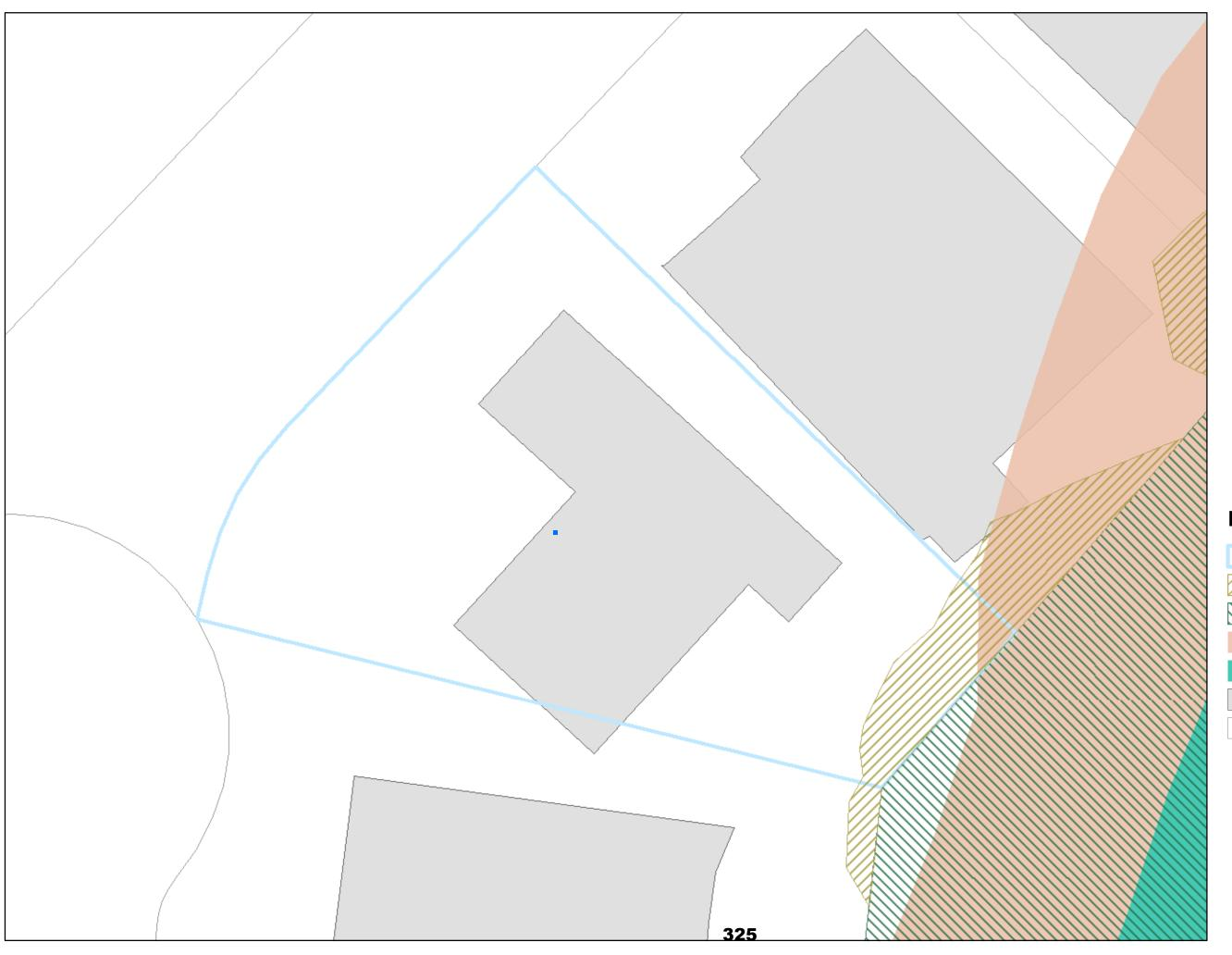
taxlots
----- piped stream segment
----- open stream channel
forest
woodland
shrubland
herbaceous
DRAFT

November 25, 2020

The information on the map was derived from digital databases Care was taken in the creation of this map but it is provided "as is". The City of Portland ensures meaningful access to city programs, services, and activities to comply with Civil Rights Title VI and ADA Title II laws and reasonably provides: translation, interpretation, modifications, accommodations, alternative formats, auxiliary aids and services. To request these services, contact 503-823-7700, City TTY 503-823-6868, Relay Service: 711.

) 15 30 Feet







Address:

9726 NW DURRETT ST R219193

Legend

Site Visit Tax Lot

Draft C Zones - 4/21/21

Draft P Zones - 4/21/21

Existing C Zone

Existing P Zone

building footprints

Taxlots

DRAFT

April 5, 2021