





Innovation. Collaboration. Practical Solutions.

City of Portland, Oregon

Environmental Overlay Zone Map Correction Project

Natural Resources - After 4232 SW Greenhills Way R172879

Explanation: Remap forest vegetation to better follow tree canopy and exclude low structure veg.

Legend

taxlots
----- piped stream segment

open stream channel

Wetlands

building footprints

forest

woodland

shrubland

herbaceous

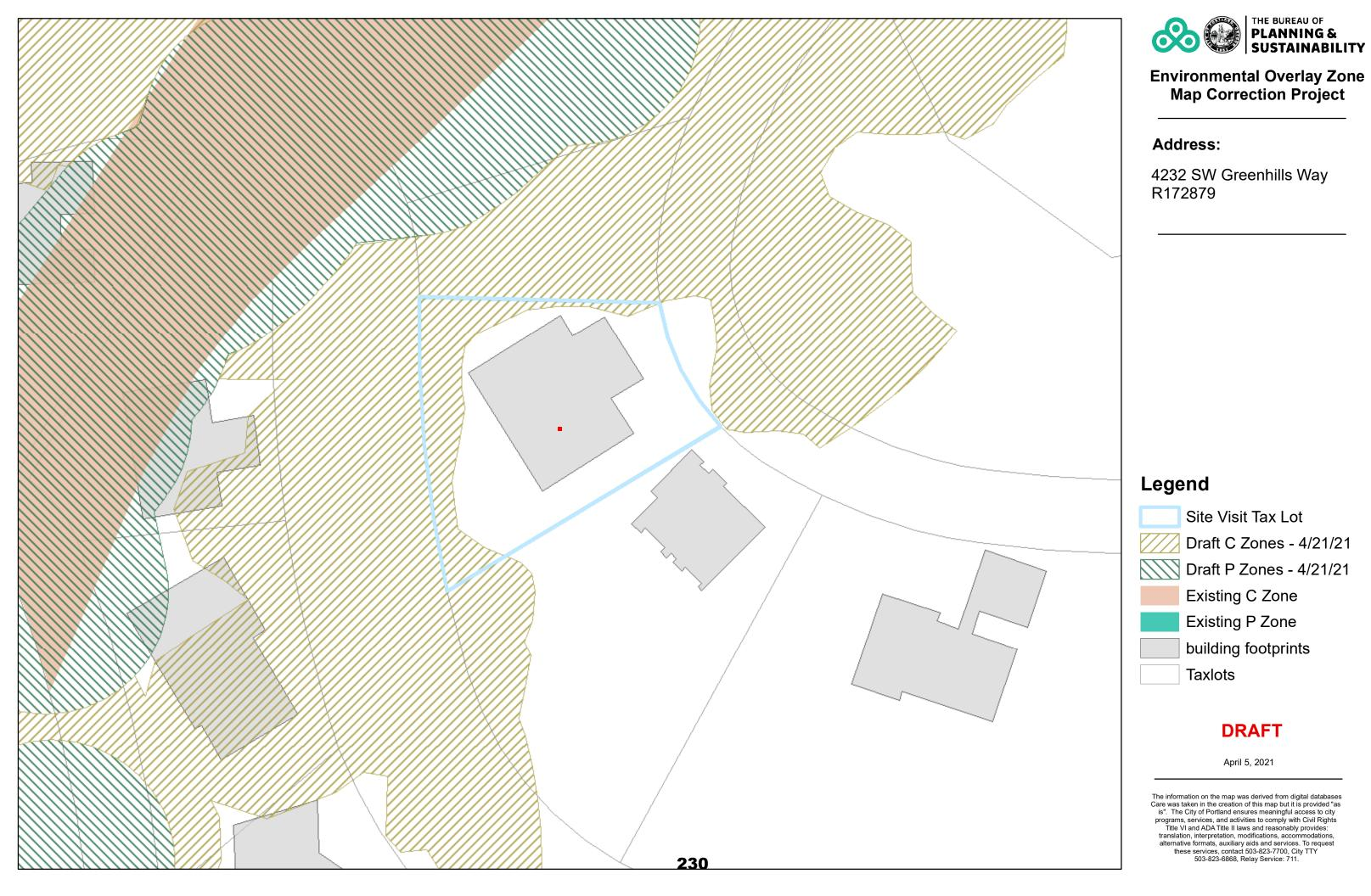
DRAFT

August 25, 2020

The information on the map was derived from digital databases Care was taken in the creation of this map but it is provided "as is". The City of Portland ensures meaningful access to city programs, services, and activities to comply with Civil Rights Title VI and ADA Title II laws and reasonably provides: translation, interpretation, modifications, accommodations, alternative formats, auxiliary aids and services. To request these services, contact 503-823-7700, City TTY 503-823-6868, Relay Service: 711.

25 50 Feet









Environmental Overlay Zone Map Correction Project

Map 3 - Vegetation and Slope

8619 SW 37TH AVE

Legend

taxlots
forest
woodland
shrubland

herbaceous

steep slopes (25% or more)


DRAFT

July 10, 2019

The information on the map was derived from digital databases Care was taken in the creation of this map but it is provided "as is". The City of Portland ensures meaningful access to city programs, services, and activities to comply with Civil Rights Title VI and ADA Title II laws and reasonably provides: translation, interpretation, modifications, accommodations, alternative formats, auxiliary aids and services. To request these services, contact 503-823-7700, City TTY 503-823-6868, Relay Service: 711.

25 50 Feet









Innovation. Collaboration. Practical Solutions.

City of Portland, Oregon

Environmental Overlay Zone Map Correction Project

Natural Resources - After 8619 SW 37th Ave (R330027)

Explanation: No change - vegetation mapped correctly (stream is not on property)

Legend

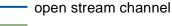
site

| - 1 | | |
|-----|----|------|
| - 1 | ta | Z I. |

taxlots

----- р

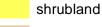
piped stream segment



forest



woodland





DRAFT

August 7, 2020

The information on the map was derived from digital databases Care was taken in the creation of this map but it is provided "as is". The City of Portland ensures meaningful access to city programs, services, and activities to comply with Civil Rights Title VI and ADA Title II laws and reasonably provides: translation, interpretation, modifications, accommodations, alternative formats, auxiliary aids and services. To request these services, contact 503-823-7700, City TTY 503-823-6868, Relay Service: 711.

30 60 Feet







- Site Visit Tax Lot Draft C Zones - 4/21/21
- Draft P Zones 4/21/21
- Existing C Zone
- Existing P Zone
- building footprints





Environmental Overlay Zone Map Correction Project

Water Features

9605 NW SKYLINE BLVD

Legend

taxlots

---- piped stream segment


open stream channel

Wetlands

building footprints

DRAFT

July 23, 2020









Environmental Overlay Zone Map Correction Project

Vegetation and Slope

9605 NW SKYLINE BLVD

Legend

taxlots

steep slopes (25% or more)

forest

woodland

shrubland

herbaceous

DRAFT

July 23, 2020

The information on the map was derived from digital databases Care was taken in the creation of this map but it is provided "as is". The City of Portland ensures meaningful access to city programs, services, and activities to comply with Civil Rights Title VI and ADA Title II laws and reasonably provides: translation, interpretation, modifications, accommodations, alternative formats, auxiliary aids and services. To request these services, contact 503-823-7700, City TTY 503-823-6868, Relay Service: 711.

45 90 Feet









Innovation. Collaboration. Practical Solutions.

City of Portland, Oregon

Environmental Overlay Zone Map Correction Project

Natural Resources - After 9605 NW Skyline Blvd R323872

Explanation: Delete segments of stream where no defined bed or bank could be found. remap vegetation to exclude isolated trees and to follow forest canopy edge.

StreamEdit_9605NWSkylinel

Legend

taxlots
----- piped stream segment
----- open stream channel
Wetlands
building footprints
forest
woodland

herbaceous **DRAFT**

shrubland

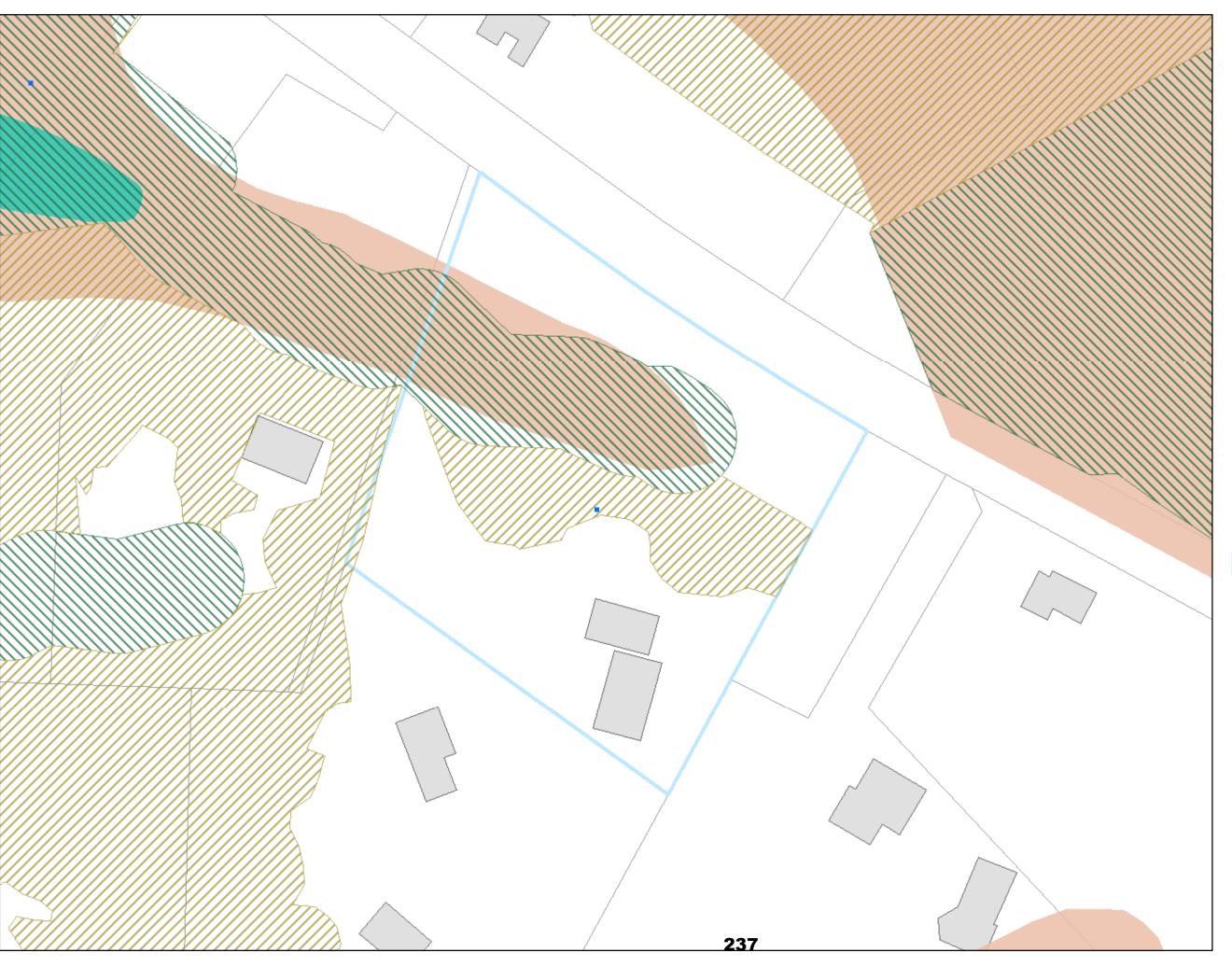
DIAI I

August 22, 2020

The information on the map was derived from digital databases Care was taken in the creation of this map but it is provided "as is". The City of Portland ensures meaningful access to city programs, services, and activities to comply with Civil Rights Title VI and ADA Title II laws and reasonably provides: translation, interpretation, modifications, accommodations, alternative formats, auxiliary aids and services. To request these services, contact 503-823-7700, City TTY 503-823-6868, Relay Service: 711.

55

110 Feet





Address:

9605 NW SKYLINE BLVD R323872

Legend

- Site Visit Tax Lot

 Draft C Zones 4/21/21

 Draft P Zones 4/21/21
- Existing C Zone
- Existing P Zone
- building footprints
 - Taxlots

DRAFT

April 5, 2021





Environmental Overlay Zone Map Correction Project

Vegetation and Slope

5901 SW BRUGGER ST

Legend

taxlots

forest

woodland

shrubland

herbaceous


DRAFT

July 7, 2020

The information on the map was derived from digital databases Care was taken in the creation of this map but it is provided "as is". The City of Portland ensures meaningful access to city programs, services, and activities to comply with Civil Rights Title VI and ADA Title II laws and reasonably provides: translation, interpretation, modifications, accommodations, alternative formats, auxiliary aids and services. To request these services, contact 503-823-7700, City TTY 503-823-6868, Relay Service: 711.

37.5 75 Feet









Innovation. Collaboration. Practical Solutions.

City of Portland, Oregon

Environmental Overlay Zone Map Correction Project

Natural Resources - After 5901 SW Brugger St R290960

Explanation: Remap forest vegetation to exclude single row of trees and areas of sparse vegetation.

Legend

taxlots

---- piped stream segment

open stream channel

Wetlands

building footprints

forest

woodland

shrubland

herbaceous

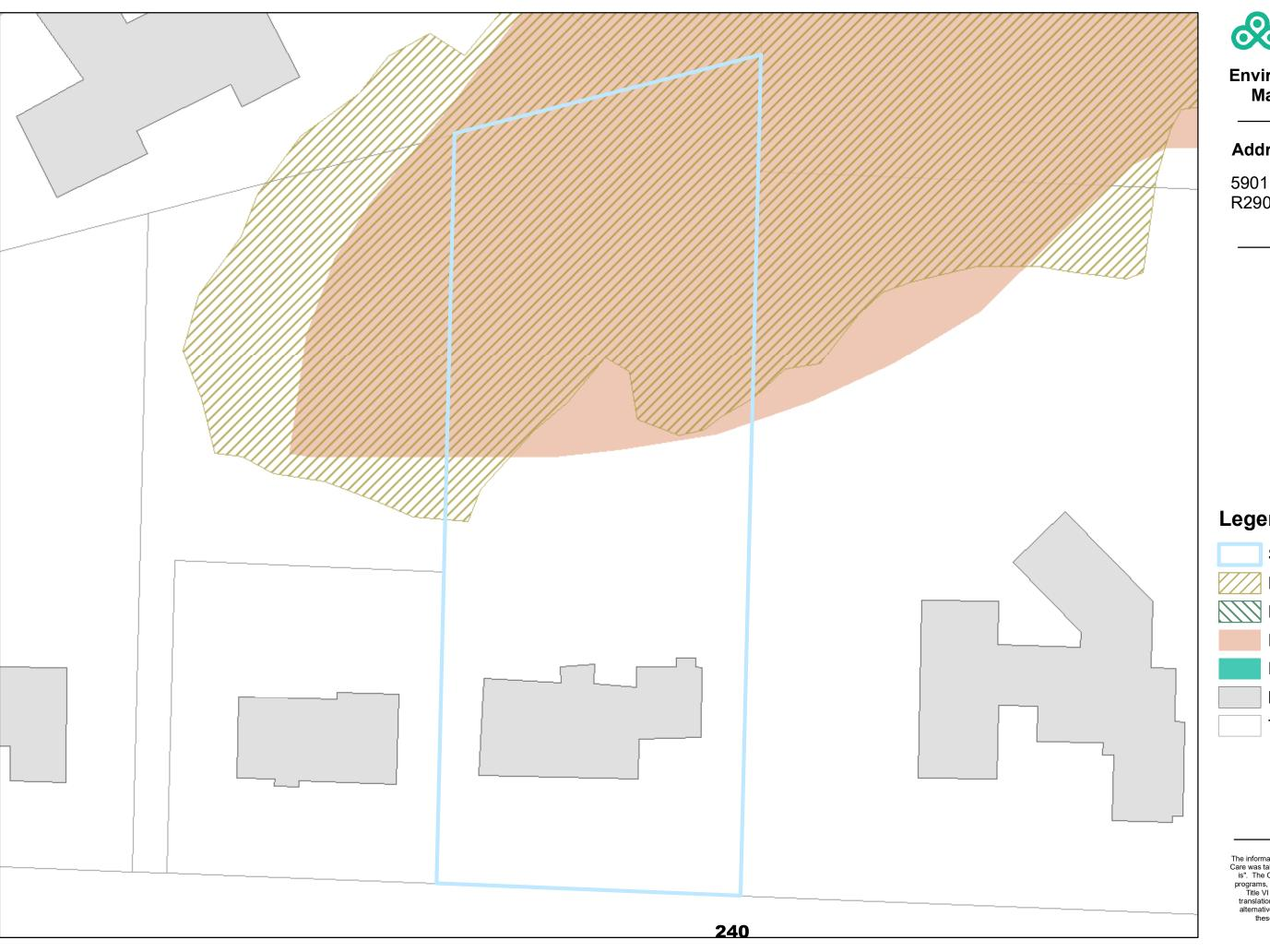
DRAFT

August 26, 2020

The information on the map was derived from digital databases Care was taken in the creation of this map but it is provided "as is". The City of Portland ensures meaningful access to city programs, services, and activities to comply with Civil Rights Title VI and ADA Title II laws and reasonably provides: translation, interpretation, modifications, accommodations, alternative formats, auxiliary aids and services. To request these services, contact 503-823-7700, City TTY 503-823-6868, Relay Service: 711.

30 60 Feet







Address:

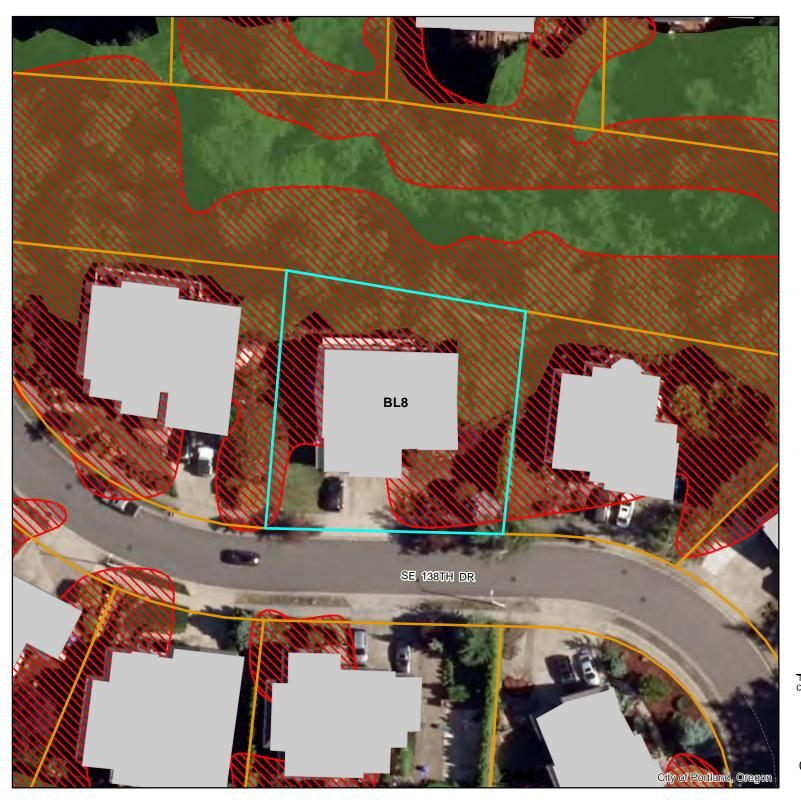
5901 SW Brugger St R290960

Legend

- Site Visit Tax Lot Draft C Zones - 4/21/21 Draft P Zones - 4/21/21 Existing C Zone Existing P Zone
- building footprints
 - **Taxlots**

DRAFT

April 5, 2021





Environmental Overlay Zone Map Correction Project

Natural Resources - Before 8426 SE 138th Dr

Explanation:

Legend

taxlots

---- piped stream segment

open stream channel

Wetlands

building footprints

building lootprints

steep slopes (25% or more)

forest

woodland

shrubland

herbaceous

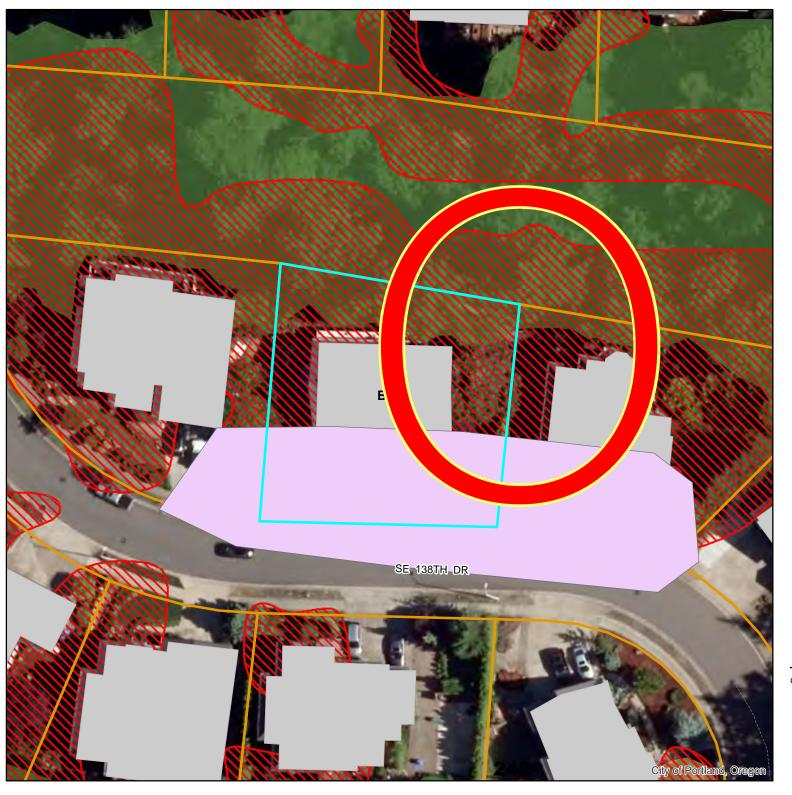
DRAFT

July 29, 2020

The information on the map was derived from digital databases Care was taken in the creation of this map but it is provided "as is". The City of Portland ensures meaningful access to city programs, services, and activities to comply with Civil Rights Title VI and ADA Title II laws and reasonably provides: translation, interpretation, modifications, accommodations, alternative formats, auxiliary aids and services. To request these services, contact 503-823-7700, City TTY 503-823-6868, Relay Service: 711.

25 50 Feet







Innovation. Collaboration. Practical Solutions.

City of Portland, Oregon

Environmental Overlay Zone Map Correction Project

Natural Resources - After 8426 SE 138th Dr

Explanation: Remove steep slopes from area near street. Adjust forest vegetation to exclude isolated tree.

Legend

SlopeEdit_8426SE138thAve

taxlots

--- piped stream segment

open stream channel

Wetlands

building footprints

steep slopes (25% or more)

forest

woodland

shrubland

herbaceous

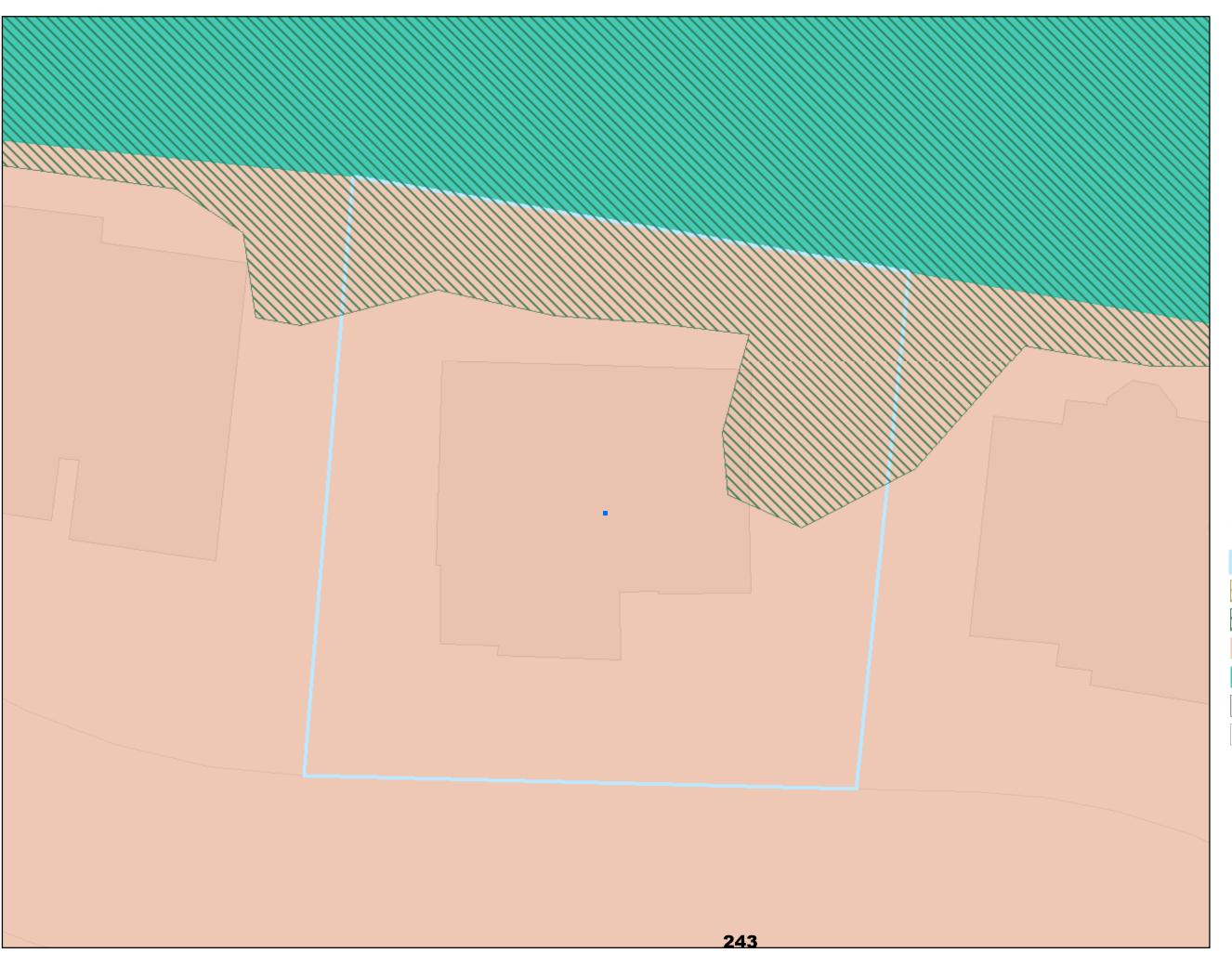
DRAFT

July 29, 2020

The information on the map was derived from digital databases Care was taken in the creation of this map but it is provided "as is". The City of Portland ensures meaningful access to city programs, services, and activities to comply with Civil Rights Title VI and ADA Title II laws and reasonably provides: translation, interpretation, modifications, accommodations, alternative formats, auxiliary aids and services. To request these services, contact 503-823-7700, City TTY 503-823-6868, Relay Service: 711.

25 50 Feet







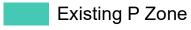
Address:

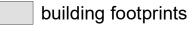
8426 SE 138TH DR R130187

Legend

| Site Visit Tax Lot |
|------------------------|
| Draft C Zones - 4/21/2 |
| Draft P Zones - 4/21/2 |









DRAFT

April 5, 2021





Environmental Overlay Zone Map Correction Project

Vegetation and Slope

R499514 W of 4167 SW Greenleaf

Legend

taxlots

steep slopes (25% or more)

forest

woodland

shrubland

herbaceous

DRAFT

June 17, 2020

The information on the map was derived from digital databases Care was taken in the creation of this map but it is provided "as is". The City of Portland ensures meaningful access to city programs, services, and activities to comply with Civil Rights Title VI and ADA Title II laws and reasonably provides: translation, interpretation, modifications, accommodations, alternative formats, auxiliary aids and services. To request these services, contact 503-823-7700, City TTY 503-823-6868, Relay Service: 711.

45 90 Feet





Environmental Overlay Zone Map Correction Project

Natural Resources - After SW Greenleaf Dr (R499514)

Explanation: No change Confirmed no stream

Legend

site

taxlots

piped stream segment

open stream channel

forest

woodland

shrubland

herbaceous

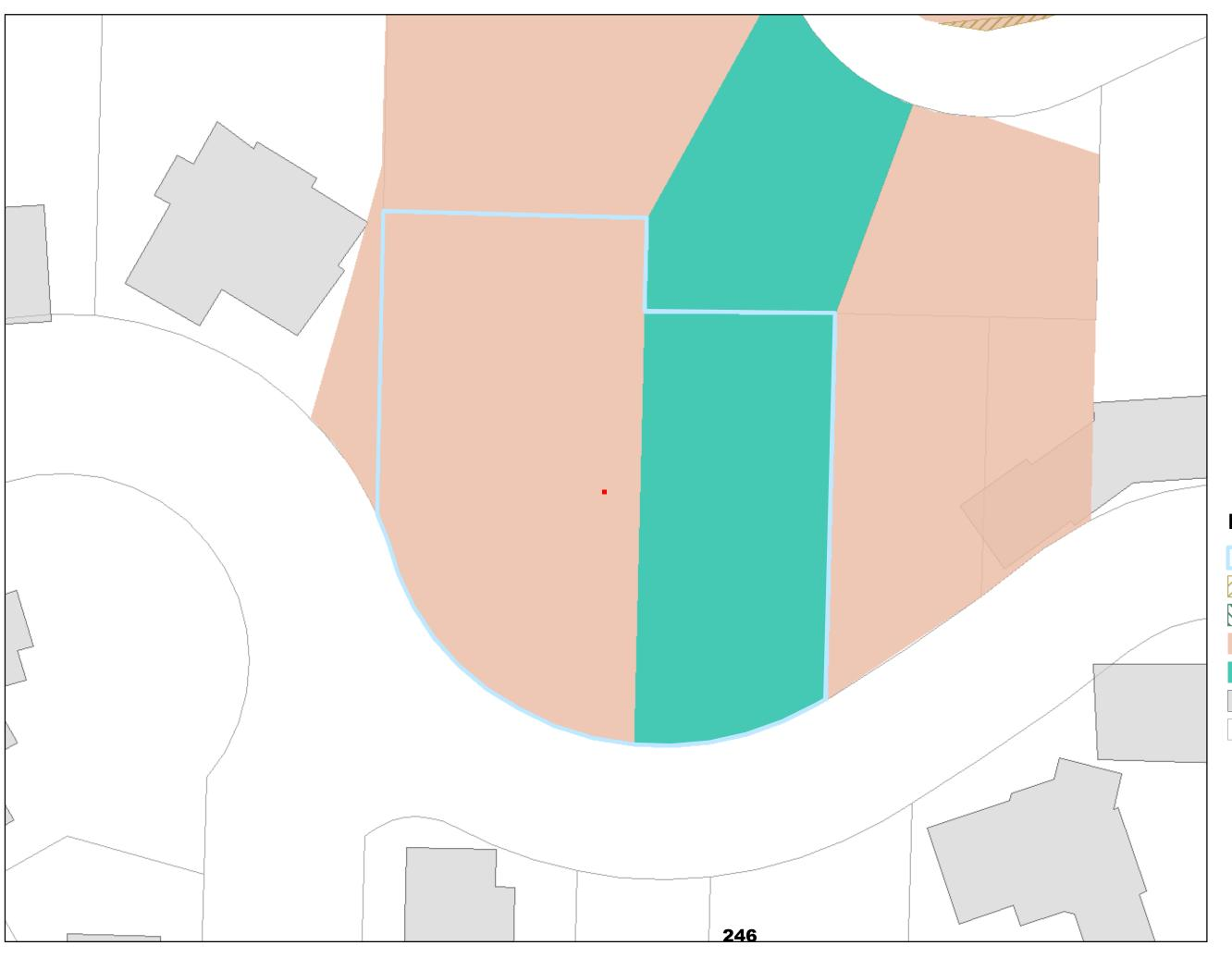
DRAFT

August 7, 2020

The information on the map was derived from digital databases Care was taken in the creation of this map but it is provided "as is". The City of Portland ensures meaningful access to city programs, services, and activities to comply with Civil Rights Title VI and ADA Title II laws and reasonably provides: translation, interpretation, modifications, accommodations, alternative formats, auxiliary aids and services. To request these services, contact 503-823-7700, City TTY 503-823-6868, Relay Service: 711.

> 55 110 Feet







Address:

SW Greenleaf Dr R499514

Legend

Site Visit Tax Lot

Draft C Zones - 4/21/21

Draft P Zones - 4/21/21

Existing C Zone

Existing P Zone

building footprints

Taxlots

DRAFT

April 5, 2021





Innovation. Collaboration. Practical Solutions.

City of Portland, Oregon

Environmental Overlay Zone Map Correction Project

Vegetation Mapping

9639 SE Crystal View Dr

Legend

taxlots
forest
woodland
shrubland

DRAFT

herbaceous

June 17, 2020

The information on the map was derived from digital databases Care was taken in the creation of this map but it is provided "as is". The City of Portland ensures meaningful access to city programs, services, and activities to comply with Civil Rights Title VI and ADA Title II laws and reasonably provides: translation, interpretation, modifications, accommodations, alternative formats, auxiliary aids and services. To request these services, contact 503-823-7700, City TTY 503-823-6868, Relay Service: 711.

30 60 Feet







Innovation. Collaboration. Practical Solutions.

City of Portland, Oregon

Environmental Overlay Zone Map Correction Project

Vegetation Edits

9639 SE Crystal View Dr

Legend

taxlots

forest

woodland

shrubland

herbaceous

DRAFT

June 17, 2020

The information on the map was derived from digital databases Care was taken in the creation of this map but it is provided "as is". The City of Portland ensures meaningful access to city programs, services, and activities to comply with Civil Rights Title VI and ADA Title II laws and reasonably provides: translation, interpretation, modifications, accommodations, alternative formats, auxiliary aids and services. To request these services, contact 503-823-7700, City TTY 503-823-6868, Relay Service: 711.

30 60 Feet







Address:

9639 SE Crystal View Dr R143334

Legend

Site Visit Tax Lot

Draft C Zones - 4/21/21

Draft P Zones - 4/21/21

Existing C Zone

Existing P Zone

building footprints

Taxlots

DRAFT

April 5, 2021





Innovation. Collaboration. Practical Solutions.

City of Portland, Oregon

Environmental Overlay Zone Map Correction Project

Natural Resources - Before 4310 SW Selling Ct

Explanation:

Legend

taxlots

---- piped stream segment

open stream channel

Wetlands

building footprints

forest

woodland

shrubland

herbaceous

DRAFT

August 12, 2020

The information on the map was derived from digital databases Care was taken in the creation of this map but it is provided "as is". The City of Portland ensures meaningful access to city programs, services, and activities to comply with Civil Rights Title VI and ADA Title II laws and reasonably provides: translation, interpretation, modifications, accommodations, alternative formats, auxiliary aids and services. To request these services, contact 503-823-7700, City TTY 503-823-6868, Relay Service: 711.

20 40 Feet







Innovation. Collaboration. Practical Solutions.

City of Portland, Oregon

Environmental Overlay Zone Map Correction Project

Natural Resources - After 4310 SW Selling Ct

Explanation: Remap forest vegetation to exclude isolated trees and to better reflect the break between larger patch of forest vegetation and narrow band of woodland vegetation that extends to the south.

Legend

taxlots piped stream segment open stream channel Wetlands building footprints forest woodland

shrubland

herbaceous

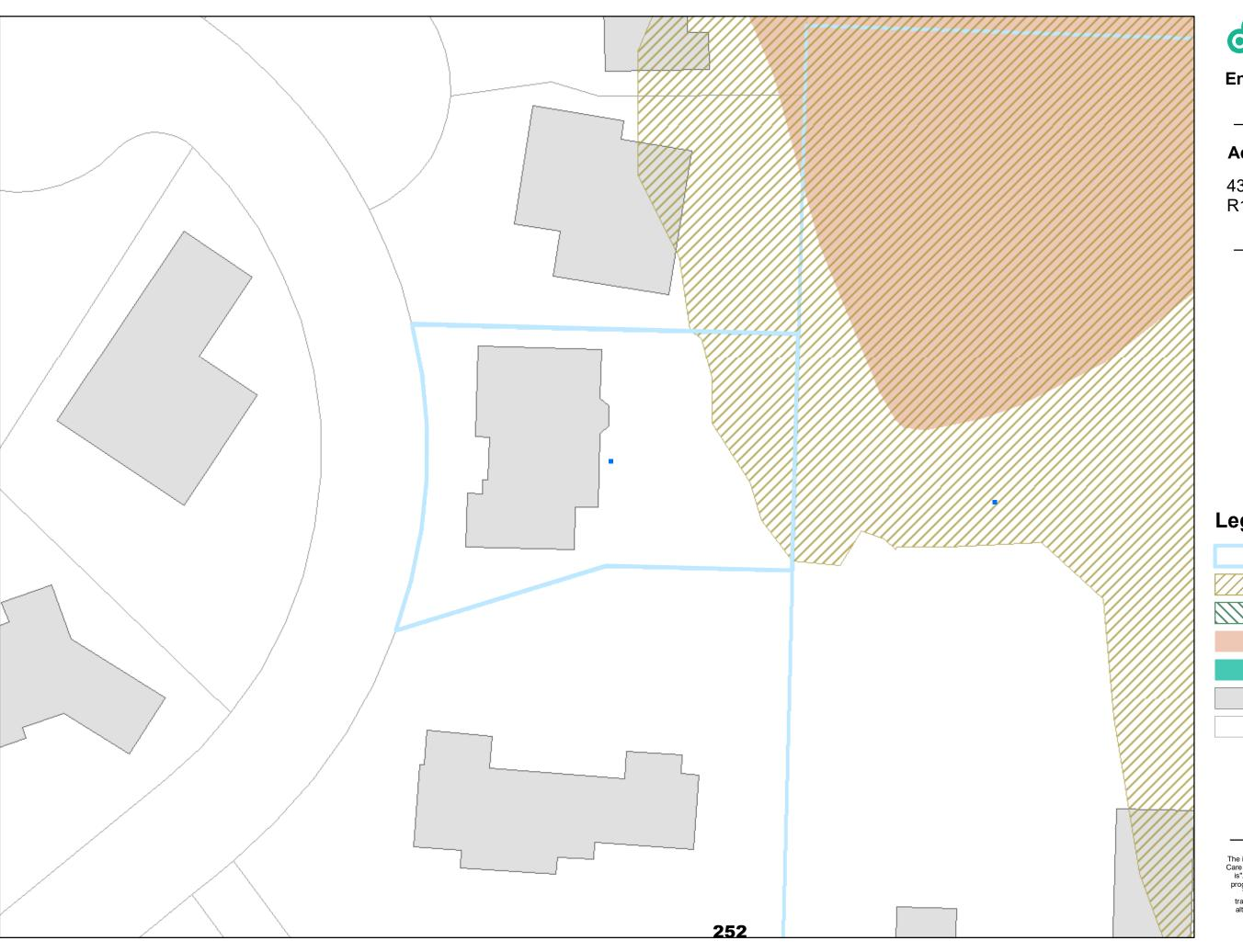
DRAFT

August 12, 2020

The information on the map was derived from digital databases Care was taken in the creation of this map but it is provided "as is". The City of Portland ensures meaningful access to city programs, services, and activities to comply with Civil Rights Title VI and ADA Title II laws and reasonably provides: translation, interpretation, modifications, accommodations, alternative formats, auxiliary aids and services. To request these services, contact 503-823-7700, City TTY 503-823-6868, Relay Service: 711.

20 40 Feet







Address:

4310 SW Selling Ct R175151

Legend

Site Visit Tax Lot

Draft C Zones - 4/21/21

Draft P Zones - 4/21/21

Existing C Zone

Existing P Zone

building footprints

Taxlots

DRAFT

April 5, 2021





Environmental Overlay Zone Map Correction Project

Natural Resources - Before 11240 SW Boones Ferry

Explanation:

Legend

Delete Stream

taxlots

forest

woodland

shrubland

herbaceous

---- piped stream segment

open stream channel

Wetlands

building footprints

DRAFT

August 11, 2020

The information on the map was derived from digital databases Care was taken in the creation of this map but it is provided "as is". The City of Portland ensures meaningful access to city programs, services, and activities to comply with Civil Rights Title VI and ADA Title II laws and reasonably provides: translation, interpretation, modifications, accommodations, alternative formats, auxiliary aids and services. To request these services, contact 503-823-7700, City TTY 503-823-6868, Relay Service: 711.

55 110 Feet







Innovation. Collaboration. Practical Solutions.

City of Portland, Oregon

Environmental Overlay Zone Map Correction Project

Natural Resources - After 11240 SW Boones Ferry

Explanation: Delete steep slope designation from flat parts of lot. Adjust forest canopy mapping to follow drip line of trees.

Legend

Delete Slope

taxlots

--- piped stream segment

open stream channel

Wetlands

building footprints

forest

woodland

shrubland

herbaceous

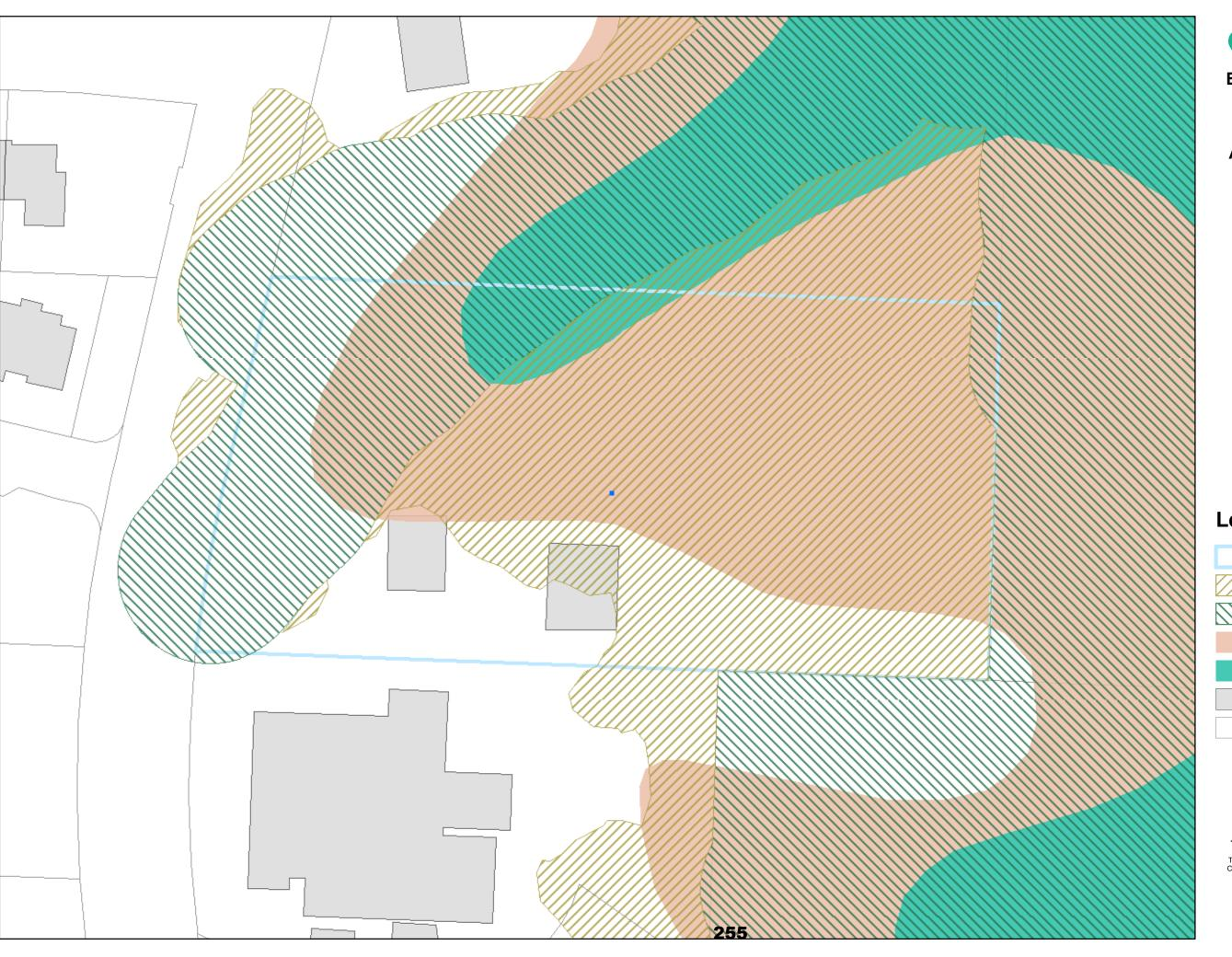
DRAFT

August 11, 2020

The information on the map was derived from digital databases Care was taken in the creation of this map but it is provided "as is". The City of Portland ensures meaningful access to city programs, services, and activities to comply with Civil Rights Title VI and ADA Title II laws and reasonably provides: translation, interpretation, modifications, accommodations, alternative formats, auxiliary aids and services. To request these services, contact 503-823-7700, City TTY 503-823-6868, Relay Service: 711.

55 110 Fee







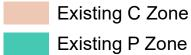
Address:

11240 SW BOONES FERRY RD R184440

Legend

| Site \ | /IS | it lax Lo | t |
|--------|-----|-----------|---------|
| Draft | С | Zones - | 4/21/21 |
| | _ | _ | 4104104 |

Draft P Zones - 4/21/21



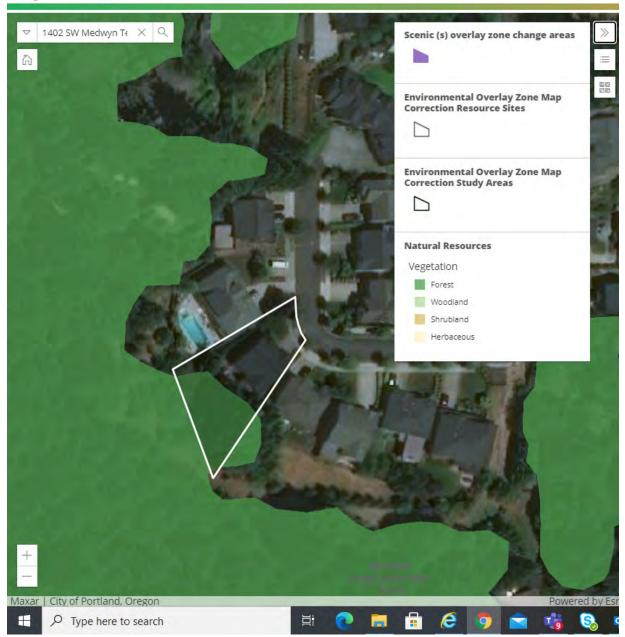
building footprints

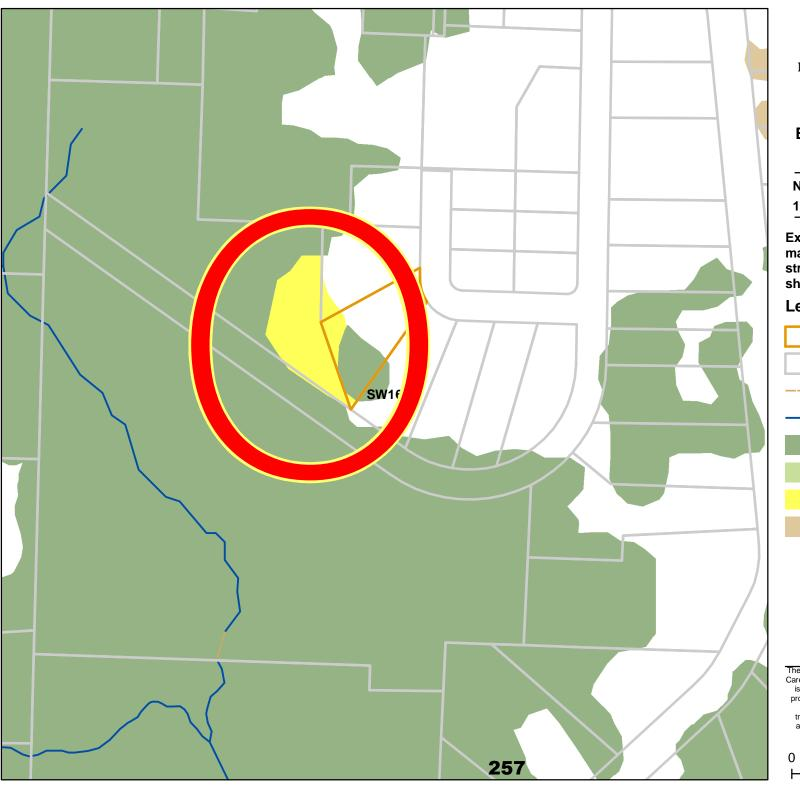
Taxlots

DRAFT

April 5, 2021

Мар Арр









Innovation. Collaboration. Practical Solutions.

City of Portland, Oregon

Environmental Overlay Zone Map Correction Project

Natural Resources - After 1402 SW Medwyn Ter (R567953)

Explanation: Adjusted the vegetation mapping to align with the high structure tree canopy; reclassify shrubland vegetation

Legend

site

taxlots

--- piped stream segment

open stream channel

forest

woodland

shrubland

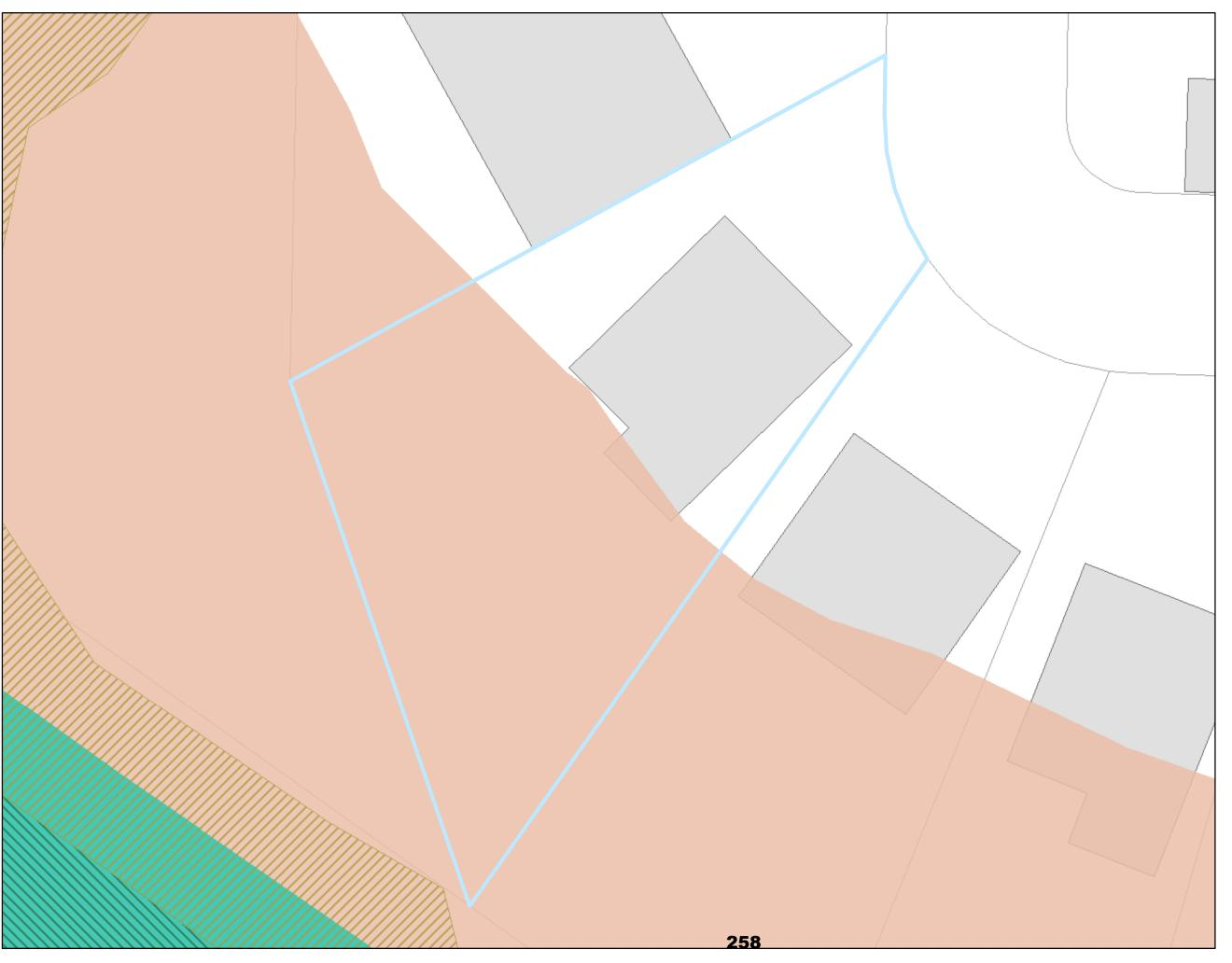
herbaceous

DRAFT

August 25, 2020

The information on the map was derived from digital databases Care was taken in the creation of this map but it is provided "as is". The City of Portland ensures meaningful access to city programs, services, and activities to comply with Civil Rights Title VI and ADA Title II laws and reasonably provides: translation, interpretation, modifications, accommodations, alternative formats, auxiliary aids and services. To request these services, contact 503-823-7700, City TTY 503-823-6868, Relay Service: 711.

85 170 Feet





Address:

1402 SW Medwyn Ter R567953

Legend

Site Visit Tax Lot

Draft C Zones - 4/21/21

Draft P Zones - 4/21/21

Existing C Zone

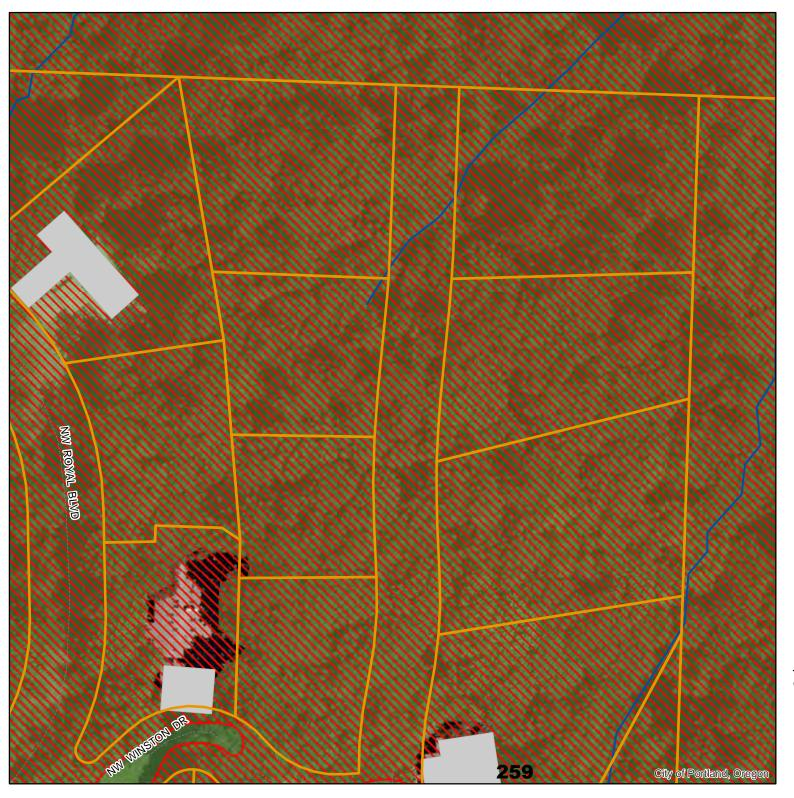
Existing P Zone

building footprints

Taxlots

DRAFT

April 5, 2021





Environmental Overlay Zone Map Correction Project

Natural Resources - Before NW Royal Blvd and NW Winston Dr

Explanation:

Legend

taxlots

piped stream segment

open stream channel

Wetlands

building footprints

(0.50/

steep slopes (25% or more)

forest

woodland

shrubland

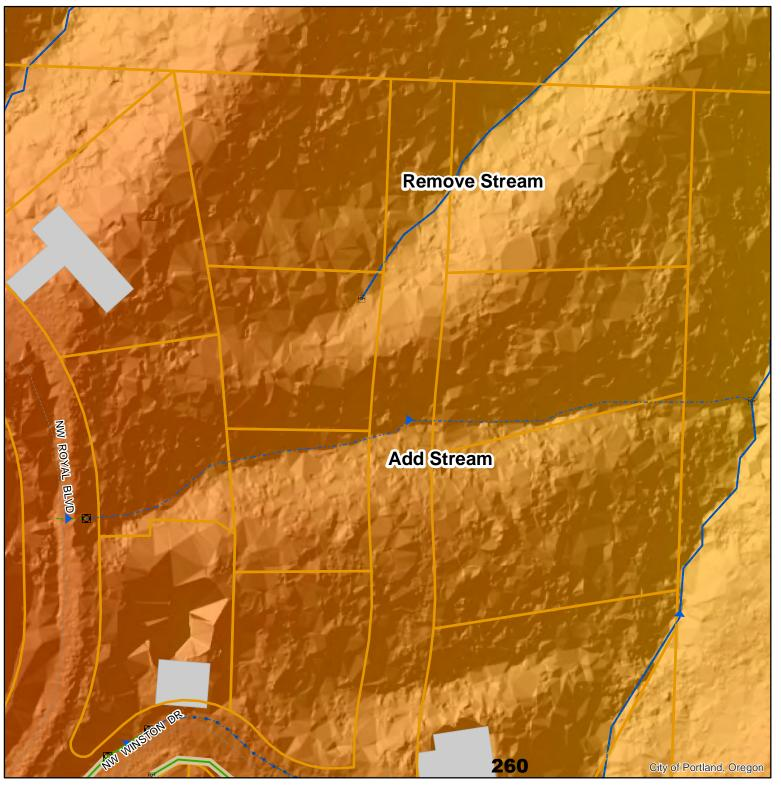
herbaceous

DRAFT

July 30, 2020

The information on the map was derived from digital databases Care was taken in the creation of this map but it is provided "as is". The City of Portland ensures meaningful access to city programs, services, and activities to comply with Civil Rights Title VI and ADA Title II laws and reasonably provides: translation, interpretation, modifications, accommodations, alternative formats, auxiliary aids and services. To request these services, contact 503-823-7700, City TTY 503-823-6868, Relay Service: 711.

50 100 Feet





Environmental Overlay Zone Map Correction Project

Natural Resources - After NW Royal Blvd and NW Winston Dr

Explanation: Remove stream from northern portion of site. Ravine was located and explored, but no clear and defined channel could be found, nor was there any flow.

Add stream in middle of site. Obvious stream channel was observed in the ravine, though there was no flow at the time, in late July.

Legend

taxlots

---- piped stream segment

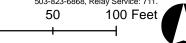
open stream channel

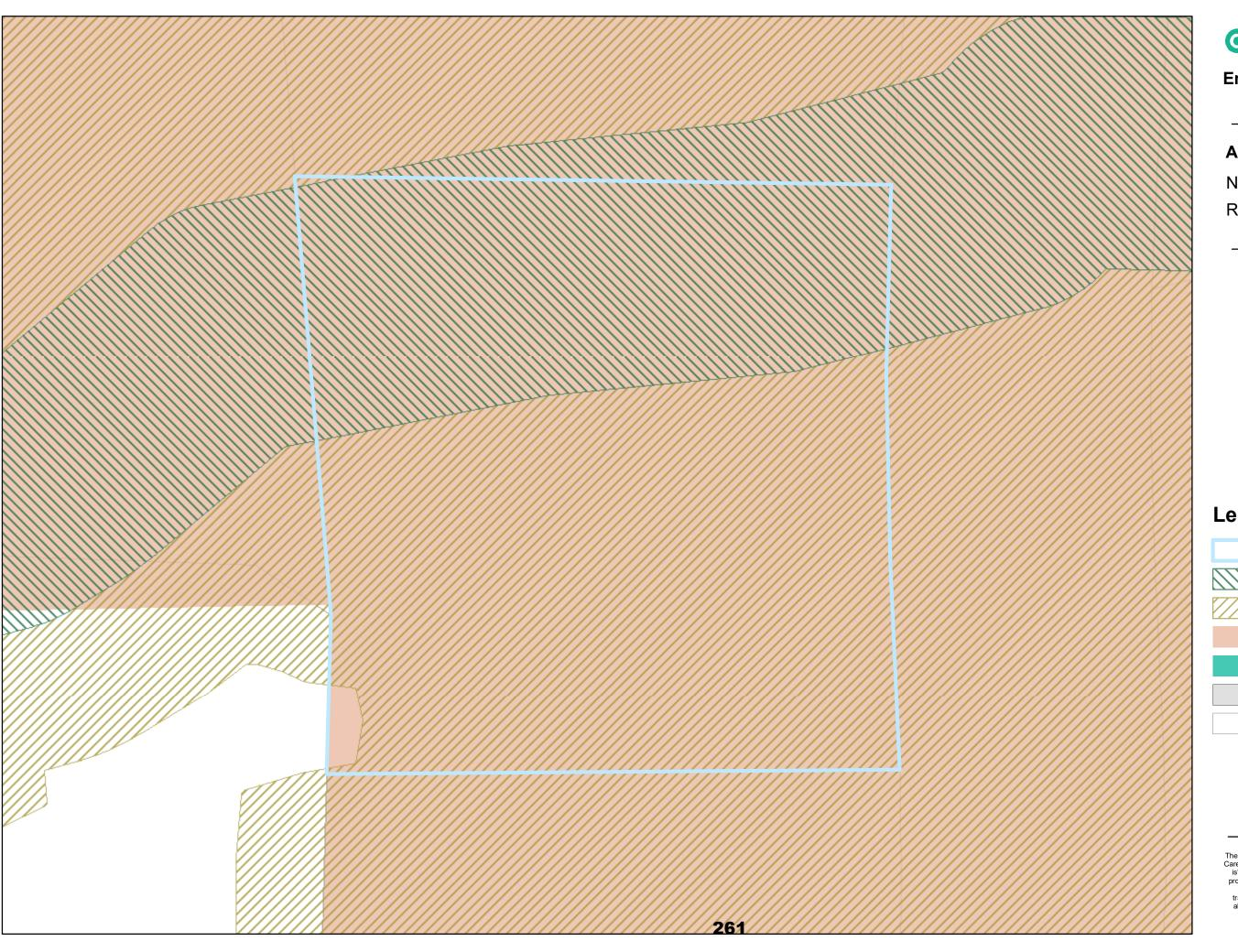
Wetlands

building footprints

DRAFT

July 30, 2020







Address:

NW DOVER ST R263072

Legend

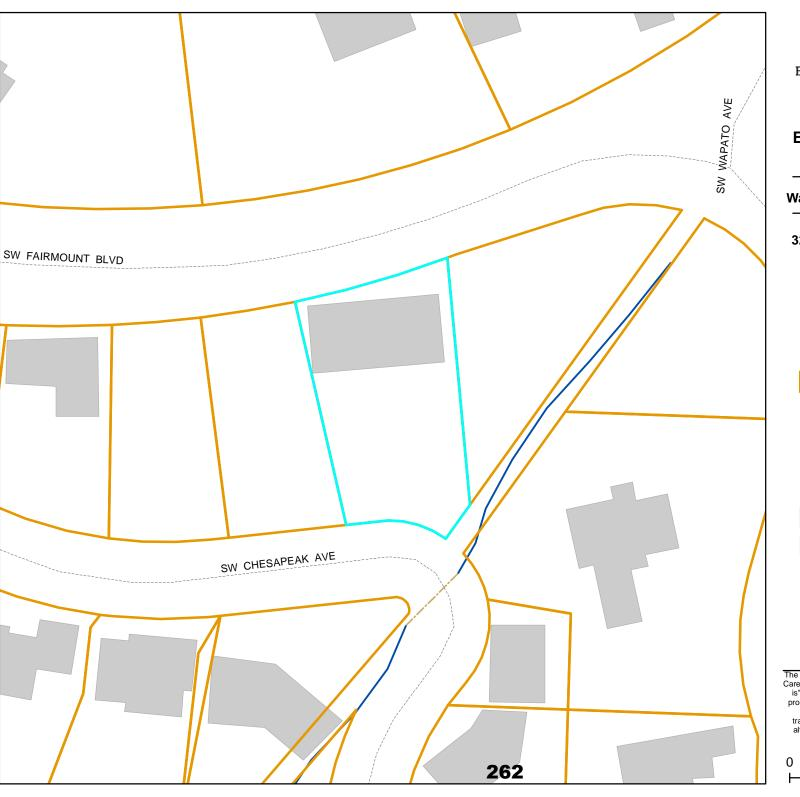
- Site Visit Tax Lot

 Draft P Zone 4/16/2021

 Draft C Zone 4/16/2021
 - Existing C Zone
- Existing P Zone
- building footprints
 - Taxlots

DRAFT

April 5, 2021





Environmental Overlay Zone Map Correction Project

Water Features

3270 SW Fairmount St

Legend

taxlots

---- piped stream segment

open stream channel

Wetlands


1996 Flood Area

FEMA 100-year floodplain

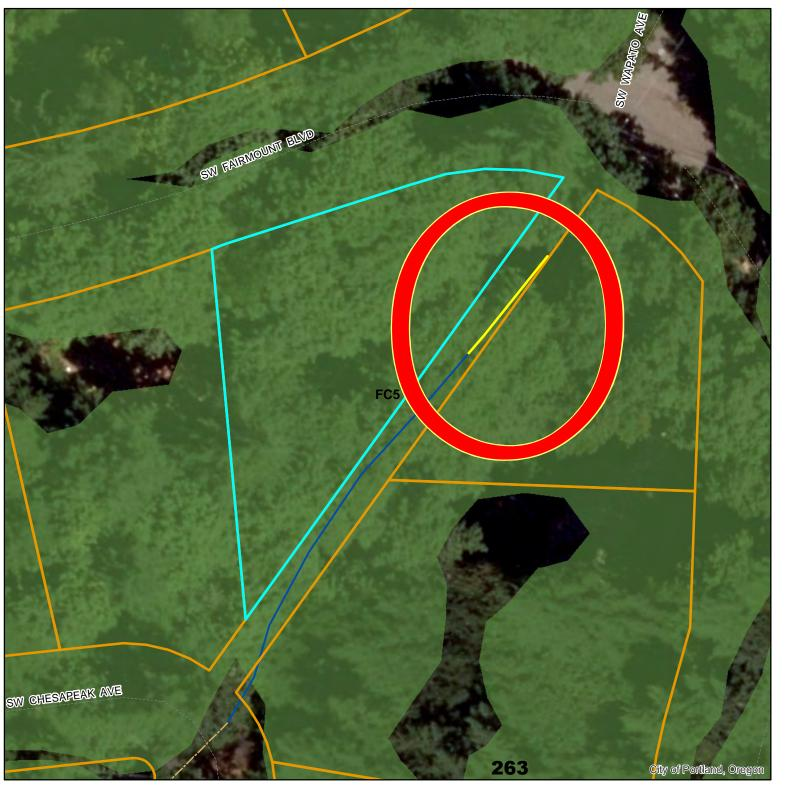
building footprints

DRAFT

July 14, 2020









 $\frac{\text{Innovation. Collaboration. Practical Solutions.}}{\textit{City of Portland, Oregon}}$

Environmental Overlay Zone Map Correction Project

Natural Resources - After 3270 SW Fairmount Blvd R238345

Explanation: Delete portion of stream that is located uphill from seep, where flowing water was seen to be emerging.

Legend

StreamEdit_3270SWFairmout
taxlots

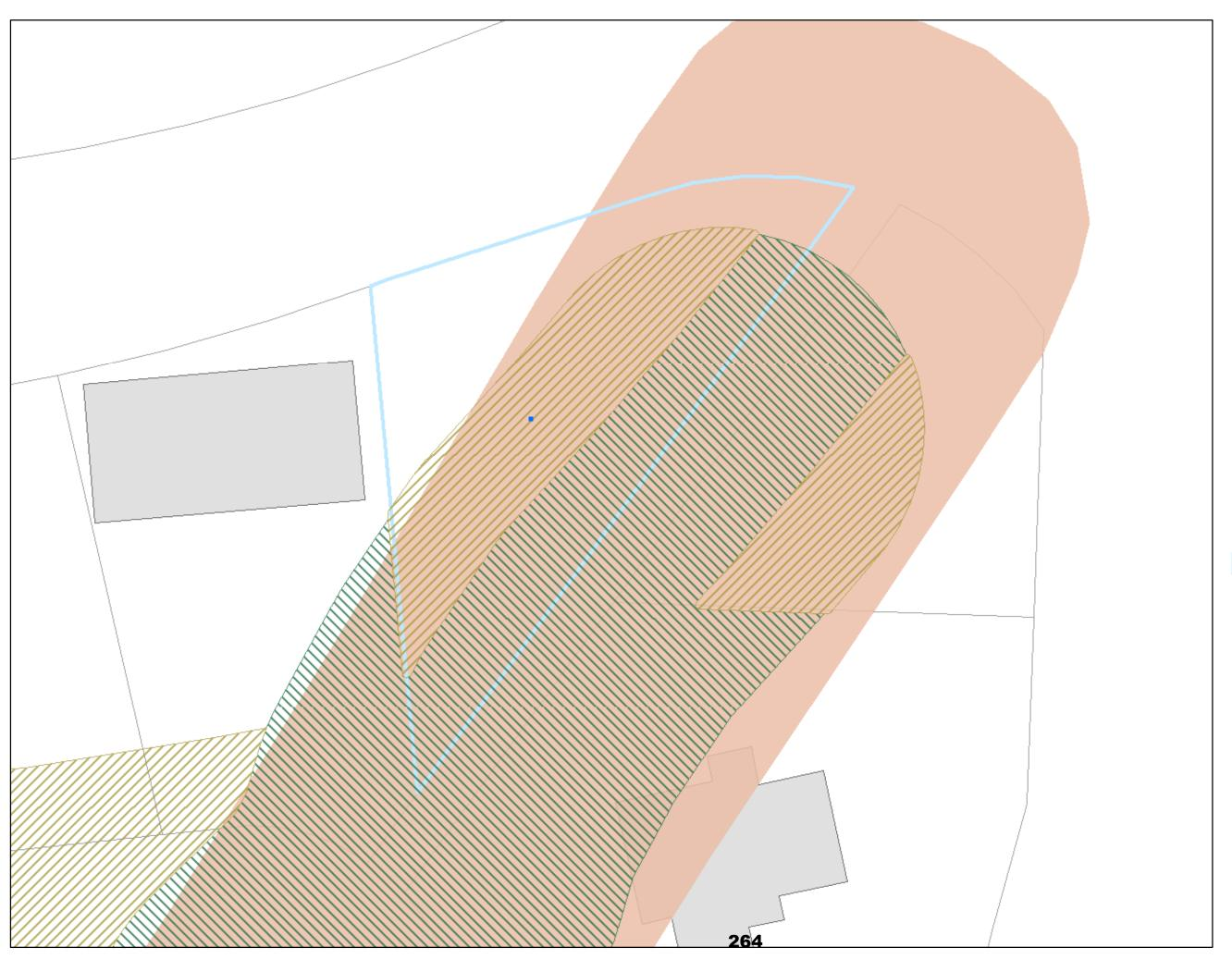
piped stream segment
open stream channel
Wetlands
forest
woodland
shrubland
herbaceous
DRAFT

August 24, 2020

The information on the map was derived from digital databases Care was taken in the creation of this map but it is provided "as is". The City of Portland ensures meaningful access to city programs, services, and activities to comply with Civil Rights Title VI and ADA Title II laws and reasonably provides: translation, interpretation, modifications, accommodations, alternative formats, auxiliary aids and services. To request these services, contact 503-823-7700, City TTY 503-823-6868, Relay Service: 711.

20 40 Feet







Address:

3270 E/ SW FAIRMOUNT BLVD R238345

Legend

Site Visit Tax Lot

Draft C Zones - 4/21/21

Draft P Zones - 4/21/21

Existing C Zone

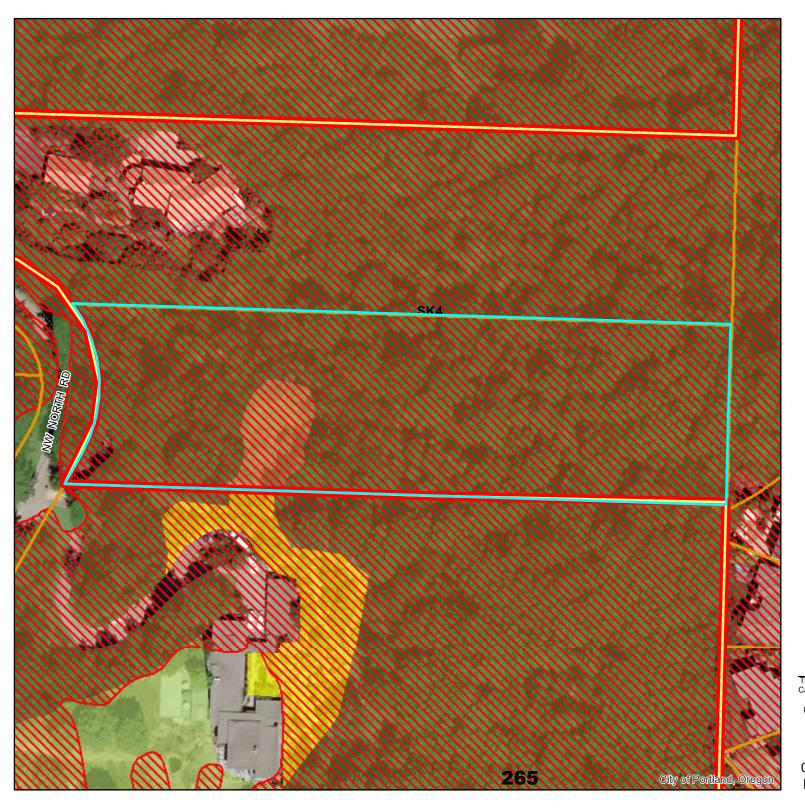
Existing P Zone

building footprints

DRAFT

April 5, 2021

Taxlots





City of Portland, Oregon

Environmental Overlay Zone Map Correction Project

Vegetation and Slope

3980 NW North Rd

Legend

taxlots

steep slopes (25% or more)

forest

woodland

shrubland

herbaceous

DRAFT

December 16, 2020

The information on the map was derived from digital databases Care was taken in the creation of this map but it is provided "as is". The City of Portland ensures meaningful access to city programs, services, and activities to comply with Civil Rights Title VI and ADA Title II laws and reasonably provides: translation, interpretation, modifications, accommodations, alternative formats, auxiliary aids and services. To request these services, contact 503-823-7700, City TTY 503-823-6868, Relay Service: 711.

) 55 110 Feet









Innovation. Collaboration. Practical Solutions.

City of Portland, Oregon

Environmental Overlay Zone Map Correction Project

Natural Resources - After 3980 N/NW North Rd R118533

Remap forest to exclude portions of low canopy vegetation and areas that are not contiguous to the stream.

Legend

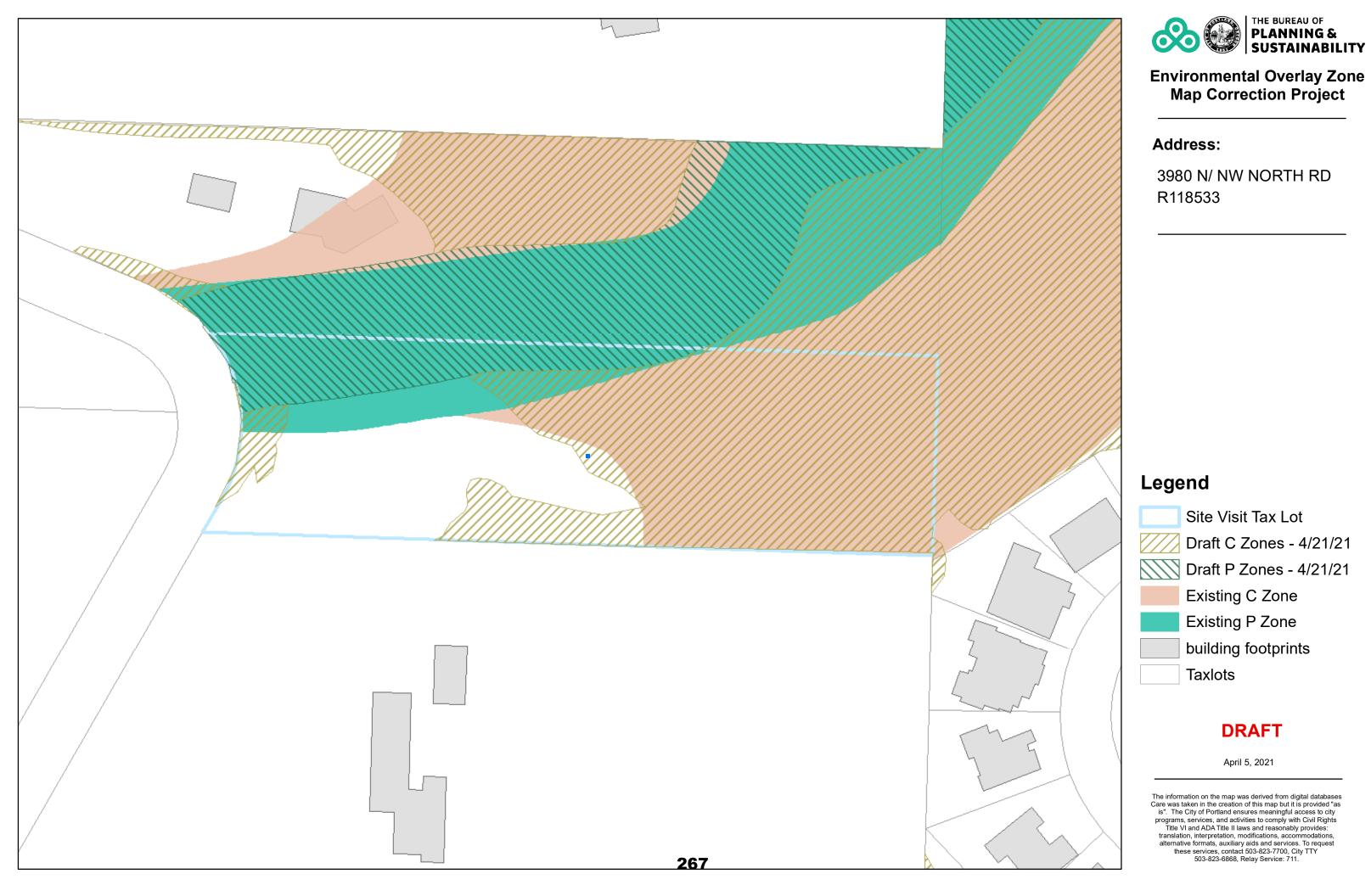
taxlots
----- piped stream segment
----- open stream channel
Wetlands
building footprints
forest
woodland
shrubland
herbaceous
DRAFT

December 24, 2020

The information on the map was derived from digital databases Care was taken in the creation of this map but it is provided "as is". The City of Portland ensures meaningful access to city programs, services, and activities to comply with Civil Rights Title VI and ADA Title II laws and reasonably provides: translation, interpretation, modifications, accommodations, alternative formats, auxiliary aids and services. To request these services, contact 503-823-7700, City TTY 503-823-6868, Relay Service: 711.

55 110 Feet









City of Portland, Oregon

Environmental Overlay Zone Map Correction Project

Vegetation and Slope

11030 NW 2ND CT

Legend

taxlots

steep slopes (25% or more)

forest

woodland

shrubland

herbaceous

DRAFT

December 16, 2020

The information on the map was derived from digital databases Care was taken in the creation of this map but it is provided "as is". The City of Portland ensures meaningful access to city programs, services, and activities to comply with Civil Rights Title VI and ADA Title II laws and reasonably provides: translation, interpretation, modifications, accommodations, alternative formats, auxiliary aids and services. To request these services, contact 503-823-7700, City TTY 503-823-686, Relay Service: 711.

25 50 Feet









Innovation. Collaboration. Practical Solutions.

City of Portland, Oregon

Environmental Overlay Zone Map Correction Project

Natural Resources - After 11030 SW 2nd Ct R288343

Remap forest to exclude trees on lot, which are not connected to the forest patch that covers nearby lots.

Legend

taxlots
---- piped stream segment
---- open stream channel

Wetlands

building footprints

forest

woodland

shrubland

herbaceous

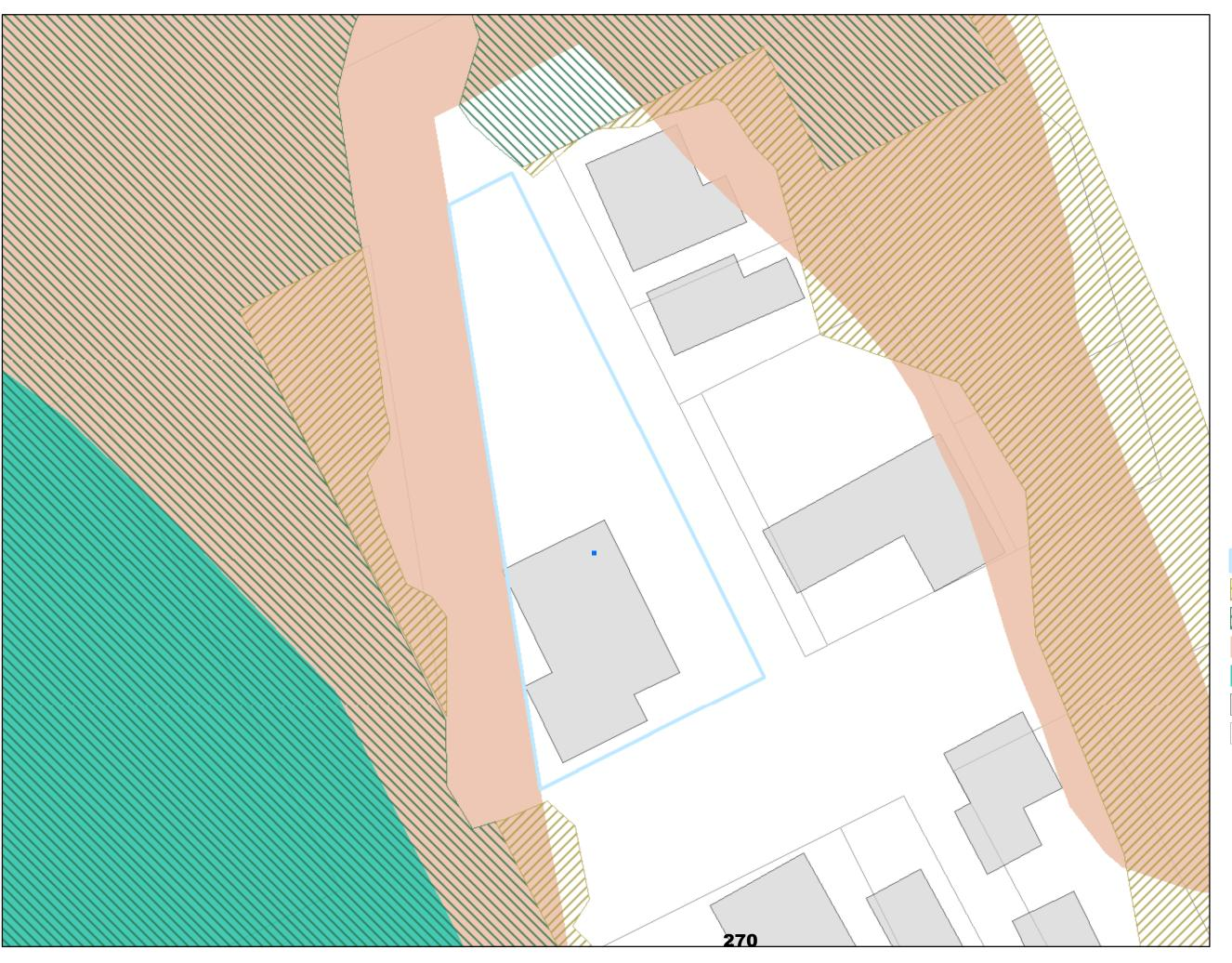
DRAFT

December 24, 2020

The information on the map was derived from digital databases Care was taken in the creation of this map but it is provided "as is". The City of Portland ensures meaningful access to city programs, services, and activities to comply with Civil Rights Title VI and ADA Title II laws and reasonably provides: translation, interpretation, modifications, accommodations, alternative formats, auxiliary aids and services. To request these services, contact 503-823-7700, City TTY 503-823-6868, Relay Service: 711.

20 40 Feet







Environmental Overlay Zone Map Correction Project

Address:

11030 NW 2ND CT R288343

Legend

| Site Visit Tax Lot |
|-----------------------------|
| /// Draft C Zones - 4/21/21 |
| Draft P Zones - 4/21/21 |
| Existing C Zone |
| Existing P Zone |
| building footprints |
| Taxlots |

DRAFT

April 5, 2021

The information on the map was derived from digital databases Care was taken in the creation of this map but it is provided "as is". The City of Portland ensures meaningful access to city programs, services, and activities to comply with Civil Rights Title VI and ADA Title II laws and reasonably provides: translation, interpretation, modifications, accommodations, alternative formats, auxiliary aids and services. To request these services, contact 503-823-7700, City TTY 503-823-6868, Relay Service: 711.





City of Portland, Oregon

Environmental Overlay Zone Map Correction Project

Vegetation and Slope

5945 SW VERMONT ST

Legend

taxlots

steep slopes (25% or more)

forest

woodland

shrubland

herbaceous

DRAFT

December 16, 2020

The information on the map was derived from digital databases Care was taken in the creation of this map but it is provided "as is". The City of Portland ensures meaningful access to city programs, services, and activities to comply with Civil Rights Title VI and ADA Title II laws and reasonably provides: translation, interpretation, modifications, accommodations, alternative formats, auxiliary aids and services. To request these services, contact 503-823-7700, City TTY 503-823-6868, Relay Service: 711.

20 40 Feet









Innovation. Collaboration. Practical Solutions.

City of Portland, Oregon

Environmental Overlay Zone Map Correction Project

Natural Resources - After 5945 SW Vermont St R329056

Remap forest to exclude large oak in back yard and other trees that are disconnected from the larger forest patch.

Legend

taxlots

---- piped stream segment

open stream channel

Wetlands

building footprints

forest

woodland

shrubland

herbaceous

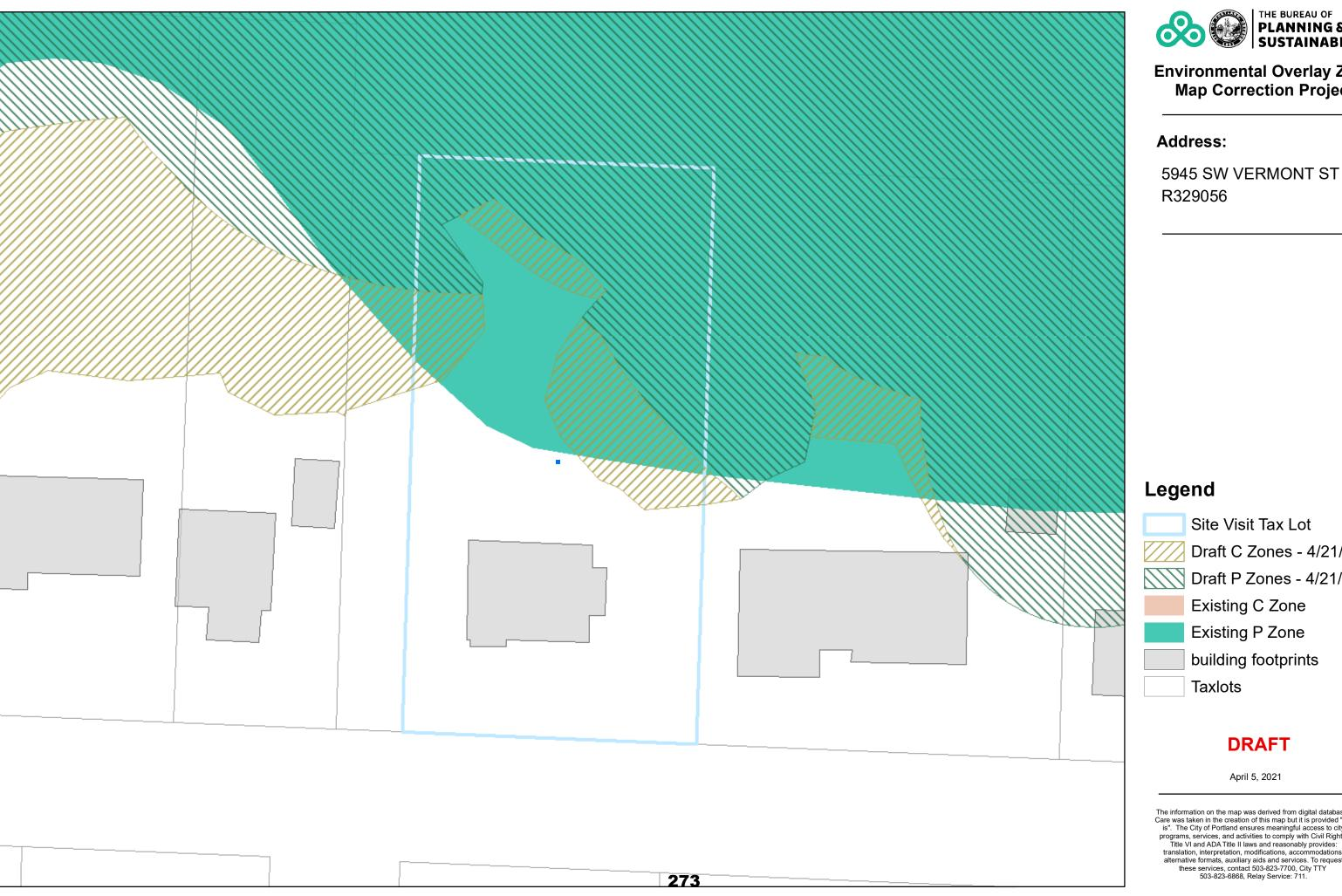
DRAFT

December 24, 2020

The information on the map was derived from digital databases Care was taken in the creation of this map but it is provided "as is". The City of Portland ensures meaningful access to city programs, services, and activities to comply with Civil Rights Title VI and ADA Title II laws and reasonably provides: translation, interpretation, modifications, accommodations, alternative formats, auxiliary aids and services. To request these services, contact 503-823-7700, City TTY 503-823-6868, Relay Service: 711.

) 20 40 Feet







Environmental Overlay Zone Map Correction Project

| Oile Visit lax Lot |
|-----------------------------|
| /// Draft C Zones - 4/21/21 |
| Draft P Zones - 4/21/21 |
| Existing C Zone |
| Existing P Zone |
| building footprints |
| T 1.4 |

The information on the map was derived from digital databases Care was taken in the creation of this map but it is provided "as is". The City of Portland ensures meaningful access to city programs, services, and activities to comply with Civil Rights Title VI and ADA Title II laws and reasonably provides: translation, interpretation, modifications, accommodations, alternative formats, auxiliary aids and services. To request these services, contact 503-823-7700, City TTY 503-823-6868, Relay Service: 711.







Innovation. Collaboration. Practical Solutions.

City of Portland, Oregon

Environmental Overlay Zone Map Correction Project

Natural Resources - Before NE Cadet Ave R100491

Legend

| stream_Buffer_25 |
|------------------|
| Wetland_Buffer_2 |
| taxlots |
| forest |
| woodland |
| shrubland |
| herbaceous |
| DRAFT |

December 23, 2020

The information on the map was derived from digital databases Care was taken in the creation of this map but it is provided "as is". The City of Portland ensures meaningful access to city programs, services, and activities to comply with Civil Rights Title VI and ADA Title II laws and reasonably provides: translation, interpretation, modifications, accommodations, alternative formats, auxiliary aids and services. To request these services, contact 503-823-7700, City TTY 503-823-6868, Relay Service: 711.

30 60 Feet









Innovation. Collaboration. Practical Solutions.

City of Portland, Oregon

Environmental Overlay Zone Map Correction Project

Natural Resources - After NE Cadet Ave R100491

Exclude narrow line of trees that extends from, and is separate from larger forest patch.

Legend

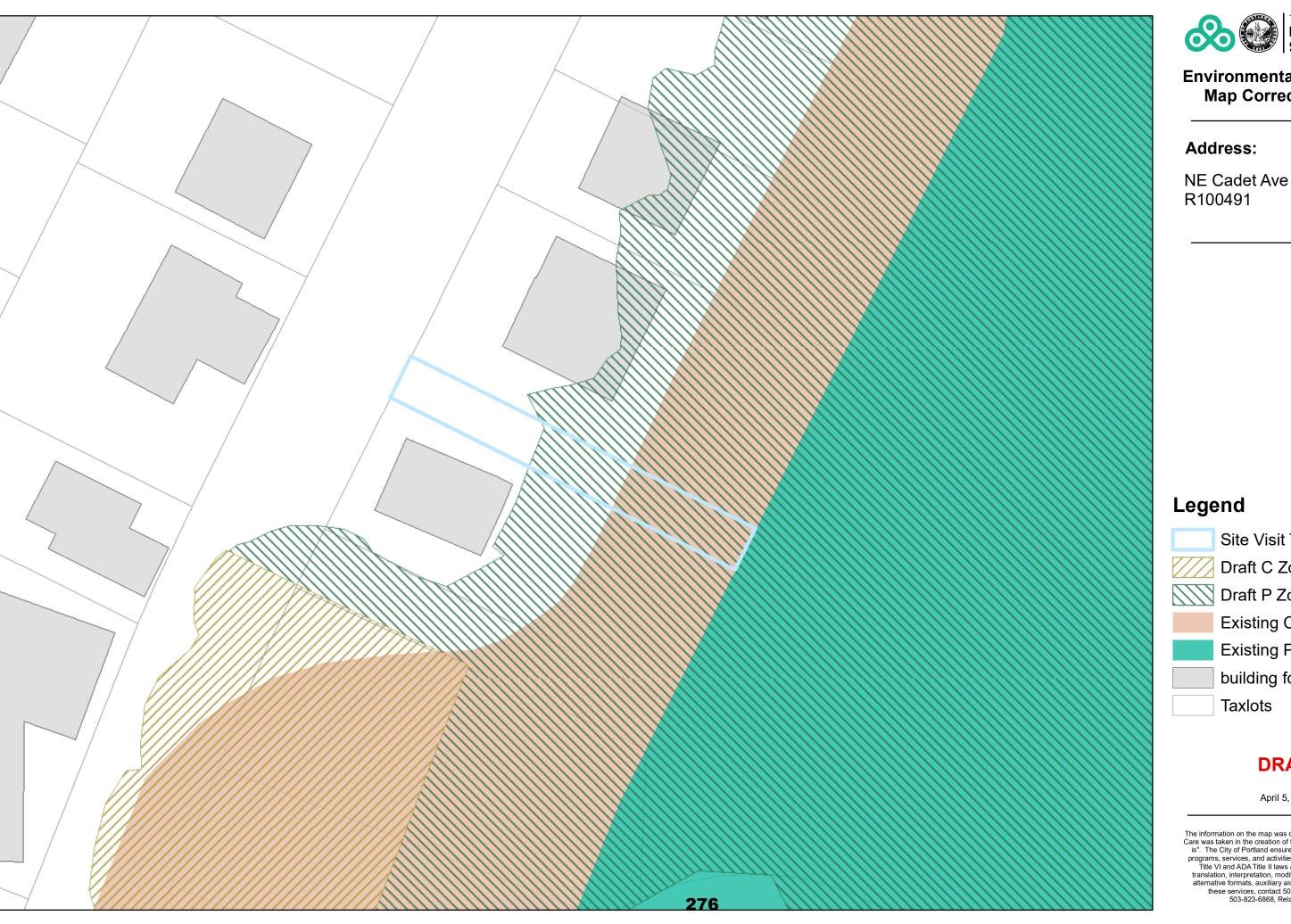
| stream_Buffer_25 |
|------------------|
| Wetland_Buffer_2 |
| taxlots |
| forest |
| woodland |
| shrubland |
| herbaceous |
| DRAFT |

December 23, 2020

The information on the map was derived from digital databases Care was taken in the creation of this map but it is provided "as is". The City of Portland ensures meaningful access to city programs, services, and activities to comply with Civil Rights Title VI and ADA Title II laws and reasonably provides: translation, interpretation, modifications, accommodations, alternative formats, auxiliary aids and services. To request these services, contact 503-823-7700, City TTY 503-823-6868, Relay Service: 711.

30 60 Feet





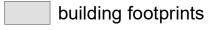


Environmental Overlay Zone Map Correction Project

| Site Visit Tax Lot |
|------------------------|
| Draft C Zones - 4/21/2 |
| Draft P Zones - 4/21/2 |







DRAFT

April 5, 2021

The information on the map was derived from digital databases Care was taken in the creation of this map but it is provided "as is". The City of Portland ensures meaningful access to city programs, services, and activities to comply with Civil Rights Title VI and ADA Title II laws and reasonably provides: translation, interpretation, modifications, accommodations, alternative formats, auxiliary aids and services. To request these services, contact 503-823-7700, City TTY 503-823-6868, Relay Service: 711.