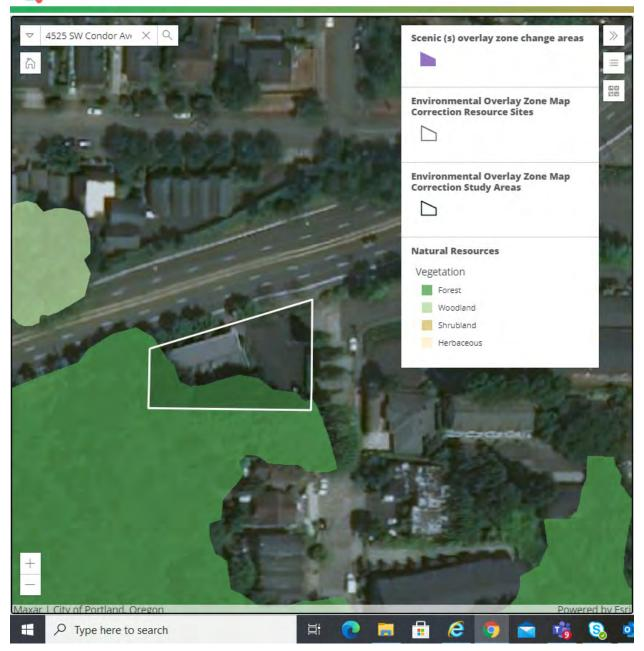
Мар Арр









Innovation. Collaboration. Practical Solutions.

City of Portland, Oregon

Environmental Overlay Zone Map Correction Project

Natural Resources - After 4525 SW Condor Ave (R247695)

Explanation: Adjusted the vegetation mapping to align with the high structure tree canopy

Legend

site

taxlots

piped stream segment

open stream channel

forest

woodland

shrubland

herbaceous

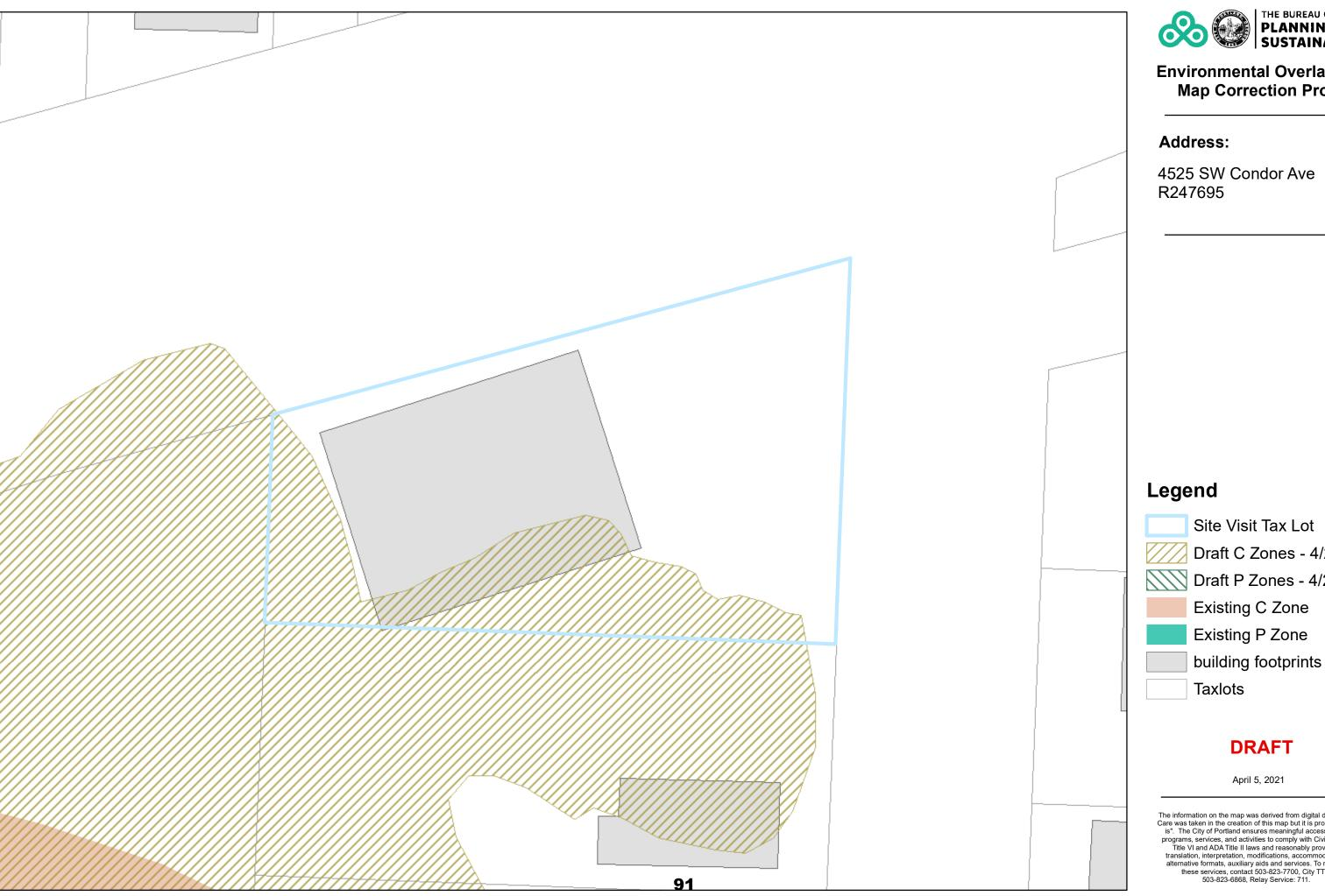
DRAFT

August 25, 2020

The information on the map was derived from digital databases Care was taken in the creation of this map but it is provided "as is". The City of Portland ensures meaningful access to city programs, services, and activities to comply with Civil Rights Title VI and ADA Title II laws and reasonably provides: translation, interpretation, modifications, accommodations, alternative formats, auxiliary aids and services. To request these services, contact 503-823-7700, City TTY 503-823-6868, Relay Service: 711.

50 100 Feet





THE BUREAU OF PLANNING & SUSTAINABILITY

Environmental Overlay Zone Map Correction Project

Site Visit Tax Lot Draft C Zones - 4/21/21

Draft P Zones - 4/21/21





Environmental Overlay Zone Map Correction Project

Vegetation and Slope

5121 SW 26th Dr

Legend

taxlots

steep slopes (25% or more)

forest

woodland

shrubland

herbaceous

DRAFT

August 23, 2020

The information on the map was derived from digital databases Care was taken in the creation of this map but it is provided "as is". The City of Portland ensures meaningful access to city programs, services, and activities to comply with Civil Rights Title VI and ADA Title II laws and reasonably provides: translation, interpretation, modifications, accommodations, alternative formats, auxiliary aids and services. To request these services, contact 503-823-7700, City TTY 503-823-6868, Relay Service: 711.









Innovation. Collaboration. Practical Solutions.

City of Portland, Oregon

Environmental Overlay Zone Map Correction Project

Natural Resources - After 5121 SW 26th Dr R164840

Explanation: Remap forest vegetation to exclude tree that has been removed and to better follow dripline of trees. Remove steep slope designation from terraced area at south side of lot.

Legend

SlopeEdit_5121SW26th
taxlots
piped stream segment

open stream channel

Wetlands

steep slopes (25% or more)

forest

woodland

shrubland

herbaceous

DRAFT

August 25, 2020

The information on the map was derived from digital databases Care was taken in the creation of this map but it is provided "as is". The City of Portland ensures meaningful access to city programs, services, and activities to comply with Civil Rights Title VI and ADA Title II laws and reasonably provides: translation, interpretation, modifications, accommodations, alternative formats, auxiliary aids and services. To request these services, contact 503-823-7700, City TTY 503-823-6868, Relay Service: 711.

20 40 Feet







Address:

5121 SW 26TH DR R164840

Legend

Site Visit Tax Lot

Draft C Zones - 4/21/21

Draft P Zones - 4/21/21

Existing C Zone

Existing P Zone

building footprints

Taxlots

DRAFT

April 5, 2021







Innovation. Collaboration. Practical Solutions.

City of Portland, Oregon

Environmental Overlay Zone Map Correction Project

Natural Resources - Before 9544 SW 51st Ave R301843

Explanation:

Legend

taxlots

---- piped stream segment

open stream channel

Wetlands

building footprints

steep slopes (25% or more)

forest

woodland

shrubland

herbaceous

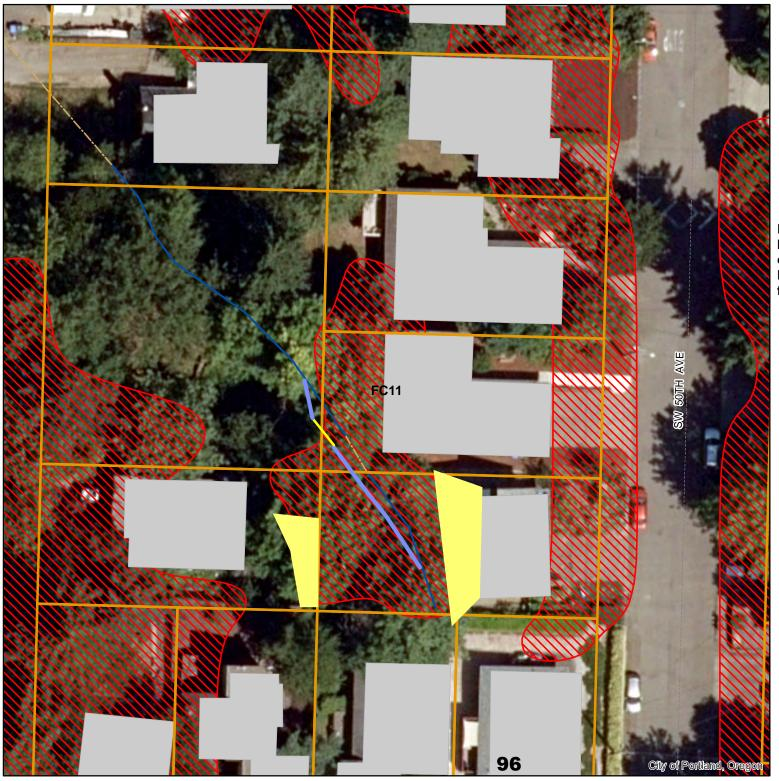
DRAFT

August 18, 2020

The information on the map was derived from digital databases Care was taken in the creation of this map but it is provided "as is". The City of Portland ensures meaningful access to city programs, services, and activities to comply with Civil Rights Title VI and ADA Title II laws and reasonably provides: translation, interpretation, modifications, accommodations, alternative formats, auxiliary aids and services. To request these services, contact 503-823-7700, City TTY 503-823-6868, Relay Service: 711.

20 40 Feet









Innovation. Collaboration. Practical Solutions.

City of Portland, Oregon

Environmental Overlay Zone Map Correction Project

Natural Resources - After 9544 SW 51st Ave R301843

Explanation: Shift location of stream based on observations of the location of the outfall inlet in relation to property line. Remove steep slope designation from flat areas.

Legend

Stream Type

— Culvvert

Open Channel

Delete Steep Slope

taxlots

--- piped stream segment

open stream channel

building footprints

steep slopes (25% or more)

DRAFT

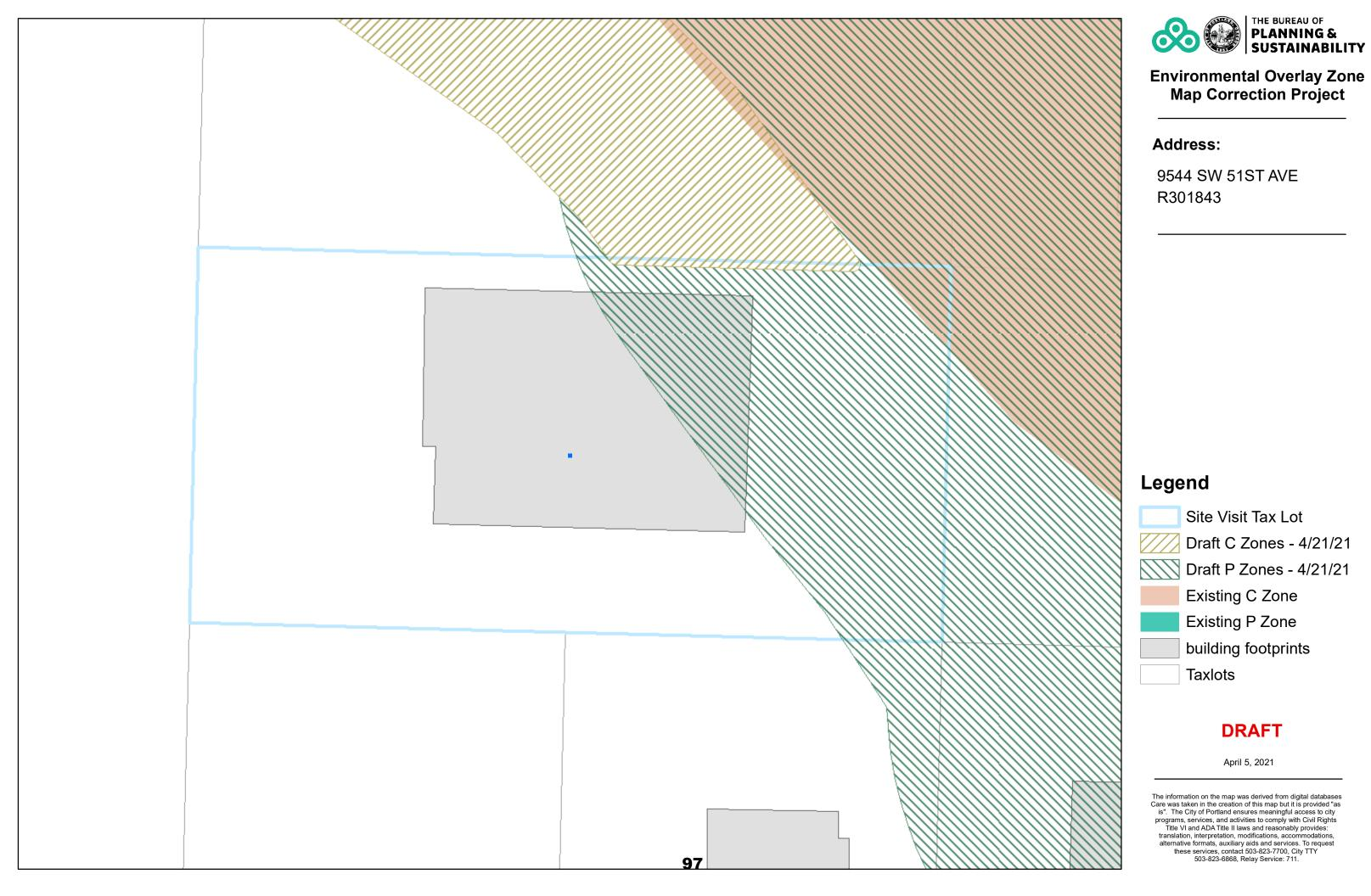
.

August 18, 2020

The information on the map was derived from digital databases Care was taken in the creation of this map but it is provided "as is". The City of Portland ensures meaningful access to city programs, services, and activities to comply with Civil Rights Title VI and ADA Title II laws and reasonably provides: translation, interpretation, modifications, accommodations, alternative formats, auxiliary aids and services. To request these services, contact 503-823-7700, City TTY 503-823-6868, Relay Service: 711.

20 40 Feet









Environmental Overlay Zone Map Correction Project

Natural Resources - Before 7810 SE 108th Ave

Explanation:

Legend

taxlots

---- piped stream segment

open stream channel

Wetlands

building footprints

steep slopes (25% or more)

forest

woodland

shrubland

herbaceous

DRAFT

July 29, 2020

The information on the map was derived from digital databases Care was taken in the creation of this map but it is provided "as is". The City of Portland ensures meaningful access to city programs, services, and activities to comply with Civil Rights Title VI and ADA Title II laws and reasonably provides: translation, interpretation, modifications, accommodations, alternative formats, auxiliary aids and services. To request these services, contact 503-823-7700, City TTY 503-823-6868, Relay Service: 711.







 $Innovation. \ Collaboration. \ Practical \ Solutions.$

City of Portland, Oregon

Environmental Overlay Zone Map Correction Project

Natural Resources - After 7810 SE 108th Ave

Explanation: Edit forest vegetation to exclude tree that is isolated.

Legend

taxlots

--- piped stream segment

open stream channel

Wetlands

building footprints

steep slopes (25% or more)

forest

woodland

shrubland

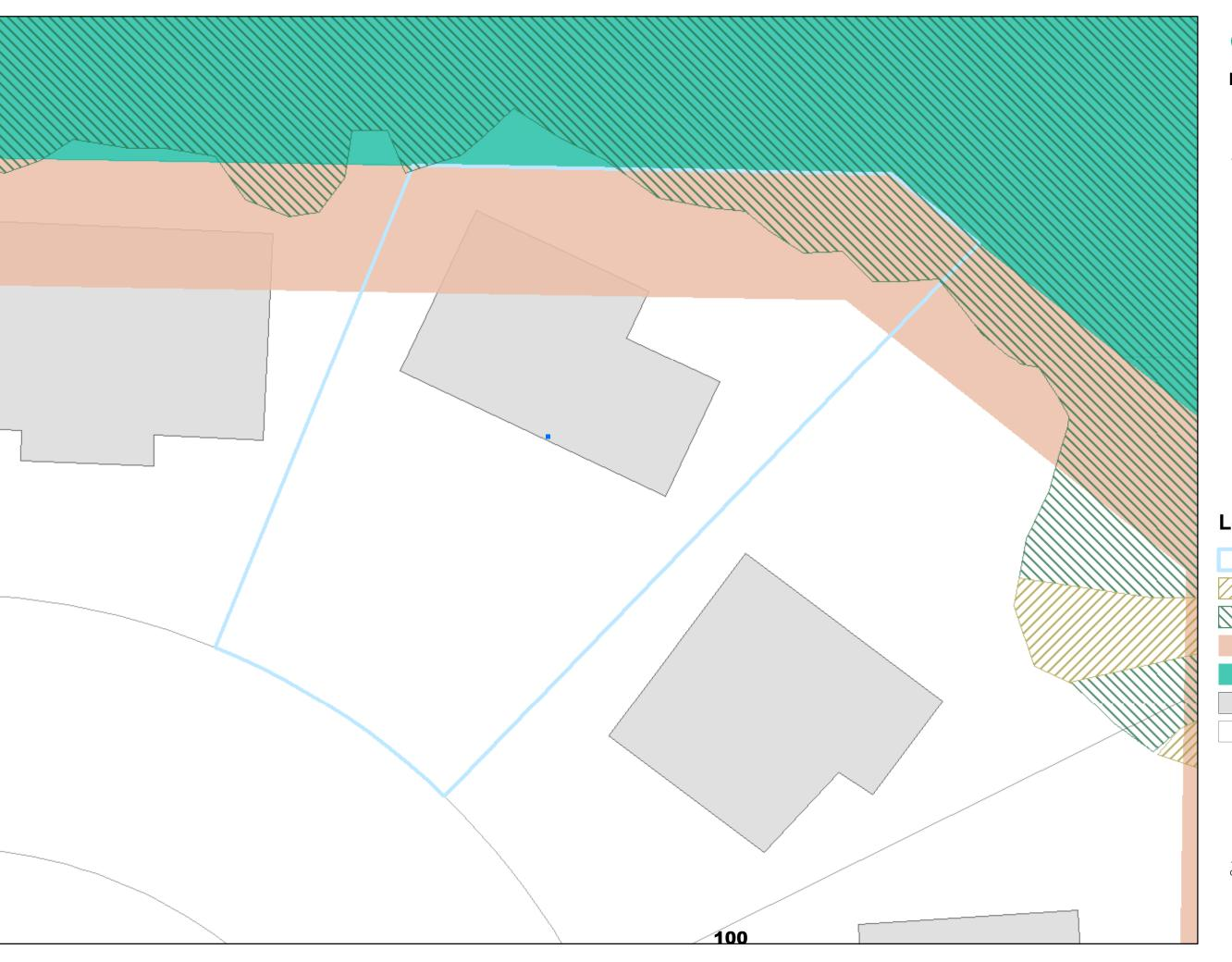
herbaceous

DRAFT

July 29, 2020

The information on the map was derived from digital databases Care was taken in the creation of this map but it is provided "as is". The City of Portland ensures meaningful access to city programs, services, and activities to comply with Civil Rights Title VI and ADA Title II laws and reasonably provides: translation, interpretation, modifications, accommodations, alternative formats, auxiliary aids and services. To request these services, contact 503-823-7700, City TTY 503-823-6868, Relay Service: 711.







Address:

7810 SE 108TH AVE R157002

Legend

Site Visit Tax Lot

Draft C Zones - 4/21/21

Draft P Zones - 4/21/21

Existing C Zone

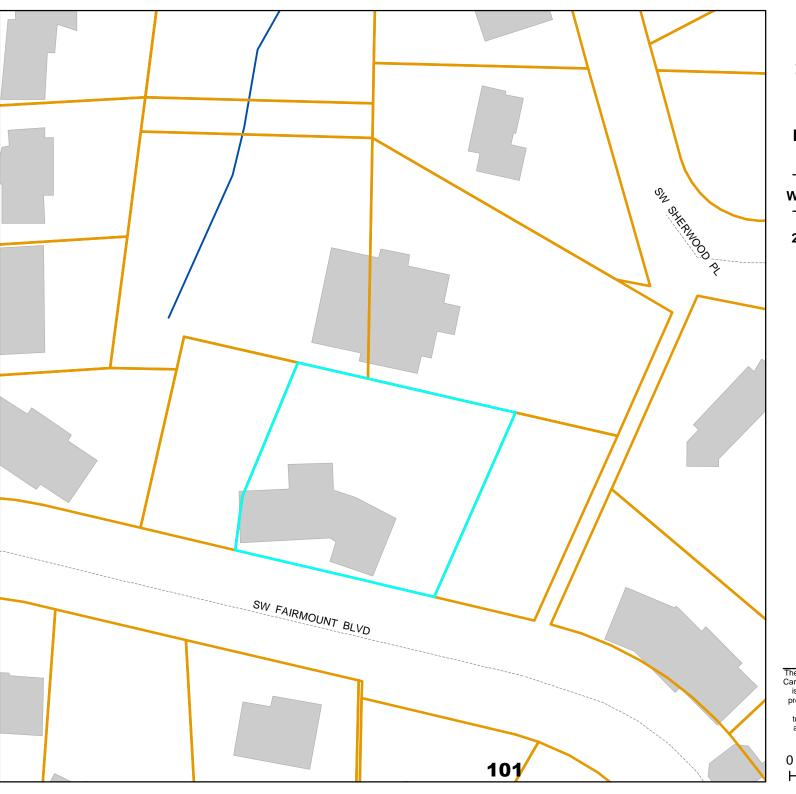
Existing P Zone

building footprints

Taxlots

DRAFT

April 5, 2021





Innovation. Collaboration. Practical Solutions.

City of Portland, Oregon

Environmental Overlay Zone Map Correction Project

Water Features

2840 SW FAIRMOUNT BLVD

Legend

taxlots

piped stream segment

open stream channel

Wetlands

1996 Flood Area

FEMA 100-year floodplain

building footprints

DRAFT

July 7, 2020

The information on the map was derived from digital databases Care was taken in the creation of this map but it is provided "as is". The City of Portland ensures meaningful access to city programs, services, and activities to comply with Civil Rights Title VI and ADA Title II laws and reasonably provides: translation, interpretation, modifications, accommodations, alternative formats, auxiliary aids and services. To request these services, contact 503-823-7700, City TTY 503-823-6868, Relay Service: 711.

37.5 75 Feet









Innovation. Collaboration. Practical Solutions.

City of Portland, Oregon

Environmental Overlay Zone Map Correction Project

Natural Resources - After 2840 SW Fairmount R239419

Explanation: Remap stream.
Headwater is located futher
to the north than was previously
depicted in NRI. New location
of headwater matches area where
field staff observed that the
channel started to become defined.

Legend

StreamEdit_2840SWFairmo
taxlots
 piped stream segment
open stream channel
Wetlands

building footprints



woodland



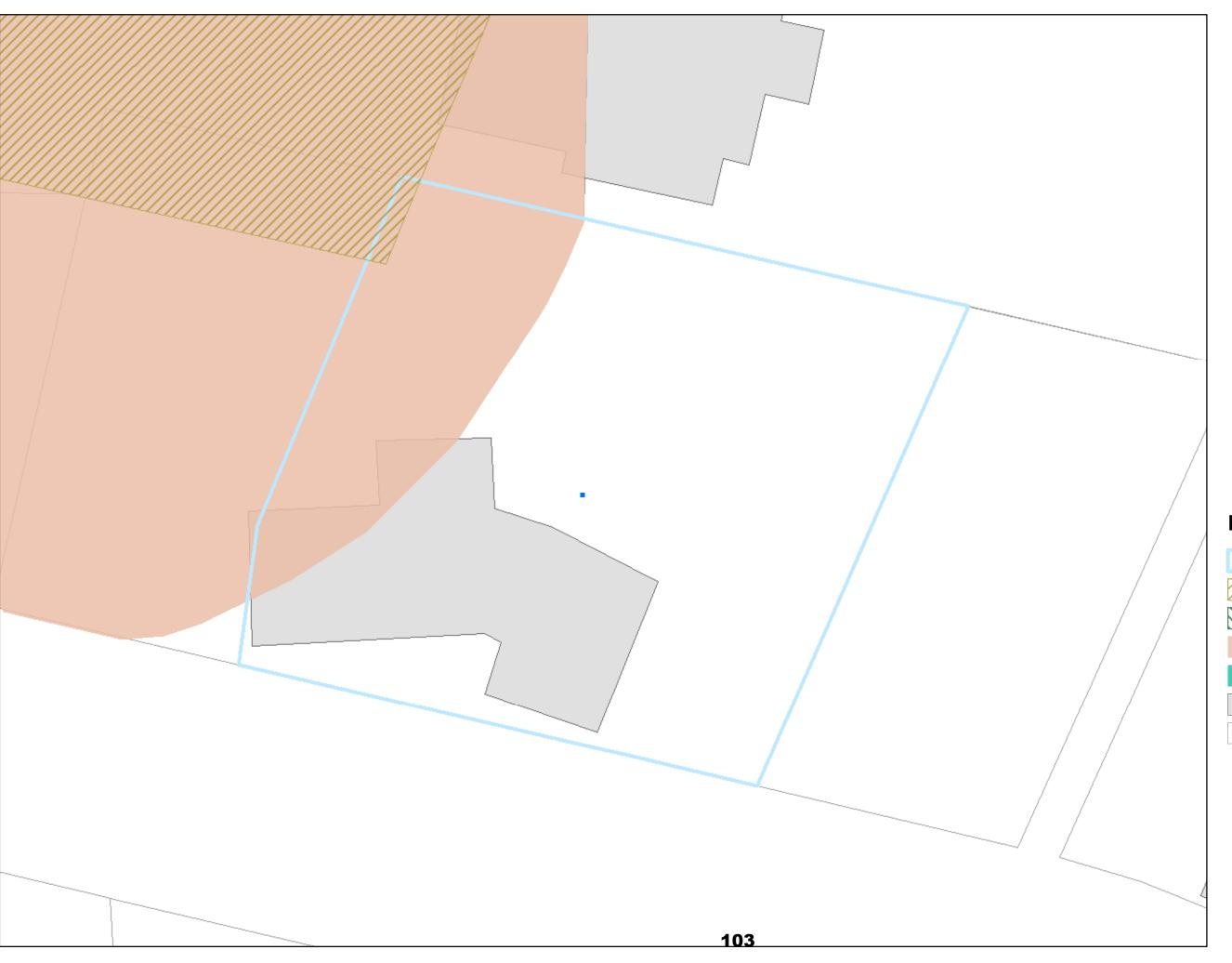
herbaceous

DRAFT

August 26, 2020

The information on the map was derived from digital databases Care was taken in the creation of this map but it is provided "as is". The City of Portland ensures meaningful access to city programs, services, and activities to comply with Civil Rights Title VI and ADA Title II laws and reasonably provides: translation, interpretation, modifications, accommodations, alternative formats, auxiliary aids and services. To request these services, contact 503-823-7700, City TTY 503-823-6868, Relay Service: 711.

40 80 Feet





Address:

2840 SW FAIRMOUNT BLVD R239419

Legend

Site Visit Tax Lot

Draft C Zones - 4/21/21

Draft P Zones - 4/21/21

Existing C Zone


Existing P Zone

building footprints

Taxlots

DRAFT

April 5, 2021





Environmental Overlay Zone Map Correction Project

Vegetation and Slope

765 SW MENEFEE LN

Legend

taxlots

steep slopes (25% or more)

forest

woodland

shrubland

herbaceous

DRAFT

July 23, 2020

The information on the map was derived from digital databases Care was taken in the creation of this map but it is provided "as is". The City of Portland ensures meaningful access to city programs, services, and activities to comply with Civil Rights Title VI and ADA Title II laws and reasonably provides: translation, interpretation, modifications, accommodations, alternative formats, auxiliary aids and services. To request these services, contact 503-823-7700, City TTY 503-823-6868, Relay Service: 711.









Innovation. Collaboration. Practical Solutions.

City of Portland, Oregon

Environmental Overlay Zone Map Correction Project

Natural Resources - After 765 SW Menafee Ln R285219

Explanation: Remap forest veg to exclude area where maples were removed in recent years.

Legend

taxlots
---- piped stream segment

— open stream channel

Wetlands

building footprints

forest

woodland

shrubland

herbaceous

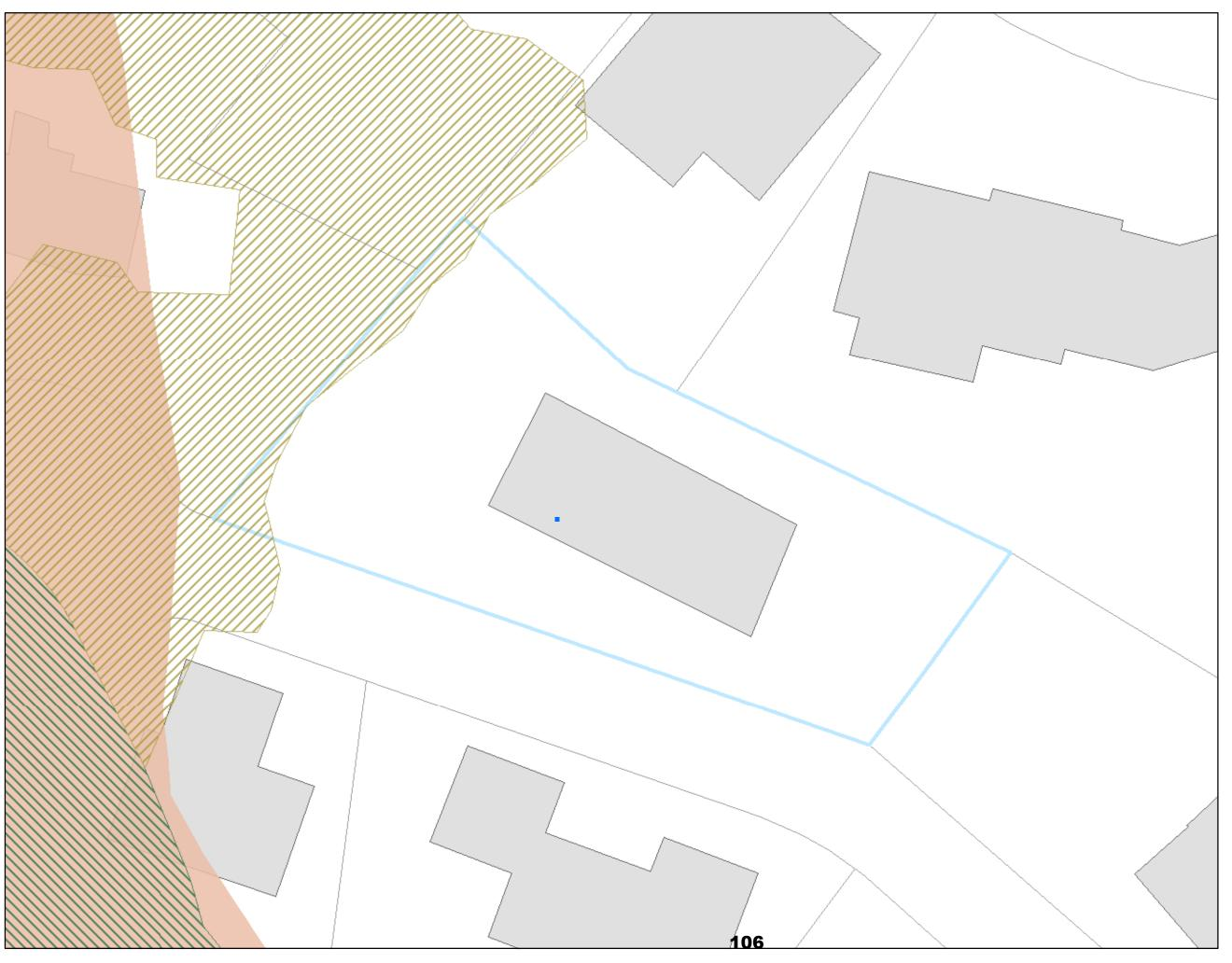
DRAFT

August 20, 2020

The information on the map was derived from digital databases Care was taken in the creation of this map but it is provided "as is". The City of Portland ensures meaningful access to city programs, services, and activities to comply with Civil Rights Title VI and ADA Title II laws and reasonably provides: translation, interpretation, modifications, accommodations, alternative formats, auxiliary aids and services. To request these services, contact 503-823-7700, City TTY 503-823-6868, Relay Service: 711.

20 40 Feet







Address:

765 SW MENEFEE LN R285219

Legend

Site Visit Tax Lot

Draft C Zones - 4/21/21

Draft P Zones - 4/21/21

Existing C Zone

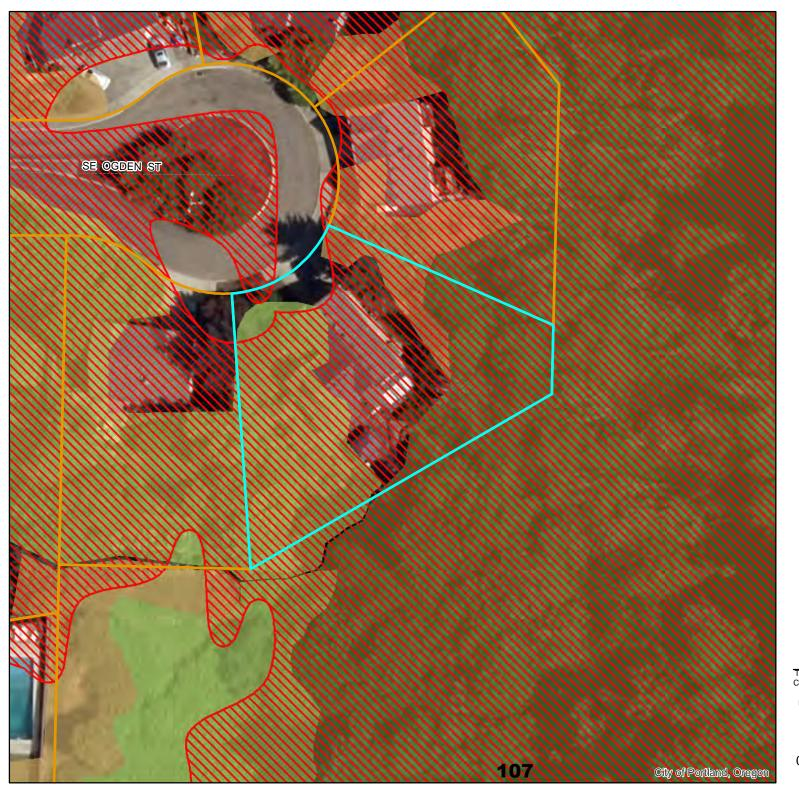
Existing P Zone

building footprints

Taxlots

DRAFT

April 5, 2021





Environmental Overlay Zone Map Correction Project

Vegetation and Slope

11328 SE Ogden St

Legend

taxlots

steep slopes (25% or more)

forest

woodland

shrubland

herbaceous

DRAFT

August 7, 2020

The information on the map was derived from digital databases Care was taken in the creation of this map but it is provided "as is". The City of Portland ensures meaningful access to city programs, services, and activities to comply with Civil Rights Title VI and ADA Title II laws and reasonably provides: translation, interpretation, modifications, accommodations, alternative formats, auxiliary aids and services. To request these services, contact 503-823-7700, City TTY 503-823-6868, Relay Service: 711.









Innovation. Collaboration. Practical Solutions.

City of Portland, Oregon

Environmental Overlay Zone Map Correction Project


Natural Resources - After 11328 SE Ogden St R227805

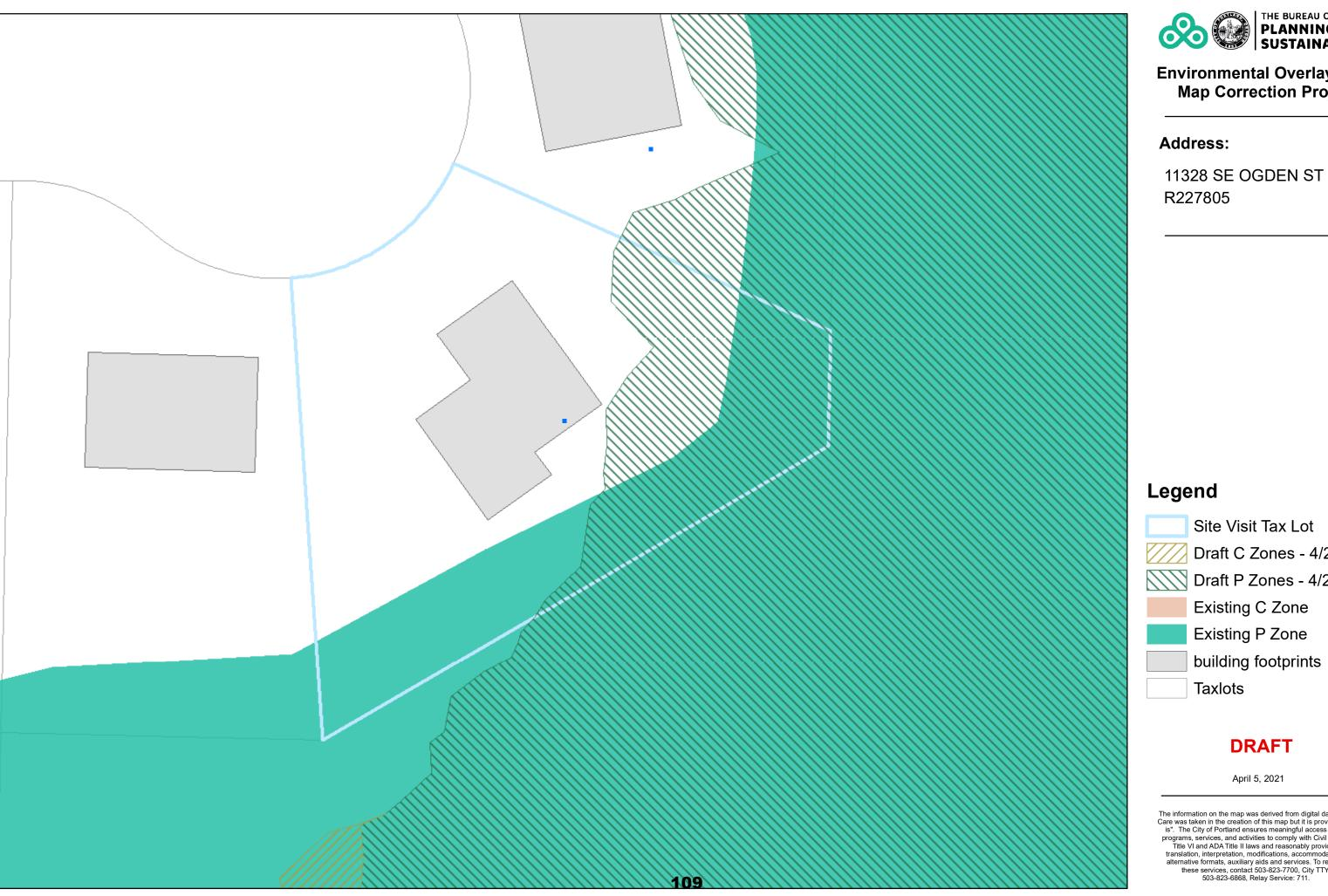
Explanation: Much of the patch that was mapped as woodland is a mix of shrubs and low canopy ornamental landscape trees. Delete entire patch from NRI.

Legend

taxlots
---- piped stream segment
---- open stream channel
Wetlands
building footprints
forest
woodland
shrubland
herbaceous
DRAFT

August 20, 2020

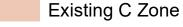


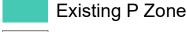


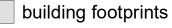
THE BUREAU OF PLANNING & SUSTAINABILITY

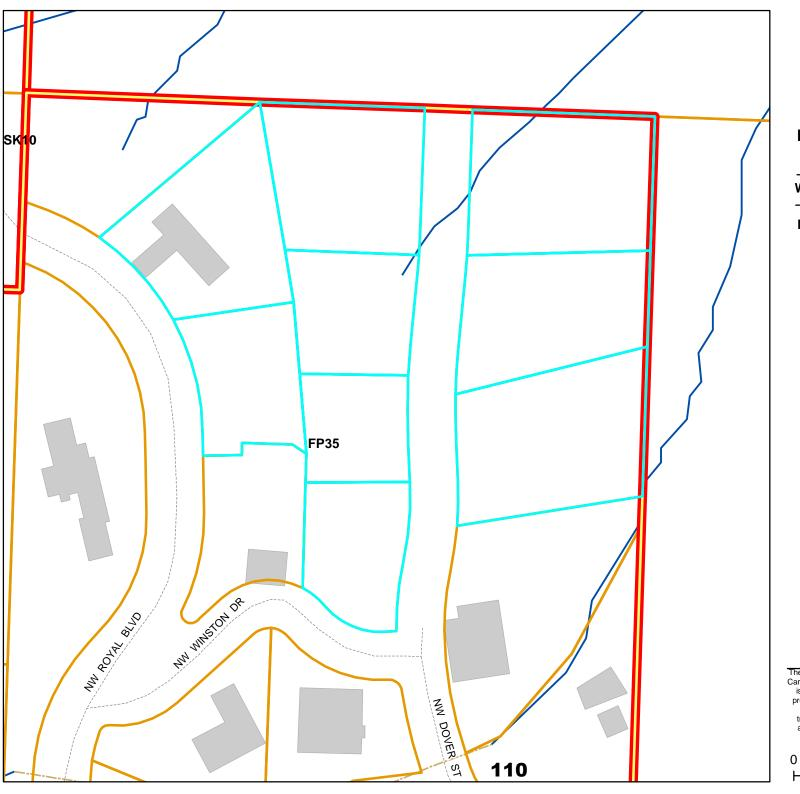
Environmental Overlay Zone Map Correction Project

Site Visit Tax Lot
Draft C Zones - 4/21/2
Draft P Zones - 4/21/2
Existing C Zono











Environmental Overlay Zone Map Correction Project

Water Features

NW Winston and Royal

Legend

taxlots

--- piped stream segment

open stream channel

Wetlands

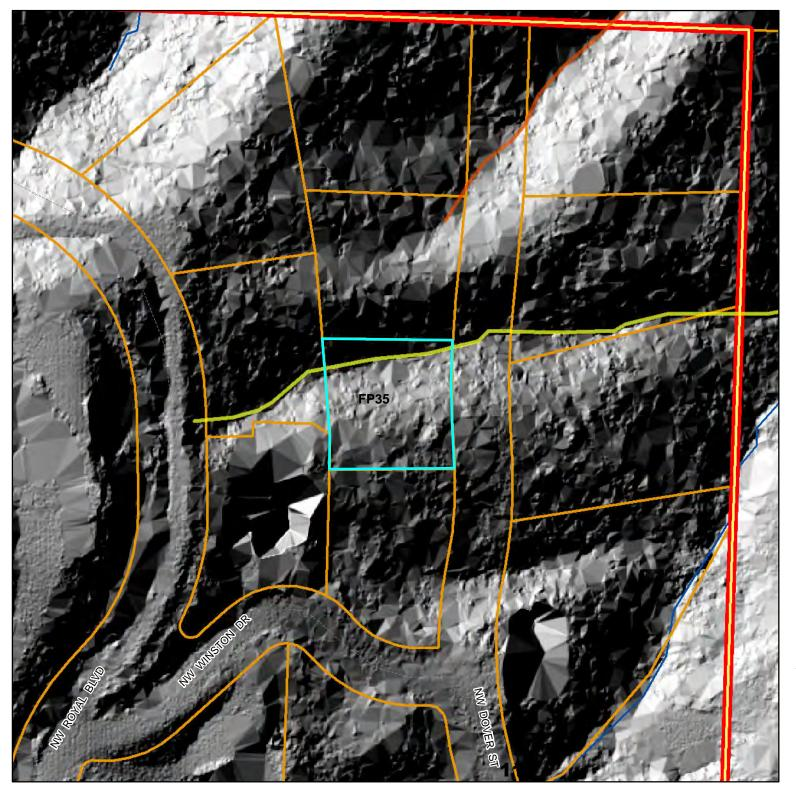
building footprints

DRAFT

July 29, 2020

The information on the map was derived from digital databases Care was taken in the creation of this map but it is provided "as is". The City of Portland ensures meaningful access to city programs, services, and activities to comply with Civil Rights Title VI and ADA Title II laws and reasonably provides: translation, interpretation, modifications, accommodations, alternative formats, auxiliary aids and services. To request these services, contact 503-823-7700, City TTY 503-823-6868, Relay Service: 711.

65 130 Feet







Innovation. Collaboration. Practical Solutions.

City of Portland, Oregon

Environmental Overlay Zone Map Correction Project

Natural Resources - After 10500 SW 25th Ave R154198

Explanation: Clear and obvious stream channel running through middle of site. No water was found in channel. Location of stream matches ravine in middle of site that is obvioius in lidar hillshade data.

Stream that was featured in NE corner of site does not exist. Explored the ravine, the location of which was obvious, but no channel could be found there.

Legend

StreamAdd_NWRoyal

StreamDelete_NWRoyal

taxlots

piped stream segment

open stream channel

Wetlands

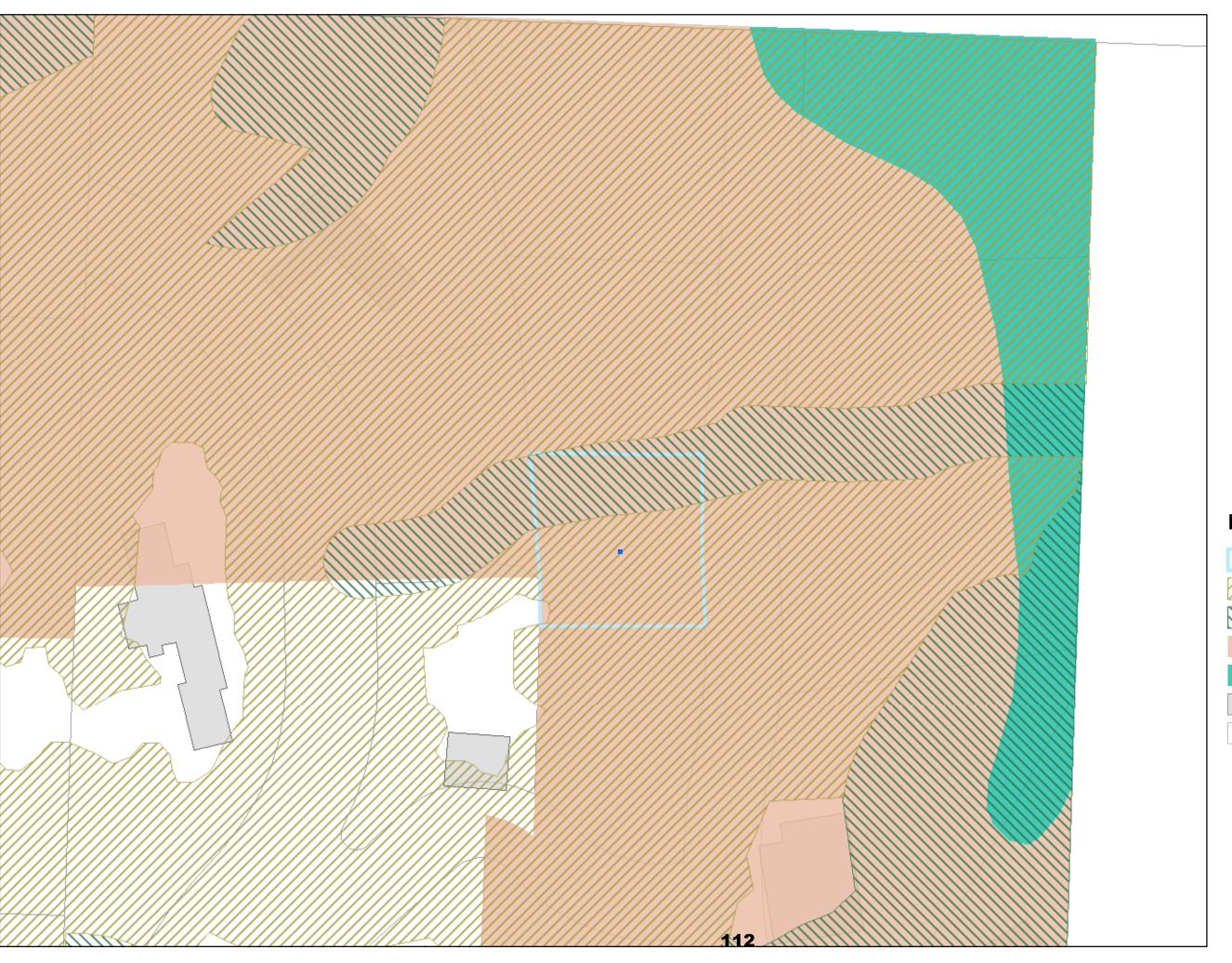
DRAFT

August 24, 2020

The information on the map was derived from digital databases Care was taken in the creation of this map but it is provided "as is". The City of Portland ensures meaningful access to city programs, services, and activities to comply with Civil Rights Title VI and ADA Title II laws and reasonably provides: translation, interpretation, modifications, accommodations, alternative formats, auxiliary aids and services. To request these services, contact 503-823-7700, City TTY 503-823-6868, Relay Service: 711.

55 110 Feet







Address:

NW Dover and NW Winston R263072

Legend

Site Visit Tax Lot
Draft C Zones - 4/21/21
Draft P Zones - 4/21/21
Existing C Zone
Existing P Zone
building footprints
Taxlots

DRAFT

April 5, 2021





Environmental Overlay Zone Map Correction Project

Natural Resources - Before 12130 SW 34th Ave

Explanation:

Legend

taxlots

---- piped stream segment

open stream channel

Wetlands

building footprints

forest

woodland

shrubland

herbaceous

DRAFT

August 11, 2020

The information on the map was derived from digital databases Care was taken in the creation of this map but it is provided "as is". The City of Portland ensures meaningful access to city programs, services, and activities to comply with Civil Rights Title VI and ADA Title II laws and reasonably provides: translation, interpretation, modifications, accommodations, alternative formats, auxiliary aids and services. To request these services, contact 503-823-7700, City TTY 503-823-6868, Relay Service: 711.

30 60 Feet









Innovation. Collaboration. Practical Solutions.

City of Portland, Oregon

Environmental Overlay Zone Map Correction Project

Natural Resources - After 12130 SW 34th Ave

Explanation: Delete stream from inventory and adjust forest mapping to exclude isolated and ornamental trees.

Legend

Delete Stream

taxlots

--- piped stream segment

open stream channel

Wetlands

building footprints

forest

woodland

shrubland

herbaceous

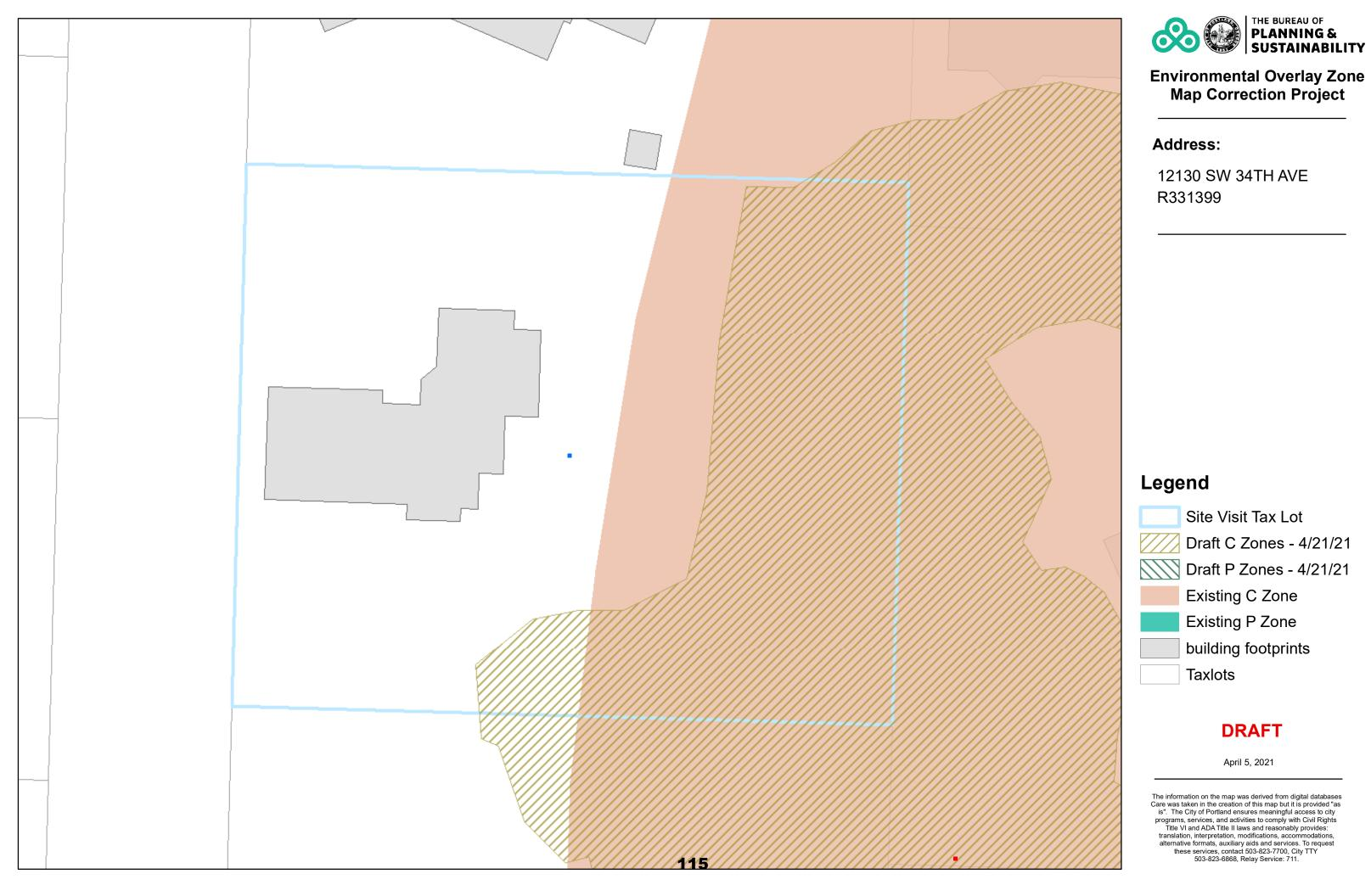
DRAFT

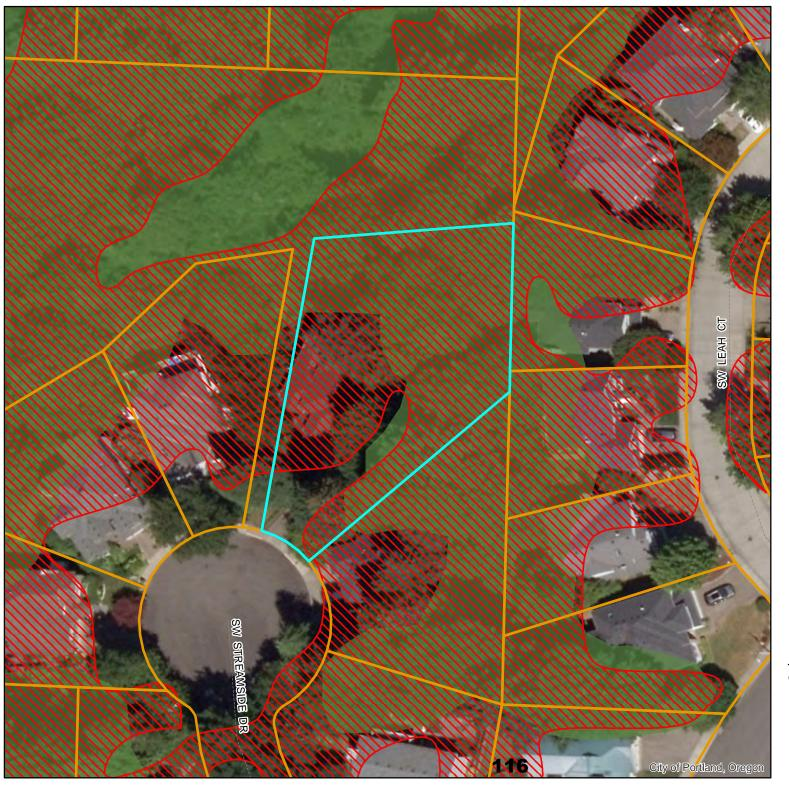
August 11, 2020

The information on the map was derived from digital databases Care was taken in the creation of this map but it is provided "as is". The City of Portland ensures meaningful access to city programs, services, and activities to comply with Civil Rights Title VI and ADA Title II laws and reasonably provides: translation, interpretation, modifications, accommodations, alternative formats, auxiliary aids and services. To request these services, contact 503-823-7700, City TTY 503-823-6868, Relay Service: 711.

30 60 Feet









Environmental Overlay Zone Map Correction Project

Vegetation and Slope

2725 SW Streamside Dr

Legend

taxlots

steep slopes (25% or more)

forest

woodland

shrubland

herbaceous

DRAFT

June 17, 2020

The information on the map was derived from digital databases Care was taken in the creation of this map but it is provided "as is". The City of Portland ensures meaningful access to city programs, services, and activities to comply with Civil Rights Title VI and ADA Title II laws and reasonably provides: translation, interpretation, modifications, accommodations, alternative formats, auxiliary aids and services. To request these services, contact 50.3-823-7700, City TTY 503-823-6868, Relay Service: 711.

30 60 Feet









Innovation. Collaboration. Practical Solutions.

City of Portland, Oregon

Environmental Overlay Zone Map Correction Project

Natural Resources - After 2725 SW Streamside Dr (R277678)

Explanation: Adjust vegetation mapping to align with the high structure tree canopy

Legend

site

taxlots

piped stream segment

open stream channel

forest

woodland

shrubland

herbaceous

DRAFT

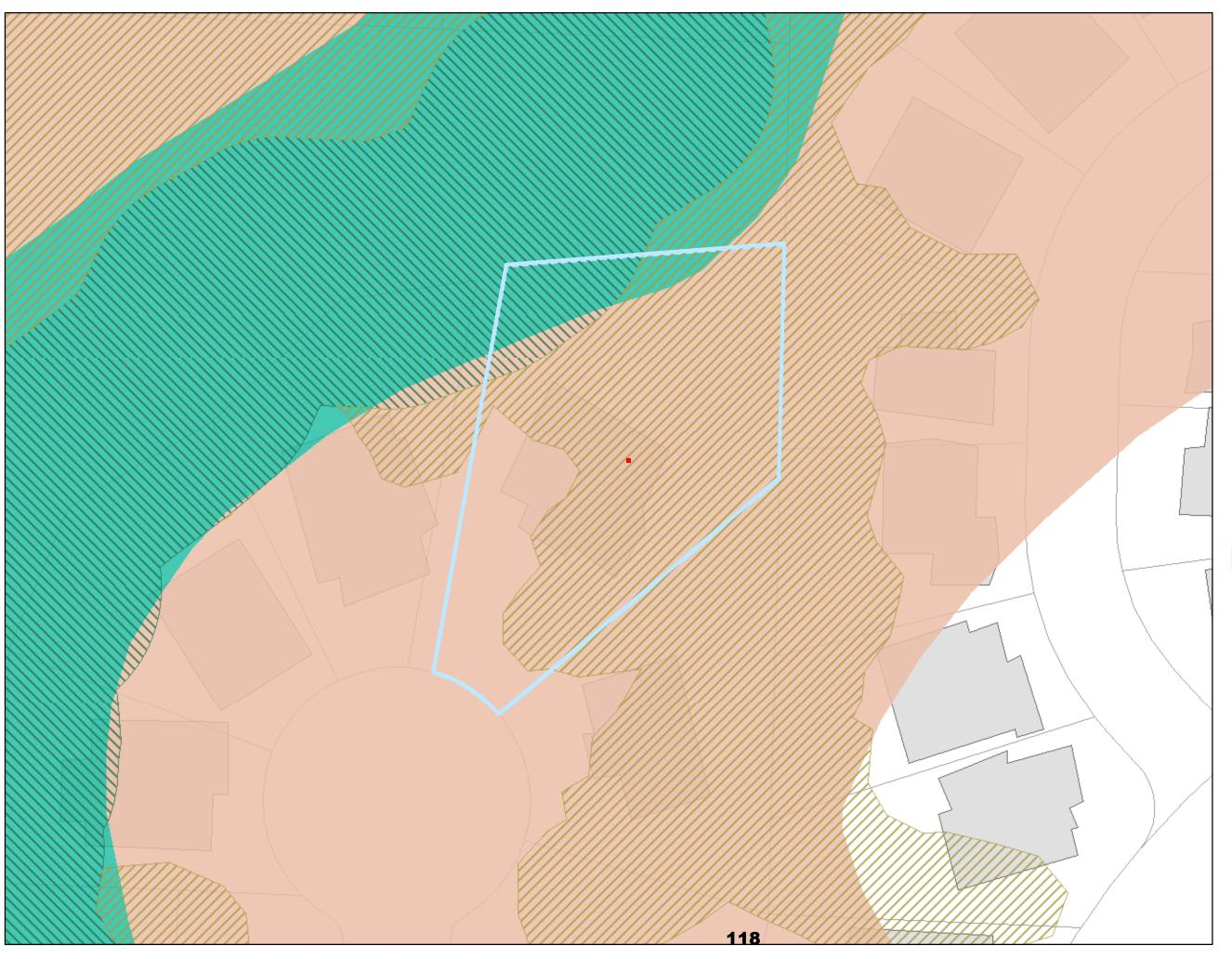
August 7, 2020

The information on the map was derived from digital databases Care was taken in the creation of this map but it is provided "as is". The City of Portland ensures meaningful access to city programs, services, and activities to comply with Civil Rights Title VI and ADA Title II laws and reasonably provides: translation, interpretation, modifications, accommodations, alternative formats, auxiliary aids and services. To request these services, contact 503-823-7700, City TTY 503-823-6868, Relay Service: 711.

62.5

125 Feet







Address:

2725 SW Streamside Dr R277678

Legend

- Site Visit Tax Lot

 Draft C Zones 4/21/21

 Draft P Zones 4/21/21
- Existing C Zone
- Existing P Zone
- building footprints



DRAFT

April 5, 2021





Environmental Overlay Zone Map Correction Project

Vegetation and Slope

1021 SW STEPHENSON CT

Legend

taxlots

steep slopes (25% or more)

forest

woodland

shrubland

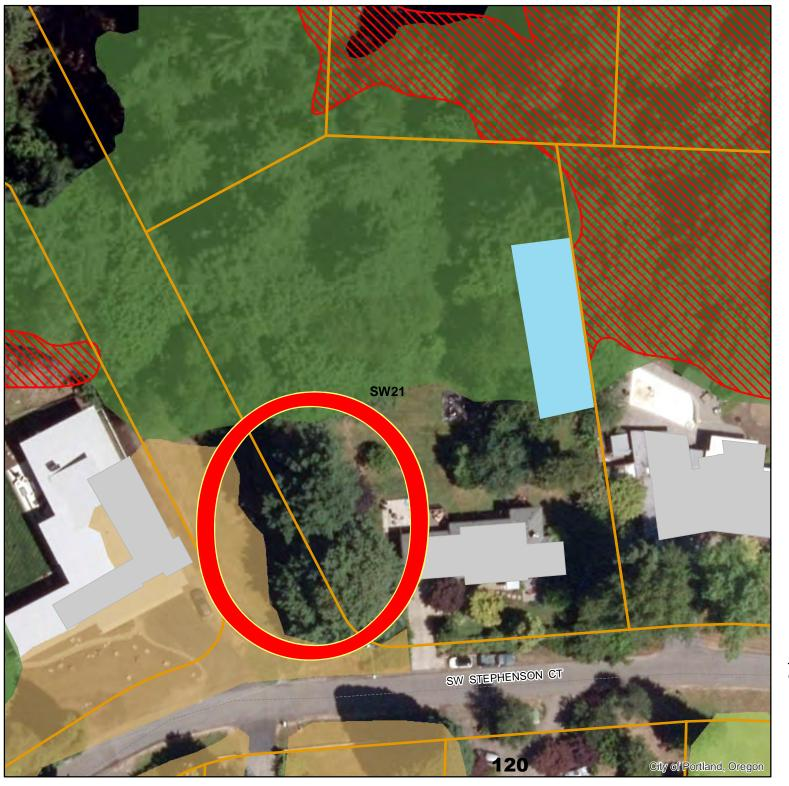
herbaceous

DRAFT

July 23, 2020

The information on the map was derived from digital databases Care was taken in the creation of this map but it is provided "as is". The City of Portland ensures meaningful access to city programs, services, and activities to comply with Civil Rights Title VI and ADA Title II laws and reasonably provides: translation, interpretation, modifications, accommodations, alternative formats, auxiliary aids and services. To request these services, contact 503-823-7700, City TTY 503-823-6868, Relay Service: 711.









Innovation. Collaboration. Practical Solutions.

City of Portland, Oregon

Environmental Overlay Zone Map Correction Project

Natural Resources - After 1021 SW Stephenson Ct R172302

Explanation: Exclude single line of trees from forest patch. Remove erroneously mapped steep slope.

Legend

SlopeEdit_SWStephenson

taxlots

piped stream segment

open stream channel

Wetlands

building footprints

steep slopes (25% or more)

forest

woodland

shrubland

herbaceous

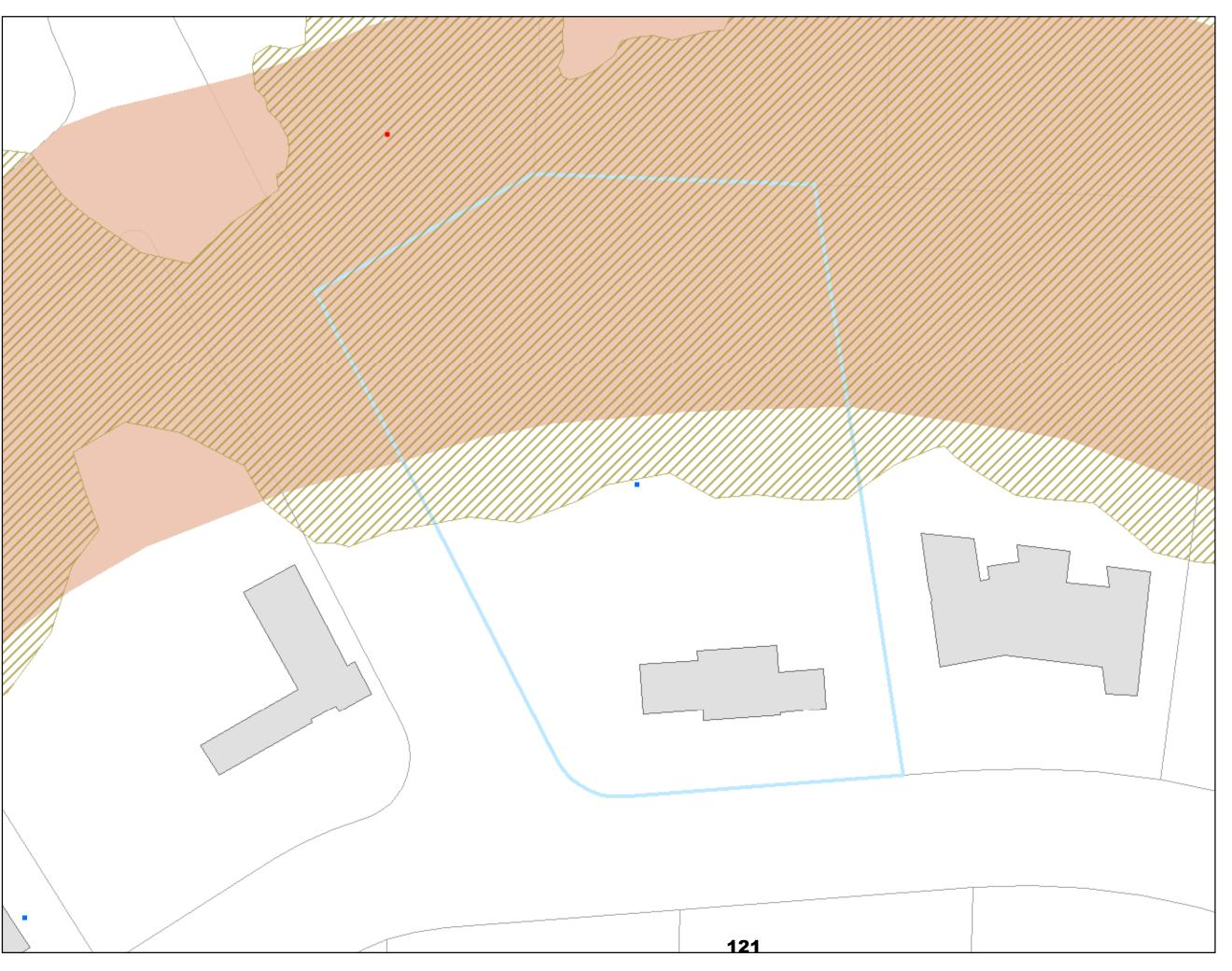
DRAFT

August 20, 2020

The information on the map was derived from digital databases Care was taken in the creation of this map but it is provided "as is". The City of Portland ensures meaningful access to city programs, services, and activities to comply with Civil Rights Title VI and ADA Title II laws and reasonably provides: translation, interpretation, modifications, accommodations, alternative formats, auxiliary aids and services. To request these services, contact 503-823-7700, City TTY 503-823-6868, Relay Service: 711.

30 60 Feet







Address:

1021 SW STEPHENSON CT R172302

Legend

- Site Visit Tax Lot

 Draft C Zones 4/21/21

 Draft P Zones 4/21/21

 Existing C Zone

 Existing P Zone

 building footprints
 - DRAFT

Taxlots

April 5, 2021





Environmental Overlay Zone Map Correction Project

Vegetation and Slope

2451 SW Bertha Blvd

Legend

taxlots

taxioto

steep slopes (25% or more)

forest

woodland

shrubland

herbaceous

DRAFT

August 23, 2020

The information on the map was derived from digital databases Care was taken in the creation of this map but it is provided "as is". The City of Portland ensures meaningful access to city programs, services, and activities to comply with Civil Rights Title VI and ADA Title II laws and reasonably provides: translation, interpretation, modifications, accommodations, alternative formats, auxiliary aids and services. To request these services, contact 503-823-7700, City TTY 503-823-6868, Relay Service: 711.









Innovation. Collaboration. Practical Solutions.

City of Portland, Oregon

Environmental Overlay Zone Map Correction Project

Natural Resources - After 2451 SW Bertha Blvd R115852

Explanation: Remap forest vegetation. Forest only has small overlap with house.

Legend

taxlots

---- piped stream segment

open stream channel

Wetlands

building footprints

forest

woodland

shrubland

herbaceous

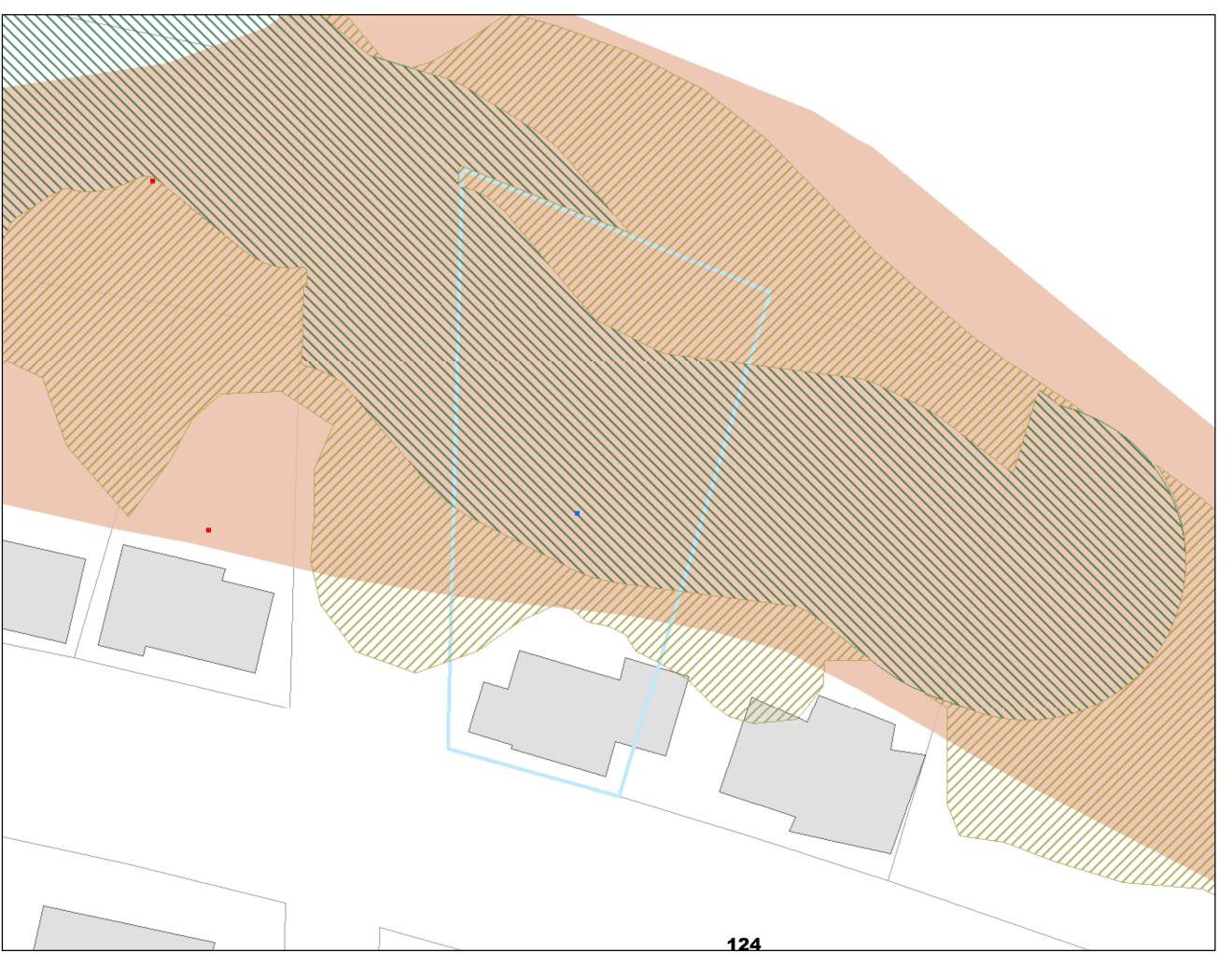
DRAFT

August 26, 2020

The information on the map was derived from digital databases Care was taken in the creation of this map but it is provided "as is". The City of Portland ensures meaningful access to city programs, services, and activities to comply with Civil Rights Title VI and ADA Title II laws and reasonably provides: translation, interpretation, modifications, accommodations, alternative formats, auxiliary aids and services. To request these services, contact 503-823-7700, City TTY 503-823-6868, Relay Service: 711.

20 40 Feet







Address:

2451 SW BERTHA BLVD R115852

Legend

Site Visit Tax Lot
Draft C Zones - 4/21/21
Draft P Zones - 4/21/21
Existing C Zone
Existing P Zone
building footprints
Taxlots

DRAFT

April 5, 2021





Environmental Overlay Zone Map Correction Project

Natural Resources - Before 10905 SE Mt Scott Blvd

Explanation:

Legend

taxlots

steep slopes (25% or more)

forest

woodland

shrubland

herbaceous

---- piped stream segment

open stream channel

Wetlands

building footprints

DRAFT

July 28, 2020

The information on the map was derived from digital databases Care was taken in the creation of this map but it is provided "as is". The City of Portland ensures meaningful access to city programs, services, and activities to comply with Civil Rights Title VI and ADA Title II laws and reasonably provides: translation, interpretation, modifications, accommodations, alternative formats, auxiliary aids and services. To request these services, contact 503-823-7700, City TTY 503-823-6868, Relay Service: 711.







Environmental Overlay Zone Map Correction Project

Natural Resources - After 10905 SE Mt Scott Blvd

Explanation: Remove steep slope designation from areas that are not steep.

Legend

SlopeEdit_10905MtScottBlvd
taxlots

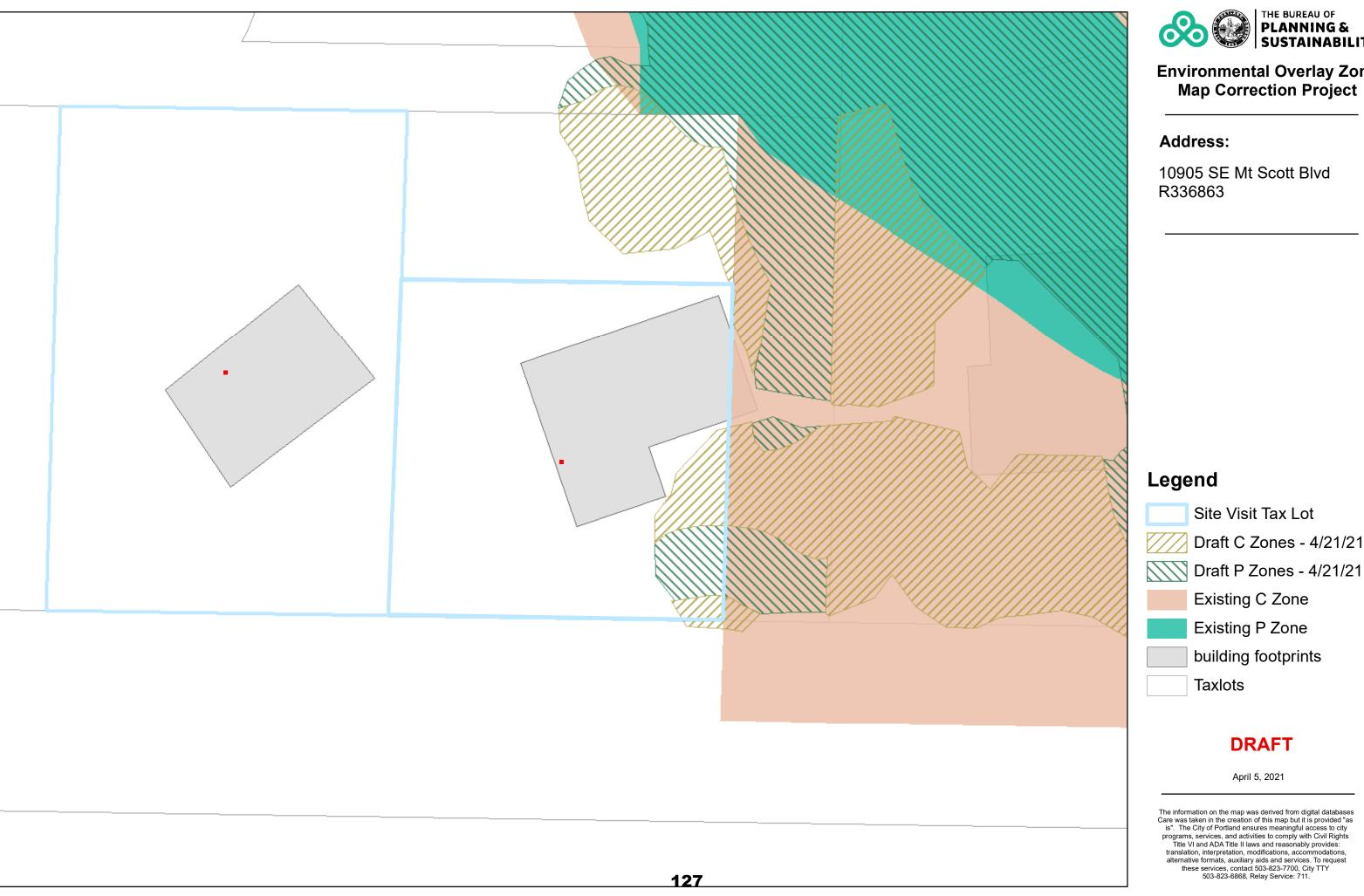
steep slopes (25% or more)
forest
woodland
shrubland
herbaceous
-----piped stream segment
open stream channel
Wetlands
building footprints

DRAFT

July 28, 2020

The information on the map was derived from digital databases Care was taken in the creation of this map but it is provided "as is". The City of Portland ensures meaningful access to city programs, services, and activities to comply with Civil Rights Title VI and ADA Title II laws and reasonably provides: translation, interpretation, modifications, accommodations, alternative formats, auxiliary aids and services. To request these services, contact 503-823-7700, City TTY 503-823-6868, Relay Service: 711.







10905 SE Mt Scott Blvd

- Site Visit Tax Lot
 - Draft C Zones 4/21/21

- Existing P Zone
- building footprints







Environmental Overlay Zone Map Correction Project

Old Vegetation Mapping

5435 SW Coronado St

Legend

taxlots

forest

woodland

shrubland

herbaceous

DRAFT

June 17, 2020

The information on the map was derived from digital databases Care was taken in the creation of this map but it is provided "as is". The City of Portland ensures meaningful access to city programs, services, and activities to comply with Civil Rights Title VI and ADA Title II laws and reasonably provides: translation, interpretation, modifications, accommodations, alternative formats, auxiliary aids and services. To request these services, contact 503-823-7700, City TTY 503-823-6868, Relay Service: 711.







Innovation. Collaboration. Practical Solutions.

City of Portland, Oregon

Environmental Overlay Zone Map Correction Project

Vegetation Edits

5435 SW Coronado St

Legend

taxlots

forest

woodland

shrubland

herbaceous

DRAFT

June 17, 2020

The information on the map was derived from digital databases Care was taken in the creation of this map but it is provided "as is". The City of Portland ensures meaningful access to city programs, services, and activities to comply with Civil Rights Title VI and ADA Title II laws and reasonably provides: translation, interpretation, modifications, accommodations, alternative formats, auxiliary aids and services. To request these services, contact 503-823-7700, City TTY 503-823-6868, Relay Service: 711.

50 Feet

25



