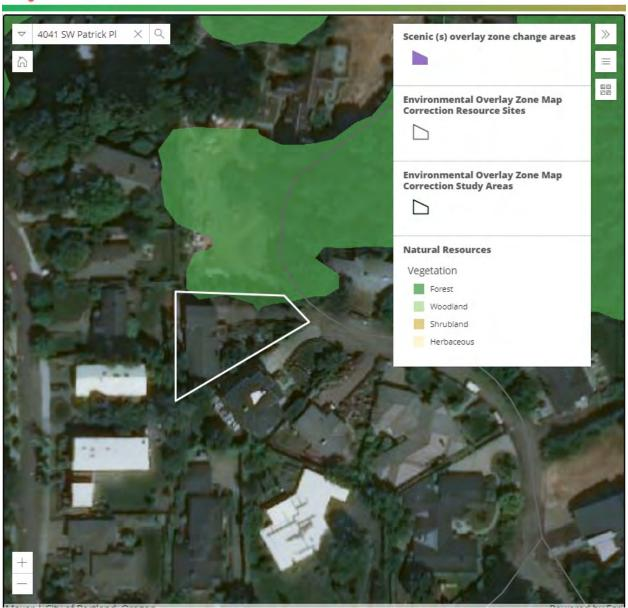
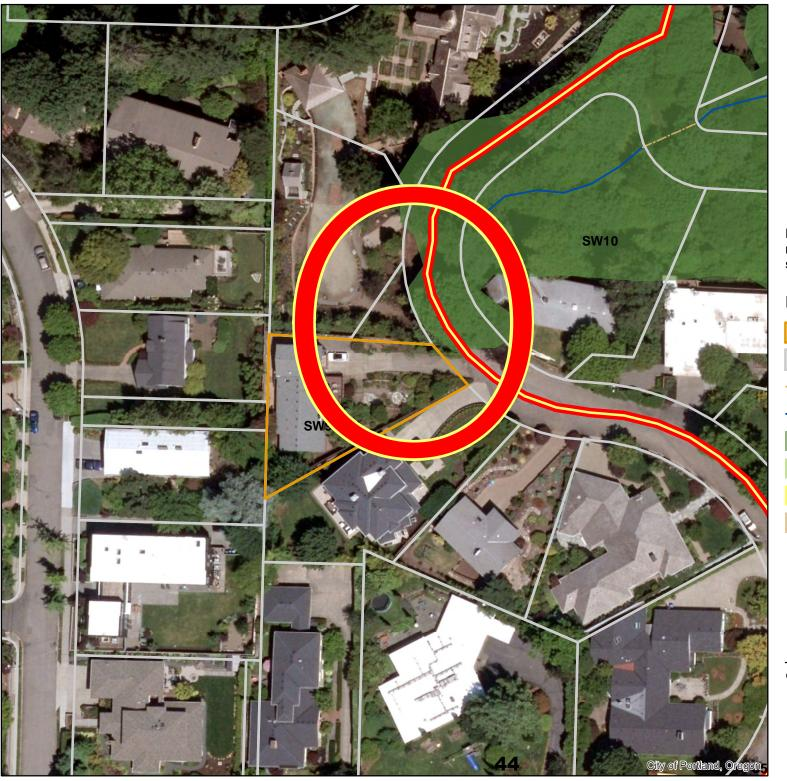
### Мар Арр









Innovation. Collaboration. Practical Solutions.

City of Portland, Oregon

#### **Environmental Overlay Zone Map Correction Project**

**Natural Resources - After** 4041 SW Patrick PI (R178159)

**Explanation: Adjusted the vegetation** mapping to align with the high structure tree canopy

#### Legend

site

taxlots

piped stream segment

open stream channel

forest

woodland

shrubland

herbaceous

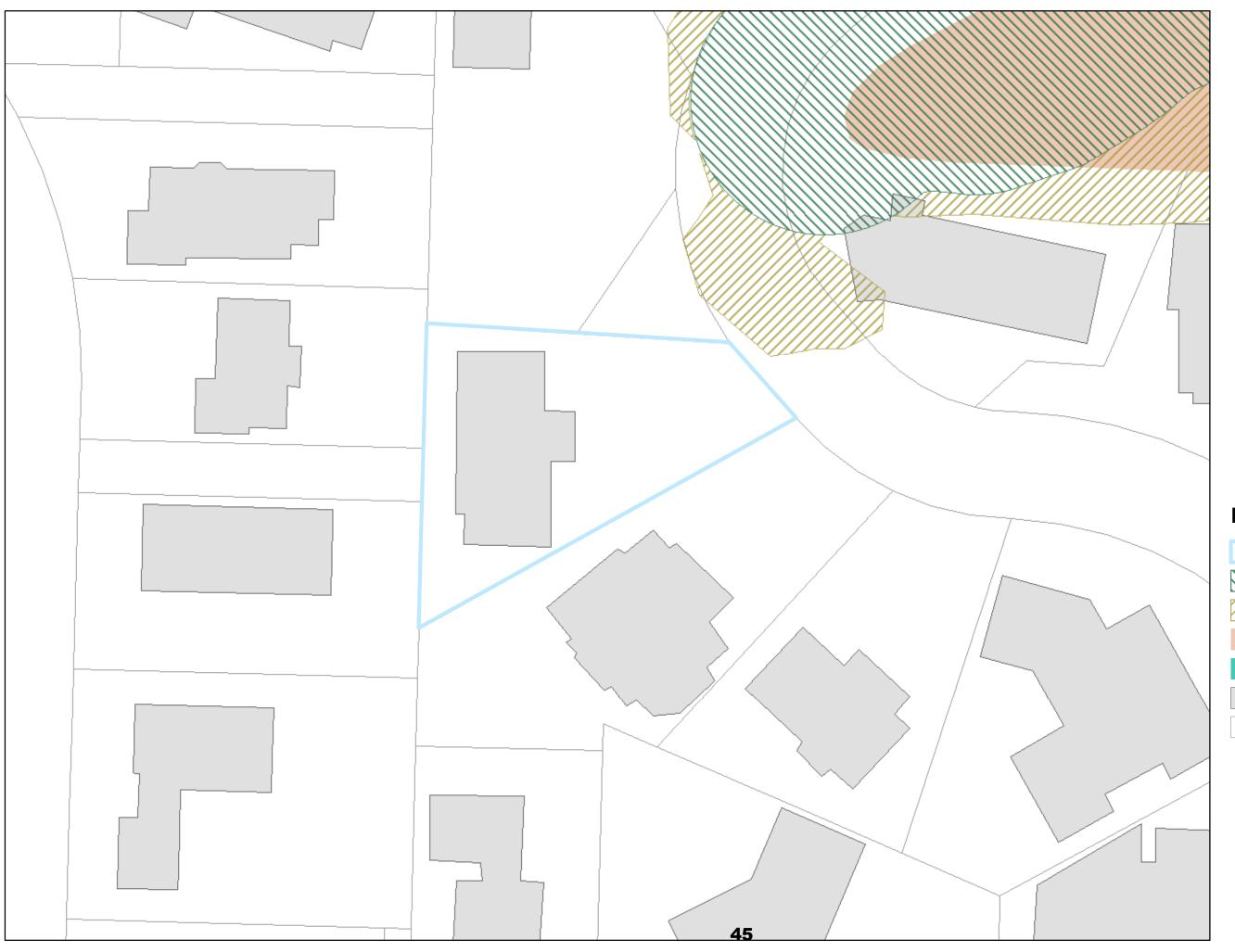
### **DRAFT**

August 25, 2020

The information on the map was derived from digital databases Care was taken in the creation of this map but it is provided "as is". The City of Portland ensures meaningful access to city programs, services, and activities to comply with Civil Rights Title VI and ADA Title II laws and reasonably provides: translation, interpretation, modifications, accommodations, alternative formats, auxiliary aids and services. To request these services, contact 503-823-7700, City TTY 503-823-6868, Relay Service: 711.

45

90 Feet





### Address:

4041 SW Patrick PI R178159

### Legend

Site Visit Tax Lot

Draft P Zone - 4/16/2021

Draft C Zone - 4/16/2021

Existing C Zone

Existing P Zone

building footprints

Taxlots

### **DRAFT**

April 5, 2021





## **Environmental Overlay Zone Map Correction Project**

Natural Resources - Before 6012 SW Kruse Ridge Dr

**Explanation:** 

### Legend

taxlots

---- piped stream segment

open stream channel

Wetlands

building footprints

forest

woodland

shrubland

herbaceous

**DRAFT** 

August 19, 2020

The information on the map was derived from digital databases Care was taken in the creation of this map but it is provided "as is". The City of Portland ensures meaningful access to city programs, services, and activities to comply with Civil Rights Title VI and ADA Title II laws and reasonably provides: translation, interpretation, modifications, accommodations, alternative formats, auxiliary aids and services. To request these services, contact 503-823-7700, City TTY 503-823-6868, Relay Service: 711.

65 130 Feet







## Environmental Overlay Zone Map Correction Project

Natural Resources - After 6012 SW Kruse Ridge Dr

Explanation: Remove portions of stream where no bed/bank or flowing water was seen. Western segments of stream had flowing water.

### Legend

StreamEdit\_SWKruseRidgeI

taxlots

-- piped stream segment

open stream channel

Wetlands

building footprints

forest

woodland

shrubland

herbaceous

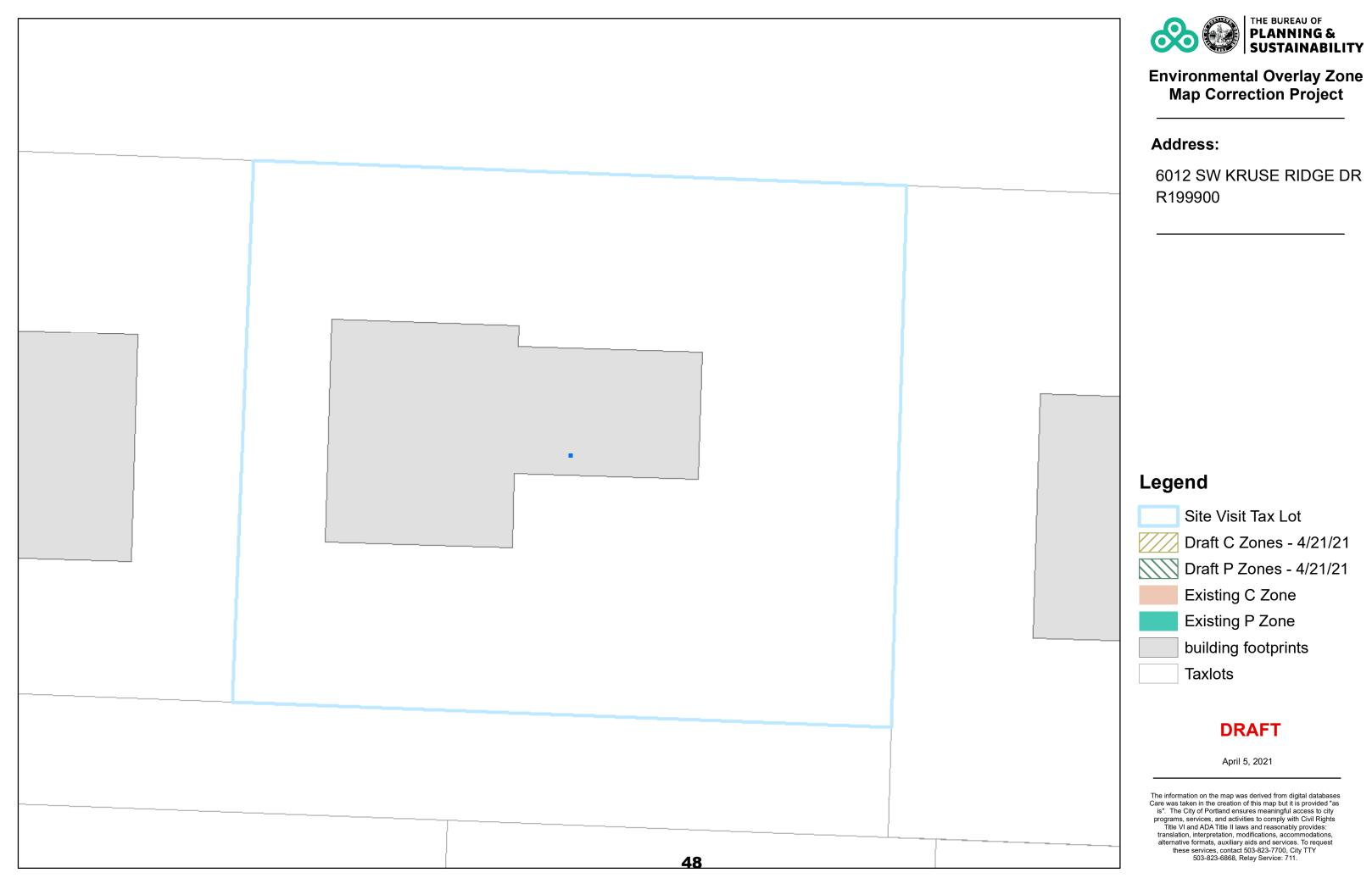
**DRAFT** 


August 19, 2020

The information on the map was derived from digital databases Care was taken in the creation of this map but it is provided "as is". The City of Portland ensures meaningful access to city programs, services, and activities to comply with Civil Rights Title VI and ADA Title II laws and reasonably provides: translation, interpretation, modifications, accommodations, alternative formats, auxiliary aids and services. To request these services, contact 503-823-7700, City TTY 503-823-6868, Relay Service: 711.

65 130 Feet









## **Environmental Overlay Zone Map Correction Project**

**Vegetation and Slope** 

5620 SW Hewett Blvd

### Legend

taxlots

steep slopes (25% or more)

forest

woodland

shrubland

herbaceous

**DRAFT** 

July 20, 2020

The information on the map was derived from digital databases Care was taken in the creation of this map but it is provided "as is". The City of Portland ensures meaningful access to city programs, services, and activities to comply with Civil Rights Title VI and ADA Title II laws and reasonably provides: translation, interpretation, modifications, accommodations, alternative formats, auxiliary aids and services. To request these services, contact 503-823-7700, City TTY 503-823-6868, Relay Service: 711.

30 60 Feet









Innovation. Collaboration. Practical Solutions.

City of Portland, Oregon

## **Environmental Overlay Zone Map Correction Project**

Natural Resources - After 5620 SW Hewett Blvd R326975

Explanation: Remap forest to exclude isolated trees that are separated from forest patch.

### Legend

taxlots
---- piped stream segment
---- open stream channel
Wetlands
forest
woodland
shrubland
herbaceous
DRAFT

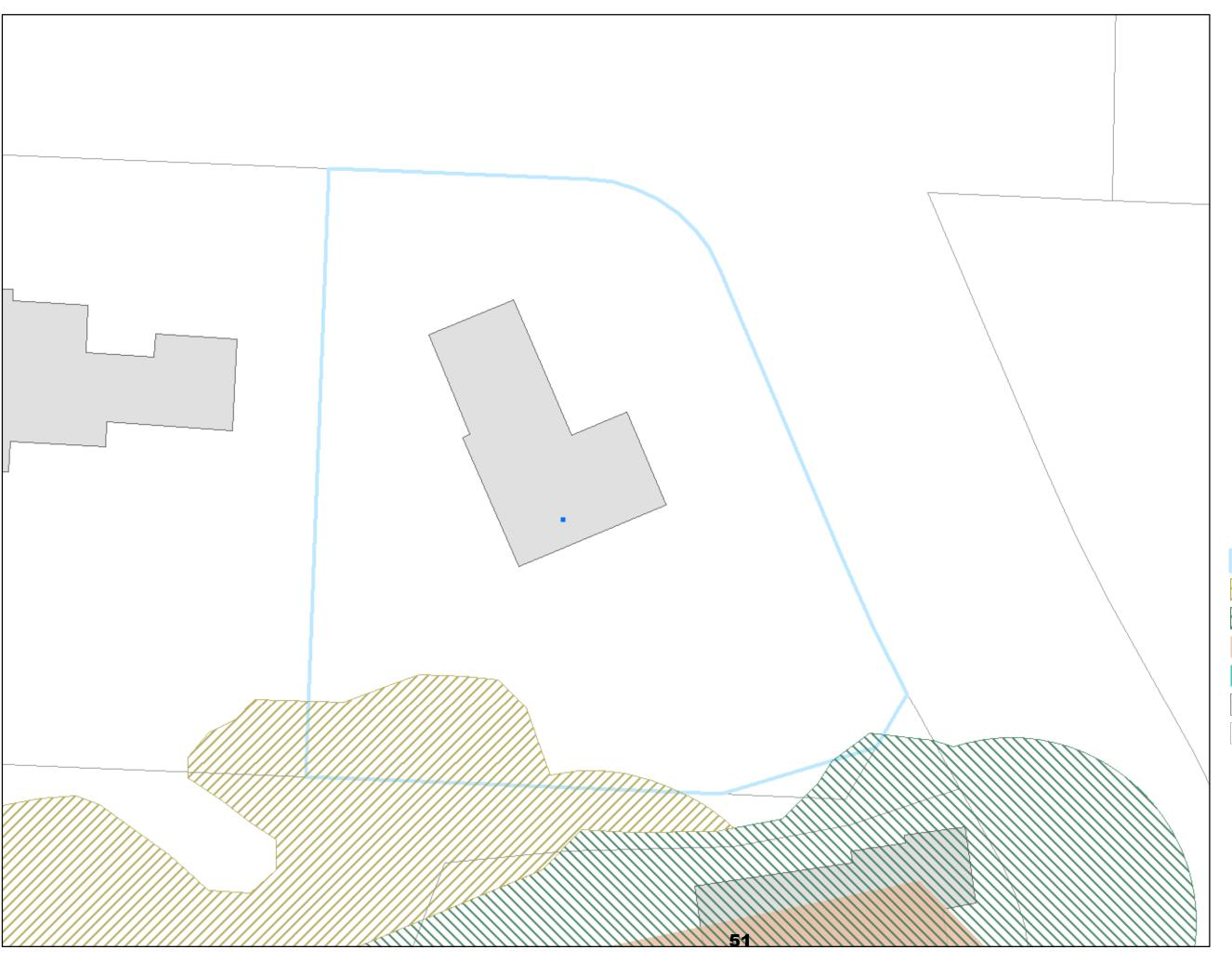
DIVALI

August 23, 2020

The information on the map was derived from digital databases Care was taken in the creation of this map but it is provided "as is". The City of Portland ensures meaningful access to city programs, services, and activities to comply with Civil Rights Title VI and ADA Title II laws and reasonably provides: translation, interpretation, modifications, accommodations, alternative formats, auxiliary aids and services. To request these services, contact 503-823-7700, City TTY 503-823-6868, Relay Service: 711.

25 50 Feet







### Address:

5620 SW HEWETT BLVD R326975

### Legend

- Site Visit Tax Lot
  - // Draft C Zones 4/21/21
- Draft P Zones 4/21/21
- Existing C Zone
- Existing P Zone
- building footprints
- Taxlots

### **DRAFT**

April 5, 2021





 $Innovation. \ Collaboration. \ Practical \ Solutions.$ 

City of Portland, Oregon

## **Environmental Overlay Zone Map Correction Project**

**Water Features** 

1525 SW Highland Rd

### Legend

taxlots

---- piped stream segment

open stream channel

Wetlands

building footprints

**DRAFT** 

August 23, 2020

The information on the map was derived from digital databases Care was taken in the creation of this map but it is provided "as is". The City of Portland ensures meaningful access to city programs, services, and activities to comply with Civil Rights Title VI and ADA Title II laws and reasonably provides: translation, interpretation, modifications, accommodations, alternative formats, auxiliary aids and services. To request these services, contact 503-823-7700, City TTY 503-823-6868, Relay Service: 711.

25 50 Feet









Innovation. Collaboration. Practical Solutions.

City of Portland, Oregon

## **Environmental Overlay Zone Map Correction Project**

Natural Resources - After 1525 SW Highland Rd R286022

Explanation: Delete segment of stream. Headwater is located at a point where the stream emerges from a seep at the edge of a retaining wall next to the right of way.

Legend

StreamEdit\_1525SWHighlan

taxlots

piped stream segment

open stream channel

Wetlands

building footprints

steep slopes (25% or more)

forest

woodland

shrubland

herbaceous

### **DRAFT**

August 25, 2020

The information on the map was derived from digital databases Care was taken in the creation of this map but it is provided "as is". The City of Portland ensures meaningful access to city programs, services, and activities to comply with Civil Rights Title VI and ADA Title II laws and reasonably provides: translation, interpretation, modifications, accommodations, alternative formats, auxiliary aids and services. To request these services, contact 503-823-7700, City TTY 503-823-6868, Relay Service: 711.

45 90 Feet







### Address:

1525 SW HIGHLAND RD R286022

### Legend

Site Visit Tax Lot

Draft C Zones - 4/21/21

Draft P Zones - 4/21/21

Existing C Zone

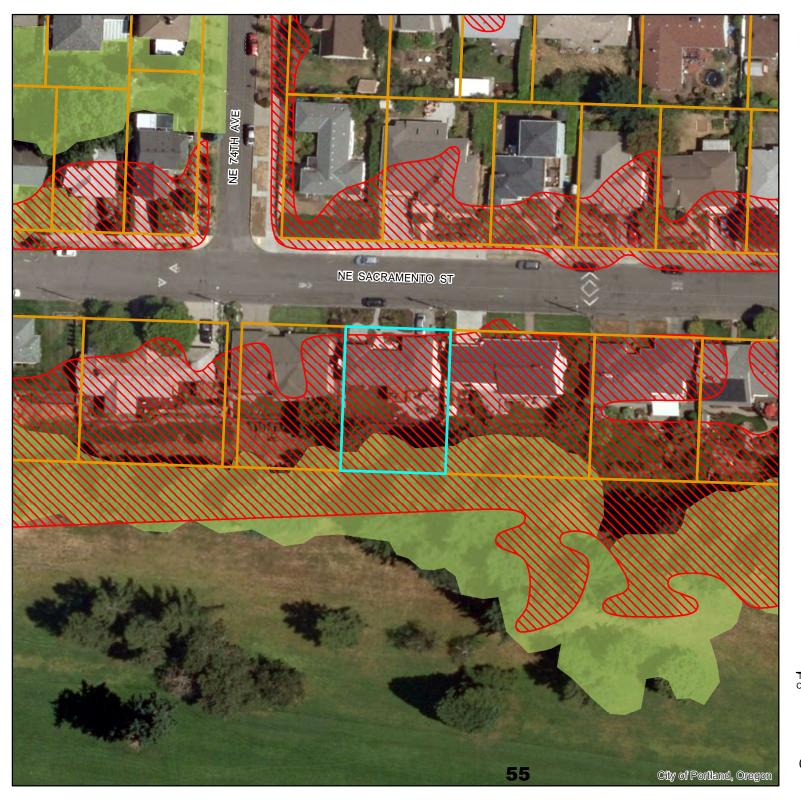
Existing P Zone

building footprints

**Taxlots** 

### **DRAFT**

April 5, 2021





## **Environmental Overlay Zone Map Correction Project**

**Vegetation and Slope** 

7508 NE Sacramento St

### Legend

taxlots

steep slopes (25% or more)

forest

woodland

shrubland

herbaceous

**DRAFT** 

July 20, 2020

The information on the map was derived from digital databases Care was taken in the creation of this map but it is provided "as is". The City of Portland ensures meaningful access to city programs, services, and activities to comply with Civil Rights Title VI and ADA Title II laws and reasonably provides: translation, interpretation, modifications, accommodations, alternative formats, auxiliary aids and services. To request these services, contact 503-823-7700, City TTY 503-823-686, Relay Service: 711.

45 90 Feet







Innovation. Collaboration. Practical Solutions.

City of Portland, Oregon

## **Environmental Overlay Zone Map Correction Project**

Natural Resources - After 7508 NE Sacramento St R209670

Explanation: Remap edge of woodland vegetation to better follow dripline of trees.

#### Legend

taxlots

---- piped stream segment

open stream channel

Wetlands

steep slopes (25% or more)

forest

woodland

shrubland

herbaceous

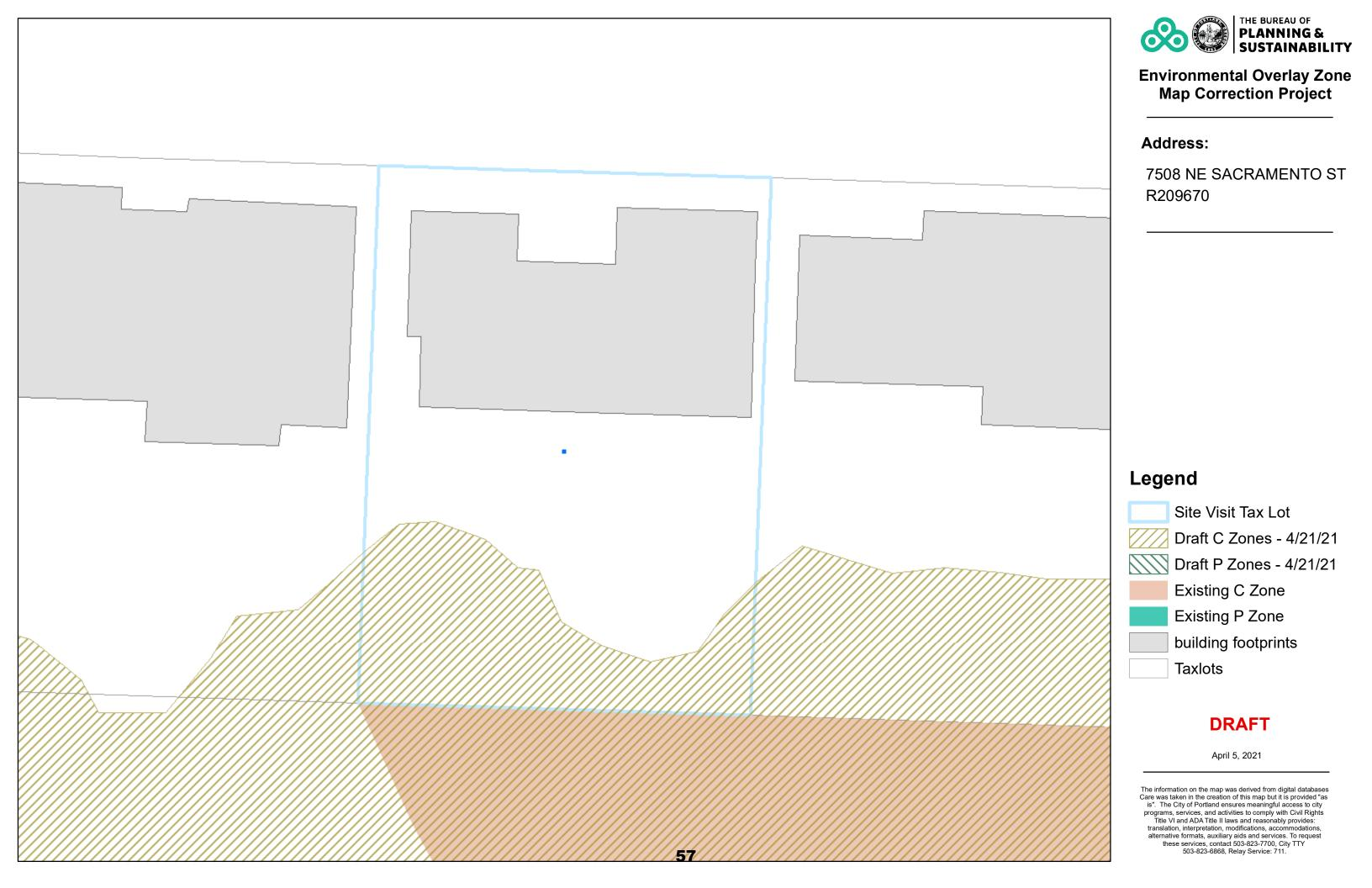
**DRAFT** 

August 24, 2020

The information on the map was derived from digital databases Care was taken in the creation of this map but it is provided "as is". The City of Portland ensures meaningful access to city programs, services, and activities to comply with Civil Rights Title VI and ADA Title II laws and reasonably provides: translation, interpretation, modifications, accommodations, alternative formats, auxiliary aids and services. To request these services, contact 503-823-7700, City TTY 503-823-6868, Relay Service: 711.

25 50 Feet









## **Environmental Overlay Zone Map Correction Project**

**Vegetation & Slope** 

2840 SW FAIRMOUNT BLVD

### Legend

taxlots
forest
woodland

shrubland

herbaceous

### **DRAFT**

July 7, 2020

The information on the map was derived from digital databases Care was taken in the creation of this map but it is provided "as is". The City of Portland ensures meaningful access to city programs, services, and activities to comply with Civil Rights Title VI and ADA Title II laws and reasonably provides: translation, interpretation, modifications, accommodations, alternative formats, auxiliary aids and services. To request these services, contact 503-823-7700, City TTY 503-823-6868, Relay Service: 711.

37.5 75 Feet







### **Environmental Overlay Zone Map Correction Project**

**Natural Resources - After** 2840 SW Fairmount Blvd (R239419)

**Explanation: No change - confirmed** location of vegetation

### Legend

ci.
51

taxlots

piped stream segment

open stream channel

forest

woodland

shrubland

herbaceous

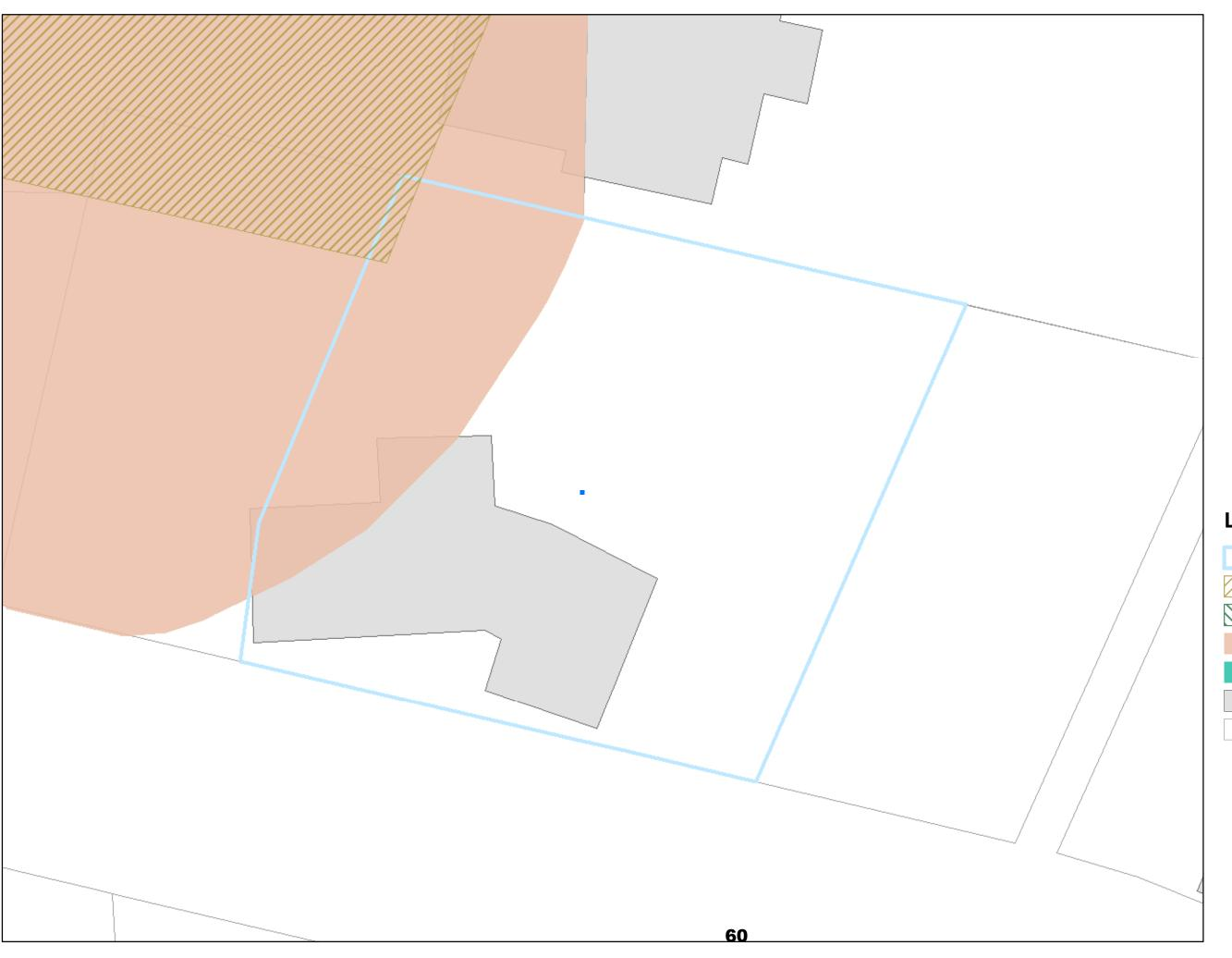
### **DRAFT**

August 7, 2020

The information on the map was derived from digital databases Care was taken in the creation of this map but it is provided "as is". The City of Portland ensures meaningful access to city programs, services, and activities to comply with Civil Rights Title VI and ADA Title II laws and reasonably provides: translation, interpretation, modifications, accommodations, alternative formats, auxiliary aids and services. To request these services, contact 503-823-7700, City TTY 503-823-6868, Relay Service: 711.

> 37.5 75 Feet







### Address:

2840 SW FAIRMOUNT BLVD R239419

### Legend

Site Visit Tax Lot

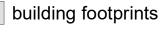
Draft C Zones - 4/21/21

Draft P Zones - 4/21/21

Existing C Zone

Existing P Zone







### **DRAFT**

April 5, 2021





## **Environmental Overlay Zone Map Correction Project**

**Vegetation and Slope** 

11639 SW 33RD PL

### Legend

taxlots
forest
woodland
shrubland

herbaceous

### **DRAFT**

June 17, 2020

The information on the map was derived from digital databases Care was taken in the creation of this map but it is provided "as is". The City of Portland ensures meaningful access to city programs, services, and activities to comply with Civil Rights Title VI and ADA Title II laws and reasonably provides: translation, interpretation, modifications, accommodations, alternative formats, auxiliary aids and services. To request these services, contact 503-823-7700, City TTY 503-823-6868, Relay Service: 711.

25 50 Feet









Innovation. Collaboration. Practical Solutions.

City of Portland, Oregon

## **Environmental Overlay Zone Map Correction Project**

Natural Resources - After 11639 SW 33rd PI R282624

Explanation: Remap forest vegetation to exclude large Douglas firs on lot. Trees are separate from the rest of the forest patch.

#### Legend

taxlots

---- piped stream segment

open stream channel

Wetlands

building footprints

forest

woodland

shrubland

herbaceous

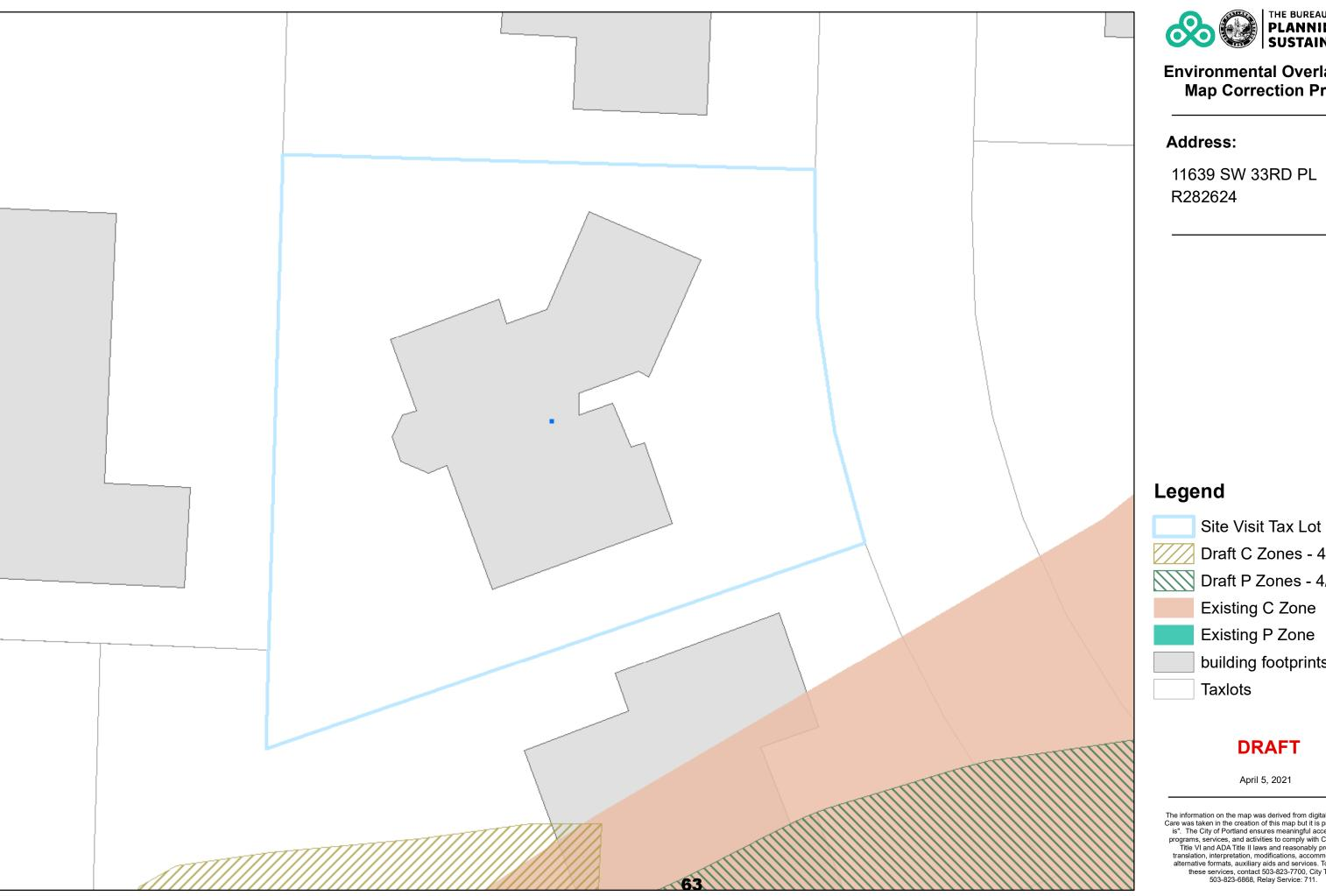
**DRAFT** 

August 26, 2020

The information on the map was derived from digital databases Care was taken in the creation of this map but it is provided "as is". The City of Portland ensures meaningful access to city programs, services, and activities to comply with Civil Rights Title VI and ADA Title II laws and reasonably provides: translation, interpretation, modifications, accommodations, alternative formats, auxiliary aids and services. To request these services, contact 503-823-7700, City TTY 503-823-6868, Relay Service: 711.

20 40 Feet







Draft C Zones - 4/21/21 Draft P Zones - 4/21/21

Existing C Zone

Existing P Zone

building footprints







Innovation. Collaboration. Practical Solutions.

City of Portland, Oregon

### Environmental Overlay Zone Map Correction Project

Natural Resources - Before 5929 SW Hamilton St R327295

**Explanation:** 

### Legend

taxlots

---- piped stream segment

open stream channel

Wetlands

building footprints

forest

woodland

shrubland

herbaceous

**DRAFT** 

August 18, 2020

The information on the map was derived from digital databases Care was taken in the creation of this map but it is provided "as is". The City of Portland ensures meaningful access to city programs, services, and activities to comply with Civil Rights Title VI and ADA Title II laws and reasonably provides: translation, interpretation, modifications, accommodations, alternative formats, auxiliary aids and services. To request these services, contact 503-823-7700, City TTY 503-823-6868, Relay Service: 711.

55 110 Feet









Innovation. Collaboration. Practical Solutions.

City of Portland, Oregon

#### Environmental Overlay Zone Map Correction Project

Natural Resources - After 5929 SW Hamilton St R327295

Explanation: Convert narrow band of trees along east lot line from forest to woodland vegetation.

### Legend

taxlots

--- piped stream segment

open stream channel

Wetlands

building footprints

forest

woodland

shrubland

herbaceous

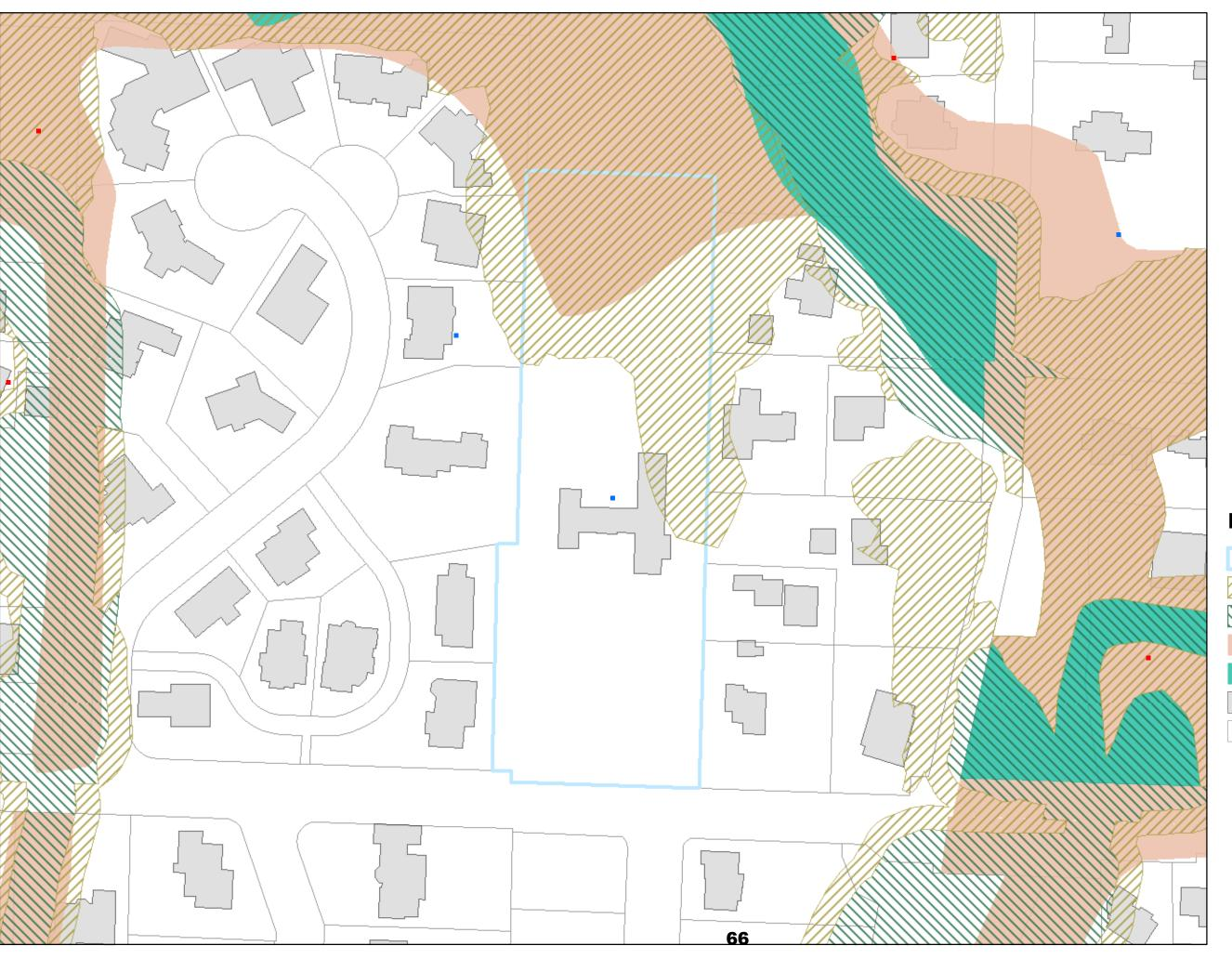
**DRAFT** 

August 18, 2020

The information on the map was derived from digital databases Care was taken in the creation of this map but it is provided "as is". The City of Portland ensures meaningful access to city programs, services, and activities to comply with Civil Rights Title VI and ADA Title II laws and reasonably provides: translation, interpretation, modifications, accommodations, alternative formats, auxiliary aids and services. To request these services, contact 503-823-7700, City TTY 503-823-6868, Relay Service: 711.

55 110 Fee







### Address:

5929 SW HAMILTON ST R327295

### Legend

Site Visit Tax Lot

Draft C Zones - 4/21/21

Draft P Zones - 4/21/21

Existing C Zone

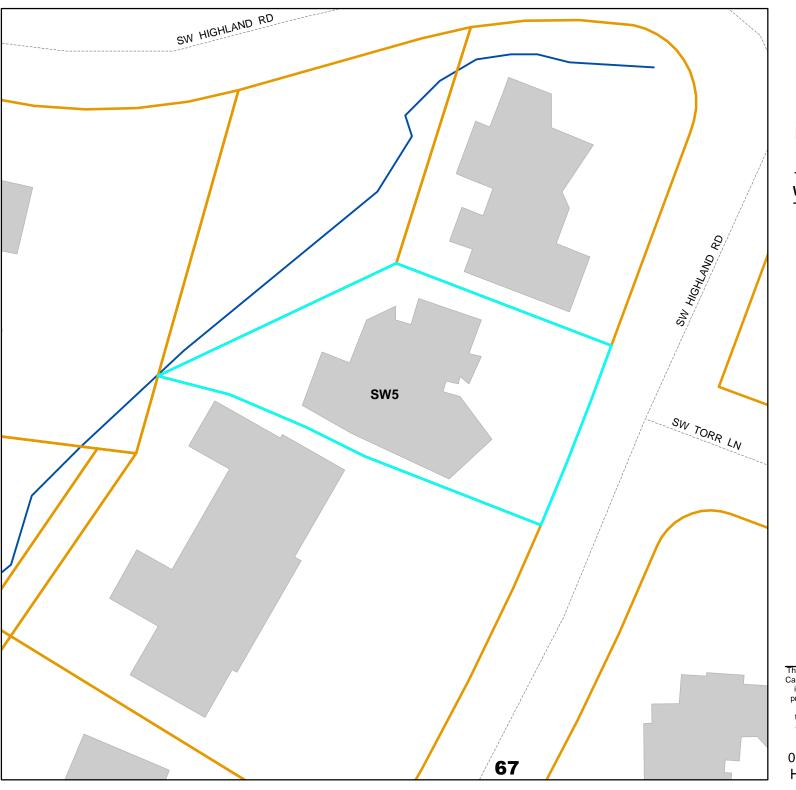
Existing P Zone

building footprints

Taxlots

### **DRAFT**

April 5, 2021





## **Environmental Overlay Zone Map Correction Project**

**Water Features** 

1525 SW Highland Rd

### Legend

taxlots

---- piped stream segment

open stream channel

Wetlands

building footprints

**DRAFT** 

August 23, 2020

The information on the map was derived from digital databases Care was taken in the creation of this map but it is provided "as is". The City of Portland ensures meaningful access to city programs, services, and activities to comply with Civil Rights Title VI and ADA Title II laws and reasonably provides: translation, interpretation, modifications, accommodations, alternative formats, auxiliary aids and services. To request these services, contact 503-823-7700, City TTY 503-823-6868, Relay Service: 711.

25 50 Feet









Innovation. Collaboration. Practical Solutions.

City of Portland, Oregon

## **Environmental Overlay Zone Map Correction Project**

Natural Resources - After 1525 SW Highland Rd R286022

Explanation: Delete segment of stream. Headwater is located at a point where the stream emerges from a seep at the edge of a retaining wall next to the right of way.

way. Legend

StreamEdit\_1525SWHighlan

taxlots

--- piped stream segment

open stream channel

Wetlands

building footprints

steep slopes (25% or more)

forest

woodland

shrubland

herbaceous

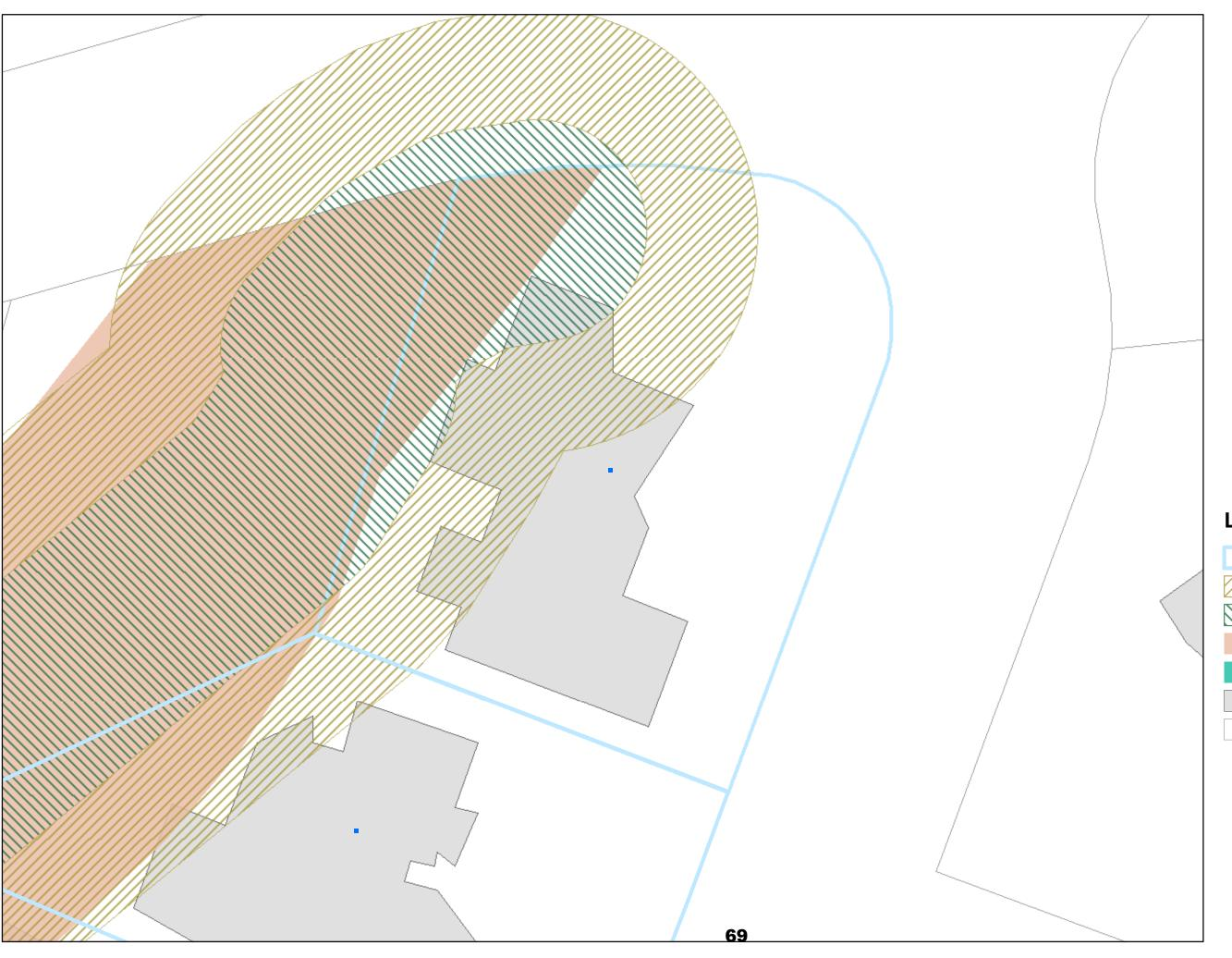
### **DRAFT**

August 25, 2020

The information on the map was derived from digital databases Care was taken in the creation of this map but it is provided "as is". The City of Portland ensures meaningful access to city programs, services, and activities to comply with Civil Rights Title VI and ADA Title II laws and reasonably provides: translation, interpretation, modifications, accommodations, alternative formats, auxiliary aids and services. To request these services, contact 503-823-7700, City TTY 503-823-6868, Relay Service: 711.

45 90 Feet







### Address:

1505 SW HIGHLAND RD R286020

### Legend

Site Visit Tax Lot

Draft C Zones - 4/21/21

Draft P Zones - 4/21/21

Existing C Zone

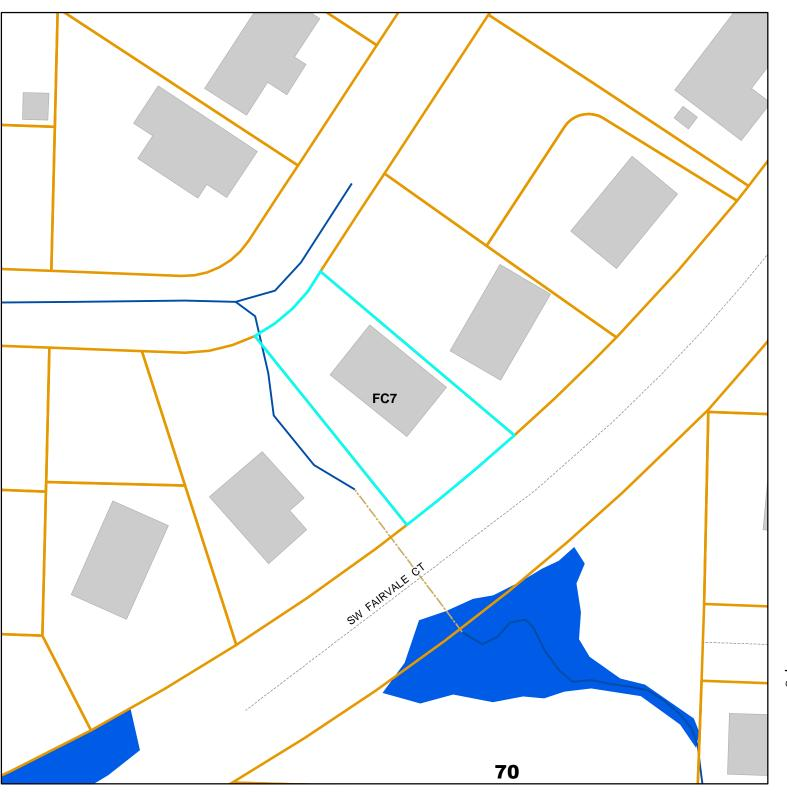
Existing P Zone

building footprints

**Taxlots** 

### **DRAFT**

April 5, 2021





## **Environmental Overlay Zone Map Correction Project**

**Water Features** 

5035 SW Fairvale Ct

### Legend

taxlots

-- piped stream segment


--- open stream channel

Wetlands

building footprints

**DRAFT** 

July 23, 2020









## **Environmental Overlay Zone Map Correction Project**

**Vegetation and Slope** 

5035 SW Fairvale Ct

### Legend

taxlots

steep slopes (25% or more)

forest

woodland

shrubland

herbaceous

**DRAFT** 

July 23, 2020

The information on the map was derived from digital databases Care was taken in the creation of this map but it is provided "as is". The City of Portland ensures meaningful access to city programs, services, and activities to comply with Civil Rights Title VI and ADA Title II laws and reasonably provides: translation, interpretation, modifications, accommodations, alternative formats, auxiliary aids and services. To request these services, contact 503-823-7700, City TTY 503-823-6868, Relay Service: 711.

30 60 Feet









Innovation. Collaboration. Practical Solutions.

City of Portland, Oregon

## **Environmental Overlay Zone Map Correction Project**

Natural Resources - After 5035 SW Fairvale Ct R303516

Explanation: There was a short segment of stream that ran through a culvert. Vegetation on site is woodland, not forest.

#### Legend

streamEdit\_5035SWFairvale

taxlots

piped stream segment

open stream channel

Wetlands

building footprints

forest

woodland
shrubland

herbaceous

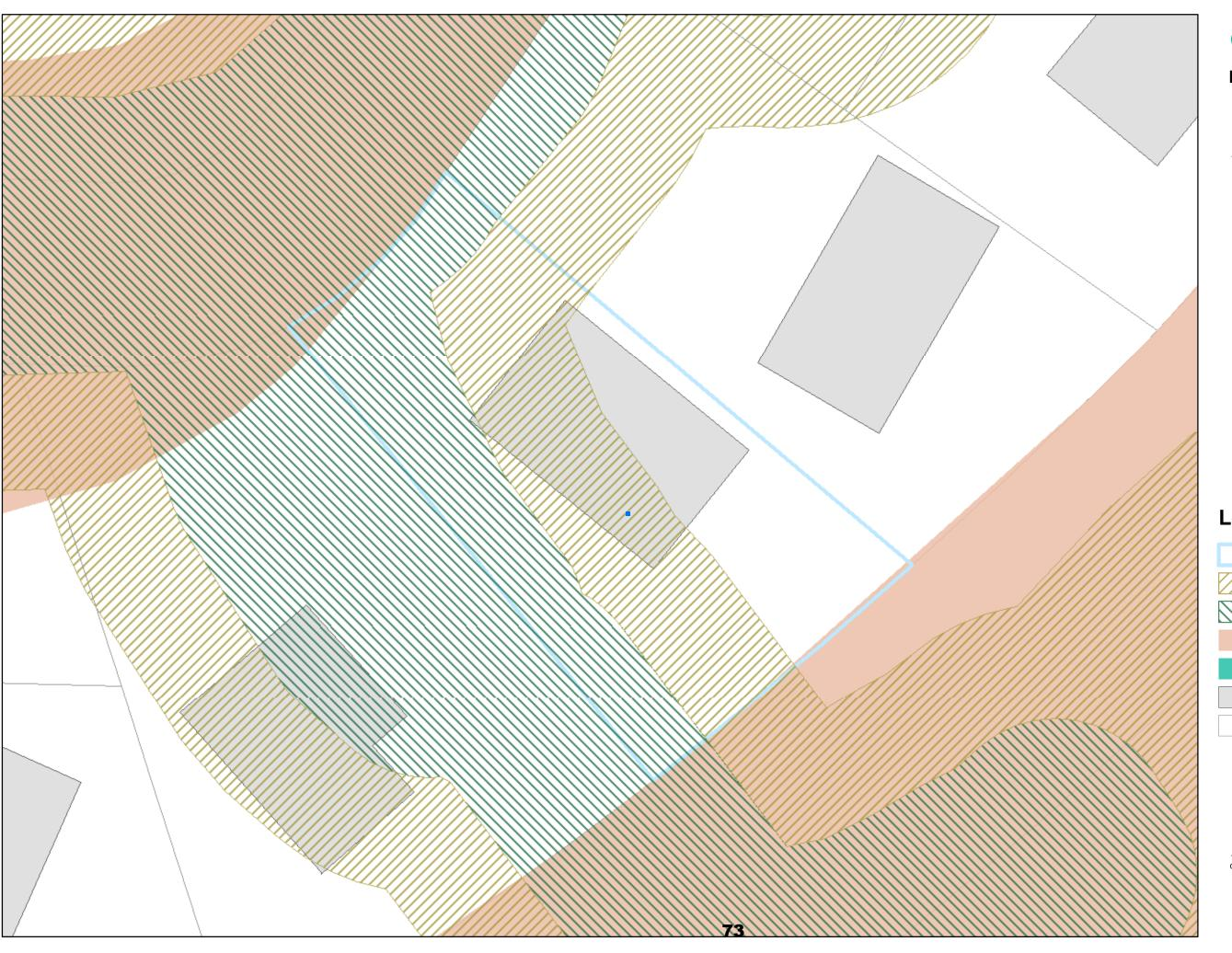
DRAFT

August 20, 2020

The information on the map was derived from digital databases Care was taken in the creation of this map but it is provided "as is". The City of Portland ensures meaningful access to city programs, services, and activities to comply with Civil Rights Title VI and ADA Title II laws and reasonably provides: translation, interpretation, modifications, accommodations, alternative formats, auxiliary aids and services. To request these services, contact 503-823-7700, City TTY 503-823-6868, Relay Service: 711.

20 40 Feet







### Address:

5035 SW FAIRVALE CT R303516


### Legend

Site Visit Tax Lot
Draft C Zones - 4/21/21
Draft P Zones - 4/21/21
Existing C Zone
Existing P Zone
building footprints

Taxlots

### **DRAFT**

April 5, 2021





## **Environmental Overlay Zone Map Correction Project**

**Vegetation and Slope** 

**6521 S CORBETT AVE** 

### Legend

taxlots

steep slopes (25% or more)

forest

woodland

shrubland

herbaceous

### **DRAFT**

July 14, 2020

The information on the map was derived from digital databases Care was taken in the creation of this map but it is provided "as is". The City of Portland ensures meaningful access to city programs, services, and activities to comply with Civil Rights Title VI and ADA Title II laws and reasonably provides: translation, interpretation, modifications, accommodations, alternative formats, auxiliary aids and services. To request these services, contact 503-823-7700, City TTY 503-823-6868, Relay Service: 711.

30 60 Feet









Innovation. Collaboration. Practical Solutions.

City of Portland, Oregon

## **Environmental Overlay Zone Map Correction Project**

Natural Resources - After 6521 S Corbett Ave R273391

Explanation: Remap forest to follow dripline of trees.

### Legend

taxlots
---- piped stream segment

open stream channel

Wetlands

forest

woodland

shrubland

herbaceous

**DRAFT** 

August 24, 2020

The information on the map was derived from digital databases Care was taken in the creation of this map but it is provided "as is". The City of Portland ensures meaningful access to city programs, services, and activities to comply with Civil Rights Title VI and ADA Title II laws and reasonably provides: translation, interpretation, modifications, accommodations, alternative formats, auxiliary aids and services. To request these services, contact 503-823-7700, City TTY 503-823-6868, Relay Service: 711.

20 40 Feet







### Address:

6521 S CORBETT AVE R273391

### Legend

Site Visit Tax Lot

Draft C Zones - 4/21/21

Draft P Zones - 4/21/21

Existing C Zone

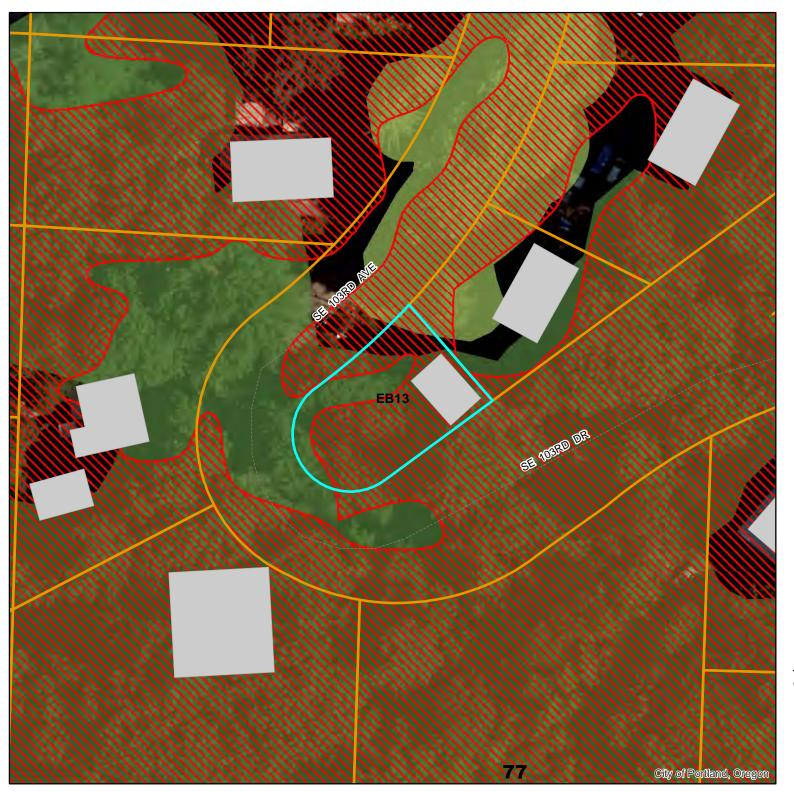
Existing P Zone

building footprints

Taxlots

### **DRAFT**

April 5, 2021





## **Environmental Overlay Zone Map Correction Project**

Natural Resources - Before 2900 SE 103rd Ave

**Explanation:** 

### Legend

taxlots

---- piped stream segment

open stream channel

Wetlands

building footprints

steep slopes (25% or more)

forest

woodland

shrubland

herbaceous

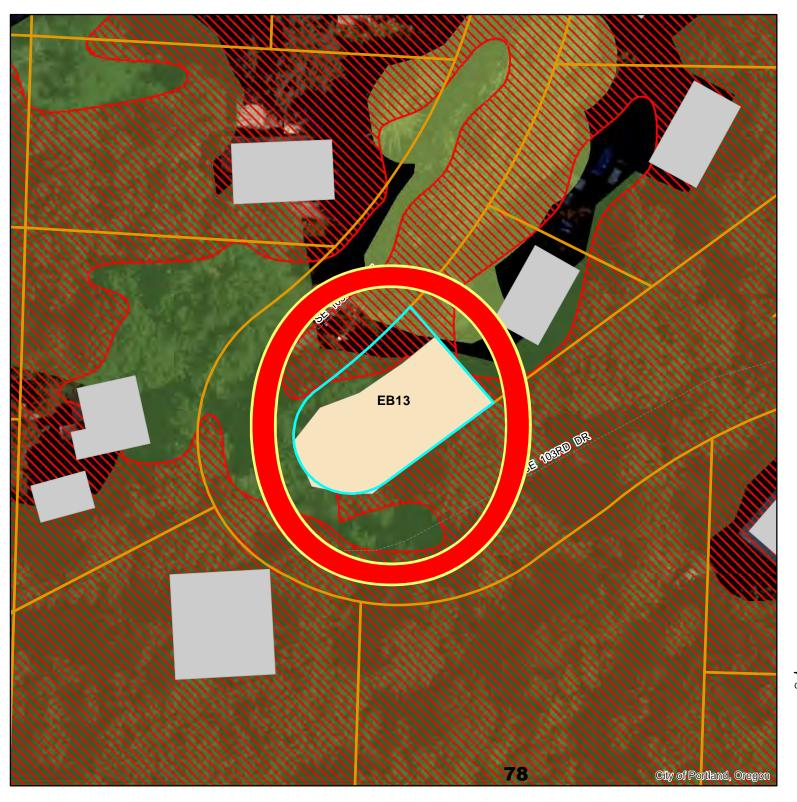
**DRAFT** 

July 27, 2020

The information on the map was derived from digital databases Care was taken in the creation of this map but it is provided "as is". The City of Portland ensures meaningful access to city programs, services, and activities to comply with Civil Rights Title VI and ADA Title II laws and reasonably provides: translation, interpretation, modifications, accommodations, alternative formats, auxiliary aids and services. To request these services, contact 503-823-7700, City TTY 503-823-6868, Relay Service: 711.

30 60 Feet









Innovation. Collaboration. Practical Solutions.

City of Portland, Oregon

#### Environmental Overlay Zone Map Correction Project

Natural Resources - After 2900 SE 103rd Ave

Explanation: Remove steep slope designation from areas of lot that wre not found to be steep during site visit.

#### Legend

SlopeEdit\_2900SE103rd

taxlots

--- piped stream segment

open stream channel

Wetlands

building footprints

steep slopes (25% or more)

steep slopes (25 % of filore

forest

woodland

shrubland

herbaceous

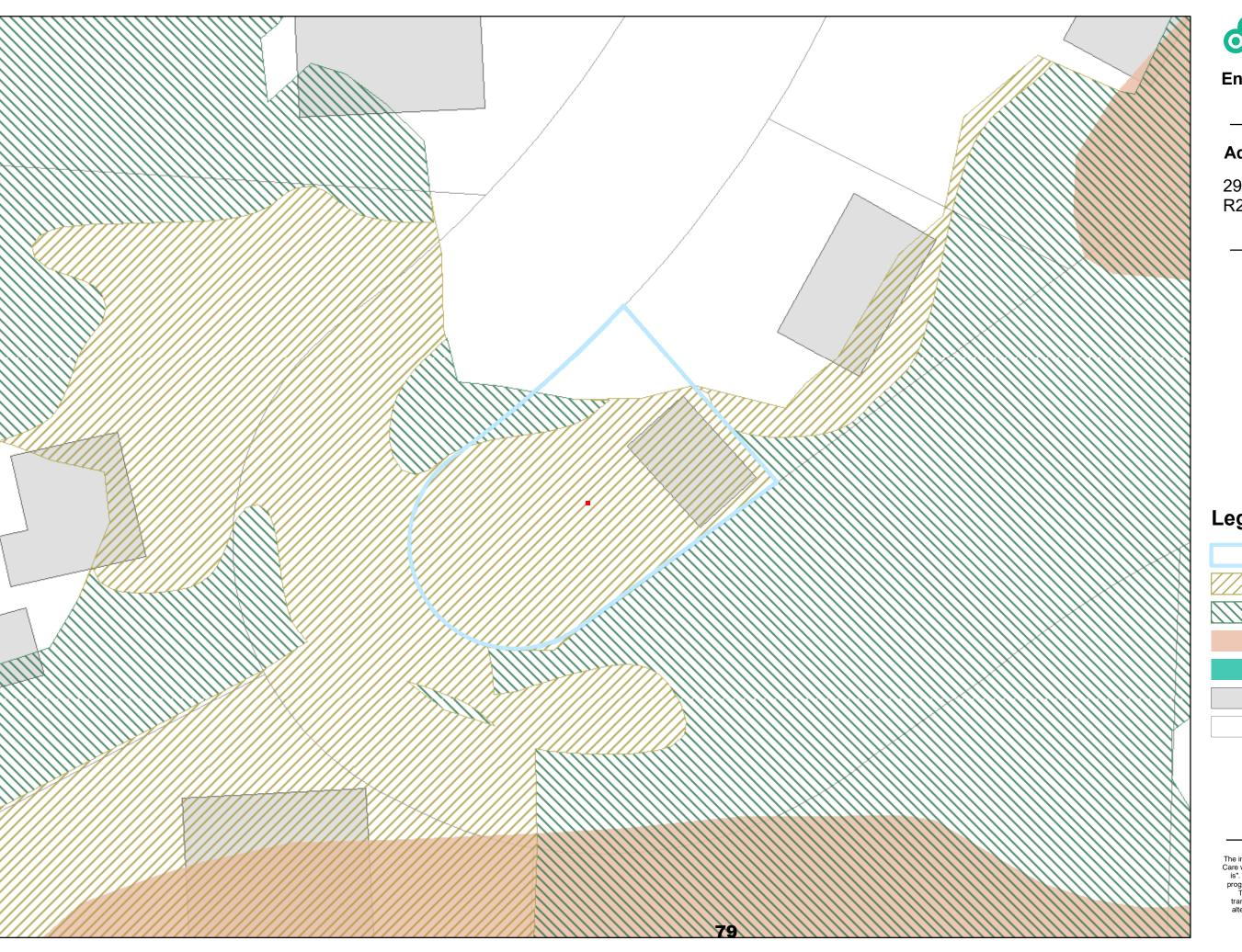
DRAFT

July 27, 2020

The information on the map was derived from digital databases Care was taken in the creation of this map but it is provided "as is". The City of Portland ensures meaningful access to city programs, services, and activities to comply with Civil Rights Title VI and ADA Title II laws and reasonably provides: translation, interpretation, modifications, accommodations, alternative formats, auxiliary aids and services. To request these services, contact 503-823-7700, City TTY 503-823-6868, Relay Service: 711.

30 60 Feet







### Address:

2900 SE 103rd Ave R244399

### Legend

Site Visit Tax Lot

Draft C Zones - 4/21/21

Draft P Zones - 4/21/21

Existing C Zone

Existing P Zone

building footprints

Taxlots

### **DRAFT**

April 5, 2021





Innovation. Collaboration. Practical Solutions.

City of Portland, Oregon

### Environmental Overlay Zone Map Correction Project

**Water Features** 

2975 SW Upper Dr

### Legend

taxlots

--- piped stream segment

open stream channel

Wetlands

1996 Flood Area

FEMA 100-year floodplain

building footprints

### DRAFT

June 17, 2020

The information on the map was derived from digital databases Care was taken in the creation of this map but it is provided "as is". The City of Portland ensures meaningful access to city programs, services, and activities to comply with Civil Rights Title VI and ADA Title II laws and reasonably provides: translation, interpretation, modifications, accommodations, alternative formats, auxiliary aids and services. To request these services, contact 503-823-7700, City TTY 503-823-6868, Relay Service: 711.

25 50 Feet







Innovation. Collaboration. Practical Solutions.

City of Portland, Oregon

## **Environmental Overlay Zone Map Correction Project**

Natural Resources - After 2975 SW Upper Dr (R271348)

Explanation: The stream is piped to the north

#### Legend

site

taxlots

---- piped stream segment

open stream channel

forest


woodland

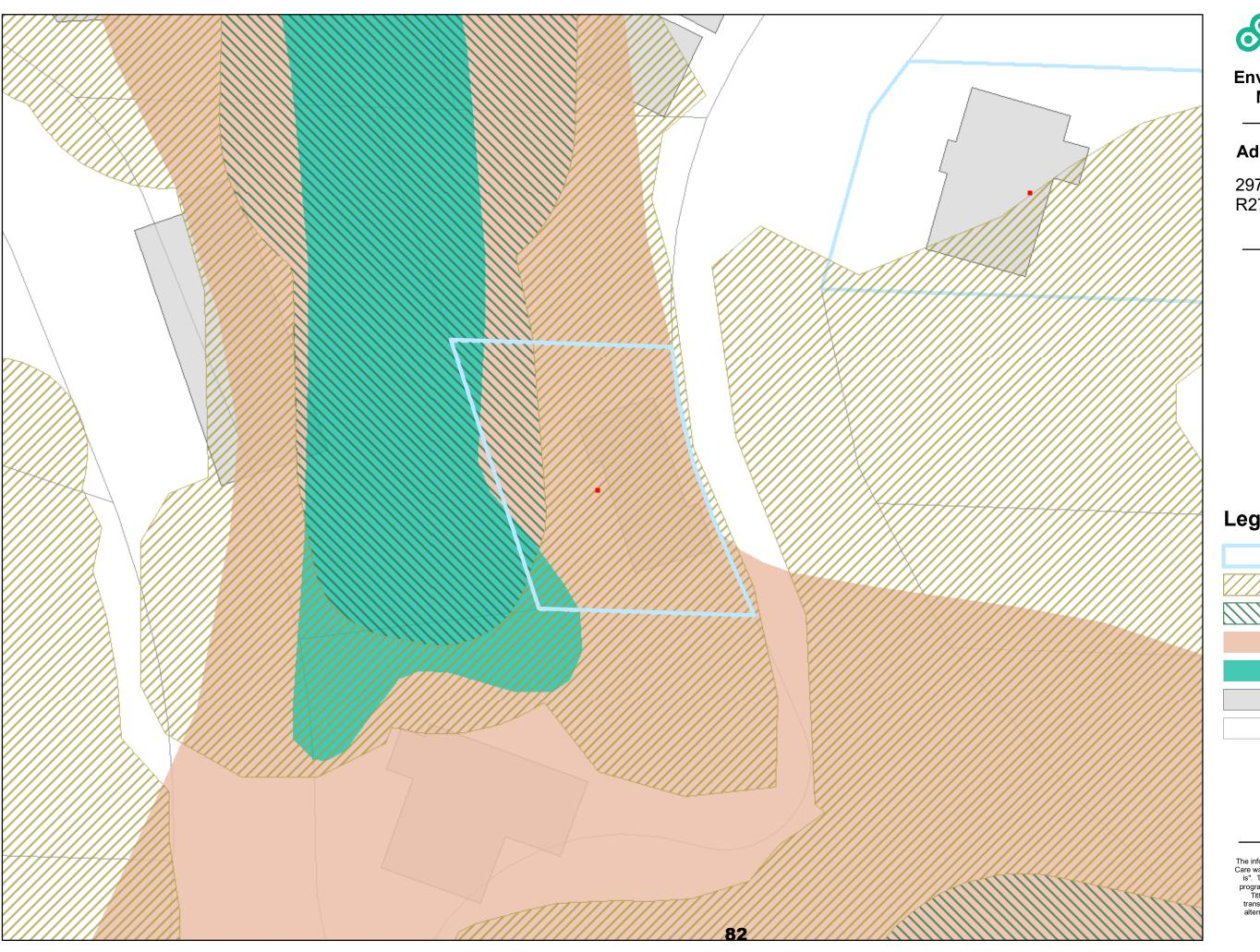
shrubland

herbaceous

### **DRAFT**

August 7, 2020







### Address:

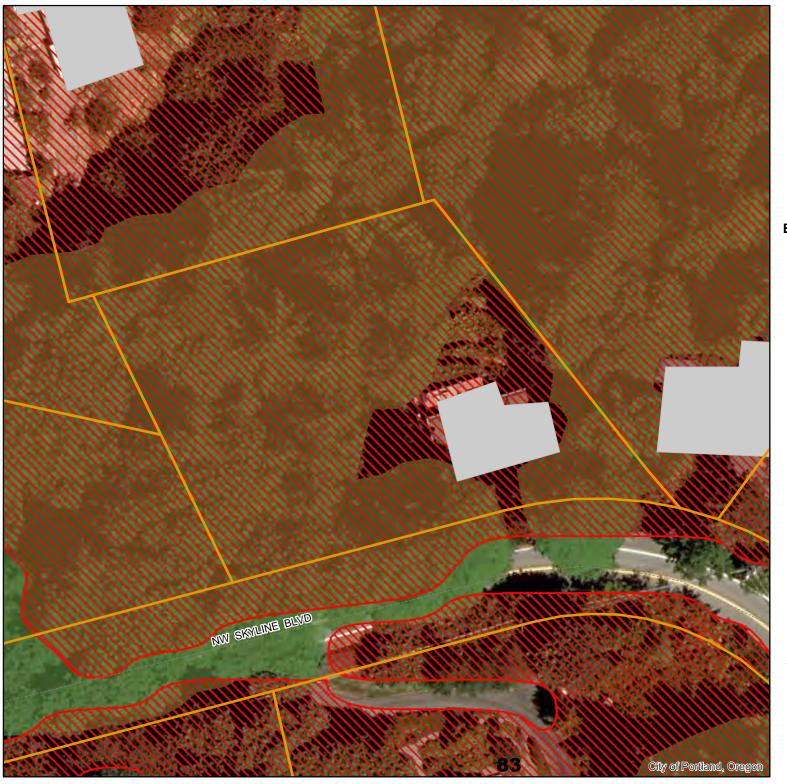
2975 SW Upper Dr R271348

### Legend

Site Visit Tax Lot
Draft C Zones - 4/21/21
Draft P Zones - 4/21/21
Existing C Zone
Existing P Zone
building footprints
Taxlots

### **DRAFT**

April 5, 2021





## **Environmental Overlay Zone Map Correction Project**

Natural Resources - Before 430 NW Skyline Blvd

**Explanation:** 

### Legend

taxlots

---- piped stream segment

open stream channel

Wetlands

building footprints

(050/ 00

steep slopes (25% or more)

forest

woodland

shrubland

herbaceous

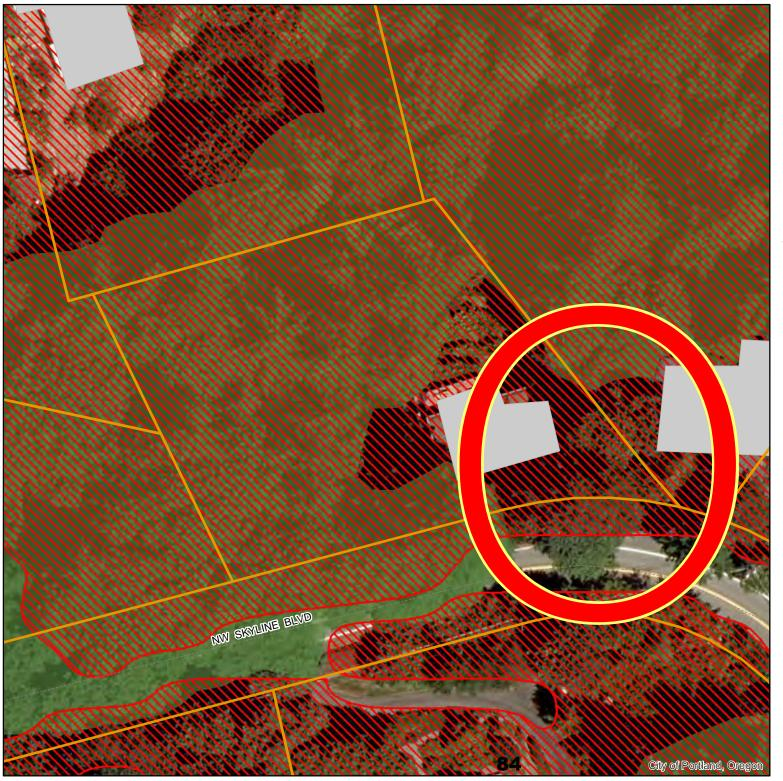
**DRAFT** 

July 30, 2020

The information on the map was derived from digital databases Care was taken in the creation of this map but it is provided "as is". The City of Portland ensures meaningful access to city programs, services, and activities to comply with Civil Rights Title VI and ADA Title II laws and reasonably provides: translation, interpretation, modifications, accommodations, alternative formats, auxiliary aids and services. To request these services, contact 503-823-7700, City TTY 503-823-6868, Relay Service: 711.

30 60 Feet







## **Environmental Overlay Zone Map Correction Project**

Natural Resources - After 430 NW Skyline Blvd

Explanation: Edit vegetation to exclude grove that is not contiguous to the forest patch.

### Legend

taxlots
----- piped stream segment
----- open stream channel
Wetlands
building footprints
steep slopes (25% or more)
forest
woodland
shrubland
herbaceous

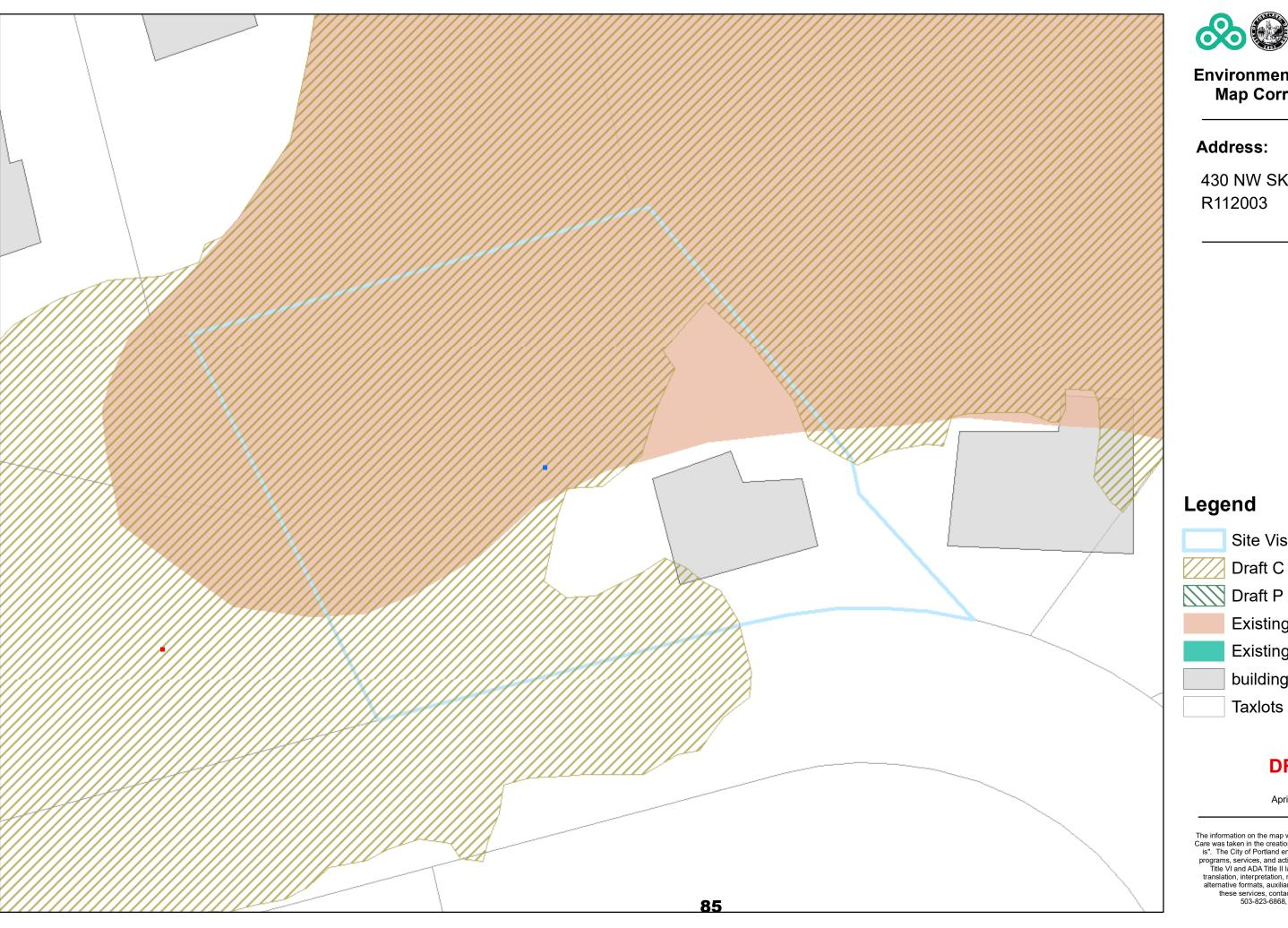
July 30, 2020

**DRAFT** 

The information on the map was derived from digital databases Care was taken in the creation of this map but it is provided "as is". The City of Portland ensures meaningful access to city programs, services, and activities to comply with Civil Rights Title VI and ADA Title II laws and reasonably provides: translation, interpretation, modifications, accommodations, alternative formats, auxiliary aids and services. To request these services, contact 503-823-7700, City TTY 503-823-6868, Relay Service: 711.

30 60 Feet







430 NW SKYLINE BLVD R112003

Site Visit Tax Lot
Draft C Zones - 4/21/21
Draft P Zones - 4/21/21
Existing C Zone
Existing P Zone
building footprints

### **DRAFT**

April 5, 2021





## **Environmental Overlay Zone Map Correction Project**

**Vegetation and Slope** 

10500 SW 25TH

### Legend

taxlots

steep slopes (25% or more)

forest

woodland

shrubland

herbaceous

### **DRAFT**

July 21, 2020

The information on the map was derived from digital databases Care was taken in the creation of this map but it is provided "as is". The City of Portland ensures meaningful access to city programs, services, and activities to comply with Civil Rights Title VI and ADA Title II laws and reasonably provides: translation, interpretation, modifications, accommodations, alternative formats, auxiliary aids and services. To request these services, contact 503-823-7700, City TTY 503-823-6868, Relay Service: 711.

40 80 Feet







Innovation. Collaboration. Practical Solutions.

City of Portland, Oregon

## **Environmental Overlay Zone Map Correction Project**

Natural Resources - After 10500 SW 25th Ave R154198

Explanation: Remap forest vegetation to reflect trees that have recently been cut. Remember to obtain permits for all future tree removal.

#### Legend

taxlots
---- piped stream segment
---- open stream channel
Wetlands
steep slopes (25% or more)
forest
woodland
shrubland
herbaceous

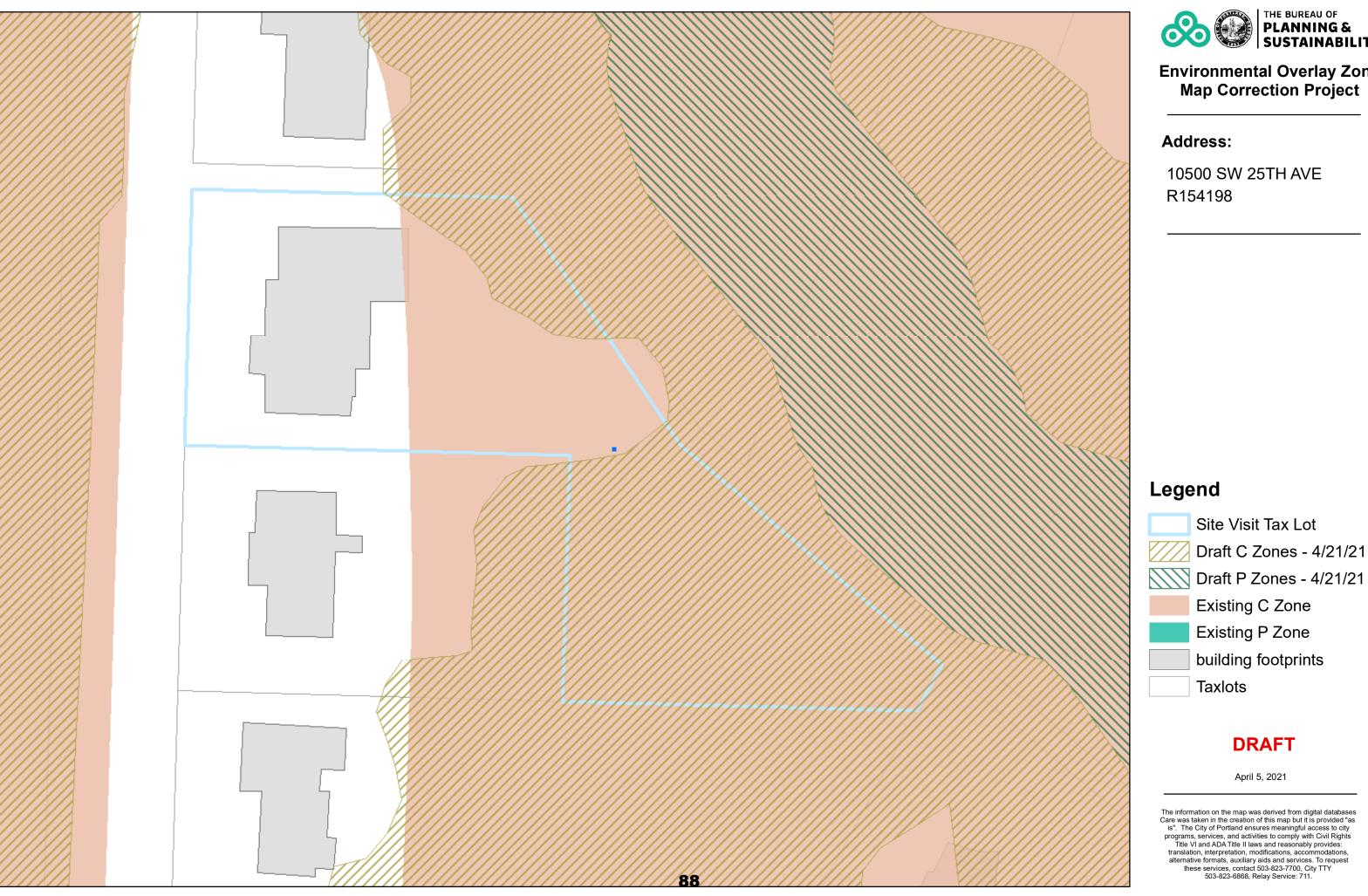
**DRAFT** 

August 24, 2020

The information on the map was derived from digital databases Care was taken in the creation of this map but it is provided "as is". The City of Portland ensures meaningful access to city programs, services, and activities to comply with Civil Rights Title VI and ADA Title II laws and reasonably provides: translation, interpretation, modifications, accommodations, alternative formats, auxiliary aids and services. To request these services, contact 503-823-7700, City TTY 503-823-6868, Relay Service: 711.

) 30 60 Feet







Site Visit Tax Lot	
Draft C Zones	- 4/21/21
Droft D Zonoo	1/21/21

