

Acknowledgements

Portland City Council

Mayor Ted Wheeler, Former Commissioner-in-Charge Commissioner Chloe Eudaly Commissioner Amanda Fritz Commissioner JoAnn Hardesty, Commissioner-in-Charge Commissioner Dan Ryan

Planning and Sustainability Commission (PSC on March 2019)

Katherine Schultz, Chair Eli Spevak, Vice Chair Chris Smith, Vice Chair André Baugh Mike Houck Jeff Bachrach Ben Bortolazzo Katie Larsell Daisy Quiñonez Teresa St. Martin

Bureau of Planning and Sustainability

Andrea Durbin, Director

Bureau of Planning and Sustainability Project Team

Sallie Edmunds, Central City River & Environmental Planning Manager Debbie Bischoff, Senior Planner (through September 2020) Jeff Caudill, City Planner II Mindy Brooks, City Planner II Eden Dabbs, Editor Carmen Piekarski, GIS Analyst Krista Gust, Graphic Designer

Photo and Illustration Credits

Cover illustration by James Pettinari

Peregrine Falcon, courtesy of Bob Sallinger, Audubon Society of Portland, OR.

Outside an Indian Lodge, sketch by James G. Swan (Swan: 1857). Courtesy of The University of Montana Mansfield Library, K. Ross Toole Archives, Special Collections.

Salmon Fishing at Chenook, sketch by James G. Swan (Swan: 1857). Courtesy of The University of Montana Mansfield Library, K. Ross Toole Archives, Special Collections.

Contents

Map Descriptions

Introduction	3
Zoning	4
Land Uses	6
Ownership	7
Natural Resource Features and Ranks	8
Recreation	
Historic and Cultural Resources	
References	

Tables

Table 1: Generalized Base Zone Sub-Categories	4
Table 2: Acres per Zone by Willamette River Area	4
Table 3: Greenway/River Overlay Zone Acres	5
Table 4: Land Uses within Generalized Land Use Categories	6
Table 5: Acres of Generalized Land Uses	6
Table 6: Top Property Owners by Area	7
Table 7: Natural Resource Features by River Area	8
Table 8: Natural Resource Inventory: Combined Relative Ranks	9
Table 9: Willamette Greenway Trail System	10

Figures

Figure 1: Willamette River Reaches	3
Figure 2: Zoning in the Willamette Greenway	4
Figure 3: Percent of Generalized Land Uses	6
Figure 4: Natural Resource Features	9

Maps

Map 1: Aerial Photo. Map 2: Base Zones.... Map 3: Overlay Zones Map 4: Land Use..... Map 5: Ownership..... Map 6: Natural Resou Map 7: Natural Resou Map 8: Recreation..... Map 9: Historic and C

Appendices

Appendix A: Uses Per Appendix B: Property Appendix C: Ripariar Appendix D: Special Appendix E: Historic Appendix F: Historic

For more information

www.portlandoregon.gov/bps/riverplan | 503-823-7700

Portland Bureau of Planning and Sustainability, 1900 SW 4th Avenue, Suite 7100, Portland, Oregon 97201

The Bureau of Planning and Sustainability is committed to providing equal access to information and hearings. If you need special accommodation, translation or interpretation, please call 503-823-7700, the City's TTY at 503-823-6868, or the Oregon Relay Service at 711.

	14
	16
S	
	20
Irce Inventory Features	
Irce Inventory Combined Rank	26
·	28
Cultural Resources	

rmitted by City of Portland Base Zones	32
v Ownership	
Properties	
Habitat Area Criteria	
Resource Inventory (HRI)	41
Landmarks	41

Introduction



The Willamette River is literally and figuratively the center of Portland and has been instrumental in shaping our city, economy, culture, natural systems and quality of life for centuries.

The State of Oregon recognized the importance of the river as it focused on development of the state planning goals in the early 1970s and adopted a specific goal for the Willamette River. Oregon State Land Use Planning Goal 15 is intended to "protect, conserve, enhance and maintain the natural, scenic, historical, agricultural, economic and recreational qualities of lands along the Willamette River."

Goal 15 stipulates that "when information on such items is not available through previous studies, information will be maintained by the agencies for those portions of the plan for which they are responsible. This requirement shall not limit units of government from collecting information on other items."

Under the new statewide land use laws, local jurisdictions were required to inventory existing conditions along the riverbank to:

- Determine which lands were suitable or necessary for inclusion within the Willamette River Greenway Boundaries.
- Develop management plans and acquisition programs.

This document is an update to the Goal 15 inventory adopted in October 2014 by the Portland City Council. Goal 15 specifically refers to the following items for inclusion in the inventory:

- **1.** Agricultural lands as provided by Goal 3. This includes all land currently in farm use as defined by ORS Chapter 215.203(2).
- 2. All current aggregate excavation and processing sites, and all known extractable aggregate sources.
- **3.** Current public recreation sites, including public access points to the river and hunting and fishing areas.
- **4.** Historical and archaeological sites.
- 5. Timber resources.
- 6. Significant natural and scenic areas and vegetative cover.

- **7.** Fish and wildlife habitats.
- 8. Areas of annual flooding and flood plains.
- 9. Land currently committed to industrial, commercial and residential uses.
- **10.** The ownership of property including riparian rights.
- **11.** Hydrological conditions.
- **12.** Ecologically fragile areas.
- 13. Recreational needs as set forth in State Land Use Goal 8.
- 14. Other uses of land and water in or near the Greenway.
- **15.** Acquisition areas.

Organization of the Document

This document is intended to serve as the City of Portland's Goal 15, Willamette River Greenway Inventory. The maps in this inventory feature geographic representations of regulatory, land use, ownership, environmental, recreation, historic and cultural information. The City of Portland Bureau of Planning and Sustainability (BPS) Geographic Information System (GIS) team generated these maps.

Descriptions for the maps occur on pages 3 to 13. The descriptions summarize relevant reports and plans and provide additional inventory details. The maps are grouped at the end of the inventory on pages 14 to 31 for easy comparison.

Use of this Goal 15 Inventory

This Goal 15 inventory, along with other information, will be used to inform updates of the City's plans for the land along the Willamette River. The first use of this inventory will be during the update of the River Plan/North Reach. **Figure 1** show the Willamette River reaches.

Aerial Photograph

Map 1, on pages 14 and 15, is the 2017 aerial photograph of the land within the Willamette River Greenway overlay boundaries.

This composite digital aerial photograph of the corridor shows natural features, water bodies and urban development. The river's edge is lined by urban development in the downtown area, with the inner city street grid and other transportation systems that expand outward from the river to the region. Most of the riverfront and bottomland in North and Northwest Portland are developed as industrial districts. The river corridor south of downtown is made up of natural areas, parks, recreation, and residences including floating homes.



Zoning

Every parcel of land in Portland has a base zone that establishes what uses and development are allowed. Some parcels also have additional regulations that are based on their location and overarching desired outcomes. The Portland Zoning Code and the Portland Zoning Map define property characteristics overall. It is up to the property owner to use and develop property within the parameters allowed by zoning (and applicable policies and regulations).

Map 2, on pages 16 and 17, shows base zones and Map 3, on pages 18 and 19, depicts overlay zones. Combined, these maps address the following Goal 15 items:

- Item 1: Agricultural lands Multiple base zones allow or conditionally allow agricultural uses. Agricultural uses are not allowed in multi dwelling residential zones and in some single-dwelling and commercial zones.
- Item 2: Aggregate excavation and processing Mining is only allowed in industrial zones; it is a conditional use in open space and residential farm/forest zones. Manufacturing and production are allowed in all industrial and employment zones and limited in some commercial zones.
- Item 3: Public recreation and access Open spaces, which are public recreational areas, are depicted on the map. All other base zones allow, limit or conditionally allow parks and open space uses.
- Item 5: Timber Resources Timber harvesting is considered an agricultural use in the zoning code.
- Item 9: Lands currently committed to industrial, commercial and residential uses.

Item 13: Other uses – Institutional zones are depicted on the map.

Explanation of the Data on the Maps

BASE ZONES

The source of this information is the Bureau of Planning and Sustainability's GIS zoning data (December 2018), which is used for Portland's official zoning maps. All properties are mapped with base zone designations that fall into the general categories of single and multi-dwelling residential, commercial, industrial, employment, institutional and open space. These base zone groupings comprise more specific categories listed in Table 1. Zoning designations are implemented through the Portland Zoning Code, which sets allowed development, density and design standards for new development and property alterations.

Table 1: Generalized Base Zone Sub-Categories

Open Space	Single Dwelling Residential	Multi-dwelling Residential	Commercial	Employment	Industrial	Institutional
Open Space (OS)	Farm and Forest (RF)	Residential (R2) 2,000	Commercial Mixed Use 1 (CM1)	General Employment 1 (EG1)	General Industrial 1 (IG1)	Campus Institutional 1 (CI1)
	Residential 20,000 (R20)	Residential Multi- Dwelling 2 (RM 2)	Commercial Mixed Use 2 (CM2)	General Employment 2 (EG2)	General Industrial 2 (IG2)	
	Residential 10,000 (R10)	Residential Multi- Dwelling 4 (RM 4)	Central Commercial (CX)	Central Employment (EX)	Heavy Industrial (IH)	
	Residential 5,000 (R5)	Central Residential (RX)				

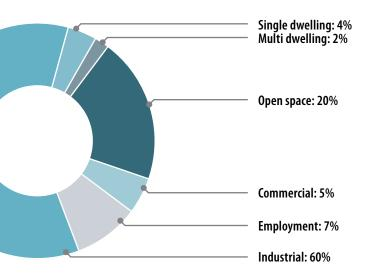
Each base zone has a general land use specification but also permits other uses. For example, agricultural uses are allowed within industrial zones. The base zone map does not represent existing land uses, rather the desired land use pattern set out in the goals and policies of Portland's 2035 Comprehensive Plan (2016). Appendix A presents tables that specify the allowed, limited, conditionally allowed and prohibited land uses within each base zone.

Table 2 shows the acreages of zones within each reach and in South Waterfront. The predominant zoning in the North Reach is industrial. In the Central Reach the predominant zones are commercial and multi dwelling residential. And in the South Reach the predominant zoning is open space. Figure 2 summarizes the total zoning in the Willamette Greenway.

Table 2: Acres per Zone by Willamette River Area

Total Acres	South Reach	South Waterfront	Central Reach	North Reach	Zone
60.0				60.0	CI1
5.8	5.8				CM1
52.3	52.3				CM2
106.8	0.0	69.1	37.6	0.0	СХ
1.1				1.1	EG1
150.8	25.0			125.8	EG2
50.7			50.7		ΕX
12.8			0.8	12.0	IG1
158.7				158.7	IG2
1,653.3	0.0		0.2	1,653.1	IH
608.6	408.1	0.3	32.0	168.2	OS
11.9	5.5			6.4	R5
0.6	0.6				R10
53.3	53.3				R20
57.2	42.9			14.3	RF
0.9	0.9				RM1
33.0	33.0				RM2
17.0	17.0				RM4
21.1			21.1		RX
3,055.8	644.3	69.4	142.5	2,199.7	Reach Total

Figure 2: Zoning in the Willamette Greenway



Willamette River Greenway Inventory – Goal 15 Update – Adopted December 16, 2020

OVERLAY ZONES

The source of this information is BPS's GIS zoning data (December 2018), which is used for Portland's official zoning maps. There are multiple overlay zones within the Willamette Greenway boundary; however, only the overlay zones that related to the Goal 15 inventory items are included on Map 3 (pages 18 and 19). Overlay zones are applied in conjunction with base zones. The applicable Goal 15 overlay zone regulations are defined in the Portland Zoning Code chapters 440, 475, and 480. The overlay zones often overlap one another. Two river overlay zones were established with the 2018 adoption of the Central City 2035 Plan; River Environmental (e) and River General (q*). The following overlay zones are represented along the Willamette River:

Greenway and River Overlay Zones

The Greenway and River Overlay Zones are intended to protect, conserve, enhance and maintain the natural, scenic, historical, economic, recreational qualities of the lands and water along the Willamette River. The greenway overlay zones as described below include: river natural, river general, river recreational, river industrial and river water quality.

- River Natural (n) Protects, conserves and enhances land of scenic quality or of significant importance as wildlife habitat.
- River General (g) Allows for uses and development that are consistent with the base zoning that allow for public use and enjoyment of the waterfront, and enhance the river's natural and scenic qualities.
- River General (g*) Same as River General (g) but applies only to Central Reach.
- River Environmental (e) Protects, conserves and enhances important natural resource functions and values while allowing environmentally sensitive development. The zone limits the impacts from development and vegetation maintenance on the natural resources and functional values contained within the overlay zone. Mitigation is required for unavoidable impacts and is intended to have no net loss of natural resource features or functions over time.
- River Recreational (r) Encourages river-dependent and river-related recreational uses that provide a variety of public access opportunities to and along the river, and enhances the river's natural scenic gualities.
- River Industrial (i) Encourages and promotes the development of river-dependent and river-related industries that strengthen the economic viability of Portland as a marine shipping and industrial harbor, while preserving and enhancing riparian habitat and providing public access where practical. Primary uses for these properties are river-dependent and river-related.
- River Water Quality (q) Protects functional values of water quality resources by limiting or mitigating the impact of development in the setback. The (q) overlay overlaps the greenway overlay zones.

Table 3 shows the acreages of greenway overlay zones within each reach and in South Waterfront. Some properties have more than one overlay zone applied. The primary overlay zone in the North Reach is (i), which is the industrial zone. In the Central Reach the predominant overlay zone is the (q*), which is the river general zone specific to the Central Reach. In the South Reach, the predominant overlay zones are (n) and (g) which are often combined with (g).

Environmental Overlay Zones

The environmental overlay zones protect natural resources and functional values identified by the City as providing public benefits. Environmental overlay zones are only applied in unincorporated urban areas along the Willamette River. Within Portland, greenway overlay zones protect natural resources along the Willamette River. The environmental overlay zones are as follows:

- Environmental Protection Overlay Zone (p) Provides the highest level of protection to the most important resources and functional values identified by the City. Development in this zone is only approved in rare and unusual circumstances. There are 20 acres of (p) overlay along the Willamette River located at Harborton Wetlands at the confluence with Multnomah Channel at the north end and across from Elk Rock Island at the southern boundary.
- Environmental Conservation Overlay Zone (c) Conserves important resources and functional values in areas where they can be protected while allowing environmentally sensitive urban development. There are 20 acres of (c) overlay along the Willamette River's South Reach.

Scenic Resource Overlay Zone

The Scenic Resource Overlay Zone, symbolized by an (s) on the zoning map, is used to implement the policies of the Central City Scenic Resources Protection Plan (2018) and Scenic Resources Protection Plan (1991). The s-overlay identifies where specific development standards for view corridors and scenic corridors are applied in relation to new development or redevelopment. There are 259 acres of (s) overlay in the greenway overlay zones; 208 acres in the North Reach, 10 acres in the Central Reach, 0 acres in South Waterfront and 41 acres in the South Reach.

Greenway Overlay Zones
eg*
er*
g
g*
gq
i
iq
n
nq
q
qr
r
r*

Reach Total



Table 3: Greenway/River Overlay Zone Acres

North Reach	Central Reach	South Waterfront	South Reach	Grand Total
	394		1,205	1,598
			201	201
295		140		435
	150		130	280
265				265
3,636				3,636
9				9
41				41
38				38
6				6
194				194
11				11
			8	8
4,496	543	140	1,544	6,723



Land Uses

The generalized existing land uses along the Willamette River are depicted in Map 4 on pages 20 and 21. This map shows how the land is currently being used as compared with the zoning map, which shows the desired land uses. Map 4 provides information about the following Goal 15 items:

- Item 1: Agricultural lands No land within the Willamette Greenway is currently being used for agricultural purposes. (Also see section on Zoning for a description of zones that allow agricultural uses.)
- Item 2: Aggregate excavation and processing Industrial uses that are specifically related to aggregate excavation or aggregate processing are noted on the maps.
- Item 3: Public recreation and access Parks and open spaces are public recreation areas that provide public access to the Willamette River. (Also see section on Recreation for information about trails, viewpoints and recreational needs.)
- Item 5: Timber resources No land within the Willamette Greenway is currently being used for timber resources. (Also see section on Zoning for a description of zones that allow farm/forest uses.)
- Item 9: Lands currently committed to industrial, commercial and residential uses - (This item is satisfied by information associated with Maps 2 and 3; what is shown on Map 4 is supportive.)
- Item 13: Other uses Other uses shown on the Land Uses map include office, institutional, utilities, vacant and other.

Table 4: Land Uses within Generalized Land Use Categories

Explanation of the Data on the Maps

The data was derived from Multnomah County tax assessor data and updated by BPS to reflect the actual but generalized uses of land in August 2018. This differs from Map 2 (Base Zones) and Map 3 (Overlay Zones), which show the zoning that allows particular land uses. Primary uses are depicted on the map, while accessory uses are included under the primary use. For example, a parking lot that serves as accessory to a restaurant is categorized as commercial. Table 4 explains what specific uses are included in each generalized land use category.

Table 5 summarizes the acres of each land use category by reach. In the North Reach, the predominant land use is industrial. Industrial uses that are located within the Willamette Greenway industrial overlay zone (i) are river-dependent or river-related uses. Examples include marine cargo terminals, ship repair yards, barge services, dredge facilities and U.S. Coast Guard facilities.

In the Central Reach, the predominant land use is commercial, multi-dwelling residential, parks and open space, industrial and vacant. Examples of land uses found in the Central Reach include condominiums and apartments and Governor Tom McCall Waterfront Park.

In the South Reach, the predominant land use is parks and open space, including Ross Island, Oaks Bottom and Powers Marine. There are also commercial, industrial and residential uses.

Although agriculture and timber uses are allowed in most of the base zones, there are no agriculture or timber land uses along the Willamette River in Portland.

Note: Does not include **Rights-Of-Way**

Industrial: 51%

Aggregate excavation/processing: 5%~

Category	Land Uses	Land Use Category	North Reach	Central Reach	South Waterfront	South Reach	Total
Aggregate Excavation / Processing	Asphalt production, cement/concrete production, sand/gravel extraction.	Aggregate Excavation/Processing	90.1			50.6	140.8
Auto Related	Car wash, automobile dealership, gas/oil station, automobile services center.	Auto Related	3.0			2.2	5.2
Commercial	Prevalent uses along the river: office, commercial condominium, garage/parking structure, parking lot, restaurant, store. Other uses: bank, bowling alley,	Commercial	43.6	24.9	26.5	67.2	162.3
	funeral home, general shop, health club, hotel, skating rink, lumber yard, medical office, motel, tavern, theater.	Industrial	1,478.0	7.7	8.6	77.9	1,572.1
Industrial	Prevalent uses along the river: general industrial, marine terminal, truck terminal, distribution, warehouse, wholesale, special purpose industrial.	Institutional	55.8	9.5		0.7	66.0
	Other uses: special purpose industrial, industrial office, mini storage, multi-story storage, showroom.	Multi Dwelling Residential		36.9	5.9	49.5	92.2
Institutional	Foster care, cemetery/mausoleum, church, day care, fraternal organization, adult home, nursing home, university, public building.	Parks Open Space	152.9	32.9	4.5	312.4	502.7
Multi-dwelling Residential	Prevalent uses along the river: Apartments, condominiums. Other uses: attached housing, manufactured home park.	Right of Way	0.5	1.9	1.7	14.2	18.3
Parks and Open Space	Park, golf course.	Single Dwelling Residential	3.0			50.5	53.5
Right of Way	Rail road, state highway.	Utility	75.7	1.6			77.3
Single Dwelling Residential	Detached housing, semi-detached housing.	Vacant	245.2	16.8	22.2	17.8	302.0
Utility	Power lines, natural gas pipes, pump stations.	Other	51.7	10.5		1.3	63.5
Vacant	Vacant, no development on property	Total	2,199.7	142.5	69.4	644.3	3,055.9
Other	Captures land uses that don't fit under one of the other categories. For example, Centennial Mills is owned by the Prosper Portland and is not currently being used, and it is not vacant; therefore, it is other .		·				•



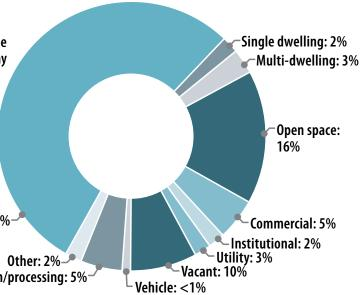


Table 5: Acres of Generalized Land Uses

Ownership

The property ownership shown on **Map 5**, on pages 22 and 23, and the list of owners in Appendix B provide information about the following Goal 15 items:

- **Item 10: Ownership of property** A list of all property owners is provided and corresponds with the numbers on the map.
- Item 10: Riparian rights For the purposes of this inventory, any property that has land located at or below the ordinary high water mark of the Willamette River is considered to have a riparian right. A list of properties considered to have a riparian right is provided in Appendix C.

Explanation of the Data on the Maps

OWNERSHIP

The data was derived from Multnomah County tax assessor data. The primary property owners are included in the list associated with **Map 5**. Docks associated with commercial and industrial properties are shown on this map. In some cases there is a second or third owner; however, those names are not included on the list. **Table 6** presents the top 10 property owners in the North, Central, South Waterfront district and South Reach. The largest property owners include the Port of Portland, City of Portland, and Ross Island Sand and Gravel. See Appendix B for the complete list of property owners.

RIPARIAN RIGHTS

For the purposes of the Willamette River Goal 15 inventory, riparian rights are defined as properties that have land at or below the ordinary high water mark of the Willamette River. Appendix C includes a list of all properties that are considered to have a riparian right.



Willamette River Greenway Inventory – Goal 15 Update – Adopted December 16, 2020

Table 6: Top 10 Property Owners by Area

	Owne	er	Map ID	Acres
	1.	PORT OF PORTLAND	229	547
	2.	CITY OF PORTLAND	230	455
	3.	EVRAZ INC NA	96	135
lch	4.	PORTLAND GENERAL ELECTRIC CO	231	77
North Reach	5.	SCHNITZER STEEL INDUSTRIES INC	265	74
rth	б.	SHIPYARD COMMERCE CENTER LLC	273	72
No	7.	UNIVERSITY OF PORTLAND	307	59
	8.	ATOFINA CHEMICALS INC	28	59
	9.	GUNDERSON INC	122	55
	10.	SILTRONIC CORP	277	53
	1.	CITY OF PORTLAND	230	36
	2.	OREGON MUSEUM OF SCIENCE &	208	16
	3.	MC CORMICK PIER CONDOMINIUM	180	10
ach	4.	FREMONT PLACE LP	105	7
Central Reach	5.	NBP RIVER DRIVE INVESTMENTS LLC	200	6
Itra	6.	OREGON STATE OF	211	5
Cen	7.	SHORELINE CONDOMINIUMS CONDOMINIUM ASSN	275	5
	8.	UNION PACIFIC RAILROAD COMPANY	305	5
	9.	AEGEAN CORP	11	4
	10.	RIVERPLACE CONDOMINIUM NO 1	252	4
	1.	Z R Z REALTY COMPANY	332	17
	2.	OREGON HEALTH & SCIENCE UNIVERSITY	207	16
nt	3.	THE LANDING AT MACADAM LLC	296	6
Waterfront	4.	PORTLAND CITY OF	230	5
ater	5.	RIVER FORUM LLC	248	4
	6.	T & E INVESTMENTS LLC	293	4
South	7.	MACADAM AVE EXCHANGE LLC	172	3
Š	8.	DUSSIN FAMILY HOLDINGS LLC	86	2
	9.	MERIWETHER CONDOMINIUMS OWNER ASSN	182	2
	10.	OREGON STATE OF	211	2
	1.	PORTLAND CITY OF	230	258
	2.	ROSS ISLAND SAND & GRAVEL CO	260	126
	3.	METRO	184	45
ach	4.	OAKS PARK ASSOCIATION	206	34
South Reach	5.	TRI-COUNTY METROPOLITAN	304	14
uth	б.	OREGON YACHT CLUB LTD	212	9
Sol	7.	RIVERRIDGE CONDOMINIUM OWNERS ASSN	254	7
	8.	OREGON STATE OF	211	б
	9.	WL-SKB JOHNS LANDING OWNER LLC	327	6
	10.	SELLWOOD HARBOR CONDOMINIUM OWNERS ASSN	271	5













Natural Resources

This map series includes existing natural resources and how these areas rank in terms of providing natural resource function. Map 6, on pages 24 and 25, depicts natural resource features including rivers, streams, wetlands, flood area and vegetation. Map 7, on pages 26 and 27, shows existing features that receive a relative rank as providing riparian corridor functions or wildlife habitat. In addition to the maps, the City has a Natural Areas Acquisition Strategy (2006) that identifies priority resource types and locations for acquisition. Combined, the maps and the Natural Areas Acquisition Strategy address the following Goal 15 elements:

- Item 6: Significant natural areas, scenic areas and vegetative cover All features that receive a rank as providing natural resource functions are significant.
- Item 7: Fish and wildlife habitat The features are ranked for functions that relate directly to fish and wildlife habitat, such as food web and forest patch size. Therefore, all features that receive a rank provide fish and wildlife habitat.
- Item 8: Areas of annual flooding and flood plains Flood area data for the 100-year flood plan and 1996 flood inundation are identified on Map 6.
- Item 11: Hydrologic conditions The bathymetry and floodplain represent hydrologic conditions of the Willamette River.
- Item 12: Ecologically fragile areas Special Habitat Areas are included on Map 7. These areas include unique, rare and declining habitat features in Portland.
- Item 15: Acquisition areas The Natural Areas Acquisition Strategy identifies resource types and general locations as priority acquisition areas (see page 9).

Explanation of the Data on the Maps

All of the data on Map 7 and 8 comes from the Natural Resources Inventory Update (June 2012), which was adopted by City Council in December 2012 as the factual basis for the Comprehensive Plan update. Table 7 presents a summary of the natural resource features in the Willamette River Greenway. The data is explained in the narrative following the table on page 9.

Table 7: Natural Resource Features by River Area

Features	Acres	Miles
Greenway	6,725	
River (acres)	3,311	23
Swan Island Channel		2
Ross Island Channel		2
Stream/Drainageway-Open Channel		2



	North Reach	Central Reach	South Waterfront	South Reach	Total
River (miles)	12.3	2.8	0.4	7.2	22.7
Stream (linear feet)	8,007	0	68	1,508	9,583
Wetlands	50	0	0	96	146
Flood Area					
vegetated	231	11	8	286	536
non-vegetated	380	42	26	148	597
open water	2,096	328	67	820	3,311
Reach total	2,707	381	101	1,253	4,442
Vegetation					
Forest	162		1	262	424
Woodland	71	9	2	67	148
Shrubland	127	7	5	48	186
Herbaceous	153	21	2	57	233
Reach Total	513	36	10	434	992

Natural Resource Features


RIVER BATHYMETRY

River depth, or bathymetry, is derived from the U.S. Army Corps of Engineers survey information (2011). The bathymetry is mapped from the ordinary high water mark. Shallow water areas provide important habitat for water fowl and provide resting, feeding and hiding spots for migrating fish, including Endangered Species Act (ESA)-listed salmon.

STREAMS

Stream data is derived from Metro RLIS data and updated by BPS. The streams on the west side of the Willamette River flow through steep ravines on their way to the river. Most of these streams also pass through pipes or culverts before entering the river. On the east side, urban development has buried most of the streams once known to exist. The exceptions are the Columbia Slough, located in North Portland, and Johnson Creek, located in Southeast Portland. Both the Columbia Slough and Johnson Creek confluences provide habitat for ESA-listed fish.

Willamette River Greenway Inventory – Goal 15 Update – Adopted December 16, 2020



WETLANDS

Wetland data is derived from the National Wetlands Inventory, maintained by the Oregon Department of State Lands. Wetland data is updated by BPS based on wetland delineations of federal, state or city permits. In the North and Central reaches of the Willamette River there are few remaining wetlands; most have been filled for development. Notable exceptions are the Terminal 5 Forest Wetland and Harborton Wetlands, both located in North Portland. In the South Reach, Oaks Bottom is a large protected wetland within the floodplain. Wetlands are important habitat areas and provide a host of functions, including storing flood water, filtering pollutants and cycling nutrients.

FLOOD AREA

There are two sources for flood area data. The 100-year floodplain is derived from Federal Emergency Management Agency's (FEMA) Flood Insurance Rate Maps used for the National Flood Insurance Program. The 1996 flood inundation area is derived from the U.S. Army Corps of Engineers digitized aerial maps of the 1996 flood in the Willamette Valley. The flood area in the Greenway overlays is largely contained within the Willamette River's banks; however, there are locations where large floods can overtop the banks, including on the east side of the North Reach just south of the PGE power line corridor. Not only does the floodplain provide attenuation of flood water, but the vegetated floodplain contributes nutrients.



VEGETATION

Flood Area

The vegetation data is derived from aerial photography and is maintained by BPS. Patches of contiguous vegetation that are at least ½ acre in size are mapped and classified as forest, woodland, shrubland or herbaceous. Depending on the vegetation type and proximity to a river, stream, wetland or flood area, the vegetation provides different functions like microclimate and shade, food web and trapping sediments. Forest and wetland patches 2 acres in size or larger also provide significant wildlife habitat.

Figure 4 summarizes the natural resource features within the Greenway/River overlay zones. Roughly half of the area is the Willamette River. On land, more than half is developed, and the remainder is vegetated or contains wetlands.

Natural Resource Ranks

COMBINED RELATIVE RANKS

The Riparian Corridor and Wildlife Habitat GIS models are used to rank natural resource features based on the functions provided. The GIS models were adopted by the City Council as part of the factual basis for the Portland Comprehensive Plan Update and are constantly maintained by BPS. The combined ranks depict all features that provide at least one riparian corridor or wildlife habitat function (e.g., shade, nutrient cycling, food web, interior habitat area). The ranks are relative to each other, meaning a high ranked feature provides more functions than a medium ranked feature; and a low ranked feature provides more functions that a feature that receives no rank. Any feature that receives a rank of high, medium or low by the GIS models is a significant natural resource. **Table 8** summarizes the acres of ranked natural resources within the Willamette River Greenway sections.

Figure 4: Acres of Natural Resource Features along the Willamette River

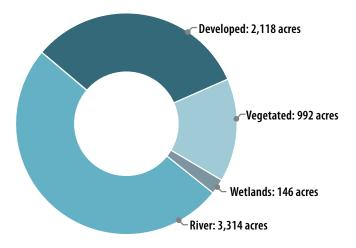


Table 8: Natural Resource Inventory CombinedRelative Ranks (acres)

Relative Rank	North Reach	Central Reach	South Waterfront	South Reach	Total
High	2,303	343	74	1,197	3,917
SHA (High)	40			13	53
Medium	251	51	13	104	419
Low	377	29	24	91	521
No Rank	1,527	119	29	140	1,815
Total	4,497	544	140	1,544	6,724

SPECIAL HABITAT AREAS

Special Habitat Areas (SHA) are features that are unique, rare or declining in Portland. The criteria for designating SHAs was adopted by City Council as part of the factual basis for the Portland Comprehensive Plan Update and is maintained by BPS. SHAs in the Greenway/River overlays include: habitat, like the Willamette River, critical to ESA-listed species; unique corridors that connect habitats such as the PGE power line corridor between the Willamette River and Smith and Bybee Wetlands; Ross Island, which provides habitat for migratory birds including bald eagle; Oaks Bottom, which is a complex of multiple habitats from wetland to oak to bottomland hardwood forest; and all Willamette River bridges, which can be used for nesting by peregrine falcons. Appendix D lists the criteria used to designate SHAs.

Natural Area Acquisition Strategy

In 2006 the Portland City Council adopted a citywide Natural Area Acquisition Strategy prepared by the Bureau of Parks and Recreation. The acquisition strategy provides a vision for protecting a healthy connected system of natural areas in Portland, outlines a general approach and highlights priority actions to achieve that vision. The protected system of natural areas should consist of green ribbons along major waterways and feature large natural area parks and preserves, providing access to nature from neighborhoods and trails. The Bureau of Environmental Services partners with Parks and Recreation to acquire properties that have important watershed health and stormwater management benefits.

The acquisition strategy provides examples of the kinds of resources that should be considered for acquisition such as oak/madrone habitat remnants on the bluffs, riparian cottonwood and Oregon ash forests, and beaches and mudflats. The acquisition strategy identifies Harborton Wetlands, the South Rivergate Power Line Corridor, Ross Island, lands around Oaks Bottom and the western riverbank south of Powers Marine as priority acquisition areas.

Recreation

Map 8, on pages 28 and 29, shows public parks and open spaces, public docks and boat launches, scenic views and the Willamette Greenway Trail and other trails, which are briefly described below. This section also summarizes recreational shortfalls touching on acquisition for recreational purposes and other needs. In total, the following Goal 15 items are covered:

- Item 3: Public recreation and access All parks and open spaces, the Willamette River, public docks and boat launches, and the Willamette Greenway trail are public recreation sites and provide access to the Willamette River.
- Item 6: Scenic areas Willamette Greenway viewpoints and view corridors and the scenic resources views and drives are the identified scenic areas.
- Item 13: Recreational needs The discussion summarizes recreational needs as set forth in Goal 8, and additional detail is provided in the plans that are referenced within the summary.
- Item 15: Acquisition areas The discussion summarizes acquisition areas, and additional detail is provided in the plans that are referenced in the summary.

Explanation of the Data on the Maps

PARKS AND OPEN SPACES

The data was derived from Multnomah County RLIS zoning and ownership data that is maintained by Portland Parks and Recreation. There are 19 public parks and open spaces totaling 501 acres. From north to south these include: Kelley Point Park, Cathedral Park, Open Meadows Property, Willamette Cove, Harbor View Property, McCarthy Park, Eastbank Esplanade, Tom McCall Waterfront Park, South Waterfront Greenway Central District, Willamette Greenway Trail, Springwater Corridor Trail, Willamette Park, Cottonwood Bay, Oaks Bottom, Ross Island Natural Area, Willamette Moorage Park, Sellwood Riverfront Park, Ira Powers Marine Park and Peter Kerr Property. These parks and open spaces represent diverse types of recreation, from passive to active, from river-related to non-river related. Examples of activities at these parks include boating, fishing, walking, birding, picnicking

and spaces for community events like concerts. All take advantage of their location by the Willamette River. Some have specific plans (see Recreational Needs section below) that detail existing and future conditions, improvements and activities. There are natural areas that are privately owned that are not shown on this map.

WILLAMETTE RIVER, PUBLIC DOCKS AND BOAT LAUNCHES

The Willamette River is the largest open space in the Willamette River Greenway. The Willamette River is navigable and classified as waters of the state. The public has the right to use the river and land located below the ordinary high water mark, in accordance with state law. Public docks and boat launches are facilities that are nearly all owned or managed by the City to allow the public to access the Willamette River. Portland Parks and Recreation and BPS maintain the data identifying the location of public docks and boat launches. There are 11 publicly owned and/or maintained docks, ramps and boat launch areas. They are located at Kelley Point Park, Cathedral Park, Swan Island Lagoon, McCarthy Park, Duckworth Dock by the Eastbank Esplanade, Fire Dock, Holman Dock, Riverplace Marina, Willamette Park, Willamette Moorage Park, and Sellwood Riverfront Park. Other privately owned docks in Portland, which do not appear on the map, provide additional places for the public to launch watercrafts.

WILLAMETTE GREENWAY VIEWPOINTS AND VIEW CORRIDORS

The Willamette Greenway Plan (1987) identifies existing viewpoints and view corridors and identifies a number of locations where viewpoints are to be provided as part of new development projects. The purpose of the viewpoints is to furnish locations where the public can sit and enjoy nature and the built environment along the Willamette River. Viewpoints and view corridors are implemented through requirements in the Portland Zoning Code.

There are 23 rights-of-ways designated as Greenway View Corridors. These corridors are intended to provide visual access to the river and allow the public to enjoy its scenic qualities even when at some distance from the river. Public rightsof-way that are identified as view corridors are protected.



Scenic resources are documented in the Central City Scenic Resources Protection Plan (2018) and and Scenic Resources Protection Plan (1991). Scenic resources include views of the Portland skyline, area mountains, bridges or the river, as well as scenic drives, such as Terwilliger Boulevard, and specific features, like the Chinatown Gateway. These resources are generally located in parks, along trails or in public rights-of-way.

There are no parks, recreation and open spaces public acquisition sites shown on Map 8. The City of Portland is not currently actively acquiring property within the Willamette River Greenway. However, the City occasionally pursues acquisitions as opportunities arise.

WILLAMETTE GREENWAY TRAIL

Map 8 shows the Willamette Greenway Plan (1987) adopted trail alignment that appears in the official zoning maps and indicates which trail sections are built on both sides of the river. The analysis of which segments are built is the result of a study done by Portland Parks and Recreation (PPR) in 1999 and then updated in 2001. At that time Parks found that there are approximately 16 linear miles of built trail with an additional 9 linear miles of proposed trail. This information was updated in 2006 when City Council approved a Recreational Trails Strategy, a longrange regional trail system plan, which identifies gaps in the Willamette Greenway Trail system and makes eliminating these gaps a top priority. The existing trail segments can serve recreational and transportation purposes for walking, rolling and bicycling as well as visual and scenic access to the river. In some locations the trail provides physical access to the river. Current data on built and proposed miles of trails is below (Table 9).

Trail Miles	North Reach	Central Reach	South Waterfront	South Reach	Total
Built	3.6	6.4	0.7	6.9	17.6
Proposed	5.8	0.9	0.9	1.7	9.2
Reach Total	9.4	7.3	1.6	8.5	26.9





Table 9: Willamette Greenway Trail System



Willamette River Greenway Inventory – Goal 15 Update – Adopted December 16, 2020

Recreational Needs Summary

Oregon Statewide Planning Goal 8: Recreation Needs requires that jurisdictions inventory existing and future demand by citizens and visitors for recreational areas, facilities and opportunities, and complete planning to address recreational needs. The City was acknowledged by the State for compliance with Goal 8 in 1981.

In addition to compliance with Goal 8, the City has completed citywide, geographically based and resource-specific plans that address the recreational needs of community members and visitors within the Willamette River Greenway. All documents were developed with public participation and subsequent approval by City Council. The plans provide recommendations to the City and its partners for future recreational improvements and potential acquisitions. For acquisition, the emphasis is on additional land acquisition in conjunction with existing parks and open space resources, completion of the Willamette Greenway Trail, and the creation of new parks facilities and activities especially in the downtown core. Below is a summary of the recreational needs identified within each of the relevant city plans.

WILLAMETTE RIVER RECREATION AND RESTORATION STRATEGIES

Key strategies that guide the City's approach to recreation and restoration on and near the Willamette River include:

Willamette River Recreation Strategy – Public Boating Facilities (2012)

- Increase Portlanders' enjoyment of, and direct experience with, the Willamette River.
- Bring people closer to the river to foster an improved understanding of river history, economy, and ecology.
- Manage recreation in concert with other City priorities to secure a net improvement in river health by reducing or eliminating historic hazards for threatened fish and wildlife, and protecting high-value habitat.
- Provide for safe, enjoyable, and valuable on-water recreational experiences for all users.

Natural Areas Restoration Plan (updated 2015)

The overarching goals for the restoration plan are:

- Contribute to the biological diversity of the Portland metropolitan region.
- Preserve and improve the ecological health of natural areas.

The restoration plan focuses on the following management strategies:

- Establish a predominance of native vegetation (removal of invasive plant species)
- Implement watershed-based salmon recovery
- Preserve and restore biological diversity
- Follow best management practices to enhance water quality
- Ensure monitoring and adaptive management

Areas with the greatest potential for meeting restoration goals:

- Oaks Bottom Wildlife Complex includes the wildlife refuge, Oaks Crossing, the Springwater Corridor along the river, and Ross Isalnd natural areas; 254 acres managed by PPR.
- South Portland Riverbank Properties -includes westside natural area parks and properties managed by PPR from Cottonwood Bay south to Powers Marine Park.



APPROVED RECREATION AND NATURAL RESOURCE MASTER PLANS

The plans listed below document specific recommendations for public recreation properties within the Willamette River Greenway. In general, these plans call for improving existing parks, recreation facilities, trails and open spaces to maintain and increase access to and along the Willamette River.

North Portland Greenway Trail Alignment Plan (2013) Establish a 10.5 mile trail alignment corridor from Eastbank Esplanade to Kelley Point Park, developed in segments with estimated implementation costs.

Willamette Park Redevelopment and Phasing Plan (2012) Develop a long-term concept and a short-term improvement plan to enhance this riverfront park, including but not limited to improved park circulation, riverbank restoration and increased access to the water, (e.g. new boat launch).

Willamette Cove Trail Refinement Report (2010) Establish a multi-use Willamette Greenway Trail alignment through the natural area.

trails and viewpoints.

OTHER RELEVANT PLANS AND REPORTS

Eastbank Crescent Riverfront Plan (2017) A plan for recreation and improved fish and wildlife habitat in the Central Eastside/OMSI area.

Central City Potential Swimming Beach Sites Study (2016) An evaluation of five potential public beach sites.

River Recreation Strategy - Public Boating Facilities (2012) A vision for Willamette River water-based recreation and strategies for enhancing riverrecreation (e.g. improvements to specific boat docks).

funding mechanisms.

Willamette Greenway Plan (1987) Policies, a concept and land use controls that define the Willamette River Greenway, including the Greenway Trail, viewpoints and view corridors, and access paths.

Cathedral Park Master Plan (2009) Upgrade and renovate park features and amenities, including but not limited to creating universally accessible pathways and providing a light watercraft launch.

Governor Tom McCall Waterfront Park Master Plan (2003) Enhance access to the river and improve public spaces for public enjoyment and event use.

Oaks Bottom Wildlife Refuge Master Plan (1988) This natural resource management plan addresses Improving public accessibility and alignments of

Other plans that assess recreational needs and make recommendations for improvements within the Willamette River Greenway are listed below.

Recreational Trail Strategy (2006) Prioritizing trail implementation to eliminate gaps in the Willamette River Greenway Trail; identifies possible

Historic and Cultural Resources

Sites listed in the Historic Resources Inventory, historic landmarks and historic districts are shown on **Map 9** on pages 30 and 31. In addition to the maps, the Cultural Resources Analysis Report provides a description of the cultural resources in the Willamette River Greenway. Combined, the maps and summary of cultural resources address the following Goal 15 items:

- Item 4: Historical and archaeological sites Historic landmarks and districts are shown on the map. There are no archaeological sites in the Willamette Greenway; cultural resources are described in text.
- Item 15: Acquisition areas The City has not identified any historic or cultural sites or structures for acquisition.

Explanation of the Data on the Maps







HISTORIC RESOURCE INVENTORY

The data was derived from the 1984 citywide Historic Resources Inventory (HRI). This inventory of potential resources of historic and archaeological significance, including properties within the Willamette River Greenway, was adopted by the Portland Historic Landmarks Commission. Being listed in the HRI is not a true historic designation. Since 1984, dozens of properties have been removed from the list through property owner requests and because of (re)development. Inventoried sites do not have regulatory protections, other than a 120-day demolition delay period. See Appendix E for the list of Historic Resources Inventory sites within the Willamette River Greenway.

HISTORIC DISTRICTS

The data was derived from the National Register of Historic Places. The Oregon State Historic Preservation Office (SHPO) maintains a statewide database of National Register properties. In the Willamette River Greenway area there are two historic districts: Skidmore/Old Town and Yamhill. The former is also designated as a National Historic Landmark. Given the historic significance of these districts, the City adopted specific zoning code regulations and design guidelines and requires land use reviews and public hearings for properties where alterations or redevelopment are proposed.

HISTORIC LANDMARKS

There are two types of historic landmarks; local or "Portland" landmarks designated by the City and National Register properties. The landmarks data was derived from the National Register of Historic Places and the City of Portland records. The City requires land use reviews and has zoning regulations for specific alterations and redevelopment associated with historic landmarks. Local and National Register historic landmarks are generally treated the same in the zoning code, with the notable exception of demolition review, which only applies to National Register properties. Within the Willamette Greenway boundary, there are a variety of historic landmarks, including the St. Johns Bridge, the U.S. Blueback Submarine, Albers Mills, a PGE Substation, St. John's Episcopal Church, and a pioneer church. See Appendix F for a list of historic landmarks within the Willamette River Greenway.

Cultural Resources

The Willamette River and adjacent area has long been, and continues to be, of cultural importance to Native Americans for hunting and gathering, transportation and commerce. The Cultural Resources Analysis Report for the Portland Harbor Superfund Site (2005) provides some understanding about Native American history and cultural resources pre-European American contact, with specific focus on the North Reach section of the Willamette River Greenway area. The following information is from the 2005 report.

There is no consensus regarding the first settlement in the Pacific Northwest, but it probably dates no later than 10,000 to 12,000 years ago. Artifacts have been found in the Willamette Valley from this period. Human settlement within the Portland Basin was highly likely to have occurred 6,400 to 10,000 years ago, but there is no conclusive evidence. There is evidence of Native American occupation along the Columbia River near the mouth of the Willamette River beginning about 3,000 years ago. There are no confirmed Native American archaeological sites within the Willamette River Greenway boundary in the North Reach area. However, based on predictive modeling results from the 2005 report, it is probable there were Native American settlements in the Portland Harbor. In addition, knowledge gained from artifact collectors (1946-72) support the likelihood of settlements along the Willamette River. Locations identified by collectors include the confluence of the Multnomah Channel and Willamette River, near the St. Johns Bridge, at the base of Waud Bluff and on Swan Island.

Some Tribes retain treaty rights to salmon and other fish including lamprey, not only as a source of food but also as part of their culture and spirituality. Wetlands in this region are also culturally important because wetlands support wapato, a harvested item that was traded between Chinookans in the Portland Basin and other Native peoples at the coast. The only known location that currently supports wapato is a small riverine wetland located in the Swan Island Lagoon. Native vegetation was also gathered for food and tools.

In addition to the Native American cultural resources described above, there are historic resources and possibly archeological sites beyond the North Reach section in the Willamette River Greenway boundary.



References

CITY OF PORTLAND, OREGON

Bureau of Planning and Sustainability

2035 Comprehensive Plan (2018) Central City 2035 (2018) Central City 2035 Scenic Resources Protection Plan (2018) Central City 2035 Willamette River Central Reach Natural Resources Protection Plan (2018) Portland Zoning Code (2018), www.portlandonline.com/auditor/index.cfm?c=28148 Scenic Resources Protection Plan (1991), www.portlandoregon.gov/bps/article/89965 Willamette Greenway Plan (1987), www.portlandoregon.gov/bps/article/59067 Willamette River Natural Resources Inventory (2014)

Bureau of Parks and Recreation

Approved recreation and natural resource management plans and other plans and reports are listed on page 11. Three other relevant resources are listed below.

Natural Areas Acquisition Strategy (2006), www.portlandoregon.gov/shared/cfm/image.cfm?id=130583 Vision 2020 Plan (2001) Parks Vision 2020 Progress Report (2009)

Office of Healthy Working Rivers

River Recreation Strategy – Public Boating Facilities (2012)

OTHER

Archaeological Investigations Northwest, Inc., Portland, Oregon

Cultural Resource Analysis Report for the Portland Harbor Superfund Site, Portland, Oregon. (2005)

Mapped Data Sources

Data Layer	GIS Data Source
100-Year Flood Plain	Federal Emergency
1996 Flood Inundation Area	U.S. Army Corps of
Aerial Photography	Spencer B. Gross, Ir
Assessor Data	Multnomah Count
Base Zones	City of Portland, Ol Official Zoning Ma
Bathymetry	City of Portland, Bu Bureau of Technolo
Boat Docks	City of Portland, Bu
Existing Land Use	Multnomah Count Bureau of Planning
Freeways	Portland Bureau of
Historic Landmarks	City of Portland, Bu
Historic Resource Inventory	City of Portland, Bu
Land Ownership	Multnomah Count City of Portland, Bu
Natural Resources Inventory Combined Ranks	City of Portland, Bu
Overlay zones	City of Portland, Ol Official Zoning Ma
Parks and Open Spaces	Metro Data Resour Bureau of Planning
Plan Districts	City of Portland, Ol Official Zoning Ma
Public Boat Launches	City of Portland, Bu
Railroads	Metro Data Resour
Rivers and Lakes	Metro Data Resour
Scenic Views	City of Portland, Bu
Scenic Drives	City of Portland, Bu
Streets	Portland Bureau of
Streams and Drainageways	City of Portland, Bu
Trails	City of Portland, Bu
Taxlots	Multnomah Count
Vegetation	City of Portland, Bu
Wetlands	City of Portland, Bu
Willamette Greenway Trails	City of Portland, Po Planning and Susta
Willamette Greenway View Corridors	City of Portland, Bu
Willamette Greenway Viewpoints	City of Portland, Bu

and Year of Recent Update

xy Management Association (FEMA), 2018

Inc., 2017

ty Assessment and Taxation, 2018

R, Bureau of Planning and Sustainability,

aps, 2018

ureau of Environmental Services, 2001; City of Portland logy Services 2017

ureau of Planning and Sustainability, 2018

ty Assesment and Taxation data updated by City of Portland, g and Sustainability, 2018

of Transportaion data, 2013

ureau of Planning and Sustainability, 2018

ureau of Planning and Sustainability, 1984

ty Assessment and Taxation (some information updated by

ureau of Planning and Sustainability, 2018

ureau of Planning and Sustainability, 2018

R, Bureau of Planning and Sustainability, aps, 2018

rce Center RLIS data updated by City of Portland,

ig and Sustainability, 2018

R, Bureau of Planning and Sustainability,

aps, 2018

ureau of Planning and Sustainability, 2018

rce Center RLIS data, 2018

rce Center RLIS data, 2018

ureau of Planning and Sustainability, 2018

ureau of Planning and Sustainability, 2018

of Transportation data, 2018

ureau of Planning and Sustainability, 2018

ureau of Planning and Sustainability, 2018

ty Assessment and Taxation, 2018

ureau of Planning and Sustainability, 2018

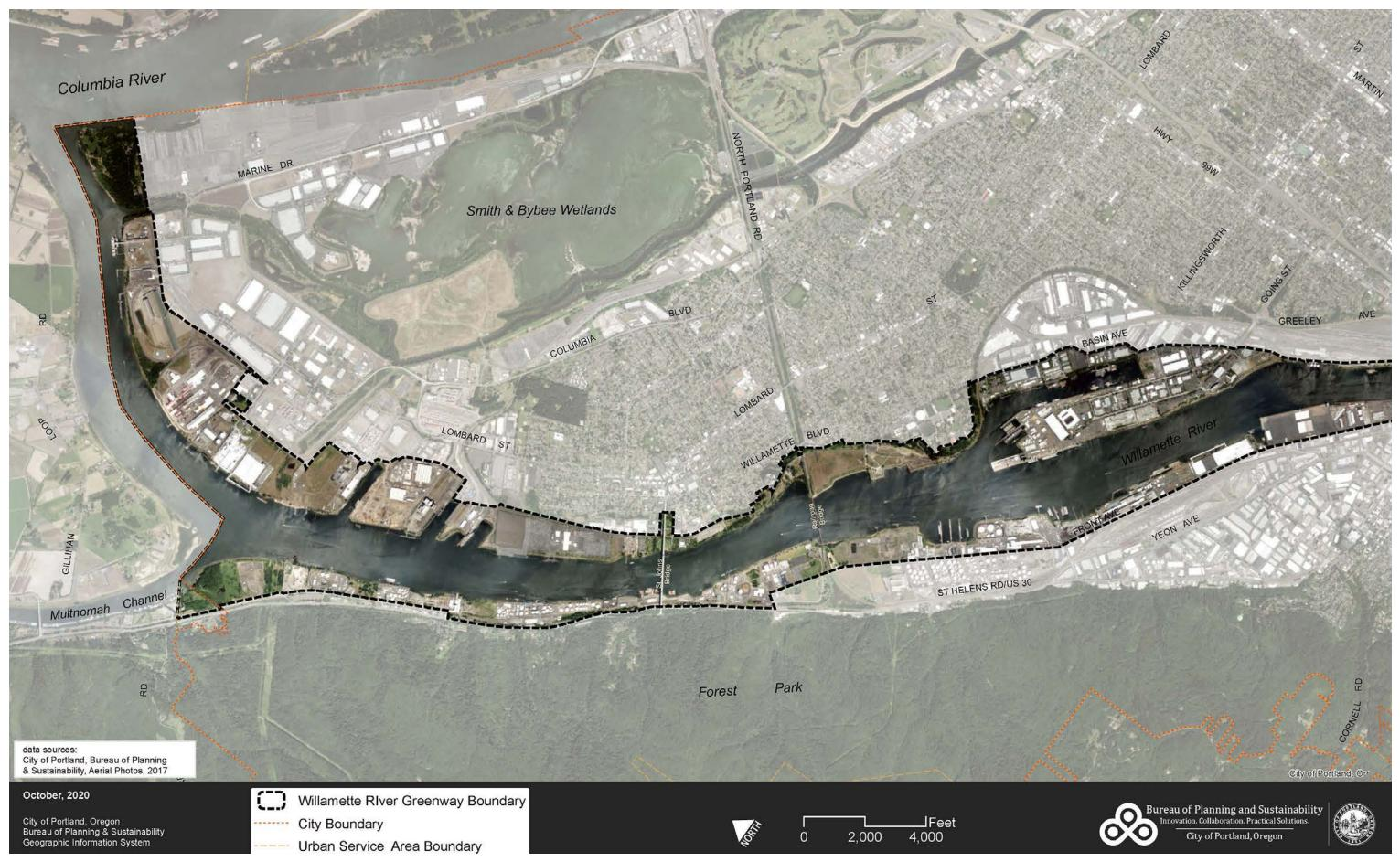
ureau of Planning and Sustainability, 2018

ortland Parks and Recreation and Bureau of tainability, 2018

ureau of Planning and Sustainability, 1988 & 2018

ureau of Planning and Sustainability, 1988 & 2018

Map 1: Aerial Photo



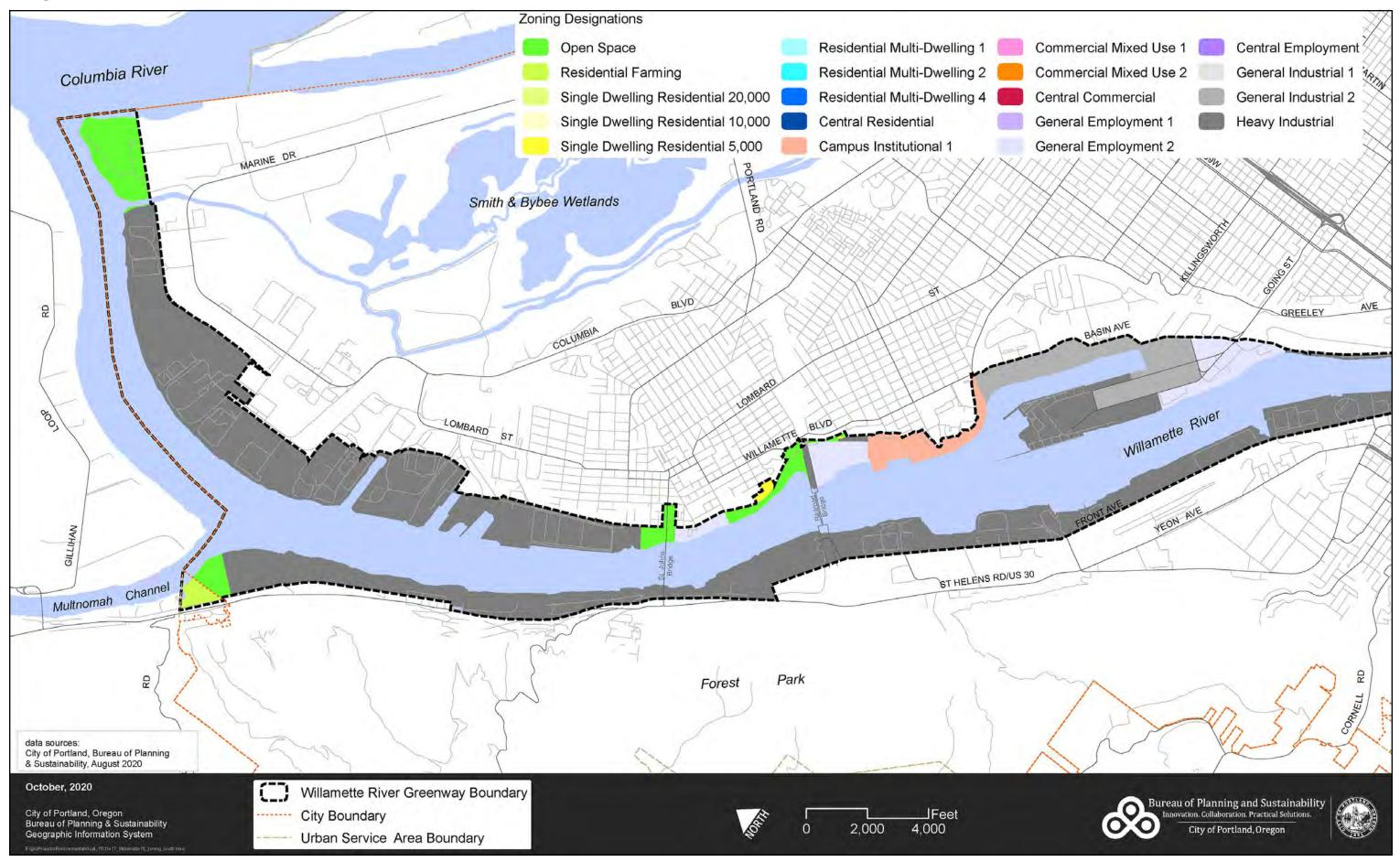
Willamette River Greenway Inventory – Goal 15 Update – Adopted December 16, 2020



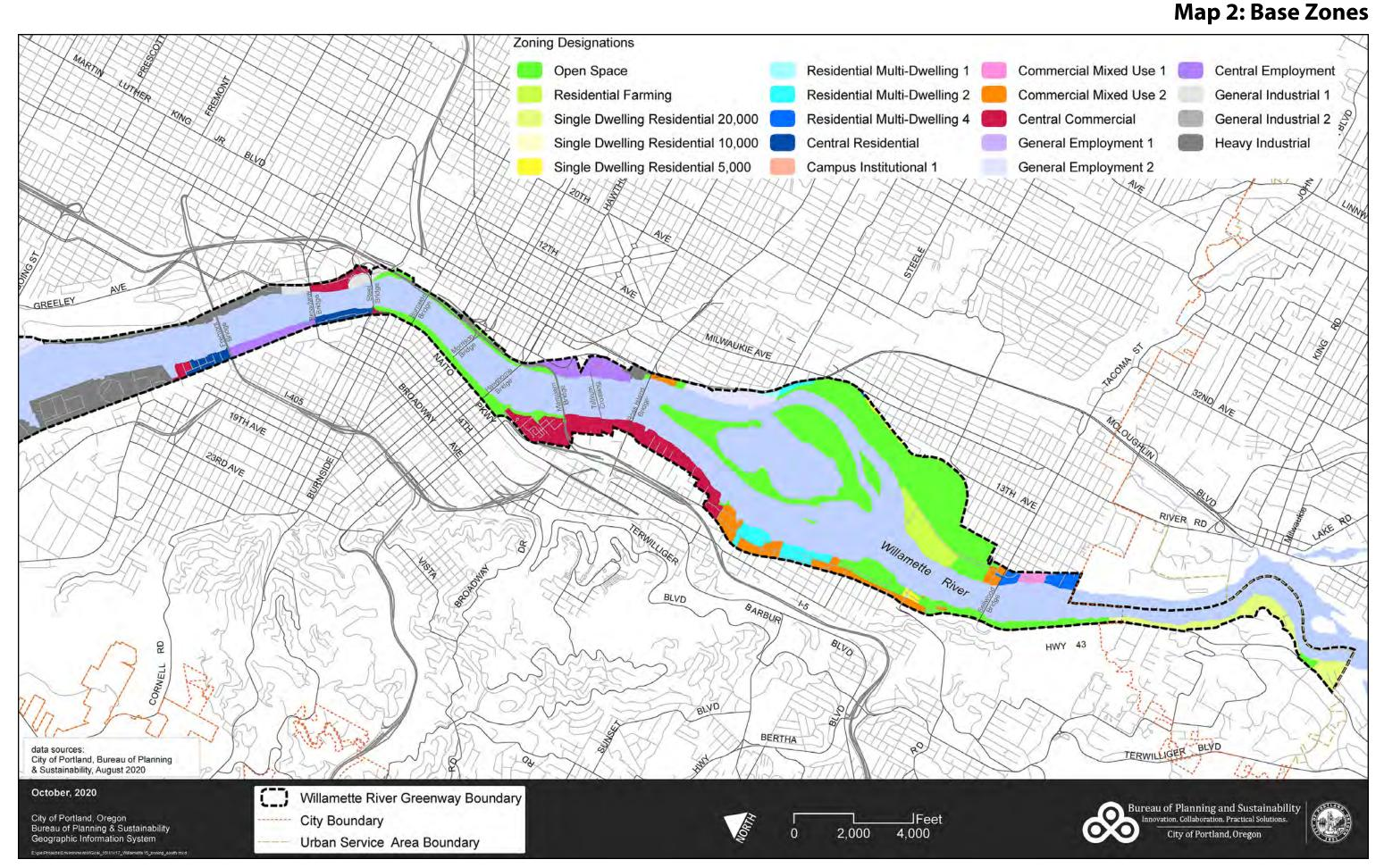
Willamette River Greenway Inventory – Goal 15 Update – Adopted December 16, 2020

Map 1: Aerial Photo

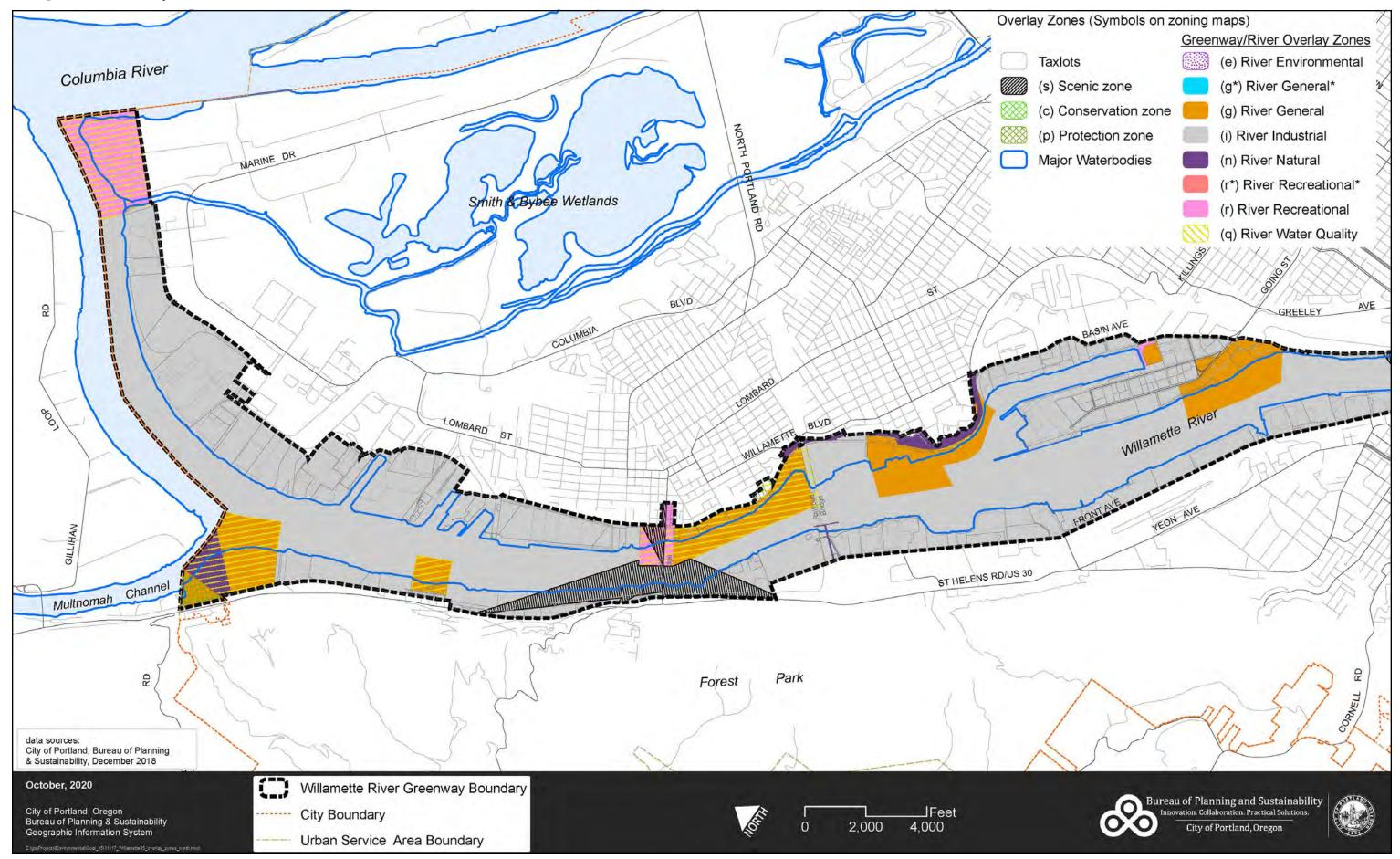
Map 2: Base Zones



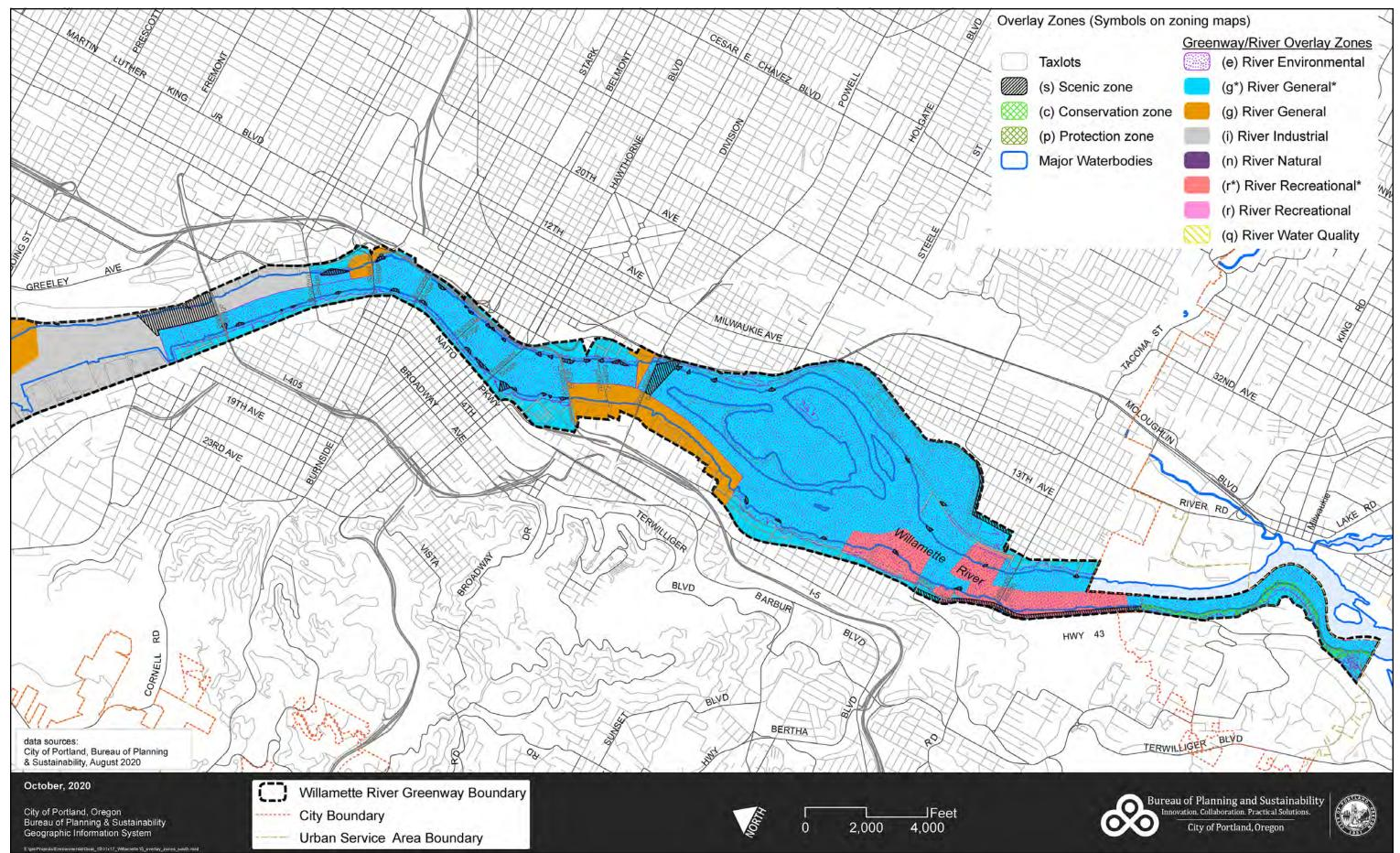
Willamette River Greenway Inventory – Goal 15 Update – Adopted December 16, 2020



Map 3: Overlay Zones



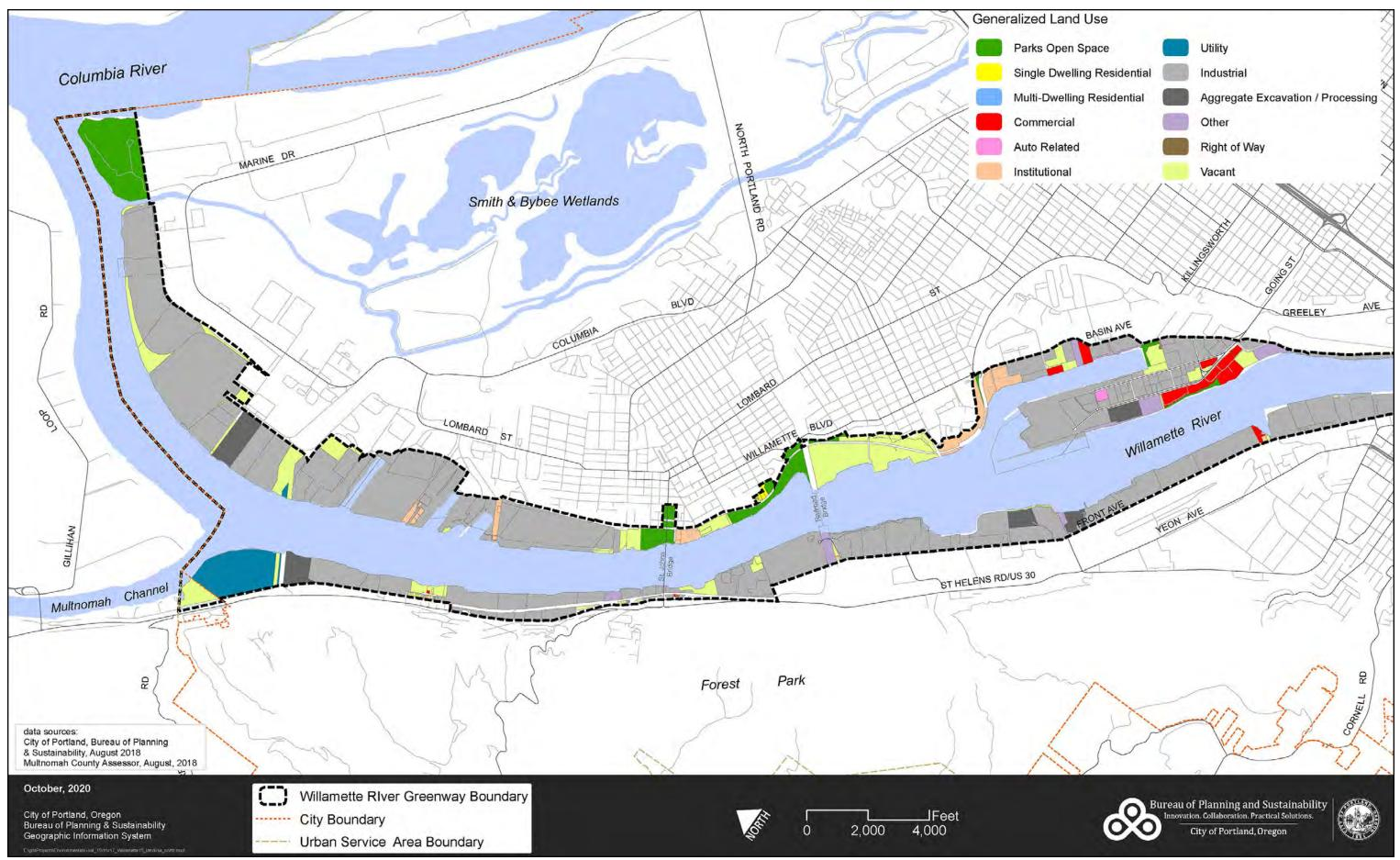
Willamette River Greenway Inventory – Goal 15 Update – Adopted December 16, 2020



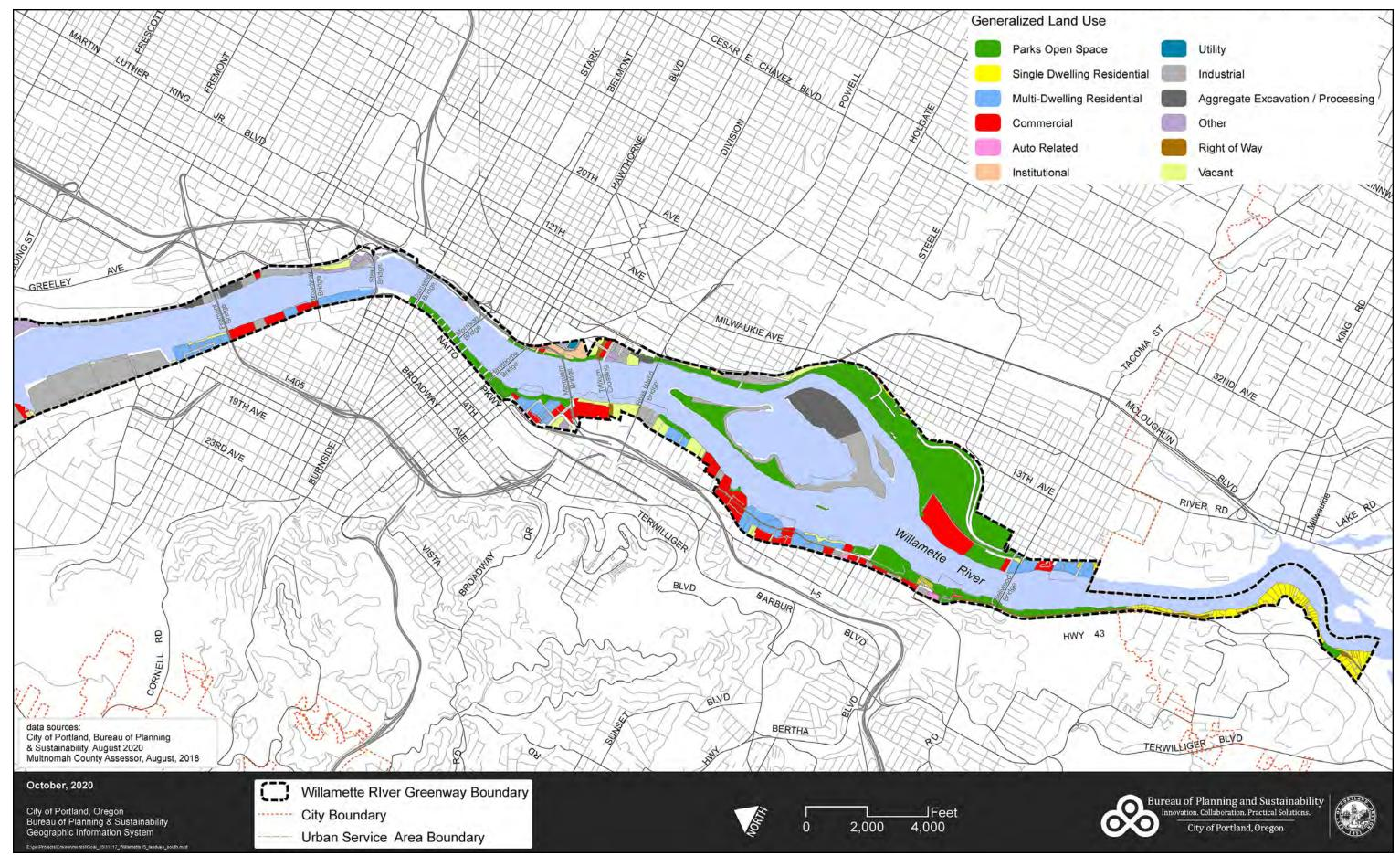
Willamette River Greenway Inventory – Goal 15 Update – Adopted December 16, 2020

Map 3: Overlay Zones

Map 4: Land Use

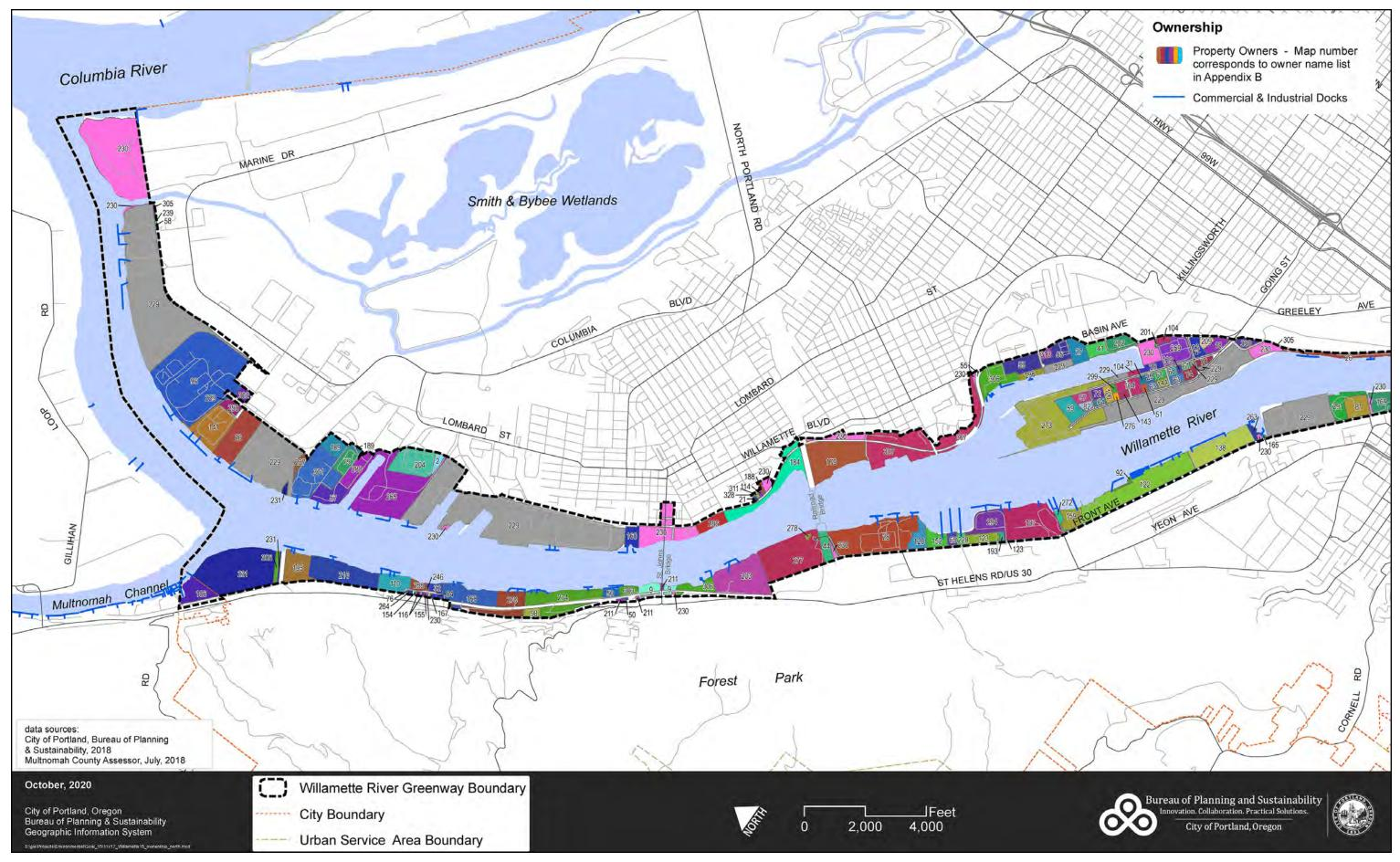


Willamette River Greenway Inventory – Goal 15 Update – Adopted December 16, 2020

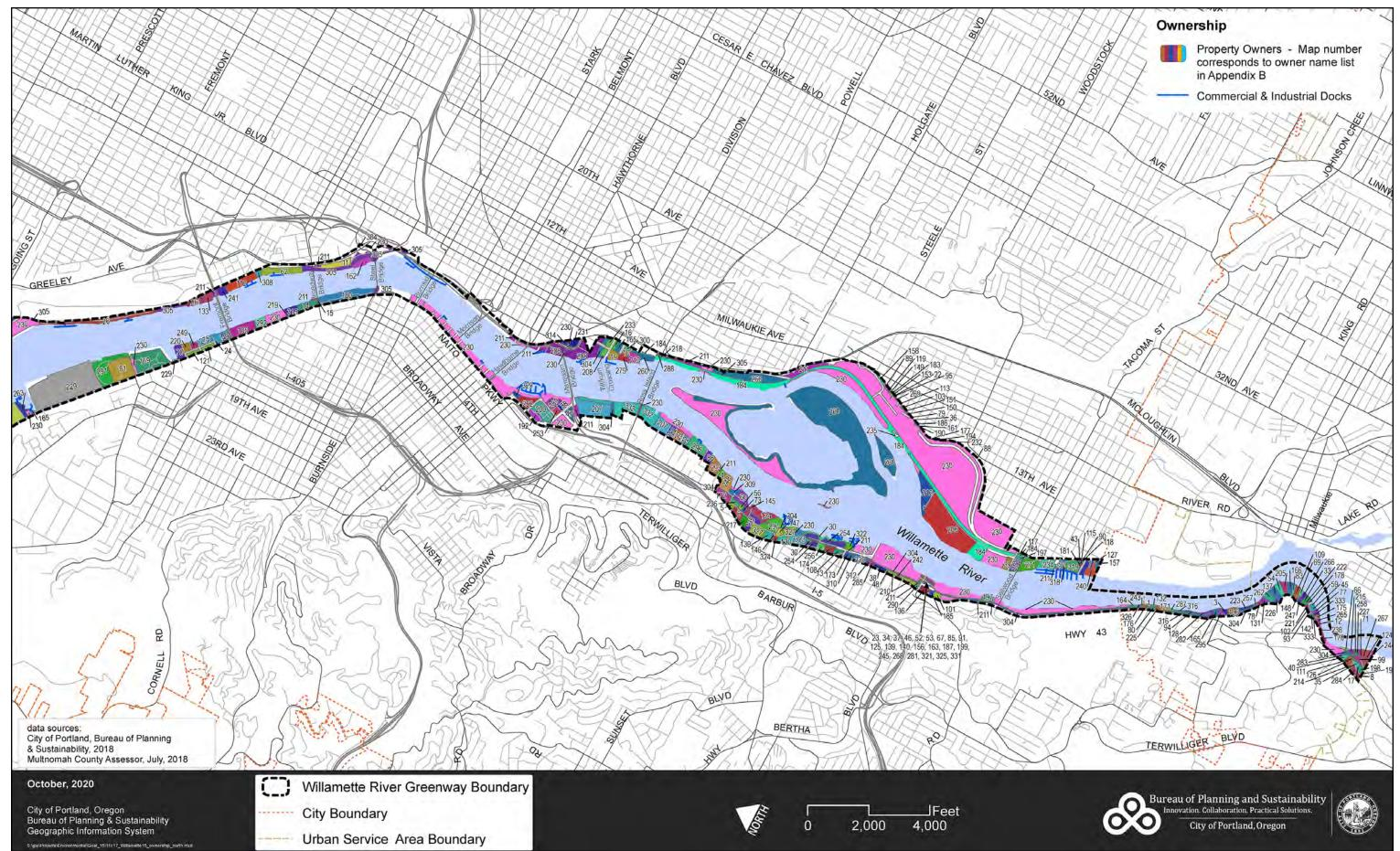


Map 4: Land Use

Map 5: Ownership



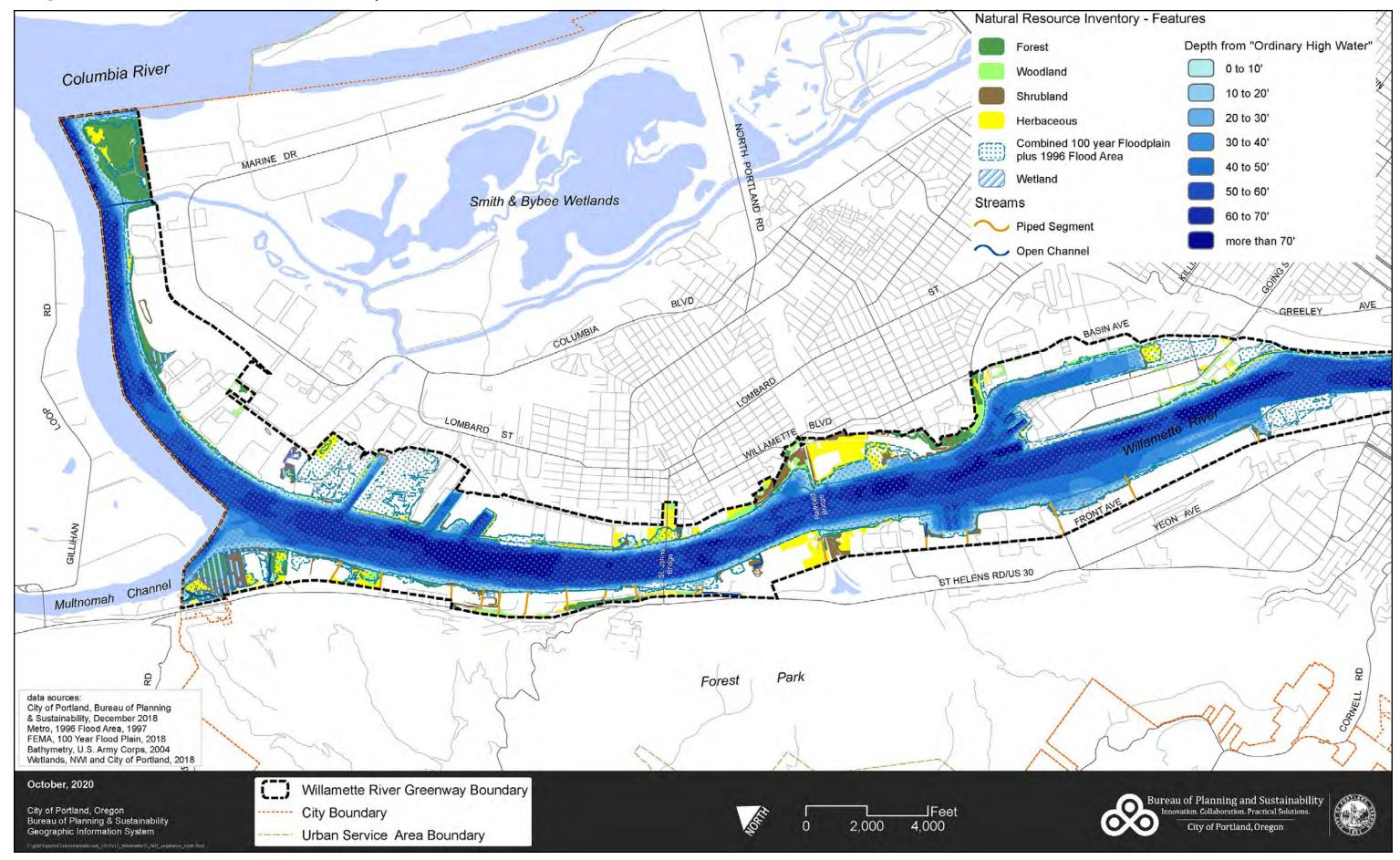
Willamette River Greenway Inventory – Goal 15 Update – Adopted December 16, 2020



Willamette River Greenway Inventory – Goal 15 Update – Adopted December 16, 2020

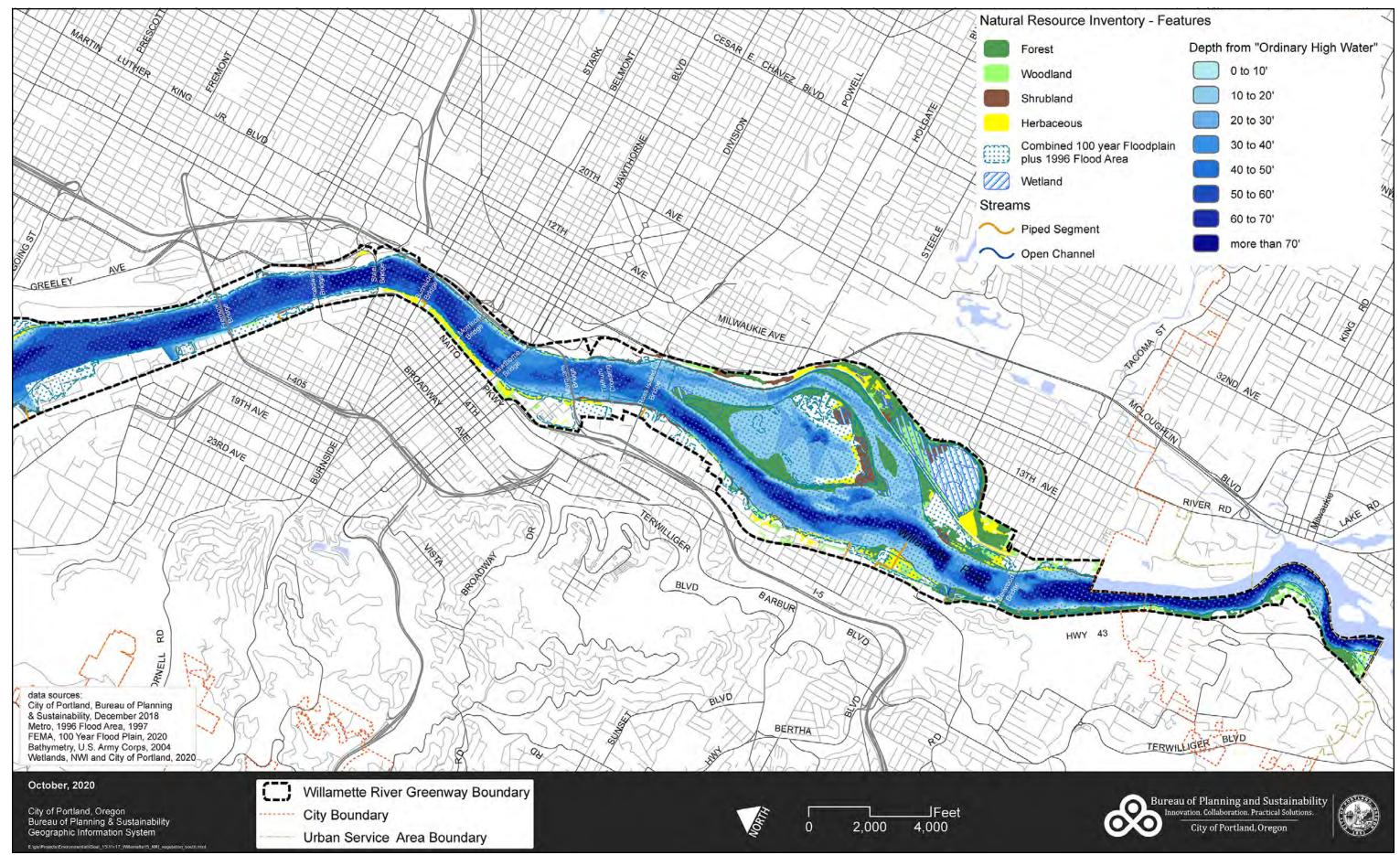
Map 5: Ownership

Map 6: Natural Resource Inventory Features

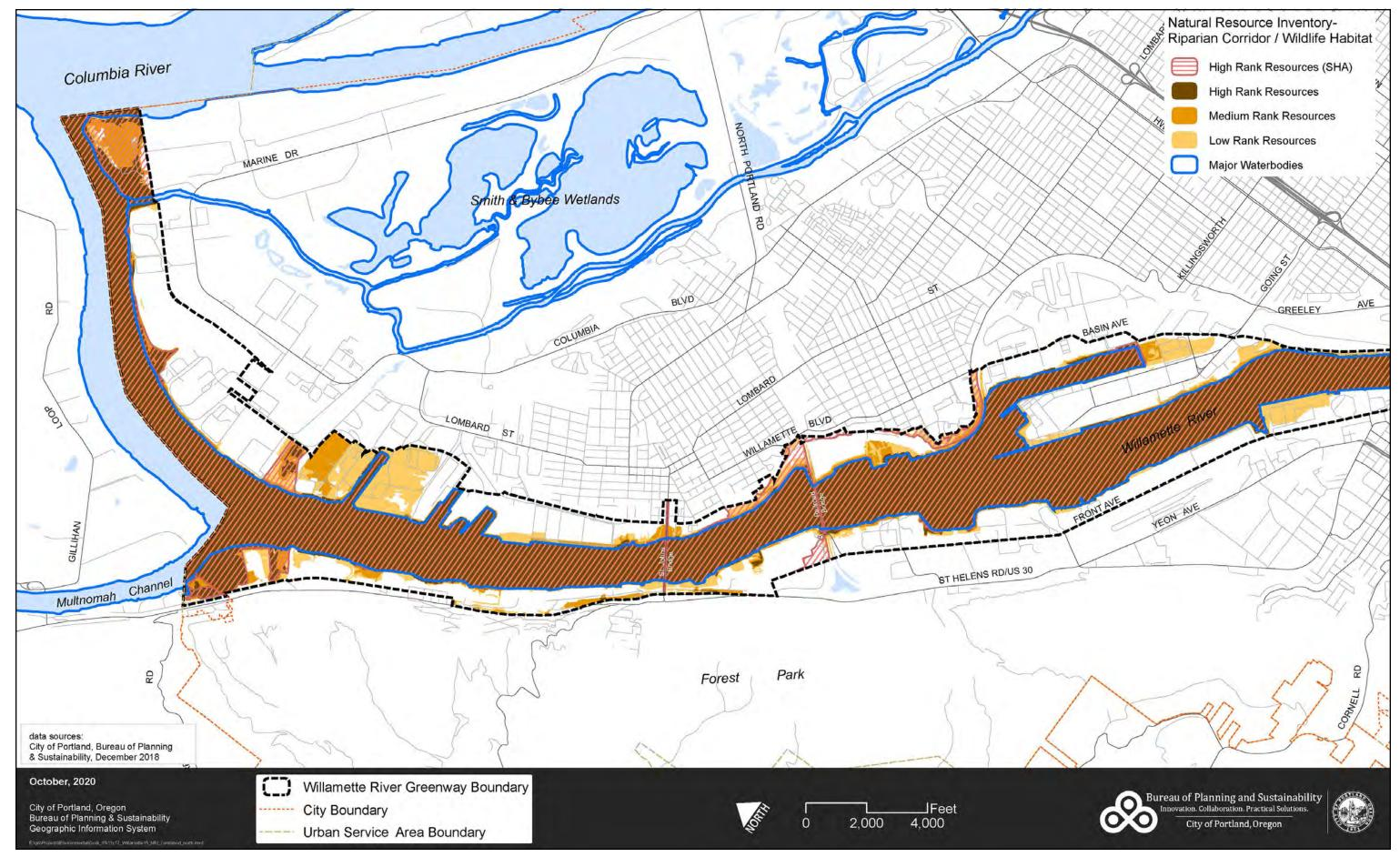


Willamette River Greenway Inventory – Goal 15 Update – Adopted December 16, 2020

Map 6: Natural Resource Inventory Features

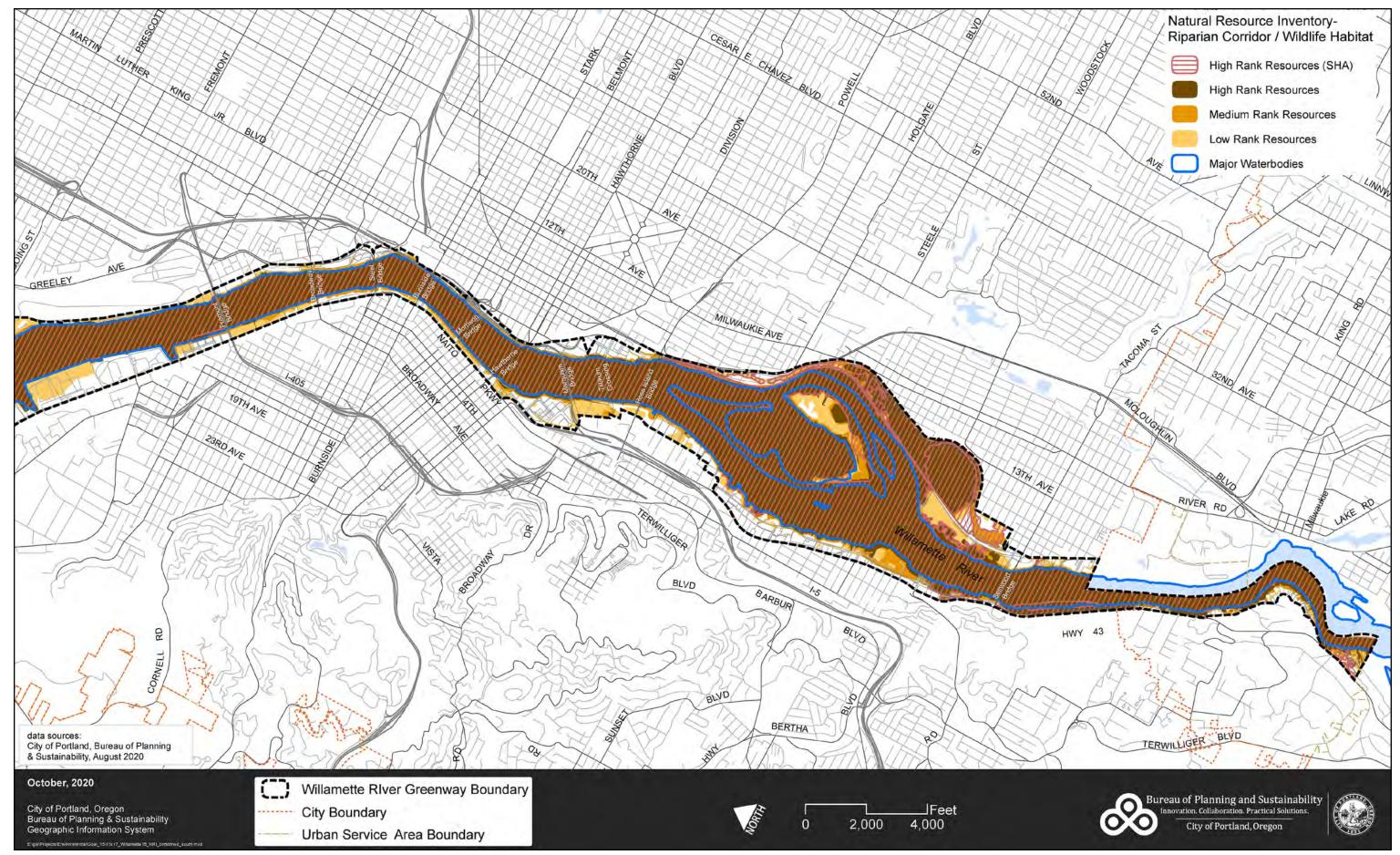


Map 7: Natural Resource Inventory Combined Rank

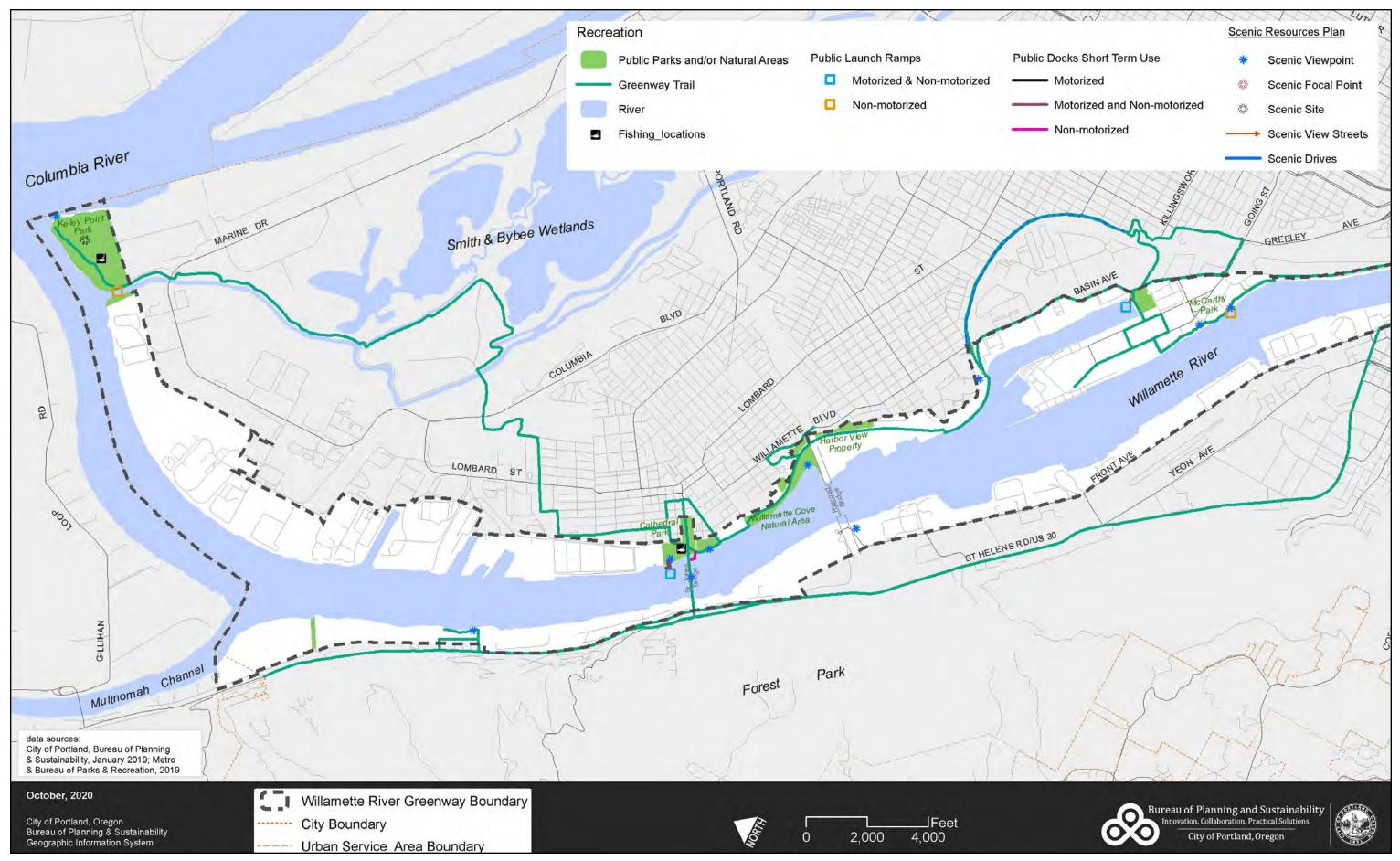


Willamette River Greenway Inventory – Goal 15 Update – Adopted December 16, 2020

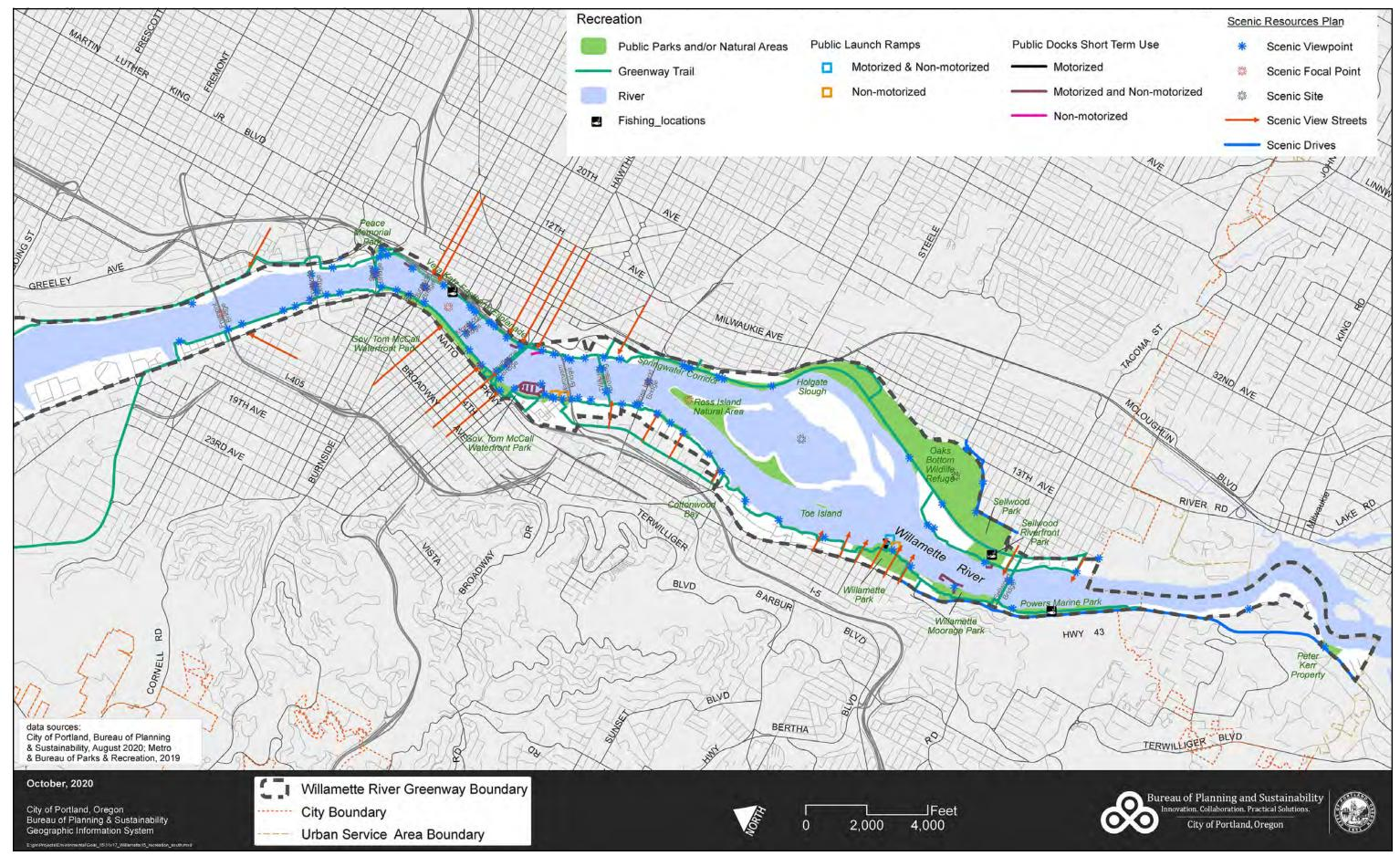
Map 7: Natural Resource Inventory Combined Rank



Map 8: Recreation



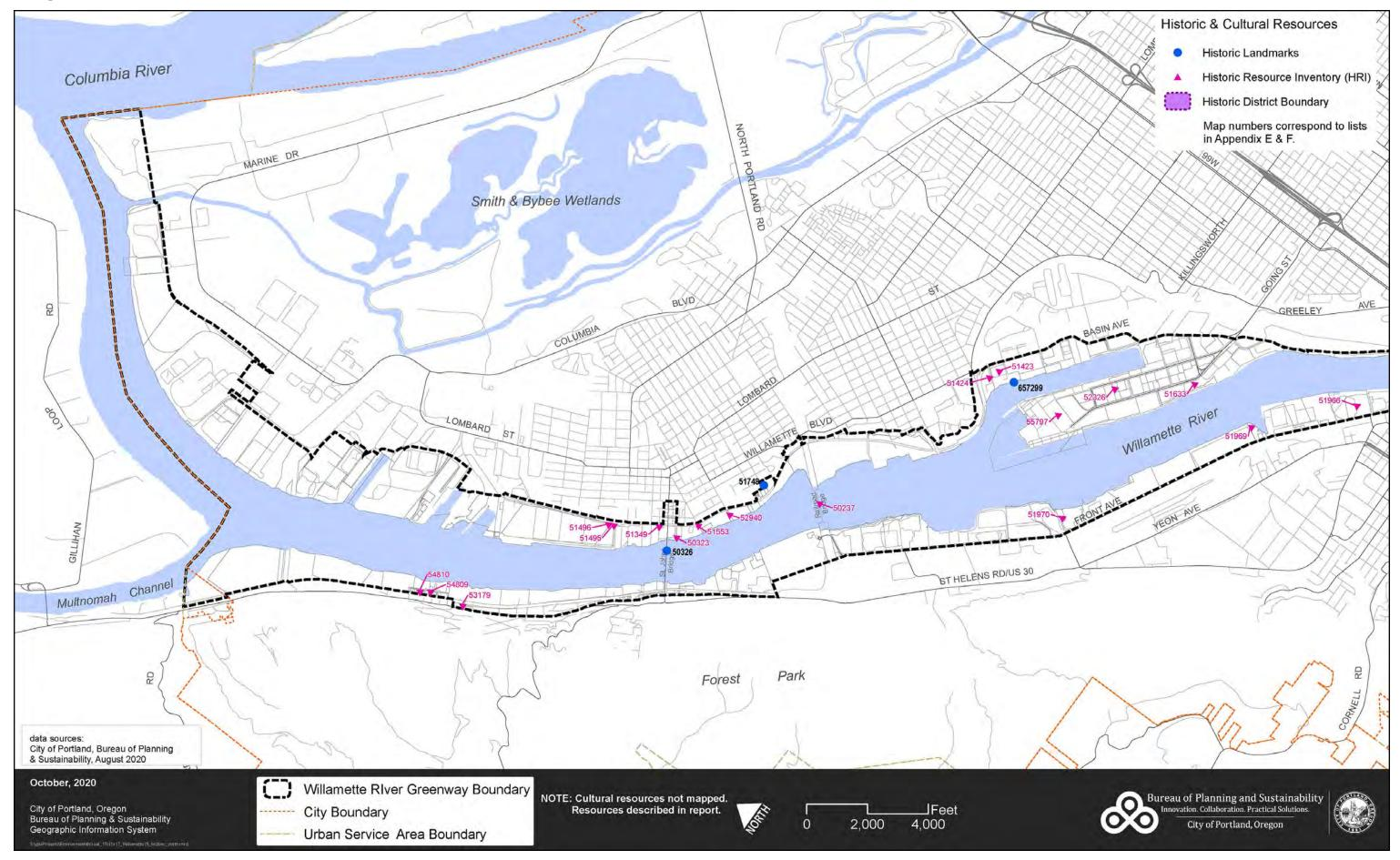
Willamette River Greenway Inventory – Goal 15 Update – Adopted December 16, 2020



Willamette River Greenway Inventory – Goal 15 Update – Adopted December 16, 2020

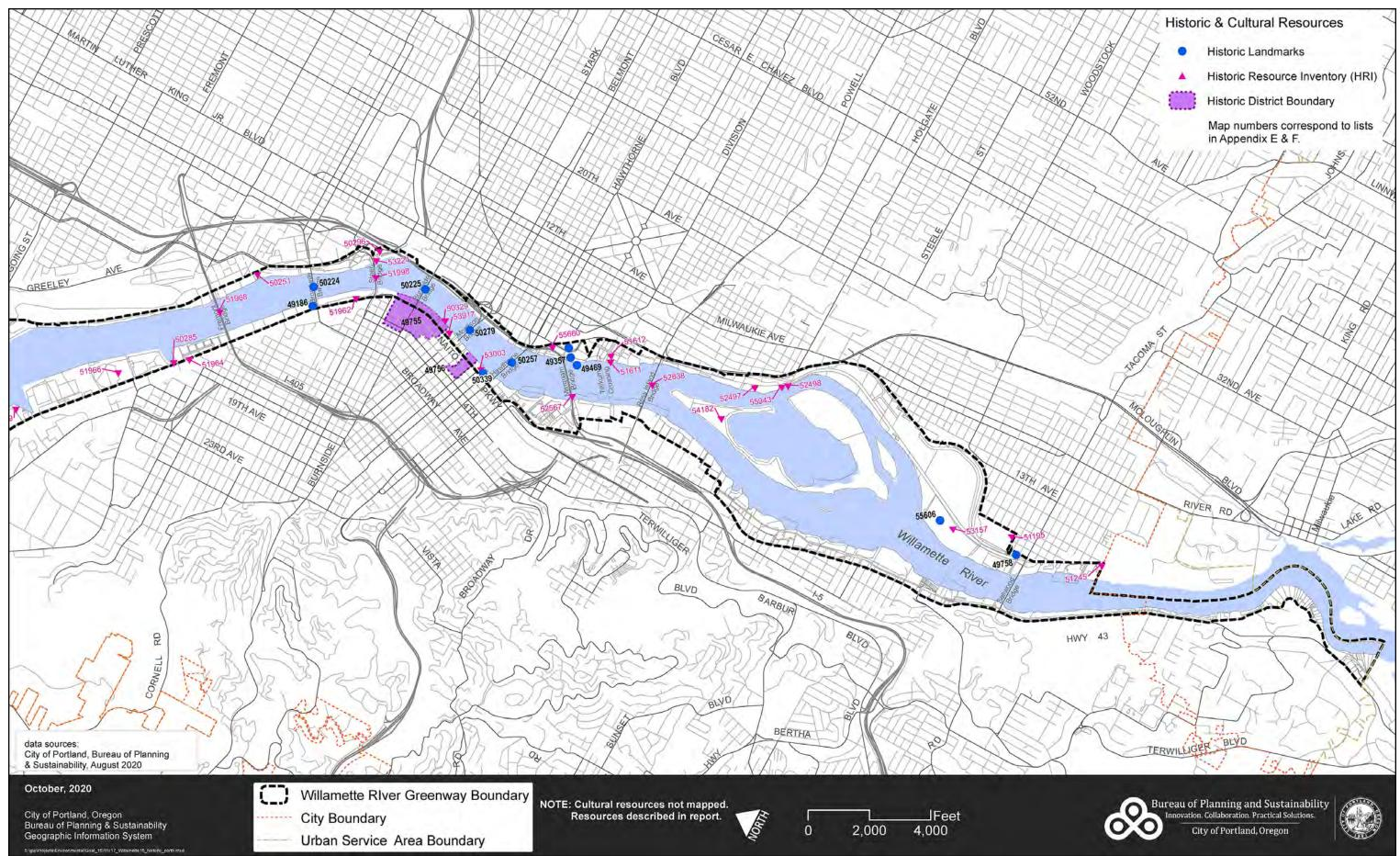
Map 8: Recreation

Map 9: Historic and Cultural Resources



Willamette River Greenway Inventory – Goal 15 Update – Adopted December 16, 2020

Map 9: Historic and Cultural Resources



Willamette River Greenway Inventory – Goal 15 Update – Adopted December 16, 2020

Appendix A: Uses Permitted by City of Portland Base Zones (Map 2)

Use Categories	EG1	EG2	EX	IG1	IG2	IH
Residential Categories			1	1		
Household Living	N	N	Y	CU [1]	CU [1]	CU [1]
Group Living	N	N	L/CU [2]	N	N	N
Commercial Categories						
Retail Sales And Service	L/CU [3]	L/CU [3]	Y	L/CU [4]	L/CU [5]	L/CU [6]
Office	Y	Y	Y	L/CU [4]	L/CU [5]	L/CU [6]
Quick Vehicle Servicing	Y	Y	N	Y	Y	Y
Vehicle Repair	Y	Y	Y	Y	Y	Y
Commercial Parking	CU [15]					
Self-Service Storage	Y	Y	L [7]	Y	Y	Y
Commercial Outdoor Recreation	Y	Y	Y	CU	CU	CU
Major Event Entertainment	CU	CU	CU	CU	CU	CU
Industrial Categories						·
Manufacturing And Production	Y	Y	Y	Y	Y	Y
Warehouse And Freight Movement	Y	Y	Y	Y	Y	Y
Wholesale Sales	Y	Y	Y	Y	Y	Y
Industrial Service	Y	Y	Y	Y	Y	Y
Bulk Fossil Fuel Terminal	L [17]	L [17]	N	L [17]	L[17]	L[17]
Railroad Yards	N	N	N	Y	Y	Y
Waste-Related	N	N	N	L/CU [8]	L/CU [8]	L/CU [8]
Institutional Categories			,			
Basic Utilities	Y/CU [12]	Y/CU [12]	Y/CU [12]	Y/CU [13]	Y/CU [13]	Y/CU [13
Community Service	L [9]	L [9]	L [10]	L/CU [11]	L/CU [11]	L/CU [11
Parks And Open Areas	Y	Y	Y	Y	Y	Y
Schools	Y	Y	Y	N	N	N
Colleges	Y	Y	Y	N	N	N
Medical Centers	Y	Y	Y	N	N	N
Religious Institutions	Y	Y	Y	N	N	N
Daycare	Y	Y	Y	L/CU [11]	L/CU [11]	L/CU [11]
Other Categories						
Agriculture	L [16]					
Aviation And Surface Passenger Terminals	CU	CU	CU	CU	CU	CU
Detention Facilities	CU	CU	CU	CU	CU	CU
Mining	N	N	N	CU	CU	CU
Radio Frequency Transmission Facilities	L/CU [14]	L/CU [14				
Rail Lines And Utility Corridors	Y	Y	Y	Y	Y	Y

Use Categories	CR	CM1	CM2	CM3	CE	СХ
Residential Categories						
Household Living	Y	Y	Y	Y	Y	Y
Group Living	L/CU [1]	L/CU [1]	L/CU [1]	L/CU [1]	L/CU [1]	L/CU [1]
Commercial Categories						
Retail Sales And Service	L [2]	L [2]	Y	Y	Y	Y
Office	L [2]	L [2]	Y	Y	Y	Y
Quick Vehicle Servicing	N	L [12]	L [2]	L [2]	Y	N
Vehicle Repair	N	N	Y	Y	Y	L [5]
Commercial Parking	N	N	L [9]	L [9]	Y	CU [9]
Self-Service Storage	N	N	N	L [4]	L [4]	L [4]
Commercial Outdoor Recreation	N	N	Y	Y	Y	Y
Major Event Entertainment	N	N	CU	CU	CU	Y
Industrial Categories		·			·	
Manufacturing And Production	N	L/CU [3,5]				
Warehouse And Freight Movement	N	N	N	L [3,5]	L [3,5]	N
Wholesale Sales	N	N	L [3,5]	L [3,5]	L [3,5]	L [3,5]
Industrial Service	N	N	CU [3,5]	CU [3,5]	CU [3,5]	CU [3,5]
Bulk Fossil Fuel Terminal	N	N	N	N	N	N
Railroad Yards	N	N	N	N	N	N
Waste-Related	N	N	N	N	N	N
Institutional Categories						
Basic Utilities	Y/CU [8]	Y/CU [8]	Y/CU [8]	Y/CU [8]	Y/CU [8]	Y/CU [8]
Community Service	L/CU [6]	L/CU [6]	L/CU [6]	L/CU [6]	L/CU [6]	L/CU [8]
Parks And Open Areas	Y	Y	Y	Y	Y	Y
Schools	Y	Y	Y	Y	Y	Y
Colleges	Y	Y	Y	Y	Y	Y
Medical Centers	Y	Y	Y	Y	Y	Y
Religious Institutions	Y	Y	Y	Y	Y	Y
Daycare	Y	Y	Y	Y	Y	Y
Other Categories						
Agriculture	L [10]	L [10]	L/CU [11]	L/CU [12]	L/CU [12]	L/CU [11]
Aviation And Surface Passenger Terminals	N	N	N	N	CU	CU
Detention Facilities	N	N	N	CU	CU	CU
Mining	N	N	N	N	N	N
Radio Frequency Transmission Facilities	N	L/CU [7]				
Rail Lines And Utility Corridors	N	CU	CU	CU	CU	CU

A3: Multi-Dwelling Zones Primary Uses						
Use Categories	RM1	RM2	RM3	RM4	RX	RMP
Residential Categories		·			·	
Household Living	Y	Y	Y	Y	Y	Y
Group Living	L/CU [1]	N				
Commercial Categories						
Retail Sales And Service	L [2]	L [11]				
Office	L [2]	N				
Quick Vehicle Servicing	N	N	N	N	N	N
Vehicle Repair	N	N	N	N	N	N
Commercial Parking	N	N	N	N	CU [3]	N
Self-Service Storage	N	N	N	N	N	N
Commercial Outdoor Recreation	n	N	N	N	N	N
Major Event Entertainment	N	N	N	N	N	N
Industrial Categories		·			·	
Manufacturing And Production	N	N	N	N	N	N
Warehouse And Freight Movement	N	N	N	N	N	N
Wholesale Sales	N	N	N	N	N	N
Industrial Service	N	N	N	N	N	N
Bulk Fossil Fuel Terminal	N	N	N	N	N	N
Railroad Yards	N	N	N	N	N	N
Waste-Related	N	N	N	N	N	N
Institutional Categories						
Basic Utilities	L/CU [9]					
Community Service	L/CU [5]	L/CU [5]	L/CU [5]	L/CU [5]	L/CU [4]	L/CU [5]
Parks And Open Areas	L/CU [6]	L/CU [6]	Y	Y	Y	L/CU [6]
Schools	CU	CU	CU	CU	L/CU [4]	CU
Colleges	CU	CU	CU	CU	CU	CU
Medical Centers	CU	CU	CU	CU	CU	CU
Religious Institutions	CU	CU	CU	CU	CU	CU
Daycare	L/CU [7]	L/CU [7]	L/CU [7]	L/CU [7]	Y	L/CU [7]
Other Categories						
Agriculture	L [10]					
Aviation And Surface Passenger Terminals	N	N	N	N	N	N
Detention Facilities	N	N	N	N	N	N
Mining	N	N	N	N	N	N
Radio Frequency Transmission Facilities	L/CU [8]					
Rail Lines And Utility Corridors	CU	CU	CU	CU	CU	CU

A4: Open Space and Single-Dwelling	Zones Prin	nary Uses					
Use Categories	OS	RF	R20	R10	R7	R5	R2.5
Residential Categories		1	1	1		1	1
Household Living	N	Y	Y	Y	Y	Y	Y
Group Living	N	CU	CU	CU	CU	CU	CU
Commercial Categories							
Retail Sales And Service	CU [1]	CU [10]	CU [10]	CU [10]	CU [10]	CU [10]	CU [10]
Office	N	N	N	N	Ν	N	N
Quick Vehicle Servicing	N	N	N	N	N	N	N
Vehicle Repair	N	N	N	N	N	N	N
Commercial Parking	N	N	N	N	N	N	N
Self-Service Storage	N	N	N	N	Ν	N	N
Commercial Outdoor Recreation	CU	N	N	N	Ν	N	N
Major Event Entertainment	N	N	N	N	Ν	N	N
Industrial Categories							
Manufacturing And Production	CU [6]	CU [6]	N	N	Ν	N	N
Warehouse And Freight Movement	N	N	N	N	Ν	N	N
Wholesale Sales	N	N	N	N	Ν	N	N
Industrial Service	N	N	N	N	N	N	N
Bulk Fossil Fuel Terminal	N	N	N	N	N	N	N
Railroad Yards	N	N	N	N	N	N	N
Waste-Related	N	N	N	N	N	N	N
Institutional Categories			1	1		1	1
Basic Utilities	L/CU [5]	L/CU [5]	L/CU [5]	L/CU [5]	L/CU [5]	L/CU [5]	L/CU [5]
Community Service	CU [4]	CU [1]	CU [1]	CU [1]	CU [1]	CU [1]	CU [1]
Parks And Open Areas	L/CU [2]	L/CU [2]	L/CU [2]	L/CU [2]	L/CU [2]	L/CU [2]	L/CU [2]
Schools	CU	CU	CU	CU	CU	CU	CU
Colleges	N	CU	CU	CU	CU	CU	CU
Medical Centers	N	CU	CU	CU	CU	CU	CU
Religious Institutions	N	CU	CU	CU	CU	CU	CU
Daycare	CU	L/CU [3]	L/CU [3]	L/CU [3]	L/CU [3]	L/CU [3]	L/CU [3]
Other Categories							
Agriculture	L [7]	L [7]	L [7]	L/CU [8]	L/CU [8]	L [9]	L [9]
Aviation And Surface Passenger Terminals	N	CU	N	N	N	N	N
Detention Facilities	N	N	N	N	N	N	N
Mining	CU	CU	N	N	N	N	N
Radio Frequency Transmission Facilities	L/CU [3]	L/CU [4]	L/CU [4]	L/CU [4]	L/CU [4]	L/CU [4]	L/CU [4]
Rail Lines And Utility Corridors	CU	CU	CU	CU	CU	CU	CU

A5: Campus Institutional Zones Primary U	Jses		
Use Categories	CI1	Cl2	IR
Residential Categories			
Household Living	N	Y	Y
Group Living	N	Y	Y [9]
Commercial Categories			
Retail Sales And Service	CU [1]	Y	L/CU [10]
Office	N	Y	L/CU [10]
Quick Vehicle Servicing	N	N	Ν
Vehicle Repair	N	N	Ν
Commercial Parking	N	Y	Ν
Self-Service Storage	N	N	Ν
Commercial Outdoor Recreation	N	N	Ν
Major Event Entertainment	CU	CU	CU
Industrial Categories			
Manufacturing And Production	L [2]	L/CU [2]	Ν
Warehouse And Freight Movement	N	N	CU
Wholesale Sales	N	N	Ν
Industrial Service	L [2]	L/CU [2]	Ν
Bulk Fossil Fuel Terminal	N	N	Ν
Railroad Yards	N	N	CU
Waste-Related	N	N	Ν
Institutional Categories			
Basic Utilities	L/CU [3]	L/CU [3]	L/CU [3]
Community Service	CU [4]	Y	CU [4]
Parks And Open Areas	L/CU [5]	L/CU [5]	L/CU [5]
Schools	N	N	L/CU [5]
Colleges	Y/CU [6]	Y/CU [6]	L/CU [11]
Medical Centers	Y	Y	L/CU [11]
Religious Institutions	CU	CU	CU
Daycare	Y	Y	L/CU [12]
Other Categories			
Agriculture	L [7]	L [7]	L [7]
Aviation And Surface Passenger Terminals	N	N	N
Detention Facilities	N	N	N
Mining	N	N	N
Radio Frequency Transmission Facilities	L/CU [8]	L/CU [8]	L/CU [8]
Rail Lines And Utility Corridors	CU	CU	CU

Willamette River Greenway Inventory – Goal 15 Update – Adopted December 16, 2020

Appendix B: Property Ownership (Map 5)

Map Id	Owner	Sq. Ft.	Acres
1	10150 SW RIVERSIDE DRIVE LLC	16,885	0.388
2	12005 BURGARD EQUITIES LLC	145,710	3.345
3	3000 INVESTMENT CORP	30,493	0.700
4	4330 BUILDING LLC	71,846	1.649
5	4700 SW MACADAM AVE LLC	34,415	0.790
6	4800 BLDG PARTNERS L L C	95,506	2.193
7	600 SE LINN ST APARTMENTS LLC	101,733	2.335
8	ABELSON,FREDERICK S TR	21,553	0.495
9	ADVANCED AMERICAN CONSTRUCTION PROPERTIES LLC	312,370	7.171
10	ADVENTURE HOLDING LLC	33,350	0.766
11	AEGEAN CORP	179,028	4.110
12	AIKEN,DOUGLAS W TR & PATRICIA	15,503	0.356
13	AKROUSH MACADAM LLC	5,040	0.116
14	ALBERS MILL BUILDING LLC	134,434	3.086
15	ALBERS MILL HOLDING LLC	13,712	0.315
16	ALEXANDRA PROPERTIES LLC	33,136	0.761
17	ALIZADEH-RABIZADEH,SETAREH	5,160	0.118
18	ALTA HOME PROPERTIES LLC	249,537	5.729
19	AMERICAN WATERWAYS INC	104,706	2.404
20	ANCHOR PARK LLC	171,646	3.940
21	ANDERSON,KATHLEEN M	23,795	0.546
22	ANKENY,JOHN K &	633	0.015
23	ANTHONY,WILLIAM &	3,768	0.087
24	APOLLO DEVELOPMENT INC	324	0.007
25	ARBOR INVESTMENTS LLC	81,477	1.870
26	ASH GROVE CEMENT CO	1,733,519	39.796
27	ATC LEASING CO	401,884	9.226
28	ATOFINA CHEMICALS INC	2,581,624	59.266
29	ATWATER PLACE CONDOMINIUMS OWNERS ASSN	85,898	1.972
30	B P & LESTER & REGINA	110,537	2.538
31	B R P - LAGOON INC	55,450	1.273
32	BABCOCK LAND COMPANY LLC	149,518	3.432
33	BAJA ESCAPES LLC	39,025	0.896
34	BARBOUR,WARD A	2,835	0.065
35	BARNETT,BARON G	21,261	0.488
36	BARNETT,KAREN L &	1,720	0.039
37	BB HOUSE LLC	4,008	0.092
38	BDC WILLAMETTE LLC	91,782	2.107
39	BEACH,RAY TR ET AL	75,243	1.727
40	BEAHRS,JOHN O ET AL	31,708	0.728
41	BECKER LAND LLC	339,532	7.795
42	BLOCK 37 OWNER LLC	72,815	1.672

Map Id	Owner	Sq. Ft.	Acres
43	BLOOM,MARCEEN	6,002	0.138
44	BNSF RAILWAY COMPANY	312,636	7.177
45	BRADBURY, RICHARD R TR &	22,725	0.522
46	BRALEY,REX &	2,955	0.068
47	BRE SELECT HOTELS	69,223	1.589
48	BREMEN LLC	7,209	0.166
49	BRIDGETOWN LOFTS LLC	64,653	1.484
50	BRIX MARITIME CO	171,851	3.945
51	BRP-LAGOON INC	55,450	1.273
52	BRUNN,KELLY C & BARBARA	4,394	0.101
53	BRUUN,KELLY C	4,188	0.096
54	BRUUN,MARK & BLAKE	82,045	1.884
55	BT-OH LLC	1,018,376	23.379
56	BUILDING BRIDGES PROPERTIES LL	20,616	0.473
57	BURGARD	576,878	13.243
58	BURLINGTON NORTHERN RAILROAD C	20,720	0.476
59	BURPEE,MARY E TR &	475,869	10.924
60	CAMERON OREGON	150,652	3.458
61	CANTEEN CO OF OREGON/ESTEY,JOHN R TR	179,356	4.117
62	CARGILL INC	282,811	6.492
63	CHANNEL AVENUE LLC/ CULBERTSON,JAMES	220,329	5.058
64	CHANNEL INVESTORS LLC	85,621	1.966
65	CHEVRON USA INC	128,880	2.959
66	CLAIRMONT,SABRINA V	26,540	0.609
67	COCHRAN,ROBERT L	7,279	0.167
68	COPHER,RICK TR	87,530	2.009
69	COWAN,DONALD G &	27,275	0.626
70	CRP/FPC RIVERSCAPE	121,046	2.779
71	CUTRERA, STEPHEN H & CATHY	34,724	0.797
72	D S U-PETERBILT> & GMC TRUCK I	130,571	2.997
73	D W SIVERS CO	19,000	0.436
74	DAIMLER TRUCKS NORTH AMERICA LLC	272,459	6.255
75	DASH MULTI-CORP INC	428,050	9.827
76	DAVIES,BRUCE E	2,500	0.057
77	DAVIS,GLEN S & LUDMILA	18,275	0.420
78	DAVISON, JAMES L &	20,653	0.474
79	DE LUCCA,ANDRES &	3,588	0.082
80	DINDRAL,MOHINDER TR	14,344	0.329
81	DOLAN AND COMPANY LLC	515,847	11.842
82	DOLPHIN STREET PROP LLC	102,305	2.349
83	DORDEVIC, DEAN M & KATHI	33,665	0.773
84	DORIS ANN CO LLC	62,834	1.442

Map Id	Owner	Sq. Ft.	Acres
85	DOWD,MICHAEL B	4,302	0.099
86	DUSSIN FAMILY HOLDINGS LLC	101,586	2.332
87	EBNER,MARISA & KEVIN	2,961	0.068
88	EDWARDS,ISAAC & EMILY	1,728	0.040
89	ELLIS,GLEN M	16,435	0.377
90	ELLSWORTH LLC	5,810	0.133
91	ENGEL,PETER M JR	3,012	0.069
92	EQUILON ENTERPRISES LLC	58,906	1.352
93	ERLER, THEODORE G III TR & ADRIAN	6,491	0.149
94	EVANS,CAREY R TR & CHARLES	29,746	0.683
95	EVANS,ROSEMARIE & JOHN	7,104	0.163
96	EVRAZ INC NA	5,900,416	135.45
97	EWH LLC	171,827	3.945
98	EXXONMOBIL OIL CORP	149,977	3.443
99	FELDMAN,ALAN H	45,995	1.056
100	FLRF LLC	152,487	3.501
101	FMC PROPERTIES LLC	39,777	0.913
102	FODEN-VENCIL,KRISTIAN &	6,519	0.150
103	FOWLER,MARTHA L &	12,449	0.286
104	FREIGHTLINER CORPORATION	470,589	10.803
105	FREMONT PLACE LP	288,288	6.618
106	FREVACH LAND CO	623,132	14.305
107	FRONT AVENUE LLC	1,826,033	41.920
108	G&B MACADAM LLC	42,904	0.985
109	GABRIEL, HARRY W JR TR & MELODY	58,326	1.339
110	GATX TANK STORAGE TERMINALS CO	571,588	13.122
111	GEIL,JOHN C & LAURA	14,316	0.329
112	GLACIER NORTHWEST INC	264,870	6.081
113	GOODMAN,JULIETTE D & CAMPBELL, BRIAN	3,999	0.092
114	GORDON C & SABRA C MYERS TRUST	31,754	0.729
115	GORDON,MARILYN	6,987	0.160
116	GRACE MORGAN LAND HOLDINGS LLC	42,939	0.986
117	GRAND PLACE CONDOMINIUM OWNERS ASSN	8,819	0.202
118	GRANT,GARY & LAURA	6,201	0.142
119	GRAY,MYLES & ROSLYN	10,958	0.252
120	GS II INC	376,511	8.643
121	GS WATERLINE LLC	79,063	1.815
122	GUNDERSON INC	2,408,350	55.288
123	GWC FRONT LLC	321,965	7.391
124	HAGEL,MICHAEL P & SHAWN	47,649	1.094

Map Id	Owner	Sq. Ft.	Acres
125	HALL,DANIEL W & KAY	4,925	0.113
126	HAMILTON, JEFF D & SARAH	49,386	1.134
127	HANEY PRE 65 LLC	6,955	0.160
128	HANNA,KIRK	35,884	0.824
129	HANSEN,BRUCE W ET AL	45,975	1.055
130	HARBOR LANDING LLC-92% &	179,738	4.126
131	HARRISON,KENNY L &	36,448	0.837
132	HENRY,THOMAS P &	16,017	0.368
133	HERMAN,STAN	81,322	1.867
134	HERON POINT CONDOMINIUM OWNERS ASSN	197,221	4.528
135	HERON POINTE AT JOHNS LANDING OWNERS ASSN	145,324	3.336
136	HEUKER,BERNARD H TR	55,039	1.264
137	HOUSER,DOUGLAS G TR	96,082	2.206
138	IRVJOY 3RD GENERATION CORP	1,303,093	29.915
139	ITAMI,DIANA TR	433	0.010
140	ITO, MENDEZ & ASSOCIATES LLC	3,396	0.078
141	J R SIMPLOT COMPANY	1,288,212	29.573
142	JAFFE,STEVE N TR & CLAUDIA	13,671	0.314
143	JENKINS & SIMONS PROPERTIES LLC	86,842	1.994
144	JFC LACEY LLC	103,340	2.372
145	JOHNS LANDING APARTMENTS HOLDINGS	92,994	2.135
146	JOHNS LANDING COMMERCIAL	25,431	0.584
147	JOHNS LANDING SUSTAINABLE	50,056	1.149
148	JOHNSON, JEFFREY A &	21,731	0.499
149	JOHNSRUD, STEPHEN R TR	6,829	0.157
150	KAHL,DAVID & HOLLOWAY,MARK	6,943	0.159
151	KEANE,GORDON H JR TR & KATHERINE	8,341	0.191
152	KINDER MORGAN LIQUIDS TERMINAL	324,580	7.451
153	KLEIN,TRACY A TR	2,665	0.061
154	KLINE,HARRISON III	7,500	0.172
155	KRISTIN,MICHAEL R	4,999	0.115
156	KULONGOSKI,JUSTIN & CAREY	6,451	0.148
157	LA MEAR,FREDERICK D TR	32,910	0.756
158	LA PORTE,MARVIN J	40,149	0.922
159	LAKESIDE INDUSTRIES	408,401	9.376
160	LANGLEY ST JOHNS LLC	303,247	6.962
161	LAWRENCE,ANNE S &	3,887	0.089
162	LD COMMODITIES NORTHWEST	114,710	2.633
163	LEE,ALFRED K	6,374	0.146
164	LEWIS & CLARK COLLEGE	26,017	0.597

Map Id	Owner	Sq. Ft.	Acres	Map Id	
165	LINDQUIST DEVELOPMENT INC	113,473	2.605	210	OREGON F
166	LINDSTROM,LARRY L &	66,740	1.532	211	OREGON S
167	LINNTON COMMUNITY CENTER	4,999	0.115	212	OREGON Y
168	LINNTON WATER CREDITS LLC	992,367	22.782	213	OSB2LAN
169	LITHIA REAL ESTATE INC	630,569	14.476	214	OSHATZ,R
170	LOCKERT,ANDREW G	29,358	0.674	215	OSVOLD,R
171	LUHYA LLC	44,359	1.018	216	OWENS CO
172	MACADAM AVE EXCHANGE LLC	120,427	2.765	217	OXBOW 49
173	MACADAM JEF LLC	24,841	0.570	218	PACIFIC O
174	MACADAM WAREHOUSE PROP	67,926	1.559	219	PACIFIC PC
175	MANNELIN, DEREK R &	21,115	0.485	220	PACIFICA A
176	MARTY,JOHN ET AL	17,545	0.403	221	PACKWOC
177	MC CANN,MATHEW	340	0.008	222	PALMER,RC
178	MC CORMACK,WIN	10,721	0.246	223	PARANJPE,
179	MC CORMICK & BAXTER CREOSOTING	1,798,096	41.279	224	PDX DEVE
180	MC CORMICK PIER CONDOMINIUM	448,919	10.306	225	PELLEGRIN
181	MEANS, JONATHAN	7,000	0.161	226	PEREIRA,LE
182	MERIWETHER CONDOMINIUMS OWNER	97,158	2.230	227	PERRY, JAS
	ASSN			228	PHILLIPS 6
183	MERTENS,MICHAEL	8,088	0.186	229	PORT OF F
184	METRO	3,119,301	71.609	230	PORTLAN
185	MIDWAY PROPERTIES LLC	25,364	0.582	231	PORTLANE
186	MILBRADT,CYNTHIA L	10,803	0.248	232	PORTLANE
187	MILLER,CLAYTON	3,072	0.071	233	PORTLAN
188	MILLER,TIMOTHY A	53,518	1.229	234	PORTLANE
189	MILLICAN PROPERTIES LLC	506,901	11.637	235	PORTLANE
190	MOFFITT,KEVIN D & MALEK,KIM	648	0.015	236	PRECISION
191	MONSEF,SAEID & RAHIMI,NOSHAD	2,470	0.057	237	PROPERTY
192	MONTGOMERY INVESTMENTS LLC	88,892	2.041	238	PROTESTA
193	MOREC FRONT LLC	52,984	1.216	239	PURINA AI
194	MORELAND BLUFF HOMEOWNERS ASSN	8,845	0.203	240	QUAYSIDE
195	MORSE BROS INC	801,463	18.399	241	R B PAMPL
196	Morse, James K	95,759	2.198	242	R273084 L
197	MULTNOMAH COUNTY	109,752	2.520	243	RAMSOUR
198	MUNTER,AARON &	35,712	0.820	244	RENO,CAL
199	MYERS,BRETT S	4,084	0.094	245	RENTAL OF
200	NBP RIVER DRIVE INVESTMENTS LLC	260,780	5.987	246	RERICK,KIN
201	NO DATA	21,949	0.504	247	RICH,MAR
202	NORTH BASIN WATUMULL LLC	330,193	7.580	248	RIVER FOR
202	NORTHWEST NATURAL GAS CO	1,778,539	40.830	249	RIVERFROM
204	NORTHWEST PIPE CO	1,102,072	25.300		OWNERS A
205	NOUREDINE,HADI	69,901	1.605	250	RIVERGATE
205	OAKS PARK ASSOCIATION	1,485,752	34.108	251	RIVERPARK
200	OREGON HEALTH &	711,575	16.336	252	RIVERPLAC
207	SCIENCE UNIVERSITY			253	RIVERPLAC
208	OREGON MUSEUM OF SCIENCE &	676,378	15.528	254	RIVERRIDG
209	OREGON PARK DEVELOPMENT LLC	125,359	2.878	255	RIVERSIDE

Map Id	Owner	Sq. Ft.	Acres
210	OREGON PUBLIC BROADCASTING	88,529	2.032
211	OREGON STATE OF	720,221	16.534
212	OREGON YACHT CLUB LTD	379,703	8.717
213	OSB2LAN IVON LLC	123,143	2.827
214	OSHATZ,ROBERT H	26,730	0.614
215	OSVOLD,RALPH N & KRISTINE	24,305	0.558
216	OWENS CORNING ROOFING &	1,531,201	35.152
217	OXBOW 49 OWNER LLC	73,731	1.693
218	PACIFIC OUTDOOR ADVERTISING	7,067	0.162
219	PACIFIC POWER & LIGHT CO	2,519	0.058
220	PACIFICA AT RIVERSCAPE	74,900	1.719
221	PACKWOOD,ROBERT W	12,037	0.276
222	PALMER,ROBERT W & JUDITH	23,253	0.534
223	PARANJPE,SURESH C-& SHEELA	56,248	1.291
224	PDX DEVELOPMENT	220,971	5.073
225	PELLEGRINI,RANDY H	13,573	0.312
226	PEREIRA,LEONARDO M &	16,630	0.382
227	PERRY,JASON & DARCY	16,798	0.386
228	PHILLIPS 66 COMPANY	117,469	2.697
229	PORT OF PORTLAND	23,837,520	547.234
230	PORTLAND CITY OF	19,827,569	455.178
231	PORTLAND GENERAL ELECTRIC CO	3,365,621	77.264
232	PORTLAND MEMORIAL	32,075	0.736
233	PORTLAND OPERA ASSN INC	84,170	1.932
234	PORTLAND ROWING CLUB	160,317	3.680
235	PORTLAND TRACTION COMPANY	2,901	0.067
236	PRECISION CASTPARTS CORP	43,415	0.997
237	PROPERTY 67 LLC	137,960	3.167
238	PROTESTANT EPISCOPAL BISHOP	21,600	0.496
239	PURINA ANIMAL NUTRITION LLC	3,706	0.085
240	QUAYSIDE CONDOMINIUM OWNERS' A	117,367	2.694
241	R B PAMPLIN CORP	86,853	1.994
242	R273084 LLC	9,144	0.210
243	RAMSOUR,ROD	13,322	0.306
244	RENO,CALVIN C TR &	47,049	1.080
245	RENTAL ON MILES LLC	9,321	0.214
246	RERICK,KIMBERLEY	10,000	0.230
247	RICH,MARTHA E TR	22,199	0.510
248	RIVER FORUM LLC	183,132	4.204
249	RIVERFRONT PLACE CONDOMINIUM OWNERS ASSN	50,383	1.157
250	RIVERGATE HOLDINGS LLC	226,187	5.193
251	RIVERPARK CONDOMINIUM	90,833	2.085
252	RIVERPLACE CONDOMINIUM NO 1	154,595	3.549
253	RIVERPLACE HOTEL INVESTORS LLC	46,731	1.073
254	RIVERRIDGE CONDOMINIUM OWNERS ASSN	296,064	6.797
255	RIVERSIDE INDUSTRIAL	155,693	3.574

Map Id	Owner	Sq. Ft.	Acres
256	RIVERWIND CONDOMINIUM OWNERS ASSN	53,360	1.225
257	ROBERT A HART AND SUSAN L ORLOFF	9,616	0.221
258	ROBERTS, DUNCAN L & KATHRYN	15,650	0.359
259	ROSAN INC	773,454	17.756
260	ROSS ISLAND SAND & GRAVEL CO	5,609,340	128.773
261	SAKRETE OF PACIFIC NORTHWEST I	119,995	2.755
262	SANCTUARY HOLDINGS LLC	90,374	2.075
263	SAUSE BROS INC	108,893	2.500
264	SCHEIDEGGER,MARK	21,422	0.492
265	SCHNITZER STEEL INDUSTRIES INC	3,236,059	74.290
266	SCHOEN,GREGG	32,828	0.754
267	SCHULTZ,STEPHEN & KATHERINE	57,892	1.329
268	SCHURE,DENIS T	4,722	0.108
269	SCOTT, JAMES & ROBIN, ELAINE	7,627	0.175
270	SEAPORT MIDSTREAM HOLDINGS LLC	774,375	17.777
271	SELLWOOD HARBOR CONDOMINIUM OWNERS ASSN	231,323	5.310
272	SHAVER TRANSPORTATION CO	99,299	2.280
273	SHIPYARD COMMERCE CENTER LLC	3,154,318	72.413
274	SHORE TERMINALS LLC	1,319,854	30.300
275	SHORELINE CONDOMINIUMS CONDOMINIUM ASSN	234,032	5.373
276	SHULEVITZ FIVE LLC	43,562	1.000
277	SILTRONIC CORP	2,323,267	53.335
278	SILTRONIC CORPORATION	29,799	0.684
279	SK COMPANY OF OREGON LLC	71,577	1.643
280	SMURFIT-STONE CONTAINER CORP	415,438	9.537
281	SOPPE,THOMAS D & BURDICK,MICHAEL	3,589	0.082
282	SPADA,CHARISSE M	30,967	0.711
283	SPETTER,RUTH M	14,699	0.337
284	ST LOUIS,GARY M & KAREN	47,346	1.087
285	STAFF JENNINGS INC	16,426	0.377
286	STEEL HAMMER PROPERTIES LLC	359,657	8.257
287	STELLWAY,DAVID L & DEBIE R	20,616	0.473
288	STEVENS,CORWIN E EST OF	4,831	0.111
289	STRAND CONDOMINIUMS OWNERS	119,030	2.733
290	STRAUS,MIRIAM S TR	17,185	0.395
291	SULZER PUMPS (US) INC	514,019	11.800
292	SUMMIT PROPERTIES INC	107,112	2.459
293	T & E INVESTMENTS LLC	170,000	3.903
294	TANKER BASIN LLC	782,256	17.958
295	TEED,RONALD L & HEATHER	34,451	0.791
296	THE LANDING AT MACADAM LLC	260,075	5.970
297	THE LANDING CONDOMINIUM OWNERS ASSN	223,267	5.126
298	THE MARINE SALVAGE CONSORTIUM	181,488	4.166

Map Id	Owner	Sq. Ft.	Acres
299	TICE PROPERTIES	51,102	1.173
300	TILIKUM BUILDING LLC	32,429	0.744
301	TOC HOLDINGS CO	1,690,112	38.800
302	TOWN YARD LLC	165,571	3.801
303	TRANSLOADER INTERNATIONAL	188,194	4.320
304	TRI-COUNTY METROPOLITAN	776,316	17.822
305	UNION PACIFIC RAILROAD COMPANY	714,539	16.404
306	UNITED STATES OF AMERICA	1,259,853	28.922
307	UNIVERSITY OF PORTLAND	2,585,707	59.360
308	UNKELES FAMILY L L C	35,886	0.824
309	URBAN PORTLAND RIVERFRONT HOTEL CO	60,160	1.381
310	VANDERHOUWEN PROPERTIES LLC	19,689	0.452
311	VERBECK,SAMUEL J &	20,100	0.461
312	VTG PROPERTIES LLC	13,507	0.310
313	W W GRAINGER INC	103,894	2.385
314	WATER AVENUE ASSOC LLC	42,903	0.985
315	WATERFRONT PEARL CONDOMINIUM	107,053	2.458
316	WAVERLEY COUNTRY CLUB	17,829	0.409
317	WAVERLY LANDING CONDOMINIUMS	69,210	1.589
318	WAVERLY MARINA ASSOCIATION	42,943	0.986
319	WAVERYLY YACHT CLUB CONDOMINIUM OWNERS ASSN	149,765	3.438
320	WESTON INVESTMENT CO LLC	82,210	1.887
321	WHITMAN,LUCILE	4,287	0.098
322	WILLAMETTE SAILING CLUB OF PORTLAND	69,181	1.588
323	WILLAMETTE SHORES CONDOMINIUM OWNERS ASSN	182,516	4.190
324	WILLAMETTE WATERFRONT LTD	22,926	0.526
325	WILLIAMS,MARK H	3,244	0.074
326	WILSON,RONNIE K & SARA	8,989	0.206
327	WL-SKB JOHNS LANDING OWNER LLC	276,760	6.354
328	WRIGHT,MEGHAN T & HUFF,SAM	10,808	0.248
329	XHR PORTLAND LLC	32,818	0.753
330	YEE HOP REALTY LTD	178,390	4.095
331	YOUNG,STEVEN T & YOUNG,ANNE	325	0.007
332	Z R Z REALTY COMPANY	729,585	16.749
333	ZUPAN,MICHAEL J EST OF	25,884	0.594

Appendix C: Riparian Properties (page 7)

Owner	Prop Id	RNO	Site Address	Sq. Ft.
10150 SW RIVERSIDE DRIVE LLC	R330583	R991260120	10150 SW RIVERSIDE DR	19,108
3000 INVESTMENT CORP	R232756	R638800060	11000 SW RIVERWOOD RD	30,778
4330 BUILDING LLC	R327929	R991100920	4330 SW MACADAM AVE	72,737
600 SE LINN ST APARTMENTS LLC	R268095	R752722420	600-730 SE LINN ST	102,234
ADVANCED AMERICAN	R483757	R961110410	8444 WI/ NW ST HELENS RD	59,375
ADVANCED AMERICAN	R324078	R961110240	8444 WI/ NW ST HELENS RD	66,298
ADVANCED AMERICAN	R324083	R961110320	8444 NW ST HELENS RD	121,044
ADVANCED AMERICAN	R324072	R961110180	8444 WI/ NW ST HELENS RD	15,587
AIKEN,DOUGLAS W TR &	R100216	R001100450	11831 SW RIVERWOOD RD, A	15,516
ALBERS MILL BUILDING LLC	R141434	R180236030	1200 NW NAITO PKWY	135,989
AMERICAN WATERWAYS INC	R275777	R794001660	100 SE CARUTHERS ST	45,591
ANCHOR PARK LLC	R238891	R649755370	5036 N LAGOON AVE	172,413
ASH GROVE CEMENT CO	R325200	R971260190	13939 N RIVERGATE BLVD	1,275,504
ASH GROVE CEMENT CO	R237733	R649729800	2700 N PORT CENTER WAY	291,712
ASH GROVE CEMENT CO	R316054	R941210770	3737 N PORT CENTER WAY	186,471
ASSOCIATION OF UNIT OWNERS OF	R268198	R752900010	SE UMATILLA ST	234,466
ASSOCIATION OF UNIT OWNERS OF	R308102	R913900010	5640 SW MACADAM AVE	185,583
ASSOCIATION OF UNIT OWNERS OF	R286144	R828550010	SW LANDING DR	223,602
ASSOCIATION OF UNIT OWNERS OF	R179255	R378900010	SW LANDING DR	205,057
ATC LEASING CO	R315626	R941170520	6147 N BASIN AVE	187,227
ATC LEASING CO LLC	R315728	R941171290	6135 N BASIN AVE	214,657
ATOFINA CHEMICALS INC	R553814	R961130590	6400 WI/ NW FRONT AVE	88,724
ATOFINA CHEMICALS INC	R553602	R617400010	6400 WI/ NW FRONT AVE	179,013
B P & LESTER & REGINA	R328529	R991151220	No Situs	111,882
BABCOCK LAND CO LLC	R323760	R961020290	NW FRONT AVE	10,000
BABCOCK LAND COMPANY LLC	R323772	R961020490	E/ NW FRONT AVE	140,070
BAJA ESCAPES LLC	R257939	R711300510	11724 SW RIVERWOOD RD	39,383
BEACH,RAY TR ET AL	R268067	R752721240	205 SE SPOKANE ST	75,676
BECKER LAND LLC	R673573	R649670380	5949 E/ N BASIN AVE	110,478
BNSF RAILWAY COMPANY	R324185	R961130020	6330-6346 NW ST HELENS RD	316,665
BRADBURY,RICHARD R TR &	R257948	R711300910	11851 SW RIVERWOOD RD	23,225
BRALEY,REX &	R308085	R913700510	7352 SW MILES PL	2,955
BRIX MARITIME CO	R324089	R961110390	9030 NW ST HELENS RD	162,773
BRUNN,KELLY C &	R308088	R913700570	7368 SW MILES PL	4,394
BRUUN,ERIK	R308090	R913700610	7410 SW MILES PL	2,532
BRUUN,MARK &	R257973	R711600510	11522 SW RIVERWOOD RD	82,045
BURGARD	R325512	R971350570	10400 WI/ N BURGARD WAY	600,623
BURPEE,MARY E TR &	R257949	R711300980	11859 SW RIVERWOOD RD	19,517
CAMERON OREGON	R328503	R991150710	4640 SW MACADAM AVE	154,876

Owner	Prop Id	RNO	Site Address	Sq. Ft.
CARGILL INC	R514906	R941270810	800 WI/ N RIVER ST	12,081
CARGILL INC	R316269	R941270390	800 N RIVER ST	276,665
CHEVRON USA INC	R315771	R941180050	5533 WI/ NW DOANE AVE	128,880
CLAIRMONT, SABRINA V	R331708	R991350120	12700 SW FIELDING RD	26,628
COCHRAN,ROBERT L	R308096	R913700750	7502 SW MILES PL	6,629
COWAN,DONALD G &	R257938	R711300470	11650 SW RIVERWOOD RD	28,100
CRP/FPC RIVERSCAPE	R553371	R708970500	2220 NW FRONT AVE	122,235
CUTRERA, STEPHEN H &	R331712	R991350160	SW FIELDING RD	1,841
CUTRERA, STEPHEN H TR &	R331703	R991350040	12760 SW FIELDING RD	32,883
DAVIS,GLEN S &	R257947	R711300870	11837 SW RIVERWOOD RD	18,758
DAVISON, JAMES L &	R257963	R711301680	11322 SW RIVERWOOD RD	5,663
DAVISON, JAMES L &	R257962	R711301630	11322 WI/ SW RIVERWOOD RD	6,580
DORDEVIC, DEAN M &	R257932	R711300260	11578 SW RIVERWOOD RD	33,807
DUSSIN FAMILY HOLDINGS LLC	R568131	R649853580	0715 SW BANCROFT ST	102,054
EBNER,MARISA &	R308086	R913700530	7356 SW MILES PL	2,961
ENGEL,PETER M JR	R308087	R913700550	7364 SW MILES PL	3,012
EQUILON ENTERPRISES LLC	R315902	R941200090	3610-3640 NW FRONT AVE	31,638
EQUILON ENTERPRISES LLC	R315909	R941200210	3610-3640 WI/ NW ST HELENS RD	6,342
EQUILON ENTERPRISES LLC	R315956	R941201000	3610-3640 WI/ NW ST HELENS RD	23,000
EVANS,CAREY R TR &	R256170	R708800590	200 SW CAREY LN, UN A	18,802
EVANS,CAREY R TR &	R256176	R708800990	No Situs	13,091
EVRAZ INC NA	R239681	R649774290	14400 N RIVERGATE BLVD	5,924,978
FELDMAN,ALAN H	R331710	R991350140	12765 SW FIELDING RD	45,998
FREMONT PLACE LP	R298550	R883803450	1650 NW NAITO PKWY, BLDG 304	288,885
FREVACH LAND CO	R325463	R971340030	12800 NW MARINA WAY	624,547
FRONT AVENUE I LLC	R238218	R649741610	5034 NW FRONT AVE	509,931
FRONT AVENUE I LLC	R315893	R941191230	5034 WI/ NW FRONT AVE	70,331
FRONT AVENUE II LLC	R238223	R649741630	4950 NW FRONT AVE	667,536
GABRIEL,HARRY W JR TR &	R257933	R711300310	11614 W/ SW RIVERWOOD RD	29,158
GABRIEL,HARRY W JR TR &	R257934	R711300320	11614 SW RIVERWOOD RD	30,573
GATX TANK STORAGE TERMINALS CO	R323828	R961030050	11400 NW ST HELENS RD	583,338
GLACIER NORTHWEST INC	R102754	R009618850	931 N RIVER ST	124,118
GLACIER NORTHWEST INC	R102753	R009618780	931 N RIVER ST	145,700
GS II INC	R315776	R941180130	6350 NW FRONT AVE	378,486
GUNDERSON INC	R315912	R941200500	4700 NW FRONT AVE	892,897
GUNDERSON INC	R315919	R941200570	4700 WI/ NW FRONT AVE	869,404
GUNDERSON INC	R315894	R941191240	4700 WI/ NW FRONT AVE	649,394
HAGEL,MICHAEL P &	R331701	R991350020	12780 SW FIELDING RD	47,649
HALL,DANIEL W &	R308089	R913700590	7400 SW MILES PL	4,925
HANNA,KIRK	R232763	R638800180	10808 SW RIVERWOOD RD	36,610
HARRISON,KENNY L &	R257969	R711600010	11350 SW RIVERWOOD RD	36,448

Owner HENRY, THOMAS P & HERMAN,STAN HOUSER, DOUGLAS G IRVJOY 3RD GENERATION CORP ITO, MENDEZ & A SSOCIATES LLC J R SIMPLOT COMPANY J R SIMPLOT COMPAN JOHNS LANDING APARTMENTS HOLDI JOHNS LANDING APARTMENTS HOLDI KINDER MORGAN LIQUIDS TERMINAL KULONGOSKI,JUSTIN & LAKESIDE INDUSTRIES LANGLEY ST JOHNS LL LD COMMODITIES NORTHWEST LEE,ALFRED K LEWIS & CLARK COLLE LEWIS & CLARK COLLE LEWIS & CLARK COLLE LINDQUIST LANDS LLC LINDQUIST,STUART H LINDQUIST,STUART H LINDSTROM,LARRY L & LINNTON WATER CREDITS LLC LINNTON WATER CREDITS LLC LOCKERT, ANDREW G LUHYA LLC MANNELIN, DEREK R & MARTY, JOHN ET AL MC CORMACK, WIN MC CORMACK, WIN MC CORMICK & BAXTEI CREOSOTING MC CORMICK PIER CONDOMINIUM METRO METRO METRO METRO

METRO

	Prop Id	RNO	Site Address	Sq. Ft.
	R330593	R991260230	10228 SW RIVERSIDE DR	19,528
	R102746	R009618680	1300 WI/ N RIVER ST	81,396
TR	R257972	R711600310	11476 SW RIVERWOOD RD	96,082
	R315924	R941200650	3838 NW FRONT AVE	1,306,850
	R308093	R913700690	7430 SW MILES PL	3,070
IY	R325206	R971260240	14003 N RIVERGATE BLVD	905,390
Y	R505947	R971260340	No Situs	11,624
	R328513	R991150950	4640 S/ SW MACADAM AVE	3,839
	R328512	R991150940	4920 SW LANDING DR	50,232
	R315782	R941180200	6080 WI/ NW FRONT AVE	331,369
8	R308092	R913700650	7426 SW MILES PL	6,129
	R315883	R941191120	4850 NW FRONT AVE	388,355
LC	R192040	R425807870	8940 N BRADFORD ST	305,633
	R305200	R903701950	900 N THUNDERBIRD WAY	137,804
	R308097	R913700770	7510 SW MILES PL	5,677
GE	R330597	R991260270	9920 SW RIVERSIDE DR	4,541
GE	R330575	R991260010	SW RIVERSIDE DR	6,970
GE	R330592	R991260220	E/ SW MACADAM AVE	16,843
	R315944	R941200870	3660 S/ NW FRONT AVE	16,197
TR &	R232757	R638800070	10940 WI/ SW RIVERWOOD RD	9,556
TR &	R232758	R638800080	10940 SW RIVERWOOD RD	31,056
2 X	R257930	R711300110	11550 SW RIVERWOOD RD	66,740
	R323803	R961021120	10504 WI/ NW ST HELENS RD	36,833
	R323802	R961021110	10504 NW ST HELENS RD	910,556
	R100219	R001100470	12020 SW RIVERSIDE DR	30,940
	R330579	R991260070	10268 SW RIVERSIDE DR	45,774
	R257955	R711301100	11835 SW RIVERWOOD RD	21,115
	R330582	R991260110	10110 SW RIVERSIDE DR	18,579
	R257942	R711300700	11878 WI/ SW RIVERWOOD RD	1,983
	R257941	R711300660	11878 SW RIVERWOOD RD	8,920
R	R314762	R941070620	6900 N EDGEWATER ST	1,846,204
	R537325	R548800010	NW NAITO PKWY	491,200
	R263873	R739100180	SWC/ BRADFORD & N RICHMOND AVE	27,297
	R324112	R961120410	SEC/ RICHMOND & N BRADFORD ST	213,069
	R324152	R961120990	N VAN BUREN AVE	30,653
	R502442	R961121420	S/ N WILLAMETTE BLVD	352,702
	R324110	R961120390	S/ N PIERCE AVE	374,681

Owner	Prop Id	RNO	Site Address	Sq. Ft.
METRO	R324166	R961121240	N VAN BUREN AVE	56,198
METRO	R309982	R921300010	SPRINGWATER CORRIDOR	45,567
METRO	R327959	R991110500	SPRINGWATER CORRIDOR	60,661
METRO	R327981	R991110750	SPRINGWATER CORRIDOR	114,595
METRO	R257368	R709900150	SPRINGWATER CORRIDOR	311,078
METRO	R330312	R991220510	SE OAKS PARK WAY	26,588
METRO	R330317	R991220570	SE OAKS PARK WAY	223,225
METRO	R502734	R991141260	SPRINGWATER CORRIDOR	185,389
METRO	R502733	R991141250	SPRINGWATER CORRIDOR	337,942
METRO	R257367	R709900010	SPRINGWATER CORRIDOR	203,165
METRO	R502728	R991230730	SPRINGWATER CORRIDOR	501,893
MORSE BROS INC	R325482	R971340320	12222 NW MARINA WAY	802,435
MORSE, JAMES K	R232759	R638800090	11100 SW RIVERWOOD RD	95,766
MULTNOMAH COUNTY	R330279	R991220100	8240 SW MACADAM AVE	70,320
NORTHWEST NATURAL GAS CO	R324171	R961121300	7900 WI/ NW ST HELENS RD	40,969
NORTHWEST NATURAL GAS CO	R324159	R961121120	7900 NW ST HELENS RD	100,782
NORTHWEST NATURAL GAS CO	R324113	R961120420	7598 NW ST HELENS RD	1,013,825
NORTHWEST NATURAL GAS CO	R324160	R961121130	7441 NW ST HELENS RD	52,919
NOUREDINE,HADI	R257929	R711300010	11530 SW RIVERWOOD RD	70,210
OAKS PARK ASSOCIATION	R330303	R991220430	7805 SE OAKS PARK WAY	1,502,415
OREGON HEALTH & SCIENCE	R326743	R991030410	2600 SW MOODY AVE	220,355
OREGON MUSEUM OF SCIENCE &	R326759	R991030700	1945 WI/ SE WATER AVE	90,094
OREGON MUSEUM OF SCIENCE &	R504993	R991030800	SE MARKET ST	79,343
OREGON MUSEUM OF SCIENCE &	R657639	R668200180	SE CARUTHERS ST	8,549
OREGON MUSEUM OF SCIENCE &	R247368	R668200150	2201 SE 2ND PL	122,697
OREGON STATE OF	R327920	R991100840	0720 S/ SW BANCROFT ST	11,447
OREGON STATE OF - HWY COMM	R149863	R226500520	SE HAWTHORNE BLVD	1,502
OREGON STATE OF	R149851	R226500400	No Situs	22,012
OREGON STATE OF	R275763	R794000300	SE CLAY ST	16,067
OREGON STATE OF	R275761	R794000220	49 W/ SE CLAY ST	31,900
OREGON STATE OF	R657366	R991151440	5250 SW LANDING SQUARE DR	142,874
OREGON STATE OF	R645901	R991100014	SW ROSS ISLAND WAY	627,778
OREGON STATE OF	R268081	R752721960	513 WI/ SE MARION ST	227,236
OREGON STATE OF	R326757	R991030680	1500 E/ SW HARBOR WAY	127,742
OREGON STATE OF	R326756	R991030630	1500 E/ SW HARBOR WAY	121,131
OREGON STATE OF-STATE L	R325190	R971230090	15540 WI/ N LOMBARD ST	122,691
OREGON STATE OF- STATE L	R141437	R180236200	No Situs	40,618
OREGON STATE OF- STATE L	R326766	R991030770	No Situs	4,795
OREGON STATE OF-STATE L	R328540	R991151370	No Situs	47,290
OREGON STATE OF-LEASED	R102748	R009618690	N RIVER ST	47,910
OREGON STATE OF-LEASED	R326762	R991030730	MC CALL'S WATERFRONT	3,995

Owner	Prop Id	RNO	Site Address	Sq. Ft.
OREGON STATE OF- ODOT-LEASED	R605592	R961110460	8444 WI/ NW ST HELENS RD	25,255
OREGON YACHT CLUB LTD	R330374	R991230400	6901 SE OAKS PARK WAY	384,312
OSB2LAN IVON LLC	R197255	R448700590	306 SE IVON ST	124,096
OSVOLD,RALPH N &	R331709	R991350130	SW FIELDING RD	5,638
OSVOLD,RALPH N &	R331707	R991350110	12720 SW FIELDING RD	18,668
OWENS CORNING ROOFING	R325466	R971340060	11444 NW ST HELENS RD	1,261,409
OWENS CORNING ROOFING	R499025	R961030310	11444 WI/ NW ST HELENS RD	276,710
PACIFIC POWER & LIGHT CO	R141439	R180236240	No Situs	2,540
PACIFICA AT RIVERSCAPE	R612387	R637100010	NW RIVERSCAPE ST	76,624
PALMER,ROBERT W &	R257940	R711300610	11734 SW RIVERWOOD RD	22,498
PARANJPE,SURESH C-33.7253% &	R331711	R991350150	11150 SW RIVERWOOD RD	42,010
PDC DBA PROSPER PORTLAND	R141440	R180236250	1362 NW NAITO PKWY	173,745
PELLEGRINI,RANDY H	R330580	R991260080	10234 SW RIVERSIDE DR	13,664
PERRY,JASON &	R331704	R991350080	12750 SW FIELDING RD	16,809
PHILLIPS 66 COMPANY	R315769	R941180040	5528 NW DOANE AVE	117,469
PORT OF PORTLAND	R316330	R941280500	3556 WI/ NW FRONT AVE	509,502
PORT OF PORTLAND	R325509	R971350540	TERMINAL 4	138,934
PORT OF PORTLAND	R256362	R708887100	13035 N RIVERGATE BLVD	811,052
PORT OF PORTLAND	R324084	R961110340	N BRADFORD ST	99,038
PORT OF PORTLAND	R323764	R961020390	11020 W/ N LOMBARD ST	563,514
PORT OF PORTLAND	R324085	R961110360	8940 WI/ N BRADFORD ST	152,536
PORT OF PORTLAND	R324063	R961110010	8940 WI/ N BRADFORD ST	130,913
PORT OF PORTLAND	R315711	R941171120	6208 S/ N ENSIGN ST	139,891
PORT OF PORTLAND	R540489	R649831522	5225 N CHANNEL AVE	526,303
PORT OF PORTLAND	R315705	R941171030	6208 N ENSIGN ST	120,912
PORT OF PORTLAND	R540488	R649831508	N CHANNEL AVE	24,085
PORT OF PORTLAND	R316352	R941280820	2800 N/ NW FRONT AVE	18,124
PORT OF PORTLAND	R543792	R649840300	5420 N LAGOON AVE	28,880
PORT OF PORTLAND	R540223	R649831494	4349 N PORT CENTER WAY	282,920
PORT OF PORTLAND	R269771	R766004290	PART/TERMINAL 1 SOUTH	10,950
PORT OF PORTLAND	R256223	R708880036	No Situs	473,258
PORT OF PORTLAND	R323769	R961020420	TERMINAL 4	224,904
PORT OF PORTLAND	R323795	R961021100	11040 N LOMBARD ST	3,084,956
PORT OF PORTLAND	R256242	R708881588	N LOMBARD ST	374,430
PORT OF PORTLAND	R315985	R941201280	3556 NW FRONT AVE	714,144
PORT OF PORTLAND	R316326	R941280440	3556 WI/ NW FRONT AVE	753,534
PORT OF PORTLAND	R540243	R649831500	4747 S/ N CHANNEL AVE	128,830
PORT OF PORTLAND- LEASED	R256264	R708882410	15660 N LOMBARD ST	1,653,939
PORT OF PORTLAND- LEASED	R256247	R708881600	15660 WI/ N LOMBARD ST	114,929
PORT OF PORTLAND- LEASED	R256360	R708887000	13333 N RIVERGATE BLVD	969,774
PORT OF PORTLAND- LEASED	R506017	R708887010	13333 N RIVERGATE BLVD	1,385,357
PORT OF PORTLAND- LEASED	R323812	R961021190	No Situs	11,174

Owner PORT OF PORTLAND- LEASED PORT OF PORTLAND- LEASED PORT OF PORTLAND- LEASED KINDER PORTLAND CITY OF POR
PORT OF PORTLAND- LEASED PORT OF PORTLAND- LEASED KINDER PORTLAND CITY OF PORTLAND CITY OF
LEASED KINDER PORTLAND CITY OF PORTLAND CITY OF
PORTLAND CITY OF PORTLAND CITY OF
PORTLAND CITY OF PORTLAND CITY OF
PORTLAND CITY OF PORTLAND CITY OF PORTLAND CITY OF PORTLAND CITY OF PORTLAND CITY OF PORTLAND CITY OF
PORTLAND CITY OF PORTLAND CITY OF PORTLAND CITY OF PORTLAND CITY OF PORTLAND CITY OF PORTLAND CITY OF
PORTLAND CITY OF PORTLAND CITY OF PORTLAND CITY OF PORTLAND CITY OF PORTLAND CITY OF
PORTLAND CITY OF PORTLAND CITY OF PORTLAND CITY OF PORTLAND CITY OF
PORTLAND CITY OF PORTLAND CITY OF PORTLAND CITY OF
PORTLAND CITY OF
PORTLAND CITY OF
PORTLAND CITY OF
PORTLAND CITY OF

Prop Id	RNO	Site Address	Sq. Ft.
R610375	R649831511	4435-4747 N CHANNEL AVE	1,207,953
R256254	R708881910	15540 WI/ N LOMBARD ST	659,557
 R323818	R961021250	11040 WI/ N LOMBARD ST	489
 R256315	R708885000	N KELLEY POINT PARK RD	4,162,361
R325185	R971230030	No Situs	69,140
R192036	R425807250	NWC/ PHILADELPHIA & N BRADFORD ST	105,378
R192035	R425807000	NWC/ PITTSBURG & N BRADFORD ST	95,939
 R323763	R961020380	TERMINAL 4	32,630
R192038	R425807470	8706 WI/ N BRADFORD ST	158,613
R192021	R425806020	6543 WI/ N BURLINGTON AVE	20,365
 R192023	R425806160	N SIDE/ ST JOHNS BRIDGE	19,422
R192039	R425807670	8706 N BRADFORD ST	205,955
R192032	R425806620	6543 N BURLINGTON AVE	248,520
 R192022	R425806050	N PITTSBURG AVE	21,688
R592200	R649867700	N BASIN AVE	122,954
R540190	R649831490	4099 N PORT CENTER WAY	344,874
 R527712	R667708320	SW NAITO PKWY	117,693
R527708	R180200020	10 NW NAITO PKWY	42,118
R140319	R180200010	30 SW NAITO PKWY	6,515
R527711	R667708310	SW NAITO PKWY	40,376
R527710	R667708290	SW NAITO PKWY	39,657
R527693	R667708100	SW NAITO PKWY	61,947
R326751	R991030550	1500 SW HARBOR WAY	103,713
R527700	R667708230	SW NAITO PKWY	38,903
R527699	R667708210	SW NAITO PKWY	37,993
R527698	R667708190	SW NAITO PKWY	37,234
R246142	R667708130	SW NAITO PKWY	143,159
R490503	R991030780	No Situs	8,852
R246198	R667710420	SW NAITO PKWY	145,089
R149861	R226500500	SE HAWTHORNE BLVD	2,689
R275762	R794000250	SE HAWTHORNE BLVD	869
R149858	R226500480	5 SE MADISON ST	32,706
R315957	R941201040	3660 NW FRONT AVE	26,999
R330625	R991270270	No Situs	399,377
R331706	R991350100	No Situs	138,274
R562910	R882450450	SW GAINES ST	78,163
R313370	R929400670	SE MCLOUGHLIN BLVD	25,785
R175534	R357100010	799 SW NEVADA ST	748,769
R330300	R991220400	No Situs	170,517
 R330301	R991220410	WI/ SE OAKS PARK WAY	189,849
R330293	R991220280	WI/ SE OAKS PARK WAY	22,995
R330343	R991220920	7720 WI/ SW MACADAM AVE	46,930
R268068	R752721320	SE OAKS PARK WAY	1,761
R308099	R913700810	No Situs	5,269

Willamette River Greenway Inventory – Goal 15 Update – Adopted December 16, 2020

Prop Id	RNO	Site Address	Sq. Ft.
R268070	R752721360	SE OAKS PARK WAY	83,951
R330322	R991220650	No Situs	182,333
R167182	R300406940	No Situs	44,971
R308101	R913700850	No Situs	37,439
R330337	R991220860	SW MACADAM AVE	225,357
R330340	R991220890	No Situs	64,932
R328449	R991141000	No Situs	62,100
R328387	R991140150	No Situs	216,765
R328474	R991150040	No Situs	36,321
R328471	R991141220	No Situs	19,986
R328380	R991140100	No Situs	34,183
R273480	R780208140	6404 SW BEAVER AVE	175,569
R328381	R991140110	No Situs	41,220
R328384	R991140130	No Situs	336,264
R328523	R991151130	TOE ISLAND	20,307
R527694	R667708110	SW NAITO PKWY	50,629
R543801	R882450010	0899 SW CURRY ST	112,707
R625653	R991150380	ROSS ISLAND	1,267,993
R327882	R991100440	No Situs	205,955
R246140	R667708120	1020 SW NAITO PKWY	44,195
R330326	R991220750	7720 SW MACADAM AVE	33,949
R328442	R991140930	No Situs	24,531
R330342	R991220910	7720 WI/ SW MACADAM AVE	209,073
R487357	R649795140	1816 SW MONTGOMERY ST	189,886
R325467	R971340100	No Situs	467,485
R325485	R971350100	No Situs	61,260
R325470	R971340160	E/ NW ST HELENS RD	53,252
R325472	R971340180	12500 NW MARINA WAY	2,748,759
R268080	R752721800	W END/ SE HARNEY ST	168,108
R328447	R991140970	No Situs	712
R502735	R991141270	No Situs	2,189
R100214	R001100430	11800 S/ SW MILITARY LN	22,312
R250983	R681100006	SE WEBBER ST	120,092
R102750	R009618740	1208 N RIVER ST	68,204
R102749	R009618700	1208 WI/ N RIVER ST	22,612
R330581	R991260100	10000 SW RIVERSIDE DR	15,126
R331700	R991350010	12790 SW FIELDING RD	47,049
R308094	R913700710	7432 SW MILES PL	3,157
R308095	R913700730	7440 SW MILES PL	5,120
	R268070R330322R167182R308101R330337R330340R328449R328471R328471R328380R328381R328381R328381R328381R328381R328381R328381R328381R328381R328381R328381R328381R328381R328381R328381R328381R32842R30326R325467R325470R325470R325472R305170R305170R3057750R3057	R268070R752721360R330322R991220650R167182R300406940R308101R913700850R330337R991220800R328449R99114000R328387R991140150R328474R991140100R328471R991140100R273480R780208140R328381R991140130R328381R991140130R328384R991140130R328381R991140130R328381R991140130R328381R991140130R527694R667708110R527694R667708120R32842R991150380R32842R991140330R32842R991120750R328442R991140930R330342R991220750R328442R991140930R325467R649795140R325467R971340100R325470R971340160R325472R971340180R325473R991140970R325474R991140970R325475R649795140R100214R009618700R100214R0091100430R100214R009618700R330581R991350010R331700R91350010R331700R91350010R331700R91350010R308094R913700710	R268070R752721360SE OAKS PARK WAYR330322R991220650No SitusR167182R300406940No SitusR308101R913700850No SitusR330337R991220860SW MACADAM AVER330330R991220890No SitusR328449R99114100No SitusR328371R991140100No SitusR328372R991140100No SitusR328383R991140100No SitusR328384R991140100No SitusR328381R991140100No SitusR328382R991140100No SitusR328383R991140100No SitusR328384R991140100No SitusR328385R991151130TOE ISLANDR527694R667708110SW NAITO PKWYR543801R8824500100899 SW CURRY STR625653R991150380ROSS ISLANDR327882R991100440No SitusR330326R991220700720 SW MACADAM AVER330342R991220910720 WJ SW MACADAM AVER330342R991340100No SitusR325467R971340100No SitusR325472R971340180LS00 NW MARINA WAYR325473R99114070No SitusR325474R99114070No SitusR325475R99114070No SitusR325476R99114070No SitusR325477R99114070No SitusR325478R99114070No SitusR325479R99114070No SitusR325471R9911

Owner	Prop Id RNO		Site Address	Sq. Ft.	
RIVERSIDE INDUSTRIAL	R323830	R961030080	E SIDE/ 11000 BLOCK NW FRONT AVE	157,639	
ROBERT A HART AND SUSAN L	R257964	R711301730	11312 SW RIVERWOOD RD	7,969	
ROBERTS,DUNCAN L &	R331705	R991350090	12742 SW FIELDING RD	15,652	
ROSS ISLAND SAND & GRAVEL CO	R197256	R448700650	2611 SE 4TH AVE	120,315	
ROSS ISLAND SAND & GRAVEL CO	R328459	R991141110	4129 SE MCLOUGHLIN BLVD	2,209,797	
ROSS ISLAND SAND & GRAVEL CO	R328484	R991150370	4315 WI/ SE MCLOUGHLIN BLVD	3,092,576	
SAKRETE OF PACIFIC NORTHWEST I	R316315	R941280350	1402 N RIVER ST	113,648	
SANCTUARY HOLDINGS LLC	R257970	R711600110	11388 SW RIVERWOOD RD, A	90,374	
SAUSE BROS INC	R315900	R941200060	3710 NW FRONT AVE	114,681	
SCHNITZER INVEST CORP	R325510	R971350550	12005 WI/ N BURGARD RD	432,010	
SCHNITZER PROPERTIES LLC	R257953	R711301080	11831 SW RIVERWOOD RD	19,632	
SCHNITZER STEEL INDUSTRIES INC	R325522	R971350710	12005 N BURGARD RD	3,181,194	
SCHNITZER STEEL INDUSTRIES INC	R123693	R118300200	12005 WI/ N BURGARD RD	181,473	
SCHOEN,GREGG	R257937	R711300420	11706 SW RIVERWOOD RD	33,254	
SCHULTZ,STEPHEN &	R331702	R991350030	12770 SW FIELDING RD	58,155	
SCHURE, DENIS T	R308098	R913700790	7520 SW MILES PL	4,722	
SEAPORT MIDSTREAM HOLDINGS LLC	R498331	R961021310	9930 NW ST HELENS RD	471,542	
SHAVER TRANSPORTATION CO	R315885	R941191140	4900 NW FRONT AVE	99,610	
SHIPYARD COMMERCE CENTER LLC	R543777	R649840290	5555 N CHANNEL AVE	2,805,56	
SHIPYARD COMMERCE CENTER LLC	R506872	R941180390	5555 WI/ N CHANNEL AVE	2,439,693	
SHIPYARD COMMERCE CENTER LLC	R506868	R941201320	5555 WI/ N CHANNEL AVE	295,960	
SHORE TERMINALS LLC	R491070	R961110430	9420 WI/ NW ST HELENS RD	293,182	
SHORE TERMINALS LLC	R518295	R649815980	9420 NW ST HELENS RD	658,189	
SHORELINE CONDOMINIUMS	R553327	R708970110	E/ NW FRONT AVE	43,353	
SHORELINE CONDOMINIUMS	R553366	R708970100	E/ NW FRONT AVE	46,674	
SILTRONIC CORP	R324183	R961130010	7200 NW FRONT AVE	2,331,61	
SK COMPANY OF OREGON LLC	R197236	R448700030	250 SE DIVISION PL	72,507	
SOPPE,THOMAS D &	R308091	R913700630	7414 SW MILES PL	3,589	
SPADA,CHARISSE M	R232762	R638800140	10900 SW RIVERWOOD RD	26,462	
STEEL HAMMER PROPERTIES LLC	R263875	R739100380	8524 W/ N CRAWFORD ST	57,067	
STEEL HAMMER PROPERTIES LLC	R263874	R739100250	8524 W/ N CRAWFORD ST	320,111	
STELLWAY,DAVID L &	R256167	R708800450	10400 SW RIVERSIDE DR	18,367	
SULZER PUMPS (US) INC	R316362	R941280900	2800 NW FRONT AVE	528,101	
SUMMIT PROPERTIES INC	R298548	R883803120	1462 NW NAITO PKWY	108,988	
T & E INVESTMENTS LLC	R327917	R991100790	0720 W/ SW BANCROFT ST	92,274	

Owner
TANKER BASIN LLC
TEED,RONALD L &
THE LANDING AT MACADAM LLC
THE LANDING AT MACADAM LLC
THE MARINE SALVAGE CONSORTIUM
TOC HOLDINGS CO
TOC HOLDINGS CO
TRANSLOADER INTERNATIONAL
TRI-COUNTY METROPOLITAN
UNION PACIFIC RAILROAD CO
UNION PACIFIC RAILROAD COMPANY
UNITED STATES OF AMERICA
UNIVERSITY OF PORTLAN
UNIVERSITY OF PORTLAN
UNKELES FAMILY L L C
WATERFRONT PEARL
WAVERLEY COUNTRY CLI
WAVERLY MARINA ASSN
WILLAMETTE SAILING CL
WILSON,RONNIE K &
WL-SKB JOHNS LANDING
Z R Z REALTY COMPANY
Z R Z REALTY COMPANY
ZUPAN,MICHAEL J EST O

Owner

	Prop Id	RNO	Site Address	Sq. Ft.
	R315786	R941180260	5480 WI/ NW FRONT AVE	782,256
	R232754	R638800010	10960 SW RIVERWOOD RD	34,451
	R327894	R991100610	SW BOND AVE	53,296
	R327891	R991100600	SW BOND AVE	208,041
GE	R315704	R941171010	6211 N ENSIGN ST	182,890
	R325487	R971350180	10350 WI/ N TIME OIL RD	439,606
	R325497	R971350380	10350 WI/ N TIME OIL RD	1,260,811
	R324091	R961110400	8888 NW ST HELENS RD	188,349
	R657638	R668200170	SE 2ND PL	47,120
	R316364	R941280920	No Situs	79,100
IY	R316791	R941340030	No Situs	205,003
IY	R305199	R903701900	No Situs	3,748
IY	R140724	R180210190	446 NW NAITO PKWY	33,018
IY	R305186	R903700860	No Situs	57,754
	R325473	R971340190	No Situs	136,743
	R324067	R961110120	8010 NW ST HELENS RD	293,017
	R315695	R941170920	6767 N BASIN AVE	299,922
	R315697	R941170940	6735 N BASIN AVE	482,684
TLAND	R315768	R941180010	5000 N WILLAMETTE BLVD	822,463
TLAND	R315775	R941180100	5828 N VAN HOUTEN PL	1,464,305
.С	R316265	R941270280	820-822 N RIVER ST	35,886
L	R618590	R882430010	NW NAITO PKWY	108,937
Y CLUB	R256169	R708800510	No Situs	18,470
SSN	R237048	R649711980	513 SE MARION ST	45,786
IG CLUB	R273479	R780207940	6336 SW BEAVER AVE	69,282
k l	R330598	R991260290	9990 SW RIVERSIDE DR	9,732
DING	R328530	R991151230	5550 WI/ SW MACADAM AVE	32,162
ANY	R327850	R991100010	3121 WI/ SW MOODY AVE	427,335
ANY	R327878	R991100420	3121 SW MOODY AVE	312,074
ST OF	R257950	R711301020	11833 SW RIVERWOOD RD	22,350

Appendix D: Special Habitat Area Criteria (page 9)

Below is a list of the eligibility criteria used to designate Special Habitat Areas for the Natural Resources Inventory. For a detailed description of each criteria, please refer to the Natural Resources Inventory Update, Project Report, October 3, 2012.

Code	Criteria
Р	Area contains sensitive or unique plant populations
W	Wetlands and associated seeps, springs and streams that are part of the wetland complex
0	Native oak
В	Bottomland hardwood forest
Ι	Riverine island
D	River delta
М	Migratory stopover habitat
C	Corridor between patches or habitats
S	An at risk wildlife species uses the habitat area or feature on more than incidental basis to complete one or more life history stages
E	Elk migratory corridor
G	Upland habitat or landscape feature important to individual grassland-associated species or assemblages of grassland-associated species on more than an incidental basis
U	Resource or structure that provides critical or unique habitat function in natural or built environments (such as bridges or street trees)

Appendix E: Historic Resource Inventory (HRI) (Map 9)

Appendix F: Historic Landmarks (Map 9)

Map ID	Address	Original Name	Date	Rank	Original Function
53224	111 NE Steel Bridge	Steel Bridge Interlocking Plant	1911	111	Interlocker
53157	7805 SE Oaks Park Way	The Oaks Amusement Park	1905	1	Amusement Park
51245	8879 SE Ninth Avenue	Fred W. Graves Residence	1904		Residence
53179	10504 NW St Helens Road	10504 NW St Helens Road	1916	unranked	Office
51964	2200 NW Front Avenue	Steffen Shipyard (site)	<null></null>	unranked	
51633	4747 N Channel Avenue	Freightliner Building	1978		Office
51970	4900 NW Front Avenue	Shaver Transportation Company	ca. 1935		Sea Plane Hangar (?)
54810	11033 NW Front Avenue	11033 NW Front Avenue	ca. 1900		Residence
54809	10921 NW Front Avenue	10921 NW Front Avenue	ca. 1900		Residence
51966	2800 NW Front Avenue	Willamette Iron & Steel Works	ca. 1925	unranked	
51969	3710 NW Front Avenue	3710 NW Front Avenue	1974	unranked	Offices
51424	6767 N Basin Avenue	Coast Guard Building	1973	unranked	Office
51423	6735 N Basin Avenue	U.S. Naval Reserve	1972		U.S. Navy Corps and Marine Training Center
50251	822 N River Street	Fireboat Station #2	1923		Fireboat Station
51611	100 SE Caruthers Street	100 SE Caruthers Street	1962		Office
52497	4129 SE McLoughlin Boulevard	4129 SE McLoughlin Boulevard	1926		Aerial Tramway
52838	600 Se Powell Blvd	600 Se Powell Blvd	1926		Bridge
52567	2500 S Moody St	Marquam Bridge	1966		Bridge
54182	00000 Willamette River	Ross Island	<null></null>		Island
55660	1701 SE Water Street	PEPCO Garage	1927	unranked	Garage
50323	6900 N Pittsburg Avenue	6900 N Pittsburg Avenue	1888	unranked	
51496	9550 N Bradford Street	9550 N Bradford Street	1860	unranked	
51495	9530 N Bradford Street	9530 N Bradford Street	1852	unranked	
51998	0 NW Glisan Street	Steel Bridge	1912		Bridge
51962	650 NW Front Avenue	650 NW Front Avenue	ca. 1915		Freight Offices
50237	6500 NW Front Avenue	Spokane, Portland and Seattle Railroad Bridge	1907		Railroad Bridge
50329	Oregon Maritime Museum	Steamer Portland II	1947		Ship Assist Tug
52940	6507 N Richmond Avenue	6507 N Richmond Avenue	<null></null>	unranked	
51553	6700 N Burlington Avenue	6700 N Burlington Avenue	1850s	unranked	
51968	3600 NW Front Avenue	Fremont Bridge	1971-1973		Bridge
52326	5400 N Lagoon Avenue	Portland Airport	1929	unranked	
50285	3530 NW Front Avenue	Municipal Terminal #1	ca. 1929		Public Dock (?)
50296	30 NE Oregon Street	30 NE Oregon Street	1940		Park
52498	4449 SE McLoughlin Boulevard	4449 SE McLoughlin Boulevard	<null></null>	unranked	
51195	7951 SE Seventh Avenue	Sellwood Park Bathhouse	1912		Park Structure
51612	200 SE Caruthers Street	200 SE Caruthers Street	<null></null>	unranked	
55943	4349 SE McLoughlin Boulevard	4349 SE McLoughlin Boulevard	1904		Streetcar Line
51349	6700 N Alta St.	Lewis and Clark Expedition Campground (site of)	<null></null>	unranked	
55797	8000 N Channel Ave	Swan Island Ship Repair Yards and Dry Docks	<null></null>		
53003	00000 SW Salmon Street	Portland's First Hanging (site)	1859	unranked	
53919	00000 SW Stark Street	Offices and Municipal Boat Landing of the Portland Doc Comm	<null></null>	unranked	

Map ID	Historic Name	Common Name	Built	Туре
49186	Albers Brothers Milling Company		1911	Historic Landmark
49357	Portland General Electric Co. Station L Group	Lincoln Substation; Stephens Substation	1910	Historic Landmark
49357	Portland General Electric Co. Station L Group	Lincoln Substation; Stephens Substation	1910	Historic Landmark
49469	USS Blueback (SS 581)		1959	Historic Landmark
49758	St. John's Episcopal Church	Oaks Park Pioneer Church	1851	Historic Landmark
50224	Broadway Bridge	Bridge # 6757	1913	Historic Landmark
50225	Burnside Bridge	Bridge # 511	1924	Historic Landmark
50257	Hawthorne Bridge	Willamette River Bridge # 2757; Madison Strt Brg	1909	Historic Landmark
50279	Morrison Bridge	MORRISON BRIDGE	1958	Historic Landmark
50326	St. Johns Bridge		1931	Historic Landmark
50339	Visitors Information Center	McCall's Waterfront Restaurant	1949	Historic Landmark
51748	Benson, Amos, Residence		1910	Historic Landmark
55606	Herschell-Spillman Noah's Ark Carousel	Oaks Park Carousel	1915	Historic Landmark
657299	Motor Torpedo Boat PT-658	PT-658 Motor Torpedo Boat	1945	Historic Landmark
49755	Skidmore / Old Town Historic District		NA	Historic District



www.portlandoregon.gov/bps/riverplan

