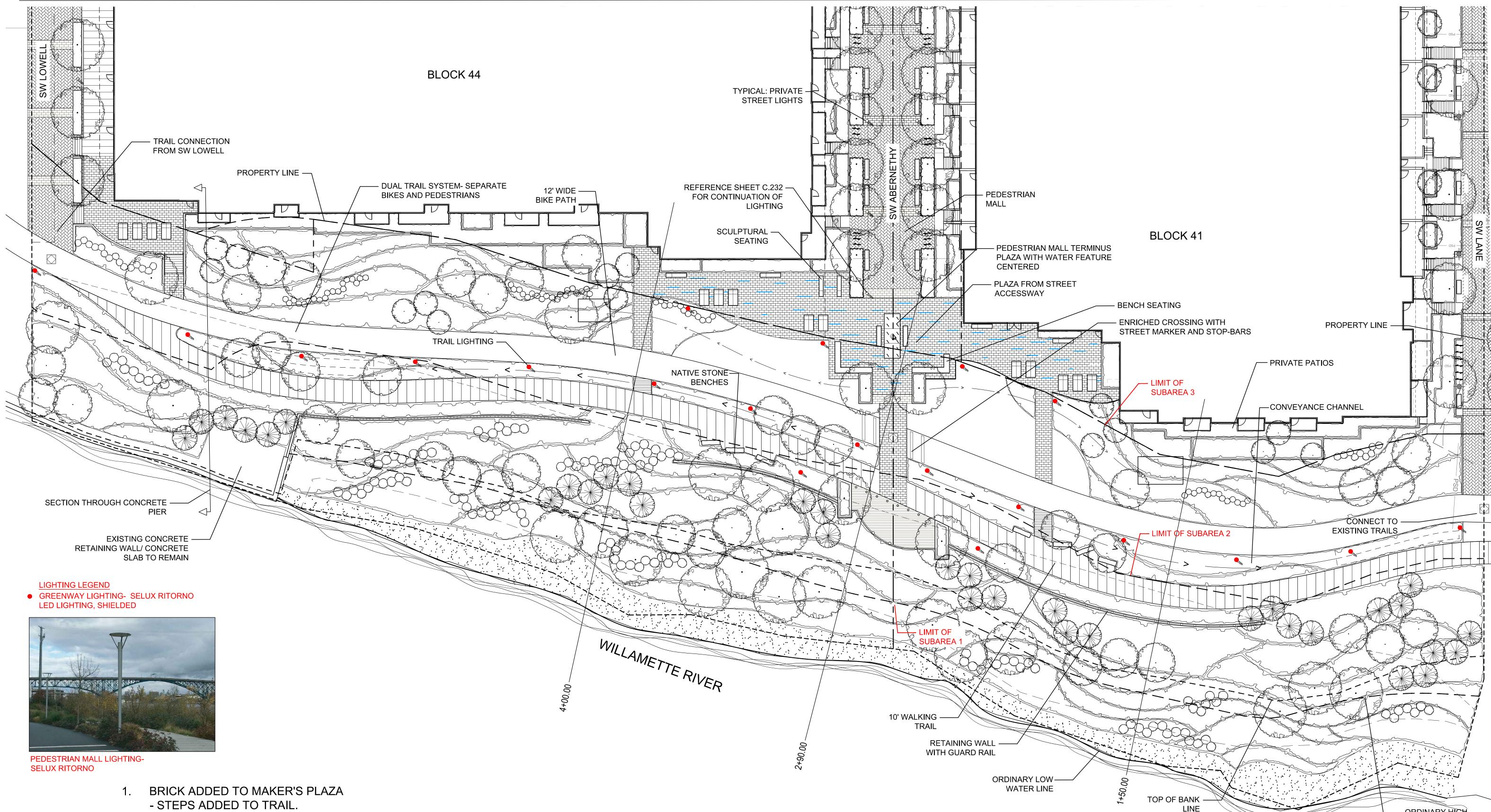


Landscape Architecture

AM Blocks Narrative regarding fourteen (14) drawings attached being modified with date 9-22-2020. These sheets are being modified to allow curvilinear Abernethy landward bonus plazas with expanded lawn that flows up to meet bonus plazas providing more welcoming spaces from the trails that are easily accessed by pedestrians. Reference drawing C.216 Subarea 3 that indicates that 80% of Subarea 3 is still being provided as required, that 60% of required landscape is planted in shrubs, and revised tabulation is provided for ground cover. These calculations are over minimum required. Exhibit C.219 indicates that to provide shrubs over required, some ground cover was reduced and some shrubs were increased. These two (2) above mentioned drawings can be compared to same drawings dated 6-22-2020. Drawing C.218 indicates that trees remain unchanged – this drawing has been re-submitted as Bonus area and maker's plaza have changed.

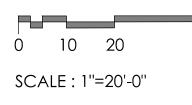
Several changes have been made to the Maker's Plaza. A set of steps to the east of the plaza provides direct connection to the trails. The Maker's plaza is all brick, including steps, and the low planter to the north of the plaza has been deleted. The grades to the east of the plaza have been adjusted so there is no longer a need for a guardrail providing a more open and welcoming plaza. In addition, the type of furniture has been changed to lounge chairs inviting public use.

Remainder of drawings attached required changes due to the two main improvements documented above.



- STEPS ADDED TO TRAIL.
- 2. CURVED BONUS PLAZAS WITH **GRASS CONNECTION**
- 3. LIGHTS LOCATIONS AT BONUS PLAZAS MODIFIED



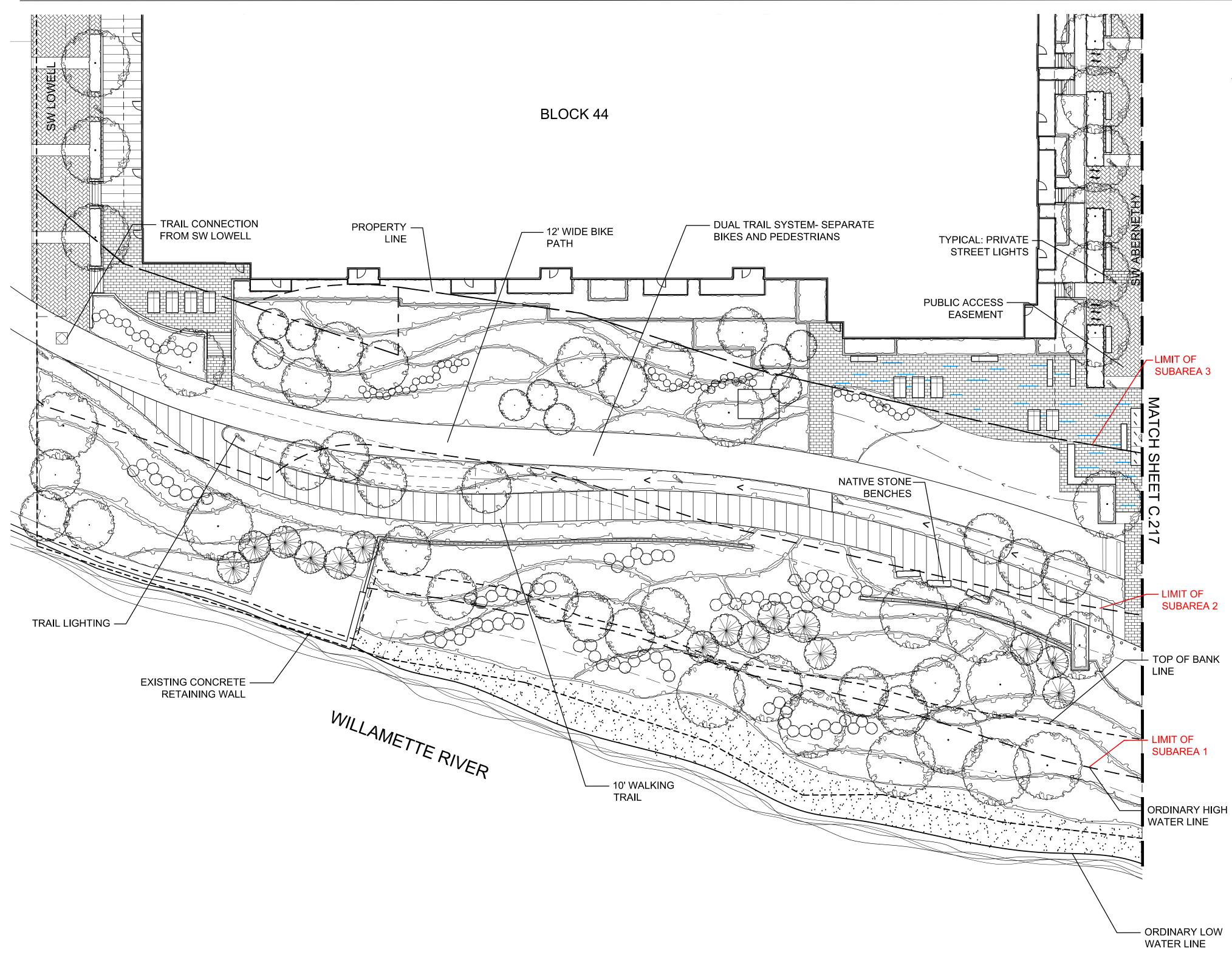




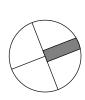
ALAMO MANHATTAN BLOCKS | GREENWAY REVIEW SUBMITTAL | 9/22/2020

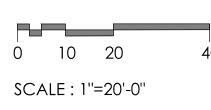
LANDSCAPE - GREENWAY LIGHTING / DEVELOPMENT PLAN- OVERALL GREENWAY REVIEW # (LU-20-102914 DZM GW) EXHIBIT C.215

ORDINARY HIGH WATER LINE LIMIT OF SUBAREA 1



- BRICK ADDED TO MAKER'S PLAZA 1. - STEPS ADDED TO TRAIL.
- 2. CURVED BONUS PLAZAS WITH **GRASS CONNECTION**
- CHART MODIFIED 3.







PLANTING TABULATIONS PER SECTION 33.510.253 E.5.f LANDSCAPING

Greenway Landscaping- Eighty (80) percent of the area that is not covered by buildings, trails, or other allowed non-landscaped area must be covered by shrubs or ground cover, and all trees

REQ

- Subarea 1, the area beginning 3 line to the high water line (12,80 requirements:
- 1. 80% of the area must be covered cover. 12,801 s.f. x 80%= 10,24
- 2. Shrubs. At least 80% of the requ planted in shrubs; 10,241 s.f. x 8
- 3. Trees. Trees are not required, but 4. Ground cover. All of the required planted with shrubs or trees mus cover plants
- 5. Plant list. Only plants listed in th Subarea 1 Plant List may be plan
- 6. Installation of landscaping. All pl and number to meet the coverage Planting is not allowed during the

Subarea 2, the area beginning at the ordinary high water and measuring 45' landward of the top of bank. 31,956 s.f. must meet the following requirements:

- 1. 80% of the area must be covered cover. 31,956 s.f. x 80%= 25,55 2. Shrubs. At least 80% of the requ
- planted in shrubs. 25,565 s.f. x 3. Trees. At least one tree must be
- of required landscaped area. 25,565 s.f./ 400 s.f. = 63 trees.
- 4. Ground cover. All of the required planted with shrubs must be fully cover plants
- 5. Plant list. Only plants listed in th Subarea 2 and 3 Plant list of the planted. At least eight different
- 6. Installation of landscaping. All pla and number to meet the coverage

Subarea 3, the area beginning 45' landward of the top of bank to 100' landward of top of bank (36,897 s.f. - 13,470 s.f. trails = 23,427 s.f.) must meet the follow

- 1. 80% of the area must be covered cover. 23,427 s.f. x 80%= 18,74
- 2. Shrubs. At least 60% of the requ planted in shrubs. At least 50% requirement must be listed in the Subarea 2 and 3 Plant list, 19.2
- 3. Trees. At least 1 tree must be pla landscaped area. At least 50% of requirement must be listed in the Subarea 2 and 3 Plant List of the 18,742 s.f. / 1,000 s.f. = **19 trees**
- 4. Ground cover. All of the required planted with shrubs must be fully cover plants. At least 50% of the listed in the South Waterfront Gre List.

Plant list. 50% of required plantin Waterfront Greenway Subarea 2 on the Nuisance Plants List or Re Portland Plant List are prohibited

5. Installation of landscaping. All pla and number to meet the coverage

LANDSCAPE - GREENWAY DEVELOPMENT PLAN- SOUTH GREENWAY REVIEW # (LU-20-102914 DZM GW) EXHIBIT C.216

required by this paragraph must be installed in the ground and healthy.

QUIRED 3 feet above the ordinary low water 01 s.f.) must meet the following	PROVIDED	
ed in shrubs or ground 41 s.f. req. planting	10,996 s.f. planted area provided	
uired planting must be 80% = 8,193 s.f. req. shrubs	10,076 s.f. shrubs provided	
out are allowed	10 Trees are planted in subarea 1.	
d landscaped area that is not ist be fully covered with ground	890 s.f. ground cover provided on remaining area	
he South Waterfront Greenway anted.	All required planting within subarea 1 is from Subarea 1 Plant List.	
planting must be of a sufficient size ge standards within five years. ne summer.	All plant material will meet min. size and spacing requirements to meet coverage standards within five years.	

26,370 s.f. planted area provided
23,060 s.f. shrubs provided
67 trees provided
3,310 s.f. ground cover provided on remaining area.
All planting within subarea 2 is from Subarea 2 and 3 Plant List and eight species are provided
All plant material will meet min. size and spacing requirements to meet coverage standards within five years.

ving requirements:		
d in shrubs or ground 2 s.f. req. planting	20,627 s.f. planted area provided	18,926 sf
uired landscaped area must be of the shrubs used to meet this South Waterfront Greenway 51 s.f. x 60%= 11,245 s.f. shrubs	12,447 s.f. shrubs provided	(excluding lawn) 11,866 sf
anted for every 1,000 s.f. of of the trees used to meet this e South Waterfront Greenway e Portland Plant List. 5 required	27 trees provided	
l landscaped area that is not covered with ground ground cover plants must be eenway Subarea 2 and 3 Plant	-8,180 s.f. groundcover provided on remaining area	7,060 sf
ng must utilize the South and 3 Plant List. Plants included equired Eradication List of the l.	50% of the required planting within subare 3 is from the Subarea 2 and 3 Plant List	а
lanting must be of a sufficient size le standards within five years.	All plant material will meet min. size and spacing requirements to meet coverage standards within five years.	