



## OWNER/DEVELOPER

#### **ALAMO MANHATTAN**

WADE JOHNS
3012 FAIRMONT STREET, SUITE 100
DALLAS, TX 75201
PH: 469.941.4514 EMAIL: WADE.JOHNS@ALAMOMANHATTAN.COM

## ARCHITECT - BLOCKS 42,45

HENSLEY LAMKIN RACHEL, INC.
JEANCARLO SAENZ
14881 QUORUM DRIVE ST. 550
DALLAS, TEXAS 75254
Ph. 923 732 6400 PH: 972.726.9400 EMAIL: JEANCARLO@HLRINC.NET

## CIVIL ENGINEER

# OTAK, INC MIKE PEEBLES

808 SW 3RD AVE, SUITE 300 PORTLAND, OR 97204 PH: 503.415.2416 EMAIL: MIKE.PEEBLES@OTAK.COM

## LANDSCAPE ARCHITECT

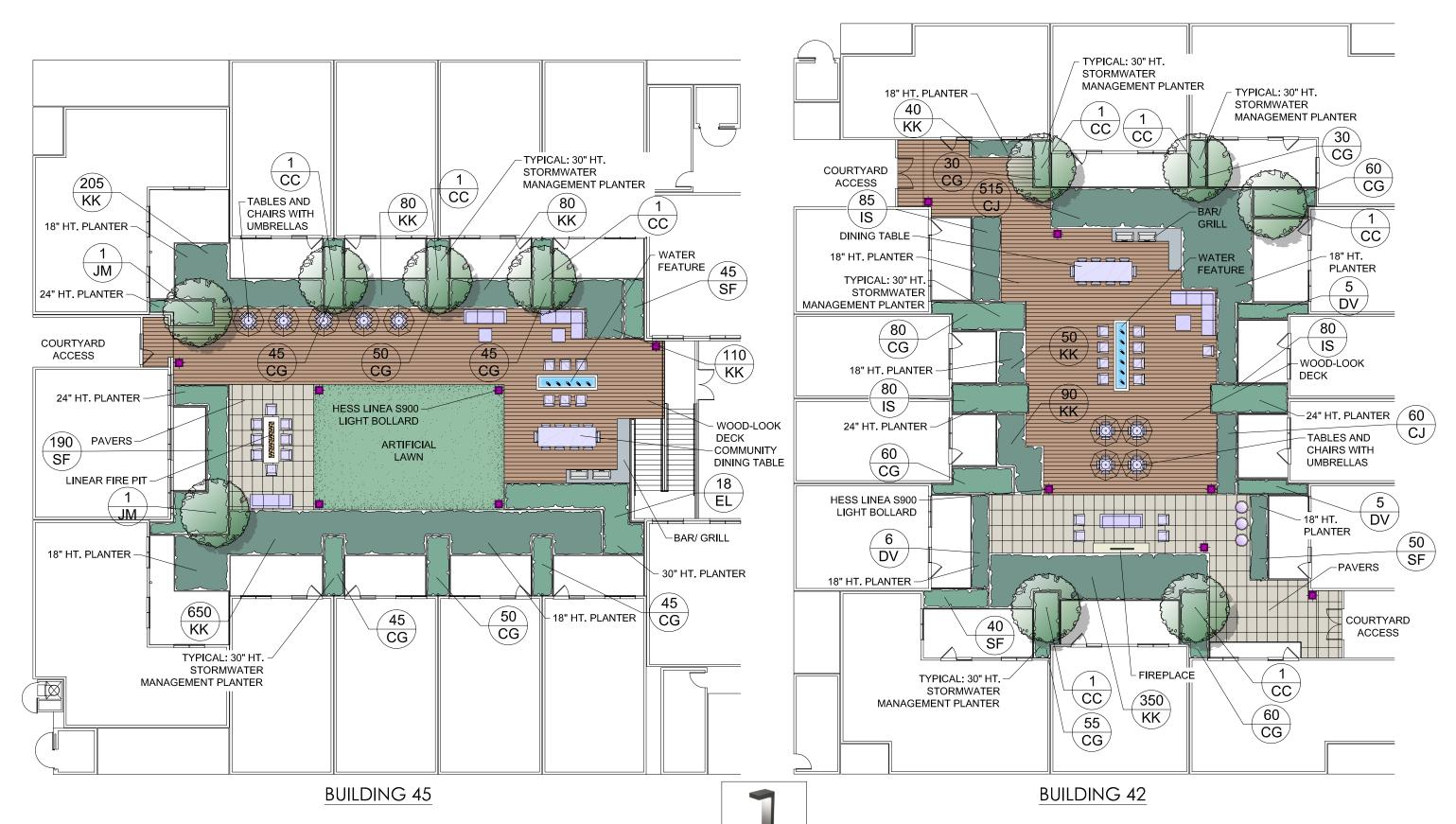
#### **LINDA TYCHER & ASSOCIATES**

LINDA TYCHER
11411 N. CENTRAL EXPRESSWAY, SUITE V
DALLAS, TX 75243
PH: 214.750.1210
EMAIL: LINDA@LINDATYCHERDESIGN.COM

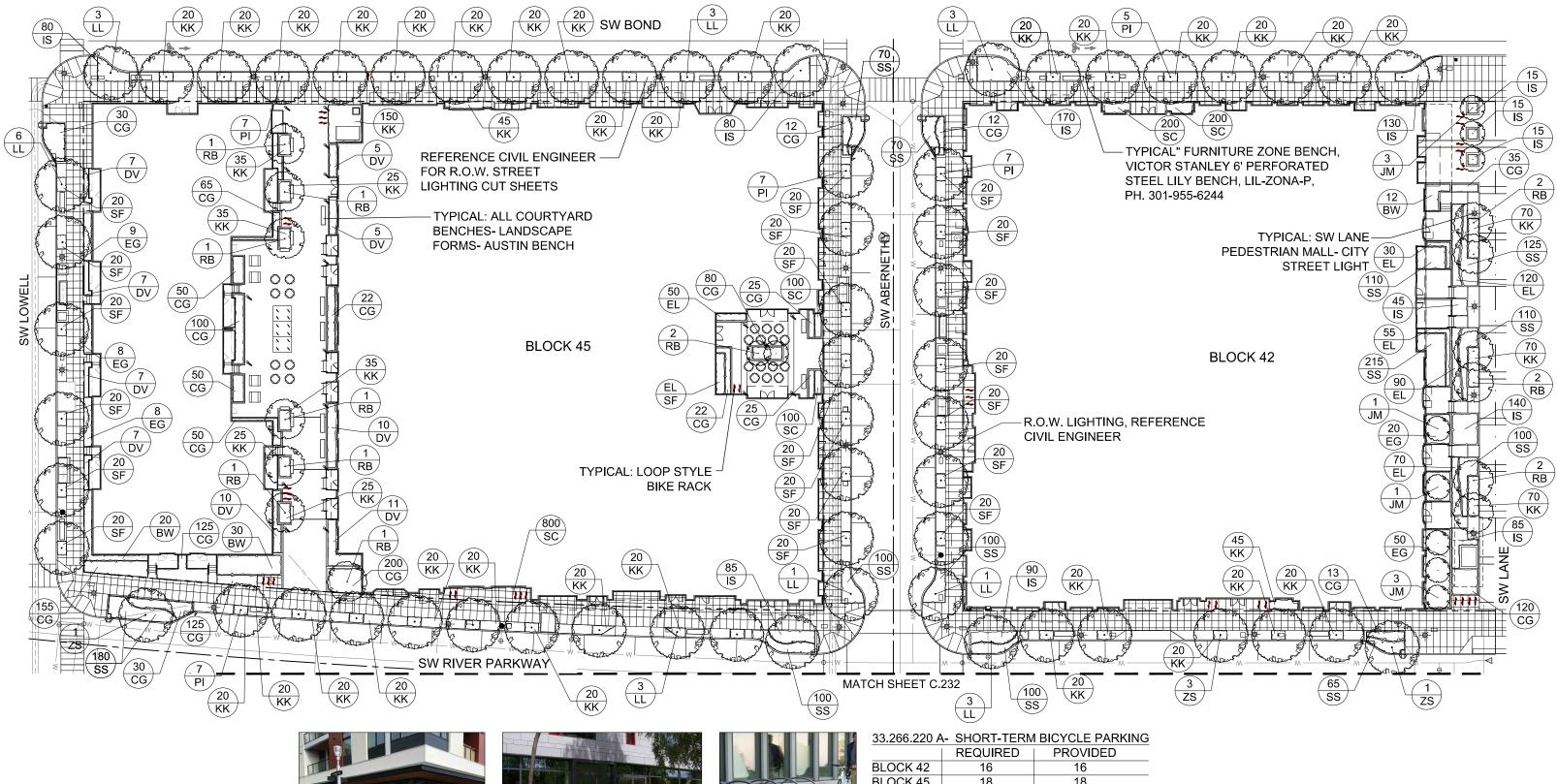








- HESS LINEA S900 LIGHT BOLLARD 6 TOTAL (BUILDING 45) 6 TOTAL (BUILDING 42)

















BLOCK 45

REFERENCE SHEET C.235 FOR PLANT CHART AND PLANT IMAGES



Prunis virginiana Betula nigra 'Canada Red' 'Cully'





Parrotia persica 'Vanessa'



Acer palmatum 'Emperor I'



Tilia cordata 'Greenspire'



Zelkova serrata 'Village Green'



Abelia grandiflora 'Edward Goucher'



Buxus sempervirens 'Suffruticosa'



Iris sibirica



Lavandula angustifolis Mahonia repens "Hidcote Blue"





Polystichum munitum



Viburnum davidii



Carex obnupta



Arctostaphylos uva ursi

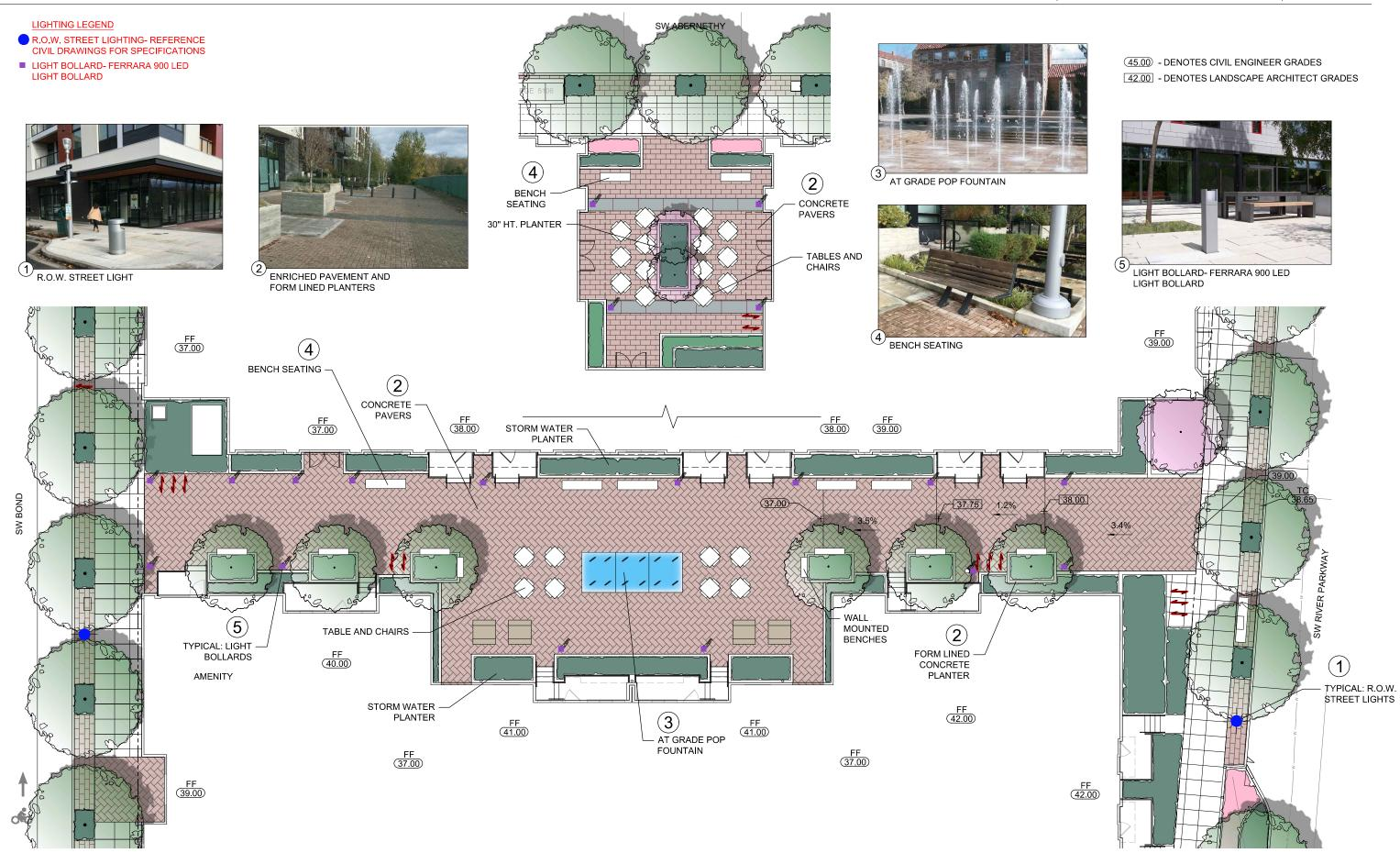


Trachelospermum jasminoides

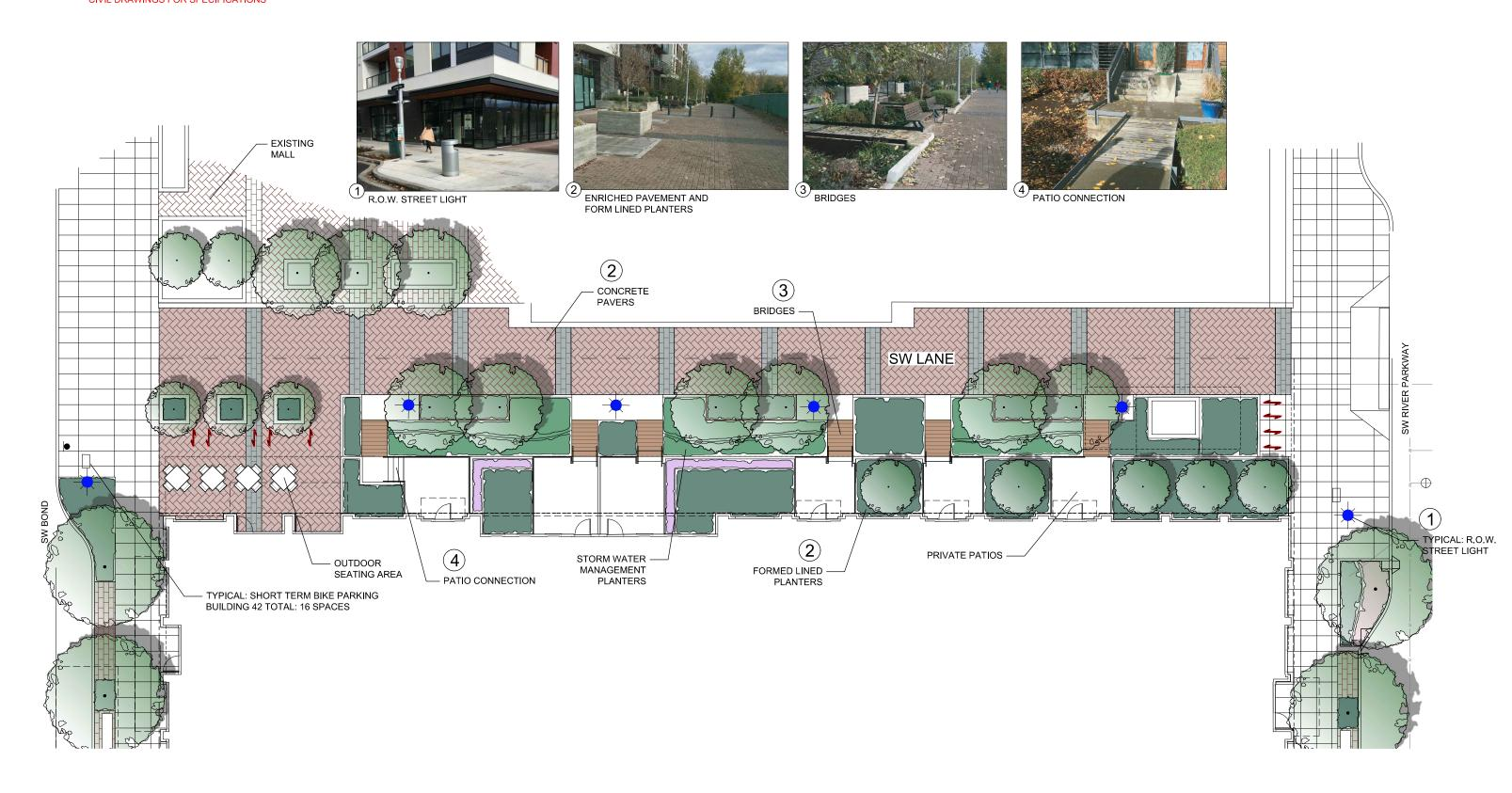
#### Public R.O.W. - Level 2 - Plant List

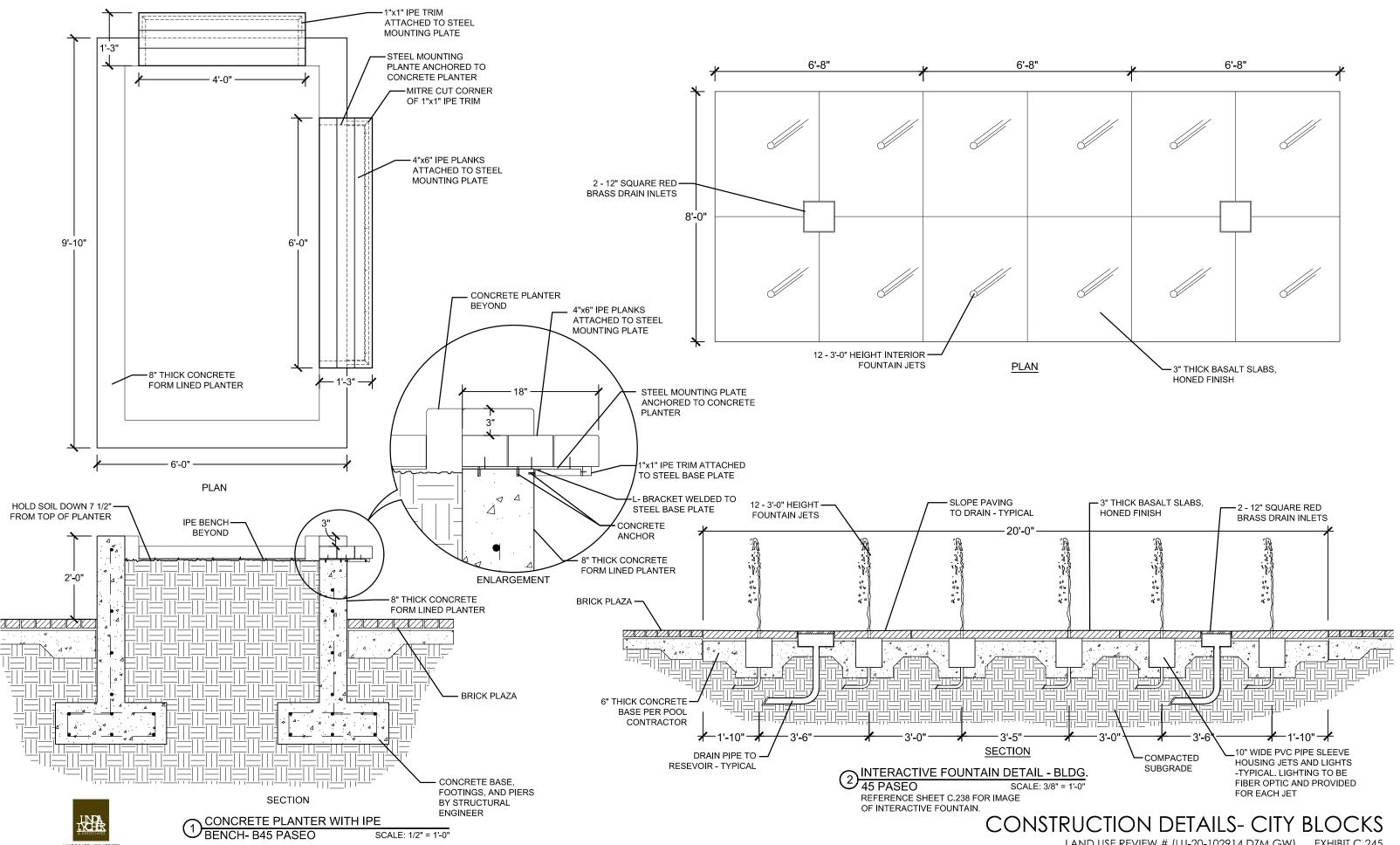
	Public R.O.W Level 2	- Piani Lisi		
Key	Scientific Name	Common Name	SIZE	SPACING
-	Trees			
CC	Prunus virginiana 'Canada Red'	Canada Red Chokecherry	3" cal.	Per Plan
RB	Betula nigra 'Cully'	'Heritage' River Birch	3" cal.	Per Plan
PΙ	Parrotia persica 'Vanessa'	Persian Ironwood 'Vanessa'	4" cal.	Per Plan
JM	Acer palmatum 'Emperor 1'	Emperor 1 Japanese Maple	3" cal.	Per Plan
LL	Tilia cordata 'Greenspire'	'Greenspire' Littleleaf Linden	4" cal.	Per Plan
ZS	Zelkova serrata 'Village Green'	'Village Green' Zelkova	4" cal.	Per Plan
	Shrubs			
EG	Abelia grandiflora	'Edward Goucher' Abelia	5 gal.	2'-6" o.c.
BW	Buxus sempervirens	Dwarf English Boxwood	5 gal.	2'-6" o.c.
	'Suffruticosa'			
IS	Iris sibirica	Siberian Iris	1 gal.	12" o.c.
EL	Lavandula angustifolia	Hidcote Blue	5 gal.	2'-6" o.c.
	'Hidcote Blue'	English Lavender		
CG	Mahonia repens	Creeping Oregon Grape	1 gal.	12" o.c.
SF	Polystichum munitum	Sword Fern	1 gal.	12" o.c.
DV	Viburnum davidii	David Viburnum	5 gal.	2'-6" o.c.
	Ground Cover			
SS	Carex obnupta	Slough Sedge	1 gal.	12" o.c.
KK	Arctostaphylos uva ursi	Kinnikinnick	1 gal.	12" o.c.
CJ	Trachelospermum	Confederate Jasmine	1 gal.	12" o.c.
	jasminoides			
SC	Seasonal Color	Seasonal Color	4" pot	6" o.c.



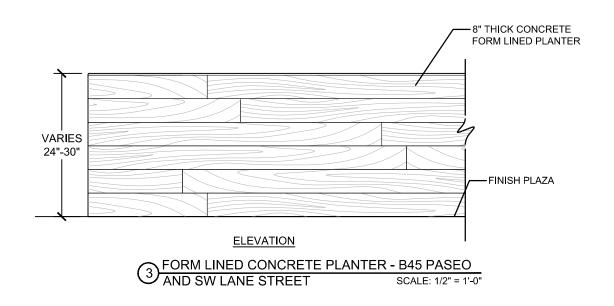


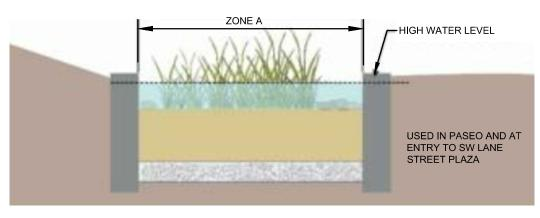
R.O.W. STREET LIGHTING- REFERENCE CIVIL DRAWINGS FOR SPECIFICATIONS



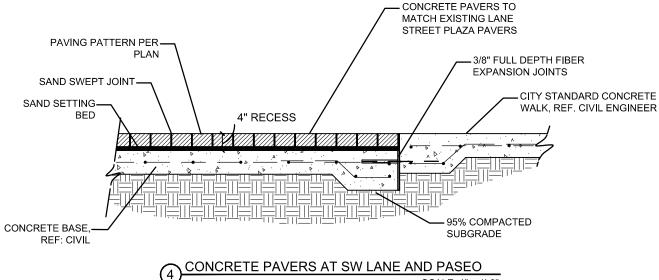








STORM WATER PLANTER- FLAT BOTTOM
FACILITY TYPICAL DETAIL- FIGURE 2-34 SCALE: NTS





- **GENERAL NOTES**
- 1. ERRORS AND OMISSIONS ARE THE RESPONSIBILITY OF THE "ENGINEER OF RECORD". IF ERRORS OR OMISSIONS ARE FOUND AFTER THE PERMIT HAS BEEN ISSUED, THE PERMITTEE OR ITS CONTRACTOR SHALL CONTACT THE ENGINEER OF RECORD (BRIAN A. BALLERINI OF OTAK, INC. AT 503-415-2416) TO HAVE THE CORRECTIONS MADE. ALL CHANGES WILL REQUIRE THE APPROVAL OF THE CITY ENGINEER PRIOR TO THE
- 2. THE CONTRACTOR SHALL HAVE AT ALL TIMES ON-SITE, THE APPROVED CONSTRUCTION DRAWINGS & SPECIAL SPECIFICATIONS, CITY OF PORTLAND STANDARD SPECIFICATIONS & STANDARD DRAWINGS, AND ALL OTHER APPLICABLE SPECIFICATIONS BOOKS AND MANUALS. ELECTRONIC EQUIVILENT ARE
- 3. ALL CONSTRUCTION METHODS AND MATERIALS SHALL CONFORM TO THESE DRAWINGS AND THE APPLICABLE REQUIREMENTS OF THE 2010 EDITION OF THE CITY OF PORTLAND STANDARD CONSTRUCTION SPECIFICATIONS AND ALL REVISIONS AND SPECIAL SPECIFICATIONS.
- 4. A PRECONSTRUCTION CONFERENCE WITH CITY STAFF AND AN APPROVED TEMPORARY TRAFFIC CONTROL PLAN (ISSUED IN CONJUNCTION WITH A STREET /SIDEWALK CLOSURE PERMIT) ARE REQUIRED BEFORE COMMENCING WORK. SEE PERMIT FOR SCHEDULING A PRECONSTRUCTION CONFERENCE AND ACQUISTION OF THE TTCP.
- 5. ELEVATIONS ARE BASED ON CITY OF PORTLAND DATUM FROM BENCH MARK NO. 3754, ELEVATION = 35.449, LOCATED AT SW MOODY AVE AND SW WHITAKER ST.
- 6. ATTENTION EXCAVATORS: OREGON LAW REQUIRES YOU TO FOLLOW RULES ADOPTED BY THE OREGON UTILITY NOTIFICATION CENTER. THOSE RULES ARE SET FORTH IN OAR 952-001-0010 THROUGH OAR 952-001-0090. YOU MAY OBTAIN COPIES OF THESE RULES FROM THE CENTER BY CALLING [503.232.1987]. IF YOU HAVE ANY QUESTIONS ABOUT THE RULES, YOU MAY CONTACT THE CALL CENTER. YOU MUST NOTIFY THE CENTER AT LEAST 2 BUSINESS DAYS, BUT NOT MORE THAN 10 BUSINESS DAYS, BEFORE COMMENCING AN EXCAVATION. CALL [811 OR 1-800-332-2344].

**ENCROACHMENTS** 7. STREET FURNISHINGS ARE SHOWN FOR REFERENCE ONLY. THE INSTALLATION OF ALL STREET FURNITURE INCLUDING BUT NOT LIMITED TO BENCHES, NON CITY INSTALLED BIKE RACKS, GARBAGE CANS, ELECTRICAL SYSTEMS (CONDUIT, CONDUCTORS, OUTLETS), AND PUBLIC ART, ARE NOT AUTHORIZED UNDER THIS PERMIT.

## **UNANTICIPATED CONTAMINATED MATERIAL**

A SEPARATE REVOCABLE PERMIT IS REQUIRED

- 8. REMOVE AND DISPOSE (AT A PROPER LOCATION OR LANDFILL) ALL MATERIALS EXCAVATED FROM WORK IN THE RIGHT-OF-WAY. FOR DISPOSAL ON PRIVATE PROPERTY, SECURE A FILL PERMIT, PRIOR TO BEGINNING WORK FROM THE BUREAU OF DEVELOPMENT SERVICES (BDS). PROVIDE A COPY OF THE APPROVED FILL PERMIT TO THE STREET CONSTRUCTION INSPECTOR.
- FOR UNANTICIPATED CONTAMINATED MEDIA ENCOUNTERED, THE PERMITTEE/APPLICANT OR ITS AGENT SHALL BE RESPONSIBLE FOR ALL COSTS ASSOCIATED WITH THE MANAGEMENT, AND DISPOSAL OF CONTAMINATED MEDIA ENCOUNTERED. THE PERMITTEE IS ALSO RESPONSIBLE FOR ALL RESULTANT DELAYS.
- THE PERMITTEE OR ITS AGENT SHALL PROVIDE THE CITY (ENGINEERING AND INSPECTION) WITH COPIES OF ALL DISPOSAL PERMITS FROM THE PERMITTED DISPOSAL FACILITY, ANALYTICAL RESULTS USED TO GAIN ACCEPTANCE OF THE CONTAMINATED MEDIA, AND DISPOSAL RECEIPTS/DAILY WEIGH SLIPS. DAILY WEIGH SLIP AMOUNTS SHALL BE CHECKED AGAINST INSPECTOR'S DAILY REPORTS. THE PERMITTEE MUST USE AN OREGON FACILITY FOR DISPOSAL OF THE CONTAMINATED MEDIA.

#### UTILITIES

- 9. UTILITIES SHOWN ON THESE PLANS ARE FOR INFORMATION AND COORDINATION PURPOSES ONLY AND ARE NOT AUTHORIZED FOR INSTALLATION UNDER THE PUBLIC STREET IMPROVEMENT PERMIT. PRIVATE AND PUBLIC UTILITY COMPANIES ARE REQUIRED TO SECURE SEPARATE UTILITY PERMITS FROM THE PBOT FOR ALL WORK WITHIN THE PUBLIC RIGHT-OF-WAY.
- 10. COORDINATION OF ALL UTILITY RELOCATES, REMOVALS, OR INSTALLATION WITHIN THE LIMITS OF WORK IS THE RESPONSIBILITY OF THE PERMITTEE/CONTRACTOR.
- 11. STORM AND SANITARY SEWERS ARE BEING CONSTRUCTED UNDER JOB # ????, AS APPROVED BY THE BUREAU OF ENVIRONMENTAL SERVICES.
- 12. WATER MAINS AND SERVICES ARE BEING CONSTRUCTED UNDER JOB # ????, AS APPROVED BY THE WATER BUREAU.

## STREET PAVEMENT

- 13. ALL MANHOLE LIDS AND VALVE BOXES SHALL BE ADJUSTED TO FINISHED STREET GRADE.
- 14. THE STREET INSPECTOR WILL MAKE THE FINAL DETERMINATION OF THE LIMITS OF PAVEMENT RESTORATION, INCLUDING SAWCUT LINES AND SKIN PATCHING. THE PERMITTEE/CONTRACTOR SHALL CONSULT WITH THE STREET INSPECTOR PRIOR TO SAWCUTTING OR DEMOLISHING OF PAVEMENT.
- 15. SAWCUTS SHALL BE STRAIGHT MATCHLINES TO CREATE A BUTT JOINT BETWEEN THE EXISTING PAVEMENT AND NEW PAVEMENT AND ALL NEW PAVEMENT JOINTS SHALL BE SAND SEALED.
- 16. EXISTING PAVEMENT SECTION WIDTHS OF 2 FEET OR LESS BETWEEN PROPOSED SAWCUT AND EXISTING PAVEMENT EDGE (I.E. UTILITY TRENCH REPAIR), SHALL BE RESTORED PER STD. DWG. P-505.
- 17. PAVEMENT SECTION SHALL BE AS SHOWN ON THE STREET TYPICAL SECTION(S) OR MATCH EXISTING PAVEMENT IF EXISTING IS A THICKER SECTION.

## **CURBS, SIDEWALKS, AND DRIVEWAYS**

- 18. UTILITY LIDS, MANHOLE COVERS, VALVE COVERS (THAT ARE NOT SHOWN ON THESE CONSTRUCTION DRAWINGS) ARE NOT ALLOWED IN THE THROUGH PEDESTRIAN ZONE. THEY MUST BE PLACED IN THE SIDEWALK FURNISHING OR BUILDING ZONE IF THE PROPER PBOT UTILITY PERMIT HAS BEEN SECURED.
- 19. FULL HEIGHT CURBS SHALL BE CONSTRUCTED AT ALL LOCATIONS UNLESS A NEW DRIVEWAY IS CONSTRUCTED AT THE SAME TIME AS THE CURB.
- 20. ALL SIDEWALK CONTRACTION JOINTS SHALL BE PER SECTION 00759.49 "CONTRACTION JOINTS" OF THE STANDARD CONSTRUCTION SPECIFICATION AND CITY STANDARD DWG P-551.
- 21.NO FUTURE DRIVEWAYS SHALL BE CONSTRUCTED UNLESS THERE IS A BUILDING PERMIT ISSUED FOR AN ON-SITE PARKING SPACE, OR OTHER APPROVAL FROM BDS.
- 22. CONTRACTOR MAY USE CONCRETE OR ASPHALT CONCETE FROM THE PRE-APPROVED MIX DESIGNS LIST IF AVAILABLE. IF NOT, THE CONTRACTOR WILL NEED TO SUMBIT A MIX DESIGN FOR APPROVAL.
- 23.USE ONLY APPROVED DETECTABLE WARNING DEVICES FROM THE CITY'S CONSTRUCTION PRODUCTS LIST
- 24. ALL DRIVEWAYS ARE REQUIRED TO HAVE A MINIMUM OF 3 FEET OF HARD SURFACING BEHIND SIDEWALK (SEE STD DWG P-536).

#### STORM SEWER PIPE

- 25. THE ACCEPTABLE INLET LEAD PIPE MATERIALS ARE AS FOLLOWS:
  - C.S.P. ASTM C\_14, CLASS 3 WITH CLASS 'B' BEDDING AND BACKFILL
  - HDPE D 3035 SDR 26 WITH FLEXIBLE PIPE BEDDING AND GRANULAR BACKFILL
  - PVC ASTM D 3034 SDR 35 WITH FLEXIBLE PIPE BEDDING AND GRANULAR BACKFILL. PIPE BEDDING AND BACKFILL PER STANDARD PLAN NOS. P-100 AND P-101.
  - SURFACING PER STD. DWG. P-515, P-516 AND P-517.
- 26.FOR PLUGGING OF ABANDONED SEWER PIPES, AND FILLING ABANDONED PIPES, MANHOLES, AND CATCH BASINS, SEE SECTIONS 00490.43 AND 00490.44 RESPECTIVELY OF THE STANDARD SPECIFICATION.

#### **CATCH BASINS AND INLETS**

27.ALL CATCH BASIN AND INLETS SHALL BE CAST-IN-PLACE. CONSTRUCT CAST-IN-PLACE CATCH BASINS AND INLETS ACCORDING TO SECTION 00470.

## TRAFFIC AND PARKING CONTROL

- 28. THE CONTRACTOR MUST ACQUIRE AN APPROVED TEMPORARY STREET USE PERMIT (TSUP) PRIOR TO CLOSURE OF ANY STREET, SIDEWALK, TRAVEL LANE OR PARKING LANE. THE TSUP IS ACQUIRED FROM THE PERMIT CENTER LOCATED AT 1900 SW 4TH AVENUE.
- 29. THE CONTRACTOR SHALL NOT REMOVE OR COVER ANY TRAFFIC CONTROL SIGNS, PAVEMENT MARKINGS, OR BARRICADES THAT ARE NOT IDENTIFIED ON THE APPROVED TEMPORARY TRAFFIC CONTROL PLAN.
- 30. THE CONTRACTOR SHALL MAINTAIN ALL NECESSARY TEMPORARY TRAFFIC CONTROL DEVICES (INCLUDING BUT NOT LIMITED TO THE FOLLOWING - SIGNS, PAVEMENT MARKINGS, AND BARRICADES) UNTIL THE PERMANENT TRAFFIC CONTROL DEVICES ARE INSTALLED.
- 31. WHEN WORK INTERFERES WITH THE OPERATION OF A TRIMET BUS OR BUS STOP, CONTACT TRIMET AT 503-962-4949 A MINIMUM OF 14 DAYS PRIOR TO CLOSING OR DISRUPTING TRIMET'S OPERATION.
- 32.THE CONTRACTOR SHALL INSTALL OR REINSTALL ALL PERMANENT TRAFFIC CONTROL SIGNING, CURB AND PAVEMENT MARKINGS, AND BARRICADES.
- 33. THE CONTRACTOR SHALL SUBMIT MATERIALS LIST FOR APPROVAL 14 DAYS PRIOR TO INSTALLING PERMANENT TRAFFIC CONTROL SIGNING, CURB AND PAVEMENT MARKINGS, AND BARRICADES.
- 34.ALL NEW SIGN MATERIALS SHALL COMPLY WITH SECTION 2910 OF THE CITY OF PORTLAND STANDARD CONSTRUCTION SPECIFICATIONS. ALL SIGNS SHALL BE TYPE III OR IV BACKGROUND SHEETING ON ALUMINUM SIGN BLANKS. SIGN TYPES FOR EACH SIGN, AS SPECIFIED IN SECTION 2910.02, ARE NOTED IN THE
- 35.SIGNS AND SIGN POSTS REMOVED BY THE PERMITEE OR ITS AGENT SHALL BE DELIVERED TO THE BUREAU OF MAINTENANCE, ALBINA YARD. CONTACT JIM BUHLER AT 503-823-4056 TO ARRANGE A DELIVERY TIME. REMOVE ALL SIGNS, CONCRETE AND DEBRIS FROM THE POST PRIOR TO DELIVERY.
- 36. ALL CURB AND PAVEMENT MARKING MATERIALS SHALL BE ON THE CITY'S CONSTRUCTION PRODUCTS LIST (CPL) OR THE STATE'S QUALIFIED PRODUCTS LIST (QPL). ALL MATERIALS SHALL BE INSTALLED IN CONFORMANCE WITH THE MANUFACTURERS APPROVED APPLICATION PROCEDURE.
- 37. ALL LONGITUDINAL LINE WORK TO BE METHOD B (NON-PROFILE) EXTRUDED THERMOPLASTIC, 120 MILS
- 38. ALL TRANSVERSE LINE WORK, LEGENDS, SYMBOLS, AND ARROWS SHALL BE TYPE "B-HS" PREFORMED THERMOPLASTIC. BIKE LANE STENCILS, GREEN BICYCLE LANE MARKINGS, AND BIKE PATH RAILROAD MARKINGS SHALL BE 90 MILS THICK. ALL OTHER TRANSVERSE PAVMENT MARKINGS SHALL BE 120-125 MILS
- 39. THE CONTRACTOR SHALL REPAIR OR REPLACE ANY CURB OR PAVEMENT MARKINGS DAMAGED, WORN OUT OR REMOVED DUE TO CONTRACTOR'S OPERATION.
- 40.IN METERED DISTRICTS: ALL PARKING CONTROL SIGNING, METERS, POSTS AND PAVEMENT STRIPING & MARKINGS WILL BE INSTALLED BY CITY FORCES. NOTIFY PARKING CONTROL AT 503-823-7275. ALL COSTS ASSOCIATED WITH THIS WORK WILL BE CHARGED TO THE PERMIT.
- OUTSIDE METERED DISTRICTS: PARKING CONTROL SIGNING WILL BE INSTALLED BY THE CONTRACTOR. CONTACT PARKING CONTROL AT 503-823-7275 14 DAYS PRIOR TO INSTALLATION TO IDENTIFY EXACT SIGN LOCATIONS.

## STREET LIGHTING

41.IF UNDERGROUND CONDUITS AND WIRES FOR STREET LIGHT INSTALLATION IS REQUIRED OR IS DESIRED. THE PERMITTEE IS RESPONSIBLE FOR ALL COSTS ASSOCIATED WITH THE INSTALLATION, AND COORDINATION OF INSTALLATION WITH THE APPROPRIATE UTILITY.

- 42.ALL TREE REMOVAL SHALL COMPLY WITH THE FEDERAL MIGRATORY BIRD TREATY ACT. SEE THE SPECIAL PROVISIONS FOR REQUIREMENTS PRIOR TO CUTTING OF ANY TREE.
- 43.ALL GROUND DISTURBANCES NEAR TREES REQUIRES ROOT INSPECTION!! CONTACT URBAN FORESTRY (URBAN FORESTRY AT 503-823-8733: FOR ROOT INSPECTIONS PRESS 3) PRIOR TO ALL EXCAVATIONS ADJACENT TO TREES. CONSULTATION WITH THE URBAN FORESTER IS REQUIRED BEFORE CUTTING OF
- 44.FOR ALTERNATE TREE SPECIES OR ALTERNATE TREE PLANTING LOCATION APPROVAL (PRIOR TO PLANTING), CONTACT URBAN FORESTRY AT 503-823-8733: TO LEAVE A MESSAGE FOR THE TREE INSPECTOR PRESS 5.

## **RETAINING WALLS**

- 45.THE PERMITTEE OR ITS AGENT SHALL PROVIDE QUALITY ASSURANCE FOR ALL STRUCTURES AND STRUCTURAL EMBANKMENTS BY RETAINING THE SERVICES OF A COMPETENT CERTIFIED PROFESSIONAL TO MAKE ALL FIELD INSPECTIONS, MATERIAL TESTING AND REPORTS IN ACCORDANCE WITH THE APPROVED GEOTECHNICAL REPORT, THE CITY OF PORTLAND STANDARD CONSTRUCTION SPECIFICATIONS, ODOT MANUAL OF FIELD TEST PROCEDURES, ODOT NON-FIELDED TESTED MATERIALS ACCEPTANCE GUIDE. AND ODOT CONSTRUCTION MANUAL.
- THE PERMITTEE OR ITS AGENT SHALL SUBMIT THE INSPECTION REPORTS AND TEST RESULTS TO THE BUREAU OF TRANSPORTATION. SUBMIT TO THE FOLLOWING:
  - **TOOD LILES**
- BUREAU OF TRANSPORTATION 1120 SW 5TH AVENUE, SUITE 800
- PORTLAND, OR 97204
- FAX: 503-823-6992
- EMAIL: TODD. LILES@PORTLANDOREGON.GOV

#### **EROSION CONTROL**

- 46.EROSION/SEDIMENTATION CONTROL (ESC) IS REQUIRED ON THIS PROJECT. IMPLEMENTATION OF THE ESC AND THE CONSTRUCTION, MAINTENANCE, REPLACEMENT, AND UPGRADING OF THESE ESC FACILITIES IS THE RESPONSIBILITY OF THE PERMITTEE OR IT'S AGENT UNTIL ALL CONSTRUCTION IS COMPLETED AND APPROVED. THE PERMITTEE OR IT'S AGENT SHALL PROVIDE INLET PROTECTION TO DOWNSTREAM INLETS FROM THE SITE PER THE EROSION CONTROL MANUAL [MARCH 2008]. CATCH BASIN AND STORM DRAIN INLET PROTECTION SHALL BE INSTALLED PER DETAIL DRAWINGS 4.3-B AND 4.3-G.
- 47.AN EROSION/SEDIMENTATION CONTROL (ESC) PLAN IS REQUIRED ON THIS PROJECT. THE IMPLEMENTATION OF THE ESC PLANS AND THE CONSTRUCTION, MAINTENANCE, REPLACEMENT, AND UPGRADING OF THESE ESC FACILITIES IS THE RESPONSIBILITY OF THE PERMITTEE OR IT'S AGENT UNTIL ALL CONSTRUCTION IS COMPLETED AND APPROVED AND THE VEGETATION/LANDSCAPING IS ESTABLISHED.
- 48. CONSTRUCTION OF ALL EROSION CONTROL MEASURES SHALL BE IN ACCORDANCE WITH OAR 340-41-55 AND THE CITY OF PORTLAND EROSION CONTROL MANUAL [MARCH 2008].
- 49.APPROVAL OF THIS EROSION / SEDIMENTATION CONTROL (ESC) PLAN DOES NOT CONSTITUTE AN APPROVAL OF ANY OTHER PROPOSED PROJECT DESIGN ELEMENTS.
- 50.THE PERMITTEE OR IT'S AGENT SHALL CLEARLY MARK WITH SURVEY FLAGGING THE CLEARING LIMITS OF THE WORK ZONE SHOWN ON THIS PLAN PRIOR TO BEGINNING EARTHWORK. DURING CONSTRUCTION, THE PERMITTEE OR IT'S AGENT SHALL MAINTAIN THE MARKED CLEARING LIMITS AND SHALL NOT DISTURB THE AREAS OUTSIDE OF THE WORK ZONE.
- 51. THE ESC MEASURES SHOWN ON THIS PLAN ARE THE MINIMUM REQUIREMENTS FOR THE ANTICIPATED SITE CONDITIONS. DURING CONSTRUCTION, THE PERMITTEE OR IT'S AGENT SHALL INSPECT THESE MEASURES DAILY AND UPGRADE THEM TO ENSURE THAT SEDIMENT-LADEN WATER DOES NOT LEAVE THE WORK ZONE.
- 52.INSTALL A "GRAVEL CONSTRUCTION ENTRANCE" AT EACH POINT OF ENTRY TO THE CONSTRUCTION SITE ACCORDING TO DETAIL DRAWING 4.2-A OF THE EROSION CONTROL MANUAL [MARCH 2008].

## FOR GRADING PERMITS AND STRUCTURAL FILLS

- 53. THE PERMITTEE OR IT'S AGENT SHALL RETAIN THE SERVICES OF A GEOTECHNICAL ENGINEER TO MAKE ALL INSPECTIONS, TO PROVIDE MATERIAL TESTING SERVICES, AND TO CERTIFY THAT THE PLACED STRUCTURAL FILLS MEET THE EMBANKMENT SPECIFICATION RECOMMENDED IN THE GEOTECHNICAL REPORT, AND SECTION 00330 - "EARTHWORK" OF THE STANDARD CONSTRUCTION SPECIFICATION.
- 54. THE PERMITTEE OR IT'S AGENT SHALL ADHERE TO THE RECOMMENDATIONS GIVEN IN THE GEOTECHNICAL REPORT PREPARED BY GEODESIGN.
- 55. SCHEDULE AN IN-FIELD PRE-EARTHWORK MEETING WITH CITY STREET CONSTRUCTION INSPECTOR (PBOT), BUREAU OF DEVELOPMENT SERVICES (BDS) REPRESENTATIVE, GEOTECHNICAL ENGINEER, AND OTHER APPROPRIATE PARTIES PRIOR TO COMMENCING WORK. NOTIFY STREET CONSTRUCTION/INSPECTION 4 CALENDAR DAYS PRIOR TO THE MEETING. [503.823.7012]
- 56.PREPARE SUBGRADE BY REMOVING ALL SURFACE VEGETATION, DEBRIS, AND TOPSOIL PRIOR TO THE PLACEMENT OF ANY FILL MATERIAL IN A FUTURE RIGHT-OF-WAY AREA.
- 57. THE GEOTECHNICAL ENGINEER SHALL SEND TEST AND INSPECTION RESULTS TO:
- TOOD LILES, BUREAU OF TRANSPORTATION
- 1120 SW 5TH AVENUE, SUITE 800 PORTLAND, OR 97204-1971
- OR VIA EMAIL TO: TODD.LILES@PORTLANDOREGON.GOV

## FOR JOINT PBOT/BES PERMITS ONLY

- 58.DISPOSE OF ALL SEWER TRENCH SPOIL MATERIAL AT A PROPER LANDFILL, OR SHALL OBTAIN A PERMIT FROM THE BUREAU OF DEVELOPMENT SERVICES BEFORE BEING DISPOSED OF ON-SITE. A COPY OF THE GRADING PERMIT AND PLAN SHALL BE PROVIDED TO THE BUREAU OF ENVIRONMENTAL SERVICES FOR CONSTRUCTION INSPECTION AT THE PRE-CONSTRUCTION MEETING. ALL WORK OUTSIDE THE PUBLIC RIGHT-OF-WAY, INCLUDING CUTS, FILLS, GRADING, AND CLEARING MAY REQUIRE PERMITS FROM THE BUREAU OF DEVELOPMENT SERVICES
- 59.FOUNDATION STABILIZATION MAY BE NECESSARY AS PER CITY OF PORTLANDS STANDARD CONSTRUCTION SPECIFICATIONS AND APPROVED BY BES.
- 60.MARK THE ENDS OF ALL STUB OUTS AND LATERALS WITH CONTINUOUS PRESSURE TREATED 2" X4" LUMBER. THE TOP 12' SHALL BE PAINTED WHITE AND STENCILED WITH BLACK "ST" FOR STORM OR PAINTED GREEN AND STENCILED BLACK "SS" FOR SANITARY, AND WITH PIPE SIZE, MATERIAL TYPE, AND PIPE DEPTH. BURY THE 2" X 4" LUMBER TO THE STUB OR LATERAL
- 61.PROPERLY SHORE AND BRACE ALL SEWER TRENCH LINES AND EXCAVATIONS TO PREVENT CAVING AS REQUIRED BY OREGON OCCUPATIONAL SAFETY AND HEALTH ADMINISTRATION (OR-OSHA) AND SECTION 00510 - "STRUCTURE EXCAVATION AND BACKFILL" OF THE STANDARD CONSTRUCTION
- 62. THE PERMITTEE OR IT'S AGENT SHALL BE RESPONSIBLE FOR THE OPERATIONS AND MAINTENANCE OF THE STORMWATER FACILITIES AS PRESCRIBED IN THE APPROVED "OPERATIONS & MAINTENANCE" PLAN FOR 2 YEARS AFTER ITS ACCEPTANCE BY THE CITY.

## STORMWATER NARRATIVE

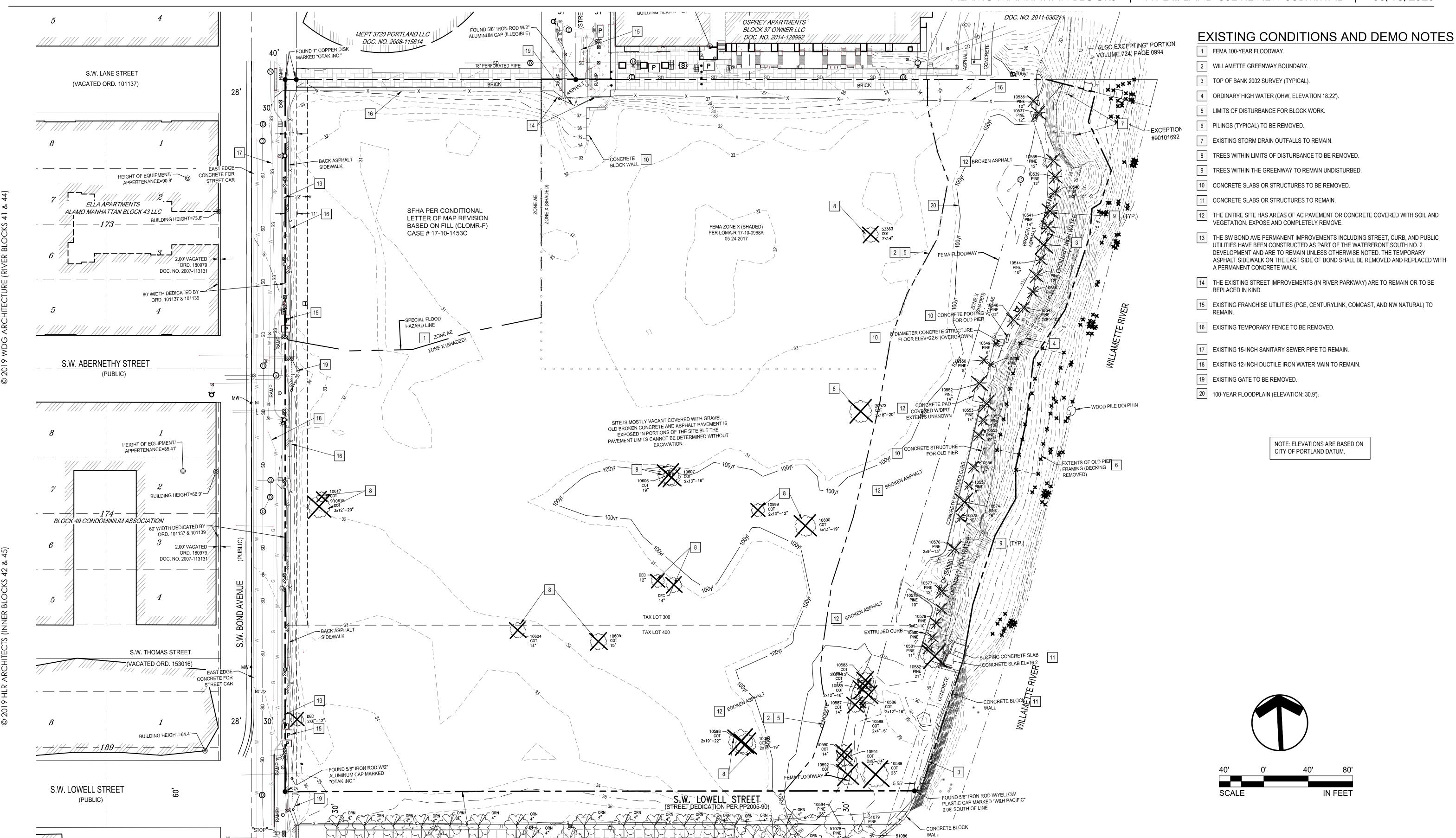
THE PROPOSED STORMWATER MANAGEMENT SYSTEM, DESIGNED IN ACCORDANCE WITH THE CITY OF PORTLAND'S STORMWATER MANAGEMENT MANUAL AND SEWER AND DRAINAGE FACILITIES DESIGN MANUAL, WILL INCLUDE LINED VEGETATED PLANTERS FOR WATER QUALITY TREATMENT AND A PIPED CONVEYANCE SYSTEM WHICH CONNECTS TO AN EXISTING STORM SEWER IMMEDIATELY SOUTH OF SW LOWELL STREET. VEGETATED FLOW-THROUGH PLANTERS WERE SIZED USING THE CITY'S PRESUMPTIVE APPROACH CALCULATOR (PAC) TOOL MEET POLLUTION REDUCTION REQUIREMENTS BY FILTERING STORM WATER THROUGH THE TOPSOIL MIX SPECIFIED BY BES. THE PROPOSED IMPROVEMENTS MEET THE CRITERIA FOR EXEMPTION FROM FLOW CONTROL RUNOFF, PER SECTION 1.3.4 OF THE STORMWATER MANAGEMENT MANUAL, AS THE STORM LINE DISCHARGES DIRECTLY TO THE WILLAMETTE RIVER THROUGH THE EXISTING SW LOWELL STREET OUTFALL. THE STORMWATER CONVEYANCE SYSTEM HAS BEEN SIZED TO CONVEY AND CONTAIN THE 10-YEAR, 5-MINUTE EVENT WITHOUT SURCHARGING AND THE 25-YEAR, 5-MINUTE STORM EVENT WITH AT LEAST 6 INCHES OF FREEBOARD.

# **LEGEND**

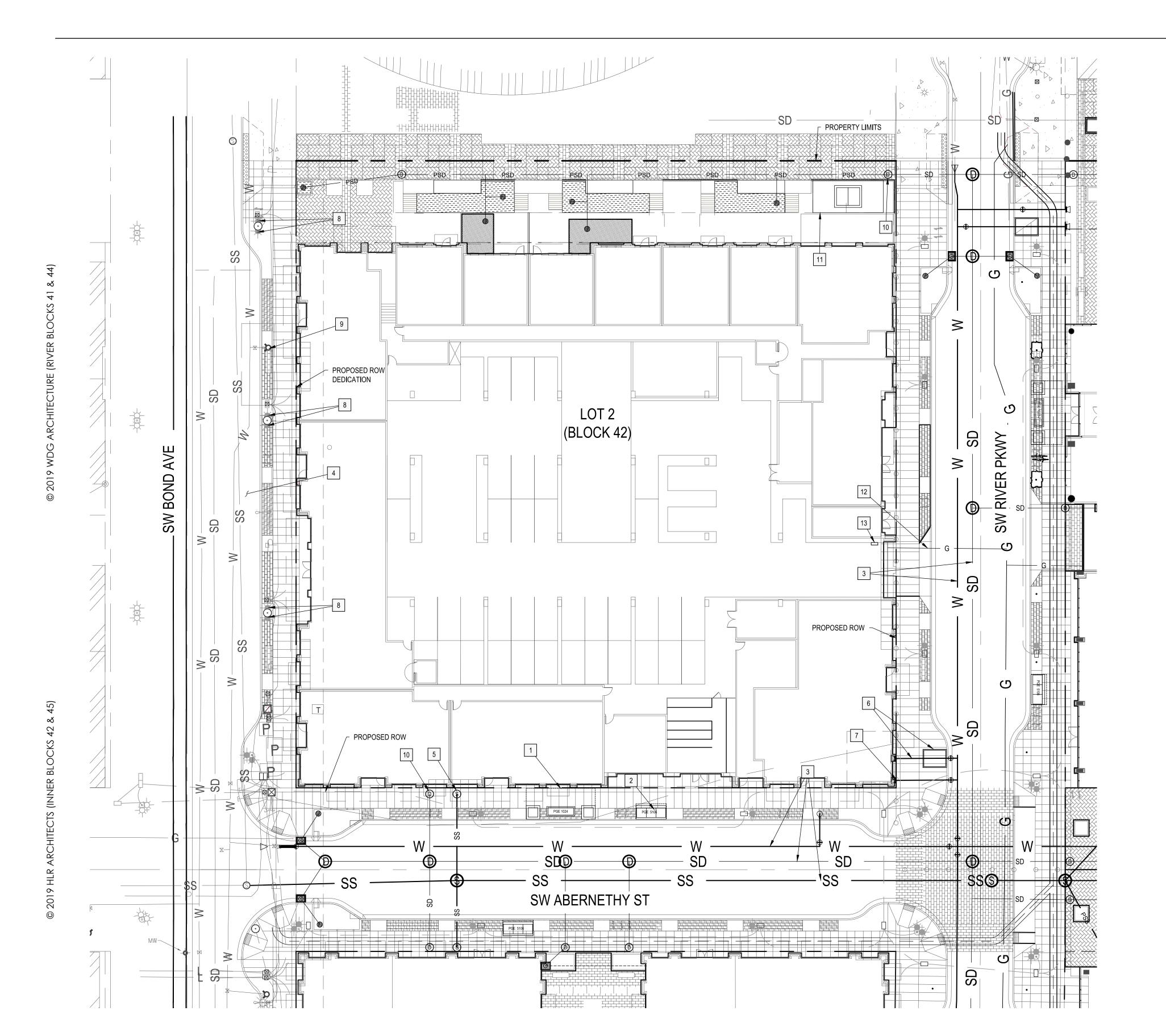
STORM DRAIN STORM DRAIN MANHOLE STORM DRAIN DRY WELL STORM DRAIN CLEAN OUT STORM DRAIN CATCH BASIN STORM DRAIN DROP INLET STORM DRAIN AREA DRAIN STORM DRAIN MAIN STORM DRAIN LATERAL PRIVATE STORM LINE LIDA PLANTERS SAND FILTER SANITARY SEWER SANITARY SEWER MANHOLE SANITARY SEWER CLEAN OUT SANITARY SEWER MAIN SANITARY SEWER LATERAL —— SS ——— SS —— PRIVATE SEWER LINE WATER WATER VALVE м Ф WATER BLOW-OFF WATER METER (VAULT) WATER MAIN \_\_\_\_\_\_w \_\_\_\_ WATER MAIN (BY PWB) FIRE HYDRANT FIRE DEPT. CONNECTION POST INDICATOR VALVE DOUBLE CHECK VALVE FIRE WATER MAIN ——FW ———FW —— ELECTRIC **ELECTRIC JUNCTION BOX** UTILITY POLE & GUY UTILITY POLE WITH LIGHT **☆-**◇-☆ ELECTRIC LINE UNDERGROUND UTILITY TRENCH NATURAL GAS GAS VALVE **GAS BLOW OFF** GAS METER GAS LINE **TELEPHONE** TELEPHONE MANHOLE TELEPHONE RISER TELEPHONE POLE UNDERGROUND TELEPHONE **OVERHEAD LINES** CABLE TV / COMM CABLE RISER UNDERGROUND CABLE TV UNDERGROUND COMM STREET LIGHTING STREET LIGHT POLE STREET LIGHT JUNCTION BOX STREET LIGHT CONTROLLER  $\boxtimes$ UNDERGROUND CONDUIT 100-YR FLOOD PLAIN \_\_\_\_\_ 100yr \_\_\_\_\_

NOTES AND LEGEND

LAND USE REVIEW# (LU 20-102914 DZM GW) EXHIBIT C.250

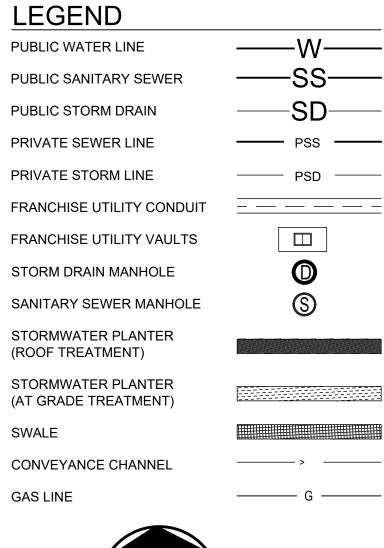


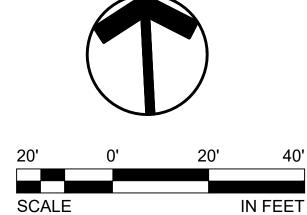




## **UTILITY NOTES**

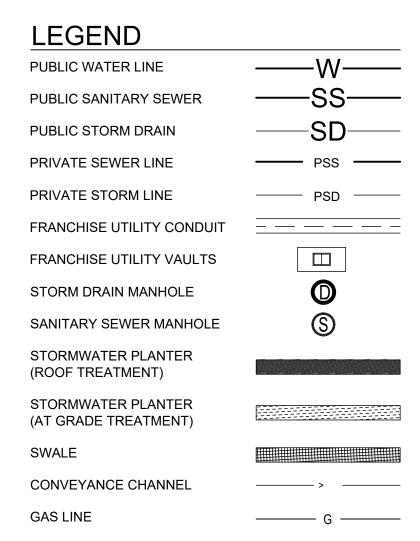
- 1 INSTALL NEW 1024 PGE VAULT (BACKBONE). COORDINATE WITH PGE.
- 2 INSTALL NEW 5106 PGE VAULT (BACKBONE). COORDINATE WITH PGE.
- 3 PROPOSED PUBLIC WORKS UTILITIES UNDER SEPARATE PUBLIC WORKS PERMIT.
- 4 PROPOSED BOND IMPROVEMENTS UNDER SEPARATE PUBLIC WORKS PERMIT.
- 5 INSTALL SEWER LATERAL FOR BUILDING SERVICE.
- 6 INSTALL 687 VAULT FOR METER AND WATER SERVICE TO BUILDING.
- 7 INSTALL 8" FIRE SERVICE FOR BUILDING.
- 8 INSTALL NEW LIGHTS ON EXISTING CATENARY POLE.
- 9 EXISTING HYDRANT TO REMAIN.
- 10 INSTALL STORM LATERAL FOR BUILDING SERVICE.
- 11 INSTALL NEW 1024 PGE VAULT (BUILDING TRANSFORMER). COORDINATE WITH PGE.
- PROPOSED GAS SERVICE LATERAL. CONTINUATION IN BUILDING TO BE PART OF FINAL PLUMBING PLANS.
- 13 PROPOSED GAS METER LOCATION.

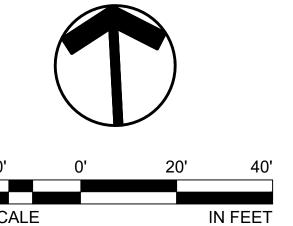




## **UTILITY NOTES**

- 1 INSTALL NEW 1024 PGE VAULT (BACKBONE). COORDINATE WITH PGE.
- 2 INSTALL NEW 712 PGE VAULT (BACKBONE). COORDINATE WITH PGE.
- 3 INSTALL NEW 5106 PGE VAULT (BACKBONE). COORDINATE WITH PGE.
- 4 PROPOSED PUBLIC WORKS UTILITIES UNDER SEPARATE PUBLIC WORKS PERMIT.
- 5 INSTALL SEWER LATERAL FOR BUILDING SERVICE.
- 6 INSTALL 687 VAULT FOR METER AND WATER SERVICE TO BUILDING.
- 7 INSTALL 8" FIRE SERVICE FOR BUILDING.
- 8 INSTALL NEW LIGHTS ON CATENARY POLE.
- 9 PROPOSED BOND IMROVEMENTS UNDER SEPAREATE PUBLIC WORKS PERMIT.
- 10 EXISTING 1020 PGE VAULT TO REMAIN.
- 11 INSTALL STORM LATERAL FOR BUILDING SERVICE.
- 12 INSTALL NEW 1024 PGE VAULT (BUILDING TRANSFORMER). COORDINATE WITH PGE.
- 13 PROPOSED PRIVATE STORMFILTER CATCH BASIN.
- PROPOSED GAS SERVICE LATERAL. CONTINUATION IN BUILDING TO BE PART OF FINAL PLUMBING PLANS.
- 15 PROPOSED GAS METER LOCATION.





BLOCK 45 UTILITY PLAN

LAND USE REVIEW# (LU 20-102914 DZM GW) EXHIBIT C.254

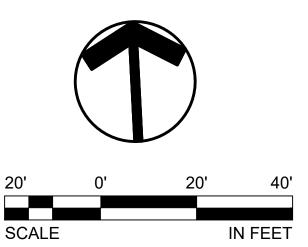
## GRADING LEGEND EXISTING 1' CONTOUR EXISTING 5' CONTOUR PROPOSED 1' CONTOUR PROPOSED 5' CONTOUR PROPOSED STORM LINE PROPOSED PRIVATE STORM LINE DRAINAGE FLOW DIRECTION PROPOSED FF ELEVATION FF=39.0 SPOT ELEVATION STORMWATER PLANTER (ROOF TREATMENT) STORMWATER PLANTER (AT GRADE TREATMENT)

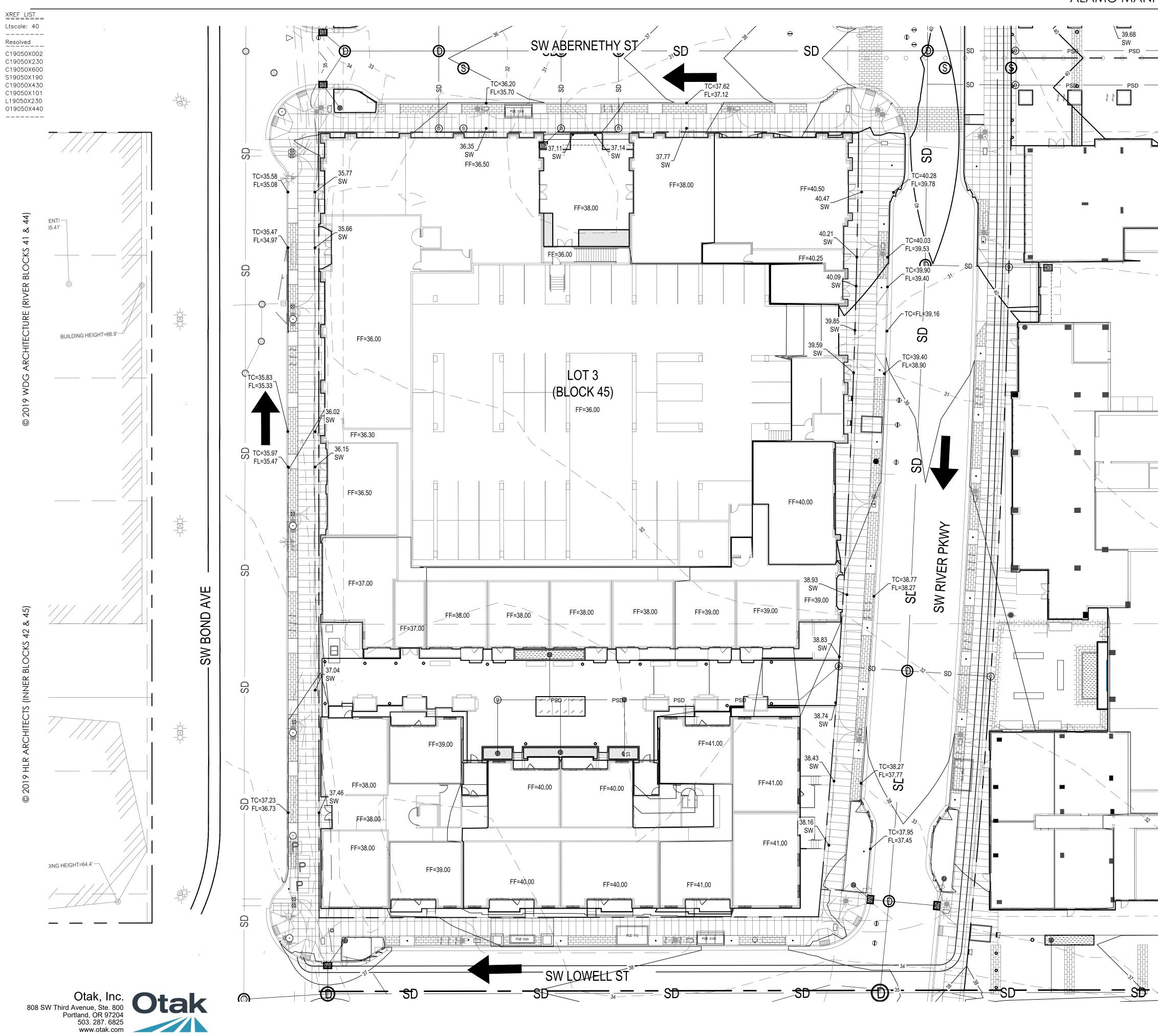
NOTE: ELEVATIONS ARE BASED ON CITY OF PORTLAND DATUM.

## SPOT ELEV ABBREVATIONS

SIDEWALK / PATH FLOW LINE TOP OF CURB

**SWALE** 





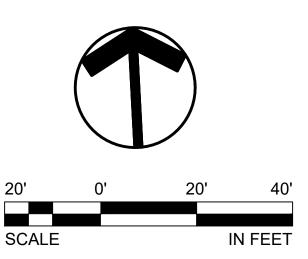
## **GRADING LEGEND** EXISTING 1' CONTOUR EXISTING 5' CONTOUR PROPOSED 1' CONTOUR PROPOSED 5' CONTOUR PROPOSED STORM LINE PROPOSED PRIVATE STORM LINE DRAINAGE FLOW DIRECTION PROPOSED FF ELEVATION FF=39.0 SPOT ELEVATION STORMWATER PLANTER (ROOF TREATMENT) STORMWATER PLANTER (AT GRADE TREATMENT)

NOTE: ELEVATIONS ARE BASED ON CITY OF PORTLAND DATUM.

## SPOT ELEV ABBREVATIONS

SIDEWALK / PATH FLOW LINE TOP OF CURB

**SWALE** 



SW ABERNETHY ST

SS

SS

SD

PROPOSED ROW/

## STORMWATER NOTES

1 PROPOSED PRIVATE STORMWATER PLANTER.

2 PROPOSED STORMWATER LATERAL CONNECTION.

# STORMWATER NARRATIVE

THE PROPOSED STORMWATER MANAGEMENT SYSTEM, DESIGNED IN ACCORDANCE WITH THE CITY OF PORTLAND'S STORMWATER MANAGEMENT MANUAL AND SEWER AND DRAINAGE FACILITIES DESIGN MANUAL, WILL INCLUDE LINED VEGETATED PLANTERS FOR WATER QUALITY TREATMENT AND A PIPED CONVEYANCE SYSTEM WHICH CONNECTS TO AN EXISTING STORM SEWER IMMEDIATELY SOUTH OF SW LOWELL STREET. VEGETATED FLOW-THROUGH PLANTERS WERE SIZED USING THE CITY'S PRESUMPTIVE APPROACH CALCULATOR (PAC) TOOL MEET POLLUTION REDUCTION REQUIREMENTS BY FILTERING STORM WATER THROUGH THE TOPSOIL MIX SPECIFIED BY BES. THE PROPOSED IMPROVEMENTS MEET THE CRITERIA FOR EXEMPTION FROM FLOW CONTROL RUNOFF, PER SECTION 1.3.4 OF THE STORMWATER MANAGEMENT MANUAL, AS THE STORM LINE DISCHARGES DIRECTLY TO THE WILLAMETTE RIVER THROUGH THE EXISTING SW LOWELL STREET OUTFALL. THE STORMWATER CONVEYANCE SYSTEM HAS BEEN SIZED TO CONVEY AND CONTAIN THE 10-YEAR, 5-MINUTE EVENT WITHOUT SURCHARGING AND THE 25-YEAR, 5-MINUTE STORM EVENT WITH AT LEAST 6 INCHES OF FREEBOARD.

## LEGEND

(TO PLANTER)


(ROOF TREATMENT)

BUILDING IMPERVIOUS AREA (TO STORMFILTER)

BUILDING ROOF IMPERVIOUS AREA



PRIVATE STORMWATER PLANTER



PED PATH IMPERVIOUS AREA

(TO AT GRADE TREATMENT)

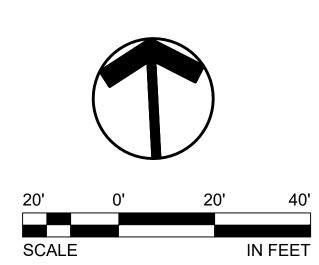


COURTYARD IMPERVIOUS AREA (TO PLANTER)



STORMWATER PLANTER (AT GRADE TREATMENT)





SW LOWELL ST

PGE 1024

)ING HEIGHT=64.4'-

Otak, Inc.
808 SW Third Avenue, Ste. 800
Portland, OR 97204
503. 287. 6825
www.otak.com

## STORMWATER NOTES

- 1 PROPOSED PRIVATE STORMWATER PLANTER.
- 2 PROPOSED STORMWATER LATERAL CONNECTION.
- 3 PROPOSED STORMFILTER CATCH BASIN.

## STORMWATER NARRATIVE

THE PROPOSED STORMWATER MANAGEMENT SYSTEM, DESIGNED IN ACCORDANCE WITH THE CITY OF PORTLAND'S STORMWATER MANAGEMENT MANUAL AND SEWER AND DRAINAGE FACILITIES DESIGN MANUAL, WILL INCLUDE LINED VEGETATED PLANTERS FOR WATER QUALITY TREATMENT AND A PIPED CONVEYANCE SYSTEM WHICH CONNECTS TO AN EXISTING STORM SEWER IMMEDIATELY SOUTH OF SW LOWELL STREET. VEGETATED FLOW-THROUGH PLANTERS WERE SIZED USING THE CITY'S PRESUMPTIVE APPROACH CALCULATOR (PAC) TOOL MEET POLLUTION REDUCTION REQUIREMENTS BY FILTERING STORM WATER THROUGH THE TOPSOIL MIX SPECIFIED BY BES. THE PROPOSED IMPROVEMENTS MEET THE CRITERIA FOR EXEMPTION FROM FLOW CONTROL RUNOFF, PER SECTION 1.3.4 OF THE STORMWATER MANAGEMENT MANUAL, AS THE STORM LINE DISCHARGES DIRECTLY TO THE WILLAMETTE RIVER THROUGH THE EXISTING SW LOWELL STREET OUTFALL. THE STORMWATER CONVEYANCE SYSTEM HAS BEEN SIZED TO CONVEY AND CONTAIN THE 10-YEAR, 5-MINUTE EVENT WITHOUT SURCHARGING AND THE 25-YEAR, 5-MINUTE STORM EVENT WITH AT LEAST 6 INCHES OF FREEBOARD.

## LEGEND

BUILDING IMPERVIOUS AREA


(TO STORMFILTER)



BUILDING ROOF IMPERVIOUS AREA (TO PLANTER)



PRIVATE STORMWATER PLANTER (ROOF TREATMENT)



PED PATH IMPERVIOUS AREA (TO AT GRADE TREATMENT)



COURTYARD IMPERVIOUS AREA (TO PLANTER)



STORMWATER PLANTER (AT GRADE TREATMENT)



