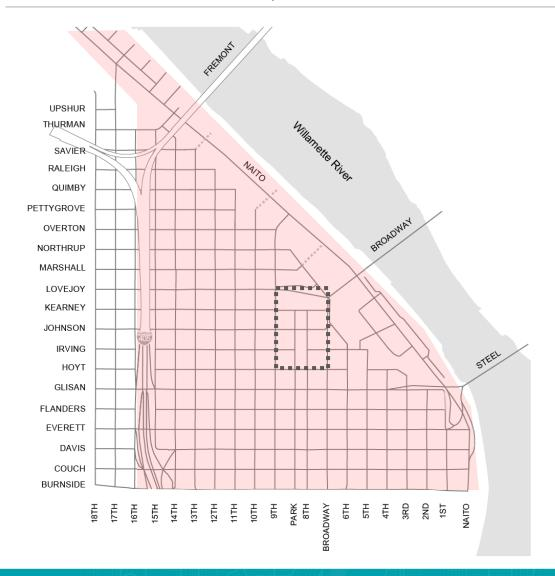
189932

RIVER MASTER STREET PLAN & DISTRICT RIGHT OF WAY STANDARDS



Portland City Council


The River District, USPS Site









Implementing City Council Visions





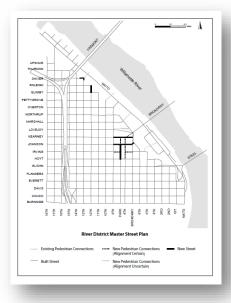







- Broadway Corridor
 Framework Plan adopted
 by City Council in 2015 via
 Resolution No. 37165
- USPS Master Plan review and hearing with the Design Commission in Spring 2020
- Central City in Motion
- Rose Lane Project
- Green Loop Concept Report

Master Street Plan



- Specifies the location and extents of new streets and pedestrian connections.
- Prescribes connectivity needs, not design details

Right-of-Way Standards



- Guides the design and construction details of streets within the district.
- Defines "Typical Streets" and "Special Streets"

Public Involvement


- Pearl District Neighborhood Association, Old Town Community
 Association, and Pearl District Business Association discussed the
 updates in subcommittee meetings.
- The Broadway Corridor Steering Committee discussed the updates during master plan discussions.
- The Design Commission discussed the updated Right-of-Way Standards in a briefing on the USPS site planning.
- The Planning and Sustainability Commission held a hearing and approved the updated Master Street Plan

RIVER DISTRICT MASTER STREET PLAN

UPDATE APRIL 2020



Introduction to Mater Street Plans



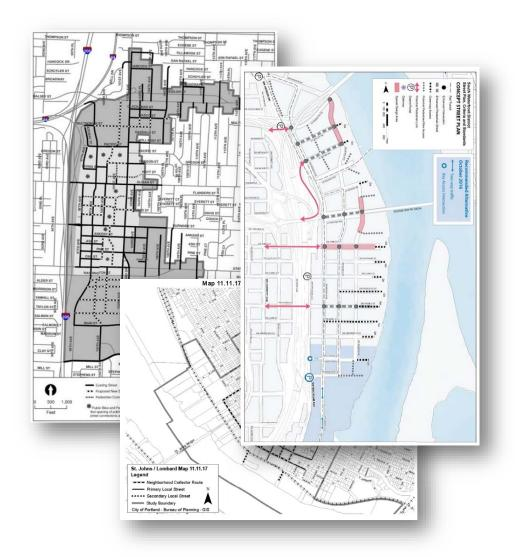
Master Street Plans are a part of our Transportation System Plan.

Requirement:

"A road plan for a system of arterials and collectors and standards for the layout of local streets and other important non-collector street connections.... The standards for the layout of local streets shall provide for safe and convenient bike and pedestrian circulation ..."


Oregon Administrative Rule for State Land Use Goal 12, Transportation, Section 660-012-0020

Master Street Plan Areas



- Gateway Regional Center
- Airport Way (Columbia Corridor)
- St Johns Master Street Plan
- Multnomah County Unincorporated Urban Pockets
- South Waterfront (Central City)
- South Portland (west end of the Ross Island Bridge)
- Cully Local Street Plan
- River District (Central City)
- Bridgeton (Northeast district adjacent to Marine Drive)
- Outer Powell Blvd Conceptual Plan Design
- Division-Midway Neighborhood Street Plan
- Southwest District Master Street Plan
- Tryon-Stephens Headwaters Neighborhood Street Plan

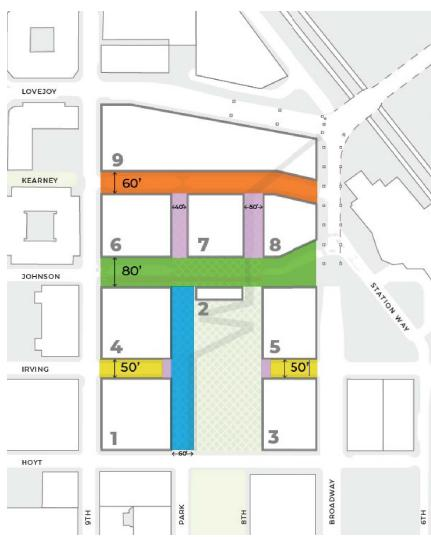






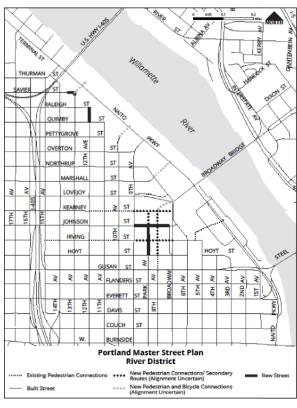
Illustrative USPS Site Concept





Update to River District Master Street Plan

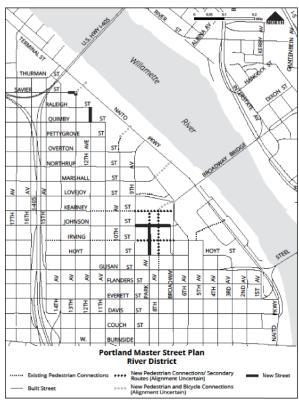
Existing



Adopted 2018

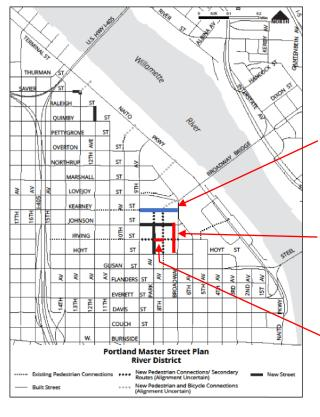
Update to River District Master Street Plan

Existing



Adopted 2018

Proposed



Designate NW
Kearney St
through the USPS
site as a "New
Street"

Remove the frontage road along Broadway Blvd


Remove Irving St segment through the new North Park Block

RIVER DISTRICT RIGHT OF WAY STANDARDS

UPDATE APRIL 2020




Introduction to the River District Right of Way Standards



"This document establishes a common understanding of the improvements required in the River District's public rights-of-way. Both private and public street improvements are subject to this document and approval by the City Engineer."

 Authored in 1996, updated in 2004 and 2012

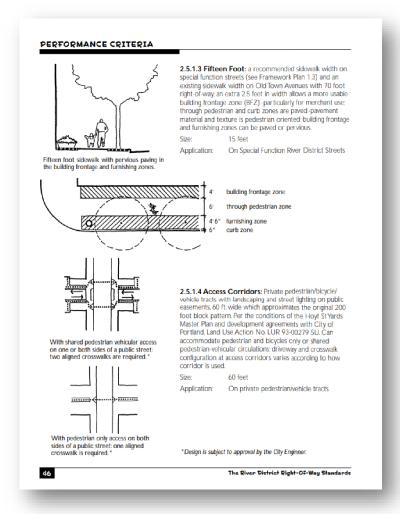
Framework Plan



The framework plans provide a district-wide perspective of the standards to illustrate issues related to the functional intent established by policy.

- TSP Classifications
- · Street Widths and Right of Way
- Typical Streets
- Special Streets
 - Individual Street Plans
- Street Trees
- Street Lighting

Performance Criteria




The performance criteria are intended to guide the design detail of individual right-of-way elements where either case-by-case design is needed, or flexibility is allowed to encourage streetscape diversity

The Criteria are to guide and not to prescribe design solutions

- Vehicular
- Bicycle
- Transit
- Utilities
- Pedestrian
- Sidewalk Use
 Zones
- ADA Requirements

- Street Lighting
- Street Furniture
- Street Tree
- Special Features (Art)
- Constructability and Maintenance

Design Standards

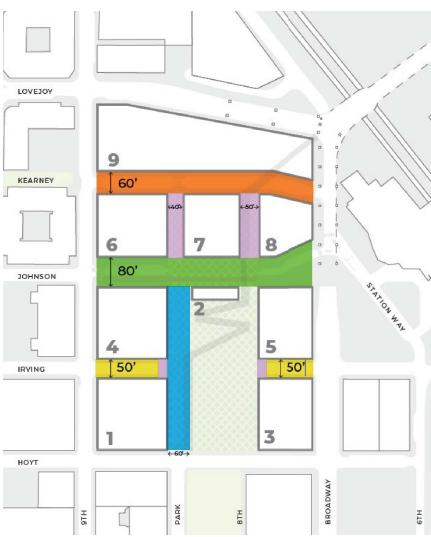


The R.O.W. Design Standards provide detailed sections, elevations and plans which supplement the City's Standard Construction Specifications and Plans. The River District standards represent requirements whose application may only be altered by the City Engineer.

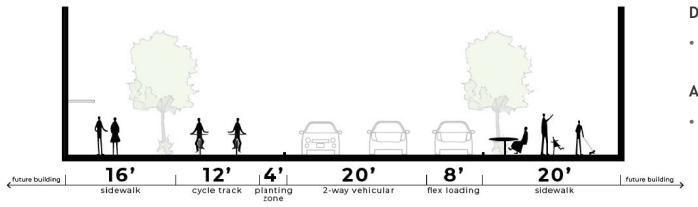
- Typical Conditions
- Special Streets
 - Ipe Wood Sidewalk
 - NW Pettygrove

Illustrative USPS Site Concept





NW Johnson St



Design

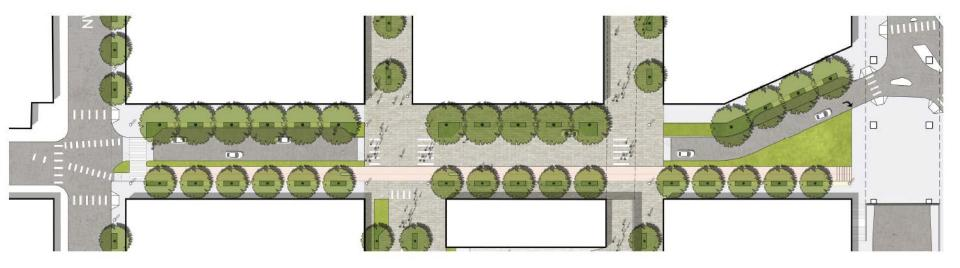
Level surface design with unique materials

Additional Specifications

 Trees: Mixed Layer Street Trees. Larger canopy on North side

80' Right of Way

Figure 4.26 Johnson street section



NW Park Ave

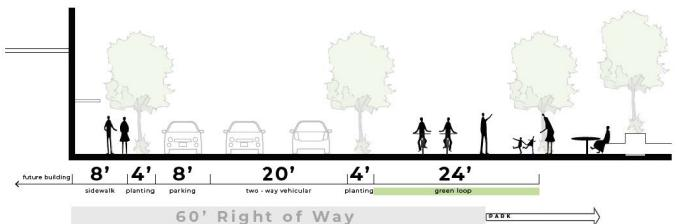


Figure 4..30 Park Ave. street section

Design

 Level surface design with unique materials matching NW Johnson St.

Additional Specifications

- · Lighting: Single Ornamental Lights
- Trees: North Park Block Planting Standards

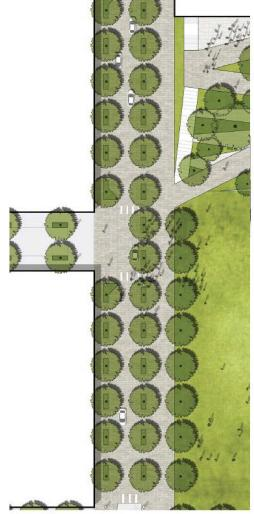
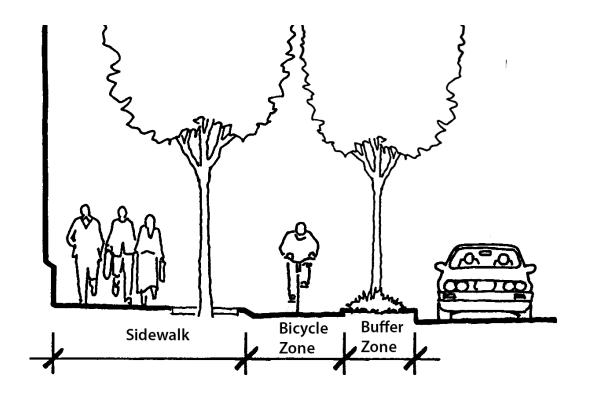



Figure 4.31

Performance Criteria: Bicycle Facilities





Advances Central City in Motion (Resolution 35395)


New Additions

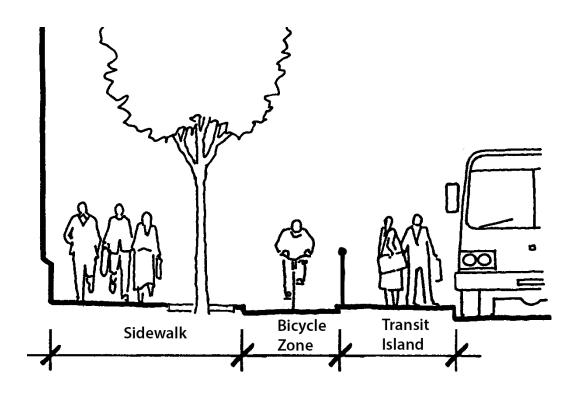
- Neighborhood Greenways
- Protected Bike Lanes
- Bicycle Corral

Removal

- ODOT Shared Roadway
- Wide Outside Lane

Performance Criteria: Transit Facilities





Advances the Rose Lane Project (Resolution 37481)

New Additions:

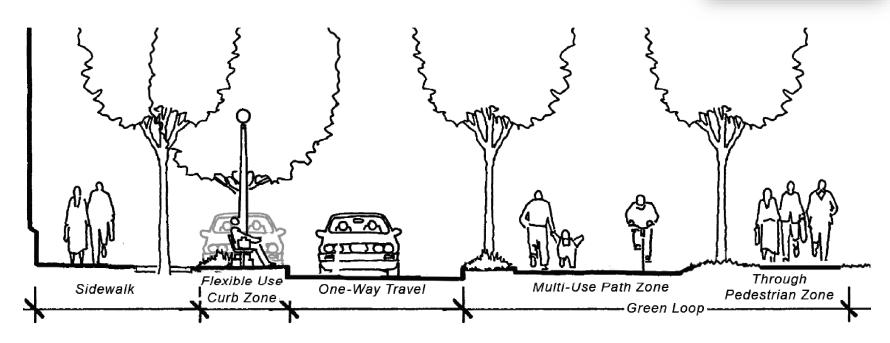
- Transit Only Lane
- Business Access and Transit Lane
- Transit Stops with Bikeways

Performance Criteria: Green Loop

Advances the Green Loop Concept Report (Resolution 37361)

- Alignment
- Basic Dimensions
- Design Principles





Thank you!

Nick Falbo | Sr. Transportation Planner Portland Bureau of Transportation Nick.Falbo@PortlandOregon.gov