
East Portland Historical Overview & Historic Preservation Study

Appendices





City of Portland Bureau of Planning and Sustainability

Commissioner-In-Charge

Mayor Sam Adams

Director

Susan Anderson

Historic Resources Program

Steve Dotterer, Principal Planner Liza Mickle, City Planner Nicholas Starin, City Planner

Project Staff

Liza Mickle, City Planner Nicholas Starin, City Planner

With Assistance from

Carmen Piekarski, GIS Analyst Kevin Martin, GIS Analyst Ralph Sanders, Graphic Designer Dan Pauley, Community Service Aide Liza Mylott, Community Service Aide

For more information, contact:


City of Portland Bureau of Planning and Sustainability 1900 SW Fourth Ave, Ste. 7100 Portland, Oregon 97201-5380 Phone: (503) 823-7700 Fax: (503) 823-7800 www.portlandonline.com/bps/

The Bureau of Planning and Sustainability is committed to providing equal access to information and hearings. If you need special accommodation, call the Bureau of Planning and Sustainability at (503) 823-7700 (TTY 503-823-6868).

East Portland Historical Overview & Historic Preservation Study: Appendices

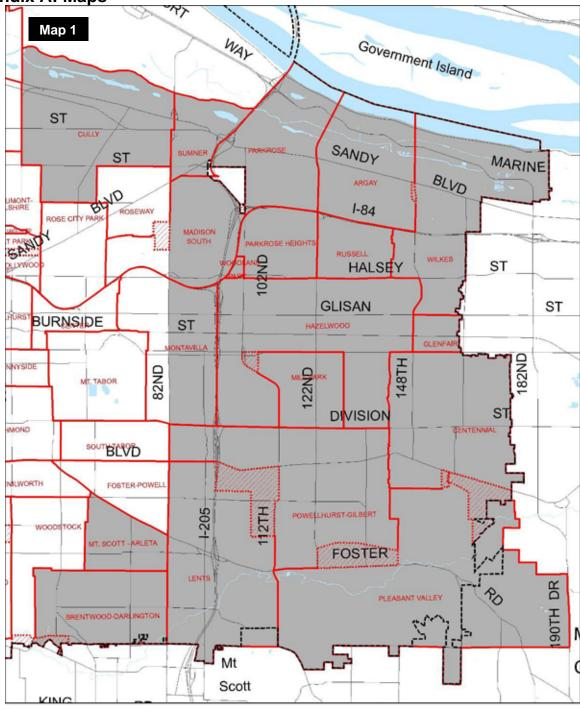
Table of Contents

Appendix A: Maps	1
Map 1: Study Area and Neighborhoods	1
Map 2: Age of Structures, 1913 and Earlier	2
Map 3: Age of Structures, 1914-1940	3
Map 4: Age of Structures, 1941-1958	4
Map 5: Age of Structures, 1959-Present	5
Map 6: Annexations	6
Map 7: Generalized Zoning, Environmental Zones, and Flood Plain	7
Map 8: Schools and School Districts	8
Map 9: Open Space and Parks	9
Map 10: Urban Renewal Areas	10
Map 11: Vacant Lands	11
Map 12: Single-Family Development, 1996-2006	12
Map 13: Multi-Family Development, 1996-2006	13
Map 14: Flag Lots and Skinny Lots	14
Map 15: Lot Sizes More than Twice the Zoned Density	15
Map 16: Metro 2040 Concept	16
Map 17: Pleasant Valley Concept Plan	17
Map 18: Townships and Sections	18
Map 19: GLO Map 1N2E, 1852	19
Map 20: GLO Map 1N2E, 1860	20
Map 21: GLO Map 1S2E, 1854	21
Map 22: GLO Map 1S2E, 1862	22
Map 23: Multnomah County Community Plan Areas, ca. 1977	23
Map 24: Ascot Zoning District and Glendoveer Plan District	24
Appendix B: Aerial Photographs	25
Description and Sources	25
Aerial 1: East Portland - North, 1935	26
Aerial 2a: East Portland - Central (north section), 1936	27
Aerial 2b: East Portland - Central (south section), 1936	28
Aerial 3: Portland International Airport Area, 1948	29
Aerial 4: East Portland - North & Central, 1951	30
Aerial 5: East Portland - West/Central, 1960	31
Aerial 6a: East Portland - North Sequence, 1935	32
Aerial 6b: East Portland - North Sequence, 1951	33
Aerial 6c: East Portland - North Sequence, 1960	34
Aerial 6d: East Portland - North Sequence, 1996	35
Aerial 6e: East Portland - North Sequence, 2006	36
Aerial 7a: East Portland - South Sequence, 1936	37
Aerial 7b: East Portland - South Sequence, 1952	38
Aerial 7c: East Portland - South Sequence, 2006	39
Notes on Selected East Portland Aerial Photographs	40
Appendix C: Historical Timeline	42
Appendix D: East Portland Federal Land Patents	44
Appendix E: East Portland Properties in the Historic Resources Inventory	49
Appendix F: East Portland Annexations by Area & Period	51
Appendix G: Miscellaneous Data Tables	53



SE 82nd and Powell, 1937. Photo: City of Portland Stanley Parr Archives and Record Center


Appendix A: Maps

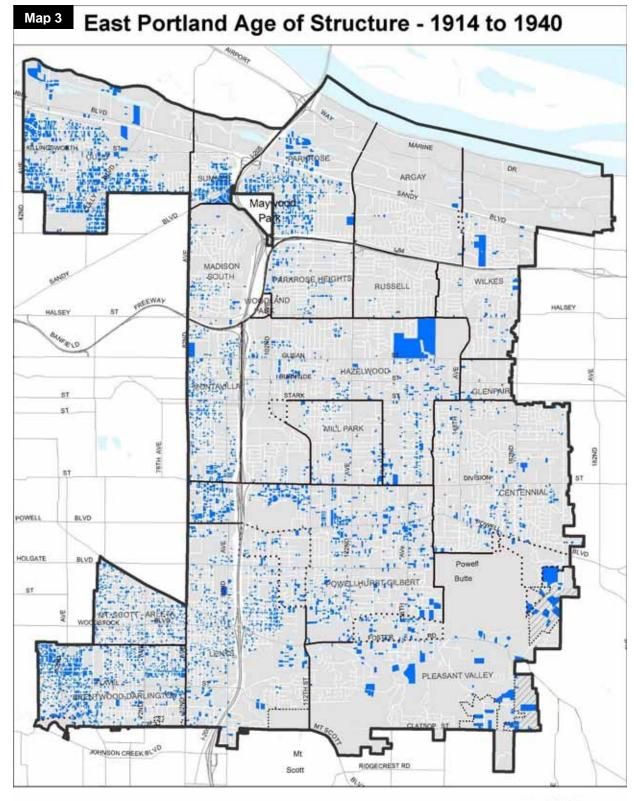





Compare with Map 27 showing Multnomah County neighborhood boundaries in 1977, prior to annexations.

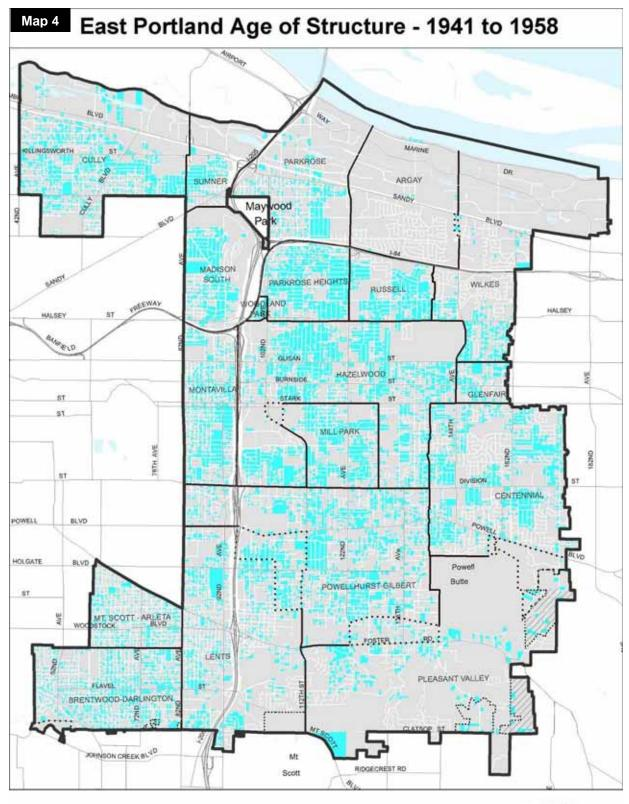
East Portland Age of Structure - 1913 and Earlier Map 2 MARINE PARKROSE SUMNER ARGAY SANDY May BLVD MADISON SOUTH PARKROSE HEIGHT WILKES RUSSELL HALSEY GLISAN · HAZELWOOD BURNISADO MONTAVILL GLENFAI MILL PARK AVE CENTENNIAL POWELL HOLGATE **Powell** POWELLHURST-DILBERT PLEASANT VALLEY BRENTWOOD-DARDINGTON JOHNSON CREEK BL4D Mt RIDGECREST RD Scott July 7, 2007






July 7, 2007






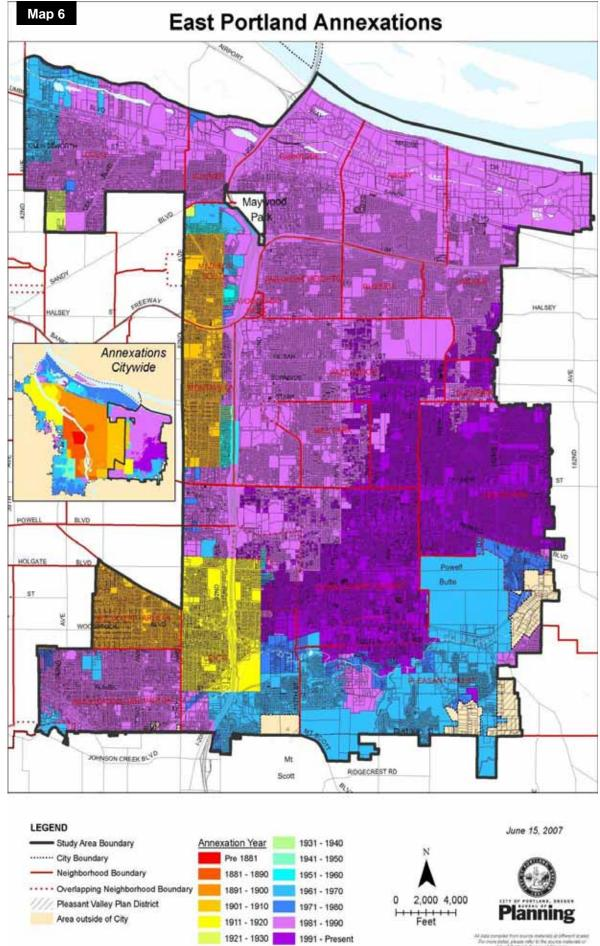
July 7, 2007

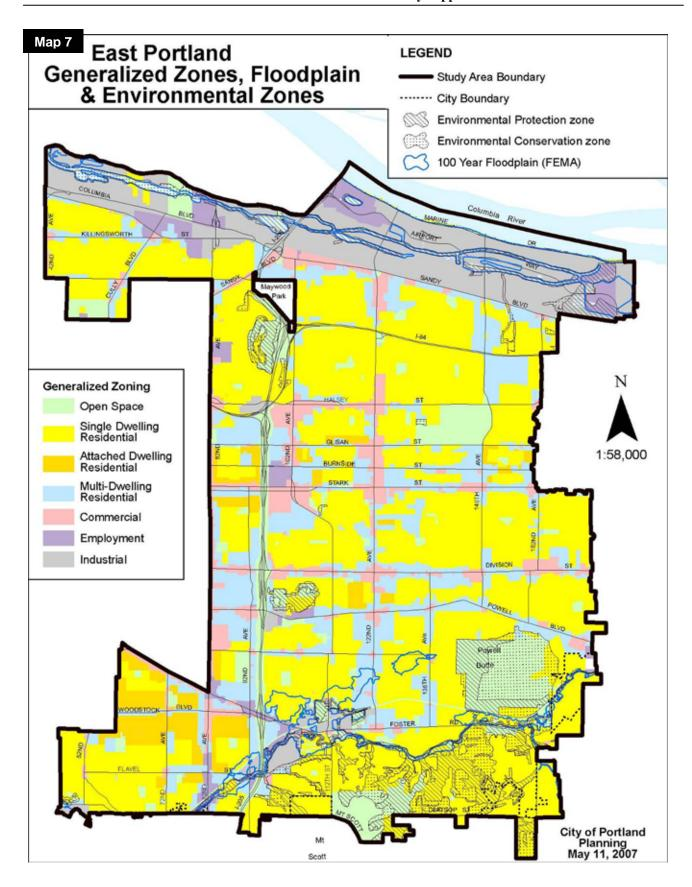


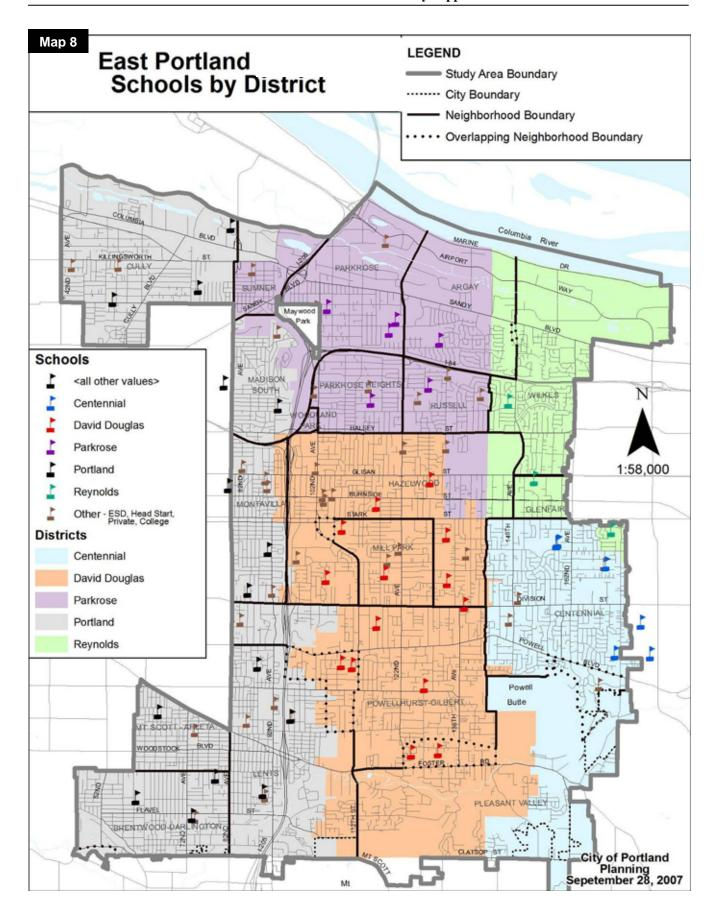
East Portland Age of Structure - 1959 to Present ARGAY SUMNER May MADISON SOUTH PARKROSE HEIGHT WILKES HALSEY HAZELWOOD BURNSIDE MONTAVALL MILL PARK 76TH AVE CENTENNIAL POWELL HOLGATE BLVD Butte POWELLHURST-GILBERT ST MT SCOTT - ARLETA LENTS BRENTWOOD DARLINGTON JOHNSON CREEK BLAD Mt RIDGECREST RD Scott

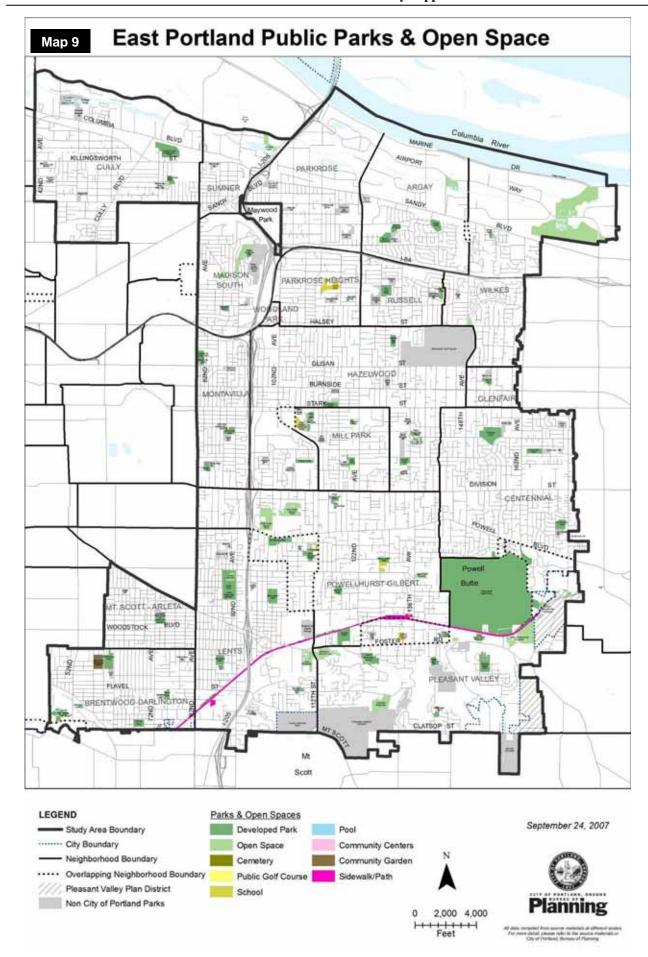
July 7, 2007

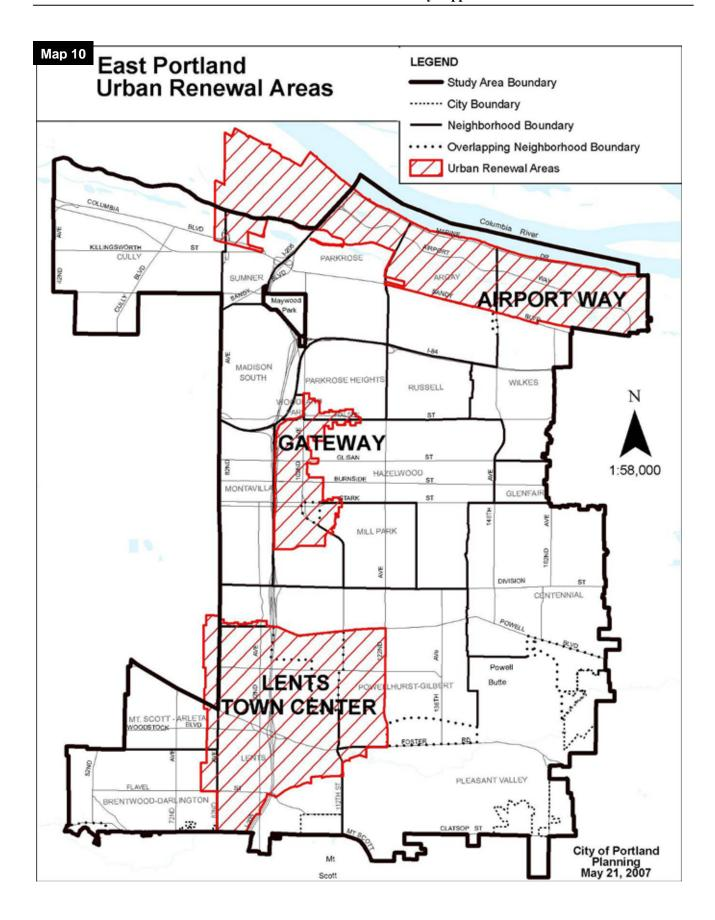


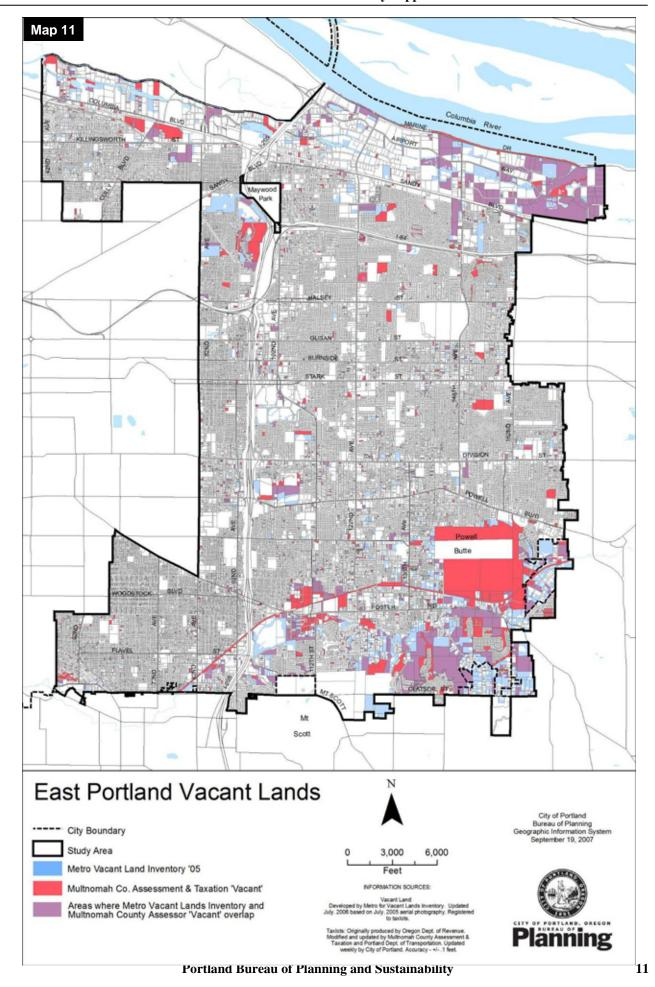


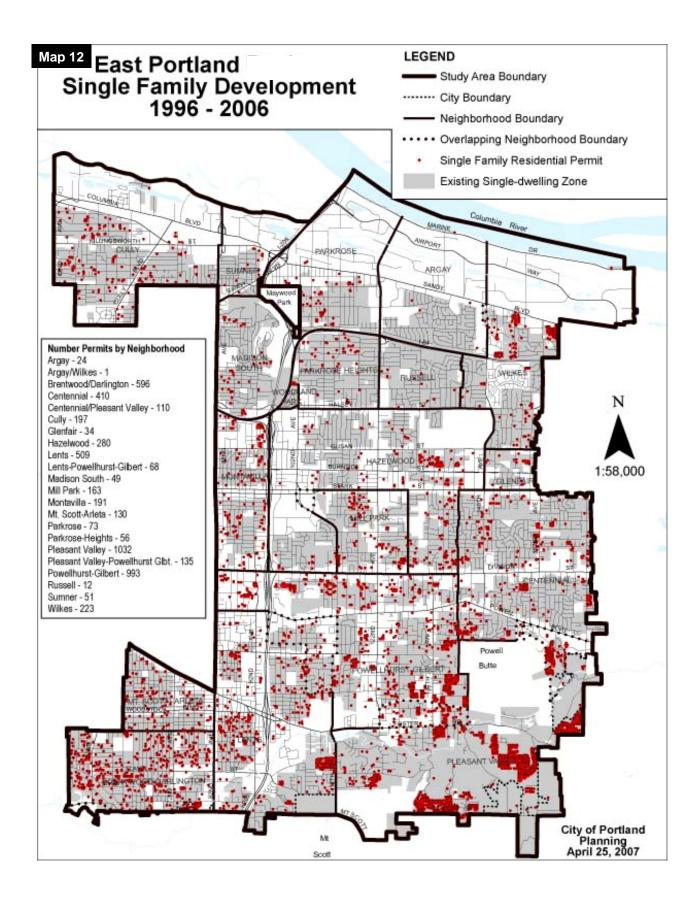


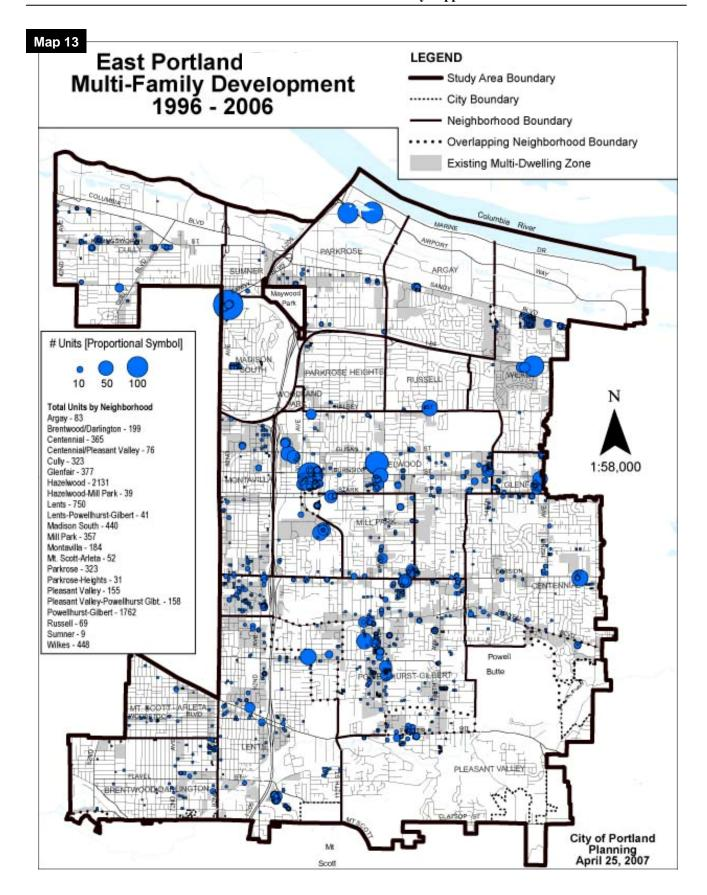


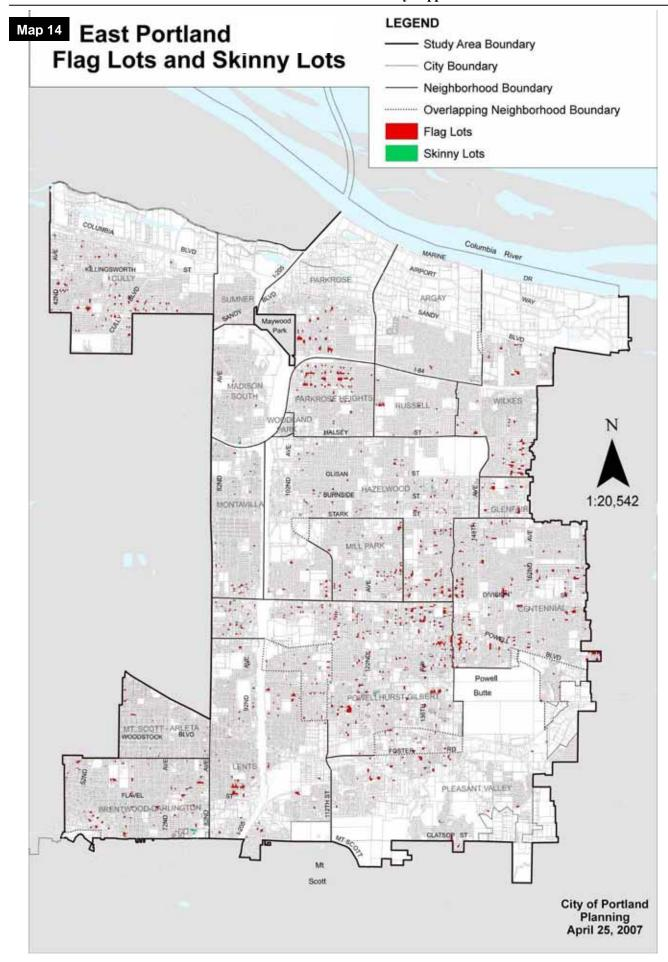


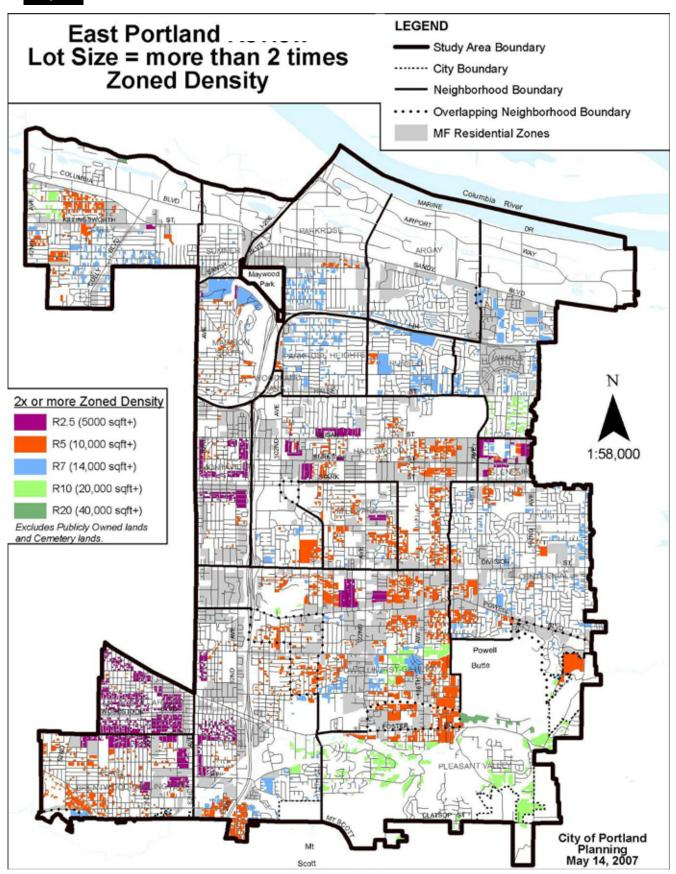


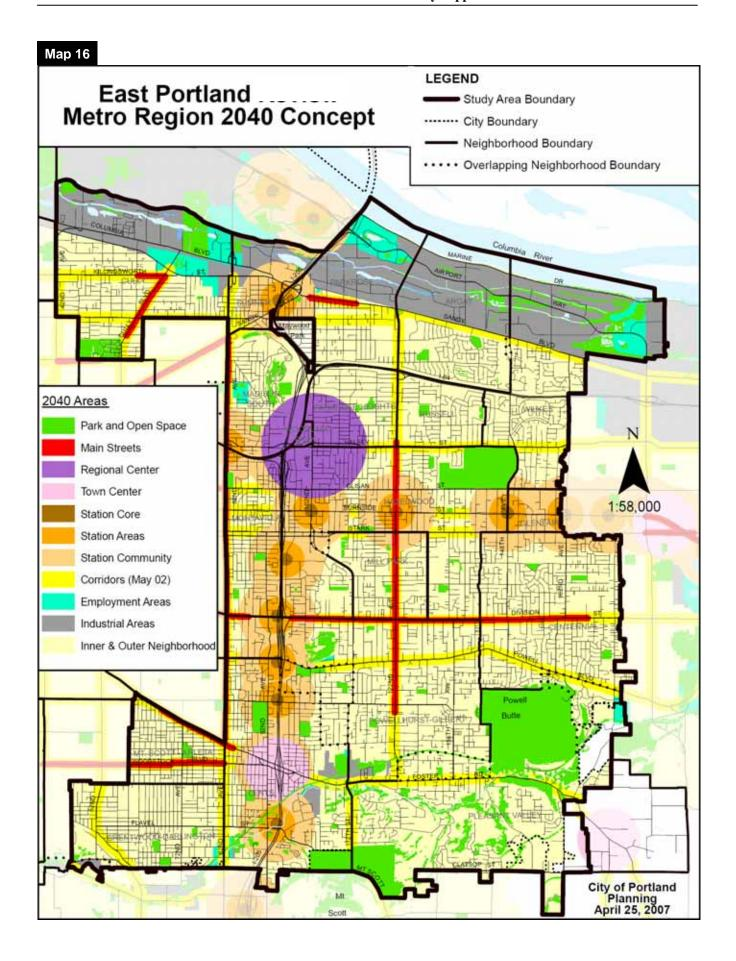


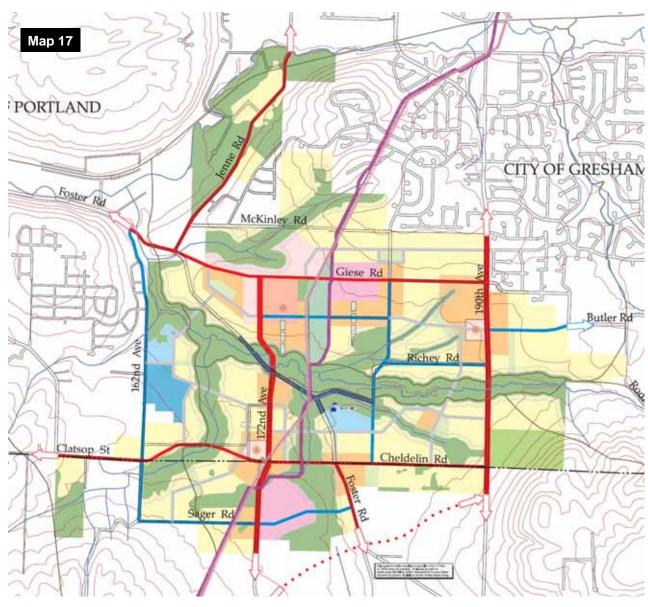




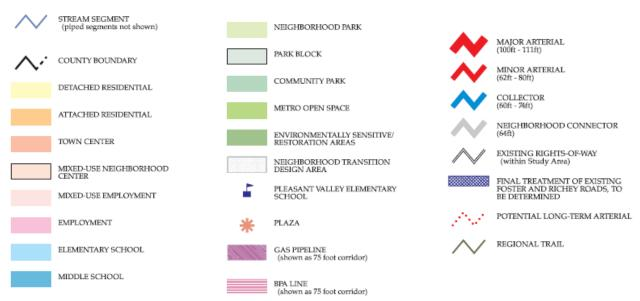


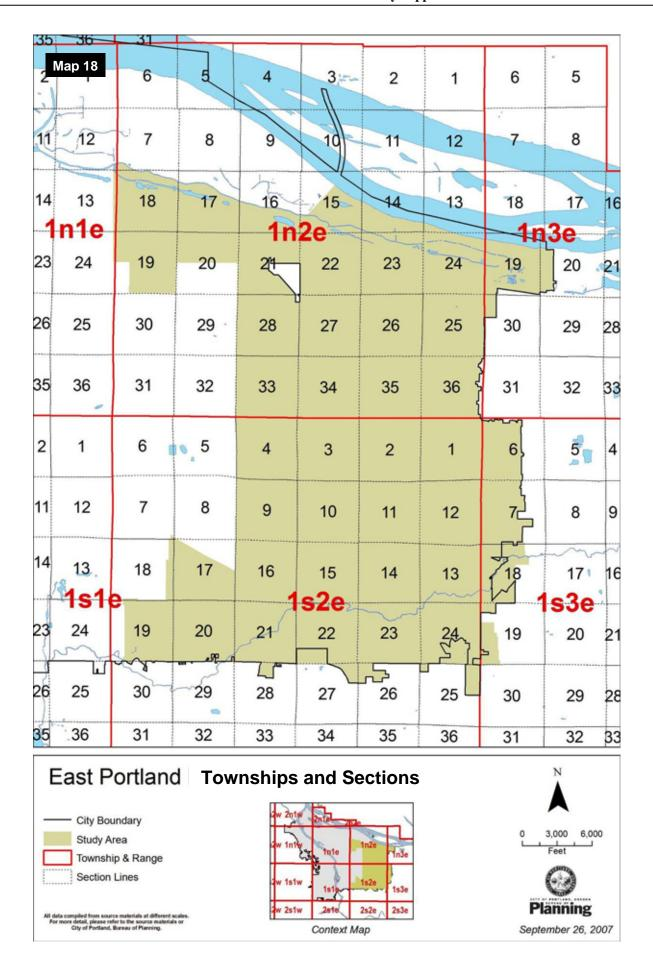




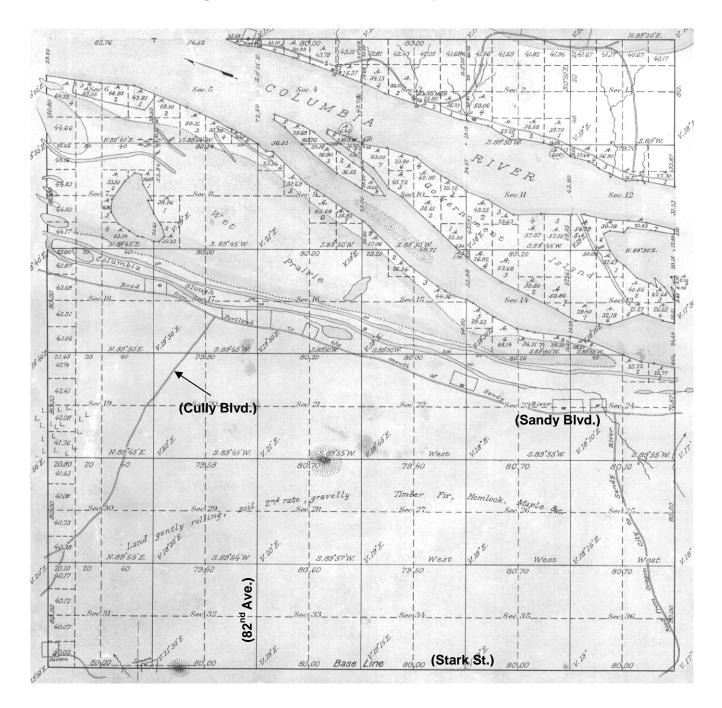


Pleasant Valley Concept Plan, 2002

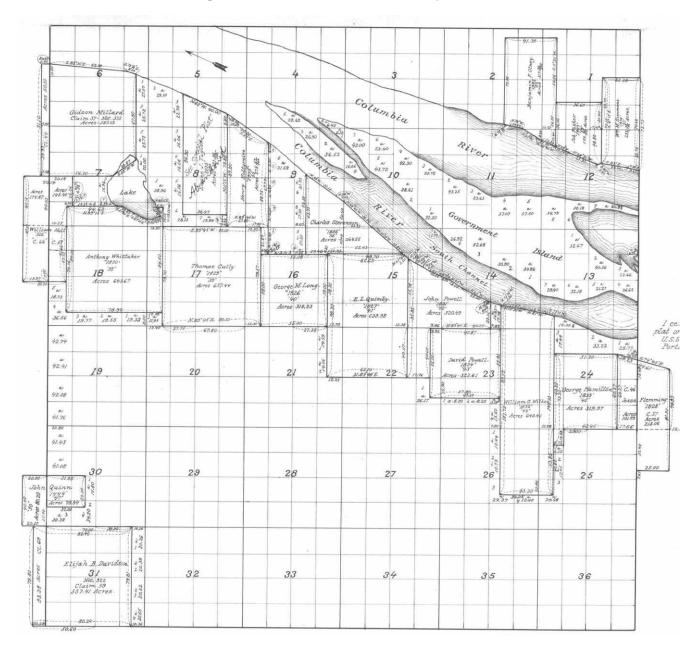




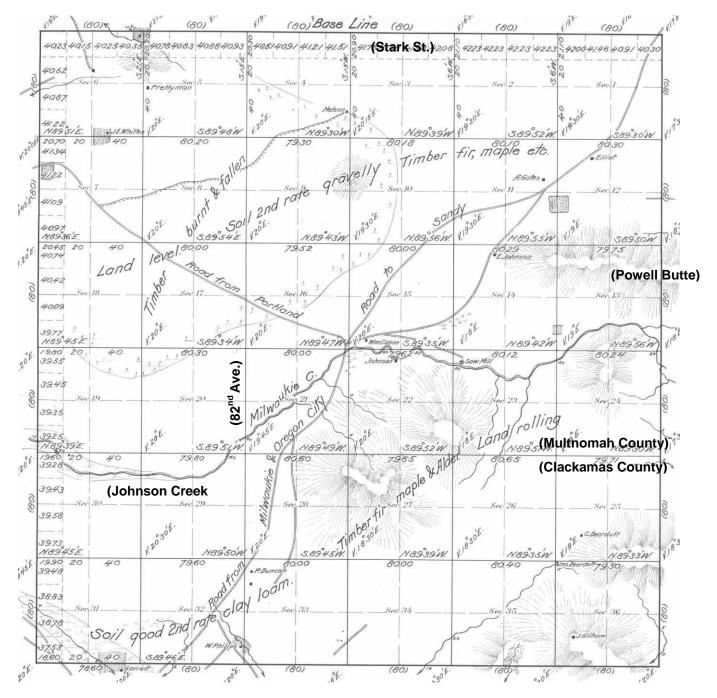
Oregon General Land Office Map 1N2E, 1852



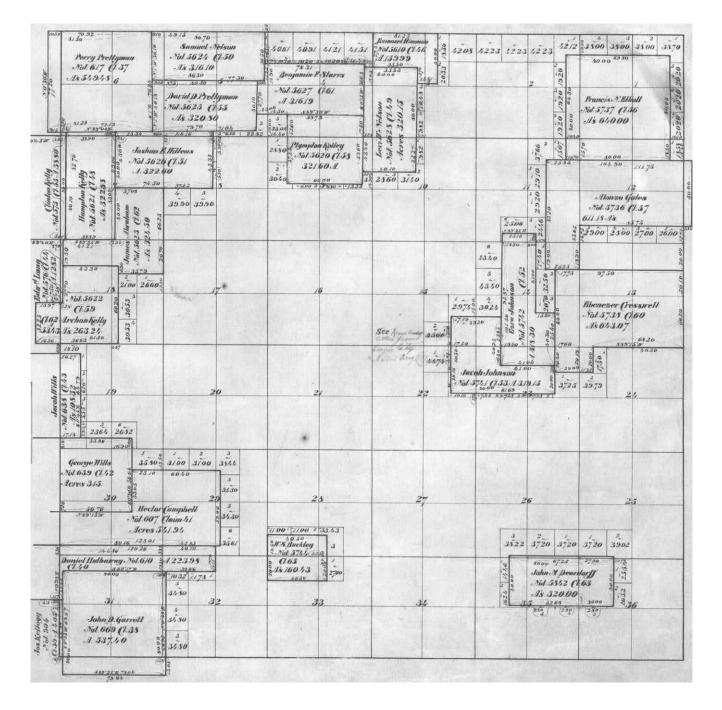
Oregon General Land Office Map 1N2E, 1860



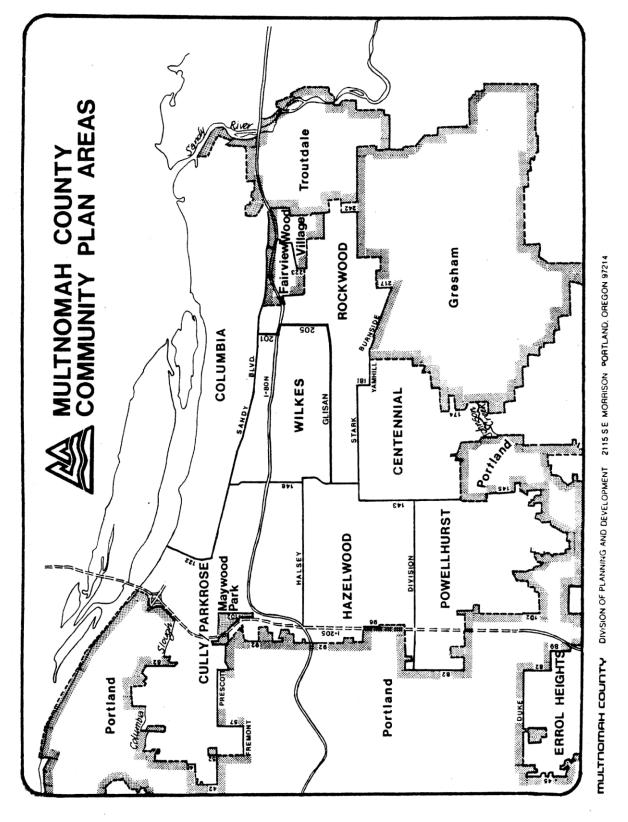
Oregon General Land Office Map 1S2E, 1854



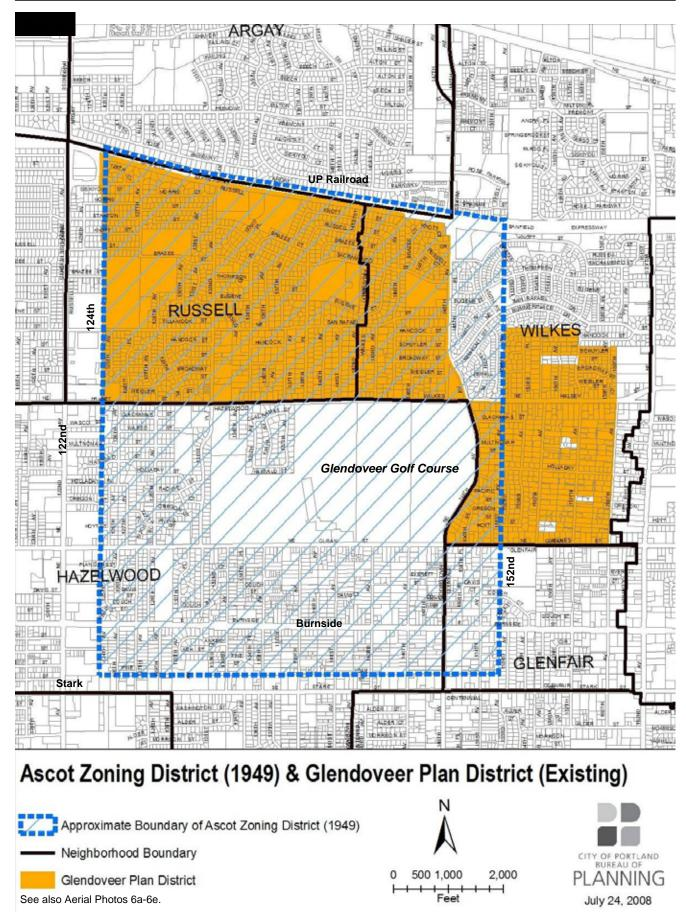
Oregon General Land Office Map 1S2E, 1862



Multnomah County Community Plan Areas, ca. 1977



Compare with Map 1 showing current City of Portland neighborhood boundaries, after annexations.



Note: Written descriptions of the Ascot Zoning District boundaries vary. Boundary shown is approximate; the actual boundary may have differed slightly, e.g. one source indicates that western edge may have been 122nd and the southern may have been E Burnside.

Appendix B: Aerial Photographs

Description and Sources

This appendix contains aerial photographs and mosaics showing various parts of the East Portland study area spanning the years 1935 to 2006. The table below shows the photo titles, years, and image sources.

Individual images (1 through 5) of selected areas are followed by two sequences of photos showing the same geographic areas at similar scales, over a period of years. Comparisons between images within the sequences allows changes in land use and development intensity to be visually charted over time.

The first sequence of five photos (6a through 6e), from 1935 to 2006, covers an area in the northeastern portion of East Portland generally bounded by the Columbia River to the north, E Burnside to the south, NE 118th to the west, and NE 158th to the east. Portions of the images highlighted in green indicate areas where changes in land use intensity occurred after the date of the previous photo in the sequence. They show, for instance, places where larger agricultural tracts were divided into smaller "gentlemen's farms," or where agricultural land was converted to residential or industrial uses. The highlights are not additive; they reflect only changes from the previous map. The highlights are based on a visual inspection of the photos and not on quantitative data such as building permit or plat records. As such, they are meant to provide a broad impression, not a precise record.

The second sequence of three images (7a through 7c), from 1936 to 2006, shows an area in the southern portion of East Portland generally bounded by SE Division to the north, SE Mt. Scott Blvd. to the south, SE 82nd to the west, and SE 145th to the east (the 1936 photo only shows a part of this area). Land use changes have not been highlighted in this sequence.

Following the photos is a table that briefly describes the coverage and content of two additional series of aerial photos from 1945 (U.S Coast and Geodetic Survey) and 1960 (Metropolitan Service District) covering parts of the study area. These are available for viewing at the Research Library of the Oregon Historical Society, but have not been digitized.

Many additional aerial photographs spanning various years and locations are available from the U.S. Geological Survey. They can be identified by location and extent (in some cases assisted by low resolution preview images) and ordered for a fee at the following web site: http://eros.usgs.gov/products/aerial.html


No.	Title/Year	Photo Source
1	East Portland - North, 1935	Portland Bureau of Environmental Services
2a	East Portland - Central (a), 1936	Portland Bureau of Planning
2b	East Portland - Central (b), 1936	Portland Bureau of Planning
3	Portland International Airport Area, 1948	Portland Bureau of Environmental Services
4	East Portland - North & Central, 1951	U.S. Geological Survey
5	East Portland - West/Central , 1960	Portland Bureau of Planning
6a	East Portland - North Sequence, 1935	Portland Bureau of Environmental Services
6b	East Portland - North Sequence, 1951	U.S. Geological Survey
6c	East Portland - North Sequence, 1960	U.S. Geological Survey
6d	East Portland - North Sequence, 1996	Portland Bureau of Planning
6e	East Portland - North Sequence, 2006	Portland Bureau of Planning
7a	East Portland - South Sequence, 1936	Portland Bureau of Planning
7b	East Portland - South Sequence, 1952	U.S. Geological Survey
7c	East Portland - South Sequence, 2006	Portland Bureau of Planning

East Portland - North, 1935



Aerial 2a

East Portland - Central (north section), 1936



Aerial 2b East Portland - Central (south section), 1936



Portland International Airport Area, 1948

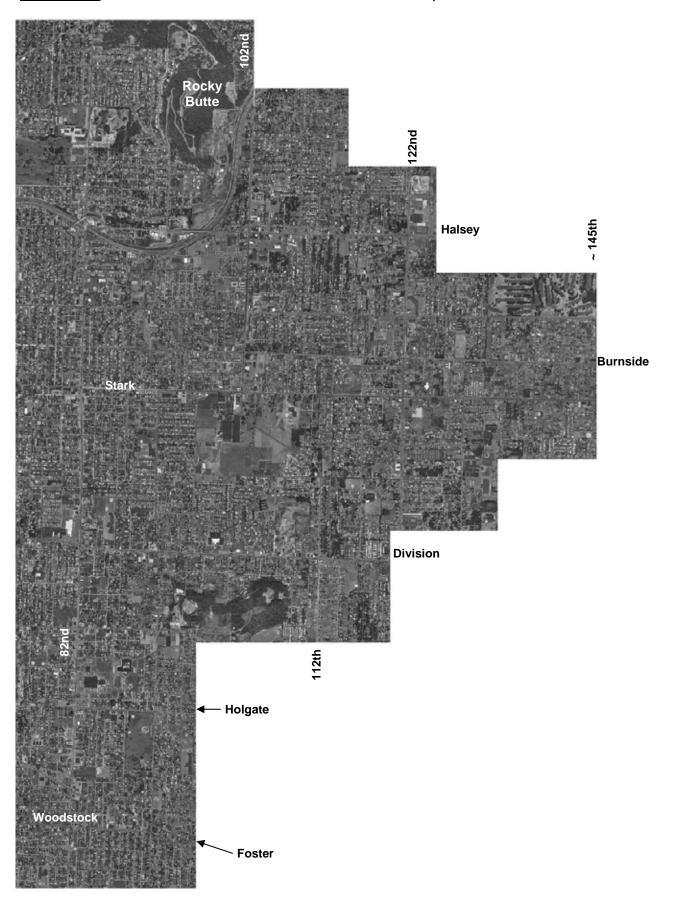


Selected current rights-of-ways and PDX runways and taxiways shown for orientation and comparison.

East Portland - North & Central, 1951



East Portland - West/Central , 1960



Aerial 6a East Portland - North Sequence, 1935



Compare sequence of photos, 6a to 6e. Green highlights show approximate areas of land use intensification since year of previous photo.

Aerial 6b

East Portland - North Sequence, 1951



Compare sequence of photos, 6a to 6e. Green highlights show approximate areas of land use intensification since year of previous photo.

Aerial 6c

East Portland - North Sequence, 1960



Compare sequence of photos, 6a to 6e. Green highlights show approximate areas of land use intensification since year of previous photo.

Aerial 6d

East Portland - North Sequence, 1996



Compare sequence of photos, 6a to 6e. Green highlights show approximate areas of land use intensification since year of previous photo.

Aerial 6e

East Portland - North Sequence, 2006



Compare sequence of photos, 6a to 6e. Green highlights show approximate areas of land use intensification since year of previous photo.

Aerial 7a

East Portland - South Sequence, 1936



Compare sequence of photos, 7a to 7c.


Aerial 7b

East Portland - South Sequence, 1952



Compare sequence of photos, 7a to 7c.

Aerial 7c East Portland - South Sequence, 2006



Compare sequence of photos, 7a to 7c.

Notes on Selected East Portland Aerial Photographs

1960 Metropolitan Service District Aerial Photos Location: Oregon Historical Society Research Library

Мар	Location	Notes
	Powell Butte Area	The land is forested around Powell Butte. A number of widely spaced farm
21-06		homes, many with long driveways, are noticeable. Most of the area is cultivated
		farm fields.
21-07	North of 21-06	More forest, rural development, and farm fields like map 21-06
	North of 21-07	Areas of post-war Suburban development with larger yards, especially south of
21-08		Division Street in Centennial Neighborhood. Surrounding area farm fields rather
		than forest with rural homes.
21-09	North of 21-08	Post-war suburban development and denser rural development and farms along Stark Street.
21-10	North of 21-09	Older, denser rural development, some smaller post-war suburban development.
21-11	North of 21-10	Large area south of Columbia River large farm fields. Appears to be some industrial development along Columbia Blvd.
20-08	Powell Butte and Johnson Creek area east of 21-06	Some post-war development along individual straight streets off established country roads. A number of homes along Johnson Creek.
20-09	North of 20-08 Area North of Foster along 138 th Ave.	Some post-war development along individual straight streets off established country roads. Rest of area scattered homes and farm fields.
20-10	North of 20-09	Same type of character as 20-09.
	North of 20-10 Area South of	Semi-rural mixed era development. Some small to moderate size post-war
20-11	Glenview Golf Course	suburban development. Still many large lots.
	North of 20-11 North of	New post-war suburban development between Golf Course and Freeway. Still
20-12	Glenview Golf Course along	some large rural lots. North of Banfield Freeway still fields. Good examples of
	Banfield Freeway	landscape before and after post-war suburban development.
20-13	North of 20-12	Still rural with sparse development. Large fields with few trees.
20-14	North of 20-13	Same character of 20-13, only along Columbia River.
19-11	Area around Powell and Holgate Blvds. Along 112 th Ave.	Semi-rural mixed era development. Shows Richardson Village, an large post-war suburban development with ranch style homes Powell and Holgate Boulevards along 112 th Avenue in the Powellhurst-Gilbert Neighborhood. Other smaller post-war suburban developments. North and East of Richardson Village is still mostly rural farm fields.
19-12	North of 19-11 Between Division and Burnside West	Denser development. Post-war suburban streets, still many large lots. Appears to be a new school in the area.
	of 138 th Ave.	
19-13	North of 19-12	Mostly same character as 19-12. Newer large suburban shopping center at the corner of NE Halsey and NE 122 nd Avenue. Both roads are five lanes. A good amount of trees in some subdivisions to the East of the map area.
19-14	North of 19-13 Between Sacramento Street and Columbia Blvd along Banfield Freeway	Probably best example of changes and different characters of the are in 1960. -New post-war suburban tracts area directly south of Banfield Freeway. Some large subdivisions and also smaller developments -Dense earlier subdivisions North of Freeway to the West -Large lot earlier subdivision South of Freeway to the West -New school just south of Freeway -Freeway interchange -Rural development, older. Further south of freeway and to the west. -Large open fields, North of freeway to the East.
18-12	West of 19-12	Forested areas, large stack of logs at lumber mill visible towards center of map area.
18-13	North of 18-12	Earlier suburban development in Lents, some post-war development with cul-desacs.
18-14	North of 18-13	Same character of 18-13.
18-15	North of 18-14	Mixture of earlier and post-war suburban development. Shows some of the homes removed for I-205. Morningside Hospital (now Mall 205) along Stark with surrounding fields to the south and east.
18-16	North of 18-15 Rocky Butte Area	Rocky Butte, with road but no development. Parkrose neighborhood has some post-war suburban development. Woodland Park development looks somewhat isolated.
18-17	North of 18-16	Mixture of older denser development. Industrial activity evident.
		Large farm fields, few trees.

1945 US Coast & Geodetic Survey Aerial Photos Location: Oregon Historical Society Research Library

Мар	Location and Notes
1136	Rectangular residential blocks along Sandy Blocks in what is now the Cully Neighborhood. Large fields north towards Columbia River.
1142	Rural land around Kelly Butte and Lents
1141	Lents and some surrounding area. Rectangular residential blocks. Some rural fields. Shows some of the area displaced by I-205.
1140	Same type of development as 1141.
1139	Mt. Tabor and a lot of field. No trees evident to the east
1233	Large farm fields along the Columbia River
1232	Area that is now Parkrose before it was build. Some rural homes with fields.
1186	Russellville area. Glenview Golf Course and a few rectangular residential blocks. Rural, mostly fields with some stands of trees.

Appendix C: East Portland Historical Timeline

1805/6	Lewis & Clark describe and interact with Chinookans along the Columbia River in and near East Portland
1825	'Great Burn' Forest Fire scorches the area (Mills, 3)
1826	Another large forest fire scorches the area (Mills, 3)
1841	First Oregon Trail Pioneers arrive in Willamette Valley
1846	English immigrant Thomas Cully settles along Columbia Slough.
1848	First burials in Powell Grove Cemetery at what is now NE Sandy Blvd and NE 122 nd Ave. (Metro)
1850	Donation Land Claim Act
1853	May 28 meeting held at Johnson's Mill to consider opening wagon road to Portland, which would later become Foster Road (Chapman)
1854	Clackamas County approves construction of Baseline Road, now SE Stark Street. Stone markers, some of which can still be seen today. (Hazelwood 1996 Plan, 4)
1854	December 22 Multnomah County created by territorial legislature (David Douglas, 12)
1855	Isaac Williams makes Donation Land Claim between what is now SE 72 nd and 82 nd and SE Harold and Flavel (Mt.Scott-Arleta 1996 Plan, 16-17)
1856	Thomas Cully makes Donation Land Claim along Columbia Slough (Cully 1992 Plan, 8)
1861	Whitaker School founded in Cully Neighborhood (Cully 1992 Plan, 9)
1867	Brainard Cemetery founded at what is now NE Glisan and NE 90 th Ave. in Montavilla. (Metro)
1877	Columbia Pioneer Cemetery founded at what is now NE Sandy Blvd and NE 99 th Ave. in Argay.
1882	Little Homes No. 2 platted, first subdivision in Brentwood-Darlington (Brentwood-Darlington 1992 Plan, 13)
1883	Rigler Primary School founded in Cully Neighborhood (Cully 1992 Plan, 9)
1884	Extant commercial building at SE MLK Blvd. and Oak completed by Thomas Cully (Cully 1992 Plan, 8)
1889	Montavilla platted (MacColl, 106)
1892	Lents platted and named after Oliver P. Lent
1892	Steam powered streetcar comes to Lents (Lents 1995 Plan, 3)
	County Road 602 established, later 52 nd Ave. Important to Brentwood-Darlington development (Brentwood-
1894	Darlington 1992 Plan, 15)
1900	Jail Facility completed on Kelley Butte (David Douglas, 12)
1901	Lents streetcar electrified (Lents 1995 Plan, 3)
1902	Lents school house burned (Plympton)
1903	Arleta Park Subdivision platted in what is now Mt. Scott-Arleta. (Mt. Scott-Arleta 1996 Plan, 21)
1904	Morning Side Hospital Opens to provide care for mentally ill patients from the Alaska territory (David Douglas, 22)
1905	Jewish Cemetery established at SE 67 th and Nehalem in Brentwood-Darlington. (Brentwood Darlington 1992 Plan, 12)
1906	Montavilla votes for annexation to Portland, (MacColl, 106)
1907	Rose City plat filed (Cully-Parkrose 1986 Plan, 6)
1907	Last major forest fire burns in area (Mills, 3)
1908	Buckley School founded at corner of 124 th Ave and Division in Mill Park Neighborhood (Mill Park 1995 Plan, 3)
	Errol Heights subdivision platted in what is now Brentwood-Darlington (Brentwood-Darlington 1992 Plan, 13-
1910	14)
1910	Gill Bros. Seed Company started, an important area company. (David Douglas, 137)
1911	Parkrose plat filed (Cully-Parkrose 1986 Plan, 6)
1912	November, Lents votes to join city of Portland, (MacColl, 106)
1914	Mt. Scott parents shut down schools protesting mandatory vaccination (Johnston, 191)
1924	First Zoning Code goes into effect in Portland (MacColl, 107)
1924	Buckley School closes (Mill Park 1995 Plan, 3)
1926	May, City approves street-widening bond encouraging development to move east (MacColl, 341)
1927	Centennial Neighborhood established as the Lynch District (Centennial 1995 Plan,1)
1930	Stark Street, formerly Baseline Road widened and paved. (David Douglas, 181)
1931	John and Lilla Leach buy Sleepy Hollow, now Leach Botanical Garden (David Douglas, 25)
1935	Parkrose Fire District #2 Formed, first rural fire district with own coverage in the area. (David Douglas, 20)
1937	August, 82 nd Avenue rezoned commercial (MacColl, 108 and 507)
1941	Jail completed on Rocky Butte (David Douglas, 14)
1945	Perry family starts a small grocery store at 13055 SE Division (David Douglas, 241)
1948	May Vanport Flood caused many to look for new housing, including what is now outer East Portland (David Douglas, 115)
1949	Log cabin structure built at 1027 NE 122 nd Ave (David Douglas, 82)
1950	December Truss-Fab plant, a maker of pre fab housing components, in Brentwood-Darlington burns in major fire (Brentwood-Darlington 1992 Plan, 15.

1952	Cherry Blossom Park in Hazelwood Neighborhood show off in Parade of Homes (Hazelwood 1996 Plan, 4)
1953	Sacagawea Primary School founded in Cully Neighborhood (Cully 1992 Plan, 9)
1954	August 17 th , grand opening of Gateway Fred Meyer
1955	October 1, The Banfield Freeway between 42 nd Avenue and Troutdale is open (Kramer, 16)
1956	Kelly Butte Civil Defense Center opens and is designed to withstand a "near miss" by up to a 20 megaton
1930	bomb and sustain city and county operations for 90 days. (Auditor's Portland Historical Outline)
1958	PRL&P abandon East Side passenger service on Belrose Line (MacColl, 109)
1958	March, Midland Branch of Multnomah County Library opens (David Douglas, 31)
1959	Portland's second zoning code enacted (Auditor's Portland Historical Outline)
1960	Eastport Plaza opens (Oregonian, 12/16/87)
4060	Obie's, the first in a chain of family buffet restaurants opens at 122 nd and Division. Company remained in
1960	business until 1982. (David Douglas, 262)
1961	Attempt to annex Errol Heights (now Brentwood-Darlington) fails (Brentwood-Darlington 1992 Plan, 18)
1962	Columbus Day storm ravages area (David Douglas, 110)
1969	Gill Bros. Seed Company Fire. Burnt out area later became part of Gateway Shopping Center (David Douglas,
1909	220)
1969	April Construction begins on Mall 205 on the former site of Morningside Hospital. It would become the first
1909	enclosed, climate controlled shopping center in Oregon. (David Douglas, 310)
1971	Attempt to annex Errol Heights (now Brentwood-Darlington) fails (Brentwood-Darlington 1992 Plan, 18)
1971	1971 Errol Heights Improvement Association formed (Brentwood-Darlington 1992 Plan, 17)
1974	Construction of I-205 reaches Multnomah County line (Kramer, 59)
1975	Foster/Woodstock Couplet completed altering the flow of traffic in Lents (Lents 1995 Plan, 5)
1977	Attempt to annex Errol Heights (now Brentwood-Darlington) fails (Brentwood-Darlington 1992 Plan, 18)
1977	Hazelwood Community Group formed (Hazelwood 1996 Plan, 5)
1978	December 28, United Airlines plane crashes near SE 157 th and Burnside (David Douglas, 33)
1980	Interstate 80N renamed Interstate 84 (Kramer, 50)
1985	Cully Neighborhood annexed by the City of Portland (Cully 1992 Plan, 9)
1986	Portions of Hazelwood Neighborhood annexed to the City of Portland (Hazelwood 1996 Plan, 5)
1986	Annexation of Errol Heights concludes, neighborhood association changes name to Brentwood-Darlington to
1900	better represent larger subdivisions in the neighborhood. (Brentwood-Darlington 1992 Plan, 19)
1987	Mill Park Neighborhood Association officially recognized by the City of Portland (Mill Park 1995 Plan, 5)
1987	December, Cully Neighborhood Association officially recognized by the City of Portland (Cully 1992 Plan, 9)
1994	The process of Portland annexing Hazelwood Neighborhood Completed (Hazelwood 1996 Plan, 5)
1998	September, Lents Town Center Urban Renewal Area created (PDC)
2001	June, Gateway Regional Center Urban Renewal Area created (PDC)

Appendix D: East Portland Federal Land Patents

Includes Donation Land Claims. Many claims were occupied and improved by settlers for years, or even decades, prior to the final patent issue date.

Source: http://www.glorecords.blm.gov/

Towns	

Patentee Name	Township 1N2E					
BAKER, MORRIS BARKER, HIRAM 4/19/1881 5015 OROCAA 042712 BARKER, SUSAN 4/19/1881 5015 OROCAA 043044 BARKER, SUSAN 4/19/1881 5015 OROCAA 043044 BARNARD, OBED M 1/20/1871 107174 OROCAA 042927 BARNARD, ORED M 5/2/1870 683 OROCAA 042957 BARNARD, ORED M 9/2/1872 77408 OROCAA 042957 BARNARD, ORED M 9/2/1872 77408 OROCAA 042957 BARNARD, ORED M 9/2/1872 77408 OROCAA 042958 BUCHANAN, GEORGE A 5/2/1870 58 OROCAA 042955 BUCKENSTOS, JACOB HEIRS OF BUCKENSTOS, JACOB HEIRS OF BUCKENSTOS, SARAH L 1/24/1866 1021 OROCAA 040602 BURK, ERVIN 3/22/1866 1513 OROCAA 042837 BURK, HARRIET C 3/22/1866 1513 OROCAA 042837 BURRAGE, CHARLES W 11/20/1865 244 OROCAA 042837 BURRAGE, CHARLES W 11/20/1865 244 OROCAA 042837 BURRAGE, CHARLES W 6/1/1866 282 OROCAA 042837 BURRAGE, CHARLES W 11/10/1874 4308 OROCAA 042947 CASON, DELILIA 11/10/1874 4308 OROCAA 042947 CASON, DELILIA 11/10/1874 4308 OROCAA 042637 CHISHOLM, JOHN 7/1/1861 55 OROCAA 042673 CULLY, REBECCA J 11/18/1866 997 OROCAA 042673 CULLY, THOMAS 1/18/1866 997 OROCAA 042673 CULLY, THOMAS 1/18/1866 997 OROCAA 042857 CULLY, THOMAS 1/18/1866 997 OROCAA 042853 DAVIERS, WILLIAM 6/14/1877 3386 OROCAA 042855 CULLY, THOMAS 1/18/1866 997 OROCAA 042853 DAVIERS, WILLIAM 6/14/1877 3386 OROCAA 043056 CULLY, THOMAS 1/18/1866 1008 OROCAA 042855 CULLY, THOMAS 1/18/1866 1008 OROCAA 042855 DAVIERS, WILLIAM 6/14/1877 3386 OROCAA 042855 DAVIERS, WILLIAM 6/14/1877 3386 OROCAA 042855 DAVIDSON, SALOMA 1/24/1866 1008 OROCAA 042855 DAVIERS, WILLIAM 12/21/1863 134 OROCAA 042855 EISHER, SOLOMON W 5/15/1869 473 OROCAA 042856 FISHER, SOLOMON W 5/15/1869 473 OROCAA 042856 FISHER, SOLOMON W 5/15/1869 473 OROCAA 042856 FISHER, SOLOMON W 5/15/1869 473 OROCAA 042856 GILHAM, MARECY 10/15/1873 3916 OROCAA 042856 GILHAM, MEWTON D 10/15/1873 3916 OROCAA 042856 GILHAM, MEWTON D 10/15/1873 3916 OROCAA 042899 GRAY, FRANKLIN B 12/1/1871 1017 OROCAA 042989 GRAY, FRANKLIN B 12/1/1871 1017 OROCAA 042989 GRAY, GEORGE B 3/9/1866 1003 OROCAA 042989 HAMILTON, EDWARD 7/1/1866 1003 OROCAA 042989 HAMILTON, EDWARD 7/1/1866 1003 OROCAA 04298	Patentee Name	Issue Date	Doc. Nr.	Accession/Serial Nr.		
BARKER, HIRAM 4/19/1881 5015 OROCAA 043044 BARNARD, OBED M 4/19/1881 5015 OROCAA 043044 BARNARD, OBED M 1/20/1871 107174 OROCAA 042972 BARNARD, OBED M 5/2/1870 683 OROCAA 042995 BARNARD, ORED M 9/2/1872 77408 OROCAA 042995 BARR, SAMUEL E 7/1/1869 25102 OROCAA 042928 BUCKENSTOS, JACOB HEIRS OF 1/24/1866 1021 OROCAA 042925 BUCKENSTOS, SARAH L 1/24/1866 1021 OROCAA 040602 BURK, ERVIN 3/22/1866 1513 OROCAA 042837 BURRAGE, CHARLES W 11/20/1865 244 OROCAA 042837 BURRAGE, CHARLES W 6/1/1866 282 OROCAA 042863 BYBEE, JAMES 8/5/1869 654 OROCAA 042967 CASON, DELILIA 11/10/1874 4308 OROCAA 043026 CHISHOLM, JOHN 7/1/1861 55 OROCAA 042026 CHARY, JV 10/15/1862 48004 OROCAA 042263 CULLY, THOMAS 4/6/1866	ANDERSON, WILLIAM L	9/13/1909	0830	78695		
BARKER, SUSAN 4/19/1881 5015 OROCAA 043044 BARNARD, OBED M 1/20/1871 107174 OROCAA 042972 BARNARD, ORED M 5/2/1870 683 OROCAA 042997 BARNARD, ORED M 9/2/1872 77408 OROCAA 042998 BARR, SAMUEL E 7/1/1869 25102 OROCAA 042995 BUCKENSTOS, JACOB HEIRS OF BUCKENSTOS, SARAH L 1/24/1866 1021 OROCAA 042602 BURK, ERVIN 3/22/1866 1513 OROCAA 042837 BURRAGE, CHARLES W 1/1/20/1865 244 OROCAA 042837 BURRAGE, CHARLES W 6/1/1866 282 OROCAA 042863 BYBEE, JAMES 8/5/1869 654 OROCAA 042947 CASON, DELILIA 11/10/1874 4308 OROCAA 043026 CASON, HILLERY 11/10/1874 4308 OROCAA 043026 CHISHOLM, JOHN 7/1/1861 55 OROCAA 04271 CLARY, JV 10/15/1862 48004 OROCAA 04273 CULLY, REBECCA J 1/1/81/1866 997 OROCAA 042723 CULLY, THO	BAKER, MORRIS	12/10/1864	80623	OROCAA 042712		
BARNARD, OBED M 1/20/1871 107174 OROCAA 042972 BARNARD, OBED M 5/2/1870 683 OROCAA 042957 BARNARD, ORED M 9/2/1872 77408 OROCAA 042995 BARR, SAMUEL E 7/1/1869 25102 OROCAA 042995 BUCHANAN, GEORGE A 5/2/1870 58 OROCAA 042925 BUCKENSTOS, JACOB HEIRS OF 1/24/1866 1021 OROCAA 040602 BURK, ERVIN 3/22/1866 1513 OROCAA 042837 BURK, HARRIET C 3/22/1866 1513 OROCAA 042837 BURRAGE, CHARLES W 6/1/1866 282 OROCAA 042837 BURRAGE, CHARLES W 6/1/1866 282 OROCAA 042847 CASON, DELILIA 11/10/1874 4308 OROCAA 042947 CASON, HILLERY 11/10/1874 4308 OROCAA 043026 CHISHOLM, JOHN 7/1/1861 55 OROCAA 042673 CLARY, J V 10/15/1862 48004 OROCAA 042723 CULLY, THOMAS 1/6/1866 86432 OROCAA 042723 CULLY, THOMAS 1/8/1866	BARKER, HIRAM	4/19/1881	5015	OROCAA 043044		
BARNARD, OBED M 5/2/1870 683 OROCAA 042957 BARNARD, ORED M 9/2/1872 77408 OROCAA 042991 BARR, SAMUEL E 7/1/1869 25102 OROCAA 042995 BUCHANANI, GEORGE A 5/2/1870 58 OROCAA 042955 BUCKENSTOS, JACOB HEIRS OF 1/24/1866 1021 OROCAA 040602 BURK, ERVIN 3/22/1866 1513 OROCAA 042837 BURK, HARRIET C 3/22/1866 1513 OROCAA 042837 BURRAGE, CHARLES W 11/20/1865 244 OROCAA 042837 BURRAGE, CHARLES W 6/1/1866 282 OROCAA 042863 BYBEE, JAMES 8/5/1869 654 OROCAA 042247 CASON, DELILIA 11/10/1874 4308 OROCAA 043026 CHISHOLM, JOHN 7/1/1861 55 OROCAA 043026 CHISHOLM, JOHN 7/1/1861 55 OROCAA 042671 CLARY, J V 10/15/1862 48004 OROCAA 042672 CULLY, REBECCA J 1/18/1866 997 OROCAA 042673 CULLY, THOMAS 1/6/1866	BARKER, SUSAN	4/19/1881	5015	OROCAA 043044		
BARNARD, ORED M BARR, SAMUEL E T/1/1869 BUCHANAN, GEORGE A BUCKENSTOS, JACOB HEIRS OF BUCKENSTOS, JACOB HEIRS OF BUCKENSTOS, SARAH L BURK, ERVIN BURK, ERVIN BURRAGE, CHARLES W BURRAGE, CHARLES BURCA A042673 BURCAGA GACA GACA GACA GACA GACA GACA GACA	BARNARD, OBED M	1/20/1871	107174	OROCAA 042972		
BARR, SAMUEL E 7/1/1869 25102 OROCAA 042928 BUCHANAN, GEORGE A 5/2/1870 58 OROCAA 042955 BUCKENSTOS, JACOB HEIRS OF 1/24/1866 1021 OROCAA 040602 BURK, ERVIN 3/22/1866 1513 OROCAA 042837 BURK, HARRIET C 3/22/1866 1513 OROCAA 042837 BURRAGE, CHARLES W 11/20/1865 244 OROCAA 042833 BURRAGE, CHARLES W 6/1/1866 282 OROCAA 042863 BYBEE, JAMES 8/5/1869 654 OROCAA 042947 CASON, DELILIA 11/10/1874 4308 OROCAA 042026 CASON, HILLERY 11/10/1874 4308 OROCAA 043026 CHISHOLM, JOHN 7/1/1861 55 OROCAA 043026 CHARY, JV 10/15/1862 48004 OROCAA 042673 CULLY, REBECCA J 1/1/81/1866 997 OROCAA 042723 CULLY, THOMAS 4/6/1866 86432 OROCAA 042850 CULLY, THOMAS 1/1/8/1866 997 OROCAA 042723 CULLY, THOMAS 1/1/8/1866	BARNARD, OBED M	5/2/1870	683	OROCAA 042957		
BUCHANAN, GEORGE A 5/2/1870 58 OROCAA 042955 BUCKENSTOS, JACOB HEIRS OF 1/24/1866 1021 OROCAA 040602 BUCKENSTOS, SARAH L 1/24/1866 1021 OROCAA 040602 BURK, ERVIN 3/22/1866 1513 OROCAA 042837 BURRAGE, CHARLES W 11/20/1865 244 OROCAA 042720 BURRAGE, CHARLES W 6/1/1866 282 OROCAA 042272 BURRAGE, CHARLES W 6/1/1866 282 OROCAA 042263 BYBEE, JAMES 8/5/1869 654 OROCAA 043026 CASON, DELILIA 11/10/1874 4308 OROCAA 043026 CASON, HILLERY 11/10/1874 4308 OROCAA 043026 CHISHOLM, JOHN 7/1/1861 55 OROCAA 043026 CLARY, J V 10/15/1862 48004 OROCAA 042671 CLARY, J V 10/15/1862 48004 OROCAA 042723 CULLY, THOMAS 1/18/1866 997 OROCAA 042723 CULLY, THOMAS 1/18/1866 997 OROCAA 042850 CULPY, ANDREW 1/5/1869	BARNARD, ORED M	9/2/1872	77408	OROCAA 042991		
BUCKENSTOS, JACOB HEIRS OF BUCKENSTOS, SARAH L BUCKENSTOS, SARAH B	BARR, SAMUEL E	7/1/1869	25102	OROCAA 042928		
BUCKENSTOS, SARAH L BURK, ERVIN 3/22/1866 1513 DROCAA 040602 BURK, HARRIET C 3/22/1866 1513 DROCAA 042837 BURK, HARRIET C 3/22/1866 1513 DROCAA 042837 BURRAGE, CHARLES W 11/20/1865 BURRAGE, CHARLES W 6/1/1866 BYBEE, JAMES 8/5/1869 654 DROCAA 042263 BYBEE, JAMES CASON, DELILIA 11/10/1874 4308 DROCAA 042947 CASON, HILLERY 11/10/1874 4308 DROCAA 043026 CHISHOLM, JOHN 7/1/1861 55 DROCAA 043026 CLARY, J V 10/15/1862 CULLY, REBECCA J 1/18/1866 997 DROCAA 042723 CULLY, THOMAS 4/6/1866 86432 CULLY, THOMAS 4/6/1866 86432 DROCAA 042723 CULLY, THOMAS 1/8/1866 997 DROCAA 042723 CULLY, THOMAS 1/8/1866 997 DROCAA 042723 CULLY, THOMAS 1/5/1869 24890 DROCAA 042850 DAVIDSON, ELIJAH B 1/24/1866 1008 DROCAA 040597 DAVIDSON, SALOMA 1/24/1866 1008 DROCAA 040597 DUFUR, ANDREW J 5/15/1869 BINGER, WILLIAM A 1/22/1/1863 134 DROCAA 042678 DUFUR, ANDREW J 5/15/1869 BINGER, WILLIAM A 1/22/1/1863 BISHER, SOLOMON W 5/15/1869 FISHER, SOLOMON W 5/15/1869 FISHER, SOLOMON W 5/15/1869 FISHER, SOLOMON W 5/15/1869 GROCAA 042903 FISHER, SOLOMON W 5/15/1870 FISHER, SOLOMON W 5/15/1873 BURRAGE, CHARLES W 1/24/1866 1003 DROCAA 042989 GRAY, FRANKLIN B 1/24/1866 1004 DROCAA 042989 GRAY, FRANKLIN B 1/24/1866 1007 DROCAA 042989 GRAY, FRANKLIN B 1/24/1866 1003 DROCAA 042989 GRAY, FRANKLIN B 1/24/1866 1003 DROCAA 042989 HAMILTON, ELIZABETH 1/24/1866 1003 DROCAA 042996 1/24/1866 1003 DROCAA 042996 HAMILTON, ELIZABETH 1/24/1866 1003 DROCAA 042996 1/24/1866 1003 DROCAA 042999 1/24/1866 1003 DROCAA 042999	BUCHANAN, GEORGE A	5/2/1870	58	OROCAA 042955		
BURK, ERVIN 3/22/1866 1513 OROCAA 042837 BURK, HARRIET C 3/22/1866 1513 OROCAA 042837 BURRAGE, CHARLES W 6/1/1865 244 OROCAA 042720 BURRAGE, CHARLES W 6/1/1866 282 OROCAA 042863 BYBEE, JAMES 8/5/1869 654 OROCAA 042947 CASON, DELILIA 11/10/1874 4308 OROCAA 043026 CASON, HILLERY 11/10/1874 4308 OROCAA 043026 CASON, HILLERY 11/10/1874 4308 OROCAA 043026 CLARY, JV 10/15/1862 48004 OROCAA 042673 CULLY, REBECCA J 1/18/1866 997 OROCAA 042673 CULLY, THOMAS 4/6/1866 86432 OROCAA 042850 CULLY, THOMAS 1/18/1866 997 OROCAA 042850 CULLY, THOMAS 1/18/1866 DAVIDSON, ELIJAH B 1/24/1866 1008 OROCAA 040597 DAVIDSON, SALOMA 1/24/1866 1008 OROCAA 042677 EBINGER, WILLIAM A 12/21/1863 EBINGER, WILLIAM A 12/21/1863 FISHER, SOLOMON W 5/15/1869 GRAY, FRANKLIN B 1/24/1866 1004 OROCAA 042903 FISHER, SOLOMON W 5/15/1873 GROCAA 042898 GRAY, GEORGE B HALL, WILLIAM 1/24/1866 1003 OROCAA 042989 GRAY, GEORGE 1/24/1866 1003 OROCAA 042994 HAMILTON, EUZABETH 1/24/1866 1003 OROCAA 042977 HAMILTON, GEORGE 1/24/1866 1003 OROCAA 042774 HAMILTON, GEORGE	BUCKENSTOS, JACOB HEIRS OF	1/24/1866	1021	OROCAA 040602		
BURK, HARRIET C BURRAGE, CHARLES W BYBEE, JAMES BYBOCAA 042671 BYBOCAA 042773 BYBOCAA 042881 BYBOCAA 042881 BYBOCAA 042998 BYBOCAA 042989 BYBOCAA	BUCKENSTOS, SARAH L	1/24/1866	1021	OROCAA 040602		
BURRAGE, CHARLES W BURRAGE, CHARLES W BURRAGE, CHARLES W BYBEE, JAMES	BURK, ERVIN	3/22/1866	1513	OROCAA 042837		
BURRAGE, CHARLES W BYBEE, JAMES BYBEE, SOLOMON W BYBEE, JAMES BYBEE, J	BURK, HARRIET C	3/22/1866	1513	OROCAA 042837		
BYBEE, JAMES 8/5/1869 654 OROCAA 042947 CASON, DELILIA 11/10/1874 4308 OROCAA 043026 CASON, HILLERY 11/10/1874 4308 OROCAA 043026 CHISHOLM, JOHN 7/1/1861 55 OROCAA 042671 CLARK, CHARLES 12/1/1871 978 OROCAA 042726 CLARY, J V 10/15/1862 48004 OROCAA 042673 CULLY, REBECCA J 1/18/1866 997 OROCAA 042723 CULLY, THOMAS 4/6/1866 86432 OROCAA 042723 CULLY, THOMAS 1/18/1866 997 OROCAA 042850 CULLY, THOMAS 1/5/1869 24890 OROCAA 042850 CULLY, THOMAS 1/5/1869 24890 OROCAA 042895 DANVERS, WILLIAM 6/14/1877 3386 OROCAA 042895 DAVIDSON, SALOMA 1/24/1866 1008 OROCAA 040597 DAVIDSON, SALOMA 1/24/1866 1008 OROCAA 042899 BINGER, WILLIAM A 12/21/1863 134 OROCAA 042899 BINGER, WIA 6/1/1866 185 <td>BURRAGE, CHARLES W</td> <td>11/20/1865</td> <td>244</td> <td>OROCAA 042720</td>	BURRAGE, CHARLES W	11/20/1865	244	OROCAA 042720		
CASON, DELILIA CASON, HILLERY CASON, HILLERY 11/10/1874 4308 CROCAA 043026 CASON, HILLERY 11/10/1874 4308 CROCAA 043026 CHISHOLM, JOHN 7/1/1861 55 CROCAA 042671 CLARK, CHARLES 12/1/1871 978 CROCAA 040726 CLARY, J V 10/15/1862 48004 CROCAA 042673 CULLY, REBECCA J 1/18/1866 997 CROCAA 042723 CULLY, THOMAS 4/6/1866 86432 CULLY, THOMAS 1/18/1866 997 CROCAA 042723 CULLY, THOMAS 1/18/1866 997 CROCAA 042850 CULLY, THOMAS 1/24/1866 1008 CROCAA 042899 DAVIDSON, SALOMA 1/24/1866 1008 CROCAA 040597 DUFUR, ANDREW J 5/15/1869 473 CROCAA 042899 EBINGER, WILLIAM A 12/21/1863 134 CROCAA 042899 EBINGER, WM A 12/21/1863 138 CROCAA 042860 FINSTAMAKER, JOHN 6/1/1866 185 CROCAA 042860 FISHER, SOLOMON W 5/15/1869 487 CROCAA 042866 FISHER, SOLOMON W 5/15/1869 FISHER, SOLOMON W 5/15/1869 FISHER, SOLOMON W 5/15/1869 FISHER, SOLOMON W 5/15/1870 715 CROCAA 042903 FISHER, SOLOMON W 5/15/1873 3916 CROCAA 042090 GRAY, FRANKLIN B 12/1/1871 1017 CROCAA 042098 GRAY, FRANKLIN B 12/1/1871 1017 CROCAA 042098 HAMILTON, EDWARD 7/1/1869 25102 CROCAA 042928 HAMILTON, ELIZABETH 1/24/1866 1003 CROCAA 042774 HAMILTON, GEORGE 1/24/1866 1003 CROCAA 042996	BURRAGE, CHARLES W	6/1/1866	282	OROCAA 042863		
CASON, HILLERY CHISHOLM, JOHN CLARK, CHARLES 12/1/1871 978 OROCAA 042671 CLARK, CHARLES 12/1/1871 978 OROCAA 040726 CLARY, J V 10/15/1862 48004 OROCAA 042673 CULLY, REBECCA J 1/18/1866 997 OROCAA 042723 CULLY, THOMAS 4/6/1866 86432 OROCAA 042850 CULLY, THOMAS 1/18/1866 997 OROCAA 042850 CULLY, THOMAS 1/18/1866 997 OROCAA 042723 CUPPY, ANDREW 1/5/1869 DANVERS, WILLIAM 6/14/1877 3386 OROCAA 043035 DAVIDSON, ELIJAH B 1/24/1866 1008 OROCAA 040597 DAVIDSON, SALOMA 1/24/1866 1008 OROCAA 040597 DUFUR, ANDREW J 5/15/1869 473 OROCAA 042899 EBINGER, WILLIAM A 12/21/1863 134 OROCAA 042899 EBINGER, WM A 12/21/1863 138 OROCAA 042680 FINSTAMAKER, JOHN 6/1/1866 185 OROCAA 042856 FISHER, SOLOMON W 5/15/1869 487 OROCAA 042903 FISHER, SOLOMON W 5/2/1870 715 OROCAA 042903 FISHER, SOLOMON W 5/2/1870 715 OROCAA 042978 FS 12/31/1936 OROCAA 042090 GRAY, FRANKLIN B 12/1/1871 1017 OROCAA 042989 GRAY, GEORGE B 4ALL, WILLIAM 1/24/1866 1003 OROCAA 042986 HAMILTON, EDWARD 7/1/1869 25102 OROCAA 042998 HAMILTON, EDWARD 7/1/1866 1003 OROCAA 042774 HAMILTON, GEORGE 1/24/1866 1003 OROCAA 042774 HAMILTON, GEORGE	BYBEE, JAMES	8/5/1869	654	OROCAA 042947		
CHISHOLM, JOHN 7/1/1861 55 OROCAA 042671 CLARK, CHARLES 12/1/1871 978 OROCAA 040726 CLARY, J V 10/15/1862 48004 OROCAA 042673 CULLY, REBECCA J 1/18/1866 997 OROCAA 042723 CULLY, THOMAS 4/6/1866 86432 OROCAA 042850 CULLY, THOMAS 1/18/1866 997 OROCAA 042723 CUPPY, ANDREW 1/5/1869 24890 OROCAA 042895 DANVERS, WILLIAM 6/14/1877 3386 OROCAA 042895 DAVIDSON, ELIJAH B 1/24/1866 1008 OROCAA 040597 DUFUR, ANDREW J 5/15/1869 473 OROCAA 040597 DUFUR, ANDREW J 5/15/1869 473 OROCAA 042899 DBINGER, WILLIAM A 12/21/1863 134 OROCAA 042677 EBINGER, WM A 12/21/1863 138 OROCAA 042680 FISHER, SOLOMON W 5/15/1869 487 OROCAA 042656 FISHER, SOLOMON W 5/2/1870 715 OROCAA 042960 FLEMING, JESSE 1/24/1866	CASON, DELILIA	11/10/1874	4308	OROCAA 043026		
CLARK, CHARLES 12/1/1871 978 OROCAA 040726 CLARY, J V 10/15/1862 48004 OROCAA 042673 CULLY, REBECCA J 1/18/1866 997 OROCAA 042723 CULLY, THOMAS 4/6/1866 86432 OROCAA 042850 CULLY, THOMAS 1/18/1866 997 OROCAA 042723 CUPPY, ANDREW 1/5/1869 24890 OROCAA 042723 CUPPY, ANDREW 1/5/1869 24890 OROCAA 042895 DANVERS, WILLIAM 6/14/1877 3386 OROCAA 042895 DAVIDSON, ELIJAH B 1/24/1866 1008 OROCAA 040597 DAVIDSON, SALOMA 1/24/1866 1008 OROCAA 040597 DUFUR, ANDREW J 5/15/1869 473 OROCAA 042899 EBINGER, WILLIAM A 12/21/1863 134 OROCAA 042677 EBINGER, WM A 12/21/1863 138 OROCAA 042680 FISHER, SOLOMON W 5/15/1869 487 OROCAA 042903 FISHER, SOLOMON W 5/2/1870 715 OROCAA 042960 FLEMING, JESSE 1/24/1866	CASON, HILLERY	11/10/1874	4308	OROCAA 043026		
CLARY, J V 10/15/1862 48004 OROCAA 042673 CULLY, REBECCA J 1/18/1866 997 OROCAA 042723 CULLY, THOMAS 4/6/1866 86432 OROCAA 042850 CULLY, THOMAS 1/18/1866 997 OROCAA 042850 CUPPY, ANDREW 1/5/1869 24890 OROCAA 042723 CUPPY, ANDREW 1/5/1869 24890 OROCAA 042895 DAVIDSON, ELIJAH B 1/24/1866 1008 OROCAA 040597 DAVIDSON, SALOMA 1/24/1866 1008 OROCAA 040597 DUFUR, ANDREW J 5/15/1869 473 OROCAA 042899 EBINGER, WILLIAM A 12/21/1863 134 OROCAA 042677 EBINGER, WM A 12/21/1863 138 OROCAA 042680 FISHER, SOLOMON W 5/15/1869 487 OROCAA 042856 FISHER, SOLOMON W 5/2/1870 715 OROCAA 042903 FISHER, SOLOMON W 5/2/1870 715 OROCAA 042778 FS 12/31/1936 OROCAA 042778 FS 12/31/1873 3916 OROCAA 042654<	CHISHOLM, JOHN	7/1/1861	55	OROCAA 042671		
CULLY, REBECCA J 1/18/1866 997 OROCAA 042723 CULLY, THOMAS 4/6/1866 86432 OROCAA 042850 CULLY, THOMAS 1/18/1866 997 OROCAA 042723 CUPPY, ANDREW 1/5/1869 24890 OROCAA 042895 DANVERS, WILLIAM 6/14/1877 3386 OROCAA 043035 DAVIDSON, ELIJAH B 1/24/1866 1008 OROCAA 040597 DUFUR, ANDREW J 5/15/1869 473 OROCAA 042899 EBINGER, WILLIAM A 12/21/1863 134 OROCAA 042677 EBINGER, WM A 12/21/1863 138 OROCAA 042680 FINSTAMAKER, JOHN 6/1/1866 185 OROCAA 042856 FISHER, SOLOMON W 5/15/1869 487 OROCAA 042903 FISHER, SOLOMON W 5/2/1870 715 OROCAA 042903 FISHER, SOLOMON W 5/2/1870 715 OROCAA 042978 FS 12/31/1936 OROCAA 042978 GILHAM, MARECY 10/15/1873 3916 OROCAA 042099 GRAY, FRANKLIN B 12/1/1871 1017	CLARK, CHARLES	12/1/1871	978	OROCAA 040726		
CULLY, THOMAS 4/6/1866 86432 OROCAA 042850 CULLY, THOMAS 1/18/1866 997 OROCAA 042723 CUPPY, ANDREW 1/5/1869 24890 OROCAA 042895 DANVERS, WILLIAM 6/14/1877 3386 OROCAA 042895 DAVIDSON, ELIJAH B 1/24/1866 1008 OROCAA 040597 DAVIDSON, SALOMA 1/24/1866 1008 OROCAA 040597 DUFUR, ANDREW J 5/15/1869 473 OROCAA 042899 EBINGER, WILLIAM A 12/21/1863 134 OROCAA 042677 EBINGER, WM A 12/21/1863 138 OROCAA 042677 EBINGER, WM A 6/1/1866 185 OROCAA 042680 FISHER, SOLOMON W 5/15/1869 487 OROCAA 042856 FISHER, SOLOMON W 5/2/1870 715 OROCAA 042903 FISHER, SOLOMON W 5/2/1870 715 OROCAA 042778 FS 1/24/1866 1004 OROCAA 042778 FS 12/31/1936 OROCAA 042654 GILHAM, NEWTON D 10/15/1873 3916 OROCAA 0429	CLARY, J V	10/15/1862	48004	OROCAA 042673		
CULLY, THOMAS 1/18/1866 997 OROCAA 042723 CUPPY, ANDREW 1/5/1869 24890 OROCAA 042895 DANVERS, WILLIAM 6/14/1877 3386 OROCAA 043035 DAVIDSON, ELIJAH B 1/24/1866 1008 OROCAA 040597 DAVIDSON, SALOMA 1/24/1866 1008 OROCAA 040597 DUFUR, ANDREW J 5/15/1869 473 OROCAA 042899 EBINGER, WILLIAM A 12/21/1863 134 OROCAA 042680 FINSTAMAKER, JOHN 6/1/1866 185 OROCAA 042856 FISHER, SOLOMON W 5/15/1869 487 OROCAA 042903 FISHER, SOLOMON W 5/2/1870 715 OROCAA 042906 FLEMING, JESSE 1/24/1866 1004 OROCAA 042778 FS 12/31/1936 OROCAA 042654 GILHAM, MARECY 10/15/1873 3916 OROCAA 043009 GRAY, FRANKLIN B 12/1/1871 1017 OROCAA 042989 GRAY, GEORGE B 3/19/1866 1420 OROCAA 042928 HAMILTON, EDWARD 7/1/1869 25102	CULLY, REBECCA J	1/18/1866	997	OROCAA 042723		
CUPPY, ANDREW 1/5/1869 24890 OROCAA 042895 DANVERS, WILLIAM 6/14/1877 3386 OROCAA 043035 DAVIDSON, ELIJAH B 1/24/1866 1008 OROCAA 040597 DAVIDSON, SALOMA 1/24/1866 1008 OROCAA 040597 DUFUR, ANDREW J 5/15/1869 473 OROCAA 042899 EBINGER, WILLIAM A 12/21/1863 134 OROCAA 042677 EBINGER, WM A 12/21/1863 138 OROCAA 042680 FINSTAMAKER, JOHN 6/1/1866 185 OROCAA 042856 FISHER, SOLOMON W 5/15/1869 487 OROCAA 042903 FISHER, SOLOMON W 5/2/1870 715 OROCAA 042906 FLEMING, JESSE 1/24/1866 1004 OROCAA 042778 FS 12/31/1936 OROCAA 042099 GILHAM, MARECY 10/15/1873 3916 OROCAA 043009 GRAY, FRANKLIN B 12/1/1871 1017 OROCAA 042989 GRAY, GEORGE B 3/19/1866 1420 OROCAA 042988 HALL, WILLIAM 1/24/1866 1007	CULLY, THOMAS	4/6/1866	86432	OROCAA 042850		
DANVERS, WILLIAM 6/14/1877 3386 OROCAA 043035 DAVIDSON, ELIJAH B 1/24/1866 1008 OROCAA 040597 DAVIDSON, SALOMA 1/24/1866 1008 OROCAA 040597 DUFUR, ANDREW J 5/15/1869 473 OROCAA 042899 EBINGER, WILLIAM A 12/21/1863 134 OROCAA 042677 EBINGER, WM A 12/21/1863 138 OROCAA 042680 FINSTAMAKER, JOHN 6/1/1866 185 OROCAA 042856 FISHER, SOLOMON W 5/15/1869 487 OROCAA 042903 FISHER, SOLOMON W 5/2/1870 715 OROCAA 042960 FLEMING, JESSE 1/24/1866 1004 OROCAA 042778 FS 12/31/1936 OROCAA 042778 GR 10/15/1873 3916 OROCAA 042654 GILHAM, NEWTON D 10/15/1873 3916 OROCAA 043009 GRAY, FRANKLIN B 12/1/1871 1017 OROCAA 042989 GRAY, GEORGE B 3/19/1866 1420 OROCAA 042989 HALL, WILLIAM 1/24/1866 1007 OR	CULLY, THOMAS	1/18/1866	997	OROCAA 042723		
DAVIDSON, ELIJAH B 1/24/1866 1008 OROCAA 040597 DAVIDSON, SALOMA 1/24/1866 1008 OROCAA 040597 DUFUR, ANDREW J 5/15/1869 473 OROCAA 042899 EBINGER, WILLIAM A 12/21/1863 134 OROCAA 042677 EBINGER, WM A 12/21/1863 138 OROCAA 042680 FINSTAMAKER, JOHN 6/1/1866 185 OROCAA 042856 FISHER, SOLOMON W 5/15/1869 487 OROCAA 042903 FISHER, SOLOMON W 5/2/1870 715 OROCAA 042960 FLEMING, JESSE 1/24/1866 1004 OROCAA 042778 FS 12/31/1936 OROCAA 042654 GILHAM, MARECY 10/15/1873 3916 OROCAA 043009 GRAY, FRANKLIN B 12/1/1871 1017 OROCAA 042989 GRAY, GEORGE B 3/19/1866 1420 OROCAA 042828 HALL, WILLIAM 1/24/1866 1007 OROCAA 042928 HAMILTON, EDWARD 7/1/1869 25102 OROCAA 042774 HAMILTON, GEORGE 1/24/1866 1003	CUPPY, ANDREW	1/5/1869	24890	OROCAA 042895		
DAVIDSON, SALOMA 1/24/1866 1008 OROCAA 040597 DUFUR, ANDREW J 5/15/1869 473 OROCAA 042899 EBINGER, WILLIAM A 12/21/1863 134 OROCAA 042677 EBINGER, WM A 12/21/1863 138 OROCAA 042680 FINSTAMAKER, JOHN 6/1/1866 185 OROCAA 042856 FISHER, SOLOMON W 5/15/1869 487 OROCAA 042903 FISHER, SOLOMON W 5/2/1870 715 OROCAA 042906 FLEMING, JESSE 1/24/1866 1004 OROCAA 042778 FS 12/31/1936 OROCAA 042654 GILHAM, MARECY 10/15/1873 3916 OROCAA 043009 GRAY, FRANKLIN B 12/1/1871 1017 OROCAA 042989 GRAY, GEORGE B 3/19/1866 1420 OROCAA 042828 HALL, WILLIAM 1/24/1866 1007 OROCAA 042928 HAMILTON, EDWARD 7/1/1869 25102 OROCAA 042928 HAMILTON, GEORGE 1/24/1866 1003 OROCAA 042774 HAMILTON, GEORGE 1/24/1866 1003	DANVERS, WILLIAM	6/14/1877	3386	OROCAA 043035		
DUFUR, ANDREW J 5/15/1869 473 OROCAA 042899 EBINGER, WILLIAM A 12/21/1863 134 OROCAA 042677 EBINGER, WM A 12/21/1863 138 OROCAA 042680 FINSTAMAKER, JOHN 6/1/1866 185 OROCAA 042856 FISHER, SOLOMON W 5/15/1869 487 OROCAA 042903 FISHER, SOLOMON W 5/2/1870 715 OROCAA 042960 FLEMING, JESSE 1/24/1866 1004 OROCAA 042778 FS 12/31/1936 OROCAA 042654 GILHAM, MARECY 10/15/1873 3916 OROCAA 043009 GRAY, FRANKLIN B 12/1/1871 1017 OROCAA 042989 GRAY, GEORGE B 3/19/1866 1420 OROCAA 042828 HALL, WILLIAM 1/24/1866 1007 OROCAA 040594 HAMILTON, EDWARD 7/1/1869 25102 OROCAA 042928 HAMILTON, GEORGE 1/24/1866 1003 OROCAA 042774 HAMILTON, GEORGE 1/24/1866 1003 OROCAA 042774 HAY, CLARK 5/5/1873 3117	DAVIDSON, ELIJAH B	1/24/1866	1008	OROCAA 040597		
EBINGER, WILLIAM A 12/21/1863 134 OROCAA 042677 EBINGER, WM A 12/21/1863 138 OROCAA 042680 FINSTAMAKER, JOHN 6/1/1866 185 OROCAA 042856 FISHER, SOLOMON W 5/15/1869 487 OROCAA 042903 FISHER, SOLOMON W 5/2/1870 715 OROCAA 042960 FLEMING, JESSE 1/24/1866 1004 OROCAA 042778 FS 12/31/1936 OROCAA 042654 GILHAM, MARECY 10/15/1873 3916 OROCAA 043009 GILHAM, NEWTON D 10/15/1873 3916 OROCAA 043009 GRAY, FRANKLIN B 12/1/1871 1017 OROCAA 042989 GRAY, GEORGE B 3/19/1866 1420 OROCAA 042828 HALL, WILLIAM 1/24/1866 1007 OROCAA 040594 HAMILTON, EDWARD 7/1/1869 25102 OROCAA 042928 HAMILTON, GEORGE 1/24/1866 1003 OROCAA 042774 HAMILTON, GEORGE 1/24/1866 1003 OROCAA 042974 HAY, CLARK 5/5/1873 3117 OROCAA 042996	DAVIDSON, SALOMA	1/24/1866	1008	OROCAA 040597		
EBINGER, WM A 12/21/1863 138 OROCAA 042680 FINSTAMAKER, JOHN 6/1/1866 185 OROCAA 042856 FISHER, SOLOMON W 5/15/1869 487 OROCAA 042903 FISHER, SOLOMON W 5/2/1870 715 OROCAA 042960 FLEMING, JESSE 1/24/1866 1004 OROCAA 042778 FS 12/31/1936 OROCAA 042654 GILHAM, MARECY 10/15/1873 3916 OROCAA 043009 GILHAM, NEWTON D 10/15/1873 3916 OROCAA 043009 GRAY, FRANKLIN B 12/1/1871 1017 OROCAA 042989 GRAY, GEORGE B 3/19/1866 1420 OROCAA 042828 HALL, WILLIAM 1/24/1866 1007 OROCAA 040594 HAMILTON, EDWARD 7/1/1869 25102 OROCAA 042928 HAMILTON, GEORGE 1/24/1866 1003 OROCAA 042774 HAMILTON, GEORGE 1/24/1866 1003 OROCAA 042774 HAY, CLARK 5/5/1873 3117 OROCAA 042996	DUFUR, ANDREW J	5/15/1869	473	OROCAA 042899		
FINSTAMAKER, JOHN 6/1/1866 185 OROCAA 042856 FISHER, SOLOMON W 5/15/1869 487 OROCAA 042903 FISHER, SOLOMON W 5/2/1870 715 OROCAA 042960 FLEMING, JESSE 1/24/1866 1004 OROCAA 042778 FS 12/31/1936 OROCAA 042654 GILHAM, MARECY 10/15/1873 3916 OROCAA 043009 GILHAM, NEWTON D 10/15/1873 3916 OROCAA 043009 GRAY, FRANKLIN B 12/1/1871 1017 OROCAA 042989 GRAY, GEORGE B 3/19/1866 1420 OROCAA 042828 HALL, WILLIAM 1/24/1866 1007 OROCAA 040594 HAMILTON, EDWARD 7/1/1869 25102 OROCAA 042928 HAMILTON, ELIZABETH 1/24/1866 1003 OROCAA 042774 HAMILTON, GEORGE 1/24/1866 1003 OROCAA 042774 HAY, CLARK 5/5/1873 3117 OROCAA 042996	EBINGER, WILLIAM A	12/21/1863	134	OROCAA 042677		
FISHER, SOLOMON W 5/15/1869 487 OROCAA 042903 FISHER, SOLOMON W 5/2/1870 715 OROCAA 042960 FLEMING, JESSE 1/24/1866 1004 OROCAA 042778 FS 12/31/1936 ORORAA 042654 GILHAM, MARECY 10/15/1873 3916 OROCAA 043009 GILHAM, NEWTON D 10/15/1873 3916 OROCAA 043009 GRAY, FRANKLIN B 12/1/1871 1017 OROCAA 042989 GRAY, GEORGE B 3/19/1866 1420 OROCAA 042828 HALL, WILLIAM 1/24/1866 1007 OROCAA 040594 HAMILTON, EDWARD 7/1/1869 25102 OROCAA 042928 HAMILTON, GEORGE 1/24/1866 1003 OROCAA 042774 HAMILTON, GEORGE 1/24/1866 1003 OROCAA 042774 HAY, CLARK 5/5/1873 3117 OROCAA 042996	EBINGER, WM A	12/21/1863	138	OROCAA 042680		
FISHER, SOLOMON W 5/2/1870 715 OROCAA 042960 FLEMING, JESSE 1/24/1866 1004 OROCAA 042778 FS 12/31/1936 ORORAA 042654 GILHAM, MARECY 10/15/1873 3916 OROCAA 043009 GILHAM, NEWTON D 10/15/1873 3916 OROCAA 043009 GRAY, FRANKLIN B 12/1/1871 1017 OROCAA 042989 GRAY, GEORGE B 3/19/1866 1420 OROCAA 042828 HALL, WILLIAM 1/24/1866 1007 OROCAA 040594 HAMILTON, EDWARD 7/1/1869 25102 OROCAA 042928 HAMILTON, ELIZABETH 1/24/1866 1003 OROCAA 042774 HAMILTON, GEORGE 1/24/1866 1003 OROCAA 042774 HAY, CLARK 5/5/1873 3117 OROCAA 042996	FINSTAMAKER, JOHN	6/1/1866	185	OROCAA 042856		
FLEMING, JESSE 1/24/1866 1004 OROCAA 042778 FS 12/31/1936 ORORAA 042654 GILHAM, MARECY 10/15/1873 3916 OROCAA 043009 GILHAM, NEWTON D 10/15/1873 3916 OROCAA 043009 GRAY, FRANKLIN B 12/1/1871 1017 OROCAA 042989 GRAY, GEORGE B 3/19/1866 1420 OROCAA 042828 HALL, WILLIAM 1/24/1866 1007 OROCAA 040594 HAMILTON, EDWARD 7/1/1869 25102 OROCAA 042928 HAMILTON, ELIZABETH 1/24/1866 1003 OROCAA 042774 HAMILTON, GEORGE 1/24/1866 1003 OROCAA 042774 HAY, CLARK 5/5/1873 3117 OROCAA 042996	FISHER, SOLOMON W	5/15/1869	487	OROCAA 042903		
FS 12/31/1936 ORORAA 042654 GILHAM, MARECY 10/15/1873 3916 OROCAA 043009 GILHAM, NEWTON D 10/15/1873 3916 OROCAA 043009 GRAY, FRANKLIN B 12/1/1871 1017 OROCAA 042989 GRAY, GEORGE B 3/19/1866 1420 OROCAA 042828 HALL, WILLIAM 1/24/1866 1007 OROCAA 040594 HAMILTON, EDWARD 7/1/1869 25102 OROCAA 042928 HAMILTON, ELIZABETH 1/24/1866 1003 OROCAA 042774 HAMILTON, GEORGE 1/24/1866 1003 OROCAA 042774 HAY, CLARK 5/5/1873 3117 OROCAA 042996	FISHER, SOLOMON W	5/2/1870	715	OROCAA 042960		
GILHAM, MARECY 10/15/1873 3916 OROCAA 043009 GILHAM, NEWTON D 10/15/1873 3916 OROCAA 043009 GRAY, FRANKLIN B 12/1/1871 1017 OROCAA 042989 GRAY, GEORGE B 3/19/1866 1420 OROCAA 042828 HALL, WILLIAM 1/24/1866 1007 OROCAA 040594 HAMILTON, EDWARD 7/1/1869 25102 OROCAA 042928 HAMILTON, ELIZABETH 1/24/1866 1003 OROCAA 042774 HAMILTON, GEORGE 1/24/1866 1003 OROCAA 042774 HAY, CLARK 5/5/1873 3117 OROCAA 042996	FLEMING, JESSE	1/24/1866	1004	OROCAA 042778		
GILHAM, NEWTON D 10/15/1873 3916 OROCAA 043009 GRAY, FRANKLIN B 12/1/1871 1017 OROCAA 042989 GRAY, GEORGE B 3/19/1866 1420 OROCAA 042828 HALL, WILLIAM 1/24/1866 1007 OROCAA 040594 HAMILTON, EDWARD 7/1/1869 25102 OROCAA 042928 HAMILTON, ELIZABETH 1/24/1866 1003 OROCAA 042774 HAMILTON, GEORGE 1/24/1866 1003 OROCAA 042774 HAY, CLARK 5/5/1873 3117 OROCAA 042996	FS	12/31/1936		ORORAA 042654		
GRAY, FRANKLIN B 12/1/1871 1017 OROCAA 042989 GRAY, GEORGE B 3/19/1866 1420 OROCAA 042828 HALL, WILLIAM 1/24/1866 1007 OROCAA 040594 HAMILTON, EDWARD 7/1/1869 25102 OROCAA 042928 HAMILTON, ELIZABETH 1/24/1866 1003 OROCAA 042774 HAMILTON, GEORGE 1/24/1866 1003 OROCAA 042774 HAY, CLARK 5/5/1873 3117 OROCAA 042996	GILHAM, MARECY	10/15/1873	3916	OROCAA 043009		
GRAY, GEORGE B 3/19/1866 1420 OROCAA 042828 HALL, WILLIAM 1/24/1866 1007 OROCAA 040594 HAMILTON, EDWARD 7/1/1869 25102 OROCAA 042928 HAMILTON, ELIZABETH 1/24/1866 1003 OROCAA 042774 HAMILTON, GEORGE 1/24/1866 1003 OROCAA 042774 HAY, CLARK 5/5/1873 3117 OROCAA 042996	GILHAM, NEWTON D	10/15/1873	3916	OROCAA 043009		
HALL, WILLIAM1/24/18661007OROCAA 040594HAMILTON, EDWARD7/1/186925102OROCAA 042928HAMILTON, ELIZABETH1/24/18661003OROCAA 042774HAMILTON, GEORGE1/24/18661003OROCAA 042774HAY, CLARK5/5/18733117OROCAA 042996	GRAY, FRANKLIN B	12/1/1871	1017	OROCAA 042989		
HAMILTON, EDWARD 7/1/1869 25102 OROCAA 042928 HAMILTON, ELIZABETH 1/24/1866 1003 OROCAA 042774 HAMILTON, GEORGE 1/24/1866 1003 OROCAA 042774 HAY, CLARK 5/5/1873 3117 OROCAA 042996	GRAY, GEORGE B	3/19/1866	1420	OROCAA 042828		
HAMILTON, ELIZABETH 1/24/1866 1003 OROCAA 042774 HAMILTON, GEORGE 1/24/1866 1003 OROCAA 042774 HAY, CLARK 5/5/1873 3117 OROCAA 042996	HALL, WILLIAM	1/24/1866	1007	OROCAA 040594		
HAMILTON, GEORGE 1/24/1866 1003 OROCAA 042774 HAY, CLARK 5/5/1873 3117 OROCAA 042996	HAMILTON, EDWARD	7/1/1869	25102	OROCAA 042928		
HAY, CLARK 5/5/1873 3117 OROCAA 042996	HAMILTON, ELIZABETH	1/24/1866	1003	OROCAA 042774		
, -	HAMILTON, GEORGE	1/24/1866	1003	OROCAA 042774		
HAYDEN, GAY 12/21/1863 119 OROCAA 042674	HAY, CLARK	5/5/1873	3117	OROCAA 042996		
	HAYDEN, GAY	12/21/1863	119	OROCAA 042674		

Township 1N2E

Township 1N2E				
Patentee Name	Issue Date	Doc. Nr.	Accession/Serial Nr.	
HILL, ISAAC	10/1/1869	7	OROCAA 040705	
HILL, LORENZO D	2/10/1874	1320	OROCAA 043022	
HOLTGRIERE, HENRY	3/8/1866	1390	OROCAA 042823	
KERNS, LOIS B	7/21/1873	3550	OROCAA 043001	
KERNS, WILLIAM	7/21/1873	3550	OROCAA 043001	
LADUM, E H	11/30/1977	11301977	OROR 017366FD	
LEBO, JACOB	9/9/1871	103174	OROCAA 042982	
LONG, GEORGE M	1/18/1866	998	OROCAA 042725	
LUTHER, ALBERT	10/19/1859	531	OROCAA 042667	
MANNING, FRANCIS M	7/15/1878	1490	OROCAA 043039	
MCKAY, SAMUEL	1/5/1869	24890	OROCAA 042895	
MILLARD, ELIZABETH	1/18/1859	138	ORORAA 040524	
MILLARD, GIDEON	1/18/1859	138	ORORAA 040524	
MONAGHAN, TERENCE	11/25/1873	345	OROCAA 043018	
MUELLER, JOHN	6/20/1870	81235	OROCAA 042965	
OREGON STATE	12/21/1871	1	OROCAA 001100	
OREGON STATE	2/14/1859	2141859	ORORAA 000050	
OREGON STATE	8/25/1890	SG3	OROCAA 000077	
OREGON STATE	10/10/1891	SG5	OROCAA 043059	
POWELL, DAVID	1/24/1866	1001	OROCAA 042738	
POWELL, DAVID	1/20/1871	107174	OROCAA 042972	
POWELL, DAVID	1/10/1865	179	OROCAA 042715	
POWELL, JACKSON	12/10/1864	69773	OROCAA 042709	
POWELL, JOHN	1/18/1866	1000	OROCAA 042737	
POWELL, JOHN	4/15/1864	131	OROCAA 042737	
PROTZMAN, LOUIS F	4/15/1864	144 1/2	OROCAA 042693	
PULLEN, ANDREW	7/24/1873	3715	OROCAA 042095	
PULLEN, MARTHA JANE	7/24/1873	3715	OROCAA 043005 OROCAA 043005	
QUIMBY, EBENEZER L	1/18/1866	999	OROCAA 043003	
QUIMBY, EBENEZEK E QUIMBY, ELMIRA M	1/18/1866	999	OROCAA 042731 OROCAA 042731	
QUINN, JOHN	1/24/1866	1005	OROCAA 042731 OROCAA 040591	
READ, LEWIS	1/18/1859	238	OROCAA 040591	
RENNISON, ISAAC	6/24/1882	2531	OROCAA 042002 OROCAA 040745	
•	6/24/1882	2531	OROCAA 040745 OROCAA 040745	
RENNISON, MARY				
ROFS, SHERRY	10/15/1862	48004	OROCAA 042673	
SCHRAMM, CHARLES G	10/4/1875	4584	OROCAA 043029	
SCHRAMM, MALINDA A	10/4/1875	4584	OROCAA 043029	
SHIELS, THOMAS	8/5/1869	600	OROCAA 042939	
SMITH, GEORGE W	5/10/1864	100691	OROCAA 042697	
SMITH, GEORGE W	5/10/1864	101189	OROCAA 042704	
SPARROW, SOLOMON	5/10/1864	100906	OROCAA 042701	
STEVENSON, CHARLES	1/24/1866	1006	OROCAA 042795	
STOWELL, HAMILTON	4/15/1864	125	OROCAA 042683	
STOWELL, HAMILTON	12/10/1864	69773	OROCAA 042709	
STREET, ISAAC F	9/9/1871	103174	OROCAA 042982	
STREET, ISAAC F	6/1/1866	279	OROCAA 042858	
STREET, ISAAC F	6/1/1866	319	OROCAA 042869	
STREIBIG, MARY	5/10/1864	100906	OROCAA 042701	
SWIFT, HENRY	1/18/1876	3363	OROCAA 043032	
SWIFT, JANE	1/18/1876	3363	OROCAA 043032	
SWITZLER, JEHN	10/19/1866	2305	OROCAA 042873	
THAYER, FRANCE C	5/10/1864	101189	OROCAA 042704	
THAYER, SOLOMON	5/10/1864	101189	OROCAA 042704	

Township 1N2E

Patentee Name	Issue Date	Doc. Nr.	Accession/Serial Nr.
TOOHILL, JOHN	4/6/1866	86432	OROCAA 042850
USA	11/30/1977	11301977	OROR 017366FD
VICKERS, LEONARD B	9/30/1865	560	OROCAA 042718
WEBBER, HENRY	12/10/1864	80623	OROCAA 042712
WELCH, JOEL	9/2/1872	77408	OROCAA 042991
WETHERBY, GEORGE	9/13/1909	0830	78695
WHITAKER, ANTHONY	2/4/1867	2871	OROCAA 042877
WHITAKER, ISABELLA	2/4/1867	2871	OROCAA 042877
WICK, HENRY	6/20/1870	81235	OROCAA 042965
WILKS, ELIZABETH	1/24/1866	1002	OROCAA 042763
WILKS, WILLIAM G	1/24/1866	1002	OROCAA 042763
WILLIAMS, JOHN A	3/22/1866	1586	OROCAA 042845
WILLIAMS, NANCY	3/22/1866	1586	OROCAA 042845
WILSON, ANDREW	2/10/1871	108	OROCAA 042978

Township T1S2E

Patentee Name	Issue Date		Accession/Serial Nr.
ABRAHAM, JAMES	6/13/1873	3417	OROCAA 043187
ABRAHAM, JANE	6/13/1873	3417	OROCAA 043187
BATTIN, THOMAS	12/1/1871	788	OROCAA 043141
BLUM, LOUIS C	6/25/1872	1086	OROCAA 043157
BUCKLEY, JOHN C	2/10/1883	1528	OROCAA 043644
BURRELL, N S	9/10/1861	85875	OROCAA 043073
CAMPBELL, HIRAM T	12/1/1871	893	OROCAA 043142
CAMPBELL, WILLIAM J	1/21/1890	2151	OROCAA 043651
CASON, WILLIAM A	1/18/1866	970	OROCAA 043083
CLARK, JOHN C	12/1/1871	975	OROCAA 043144
CORWIN, WILLIAM	3/22/1866	1505	OROCAA 041708
CRESWELL, AVIS MARIA	3/22/1866	1517	OROCAA 043099
CRESWELL, EBENEZER HEIRS OF	3/22/1866	1517	OROCAA 043099
CUNNINGHAM, JOHN	10/15/1862	82592	OROCAA 043082
DAVIDSON, JOHN E	1/10/1870	34557	OROCAA 043106
DEAN, CHARLES S	9/10/1861	85875	OROCAA 043073
DOLSON, CHARLES	4/15/1874	46070	OROCAA 043216
DOLSON, CHARLES	3/20/1875	46070	OROCAA 043216 01
ELLIOTT, ADELIA M	10/15/1873	3954	OROCAA 043204
ELLIOTT, FRANCIS N	10/15/1873	3954	OROCAA 043204
FISK, LEONARD	10/15/1873	4090	OROCAA 043210
FITCH, THOMAS	3/22/1866	1506	OROCAA 043098
FREEMAN, GEORGE H	4/10/1882	1653	OROCAA 043638
FREEMAN, GEORGE H	5/10/1884	1890	OROCAA 043645
FULLER, MARTHA J	7/24/1873	3737	OROCAA 043200
FURY, HUGH	2/1/1875	510	OROCAA 043224
GATES, ALONZO	6/14/1877	4769	OROCAA 043628
GATES, CYNTHIA	7/24/1873	3705	OROCAA 043197
GATES, HAVY M	6/14/1877	4769	OROCAA 043628
GATES, JOHN	12/1/1871	771	OROCAA 043138
GATES, THOMAS W	7/24/1873	3705	OROCAA 043197
GERVAIS, B J	4/20/1882	1416	OROCAA 043639
GRANDON, ISABELL	3/18/1881	4983	OROCAA 043633

Township T1S2E

Township T1S2E					
Patentee Name	Issue Date	Doc. Nr.			
GRANDON, ISRAEL	3/18/1881	4983	OROCAA 043633		
GRAY, ROBERT	5/5/1873	3294	OROCAA 043180		
GRAY, SARAH ANN	5/5/1873	3294	OROCAA 043180		
GRUBER, JOHN	11/10/1877	126	OROCAA 043629		
HARPER, D	4/15/1874	46070	OROCAA 043216		
HARPER, D	3/20/1875	46070	OROCAA 043216 01		
HARPER, DAVID	3/20/1875	46070	OROCAA 043216 01		
HARPER, DAVID	4/15/1874	46070	OROCAA 043216		
HARRISON, JOHN	8/3/1882	1708	OROCAA 043642		
HOLGATE, AMOS	8/3/1882	1058	OROCAA 043640		
HOWARD, JOHN	11/6/1893	3724	OROCAA 043656		
JOHNSON, ELIZABETH	10/19/1859	522	OROCAA 043070		
JOHNSON, EZRA	11/10/1874	4323	OROCAA 043222		
JOHNSON, JACOB	8/15/1876	4624	OROCAA 043254		
JOHNSON, WILLIAM	10/19/1859	522	OROCAA 043070		
JOT, GEORGE D	5/26/1873	325	OROCAA 043183		
KELLEY, HAMPTON	3/8/1866	1374	OROCAA 043091		
KELLEY, MICHAEL	4/25/1872	1132	OROCAA 043151		
KELLY, ARCHON	3/19/1866	1423	OROCAA 041700		
KELLY, CLINTON	3/19/1866	1424	OROCAA 041704		
KELLY, MARIAH	3/19/1866	1424	OROCAA 041704		
KELLY, PLYMPTON	7/24/1873	3739	OROCAA 041704		
KERN, MARY ANN HEIRS OF	4/28/1875	4475	OROCAA 043229		
KERN, WILLIAM	4/28/1875	4475	OROCAA 043229		
KERNS, SAMUEL F	7/1/1861	10	OROCAA 043229 OROCAA 043071		
	1/10/1870	34557	OROCAA 043071 OROCAA 043106		
LASKEY, THOMAS C			OROCAA 043106 OROCAA 043653		
LENT, FREMONT L	12/1/1891	2597			
LENT, MARTHA A	9/4/1876	4663	OROCAA 043255		
LENT, OLIVER P	9/4/1876	4663	OROCAA 043255		
LONG, EDWARD	2/20/1866	1275	OROCAA 041694		
LONG, MARTHA S	2/20/1866	1275	OROCAA 041694		
MANLEY, THOMAS	10/15/1862	82592	OROCAA 043082		
MARQUAM, EMMA	6/25/1878	4471	OROCAA 043631		
MARQUAM, P A	6/25/1878	4471	OROCAA 043631		
MCLEAN, HUGH A	6/20/1870	716	OROCAA 043112		
MCMAHAN, MARTHA J	7/24/1873	3737	OROCAA 043200		
MCMAHAN, SAMUEL W HEIRS OF	7/24/1873	3737	OROCAA 043200		
MILLER, HENRY	10/15/1873	4155	OROCAA 043211		
MILLER, MARY ANN	10/15/1873	4155	OROCAA 043211		
NELSON, ELIZABETH R	10/15/1873	3982	OROCAA 043206		
NELSON, LEVI W	3/18/1881	4977	OROCAA 043632		
NELSON, NANCY J	3/18/1881	4977	OROCAA 043632		
NELSON, SAMUEL	10/15/1873	3982	OROCAA 043206		
NIMMON, EMANUEL	5/5/1873	3112	OROCAA 043160		
NIMMON, JUDITH	5/5/1873	3112	OROCAA 043160		
OGDEN, HARRIET E	2/26/1887	1679	OROCAA 043648		
OREGON AND CALIFORNIA RR CO	5/9/1871	1	OROCAA 000290		
OREGON AND CALIFORNIA RR CO	6/18/1877	5	ORORAA 001108		
OREGON STATE	2/2/1872	1	OROCAA 000095		
OREGON STATE	2/9/1872	2	OROCAA 000089		
OREGON STATE	2/14/1859	2141859	ORORAA 000050		
OREGON STATE	6/28/1876	4	ORORAA 038120		
PRETTYMAN, DAVID D	6/13/1881	5084	OROCAA 043636		
THE PROPERTY OF THE PROPERTY O	0, 10, 1001	3004	31.007.01.040000		

Township T1S2E

Patentee Name	Issue Date	Doc. Nr.	Accession/Serial Nr.
PRETTYMAN, ELIZABETH	3/22/1866	1536	OROCAA 041709
PRETTYMAN, PERRY	3/22/1866	1536	OROCAA 041709
REAM, WESLEY P	2/10/1883	1527	OROCAA 043643
RICHEY, JAMES	2/20/1877	543	OROCAA 043256
RODGERS, TERRENCE	11/17/1884	1624	OROCAA 043646
SALES, WILLIAM E	11/25/1873	366	OROCAA 043220
STARR, BENJAMIN F	7/21/1873	3563	OROCAA 043191
STARR, CATHERINE B	7/21/1873	3563	OROCAA 043191
TITUS, MARTIN HEIRS OF	10/4/1875	4558	OROCAA 043231
VANVLACK, EGBERT B	12/19/1885	1913	OROCAA 043647
WARNOCK, WILLIAM	8/3/1882	1059	OROCAA 043641
WATSON, JAMES P	1/11/1892	3212	OROCAA 043654
WILLIAMS, HESTER	7/21/1873	3589	OROCAA 043193
WILLIAMS, ISAAC	7/21/1873	3589	OROCAA 043193
WILLIS, JACOB O T	4/1/1875	529	OROCAA 043227
WILLS, GEORGE	6/27/1870	1094	OROCAA 041732
WILLS, JACOB	6/27/1870	1095	OROCAA 041736
WILLS, LORANA E	6/27/1870	1095	OROCAA 041736
WILLS, SARAH	6/27/1870	1094	OROCAA 041732
WITTEN, JOSHUA E	3/8/1866	1381	OROCAA 043092
WITTEN, NANCY	3/8/1866	1381	OROCAA 043092

Appendix E: East Portland Properties in Portland Historic Resources Inventory (1984)*

Publicly owned properties shown in italics.

Name/Description	Address	Year Built	Rank	Style
Columbia Rug and Upholstery Cleaners	8235 NE Beech St.	1951		Early Modern
Residence	8304 NE Beech St.	ca. 1925	Ш	California Mission Style
Trinity School	9201 NE Fremont St.	1931	II	Castellated
Shriners' Hospital for Crippled Children ¹	8200 NE Sandy Blvd.	1924	II	Twentieth Century Georgian
Sanctuary of Our Sorrowful Mother	8840 NE Skidmore St.	1924	II	Early Modern
Residence	8659 SE Foster Rd.	1922	Ш	Bungalow
Residence	7726 SE Foster Rd.	1884	Ш	Rural Vernacular
Manufacturing, retail	8816 SE Foster Rd.	ca. 1940		
Automobile Service (?)	8901 SE Foster Rd.	1920 (?)		Brick Utilitarian
Lents Machine (transfer office, machine shop) ²	9015 SE Foster Rd.	1922		Mediterranean
Commercial, utilitarian	9129 SE Foster Rd.	ca. 1910 (?)		Wood, Post and Beam Utilitarian
Apartment house, retail	9143 SE Foster Rd.	1913	Ш	Italianate
Retail, market	9201 SE Foster Rd.	ca. 1910 (?)	Ш	Streetcar Era Commercial
Retail	9202 SE Foster Rd.	ca. 1925(?)		Streetcar Era Commercial
Retail	9213 SE Foster Rd.	ca. 1910 (?)		Streetcar Era Commercial
Grimson Garden (residence, lake) ³	16211 SE Foster Rd.	1947	II	Tract House
Residence	8604 SE Glenwood St.	1911	Ш	Bungalow
Site of first Lents school	9202 SE Harold St.		Site	
Residence ⁴	8809 SE Holgate Blvd.	1914	Ш	Bungalow
Residence	7811 SE Knight St.	1896		Rural Vernacular, Queen Anne
Church ⁵	8835 SE Woodstock Blvd.		Ш	Northwest Regional Style
Site of Lents carline waiting station	9130 SE Woodstock St.		Site	
End of the carline, Lents	10200 SE Woodstock St.		Site	
Lents Junction Substation	10227 SE Woodstock Blvd.	1906	III	Brick Utilitarian
Residence	10134 SE Mt Scott Blvd.	1890		Rural Vernacular
Residence	10321 SE Mt Scott Blvd.	1953(?)	Ш	Bungalow
	10306 SE Pardee St.	1939		Bungalow
Residence	7628 SE Reedway St.	1909		Bungalow
Retail, apartment house	8724 SE Yamhill St.	1915		Streetcar Era Commercial
Residence	4 SE 84 th Ave.	1912 (1910?)	II	Bungalow
Church	5903 SE 87 th Ave.	ca. 1905 (?)		
Church	6019 SE 87 th Ave.	1911	Ш	Twentieth Century Gothic
Church	5921 SE 88 th Ave.	1912	Ш	Fifties Modern
Library, retail	5827 SE 91 st Ave.	1915	П	Bungalow
Lents Park	4707 SE 92 nd Ave.	1920s	III	
Fire station ⁶	5707 SE 92 nd Ave.	1928	III	Bungalow (?)
Retail ⁷	5716 SE 92 nd Ave.	ca. 1920 (?)		Streetcar Era Commercial
Social Order of Odd Fellows	5802 SE 92 nd Ave.	1913	Ш	Streetcar Era Commercial

Name/Description	Address	Year Built	Rank	Style
Social Lents Masonic Lodge	5811 SE 92 nd Ave.	1909		Streetcar Era Commercial
Retail, apartment house, school (?)	5812 SE 92 nd Ave.	1913		Streetcar Era Commercial
Retail, restaurant	5824 SE 92 nd Ave.	1925		Streetcar Era Commercial
Retail, restaurant**	5931 SE 92 nd Ave.	1902/1905		Western False front Vernacular
Retail, tavern	5932 SE 92 nd Ave.	ca. 1915 (?)		Streetcar Era Commercial
Bank, theater, retail**	5940 SE 92 nd Ave.	1907	Ш	Streetcar Era Commercial
Theater, Union Gospel Mission, commercial	5942 SE 92 nd Ave.	1909(?)		Streetcar Era Commercial
Residence	6228 SE 92 nd Ave.	1906		Bungalow
Residence (?), church (?)	6324 SE 92 nd Ave.	1936		English Cottage
Residence	6404 SE 92 nd Ave.	1922	Ш	Bungalow
Retail ⁸	6333 SE 100 th Ave.	1913	Ш	Streetcar Era Commercial
Residence, garden, Sleepy Hollow/Leach Botanical	6704 SE 122 nd Ave.	1936	1	English Cottage
Hitching Post (stables, riding academy, arena and barn)	6729 SE 162 nd Ave.			Wood Utilitarian
Madison High School	2735 NE 82 nd Ave.	1955	11	Fifties Modern
Marshall High School	3905 SE 91 st Ave.	1960	11	Fifties Modern

^{*}Only those parts of the study area that were within Portland corporate limits before about 1980 were surveyed for the Historic Resources Inventory.

¹ Demolished 2004.

² Permit issued 5/07/01 to demolish existing building on site (old appliance repair shop).

³ Building permit for addition 05/07/04.

⁴ Lot listed as vacant in Portland Maps 0607/07. No record of permits.

⁵ Major demolition and rebuilding on site since 1984.

⁶ Major remodel and addition 2004-2006.

⁷ Store repaired after accident 2004, remodeled 2005.

⁸ In 2001 permit was issued to demolish building. Property has since be subdivided for infill residential development.

Appendix F: East Portland Annexations by Area & Period

See also Map 6 in Appendix A.

Area	Period	Area Annexed
Cully	1921-1930	Bounded by NE Prescott St. to NE 52 nd Ave, to NE Fremont St., to NE 47 th
Cully	1021 1000	Ave, back to NE Prescott St.
	1004 1070	Bounded by Columbia Slough to 52 nd Ave, to NE Columbia Blvd., to NE 52 nd
	1961-1970	Ave, to NE Killingsworth Blvd., to NE 48 th Ave., to NE Sumner St., to NE
		42 nd , back to Columbia Slough. Bounded by line north of NE Going St. to NE 55 th Ave., to NE Prescott St, to
	1971-1980	NE 52 nd Ave., back to line north of NE Going St. to NE 55. Ave., to NE Prescott St, to
	1981-1990	Remainder of neighborhood
		Bounded by Columbia Slough to NE 87 th Ave., to NE Marx Drive, to NE 82 nd
Sumner	1971-1980	Ave., back to the Columbia Slough.
	1981-1990	Remainder of neighborhood
Parkrose	1981-1990	Entire neighborhood
Argay	1981-1990	Entire neighborhood
Wilkes	1981-1990	Entire neighborhood besides small area annexed since 1991
	after 1991	A few blocks between NE Sandy Blvd. and railroad tracks from 162 nd Ave.
	ailei 1991	to city limits.
		Bounded by NE Hancock St. to city limits, to NE Glisan St., to NE 155 th Ave.
		, to NE Holladay St., to 157 th Ave, back to NE Hancock St.
Russell	1981-1990	Entire neighborhood
Parkrose Heights	1981-1990	Entire neighborhood
Woodland Park	1981-1990	Entire neighborhood
Madison South (E of 82 nd)	1901-1910	Bounded by NE Fremont St. to NE 92 nd Ave., to I-84, to NE 82 nd Ave., back to NE Fremont St.
·	1021 1020	Lots at southeast corner of NE 82 nd Ave. and NE Sandy Blvd.
	1921-1930	Bounded by NE Sacramento St. to line east of NE 95 th Pl., to NE Schuyler
	1951-1960	St., to NE 92 nd Ave. back to NE Sacramento St.
		Bounded by line north of NE Beech St. to NE 91 st Ave., to NE Fremont St, to
		NE 82 nd Ave., back to line north of NE Beech St. Includes lots along NE
		Cadet Ave.
		Bounded by NE Sandy Blvd. to NE Skidmore St., to NE Rocky Butte Dr., to
	1961-1970	NE Fremont St., to NE 91 st , to line north of NE Beech St., to NE 82 nd Ave.,
		back to NE Sandy Blvd.
		Lots adjacent to Rocky Butte Dr. between about NE Siskiyou St. and NE
	4074 4000	Russell St.
	1971-1980 1981-1990	Eastside of NE 92 nd Ave. between NE Broadway and I-84. Remainder of neighborhood
Montavilla (E of 82 nd)	1901-1910	Bounded by I-84 to 92 nd Ave., to Se Lincoln St., to 82 nd Ave. back to I-84.
Workavilla (L OI 02)		Bounded by a line south of SE Yamhill to I-205, to SE Washington St., to SE
	1941-1950	92 nd Ave. back to line south of SE Yamhill St.
	1051 1000	Bounded by a line south of SE Yamhill to I-205, to SE Lincoln St., to SE 92 nd
	1951-1960	Ave. back to line south of SE Yamhill St.
	1961-1970	Lots on south corners of SE Lincoln St. and SE 90 th St.
		Lots on SE Lincoln St. at SE 83 rd Ave.
		West side of NE 92 nd Pl. from south of NE Everett St. to NE Glisan St.
	1971-1980	West side of NE 92 nd Pl. from south of NE Everett St. to E Burnside St.
	1981-1990	Remainder of Neighborhood
Hazelwood	1951-1960	Portions of I-205 right of way
	1981-1990	Generally the neighborhood west of 122 nd Ave. and north of NE Glisan St.
	after 1991	Remainder of neighborhood
Mill Park	1981-1990	Most of neighborhood except a few scattered areas in the East
Clantain	after 1991	Remainder of neighborhood
Glenfair	1981-1990	Most of the western half of the neighborhood
Contonnial	after 1991	Remainder of neighborhood
Centennial	1981-1990	Area immediately south of SE Division St. North corners of SE Powell Blvd. and SE 174 th Ave.
	after 1991	Remainder of neighborhood
Powellhurst-Gilbert	1971-1980	Some lots along east side of SE 82 nd Ave.
r owellingist-dilbert	1911-1900	Some iors along east side of SE 62. Ave.

Area	Period	Area Annexed
		Most of area bounded by SE Division St to SE Bush St.,, to east of Se 116 th
	1981-1990	Ave., to SE Holgate Blvd., to 112 th Ave., to SE Powell Blvd., to SE 82 nd
		Ave., back to SE Division St.
	after 1991	Remainder of neighborhood
Lents/Powellhurst-Gilbert	1959-1960	Bounded by SE Francis St. to SE 103 rd Ave., to SE Boise St., to SE 102 nd
Lents/Fowellindist-Glibert	1959-1960	Ave. back to SE Francis St.
	1961-1970	Lots on northeast corner of SE 104 th Ave. and SE Long St.
	1981-1990	Most of the remaining neighborhood north of SE Holgate Blvd.
	after 1991	Remainder of neighborhood
Pleasant Valley/ Powellhurst-Gilbert	after 1991	Entire neighborhood
Centennial/Pleasant Valley	1971-1980	Entire neighborhood
Pleasant Valley	1961-1970	Majority of neighborhood, all areas within city limits not listed in later time periods
	1971-1980	Southeast corner of SE 112 th Ave. and SE Foster Rd.
		Area along Johnson Creek from west of SE 122 nd Ave. to SE 145 th Ave.
		Northeast and southeast corners of SE 152 nd Ave. and Se Barbara Welch Rd.
	1001 1000	Bounded by Johnson Creek to line east to of SE 131st/133rd Pl., to a line
	1981-1990	south of SE Flavel St., to SE 122 nd Ave., back to Johnson Creek.
		Bounded by SE Jenne Rd. to SE Platt St., to line east of SE Equestrian Dr.,
		to McKinley Rd., back to SE Jenne Rd. Also includes area around the
		intersection of SE Jenne Rd. and SE Foster Rd.
	after 1991	Area not annexed in 1971-1980 between Johnson Creek and SE Foster
	and root	Rd., and between SE 117 th Pl. and SE 145 th Ave.
		Area just southeast of SE Henderson Way and SE 157 th Ave.
Lents	1911-1920	Bounded by SE Boise St. to SE 102 nd Ave., to SE Flavel St., to SE 82 nd Ave., back to SE Boise St.
	1951-1960	Bounded by SE Boise St. to SE 103 rd Ave., to SE Holgate Blvd., to SE 102 nd Ave., back to SE Boise St.
	1961-1970	Large lot between line south of SE Rhone St. and SE Boise St., and between SE 86 th Ave. and SE 91 st Ave.
		Area not annexed earlier south of SE Bybee Blvd. and east of SE 92 nd Ave.
		Lots on north side of Woodstock Blvd. between Se 82 nd Ave. and SE 92 nd
	1971-1980	Ave.
		Bounded by line just north of intersection of SE Foster Rd. and SE
		Woodstock Blvd. to SE 112 th Ave., to SE Bybee Blvd., to SE 102 nd Ave.
		back to a line just north of intersection of SE Foster Rd. and SE Woodstock
		Blvd.
		Lots just south of SE Powell Blvd. between SE 82 nd Ave. and SE 86 th Ave.
	1981-1990	Remainder of neighborhood north of SE Boise St. and south of SE Flavel St.
	after 1991	Remainder of neighborhood east of SE 102 nd Ave.
Mt. Scott-Arleta	1901-1910	Entire neighborhood
Brentwood-Darlington	1901-1910	Lots just south of SE Henry St. between SE 45 th Ave. and SE 50 th Ave.
	1961-1970	Bounded by SE Duke St. to SE 62 nd Ave., to a line north of SE Rural St., to
	1901-1970	SE 57 th Ave., back to SE Duke St.
		Bounded by SE Tenino Dr. to SE 52 nd Ave., to SE Harney Dr., to SE 45 th
		Ave., back to SE Tenino Dr.
	1981-1990	Remainder of Area

Appendix G: Miscellaneous Data Tables

East Portland Area by Generalized Zoning

	East Portland			Portland		
Zone	Acres	Percent	Percent of Portland	Acres	Percent	
Commercial	1,787	6.5%	1.9%	6,220	6.5%	
Employment	816	3.0%	0.9%	2,864	3.0%	
Industrial	3,298	12.1%	3.5%	18,715	19.7%	
Residential MF	3,679	13.4%	3.9%	8,401	8.8%	
Residential SF	14,773	54.0%	15.5%	41,502	43.6%	
Residential SF+MF	18,452	67.4%	19.4%	49,903	52.4%	
Open Space	2,807	10.3%	3.0%	16,794	17.6%	
Other	656	2.4%	0.7%	199	0.2%	
Total	27,359	100%	28.8%	95,151	100%	

Source: Portland Bureau of Planning, East Portland Review

East Portland Buildings by Period Built

Period	Buildings	Percent
Prior to 1914	2,142	3.7%
1914-1940	6,566	11.2%
1941-1958	19,396	33.1%
1959 & later	24,990	42.7%
No Bldg./No Data	5,484	9.4%
Total	58,578	100%

Source: Multnomah County Assessment and Taxation.

East Portland Average & Median Lot Sizes*

	East	Percent of	
Taxlots	Portland	Portland	Portland
Number	56,920	30.6%	185,856
Average Size	11,888	118.8%	10,010
Median Size	7,433	135.2%	5,498

^{*}Excludes lots in Open Space and Industrial zones. Source: Portland Bureau of Planning

New Residential Units, 1996-2006

_	East	Percent of	
Туре	Portland	Portland	Portland
Single-Dwelling	5,356	49.5%	10,826
Rowhouse/Duplex	1,801	45.7%	3,937
Multi-Dwelling	6,571	30.4%	21,613
Total	13,728	37.7%	36,376

Source: Portland Bureau of Planning, East Portland Review