

Residential Infill Project

Planning and Sustainability Commission Work Session

Revised Proposed Draft

March 12, 2019



Follow along...

The PSC materials are available on the project website:

www.portlandoregon.gov/bps/67730

Or go to www.portlandoregon.gov/bps/infill Look for "documents and resources"

PSC Goals

Commissioners

Generalized Project Goal Mentioned Equitable benefits and costs 7 Lower displacement 2 13 Increased home ownership 4 More housing options 6 Increased range of types 6 More locations 5 Internal conversions 5 Age friendly options 2 Less expensive options 5 Smaller units 2 More supply 2 Lower SDCs/costs 1 Also mentioned: 2 Urban canopy/open space 2 Flood/hazards protection 1 Context 2 Reduce 1:1 demolitions 3 Infrastructure adequacy 1 Public involvement/process 1 Code simplicity 3 Energy efficiency/climate goals 1			
Lower displacement 2 13 Increased home ownership 4 More housing options 6 Increased range of types 6 More locations 5 24 Internal conversions 5 Age friendly options 2 Less expensive options 5 Smaller units 2 Lower SDCs/costs 1 Also mentioned: Urban canopy/open space 2 Flood/hazards protection 1 Context 2 Reduce 1:1 demolitions 3 Infrastructure adequacy 1 Public involvement/process 1 Code simplicity 3	Generalized Project Goal	Mentioned	
Increased home ownership 4	Equitable benefits and costs	7	
More housing options6Increased range of types6More locations5Internal conversions5Age friendly options2Less expensive options5Smaller units2More supply2Lower SDCs/costs1 Also mentioned: Urban canopy/open space 2 Flood/hazards protection1Context2Reduce 1:1 demolitions3Infrastructure adequacy1Public involvement/process1Code simplicity3	Lower displacement	2	13
Increased range of types 6 More locations 5 Internal conversions 5 Age friendly options 2 Less expensive options 5 Smaller units 2 More supply 2 Lower SDCs/costs 1 Also mentioned: Urban canopy/open space 2 Flood/hazards protection 1 Context 2 Reduce 1:1 demolitions 3 Infrastructure adequacy 1 Public involvement/process 1 Code simplicity 3	Increased home ownership	4	
Increased range of types 6 More locations 5 Internal conversions 5 Age friendly options 2 Less expensive options 5 Smaller units 2 More supply 2 Lower SDCs/costs 1 Also mentioned: Urban canopy/open space 2 Flood/hazards protection 1 Context 2 Reduce 1:1 demolitions 3 Infrastructure adequacy 1 Public involvement/process 1 Code simplicity 3			
More locations524Internal conversions5Age friendly options2Less expensive options5Smaller units2More supply2Lower SDCs/costs1 Also mentioned: Urban canopy/open space 2 Flood/hazards protection 1 Context 2 Reduce 1:1 demolitions 3 Infrastructure adequacy 1 Public involvement/process 1 Code simplicity14	More housing options	6	
More locations 5 24 Internal conversions 5 Age friendly options 2 Less expensive options 5 Smaller units 2 More supply 2 Lower SDCs/costs 1 Also mentioned: Urban canopy/open space 2 Flood/hazards protection 1 Context 2 Reduce 1:1 demolitions 3 Infrastructure adequacy 1 Public involvement/process 1 Code simplicity 3	Increased range of types	6	
Age friendly options 2 Less expensive options 5 Smaller units 2 More supply 2 Lower SDCs/costs 1 Also mentioned: Urban canopy/open space 2 Flood/hazards protection 1 Context 2 Reduce 1:1 demolitions 3 Infrastructure adequacy 1 Public involvement/process 1 Code simplicity 3		5	24
Less expensive options Smaller units More supply Lower SDCs/costs Also mentioned: Urban canopy/open space Flood/hazards protection Context Reduce 1:1 demolitions Infrastructure adequacy Public involvement/process Code simplicity 5 2 10 2 11 12 14	Internal conversions	5	
Less expensive options Smaller units More supply Lower SDCs/costs Also mentioned: Urban canopy/open space Flood/hazards protection Context Reduce 1:1 demolitions Infrastructure adequacy Public involvement/process Code simplicity 5 2 10 2 11 12 14	Age friendly options	2	
Smaller units 2 10 More supply 2 10 Lower SDCs/costs 1 Also mentioned: Urban canopy/open space 2			
Smaller units 2 10 More supply 2 10 Lower SDCs/costs 1 Also mentioned: Urban canopy/open space 2	Less expensive options	5	
More supply 2 Lower SDCs/costs 1 Also mentioned: Urban canopy/open space 2 Flood/hazards protection 1 Context 2 Reduce 1:1 demolitions 3 Infrastructure adequacy 1 Public involvement/process 1 Code simplicity 3		2	40
Lower SDCs/costs 1 Also mentioned: Urban canopy/open space 2 Flood/hazards protection 1 Context 2 Reduce 1:1 demolitions 3 Infrastructure adequacy 1 Public involvement/process 1 Code simplicity 3	More supply	2	10
Urban canopy/open space 2 Flood/hazards protection 1 Context 2 Reduce 1:1 demolitions 3 Infrastructure adequacy 1 Public involvement/process 1 Code simplicity 3		1	
Urban canopy/open space 2 Flood/hazards protection 1 Context 2 Reduce 1:1 demolitions 3 Infrastructure adequacy 1 Public involvement/process 1 Code simplicity 3			
Flood/hazards protection 1 Context 2 Reduce 1:1 demolitions 3 Infrastructure adequacy 1 Public involvement/process 1 Code simplicity 3	Also mentioned:		
Flood/hazards protection 1 Context 2 Reduce 1:1 demolitions 3 Infrastructure adequacy 1 Public involvement/process 1 Code simplicity 3	Urban canopy/open space	2	
Reduce 1:1 demolitions 3 Infrastructure adequacy 1 Public involvement/process 1 Code simplicity 3		1	
Infrastructure adequacy 1 Public involvement/process 1 Code simplicity 3	Context	2	
Infrastructure adequacy 1 Public involvement/process 1 Code simplicity 3	Reduce 1:1 demolitions	3	
Public involvement/process 1 Code simplicity 3	Infrastructure adequacy	1	14
Code simplicity 3		1	
		3	
		1	

Today's Agenda

- 1. Infrastructure analysis
- 2. Potential Amendments
- 3. Letters to City Council
- 4. Vote

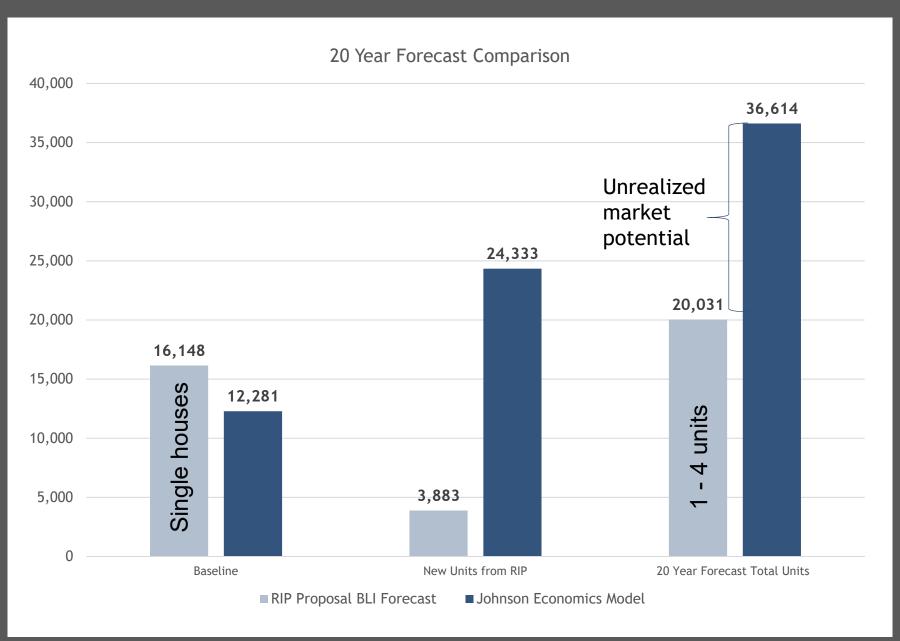
Infrastructure Analysis

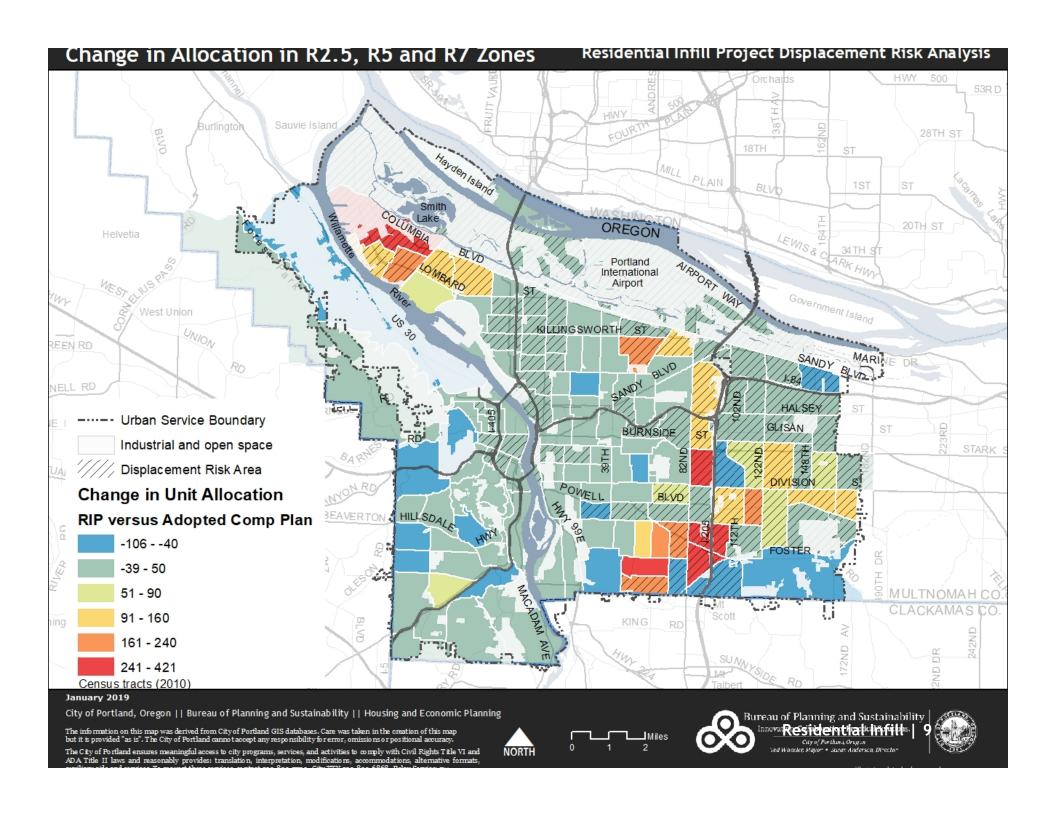
Using the "BLI"

- Buildable Lands Inventory model
 - Zoned capacity ("potential")
 - Household allocation ("likelihood")
- Fixed household control total (123,000)
- Determines where units are likely
 - Development trends and market factors
 - Available capacity

Household Allocation

- Proposed changes create a shift of both number AND type of units in R2.5-R7 zones:
 - Baseline: 16,000 large single family units
 - Proposal: 20,000 mixed type units (1-4 units)
- Proposed changes also shift where units will occur





Transportation Analysis

Key findings:

- Small and localized impacts
- Affects some roads of concern

Transportation Analysis

Mitigation approaches:

- Capital projects in TSP
- Small-scale multimodal investments
- TDM strategies
 - Eliminate minimum parking requirements
 - Expand area parking permit program
 - Smart trip education and outreach
 - Safe routes to schools
 - Update bicycle parking code / expand incentives

Sewer and Stormwater

- Sewers unlikely significant affect
- Stormwater
 - No increases in allowed building coverage
 - Some areas currently challenging
 - Citywide stormwater systems plan is in development, will help address existing challenges and inform future stormwater management manual requirements

Water

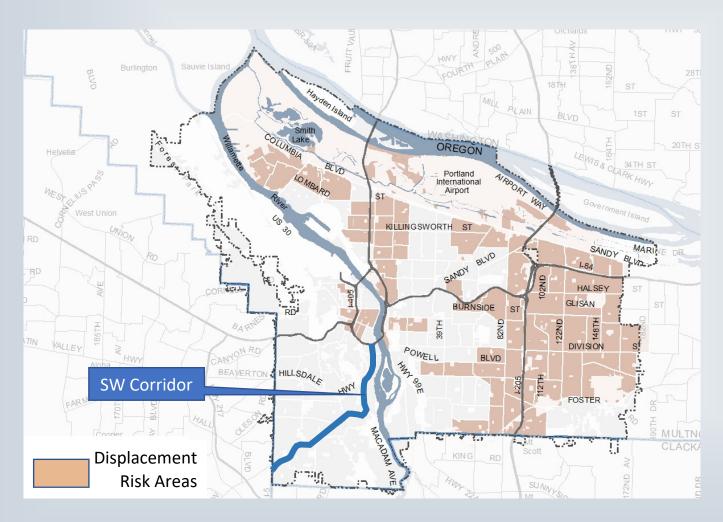
- Demand unlikely to significantly affect system
- System is sized for fire suppression
- Infrastructure improvements may be required with new development in some cases.

Amendments

Substantive Amendments

- 1. Restrict housing options in some areas
- 2. Match windows on duplex facades
- 3. House size on R5 historically narrow lots
- 4. Subsequent building additions
- 5. Retain Albina R5 provisions
- 6. ADU size with a duplex
- 7. Flag lots and alley access
- 8. Fourplex parking standards

1. Restrict housing options in some areas



2. Match windows on duplex facades

 Limit the standard that requires windows on both units to match, to only apply to street-facing windows



3. Historically narrow lot house size

Increase the FAR on R5 historically narrow lots from .5 to .6 for attached houses



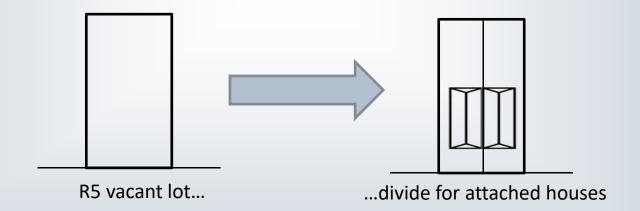
4. Subsequent building additions

Allow houses that are at least 5 years old to add up to 250 square feet without having to calculate (or comply with) FAR



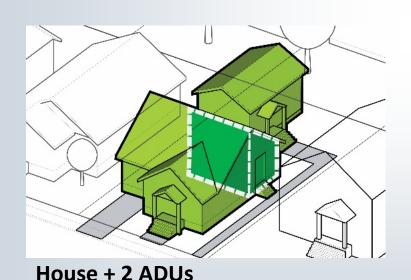
5. Retain Albina R5 provisions

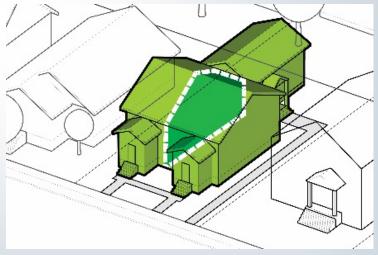
 Retain current provisions that allow attached houses on vacant R5 lots in the Albina Plan District



6. ADU size with a duplex

 Base the size of the detached ADU on the larger, not smaller, duplex unit.

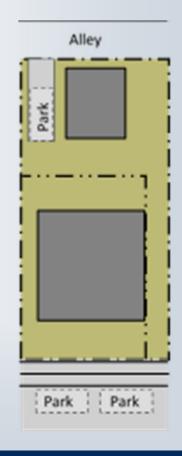




Duplex + ADU

7. Flag Lots and Alley Access

Create an exception for property line adjustments that create a small flag lot to remove alley frontage for an existing house (33.677.100.A and D.) [Spevak]



8. Fourplex parking standards

 Regulate the parking for a fourplex in the same way the zoning code regulates parking for house, duplex and triplex.



Technical Amendments

 Nine amendments addressing wording revisions and standards that were inadvertently omitted. See table

Letters to City Council

Transmittal Letters

- 1. PSC Residential Infill Project recommendation to City Council
- 2. Additional topics for City Council's consideration

Topics for Council's Consideration

- Parking permit program
- Curb cut fee/curb tax proposal
- State building code exception to allow visitability requirement
- Coordinated ADU program (SDC waivers etc)
- Streamlined partition process
- Tree code changes for small lot development
- Pursue additional displacement mitigation

Vote

Motion (part 1)

Direct staff to:

- 1. Revise Appendix H: Displacement Risk Analysis to incorporate staff analysis, dated February 22, 2019 and;
- 2. Revise the staff report and code commentary to clarify proposals and findings, as necessary.

Motion (part 2)

Recommend that City Council:

- 3. Adopt the Residential Infill Project *Revised Proposed Draft* Volumes 1-3, as amended;
- 4. Amend the Zoning Map and Comprehensive Plan Map as shown in Volume 1;
- 5. Amend the Zoning Code and the Comprehensive Plan as shown in Volume 2.

Thank you!

