














1940 PORTLAND LOOKING EAST



1958 SITE CLEARED FOR MEMORIAL COLISEUM





1957 N CHERRY ST.



1931 SAM ATSEFF GROCERY, N LARRABEE

1957 BETHEL AFRICAN METHODIST EPISCOPAL CHURCH, N LARRABEE & N MCMILLEN



1953 MAXEY'S PARLOR, NE WEIDLER



1949 CONSTRUCTION BEGINS ON INTERSTATE AVE



1952 INTERSTATE AVE AND JUNCTIONS COMPLETED




1958 SITE AREA REGRADED



1969 AERIAL VIEW OF MEMORIAL COLISEUM



1958 SITE CLEARED FOR MEMORIAL COLISEUM



1964 FREEWAY CONSTRUCTION



2016 CURRENT AERIAL OF THE ROSE QUARTER

A PLACE TO LIVE, WORK, AND PLAY











HEAL OURSELVES AND OUR COMMUNITIES HONOR WHAT WAS, WHAT HAPPENED, AND WHAT COULD BE



BERLIN WALL MEMORIAL, BERLIN, GERMANY

SPIRE OF DUBLIN, DUBLIN, IRELAND

RECONNECT TO THE RIVER



OLYMPIC SCULPTURE PARK, SEATTLE, WASHINGTON

CONFLUENCE PROJECT, WASHINGTON

THE EDGE PARK, NYC, NEW YORK

INTEGRATE THE ARTS IN THE PROCESS AND PRODUCT



PORTO, PORTUGAL

MILLENNIUM PARK, CHICAGO, ILLINOIS

KONGSBERG, NORWAY

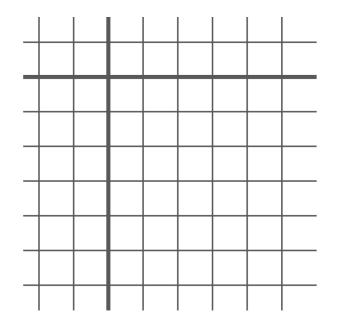
BE INTENTIONALLY REMARKABLE

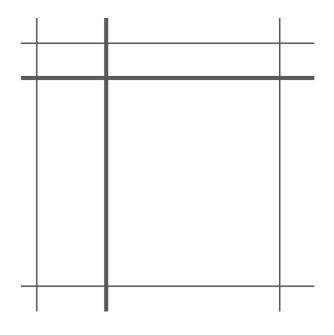


PHILHARMONIC, HAMBURG, GERMANY

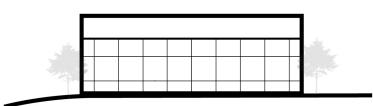
OSLO OPERA HOUSE INTERIOR, OSLO, NORWAY

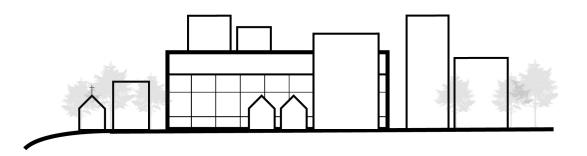
HIGHLINE, NYC, NEW YORK







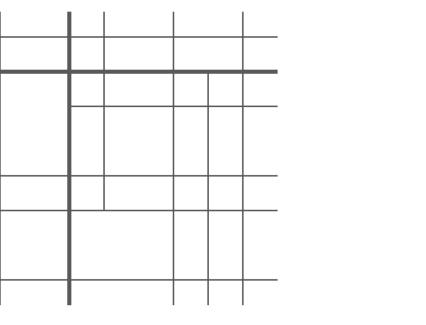




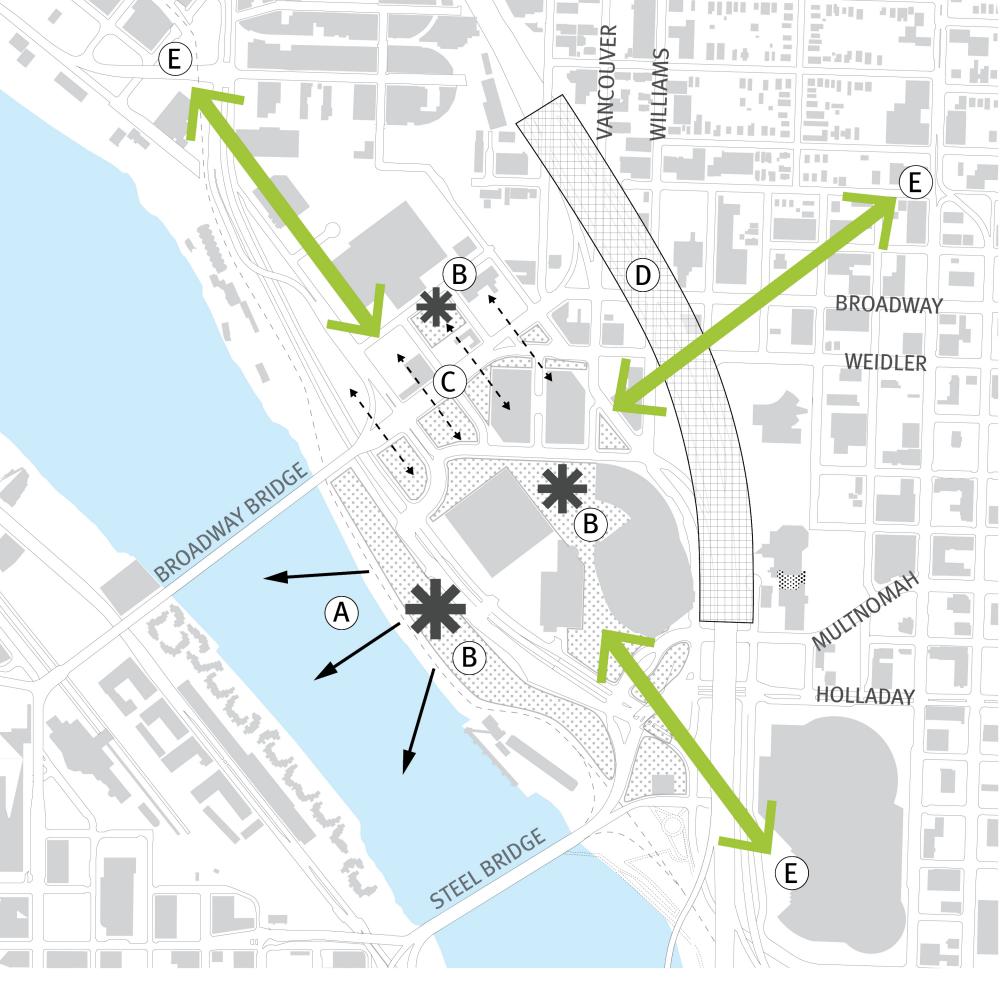
THROUGH THE 1950s

CURRENT

ALBINA VISION



FUTURE



VISION FRAMEWORK

Strategies for connecting and rebuilding communities and neighborhoods.

- A Connect to the Willamette River
- C Development spans Broadway
- D Infill over freeway
- Existing Development

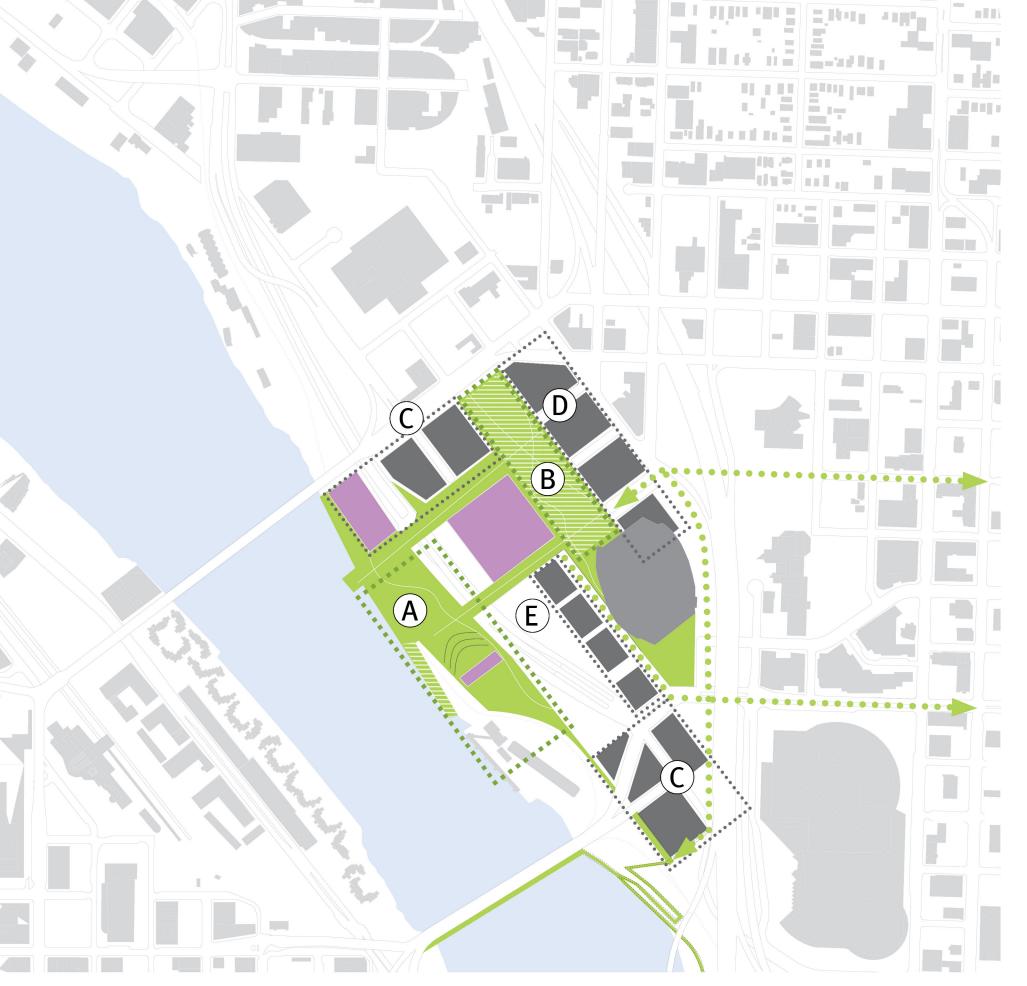
()

ALBINA VISION

B Public cultural, event, and neighborhood spaces

E Connect to adjacent neighborhoods

***** Public Open Space Organizes Community



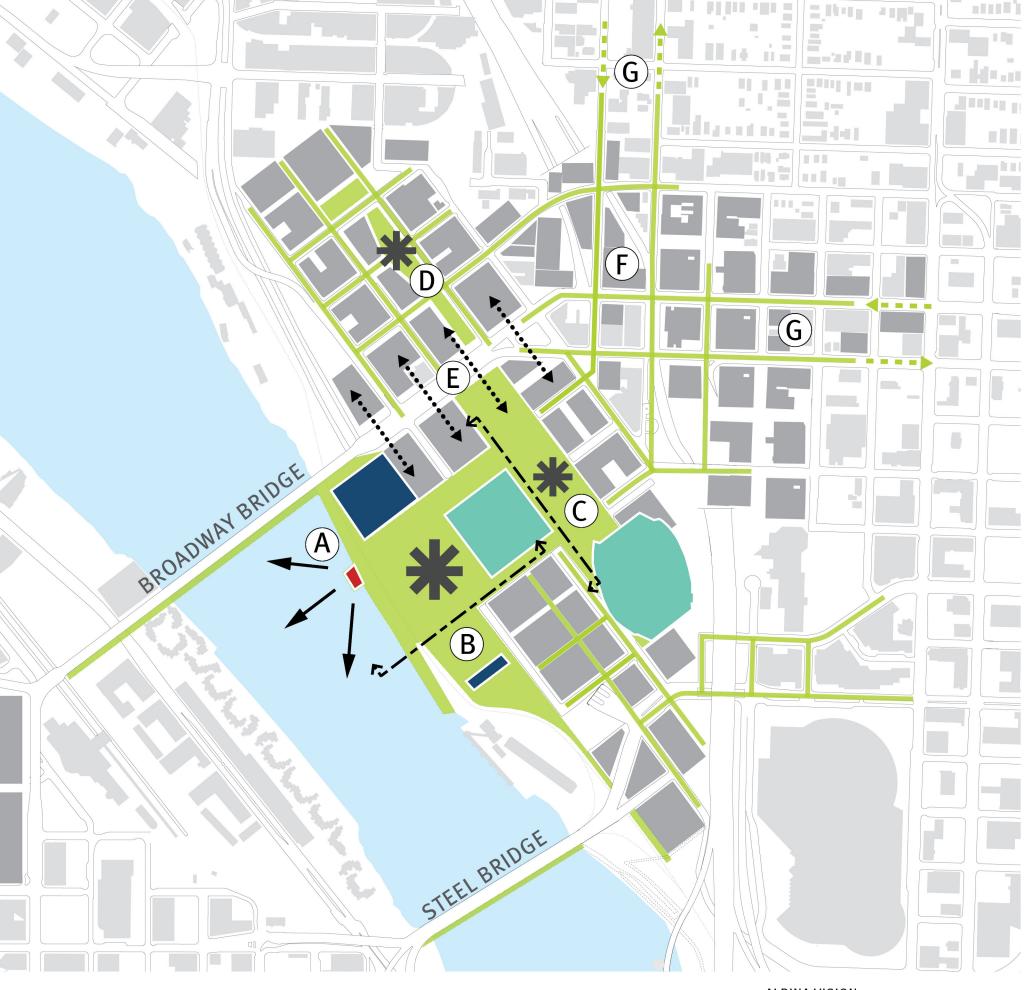
Key infrastructure moves and world-class public open spaces re-set the district for development.

- A Waterfront Open Space
- B Public Plaza
- C Bridgehead Development
- D Public Plaza Development
- E Central Development
- New Development • Civic /Cultural
- Open Space
- • Bike / Pedestrian Routes
- ••• Urban Development
- - Key Open Space

ALBINA VISION

SHORT TERM DEVELOPMENT

Cultural Heritage Installations



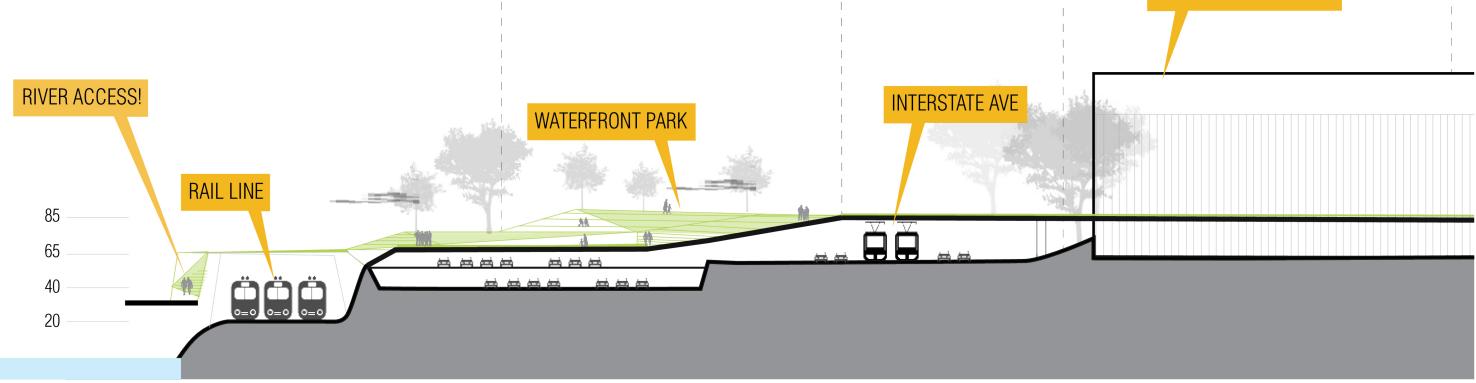
FUTURE VISION

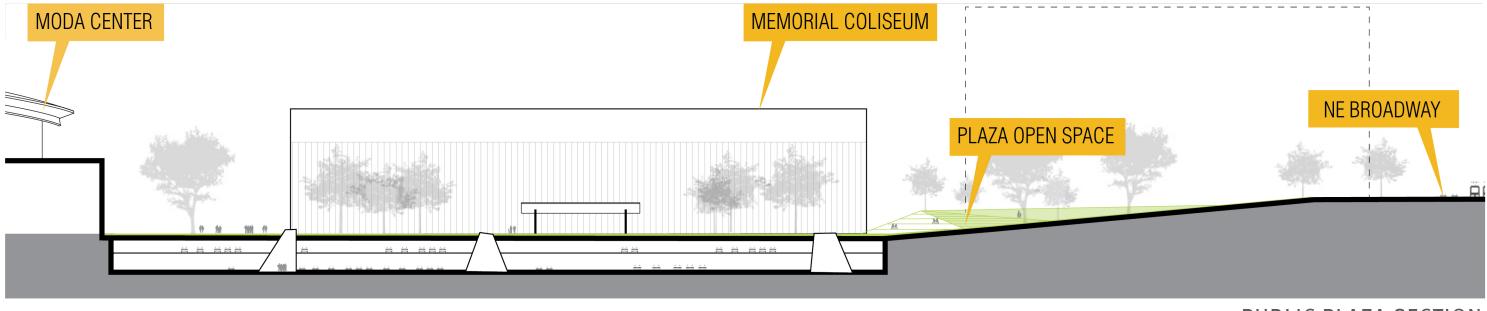
Healing the district with intentional development that reverses displacement and honors The Great Migration.

- A Create a strong public connection to the Willamette River
- B Public waterfront park with cultural emphasis
- C Public plaza with local market and event emphasis
- D Public park blocks with neighborhood emphasis
- E Inclusionary mixed development spans Broadway
- F Infill development bridges I-5
- G Connect district to existing active eastside neighborhoods
- Existing Development New Development • Existing Civic/Cultural Buildings • Aspirational Cultural Buildings Monument to the Great Migration

 $\left(\right)$

- ***** Public Open Space Organizes Community





MEMORIAL COLISEUM

WATERFRONT PLAZA SECTION

PUBLIC PLAZA SECTION



WATERFRONT, VIEW NORTH



WATERFRONT, VIEW NORTH



PLAZA, VIEW SOUTH FROM BROADWAY



NEIGHBORHOOD STREET AND PARK BLOCKS, VIEW SOUTH



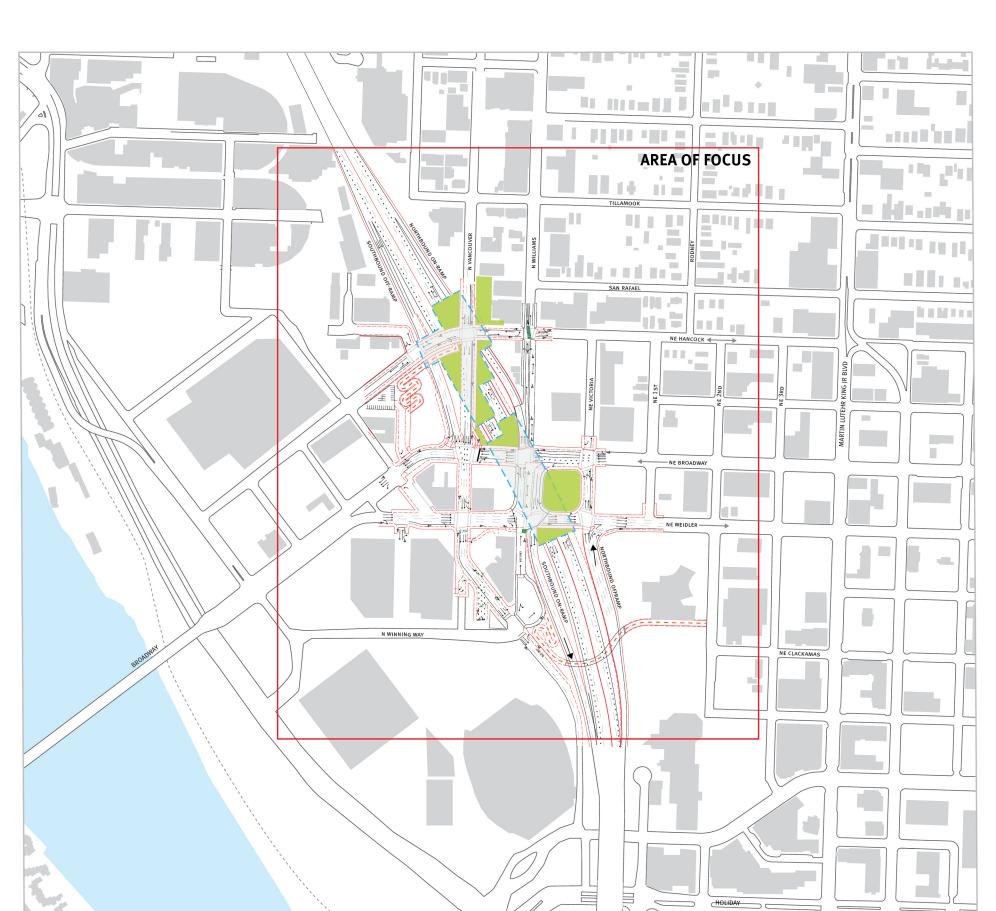
AERIAL, VIEW SOUTHWEST

EXISTING + ODOT/PBOT PROPOSED FREEWAY CAPS



PROPOSED OPEN SPACE

- - ODOT/PBOT PROPOSED FREEWAY CAP







600′

300

EXISTING + ODOT/PBOT PROPOSED FREEWAY CAPS



- PROPOSED OPEN SPACE
- - ODOT/PBOT PROPOSED FREEWAY CAP

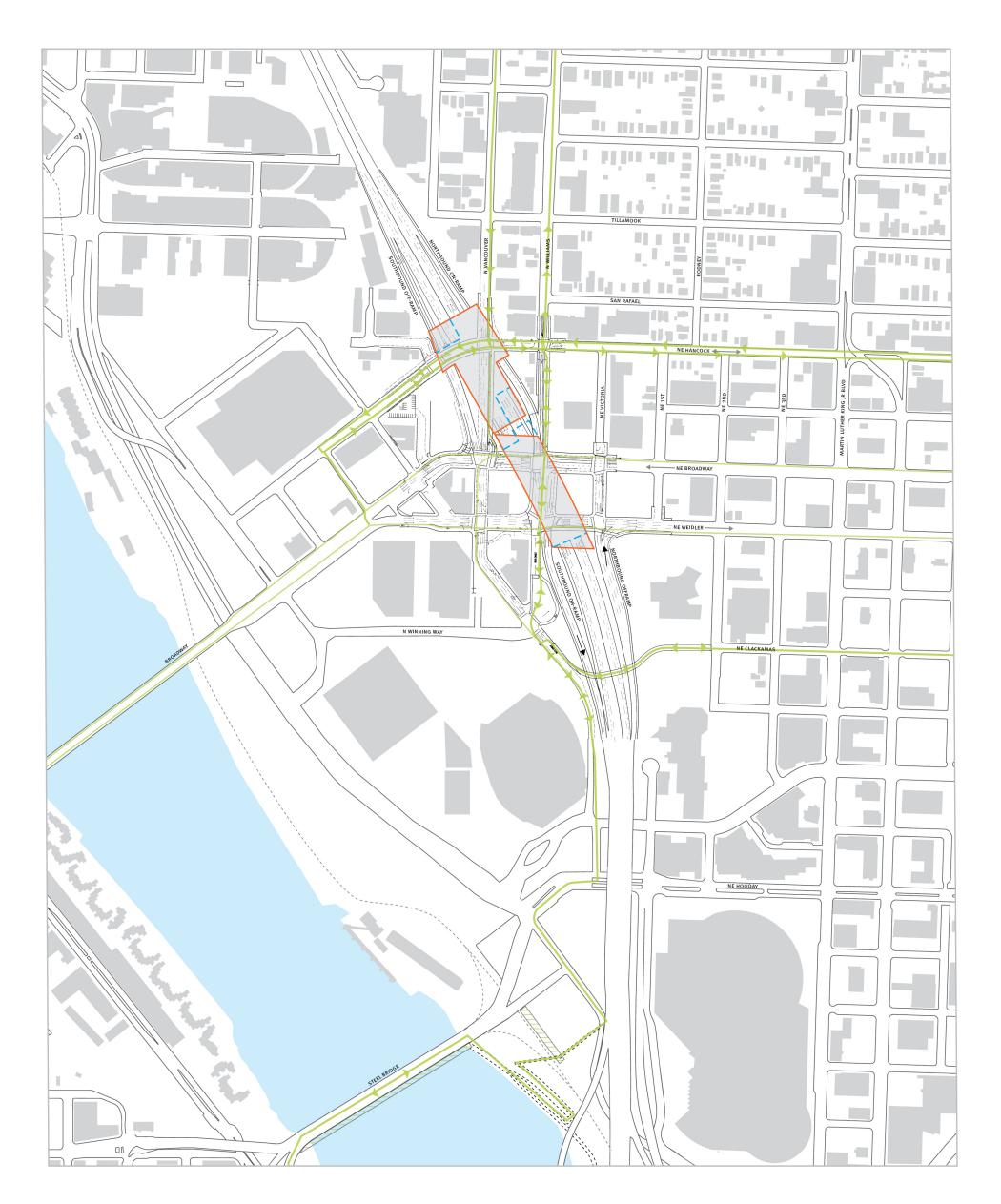




EXISTING + AVT PROPOSED FREEWAY CAPS AND DEVELOPMENT

- EXISTING DEVELOPMENT
- PROPOSED + ASSUMED DEVELOPMENT
- PROPOSED OPEN SPACE
- ODOT/PBOT PROPOSED FREEWAY CAP
 - AVT PROPOSED FREEWAY CAP





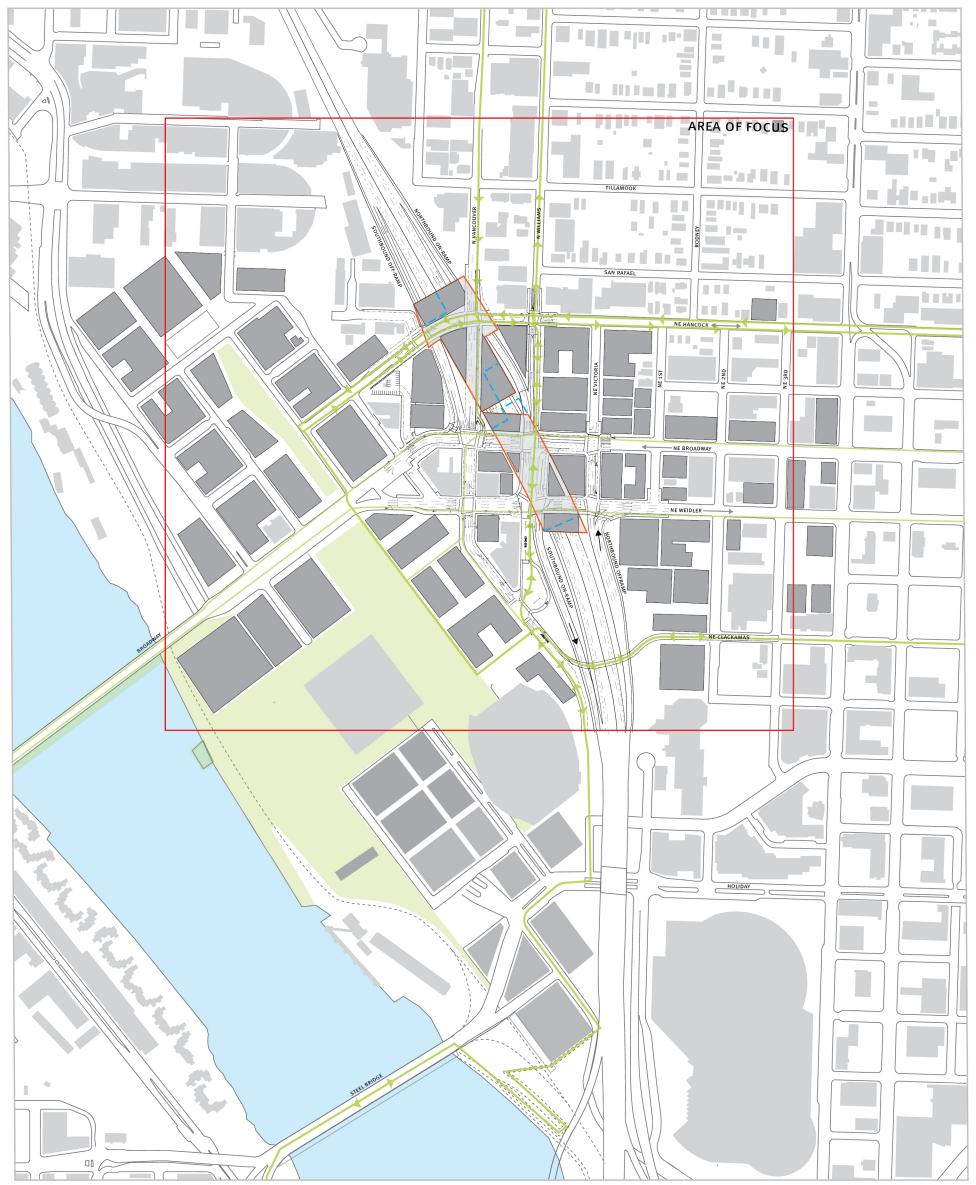


ALBINA VISION + AVT PROPOSED FREEWAY CAPS AND DEVELOPMENT



- PROPOSED + ASSUMED DEVELOPMENT
- PROPOSED OPEN SPACE
- ODOT/PBOT PROPOSED FREEWAY CAP
 - AVT PROPOSED FREEWAY CAP





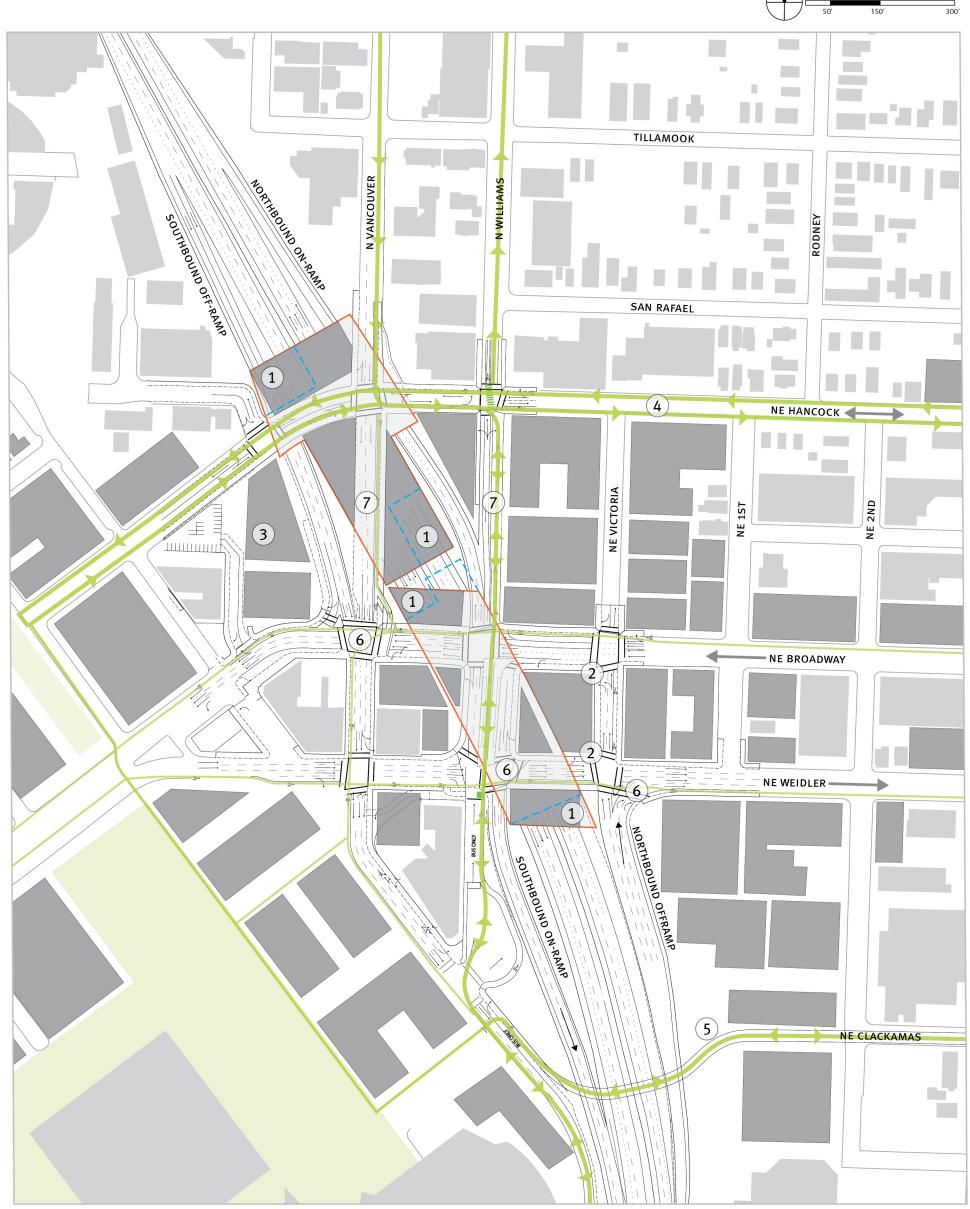
11/27/18



ALBINA VISION + PROPOSED FREEWAY CAPS AND DEVELOPMENT

- EXISTING DEVELOPMENT
- PROPOSED + ASSUMED DEVELOPMENT
- PROPOSED OPEN SPACE
- - ODOT/PBOT PROPOSED FREEWAY CAP
 - ---- AVT PROPOSED FREEWAY CAP
 - ---- PRIMARY BIKE ROUTE

- 1. Modify cap to support appropriate building footprints
- 2. Adjust corners
- 3. Remove bike/ped ramp for development opportunity
- 4. Define NE Hancock as a primary bike route
- 5. Align crossing with NE Clackamas St.
- 6. Use paving to define pedestrian crossings at high-traffic areas
- 7. Maximize development on N Willams and N Vancouver



11/27/18

Hennebery Eddy Architects







I-5 ROSE QUARTER IMPROVEMENT PROJECT

Highway Covers



- More connected, walkable and bike friendly
- Creates new space
 for bicycle and
 pedestrian
 improvements and
 public space
- Seismic upgrades
- Supports Central City
 2035 Plan
- Spur redevelopment opportunities



I-5 ROSE QUARTER IMPROVEMENT PROJECT

Highway Covers



- More connected, walkable and bike friendly
 - Creates new space for bicycle and pedestrian improvements and public space
- Seismic upgrades
- Supports Central City 2035 Plan
- Spur redevelopment opportunities