

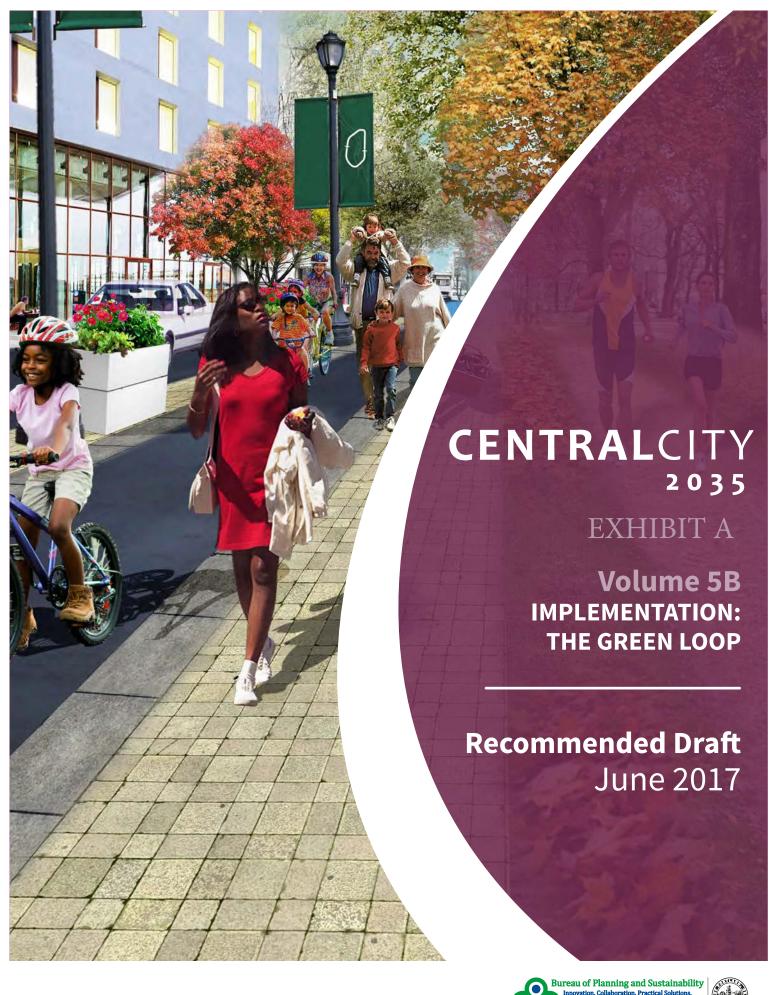


### **Central City 2035 Plan**

Exhibit A:

Volume 5B, Implementation: Green Loop Concept Report

There are no amendments to this volume, filed on September 7, 2017.





The Bureau of Planning and Sustainability is committed to providing equal access to information and hearings. If you need special accommodation, interpretation or translation, please call 503-823-7700, the TTY at 503-823-6868 or the Oregon Relay Service at 711 within 48 hours prior to the event.

La Oficina de Planificación y Sostenibilidad se compromete a proporcionar un acceso equitativo a la información y audiencias. Si necesita acomodación especial, interpretación o traducción, por favor llame al 503-823-7700, al TTY al 503-823-6868 o al Servicio de Retransmisión de Oregon al 711 dentro de las 48 horas antes del evento.

规划和可持续发展管理局致力于提供获取信息和参加听证会的平等机遇。如果您需要特殊适应性服务、口译或翻译服务,请在活动开始前48小时内致电:503-823-7700、TTY:503-823-6868 或联系俄勒冈州中继服务:711。

Cục Quy Hoạch và Bền Vững (The Bureau of Planning and Sustainability) cam kết đem lại quyền tiếp cận thông tin và xét xử công bằng. Nếu quý vị cần nhà ở đặc biệt, dịch vụ thông dịch hoặc phiên dịch, vui lòng gọi số 503-823-7700, dịch vụ TTY theo số 503-823-6868 hoặc Dịch Vụ Tiếp Âm Oregon theo số 711 trong vòng 48 giờ trước khi diễn ra sự kiện.

Управление планирования и устойчивого развития предоставляет равный доступ к информации и к проводимым слушаниям. Если Вам требуются особые условия или устный или письменный перевод, обращайтесь по номеру 503-823-7700, по телетайпу для слабослышащих 503-823-6868 или через Орегонскую службу связи Oregon Relay по номеру 711 за 48 часов до мероприятия.

Xafiiska Qorshaynta iyo Sugnaanta waxay u-heellan yihiin bixinta helitaan loo-siman yahay ee macluumaad iyo dhagaysiyada. Haddii aad u baahan tahat qabanqaabo gaar ah, afcelin ama turumaad, fadlan wac 503-823-7700, TTY-ga 503-823-6868 ama Xafiiska Gudbinta Oregon ee 711 muddo ah 48 saac gudahood kahor xafladda.

企画環境整備課 (The Bureau of Planning and Sustainability) は体に障害を持つ方にも情報や公聴会のアクセスの平等化を図る事をお約束します。もし、通訳、翻訳その他特別な調整が必要な方は503-823-7700か、TTY 、503-823-6868、又はオレゴン・リレー・サービス、711に必要時の48時間前までにお電話ください。

ຫ້ອງການແຜນການ ແລະຄວາມຍືນຍົງໃຫ້ຄຳໝັ້ນສັນຍາທີ່ຈະໃຫ້ການເຂົ້າເຖິງຂໍ້ມູນ ແລະການຮັບຟັງເທົ່າທູງມກັນ. ຖ້າທ່ານຕ້ອງການຢາກໄດ້ການແນະນຳຊ່ວຍເຫຼືອພິເສດ, ການແປພາສາ ຫຼືແປເອກະສານ, ກະລຸນາໂທຫາ 503-823-7700, ໂທດ້ວຍ TTY ທີ່ເບີ 503-823-6868 ຫຼືໜ່ວຍບໍລິການຣີເລເຊີວິສຂອງຣັຖອໍຣິກອນທີ່ເບີ 711 ພາຍໃນ 48 ຊົ່ວໂມງກ່ອນເວລາທີ່ທ່ານຕ້ອງການ.

يلتزم Bureau of Planning and Sustainability (مكتب التخطيط والاستدامة) بتقديم تكافؤ الوصول إلى المعلومات وجلسات الاستماع. إذا كنتم تحتاجون إلى مواءمات خاصة أو لترجمة شفهية أو تحريرية، فيُرجى الاتصال برقم الهاتف 7700-823-503 ، أو خط TTY (الهاتف النصي) على رقم الهاتف 863-823-503 أو خدمة مرحّل أوربغون على الرقم 711 في غضون 48 ساعة قبل موعد الحدث.

Biroul de Planificare si Dezvoltare Durabila asigura acces egal la informatii si audieri publice. Daca aveti nevoie de aranjament special, translatare sau traducere, va rugam sa sunati la 503-823-7700, la 503-823-6868 pentru persoane cu probleme de auz sau la 711 la Serviciul de Releu Oregan cu 48 de ore inainte de eveniment.

Управління планування та сталого розвитку надає рівний доступ до інформації та до слухань, які проводяться. Якщо Вам потрібні особливі умови чи усний чи письмовий переклад, звертайтесь за номером 503-823-7700, за номером телетайпу для людей з проблемами слуху 503-823-6868 або через Орегонську службу зв'язку Oregon Relay 711 за 48 годин до початку заходу.

It is the policy of the City of Portland that no person shall be denied the benefits of or be subjected to discrimination in any City program, service, or activity on the grounds of race, religion, color, national origin, English proficiency, sex, age, disability, religion, sexual orientation, gender identity, or source of income. The City of Portland also requires its contractors and grantees to comply with this policy.

### **HOW TO TESTIFY**

You may submit testimony to the Portland City Council on the Recommended Draft CC2035 Plan in any of the following ways:

### By Email

Send an email to <a href="mailto:cc2035@portlandoregon.gov">cc2035@portlandoregon.gov</a> Subject: CC2035 Testimony

#### By U.S. Mail

Portland City Council c/o Bureau of Planning and Sustainability 1900 SW 4th Ave., Suite 7100 Portland, Oregon 97201 Attn: CC2035 Testimony

#### Through the Map App

To review and testify on property-specific zoning, height and FAR provisions of the Recommended Draft CC2035 Plan:

www.portlandmaps.com/bps/mapapp/maps. html#mapTheme=cc2035

To review and testify on the TSP Project List from Volume 2B: <a href="https://www.portlandmaps.com/bps/">www.portlandmaps.com/bps/</a> mapapp/maps.html#mapTheme=cc2035TSP

To review and testify on the TSP Street
Classifications from Volume 2B:
<a href="https://www.portlandmaps.com/bps/mapapp/maps.">www.portlandmaps.com/bps/mapapp/maps.</a>
<a href="https://www.portlandmaps.com/bps/mapapp/maps.">https://www.portlandmaps.com/bps/mapapp/maps.</a>
<a href="https://www.portlandmaps.com/bps/mapapp/maps.">https://www.portlandmaps.com/bps/mapapp/maps.</a>

### In person at the public hearing

September 7, 2017 at 2 p.m. City Council Chambers 1221 SW 4th Avenue, Portland

(additional hearing dates may be scheduled)

#### Confirm hearing dates and times

Council may hear testimony on different elements of the CC2035 Plan on different dates and times. Please confirm dates and times by checking the City Council calendar one week in advance at www.portlandoregon.gov/auditor/26997.

To testify, please provide your full name and address.
Testimony to City Council is considered public record.
Testifiers' names, addresses and any other information included in the testimony will be posted on the website.

### Review testimony as it comes in

www.portlandmaps.com/bps/testimony

#### For more information

- Visit project website: www.portlandoregon.gov/bps/cc2035
- Email the project team: cc2035@portlandoregon.gov
- Call the CC2035 helpline: 503-823-4286

If you need special accommodation, translation or interpretation, please call 503-823-4086 at least 48 hours before the hearing.

Para obtener más información, por favor llame al 503-823-4286.

如需更多資訊,請致電:503-823-4286。

За дополнительной информацией обращайтесь по номеру 503-823-4286.

Để biết thêm thông tin, vui lòng gọi 503-823-4286.

Wixii macluumaad dheeraad ah, fadlan wac 503-823-4286

Call the helpline at 503-823-4286 for more information.

The Bureau of Planning and Sustainability is committed to providing meaningful access. For accommodations, modifications, translation, interpretation or other services, please contact at 503-823-7700 or use City TTY 503-823-6868, or Oregon Relay Service: 711.

503-823-7700

### **ACKNOWLEDGEMENTS**

This plan is the culmination of work over the past five years on the Central City Concept Plan, three quadrant plans (North/Northeast Quadrant Plan, West Quadrant Plan, Southeast Quadrant Plan), Natural and Scenic Resources protection plans, and the Bonus and Transfer Study. Many thanks to the thousands of stakeholders who participated in those processes and whose contributions helped to shape this plan.

### **Portland City Council**

### Ted Wheeler, Mayor

Chloe Eudaly, Commissioner Nick Fish, Commissioner Amanda Fritz, Commissioner Dan Saltzman, Commissioner

### Portland Planning and Sustainability Commission

Katherine Schultz (Chair) André Baugh (Vice Chair) Chris Smith (Vice Chair)

Jeff Bachrach Mike Houck

Katie Larsell

Gary Oxman

Michelle Rudd

Eli Spevak

Teresa St Martin

Margaret Tallmadge

Special thanks to the current and former PSC members who chaired Central City Plan committees:
Don Hanson, Katherine Schultz and Michelle Rudd.





### **Bureau of Planning and Sustainability**

### Management

Susan Anderson, Director
Joe Zehnder, Chief Planner
Sallie Edmunds, Central City,
River and Environmental Planning Manager

### **Project Managers and Core Team**

Rachael Hoy, Senior Planner, Project Manager, Central City Code Development

Troy Doss, Senior Planner, Project Manager, Concept and Southeast Quadrant Plans

Mindy Brooks, City Planner II, Project Manager, Natural and Scenic Resource Protection Plans

Nicholas Starin, City Planner II, Central City Planning

Debbie Bischoff, Senior Planner, River Planning

Mark Raggett, Senior Planner, Urban Design

### **Contributing Staff**

Shannon Buono, Senior Planner, Code Editing
Brandon Spencer-Hartle, Senior Planner, Historic Resources Planning
Tyler Bump, Senior Planner, Economic Planning
Jeff Caudill, City Planner II, Environmental Planning
Marc Asnis, City Planner I, Urban Design
Lora Lillard, City Planner II, Urban Design

#### **Communications and Tech Service**

Eden Dabbs, Kevin Martin, Derek Miller, Carmen Piekarski, Neil Loehlein, Leslie Wilson, Krista Gust

#### **Previous BPS Staff**

Steve Iwata, Karl Lisle, Kathryn Hartinger, Derek Dauphin, Roberta Jortner, Stephanie Beckman, Diane Hale, Elisa Hamblin, Leslie Lum, Nan Stark, Ralph Sanders

### **Additional Assistance**

**Bureau of Planning and Sustainability:** Michael Armstrong, Deborah Stein, Eric Engstrom, Julia Thompson, Alisa Kane, Vihn Mason

**Bureau of Transportation:** Art Pearce, Mauricio Leclerc, Grant Morehead, Judith Gray, Arnoud Van Sisseren, Zef Wagner, Francesca Patricolo, Peter Hurley, Erin Aigner

**Prosper Portland:** Geraldene Moyle, Lisa Abuaf, Sarah Harpole, Shelly Haack, Peter Englander, Lew Bowers, Irene Bowers

**Bureau of Parks and Recreation:** Brett Horner, Sarah Coates–Huggins, Maya Agarwal, Allan Schmidt, Emily Roth, Jenn Cairo

**Bureau of Development Services:** Kara Fioravanti, Tim Heron, Kim Tallant, Susan Ellis, Stacy Castleberry

**Bureau of Environmental Services:** Kaitlin Lovell, Paul Ketcham, Amy Chomowicz, Alice Coker, Marie Walkiewicz, Amber Clayton, Matt Burlin and Stephen Himes

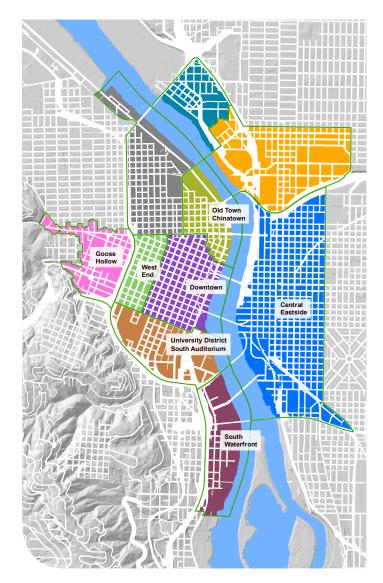
**Portland Housing Bureau:** Kurt Kreager, Javier Mena, Matthew Tschabold, Kim McCarty, Barbara Shaw, David Sheern

### Consultants

Various consultants contributed to the development of the Central City Concept Plan, three quadrant plans (North/Northeast Quadrant Plan, West Quadrant Plan, Southeast Quadrant Plan), Natural and Scenic Resources inventories, and the Bonus and Transfer Study. We are grateful for their technical assistance and for helping facilitate our advisory committee and public events.

### **Funding**

Funding for this project was provided by the City of Portland, the Portland Development Commission and Metro.







Girls sledding in the Park Blocks, 1890

# THE GREEN LAP

A 21ST CENTURY PUBLIC WORKS PROJECT FOR PORTLAND



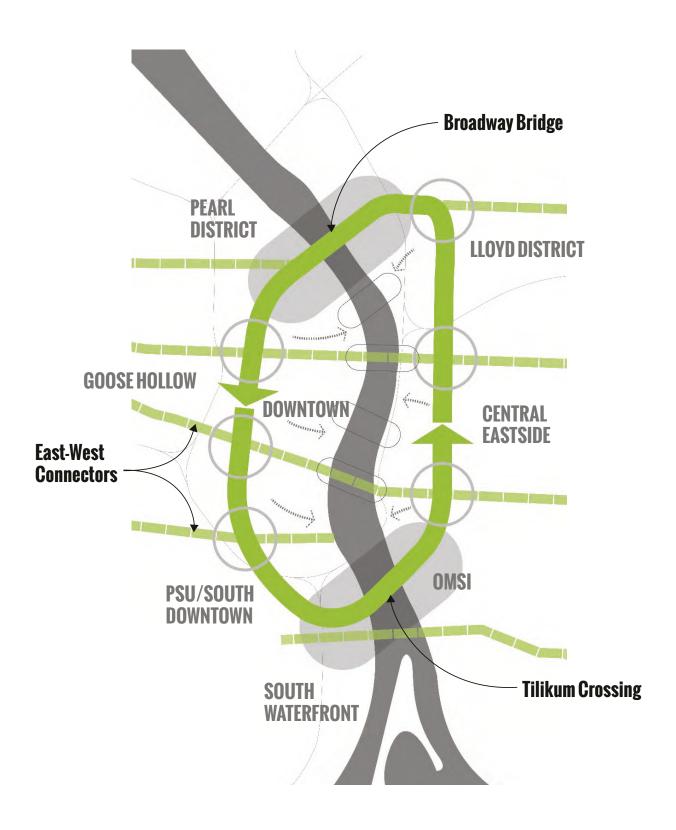




City of Portland, Oregon Charlie Hales, Mayor · Susan Anderson, Director



URBAN DESIGN STUDIO



THE GREEN LOOP CONCEPT IS A
SIX MILE LINEAR PARK THAT
INVITES RESIDENTS, EMPLOYEES,
AND VISITORS TO EXPERIENCE
PORTLAND'S CENTRAL CITY IN
AN ENTIRELY NEW WAY.

The Green Loop concept emerged as part of the Central City 2035 Plan, a partnership between the Bureau of Planning and Sustainability, Portland Parks and Recreation, Portland Bureau of Transportation and the Bureau of Environmental Services.

### THE GREEN LOOP

### THE CONCEPT 19 ...





Envisioned as an easy and smooth pathway through the Central City's parks and open spaces, the "Green Loop" is a six mile linear park that invites residents, employees and visitors to experience Portland's urban core in an entirely new way.

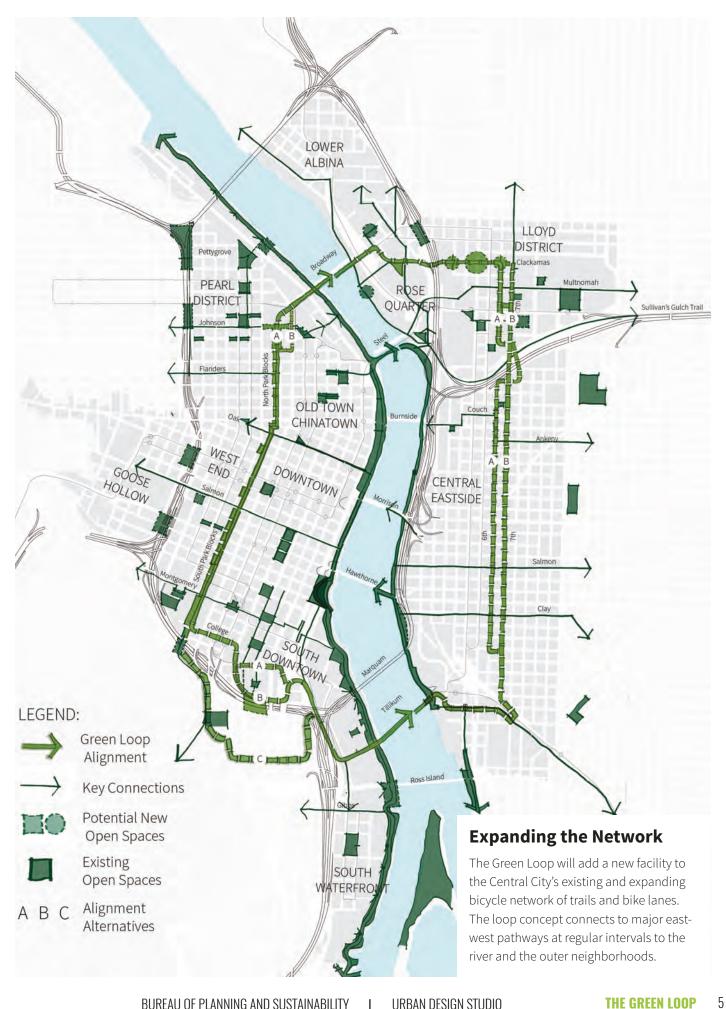
The path invites people to take a break from work, walk, run or ride among trees and in beautiful parks, enjoy restaurants and shops, or just breathe fresh air and get some exercise. On both sides of the river, people can see, touch and learn about cutting-edge technologies and fabrications, new street design, high performance buildings and experience civic works of art. For many, the Loop will become part of their regular commute from home to work in the Central City.

A signature 21st century place, completely unique to Portland and open to all, this "Central Path" embodies community aspirations to be a greener, healthier and more sustainable city. It reflects the best of Portland: people being active, living, working and visiting in the Central City, enjoying parks, trees and gardens, spending time at food carts, coffee bars, and riding bikes.


It will be our "Urban Promenade," promoting walking, jogging, biking and connecting people to light rail and streetcar as ways to get to hard-to-reach places. It will be an amenity that draws people from around the region to a different kind of recreational destination, an urban trek through the city — safe, green, active, vibrant and fun for all ages and abilities.

This "Way Around" takes advantage of existing public rights-of-way and proposes to bring new life and energy to connecting the Park Blocks, Tillikum Crossing, the Central Eastside and the Lloyd District to the Central Business District. A relatively low cost opportunity; it increases efficiency and expands access to many of the Central City's most distinctive places.

It is the next big idea in a list of innovative and collaborative successes; places that include Tom McCall Waterfront Park, Pioneer Courthouse Square and the Portland Transit Mall. Someday soon, it could well stand as the latest in a long history of wonderful examples of this community's ability to work together to bring big ideas to fruition.



## BUILDING ON SUCCESS



The Vera Katz Eastbank Esplanade

### **Intentional Street Design**

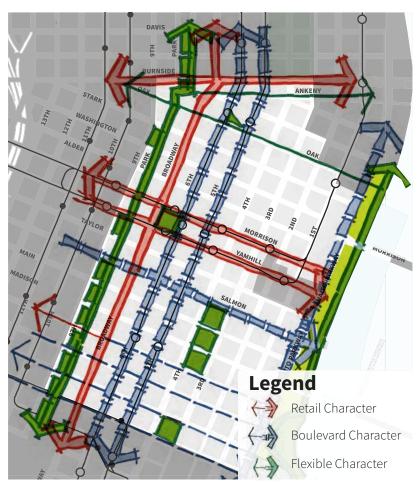
The Green Loop is part of the street hierarchy and character development concept which advocates for more diverse streets in the Central City. More intentional street design can create new urban experiences and help prioritize different functions for different streets.

### **Existing Separated Paths**

The proposed Green Loop alignments, which will enhance and add new linear parks, will add a new system to the concentration of walkers, joggers, and bikers currently most comfortable along the riverfront, through the heart of downtown and the east side of the Central City.

### Portland is a national leader in developing a culture of walking and bicycling.

Today, Portland boasts one of the nation's highest percentage of bicycle commuters with a 7.2% work commute rate in 2015, but other American cities are catching up fast. While the Central City includes numerous streets with striped bicycle lanes, it has relatively few physically separated paths and trails, mostly found along the riverfront, blocks away from the concentration of retail, businesses, and attractions. This limits Central City ridership from a large swath of less confident cyclists who are looking for a more park-like, low stress experience. While 40% of the Central City land area is made up of streets, most look and function the same and face similar challenges to accomodate all modes of transportation. The uniformity of the streets also presents wayfinding concerns for 'interested but concerned bicyclists as well as walkers and joggers who are less confident navigating in the Central City.



Downtown District Map, Central City 2035 Plan

# HEALTHY CONNECTED CITY

### **City Greenways Network**

The Green Loop serves as the hub of the network, linking the city's communities safely and directly to regional attractions and destinations. The system will provide safe and attractive pedestrian, jogging and bicycle connections between natural areas, parks, neighborhoods, schools, and commercial districts. Distinctive street design, landscaping, tree plantings, and sequences of parks along the greenways extend the experience of open spaces and nature into the streets of neighborhoods.









### ADVANCING EQUITY

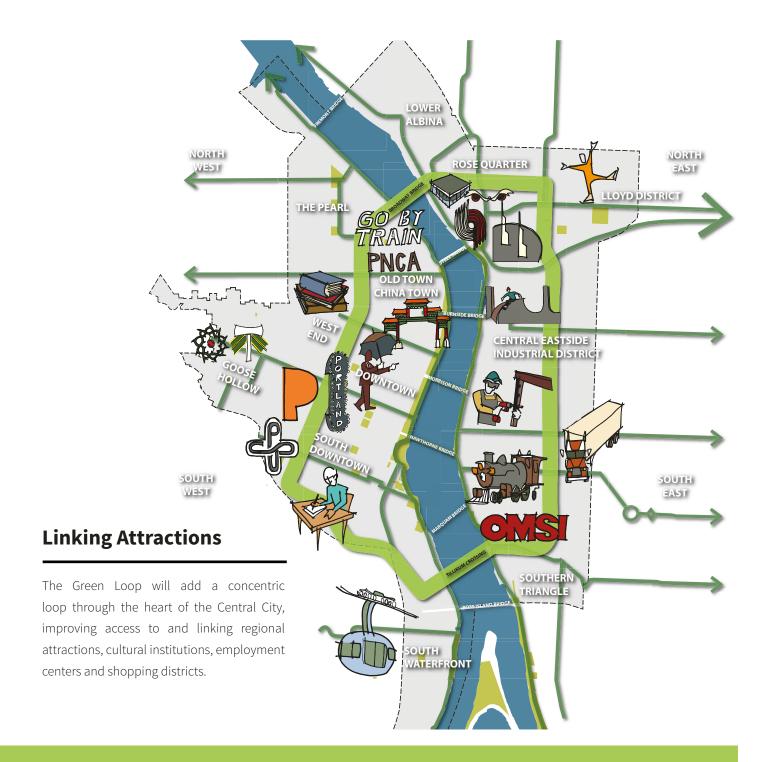
### The Green Loop will increase accessibility and activity for all Portlanders.

While Portland is projected to grow substantially over the next few decades, it is safe to say that many of Portland's major public institutions, cultural attractions and regional destinations will remain in the Central City. The Green Loop will be free to use and will help Portlanders reduce transportation costs while helping to promote a healthy lifestyle. The ways that Portlanders will use the Green Loop will be as different as the people themselves.



### **How the Loop will Advance Equity**

- Increases affordable, healthy access to Central City destinations/ attractions.
- Builds a system of facilities targeting 8-80 year old rides and accomodates all abilities.
- Provides pathways attractive to non-typical walk/bike commuters.

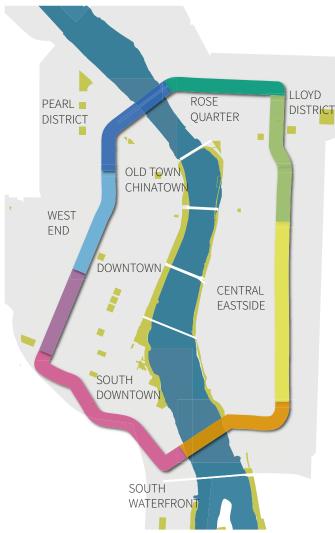


- Supports and advances community sourced design.
- Linked to transit hubs for easy connections.
- Hub of future City Greenways system, reaching all neighborhoods of Portland.

### PLACE MAKING

### The Green Loop will move through the Central City districts.

The distinct identities and conditions of each district will help inform the design and placemaking strategies for the loop's different segments, creating a variety of experiences. Pathway design, furnishings and plantings will respond to local context, helping to contribute and stregthen the distinct identities of Central City's districts from the downtown retail core to the industrial eastside to the Rose Quarter.




































BUREAU OF PLANNING AND SUSTAINABILITY

# KEY OBJECTIVES







### **Improve Health**

Promoting daily physical exercise by walking, biking or jogging into and around the Central City.

The loop concept elevates the public health of Portlanders by creating an active transportation corridor and a recreational walking and jogging route through the Central City, expanding opportunities for healthy activities to a large population of employees, visitors, and residents.

### Connect and Create Parks

Developing strong connections between existing parks and creating new ones.

The Central City features a wide variety of different open spaces, ranging from historic parks to newer designs that blend the boundary between park and street space. The Green Loop is a connected park system, providing a continuous link to open spaces and within areas of the Central City that lack public open spaces, it could catalyze the creation of future open spaces and gathering areas.

### **Support Businesses**

Bringing people closer to local businesses, employment districts, institutions and attractions.

The Green Loop works within existing infrastructure to expand transportation options for workers commuting to jobs on both sides of the Willamette River. The loop and its connections will create higher visibility for local business, stores, and shops. New examples of Portland's street furniture (benches, streetlights, water fountains, tree grates, etc.) designed and manufactured in Portland, showcase local creativity, design talent and skilled craftsmanship.







### **Increase Pathways**

Adding safer, more intuitive park-like pedestrian pathways through the Central City.

The small blocks and numerous streets of the Central City contribute to its reputation as a highly pedestrian-friendly environment. The Green Loop will be a safe, accessible path separated from vehicular traffic that connects many places that are not currently navigable, accessible, or intuitive.

### **Encourage Biking**

Increasing the amount of "Interested but Concerned" cyclists riding into the Central City.

The loop concept proposes a system of clear, physically separated routes that will provide potential new riders with greater comfort and access to more places. It will include strategies to reduce conflicts between cyclists and pedestrians and cars, offering greater safety. It builds on the bicycle infrastructure in place across the Central City and connects bridges.

### **Grow and Build Green**

Providing a local response to global climate change for future generations.

Connections and public spaces along the Green Loop will feature more large canopy trees and state of the art surface stormwater management facilities. The improved landscape will increase habitat opportunities for native species of trees, birds, and pollinators, and it will encourage more active transportation, reducing auto dependence and Portland's overall carbon emissions Building and site development along the Loop will be encouraged to contribute to a 'living laboratory' that focuses on innovative ways to improve energy performance.

### THE GREEN LOOP

## DESIGN PRINCIPLES

### Building Orientation

New development will be encouraged to orient its storefronts or building lobbies toward the Green Loop. New ground floor activity will provide greater visibility to the loop and create a safe and more vibrant environment.

### Multi-Use Path

Paths that can accomodate a variety of different active uses including walking, jogging, and biking will be a defining feature of the Green Loop. Depending on the context these uses can be clustered together or separated by greenery or other features.

### (3) Physical Separation

The Green Loop concept includes physically separated paths to minimize conflicts between cyclists, pedestrians, and vehicles. These separated corridors will create safer, more intuitive pathways through the Central City for walkers, bikers and joggers.

### (4) Connected Canopy


A key wayfinding element of the Green Loop will be a distinctive approach to trees and other green features. The character of landscape plantings will vary along different segments of the Green Loop, being responsive to adjacent needs while helping to clarify the route and improve environmental performance.

### **5** Branding/Identity

The paths and adjacent properties will feature wayfinding and environmental design tools to help residents and visitors identify where they are while reflecting the local character of the various districts that the loop moves through.

### **6** Unique Street Furnishings


Street furnishings along the Green Loop will help distinguish the path, emphasizing its linear park environment and supporting activity nodes. The specific amenities and their locations will vary with right-of-way width and the adjacent ground floor uses.



### HOW DO YOU KNOW YOU'RE ON THE GREEN LOOP?







# PRECEDENTS

### Cultural Trail - Indianapolis, IN





The Indianapolis Cultural Trail is an 8 mile bike and pedestrian path in downtown Indianapolis. The goal of the trail is to connect neighborhoods, cultural districts, and entertainment amenities while serving as the downtown hub for the city's greenway system. The path has been a catalyzing agent of economic development within the city's downtown districts, providing an estimated \$864.5 million dollars in economic impact and approximately 11,000 new jobs.

Source: http://www.indyculturaltrail.org/about

### Vester Volgade - Copenhagen, DK





Vester Voldgade has reduced vehicle traffic and increased the boulevard atmosphere with rows of trees, new open spaces, and wide promenades, making room for pedestrians and cyclists on the former high traffic road. Four lanes have been reduced to two, and a large strip of parking spaces has been removed to accomodate seating and other furnishings. Three new squares are connected physically and visually by Vester Volgade and its rows of trees and paving, which carry through to the squares themselves.

### The 606 - Chicago, Ill





The 606 Trail is a 2.7 mile recreational trail that bisects four inner city Chicago neighborhoods. Similar to New York City's High Line, the infrastructure project converted a dormant elevated freight line into a unique urban park. However, unlike the High Line, which focuses more on passive open spaces, the 606 prominent feature is a multi-use path for walkers, joggers, and cyclists. The total cost of the project was \$75 million, which was predominately provided by federal government funds to reduce traffic congestion and improve air quality in cities in addition to private donors and the local city government.

### **Brooklyn Waterfront Greenway - Brooklyn, NY**





The proposed Brooklyn Greenway will add miles of new physically separated pathways in the predominately industrial naval yards. The collaborative effort between local government and the Regional Planning Association will help residents and tourists safely connect to existing and future parks along the Brooklyn pier.

19

# PRECEDENTS







































21

# BACKGROUND & CONTEXT




### **Portland Plan**

The 2012 Portland Plan builds on extensive community involvement and envisions an equitable, healthy, educated and prosperous city that increases opportunities for all and includes a strategic plan of projects to help guide implementation. Its "Healthy Connected City" strategy describes a series of active neighborhoods, centers and signature natural areas, all connected by a comprehensive and diverse network of corridors and connections. The system of connections includes "greenways," a distinctive set of park-like corridors that are designed to encourage active transportation – walking, rolling, jogging and biking. These facilities offer a clear and different choice from the more urban, busy and transit-rich development corridors. They are intended to link people to parks, open spaces and natural resource areas.



### **Climate Action Plan**


The origins of the "green loop" concept can be traced back to larger planning initiatives that address much larger regional and societal trends and set aggressive growth and sustainability targets for the City of Portland. The 2015 Climate Action Plan set ambitious new goals for carbon and greenhouse gas reduction citywide. As transportation contributes to almost a third of the city's total generated carbon, part of the plan focuses on improvements existing movement systems and the creation of new facilities that will discourage single-occupancy auto trips. The "green loop" will create a connected system of public open spaces and connections that promote more walking, biking and transit trips, contributing to a smaller citywide carbon footprint.



### **Comprehensive Plan Update**


The 2035 Comprehensive Plan Update is a 20 year plan that sets the framework for the physical development of the city and will help implement the Portland Plan. Enhance Portland's public realm, integrate nature into the city, and link people, places, and wildlife through active transportation facilities, green infrastructure investments, urban tree canopy, and habitat connections.

BUREAU OF PLANNING AND SUSTAINABILITY




### **Central City 2035: Concept Plan**

The specific "green loop" concept was the result of work by the urban design subcommittee of the CC2035 Concept planning process during the Spring and Summer of 2012. The urban design subcommittee included members of the steering committee, representatives from city agencies and invited design professionals. The subcommittee worked through multiple urban design alternatives, exploring and evaluating different directions, before helping to develop the proposed urban design concept diagram and framework map for the CC2035 Concept Plan.



### **Central City 2035: Design Central City**

The background document for the Central City 2035 Concept Plan (CC2035) process, Design Central City Volume 1, identified three primary urban design issue areas in the Central City: the river, the east side and the public realm. The "public realm" section outlined issues facing the existing system of streets and parks, including active recreation space deficiencies, habitat opportunity areas, street homogeneity and unclear connectivity. These issues were tested and refined through a series of urban design workshops and stakeholder interviews, ultimately being finalized by the CC2035 advisory group in 2011.



### **Central City 2035: Quadrant Plans**

The North/Northeast Quadrant Plan, adopted with CC2035 in the Fall of 2012, proposed a set of new street design typologies. The intent behind the proposal was to be more intentional about the relationship of land uses and the way buildings relate to the street. Called the "Street & Development Character Concept" it proposed three types of street environments: Retail/Commercial, Boulevard and Flexible. The "green loop" would be classified as signature part of the "flexible" design type, more oriented to walking and biking, inclusive of (or linking) open space opportunities, and a strong green character.







# WHAT'S IN THE CENTRAL CITY 2035 PLAN?

**Volume 1: Goals and Policies** 

**Volume 2A: Zoning Code and Map Amendments** 

• Part 1: Central City Plan District

• Part 2: Willamette River and Trails

• Part 3: Environmental and Scenic

**Volume 2B: Transportation System Plan Amendments** 

**Volume 3A: Scenic Resources Protection Plan** 

• Part 1: Summary, Results and Implementation

• Part 2: Scenic Resources Inventory

• Part 3: Economic, Social, Environmental and Energy Analysis

Volume 3B: Willamette River Central Reach Natural Resources Protection Plan

**Volume 4: Background Materials** 

**Volume 5A: Implementation - Performance Targets and Action Plans** 

**Volume 5B: Implementation - The Green Loop** 

**Volume 6: Public Involvement**