Transportation System Plan

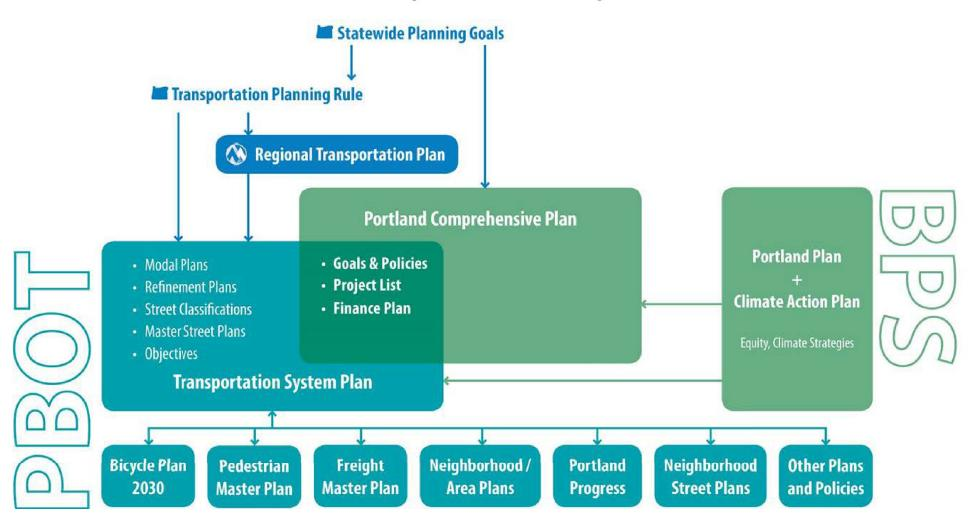
TSP Update Stage 3 - Final Stage of the TSP Update



City Council Hearing March 21, 2018



Relationship of the **Transportation System Plan** to other policies and plans





Components of the TSP

Introduction Glossary	2035 Comp. Plan	TSP Objectives	Street Classification	Transportation System Improvements
Refinement Plans and Studies	Master Street Plans	References to Modal Plans	Implementation Strategies	Autonomous Vehicle Policy Performance Measures



Components of the TSP

Street Classification Transportation Introduction 2035 Comp. Plan **TSP Objectives System Goals** Chapter 9 Improvements Policies Major Projects Glossary Chapters 2,3,4,8,9 Programs **Refinement Plans Master Street References to** Implementation **Autonomous** and Studies **Modal Plans** Plans **Strategies Vehicle Policy** Performance **Project Evaluation** Measures **Financial Plan**

Stage 1

2014-2016

Adopted June 2016



Components of the TSP Stage 1

 2014-2016
 Adopted June 2016

 Stage 2
 2015-2016
 Adopted Dec. 2016

Introduction Glossary	2035 Comp. Plan Goals Chapter 9 Policies Chapters 2,3,4,8,9	TSP Objectives Comm. Involvement, Prf. Measures, Bicycle, etc.	Street Classification Bicycle Street Design	Transportation System Improvements Major Projects Programs
Refinement Plans and Studies	Master Street Plans	References to Modal Plans	Implementation Strategies Project Evaluation Financial Plan	Automated Vehicle Policy Performance Measures

Title 17:Transportation Demand ManagementStreet Vacations

Title 33: Commercial Parking



Components of the TSPStage 12014-2016Adopted June 2016Stage 22015-2016Adopted Dec. 2016Stage 32017-2018				
Introduction	2035 Comp. Plan	TSP Objectives	Street Classification	Transportation
	Goals Chapter 9 Policies	Comm. Involvement, Prf. Measures, Bicycle, etc.	Bicycle Street Design	System Improvements: Major Projects
Glossary	Chapters 2,3,4,8,9	Geographic specific & other objectives	Transit, ER Traffic	Programs
Refinement Plans and Studies	Master Street Plans	References to Modal Plans	Implementation Strategies Codes & Standards	Connected & Automated Vehicle Policy
River District (Post Office Site)		Project Evaluation Financial Plan	Performance Measures	

Title 17:Transportation Demand ManagementStreet Vacations

Title 33: Commercial Parking



Public Participation

Discussion Draft: 120 individual comments, outreach at 30 events

What we heard:

- 1. Interest in TDM study for the West Hills
- 2. Proposed classifications on SE 20th Ave.

Proposed Draft: 15 individual comments, PSC Testimony

What we heard:

- 1. Proposed classifications on SE 20th
- 2. Mode split targets
- 3. Geographic policies and objectives



Requested Council Action

Ordinance

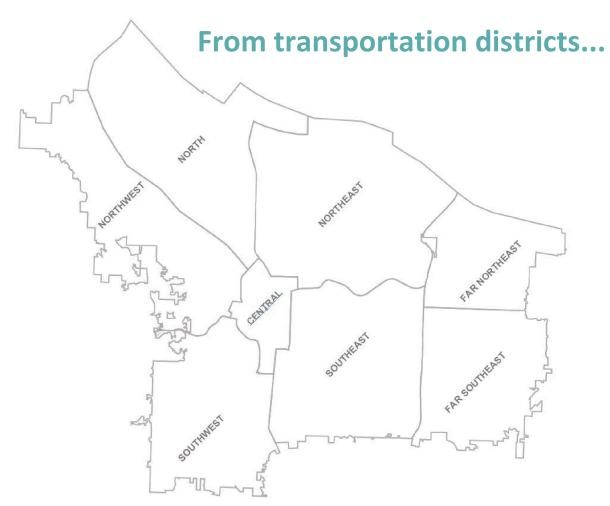
Comprehensive Plan Components Geographic Policies Objectives Street Classifications Performance Measures Connected & Automated Vehicles Master Street Plan Code Chapter 17.107 Errata

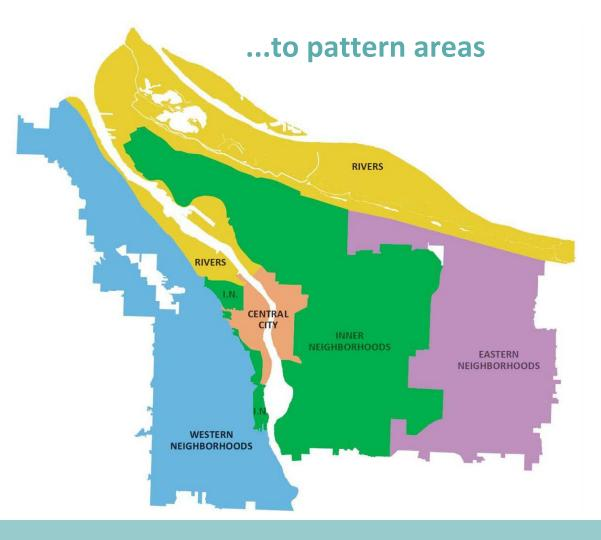
Resolution

TSP Supporting Sections Introduction Modal Master Plans Reference Glossary Implementation Strategies



Geographic Policies









To maintain consistency with Comprehensive Plan and Central City 2035:

- Objectives deleted
- Objectives elevated to sub policies
- Objectives removed to implementation strategies



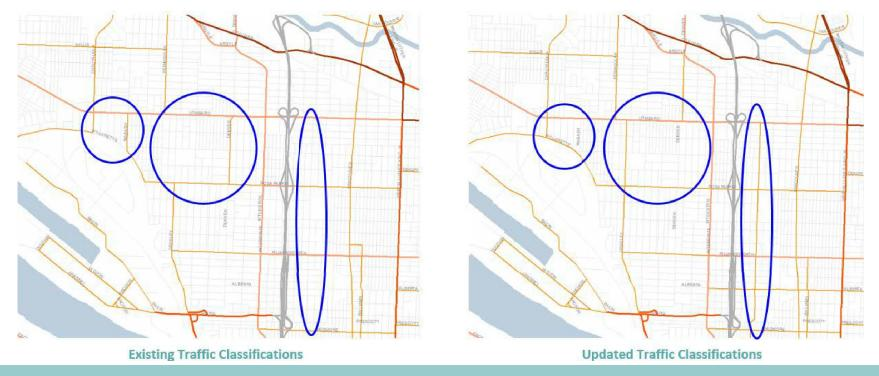
Street Classifications

- Street Classifications provide policy guidance for the desired function of streets for each mode of travel
- Traffic, Transit, and Emergency Response have been updated in TSP Stage 3
- **Bicycle** and **Street Design Classifications** were updated in TSP Stage 2 (adopted in 2016)
- Pedestrian (PedPDX) and Freight classifications will be updated as part of future Modal Master Plan updates



Street Classifications – Traffic

Traffic Classification Descriptions have been updated to emphasize Vision Zero safety goals and to clarify that traffic calming tools may be used on both Neighborhood Collectors and Local Service Streets.





Street Classifications – Transit

Transit Classification Descriptions have been updated to emphasize the need for **access to transit** improvements and transit **priority treatments** along major transit lines.



Existing Transit Classifications



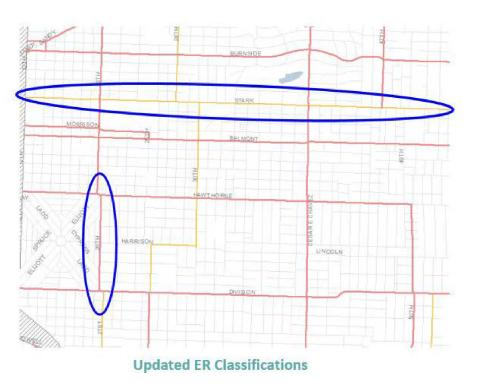
Updated Transit Classifications



Street Classifications – Emergency Response

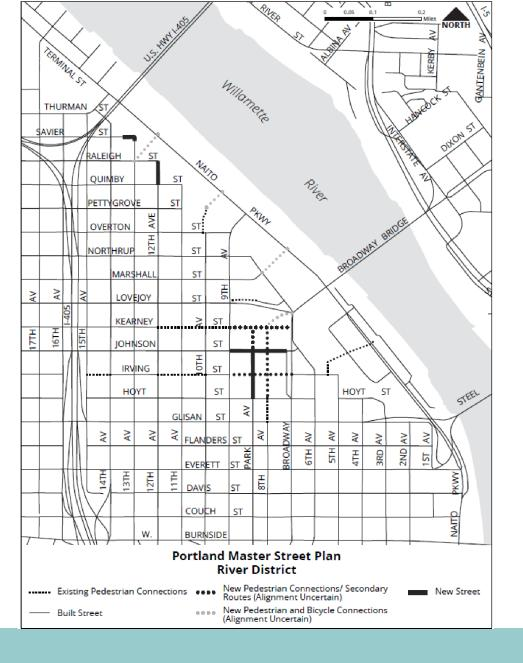
Emergency Response Descriptions have been updated to add a Secondary Response classification and to clarify the use of traffic calming devices on response routes.







River District Master Street Plan (Post Office Site)





TSP Supporting Sections

- Introduction
- Glossary
- Modal Master Plans Reference
- Implementation Strategies



Code Chapter 17.107

- Adds clarifying language to 17.107 Transportation Parking and Demand Management to specify that the multimodal TDM financial incentive in Commercial Mixed Use Zones will be published as part of an annual fee schedule.
- Specifies that rates for affordable and market-rate dwelling units are found in annual fee schedule.



Performance Measures

- Establish a new 10% work at home target
- Make explicit a "30% or less" SOV commute target
- Emphasize a 70% non-SOV mode share for "all trips"
- Add a congestion target: maintain or decrease nonfreight vehicle trips

Mode	TSP Stage 2 Commute Mode Share	TSP Stage 3 Commute Mode Share
Walk	7.5%	7.5%
Bicycle	25%	25%
Transit	25%	25%
Carpool	10%	12.5%
SOV	(30% implicit)	30% or less
Work at home	(2.5% telecommute reference in Portland Plan)	10% (calculated outside of the modal targets above)
Total	70%	100%



Connected & Automated Vehicles

- Monday's fatality in Arizona reinforces the need for **strong policy and standards**
- "Ensure that (AV's) advance Portland's...multiple transportation goals..." leading with Vision Zero
- Create strong foundation for Portland's Smart Automated Vehicle Initiative (SAVI), mandating a phased approach, **starting with testing**
- Prioritize Fleet Automated Vehicles that are Electric and Shared (FAVES)
- Manage AV use with a range of **tools**, from **curb management** to **pricing**



Connected & Automated Vehicle Policy

Updates people moving strategy - Comp Plan Policy 9.6

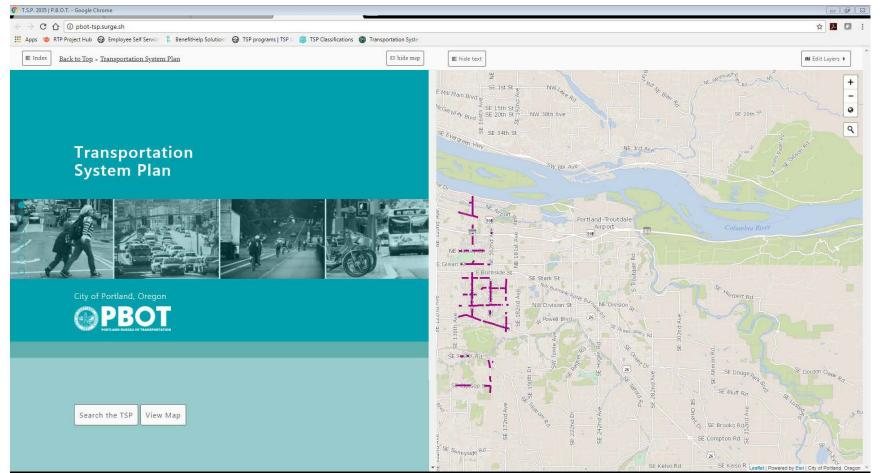
Current Policy 9.6 (adopted in Stage 2):

Walking Bicycling Transit Taxi/commercial transit/shared vehicles Zero emission vehicles Other single-occupancy vehicles **Recommended Policy 9.6:**

Walking Bicycling Transit FAVES (Fleet Automated Vehicles that are Electric and Shared) Other shared vehicles No and low occupancy vehicles



Online Document



TSP Online



Next Steps

- Today: Council Hearing
- April 11: Council Deliberations (if needed)
- May 9: Council amendments/substitutes (if needed)
- May 24: Final reading and Vote
- June 25: Effective date



Requested Council Action

Ordinance

Comprehensive Plan Components Geographic Policies Objectives Street Classifications Performance Measures Connected & Automated Vehicles Master Street Plan Code Chapter 17.107 Errata

Resolution

TSP Supporting Sections Introduction Modal Master Plans Reference Glossary Implementation Strategies



TSP3 Team

PBOT Management Art Pearce, Group Manager

Project Manager Courtney Duke

Portfolio Manager Erin Aigner (former) Peter Hurley Grant Morehead (former) Francesca Patricolo Zef Wagner

Web/Document Consultant Nik Wise

Portfolio Assistant Kevin Donohue Belén Herrera (former) Bob Kellett Kirk McEwen Taylor Phillips Shane Valle Qingyang Xie

BPS Partners Eric Engstrom Julie Ocken Sandra Wood



Thank you



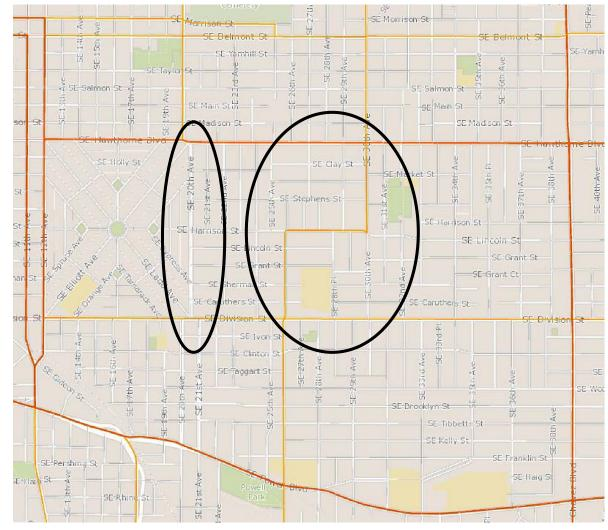
SE 20th Ave Proposed Classifications

- Traffic
 - Change from Local to Neighborhood Collector
- Emergency Response
 - Change from Minor to Secondary
- Transit
 - Keep as Transit Access Street
 - No change from current TSP



SE 20th Ave Proposed Classifications

- Acknowledges current function of street
- Allows traffic calming to be retained and upgraded in the future
- Allows 26th/Harrison/30th to change from Neighborhood Collector to Local
- Benefits Harrison Neighborhood Greenway by allowing more types of traffic calming
- Maintains adequate spacing between collector/major traffic streets

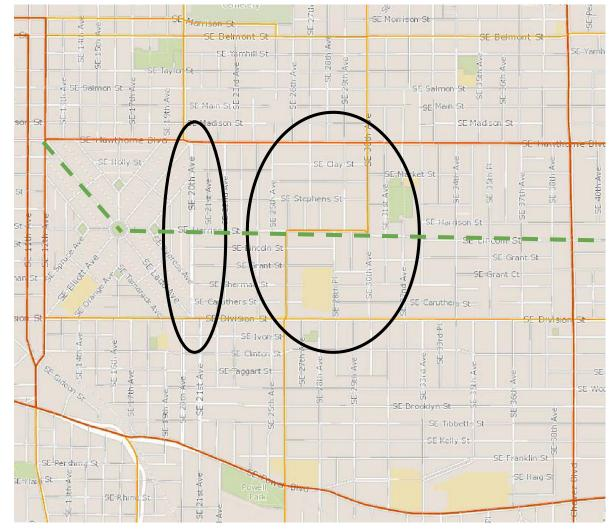


Existing Traffic Classifications



SE 20th Ave Proposed Classifications

- Acknowledges current function of street
- Allows traffic calming to be retained and upgraded in the future
- Allows 26th/Harrison/30th to change from Neighborhood Collector to Local
- Benefits Harrison Neighborhood Greenway by allowing more types of traffic calming
- Maintains adequate spacing between collector/major traffic streets

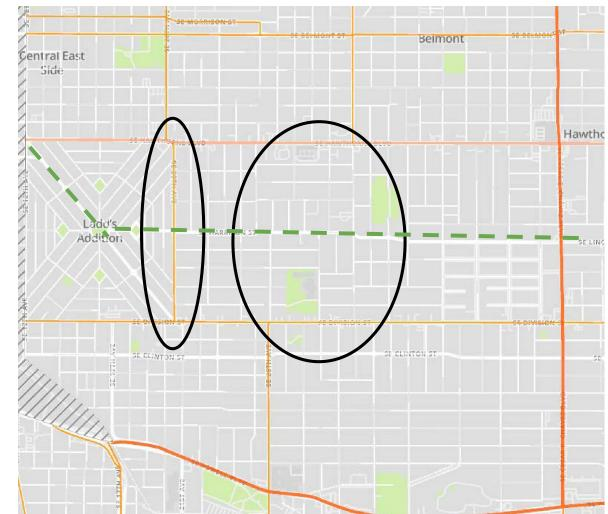


Existing Traffic Classifications



SE 20th Ave Proposed Classifications

- Acknowledges current function of street
- Allows traffic calming to be retained and upgraded in the future
- Allows 26th/Harrison/30th to change from Neighborhood Collector to Local
- Benefits Harrison Neighborhood Greenway by allowing more types of traffic calming
- Maintains adequate spacing between collector/major traffic streets



Proposed Traffic Classifications



SE 20th Ave Proposed Classifications Traffic

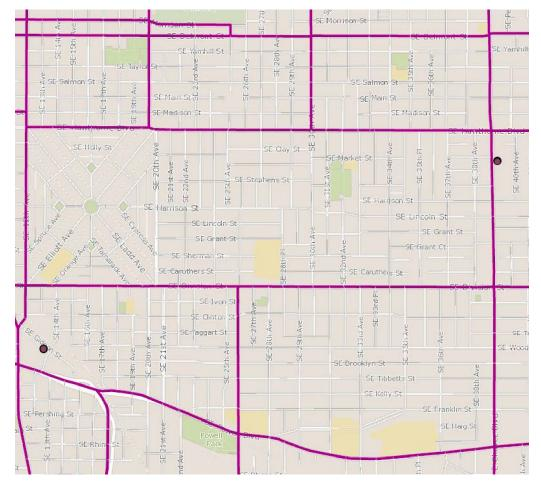


SE 26th Ave

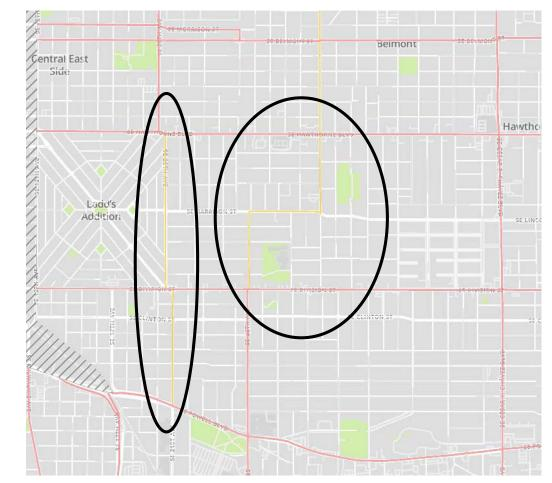
SE 20th Ave



SE 20th Ave Proposed Classifications Emergency Response



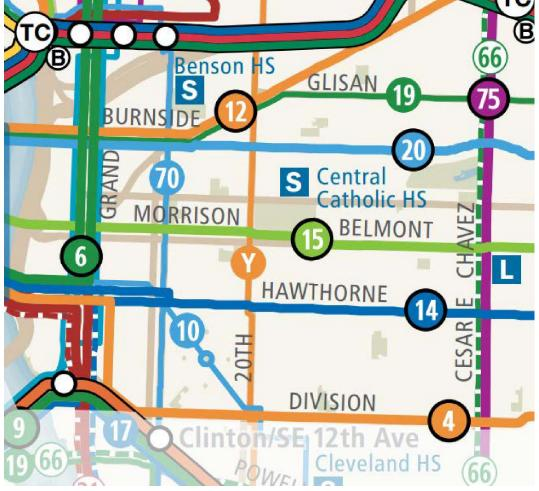
Existing ER Classifications



Proposed ER Classifications

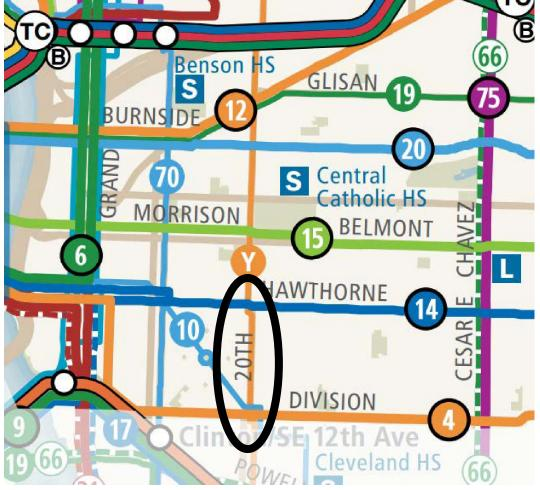


SE 20th Ave Proposed Classifications Transit





SE 20th Ave Proposed Classifications Transit





TSP Consent Decision Matrix

- 14 items on TSP3 Consent Decision Matrix
- Typos
- Staff changes in response to public comment
- Staff changes in response to PSC comment
- Staff changes in response to management direction



PSC Actions Today

- TSP3 Proposed Draft
- TSP3 Consent Decision Matrix
- Removal and modifications of objectives (other than classifications) from TSP2
- Any amendments from PSC
- Letter of Support to City Council



PSC Recommendations

1. City Council adopt the Transportation System Plan and Comp Plan Amendments as directed and outlined in the decision matrix and minutes from the October 24, 2017 meeting and reflected in the TSP Stage 3 Recommended Draft.

2. The City should take a leadership role on work-at-home trip avoidance by becoming an employer of choice, and make work-at-home opportunities (full week or partial week) available in all bureaus for all positions where appropriate.

3. PBOT seek resources and prepare an action plan for achieving 70 percent (or greater) non-SOV mode share and adopted Vehicle Miles Traveled (VMT) targets. The plan should include:

• Current (baseline) mode share and VMT data, along with interim modal share and VMT targets, such as for 5 and 10 years.

• A Transit Master Plan for the City of Portland indicating how to achieve 25 percent transit mode share in partnership with TriMet.



Public Comment Facts

Discussion Draft

- Open 64 days (May 19 July 21)
- 5 emails to 1,824 interested parties
- Outreach at 30 events across the city: from the Multnomah Arts Center and Kenton Firehouse, to the Rosewood Initiative and JAMS Space
- Over 120 individual comments received during the Discussion Draft (some with multiple signatories)
- Briefing + consultation PBOT advisory committees

Proposed Draft

- 3 emails to 1,824 interested parties
- 823 legislative notices mailed
- 10 hard copies distributed to coalitions + interested parties
- 1 additional outreach event
- Over 15 individual comments received during the Proposed Draft (some with multiple signatories)

