From: Grethe Larson

To: <u>Council Clerk – Testimony</u>

Cc: "ACNA"; grethelarson@comcast.net; "Cindy Jackson"; "Debbie Griffin"

Subject: FW: Opportunity to Support TSDC Project #90062.1 **Date:** Thursday, September 21, 2017 7:38:11 AM

Attachments: Arnold Creek Neighborhood Association Transportation Funding Priorities (2).pdf

ACNA Transportation Funding Priorities Supporting Maps and Information.docx

Approved ACNA letter for Far SW Connectivity.docx

Importance: High

As a follow up to the earlier submittal on 9/11/2017, the attached ACNA letter [captioned Approved ACNA letter for Far SW Connectivity.docx] has been approved by the Arnold Creek Neighborhood Association Board of Directors at its September 12th Board meeting. Please use this letter instead of the draft, unapproved letter provided earlier.

Grethe Larson Arnold Creek Neighborhood Association Co President

From: Grethe Larson [mailto:grethelarson@comcast.net]

Sent: Monday, September 11, 2017 8:57 AM

To: cctestimony@portlandoregon.gov **Cc:** 'ACNA' crident@arnoldcreek.org>

Subject: Opportunity to Support TSDC Project #90062.1

Importance: High

TO WHOM IT MAY CONCERN:

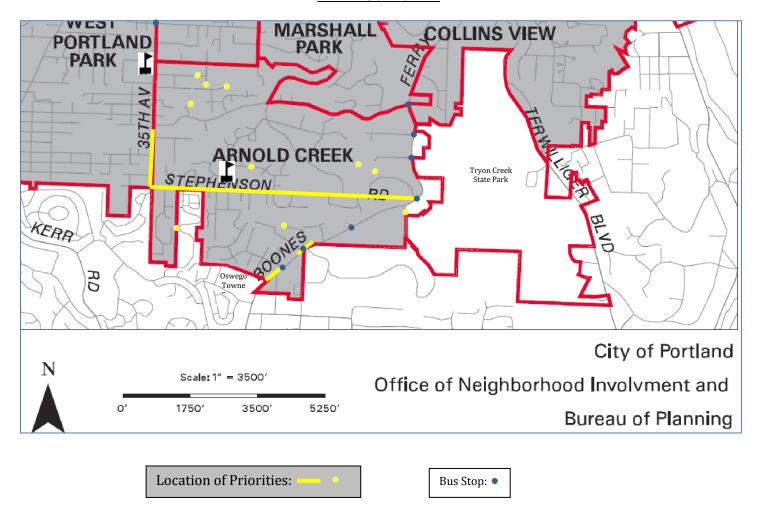
I am the co President of the Arnold Creek Neighborhood Association [ACNA]. For decades our neighborhood has sought improved infrastructure in our neighborhood, stormwater management, safe routes to schools, local services, public transportation throughout our neighborhood, and overall improved connectivity. We have sent letters to the City requesting sidewalks and improved connectivity from SW Boones Ferry Road, along Stephenson to 35th. In December of 2016 we sent a list of priorities [attached]. In May of 2016 we requested traffic calming measures along Stephenson and also a lower speed. [attached].

While I cannot speak on behalf of the ACNA at this time because we have not had a Board meeting since last spring my co President and I do intend to present the attached DRAFT letter to the ACNA Board for approval at a future Board meeting.

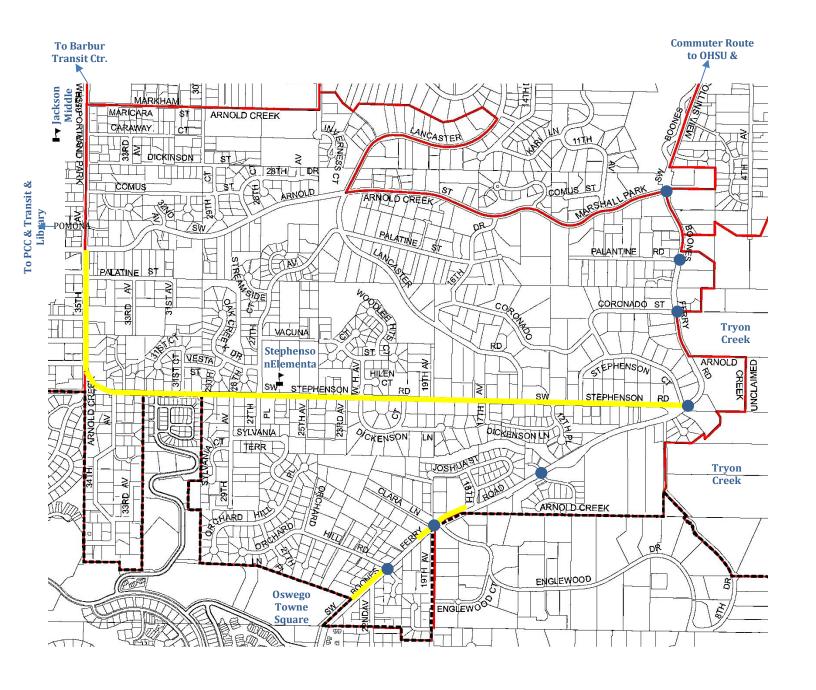
Grethe Larson
Co President
Arnold Creek Neighborhood Association

Supporting Maps and Information (9 pages)

MAP 1. OVERVIEW:

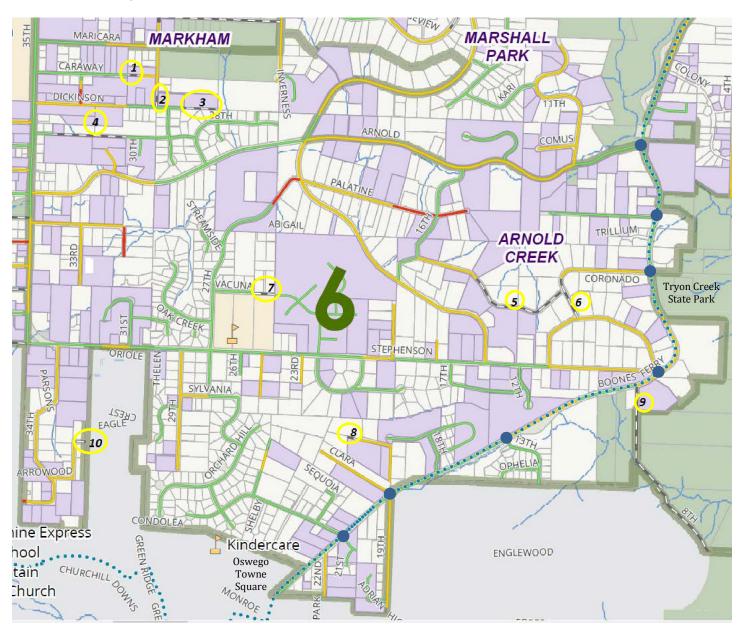


MAP2. EXTENDED SHOULDERS, SIDEWALKS, BIKELANES, ETC.:



MAP 3. RIGHTS OF WAY:

The picture below was snipped from the Portland Street Surfaces map¹. Ten (10) rights of way were identified. They are indicated on the snip and described in further detail in the table below.




¹ The rights of way segments within Arnold Creek neighborhood that are impassable to motorized vehicles, but not necessarily to pedestrians, are identified on the "Portland Street Surfaces" map; this map is an 80 MB PDF file available at: www.portland.oregon.gov - services menu - local improvement districts. The map uses the following signature for these segments:

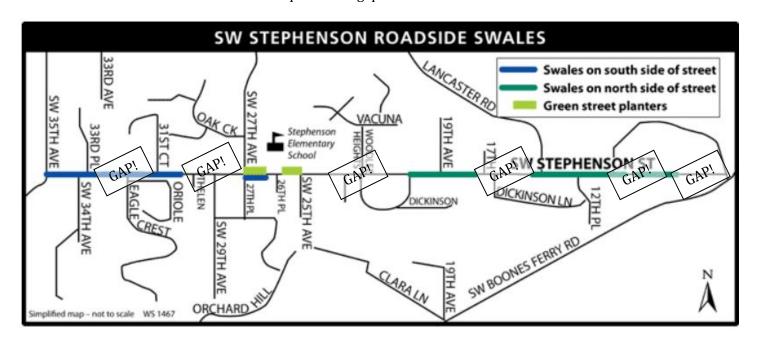
Number				
On Map 3	Street Name	In use?	Future potential?	Notes
1	Caraway St.	Yes	Yes, continue use	Improve tilt
2	30 th Ave.	Yes	Yes, continue use	Improve steps
3	Dickinson St.	No	Yes	Could connect to future environmental tract developed from 10701 SW 25 th property and from there to Maricara Natural Area
4	Comus St.	No	Yes	Alternative, safer, route to 35 th Ave. than Arnold St.; competes with Dickinson St. for this status
5	Coronado St.	Yes	Yes	Good connector to transit on Boones Ferry Rd. and Boones Ferry entrance to Tryon Creek State Park
6	Coronado Ct.	Yes	Yes, continue use	Part of SW Urban Trails (shown on Urban Trails map). Surface of northern end soggy in wet season – should be improved
7	Vacuna St.	No	Yes, particularly for biking	North of school grounds. A shorter connector than path on school grounds.
8	Boones Ferry Ln.	No	No	-
9	8 th Ave.	No	Yes	Connect to Tryon Creek State Park; nearest existing trail in park is currently ~1,000 feet away
10	33 rd Ave.	Yes	Yes, continue use	Existing demand trail connects to Eagle Crest Dr. through ~75 feet of Residential Land owned by Eagle Crest Apts of Oregon Ltd.

OTHER SUPPORTING INFORMATION:

Picture of typical shoulder on main artery in Arnold Creek Neighborhood - pretty, but not very safe for walkers and bikers



MAP4. Stephenson – gaps in extended shoulders:



Stephenson extended shoulders between Lancaster Rd. and $19^{\rm th}$ Ave - great for parking!?

Collapsed swale edge between Thelen and 31st





 $Most\ Dangerous\ Section\ of\ 35^{th}\ Ave-between\ Coronado\ and\ Arnold\ Streets-looking\ North$



SW 35^{th} Ave. - looking south from intersection with Arnold St. towards Buddington Street



"Town Center"



3 monroe parkway lake oswego, or 97035 503-533-8015 get directions

STORE DIRECTORY

Store Name / Address / Phone	Location	Store Name / Address / Phone	Location
Artistic Nails 3 Monroe Parkway 503-699-4174	Suite 100L	KinderCare 11 Monroe Parkway 503-636-4077	Suite 2011
Chase Bank 7 Monroe Parkway 503-635-0008	Suite 407A	<u>Lake Oswego Dental Centre</u> 9 Monroe Parkway 503-635-3431	Suite 300C
Columbia Sportswear 3 Monroe Parkway 503-636-6593	Suite 100H	Lake Oswego DMV 3 Monroe Parkway 503-299-9999	Suite 300D
Elements Therapeutic Massage 3 Monroe Parkway 503-387-3205	Suite 100U	Mud Bay 3 Monroe Parkway 503-387-5659	Suite 100W
Flying Pie Pizza 3 Monroe Parkway 503-675-7377	Suite 100S	New Seasons Market 3 Monroe Parkway 503-496-1155	Suite 100R
GNC 3 Monroe Parkway 503-675-2710	Suite 300T	Parkway Veterinary Hospital 3 Monroe Parkway 503-636-2102	Suite 100Y
Great Clips 3 Monroe Parkway 503-635-1044	Suite 100Q	PostalAnnex+ 3 Monroe Parkway 503-635-3830	Suite 100P
Hanna Andersson 7 Monroe Parkway 503-697-1953	Suite 407B	Sport Clips Haircuts 3 Monroe Parkway 503-303-4918	Suite 300G
Insurance West 3 Monroe Parkway 503-360-9757	Suite 300F	Starbucks 3 Monroe Parkway 503-675-9097	Suite 100Z2
Jenny Craig Weight Loss Center 3 Monroe Parkway 503-635-5287	Suite 100M	Trios' Studio 3 Monroe Parkway 503-496-1285	Suite 100l
<u>Jersey Mike's Subs</u> 3 Monroe Parkway 503-594-7335	Suite 300E	World Champion Taekwondo 3 Monroe Parkway 503-534-3029	Suite 100K
JW Wireless/Verizon Wireless 3 Monroe Parkway (503) 342-6071	Suite 100Z1	Yodelish 3 Monroe Parkway 503-305-6574	Suite 1000

APPROVED BY THE ACNA BOARD

The Arnold Creek Neighborhood Association strongly supports the SW 34th/35th & Stephenson:
Opportunity to Support TSDC Project #90062.1 that begins to provide infrastructure improvements. After we learn more details of the project at our October ACNA meeting, the Association can respond more fully to the project.

We support this project for the following reasons:

- Overall infrastructure is lacking for far southwest.
- Stormwater management needs addressing and is fundamental to long term road viability.
- Need Safe routes
 - for neighborhoods, schools, local services, public transportation for all populations (school age kids, parent, neighbors, elder population living in foster care homes in the area, bikers)
 - Important because density growth will Increase traffic (e.g. currently there are 28 new construction projects)
 - Current connectivity is SW 35th and SW Stephenson which are dangerous streets
- Overall connectivity for outer SW Portland including to the 4 schools (Sylvania PCC, Marquam, Stephenson and Jackson Middle) is lacking

Consideration is needed for flexible and creative solutions such as:

- Trails for connectivity in conjunction with sidewalks
- Flexibility in City standards and permitting process
- o Grants and additional sources of funding in addition to City funding
- Approaches for maintenance of unimproved City streets
- Leverage teaching entities such as Portland Community College and PSU for solution ideas

This project would require investment, collaboration and coordination between various agency stakeholders. Potential involvement also for Portland Parks and SW Trails PDX to consider connecting trails and sidewalks to get safe routes through the neighborhoods and schools. There are many agencies we have identified that may need to be involved.

Investment by all City stakeholders and cost containment in a low-density neighborhood is key in the development of solutions. The Arnold Creek Neighborhood Association strongly supports this initial SW 34th/35th & Stephenson Project: Opportunity to Support TSDC Project #90062.1.



19 December 2016

RE: Arnold Creek Neighborhood Association transportation funding priorities

Dear Mr. Lear, Mr. Szigethy, and Mr. Newlands

After careful consideration, the Arnold Creek Neighborhood Association (ACNA) presents the following priorities for funding transportation projects in the Arnold Creek Neighborhood. To achieve the overarching goal of providing safe pedestrian access to essential destinations and services, we respectfully ask that the City of Portland consider these priorities, supported by the ACNA general membership and approved by the ACNA Board of Directors.

- 1. <u>SW Stephenson Street and 35th Avenue [from Boones Ferry Road to Jackson Middle School][See</u> Maps 1 and 2]
 - a. Improve extended shoulder
 - Eliminate gaps; extend sidewalks or improve/make extended shoulder contiguous
 - · Traffic calming reduction of 35 MPH speed limit
 - Minimize encroachments
 - Improve structural support of shoulder
 - b. Provide pedestrian/bicycle facilities to and through intersection with SW Boones Ferry Road
 - c. Provide pedestrian/bicycle facilities to and through intersection with SW 35th Avenue

Rationale: These requests provide much needed pedestrian/bicycle safety along narrow rural type roadways to Jackson Middle School, Stephenson Elementary School, school bus stops, access to the Barbur Transit Center, and transit stops at SW Stephenson and Boones Ferry Road, SW Pomona and Capitol Highway, and SW 35th and Huber.

Discussion: This priority proposes continuous sidewalks or extended shoulder and bicycle lanes along SW 35th Avenue between SW Pomona and SW Stephenson Street and along SW Stephenson Street between SW 35th Avenue and SW Boones Ferry Road. It is needed to provide safe access to neighborhood schools (Stephenson Elementary and Jackson Middle), school bus stops, transit bus stops (the only bus route is along SW Boones Ferry Road) and to the Barbur Transit Center. The recent project for bio-swales and extended shoulders contains several gaps with no swales or extended shoulders and narrow extended shoulders, resulting in a disjointed project which creates safety issues for pedestrians and bicyclists along this narrow roadway.



2. SW Boones Ferry Road [See Maps 2 and 4]

- a. Provide pedestrian/bicycle access to Town Center (Oswego Towne Square) ---along Boones
 Ferry Road, south of SW Orchard Hill Road to City Boundary (approximately 425 feet)
- Provide pedestrian/bicycle access to Tryon Creek State Park, transit and Town Center along Boones Ferry Road, south from SW Englewood Drive to SW Orchard Hill Road (approximately 800 feet)

Rationale: Fulfillment of these requests would provide safe pedestrian and bicycle access to a Town Center (Oswego Towne Square) shopping area with a grocery store, services, restaurants, retail stores, DMV, and offices. Safe pedestrian and bicycle access to Tryon Creek State Park and numerous transit stops along Boones Ferry Road would also be accomplished.

Discussion: These small projects have the potential for big returns. Adding just 425 feet and 800 feet of sidewalk and bicycle lanes would provide safe access for residents to the nearest commercial hub and shopping area, located on the Portland and Lake Oswego city boundary. Boones Ferry Road is a busy, commuter route with increasing traffic and a speed limit of 35 MPH. Pedestrians and bicyclists use these narrow sections of winding, two-lane Boones Ferry Road and share the same pavement with cars travelling at moderately high speeds. Constructing these short stretches of sidewalk and bicycle lanes would reduce the real and serious threat of car/pedestrian collisions and significantly improve neighborhood safety and livability.

3. Unimproved Public Rights of Way [See Map 3 and listing]

Improve or further develop unimproved public rights of way in ACNA boundaries

Rationale: This request provides alternate routes for pedestrians to get to essential destinations and services and, with simple improvements, to allow pedestrians to avoid walking along roadways that do not have pedestrian facilities.

Discussion: Within Arnold Creek Neighborhood there are 10 unimproved public rights of way which are impassable to motorized vehicles. Some are short, a block or less, and some are several blocks long. At a low cost these rights of way could be improved for walking and provide valuable, safe, alternative connectors to transit, area schools, parks, like Maricara Natural Area in an adjacent neighborhood, Tryon Creek State Park, and other destinations.

Just a few decades ago, the Arnold Creek neighborhood was a relatively rural area. However, after annexation in the 1970's, substantial infill development and population growth followed in the 1980's and 1990's and continues to this day. The result has been infrastructure deficiencies, substandard



roads, very few pedestrian/bicycle pathways, limited and deficient public transit access, no parks, connectivity issues and general unsafe conditions for pedestrians and bicyclists. The priorities set forth above would vastly improve the dangerous locations and situations that pedestrians, students and bicyclists contend with every day in the Arnold Creek neighborhood. Our residents need and deserve safe access to shopping, transit and schools and our three top priority projects fulfill these very basic needs.

We appreciate your consideration of these projects as funding is available for safe routes to school, SW in Motion [SWIM], and gas tax revenues for the Fixing our Streets program. This priority list would allow for a phased approach as the requests are modular and could be accomplished over time. We welcome your inquiries for any additional information as you evaluate our priorities and requests. Please let us know other city officials who should be copied on this letter.

Very truly yours,

Grethe A. Larson and Debbie Griffin

Co Presidents, Arnold Creek Neighborhood Association

cc: Sylvia Bogert, Executive Director of SWNI

David Martin, SWNI Transportation Chair

Hans Steuch, ACNA Transportation Chair

Kathryn Daly, ACNA Transportation Committee member

Guthe Laisen Debbie gruffin

From: Grethe Larson

To: <u>Council Clerk – Testimony</u>

Cc: grethelarson@comcast.net; "ACNA"; "Cynthia Jackson"; "Debbie Griffin"

Subject: FW: Opportunity to Support TSDC Project #90062.1 **Date:** Thursday, September 21, 2017 7:35:06 AM

Attachments: Arnold Creek Neighborhood Association Transportation Funding Priorities (2).pdf

ACNA Transportation Funding Priorities Supporting Maps and Information.docx

Approved ACNA letter for Far SW Connectivity.docx
Approved ACNA letter for Far SW Connectivity.docx

Importance: High

Earlier Arnold Creek Neighborhood submitted a statement of support for portions of the TSDC Project. Please replace the earlier submittal with this submittal. The September 11th submittal included a 'draft' unapproved letter from ACNA. The new attachment labelled "Approved ACNA letter for Far SW Connectivity.docx" has been approved by the Arnold Creek Neighborhood Association Board of Directors at a Board meeting on September 12th. Please replace the earlier submittal from ACNA dated September 11, 2017 with this submittal. All 3 attachments have been approved and adopted by ACNA.

Grethe Larson Arnold Creek Neighborhood Association [ACNA] Co President

From: Grethe Larson [mailto:grethelarson@comcast.net]

Sent: Monday, September 11, 2017 8:57 AM

To: cctestimony@portlandoregon.gov **Cc:** 'ACNA' president@arnoldcreek.org>

Subject: Opportunity to Support TSDC Project #90062.1

Importance: High

TO WHOM IT MAY CONCERN:

I am the co President of the Arnold Creek Neighborhood Association [ACNA]. For decades our neighborhood has sought improved infrastructure in our neighborhood, stormwater management, safe routes to schools, local services, public transportation throughout our neighborhood, and overall improved connectivity. We have sent letters to the City requesting sidewalks and improved connectivity from SW Boones Ferry Road, along Stephenson to 35th. In December of 2016 we sent a list of priorities [attached]. In May of 2016 we requested traffic calming measures along Stephenson and also a lower speed. [attached].

While I cannot speak on behalf of the ACNA at this time because we have not had a Board meeting since last spring my co President and I do intend to present the attached DRAFT letter to the ACNA Board for approval at a future Board meeting.

Grethe Larson
Co President
Arnold Creek Neighborhood Association



19 December 2016

RE: Arnold Creek Neighborhood Association transportation funding priorities

Dear Mr. Lear, Mr. Szigethy, and Mr. Newlands

After careful consideration, the Arnold Creek Neighborhood Association (ACNA) presents the following priorities for funding transportation projects in the Arnold Creek Neighborhood. To achieve the overarching goal of providing safe pedestrian access to essential destinations and services, we respectfully ask that the City of Portland consider these priorities, supported by the ACNA general membership and approved by the ACNA Board of Directors.

- 1. <u>SW Stephenson Street and 35th Avenue [from Boones Ferry Road to Jackson Middle School][See</u> Maps 1 and 2]
 - a. Improve extended shoulder
 - Eliminate gaps; extend sidewalks or improve/make extended shoulder contiguous
 - · Traffic calming reduction of 35 MPH speed limit
 - Minimize encroachments
 - Improve structural support of shoulder
 - b. Provide pedestrian/bicycle facilities to and through intersection with SW Boones Ferry Road
 - c. Provide pedestrian/bicycle facilities to and through intersection with SW 35th Avenue

Rationale: These requests provide much needed pedestrian/bicycle safety along narrow rural type roadways to Jackson Middle School, Stephenson Elementary School, school bus stops, access to the Barbur Transit Center, and transit stops at SW Stephenson and Boones Ferry Road, SW Pomona and Capitol Highway, and SW 35th and Huber.

Discussion: This priority proposes continuous sidewalks or extended shoulder and bicycle lanes along SW 35th Avenue between SW Pomona and SW Stephenson Street and along SW Stephenson Street between SW 35th Avenue and SW Boones Ferry Road. It is needed to provide safe access to neighborhood schools (Stephenson Elementary and Jackson Middle), school bus stops, transit bus stops (the only bus route is along SW Boones Ferry Road) and to the Barbur Transit Center. The recent project for bio-swales and extended shoulders contains several gaps with no swales or extended shoulders and narrow extended shoulders, resulting in a disjointed project which creates safety issues for pedestrians and bicyclists along this narrow roadway.



2. SW Boones Ferry Road [See Maps 2 and 4]

- a. Provide pedestrian/bicycle access to Town Center (Oswego Towne Square) ---along Boones
 Ferry Road, south of SW Orchard Hill Road to City Boundary (approximately 425 feet)
- Provide pedestrian/bicycle access to Tryon Creek State Park, transit and Town Center along Boones Ferry Road, south from SW Englewood Drive to SW Orchard Hill Road (approximately 800 feet)

Rationale: Fulfillment of these requests would provide safe pedestrian and bicycle access to a Town Center (Oswego Towne Square) shopping area with a grocery store, services, restaurants, retail stores, DMV, and offices. Safe pedestrian and bicycle access to Tryon Creek State Park and numerous transit stops along Boones Ferry Road would also be accomplished.

Discussion: These small projects have the potential for big returns. Adding just 425 feet and 800 feet of sidewalk and bicycle lanes would provide safe access for residents to the nearest commercial hub and shopping area, located on the Portland and Lake Oswego city boundary. Boones Ferry Road is a busy, commuter route with increasing traffic and a speed limit of 35 MPH. Pedestrians and bicyclists use these narrow sections of winding, two-lane Boones Ferry Road and share the same pavement with cars travelling at moderately high speeds. Constructing these short stretches of sidewalk and bicycle lanes would reduce the real and serious threat of car/pedestrian collisions and significantly improve neighborhood safety and livability.

3. Unimproved Public Rights of Way [See Map 3 and listing]

Improve or further develop unimproved public rights of way in ACNA boundaries

Rationale: This request provides alternate routes for pedestrians to get to essential destinations and services and, with simple improvements, to allow pedestrians to avoid walking along roadways that do not have pedestrian facilities.

Discussion: Within Arnold Creek Neighborhood there are 10 unimproved public rights of way which are impassable to motorized vehicles. Some are short, a block or less, and some are several blocks long. At a low cost these rights of way could be improved for walking and provide valuable, safe, alternative connectors to transit, area schools, parks, like Maricara Natural Area in an adjacent neighborhood, Tryon Creek State Park, and other destinations.

Just a few decades ago, the Arnold Creek neighborhood was a relatively rural area. However, after annexation in the 1970's, substantial infill development and population growth followed in the 1980's and 1990's and continues to this day. The result has been infrastructure deficiencies, substandard



roads, very few pedestrian/bicycle pathways, limited and deficient public transit access, no parks, connectivity issues and general unsafe conditions for pedestrians and bicyclists. The priorities set forth above would vastly improve the dangerous locations and situations that pedestrians, students and bicyclists contend with every day in the Arnold Creek neighborhood. Our residents need and deserve safe access to shopping, transit and schools and our three top priority projects fulfill these very basic needs.

We appreciate your consideration of these projects as funding is available for safe routes to school, SW in Motion [SWIM], and gas tax revenues for the Fixing our Streets program. This priority list would allow for a phased approach as the requests are modular and could be accomplished over time. We welcome your inquiries for any additional information as you evaluate our priorities and requests. Please let us know other city officials who should be copied on this letter.

Very truly yours,

Grethe A. Larson and Debbie Griffin

Co Presidents, Arnold Creek Neighborhood Association

cc: Sylvia Bogert, Executive Director of SWNI

David Martin, SWNI Transportation Chair

Hans Steuch, ACNA Transportation Chair

Kathryn Daly, ACNA Transportation Committee member

Guthe Laisen Debbie gruffin

APPROVED BY THE ACNA BOARD

The Arnold Creek Neighborhood Association strongly supports the SW 34th/35th & Stephenson:
Opportunity to Support TSDC Project #90062.1 that begins to provide infrastructure improvements. After we learn more details of the project at our October ACNA meeting, the Association can respond more fully to the project.

We support this project for the following reasons:

- Overall infrastructure is lacking for far southwest.
- Stormwater management needs addressing and is fundamental to long term road viability.
- Need Safe routes
 - for neighborhoods, schools, local services, public transportation for all populations (school age kids, parent, neighbors, elder population living in foster care homes in the area, bikers)
 - Important because density growth will Increase traffic (e.g. currently there are 28 new construction projects)
 - Current connectivity is SW 35th and SW Stephenson which are dangerous streets
- Overall connectivity for outer SW Portland including to the 4 schools (Sylvania PCC, Marquam, Stephenson and Jackson Middle) is lacking

Consideration is needed for flexible and creative solutions such as:

- Trails for connectivity in conjunction with sidewalks
- Flexibility in City standards and permitting process
- o Grants and additional sources of funding in addition to City funding
- Approaches for maintenance of unimproved City streets
- Leverage teaching entities such as Portland Community College and PSU for solution ideas

This project would require investment, collaboration and coordination between various agency stakeholders. Potential involvement also for Portland Parks and SW Trails PDX to consider connecting trails and sidewalks to get safe routes through the neighborhoods and schools. There are many agencies we have identified that may need to be involved.

Investment by all City stakeholders and cost containment in a low-density neighborhood is key in the development of solutions. The Arnold Creek Neighborhood Association strongly supports this initial SW 34th/35th & Stephenson Project: Opportunity to Support TSDC Project #90062.1.

APPROVED BY THE ACNA BOARD

The Arnold Creek Neighborhood Association strongly supports the SW 34th/35th & Stephenson:
Opportunity to Support TSDC Project #90062.1 that begins to provide infrastructure improvements. After we learn more details of the project at our October ACNA meeting, the Association can respond more fully to the project.

We support this project for the following reasons:

- Overall infrastructure is lacking for far southwest.
- Stormwater management needs addressing and is fundamental to long term road viability.
- Need Safe routes
 - for neighborhoods, schools, local services, public transportation for all populations (school age kids, parent, neighbors, elder population living in foster care homes in the area, bikers)
 - Important because density growth will Increase traffic (e.g. currently there are 28 new construction projects)
 - Current connectivity is SW 35th and SW Stephenson which are dangerous streets
- Overall connectivity for outer SW Portland including to the 4 schools (Sylvania PCC, Marquam, Stephenson and Jackson Middle) is lacking

Consideration is needed for flexible and creative solutions such as:

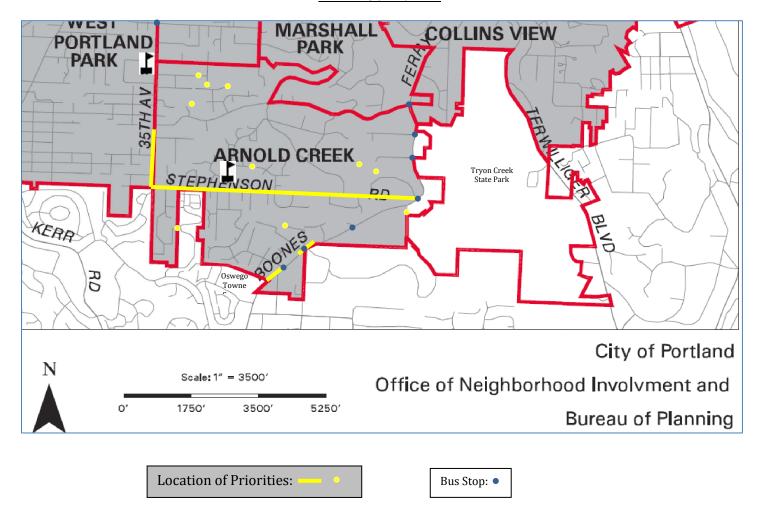
- Trails for connectivity in conjunction with sidewalks
- Flexibility in City standards and permitting process
- o Grants and additional sources of funding in addition to City funding
- Approaches for maintenance of unimproved City streets
- Leverage teaching entities such as Portland Community College and PSU for solution ideas

This project would require investment, collaboration and coordination between various agency stakeholders. Potential involvement also for Portland Parks and SW Trails PDX to consider connecting trails and sidewalks to get safe routes through the neighborhoods and schools. There are many agencies we have identified that may need to be involved.


Investment by all City stakeholders and cost containment in a low-density neighborhood is key in the development of solutions. The Arnold Creek Neighborhood Association strongly supports this initial SW 34th/35th & Stephenson Project: Opportunity to Support TSDC Project #90062.1.

Supporting Maps and Information (9 pages)

MAP 1. OVERVIEW:




MAP2. EXTENDED SHOULDERS, SIDEWALKS, BIKELANES, ETC.:



MAP 3. RIGHTS OF WAY:

The picture below was snipped from the Portland Street Surfaces map¹. Ten (10) rights of way were identified. They are indicated on the snip and described in further detail in the table below.




¹ The rights of way segments within Arnold Creek neighborhood that are impassable to motorized vehicles, but not necessarily to pedestrians, are identified on the "Portland Street Surfaces" map; this map is an 80 MB PDF file available at: www.portland.oregon.gov - services menu - local improvement districts. The map uses the following signature for these segments:


Number				
On Map 3	Street Name	In use?	Future potential?	Notes
1	Caraway St.	Yes	Yes, continue use	Improve tilt
2	30 th Ave.	Yes	Yes, continue use	Improve steps
3	Dickinson St.	No	Yes	Could connect to future environmental tract developed from 10701 SW 25 th property and from there to Maricara Natural Area
4	Comus St.	No	Yes	Alternative, safer, route to 35 th Ave. than Arnold St.; competes with Dickinson St. for this status
5	Coronado St.	Yes	Yes	Good connector to transit on Boones Ferry Rd. and Boones Ferry entrance to Tryon Creek State Park
6	Coronado Ct.	Yes	Yes, continue use	Part of SW Urban Trails (shown on Urban Trails map). Surface of northern end soggy in wet season – should be improved
7	Vacuna St.	No	Yes, particularly for biking	North of school grounds. A shorter connector than path on school grounds.
8	Boones Ferry Ln.	No	No	-
9	8 th Ave.	No	Yes	Connect to Tryon Creek State Park; nearest existing trail in park is currently ~1,000 feet away
10	33 rd Ave.	Yes	Yes, continue use	Existing demand trail connects to Eagle Crest Dr. through ~75 feet of Residential Land owned by Eagle Crest Apts of Oregon Ltd.

OTHER SUPPORTING INFORMATION:

Picture of typical shoulder on main artery in Arnold Creek Neighborhood - pretty, but not very safe for walkers and bikers



MAP4. Stephenson – gaps in extended shoulders:



Stephenson extended shoulders between Lancaster Rd. and $19^{\rm th}$ Ave - great for parking!?

Collapsed swale edge between Thelen and 31st





 $Most\ Dangerous\ Section\ of\ 35^{th}\ Ave-between\ Coronado\ and\ Arnold\ Streets-looking\ North$



SW 35^{th} Ave. - looking south from intersection with Arnold St. towards Buddington Street



"Town Center"



3 monroe parkway lake oswego, or 97035 503-533-8015 get directions

STORE DIRECTORY

Store Name / Address / Phone	Location	Store Name / Address / Phone	Location
Artistic Nails 3 Monroe Parkway 503-699-4174	Suite 100L	KinderCare 11 Monroe Parkway 503-636-4077	Suite 2011
Chase Bank 7 Monroe Parkway 503-635-0008	Suite 407A	<u>Lake Oswego Dental Centre</u> 9 Monroe Parkway 503-635-3431	Suite 300C
Columbia Sportswear 3 Monroe Parkway 503-636-6593	Suite 100H	Lake Oswego DMV 3 Monroe Parkway 503-299-9999	Suite 300D
Elements Therapeutic Massage 3 Monroe Parkway 503-387-3205	Suite 100U	Mud Bay 3 Monroe Parkway 503-387-5659	Suite 100W
Flying Pie Pizza 3 Monroe Parkway 503-675-7377	Suite 100S	New Seasons Market 3 Monroe Parkway 503-496-1155	Suite 100R
GNC 3 Monroe Parkway 503-675-2710	Suite 300T	Parkway Veterinary Hospital 3 Monroe Parkway 503-636-2102	Suite 100Y
Great Clips 3 Monroe Parkway 503-635-1044	Suite 100Q	PostalAnnex+ 3 Monroe Parkway 503-635-3830	Suite 100P
Hanna Andersson 7 Monroe Parkway 503-697-1953	Suite 407B	Sport Clips Haircuts 3 Monroe Parkway 503-303-4918	Suite 300G
Insurance West 3 Monroe Parkway 503-360-9757	Suite 300F	Starbucks 3 Monroe Parkway 503-675-9097	Suite 100Z2
Jenny Craig Weight Loss Center 3 Monroe Parkway 503-635-5287	Suite 100M	Trios' Studio 3 Monroe Parkway 503-496-1285	Suite 100l
<u>Jersey Mike's Subs</u> 3 Monroe Parkway 503-594-7335	Suite 300E	World Champion Taekwondo 3 Monroe Parkway 503-534-3029	Suite 100K
JW Wireless/Verizon Wireless 3 Monroe Parkway (503) 342-6071	Suite 100Z1	Yodelish 3 Monroe Parkway 503-305-6574	Suite 1000