

Central City Potential Swimming Beach Sites Portland, Oregon

October 5, 2016

Prepared for:






In partnership with:

Portland Development Commission City of Portland – Bureau of Environmental Services

Prepared by: Mayer/Reed, Inc. 319 SW Washington, Ste. 820 Portland, OR 97215

Flowing Solutions 3305 SW 87th Portland, OR 97225











#### **Background**

#### Central City 2035 Plan

- Willamette Greenway Plan update for Central Reach
- Willamette River's role: environmental health, economy, recreation, urban form and character; reconnecting people to river























#### Central City Potential Swimming Beach Sites Portland, Oregon October 5, 2016 lawthorne Prepared for: areau of Planning and Sustainability vation, Collaboration, Practical Solutions. City of Portland, Oregon PORTLAND PARKS & RECREATION Healthy Parks, Healthy Portland In partnership with: Portland Development Commission City of Portland - Bureau of Environmental Services Prepared by: Mayer/Reed, Inc. Zidell Flowing Solutions 319 SW Washington, Ste. 820 3305 SW 87th Property Portland, OR 97215 Portland, OR 97225

# Central City Potential Swimming Beach Sites Study











Central City Potential Swimming Beach Sites Study

- Researched existing river swimming programs
- Completed site assessments
- Surveyed swimmers and non-swimmers
- Developed site and safety criteria
- Evaluated for family-friendly beach sites
- Held open house to review results



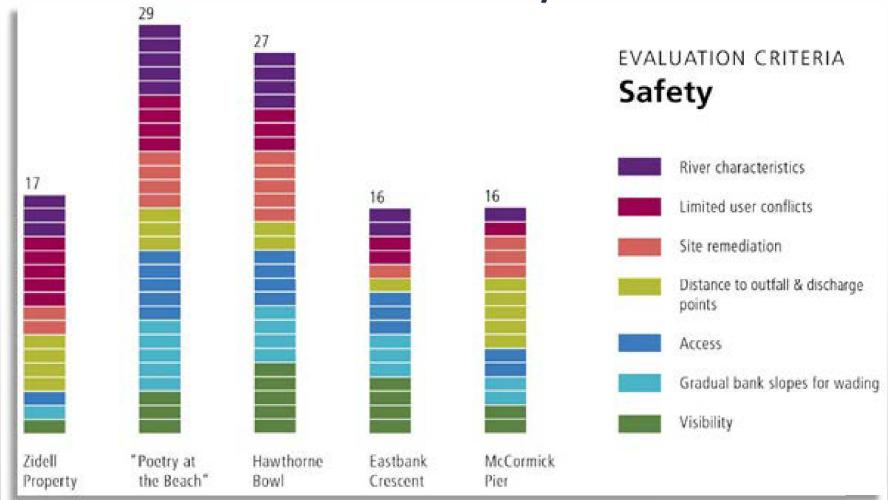








### Central City Potential Swimming Beach Sites Study

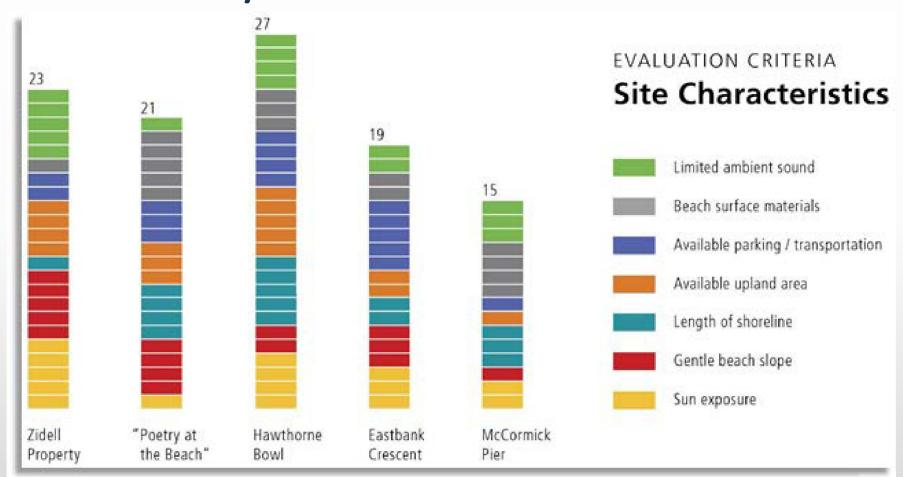








## Central City Potential Swimming Beach Sites Study













#### **Central City Potential Swimming Beach Sites Study**

#### **Conclusions:**

- Safety and site considerations are key for selecting and investing in a public swimming beach
- Site improvements and programming can help mitigate site-specific issues
- Funding is needed for implementation







Central City Potential Swimming Beach

Sites Study

## Temporary Swimming Program at Poet's Beach (2017)

- Sandy beach and inwater swimming area delineated by float line
- On-land amenities
- Safety is priority #1
- 1. EX. REMOVABLE BOLLARDS
- 2. FOOD TRUCK
- 3. EX. SEATING & TRASH CAN
- 4. IDENTITY SIGN
- 5. EX. SEATING

- 6. REGULATORY SIGN
- 7. BUOY LINE
- 8. EX. IDENTITY SIGN
- 9. PICNIC TABLES
- 10. TRASH CAN



- 12. LIFE JACKET SUPPLY/INFO BOOTH
- 13. PORTABLE TOILET
- 14. ADDITIONAL BIKE RACKS
- 15. SWIM AREA MARKER BUOY












MARQUAM BRIDGE

#### Eastbank Crescent Riverfront Plan



#### Goals

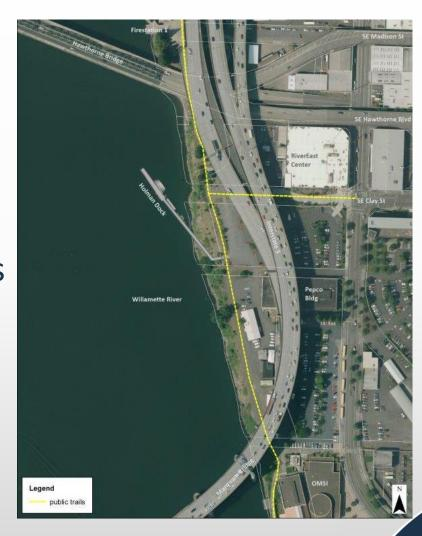
- Provide safe public recreation
- Improve habitat
- Incorporate environmental education
- Integrate multiple uses
   while minimizing conflicts
- Create a practical design



#### **Eastbank Crescent Riverfront Plan**

#### **Complex Site**

- Multiple ownerships
- Numerous activities
- Physical condition challenges
- Future redevelopment









### Eastbank Crescent Riverfront Plan Design Concept 1: Habitat Focus



- Riverbank laid back and in-water and on-land habitat treatments
- Trail relocated
- Dock redesigned
- Swimming beach maintainedd



### Eastbank Crescent Riverfront Plan Design Concept 2: Public Access Focus



- Riverbank laid back minimally, some habitat treatments
- Dock redesigned
- Beach access and seasonal improvements
- Greenway trail conflict resolution
- Public space and view overlook opportunities







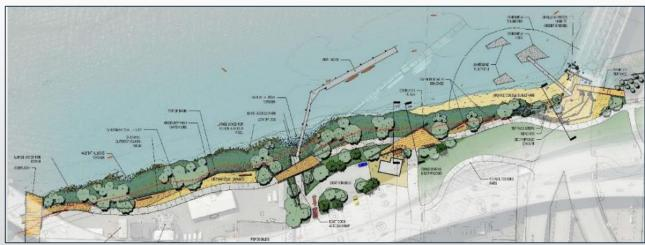


#### Eastbank Crescent Riverfront Plan Recommended Approach

**Concept 1**: Habitat Focus



Concept 2: Public Access Focus











#### Portland City Council Actions

City staff request that the Portland City Council:

- Accepts the Central City Potential Swimming Beach Sites Study and directs Parks and Recreation to consider the findings in future planning efforts and implement a pilot swimming beach program in Summer 2017; and
- Accepts the Eastbank Crescent Riverfront Plan and directs staff to seek funds to coordinate with OMSI and other property owners and to return in the fall with a funding request to develop a refined plan concept that integrates habitat restoration with public recreation and implements plan elements concurrently.



