Growing Transit Communities Plan & Enhanced Transit Corridors Plan

PSC Briefing

April Bertelsen March 14, 2017

Briefing on Transit: Growing Transit Communities Plan & Enhanced Transit Corridors

Art Pearce & April Bertelsen

Planning and Sustainability Commission

March 14, 2017

WE KEEP PORTLAND MOVING.

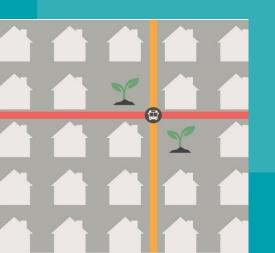


Growing Transit Communities Plan

Overall Plan Goal:

Develop transportation investment plans for a few transit corridors that help support both frequent transit service and multi-modal transit-oriented development.

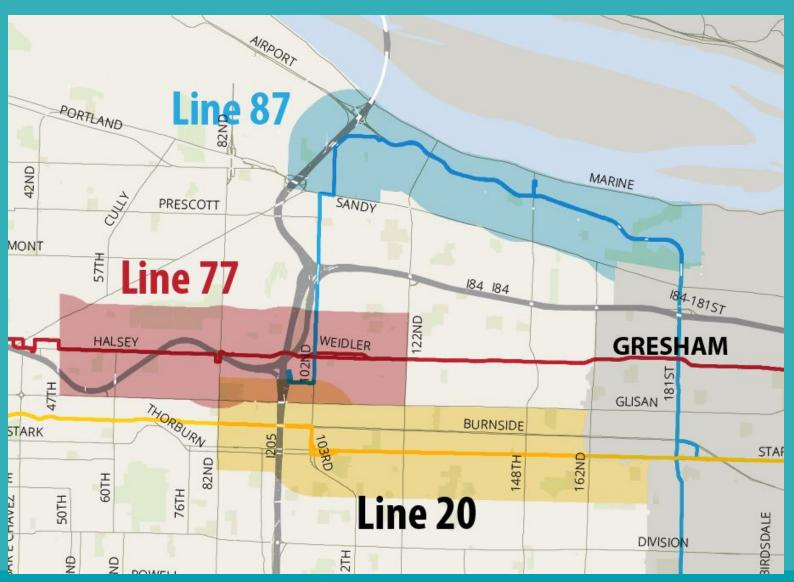
All of these help grow transit communities.







Selected GTC Plan Corridors



Selected GTC Plan Corridors

- MH—Middle Halsey (Bus line 77)

 NE Halsey St (NE 47th to 122nd)
- OSB—Outer Stark-Burnside (Bus line 20)

 E Burnside St (82nd to 102nd)

 SE 102nd Ave (Burnside to Stark)

 SE Stark St (102nd to 162nd)
- AW—Airport Way (Bus line 87)
 NE 105th Ave (Sandy to Holman)
 NE Holman St (105th to Airport Way)
 NE Airport Way (Holman to City Limits)

Note: In all cases the Transit Corridor shall consist of the area within a ½-mile buffer of the streets identified above.



Growing Transit Communities Plan

Corridor Investment Plans:

Identify and prioritize transit-supportive investments:

- Pedestrian and bicycling safety & access to transit
- transit stop improvements
- transit priority treatments



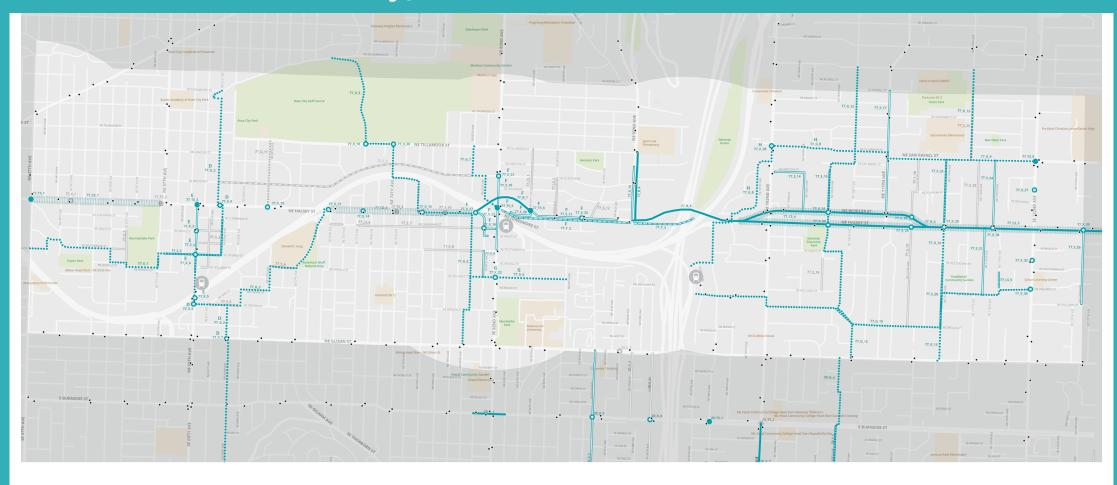
Growing Transit Communities Plan

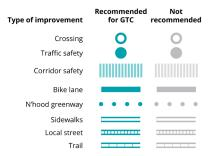
Prioritizing Criteria:

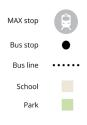
- Transportation safety
- Access to Transit
- Equity
- Makes it easier to get to key places
- Identified in a Plan or Prioritized Previously
- Network Connectivity Benefit
- Improves bus speed and reliability
- Public support/ stakeholder input
- Serve the most people nearby



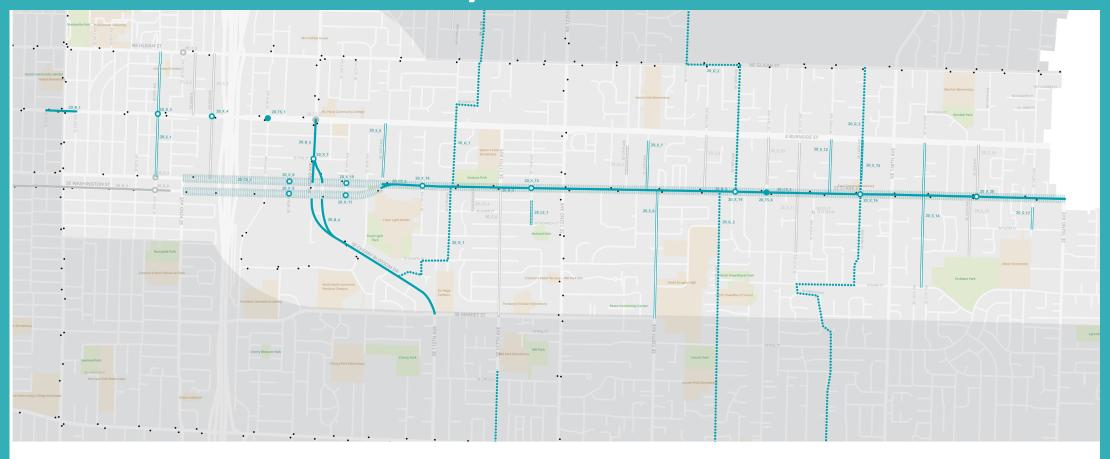
Middle Halsey/Line 77 - Draft Investment Plan

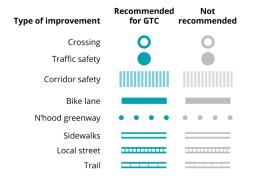


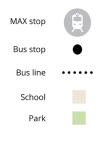




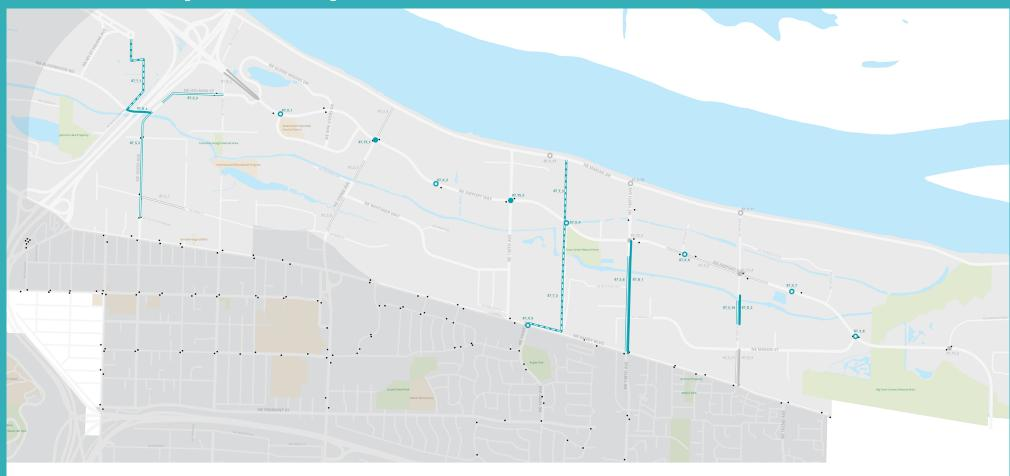
Outer Stark-Burnside/Line 20 - Draft Investment Plan

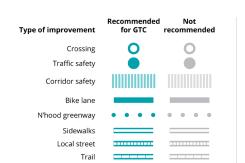


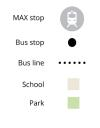




Airport Way/Line 87 Draft Investment Plan







GTC Plan Process, Structure and Timeline

Summer 2015 - Spring 2017

Community Outreach and Engagement Plan Meet with Project List of Transit Corridors Partners Trimet. ODOT. PBOT Rider intercept **Existing Conditions by** and online surveys **Transit Corridor** Create and apply priority analysis tools -Pedestrian network analysis -Active transportation project prioritization -Transit priority operational improvements Public open house + **Needs Analysis + Findings** other engagement Report efforts Public open house + **Investment Plans** other engagement with list of priority improvements efforts Corridor-specific implementation strategies **Final Plan City Council adoption**

We are Here

Growing Transit Communities Plan Next Steps...

- Now March 27: public comment on draft plan
- April/May 2017: City Council hearing to adopt the plan
- Spring 2017: Inform potential RTP Call for Projects
- Beyond:
 - Continue to seek funding for implementation
 - Amend TSP to add recommended projects

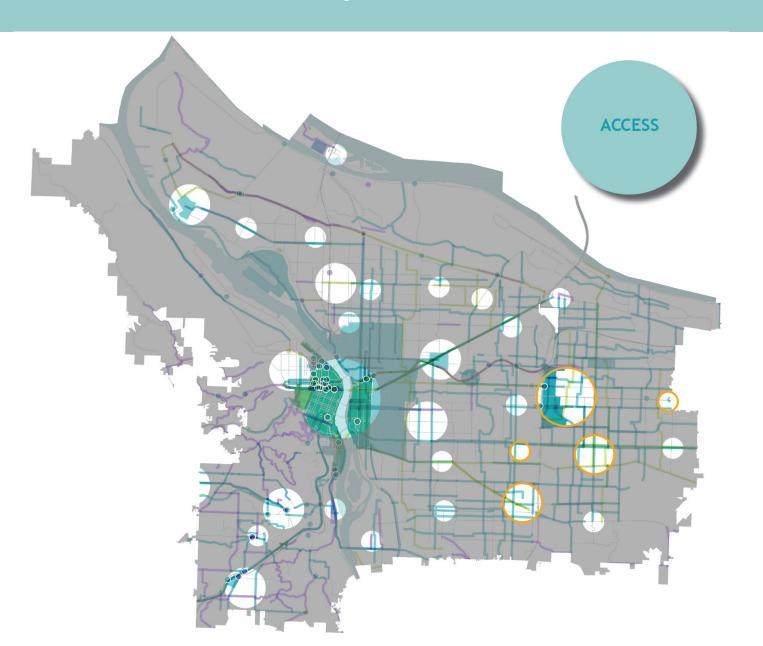
Why Enhanced Transit Corridors?

Why Enhanced Transit Corridors?

We are growing.



2035 Comprehensive Plan



Buses carry significant ridership regionally

2015 Top 10 transit lines (by ridership) Number of boarding rides



1. MAX Blue Line



6. MAX Yellow Line



2. MAX Green Line



7. Portland Streetcar



3. MAX Red Line



8. MAX Orange Line



4. 4-Division/Fessenden



9. 20-Burnside/Stark

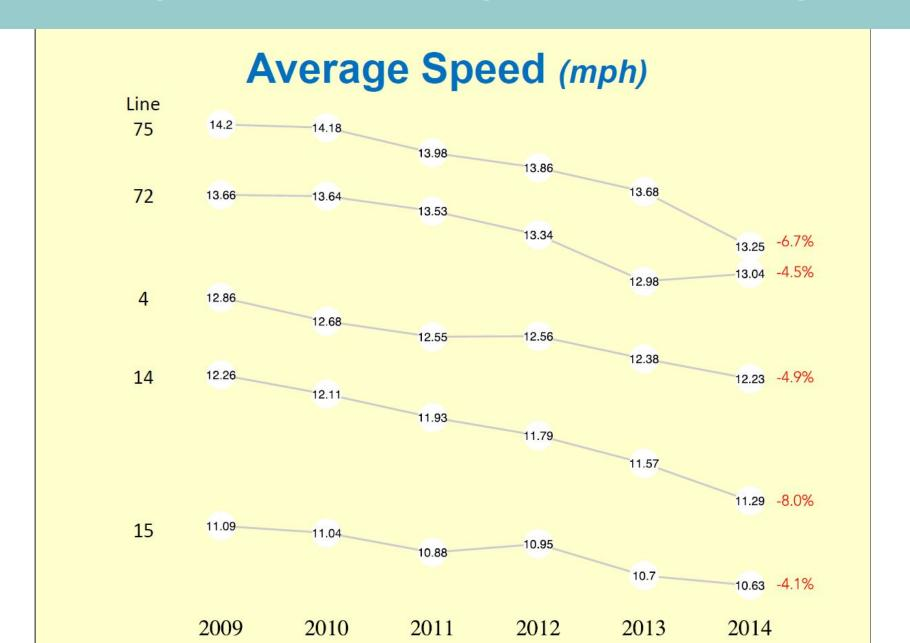


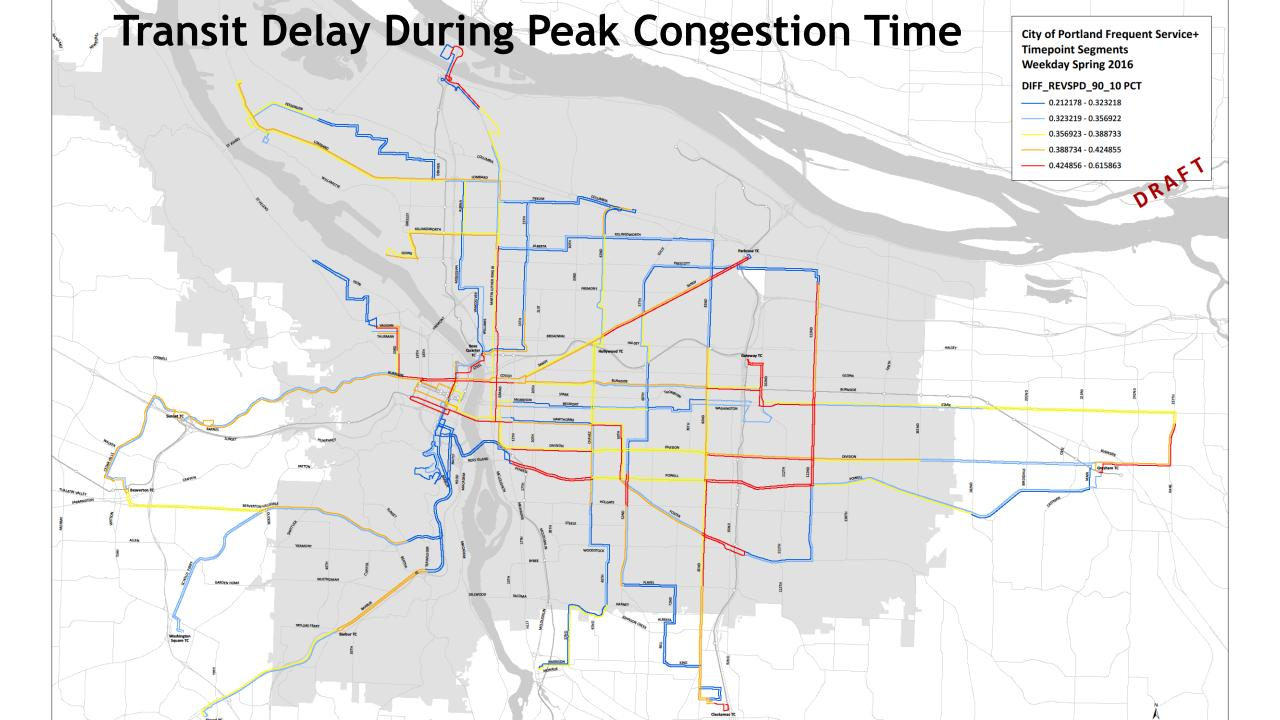
5. 72-Killingsworth/ 82nd Avenue



75-Cesar Chavez/ Lombard

Traffic congestion is slowing bus service region-wide





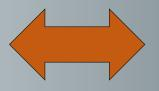
What is Enhanced Transit Corridors?

Calibrating the strategy to our needs

Spectrum of Transit

Local & regional bus

Express bus, frequent bus



Enhanced transit, buses & streetcar

Bus rapid transit, light rail

Less frequent

Less capacity

Operates in mixed traffic

Streetscape doubles as stop or station

Supports linear development

Connects home, work, school and play

Locally funded

More frequent

More capacity

All or majority of operation in exclusive guideway

High investment in station access

Supports nodal development

Connects regional and town centers

Federally funded



Enhanced Transit Corridors

Transit corridors with...

- Increased capacity, reliability and transit travel speed
- Moderate capital and operational investments
- Context sensitive
- Deployed relatively quickly









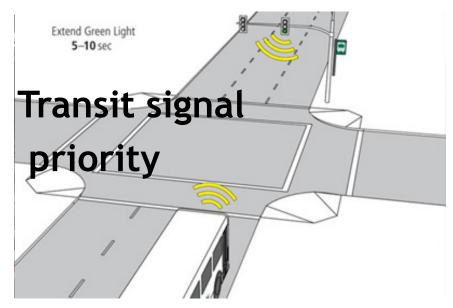




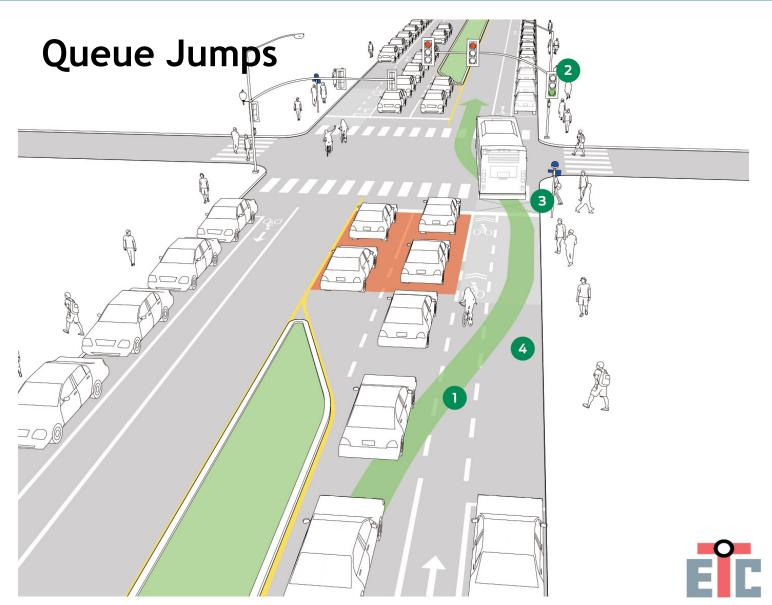




Enhanced Transit Corridors: Treatment Examples







What is this Enhanced Transit Corridors Plan?

Enhanced Transit Corridors Plan - Goals

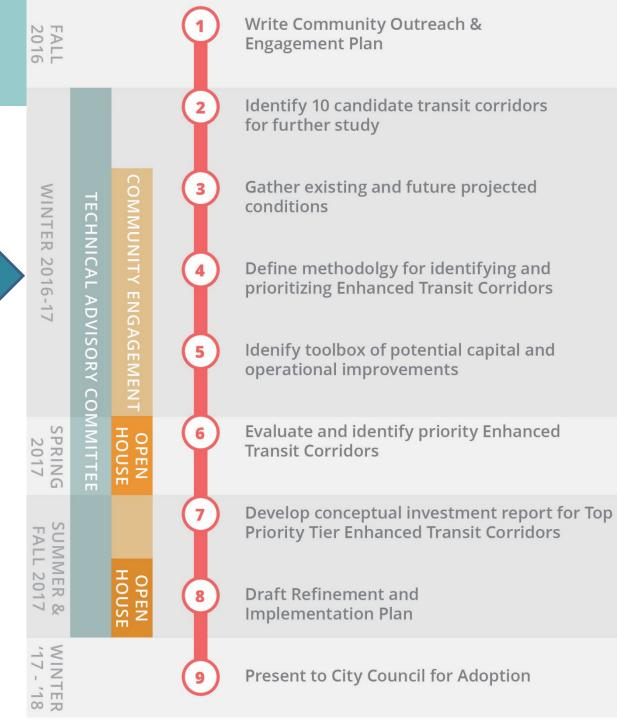
- Support planned growth in centers and along corridors consistent with the City's Comprehensive Plan update.
- Define and identify "Enhanced Transit Corridors"
- Establish operational performance measures and thresholds
- Guide prioritization of capital and operational investments



ETC Process & Timeline

We are

here





Ten Candidate Corridors for Further Study

Recommended corridors



Recommended segments



Not recommended



Being studied or considered for HCT







Ten Candidate Corridors for Further Study

- 1. Line 4 Segment N Vancouver/Williams from Rose Quarter to N Fremont
- 2. Line 6 MLK Jr Blvd/Jantzen Beach
- 3. Line 12 NE Sandy Blvd
- **4.** Line 14 SE Hawthorne/Foster Rd
- 5. Line 15 Segment West of downtown W Burnside and NW 23rd up to Vaughn
- **6.** Line 20 E Burnside/SE Stark St
- 7. Line 54/56 Beaverton-Hillsdale Hwy, both lines combine to provide Frequent Service
- 8. Line 72 Killingsworth/82nd Ave
- **9.** Line **73** 122nd Ave
- **10. Line 75** Cesar Chavez/Lombard



DRAFT Criteria for Prioritizing Enhanced Transit

Transit Reliability

- Delay
- Speeds
- Dwell Time

Current Transit Ridership

Equity

- People of Color
- Limited English Proficiency
- Low Income Households

Forecasted Population and Job Growth

Based on 2035 Comprehensive Plan Growth Scenario



What to expect when we return in June...

Staff recommendations for:

- Prioritized List of Enhanced Transit Corridors,
 Segments or Hot Spots
- Toolbox of Potential Treatments
- RTP Project Submittal List
 - Enhanced Transit
 - Streetcar
 - Access to Transit





PRESERVE
what we have
built and
OPERATE
it well



Embrace VISION ZERO



FUTURE
where all can
grow and thrive



Effectively
MANAGE
CITY ASSETS



Contribute to the HEALTH AND VITALITY of our people and our planet

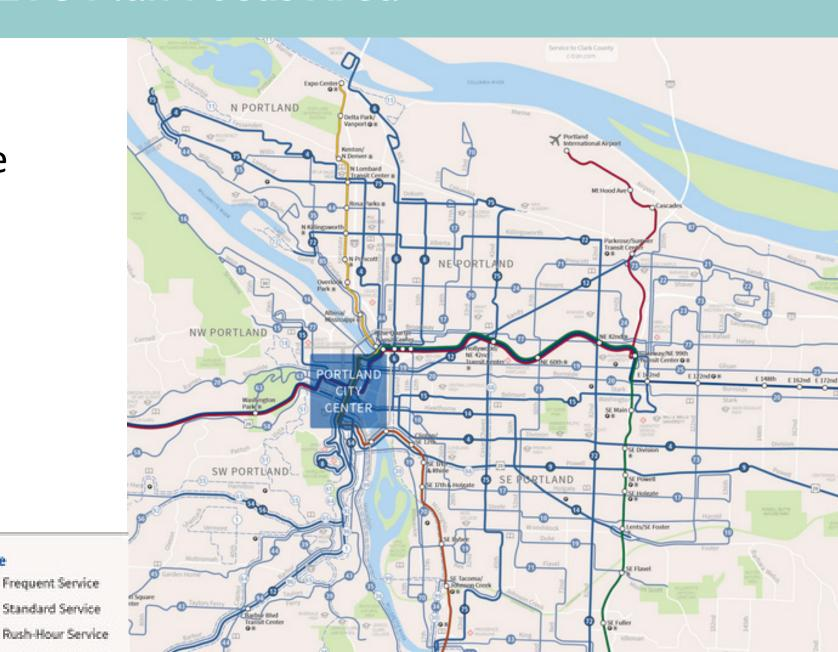
Learn more.

www.portlandoregon.gov/transportation

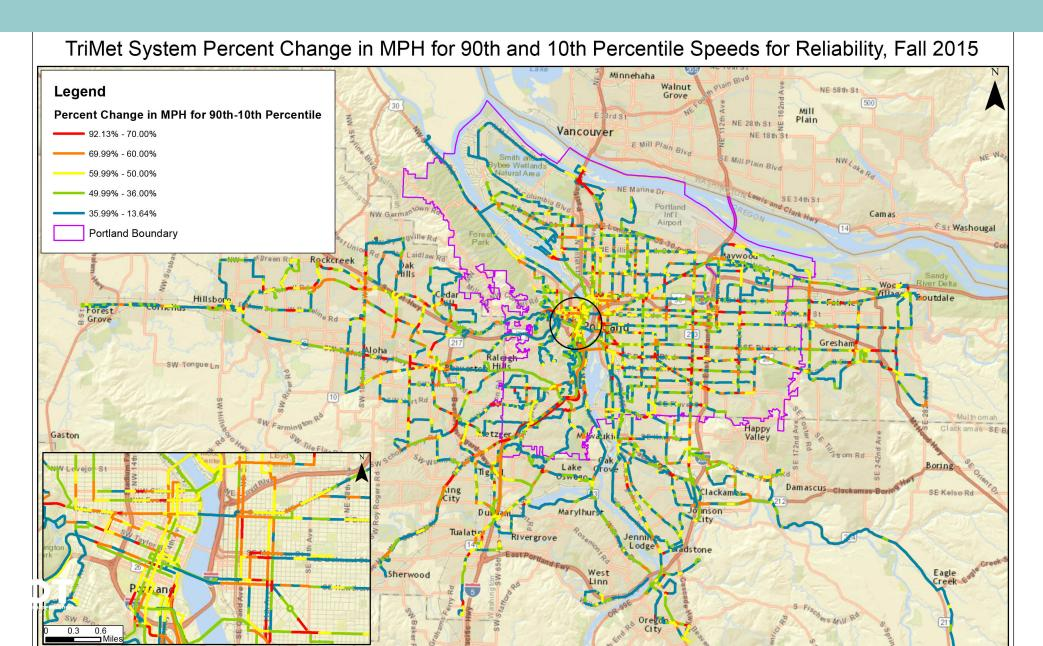


ETC Plan Focus Area

TriMet Frequent Service transit lines, both existing and near-term planned routes.



Traffic congestion is slowing transit service region-wide

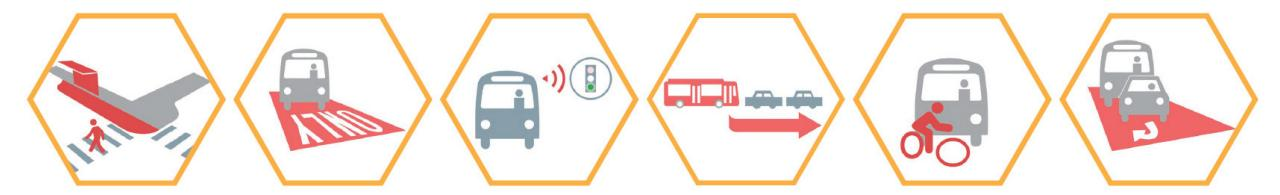


Potential Treatments in Enhanced Transit Corridors

- More frequent service
- Articulated buses or streetcar
- Wider stop spacing
- Improved shelters and amenities
- Level or near level boarding
- Transit signal priority
- Road crossing safety improvements

- queue jumps
- bus-only signals, and bypass lanes
- Right-turn-except-bus lanes or Business Access and Transit (BAT) lanes
- Exclusive transit lanes where feasible
- Access to Transit investments
- Policy commitments to support transit ridership

This is a menu of tools. Each Enhanced Transit project will be different based on corridor needs, constraints and surrounding land uses.



TGM Grant Award Amount

Consultant contract	\$139,820
City award	\$36,660
Total Grant	\$176,480
City in-kind services match	\$24,065
Total project budget	\$200,545