

188259

# Regulatory Improvement Code Amendment Package 8

# RICAP 8

Portland City Council Hearing February 15, 2017





# Portland City Code

#### 17. Public Improvements

- 18. Noise Control
- 19 Harbors
- 20. Parks & Recreation
- 21 Water
- 22. Hearings Officer
- 23. Civil Rights

#### 24. Building Regulations

- 25. Plumbing Regulations
- 26. Electrical Regulations
- 27. Heating & Ventilating Regulations
- 28. Floating Structures
- 29. Property Maintenance Regulations
- 30. Affordable Housing
- 31. Fire Regulations
- 32. Signs & Related Regulations
- 33. Planning & Zoning

# Recommending Bodies

#### 33. Zoning Code

Planning & Sustainability Commission


#### 11. Tree Code

**Urban Forestry Commission** 

Planning & Sustainability Commission

- 17. Public Improvements Code
- 24. Building Regulations Code

#### What is RICAP?







188259

EXHIBIT A


RECOMMENDED DRAFT

City Council Hearing February 15

January 2017

#### **RICAP Selection Criteria**

- 1. Variety of stakeholders
- 2. Geographic applicability
- 3. Degree of impact
- 4. Regulatory Improvement



## **Amendment Categories**

33. Zoning Code

**Minor Policy Items (12)** 

Land Divisions/PLAs Other

**Technical & Clarification Items (15)** 

11. Tree Code

Minor Policy Items (8)

**Technical & Clarification** Items (9)

- 17. Public Improvements Code
- 24. Building Regulations Code

#### Public Involvement

Published Public Discussion Draft on August 29, 2016

7 week review and comment period:

- Met with coalitions, DRAC, Citywide Land Use Group
- Commission briefings

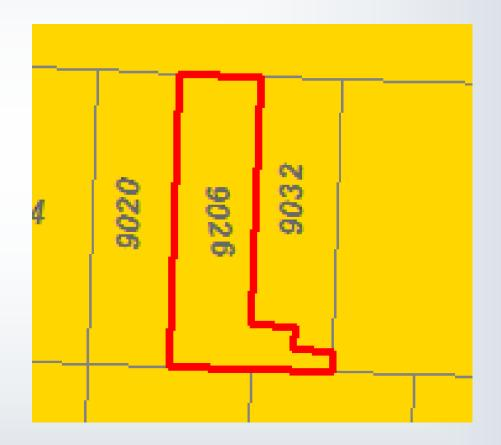
Published *Proposed Draft* on November 9, 2016

- Continued meetings with coalitions
- PSC and UFC hearings in December 2016

Published Recommended Draft on January 18, 2017

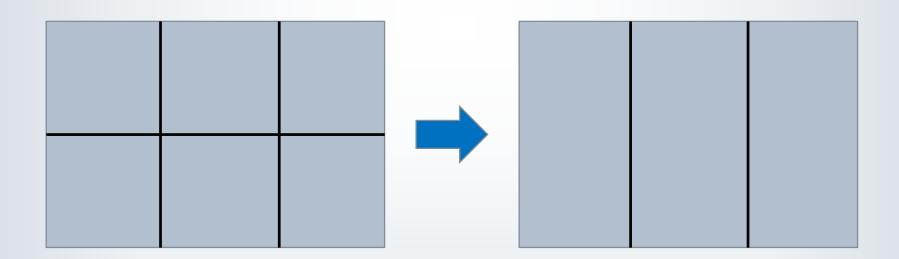
# 3. Property Line Adjustments -Regular Lot Lines

Introduce new standards to encourage regularly shaped lots




#### 6-7. Lot/Plat Consolidations

- Allow the creation of up to 3 lots in one procedure
- Provides a process to remove conditions of approval that are no longer relevant



#### 10. ROW dedications

Create a new measurement standard clarifying existing policy - that development standards apply to sites after **ROW** dedication



# 11. Loading Standards

Remove the forward ingress/egress requirement for loading spaces accessed from a local service street, outside of the Central City



# 14. 120-Day Delay Procedure

Require notice and a 120-day delay for the removal of ranked resources from the City's Historic Resource Inventory



Photo courtesy of Scott A. Tice

# Title 11, Trees



# 34. Heritage Trees - Damage & Removal

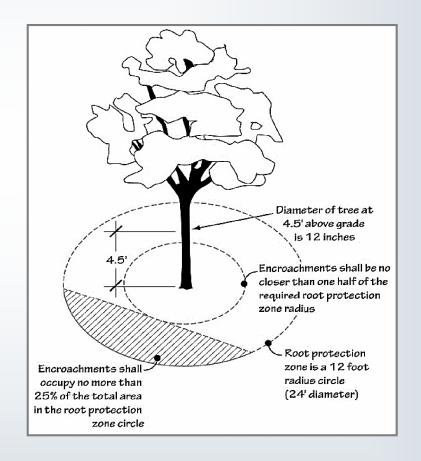
Modify fee structure to make penalties for damage on private property consistent with City & Street Trees





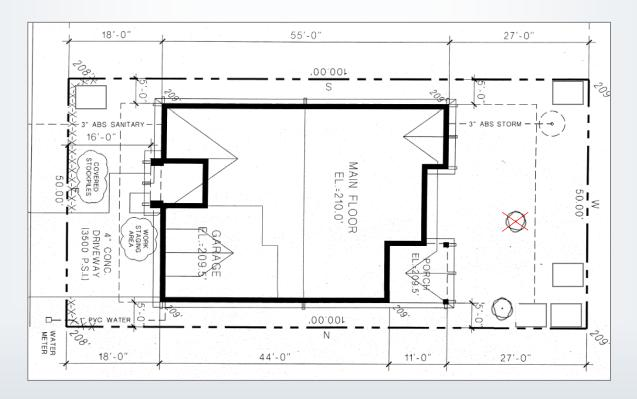
# 37. Ground Disturbance/ 38. Root Protection Zone Requirements

Modify trigger for tree protection requirements for construction activities with limited ground disturbance and adequate distance from existing trees



# 39. Tree Plan Requirements

Ensure dead, dying, or dangerous trees or nuisance species are not used to meet preservation requirements



#### Recommendation

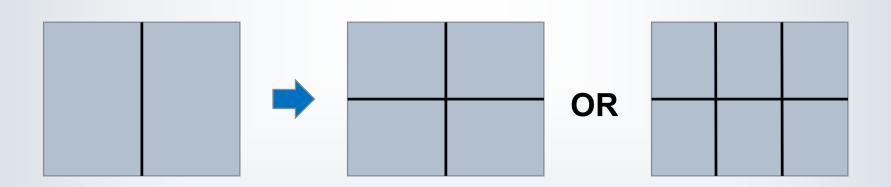
#### **Approve the RICAP 8 Ordinances to:**

- Amend Title 33 (Zoning Code), Title 17 (Public Improvements) and Title 24 (Building Regulations) as shown in the RICAP 8 Recommended Draft Report;
- Amend Title 11 (Trees) as shown in the RICAP 8 Recommended Draft Report;
- Authorize staff to amend commentary to reflect any amendments proposed as part of today's hearing; and
- Adopt the commentary as legislative intent.




# Bundle 1: Land Divisions, PLAs and Lot Consolidations

 A Land Division divides an existing property to create additional lots, parcels or tracts




# Bundle 1: Land Divisions, PLAs and Lot Consolidations

 A Property Line Adjustment relocates a single existing common property line between two abutting lots

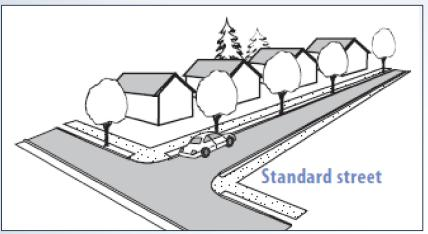


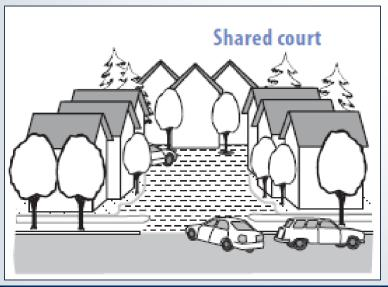
#### 188259 **Bundle 1: Land Divisions, PLAs and Lot Consolidations**

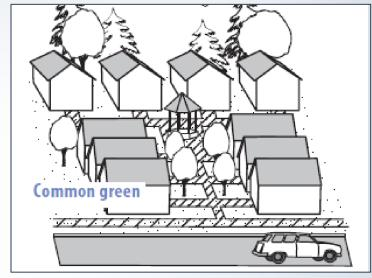
A Lot Consolidation removes lot lines within a site. Results in a new plat of only one lot.

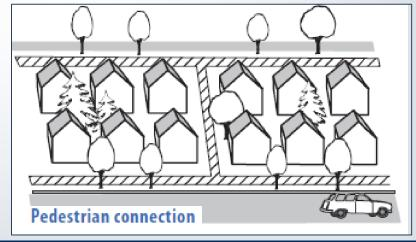


# 2A. Land Divisions/Pedestrian Connections









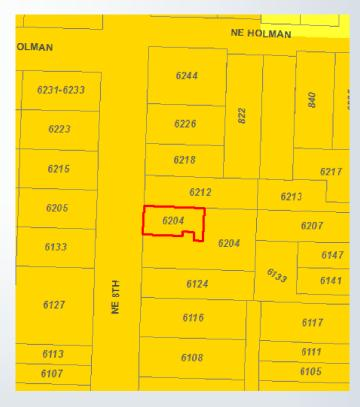


# Item #3 - PLA Examples

- NE 8<sup>th</sup>
- SE Tenino
- SE Yamhill

#### 39.22 LOT 1 E IN LEAD '55'06'W HE ) (UNK) N89'58'03"E 144.00" 76.61 67.39 (39.22'(3)) (156.88(3)) TRACT 1 2746 S.F. 41.60 LOT 3 78.44 \$89°58°03"W 39.08 30'01'14"E 5.40'-S0'01'14'E 78.44' 589'58'03"W 50.00" 78.8CT W-1110'0N EPL NO'01'14"W 11.00' (39.22'(3)) S89"58"03"W TRACT 42.44 S.F. 8549 LOT 5 39.36 "E 38.22" \$89\*58'03"W 144,00" N

#### 188259 NE 8th





#### 50.00 99.95 PARCEL 1 Containing 27,200 square feet, more or less. 224.78 **Proposed Property** 0 Line N 00°02'33" E .28' 15, PARCEL 2 W 100.00 Line -Existing Property Existing House 6115 SE Tenina 37.27 5,722 sq. ft. 00\*01'35" 92.01 49' 50.00

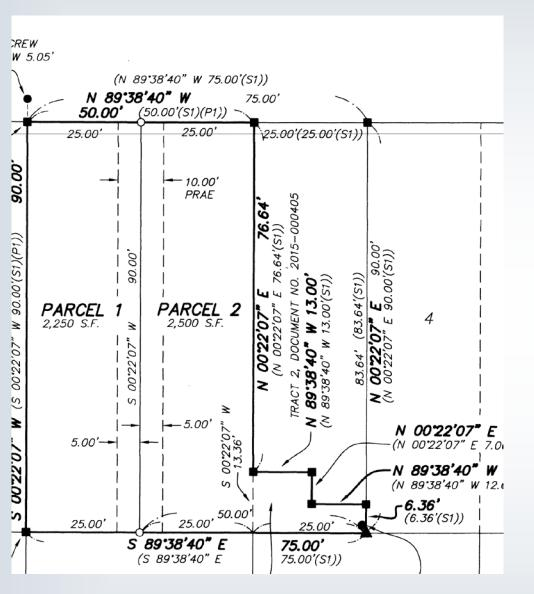
#### 188259 **SE Tenino**

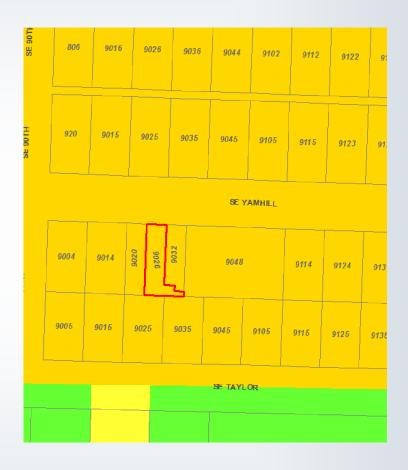




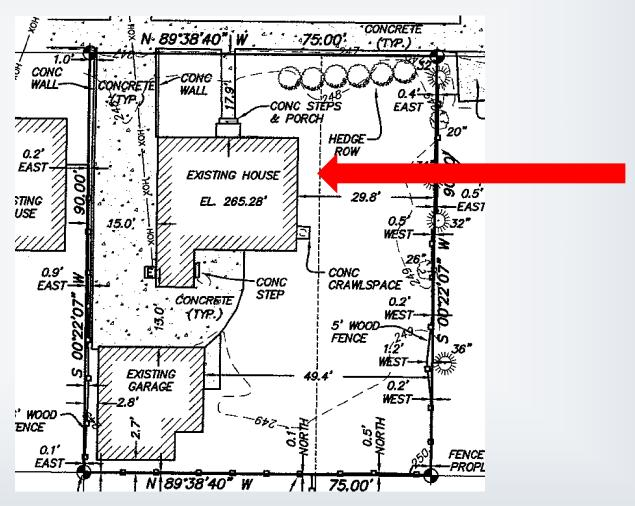
#### 188259

#### SE Yamhill

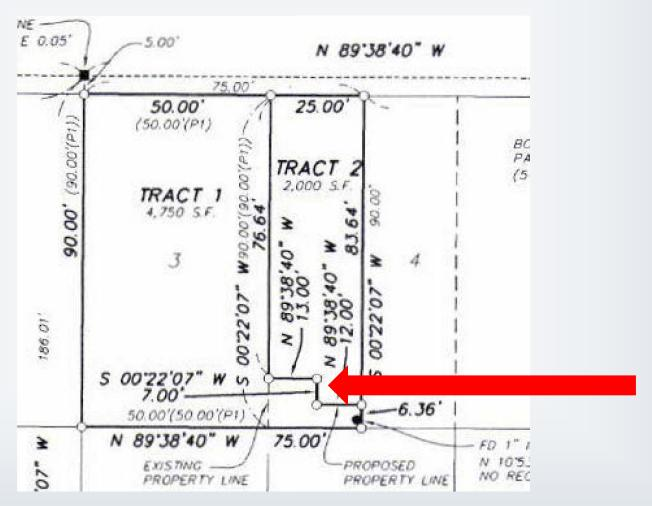




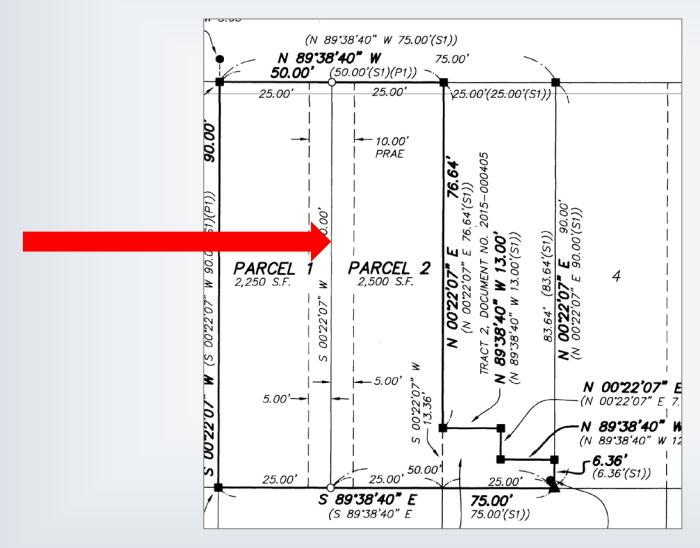
#### **SE Yamhill - Lot Confirmation**



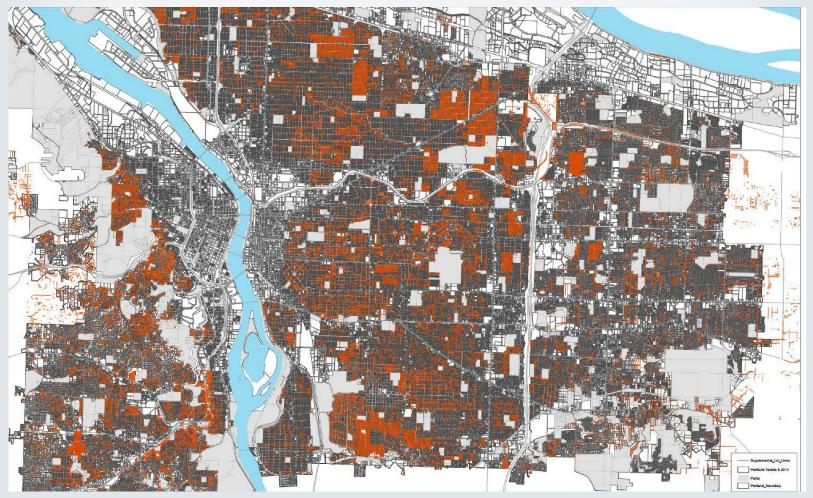
# SE Yamhill - Property Line Adjustment



#### SE Yamhill - Land Division



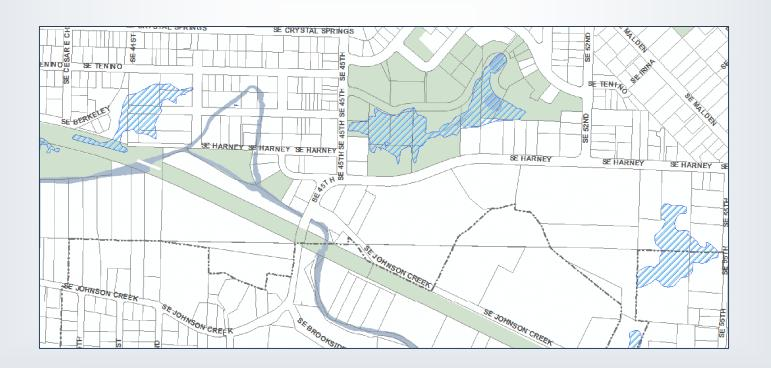
# Portland Tax Lots and 188259 Supplemental Lot Lines, 2014





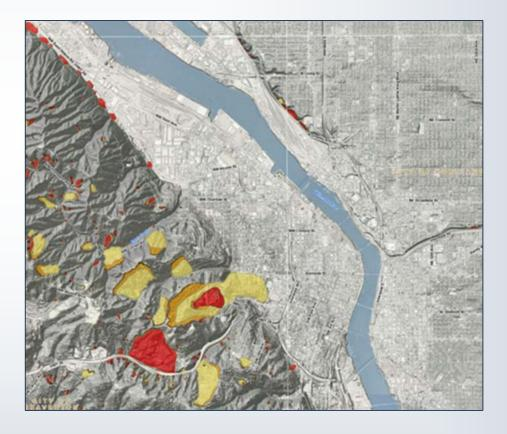
4. Streams, Springs, Seeps & Wetlands

In land divisions, the amendments protect wetlands in a tract



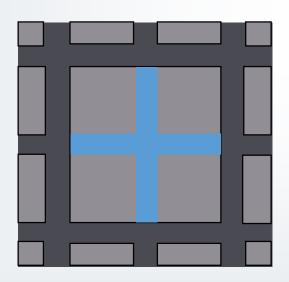
#### 5A. Multi-Dwelling Zones Minimum Density Calculation


This amendment would allow the removal of landslide hazard area from the minimum density calculation in land divisions.




#### 10. ROW dedications

Create a new measurement standard clarifying existing policy - that development standards apply to sites after **ROW** dedication





#### Item #10: ROW dedications



460' x 460' development site 1,269,600 sf of development potential

# Require two 60' ROW dedications through site

4 x 200' x 200' development site 960,000 sf of development potential

In this example, when FAR is calculated pre-dedication, the increase in FAR on each site is 32 percent

#### Technical & Clarification Items

#### 17. Amenity Bonus

	Outdoor	recreation	facilities	10%
--	---------	------------	------------	-----

Children's	play	y areas	5%

- Three bedroom units 5%
- 5% Storage areas
- Sound insulation 10%
- Crime prevention 10%
- Solar water heating 5%
- Larger required outdoor areas 5%
- Tree preservation 5%/tree

50%



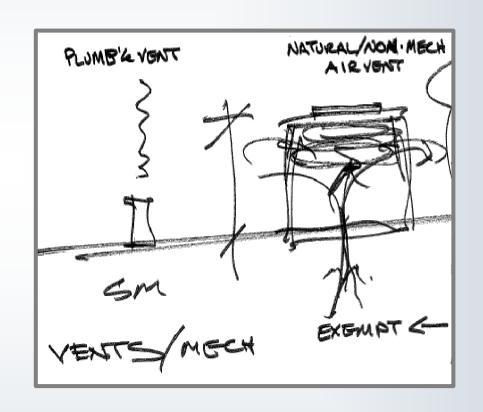


#### **Technical & Clarification Items**

#### 22. Rooftop ductwork

This amendment clarifies that ductwork is part of the mechanical equipment exemption from design and historic resource review.

It also adds an exemption for small vents that meet certain requirements.



# **EXTRA SLIDES - TREES**



#### 2. Timelines

Extend required timelines for appeal hearings and Programmatic Permit decisions

- Changes starting point of 45 day scheduling requirement from time of City Forester's decision to date of appeal filing
- Extends Programmatic Permit decision from 90 days to 120 days after application determined to be complete

## 3. Minimum Pruning Threshold

Increase permit threshold for City and Street Tree pruning from 1/4" to 1/2" and above



# 6. Tree Preservation & Root Protection Zone Fencing

Clarify RPZ requirements at property line and allow for use of existing fencing





#### 7. Enforcement

Add authority for Urban Forestry to levy liens and utilize other mechanisms for unpaid fees



