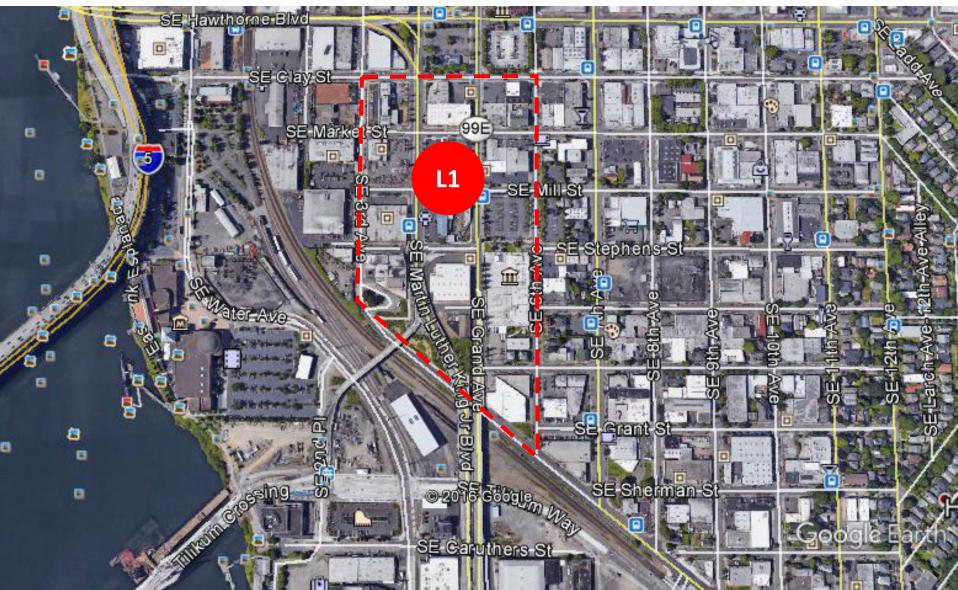
## CENTRALCITY 2035

# Packet L: Zoning Requests PSC Work Session 3 – 1/10/2017



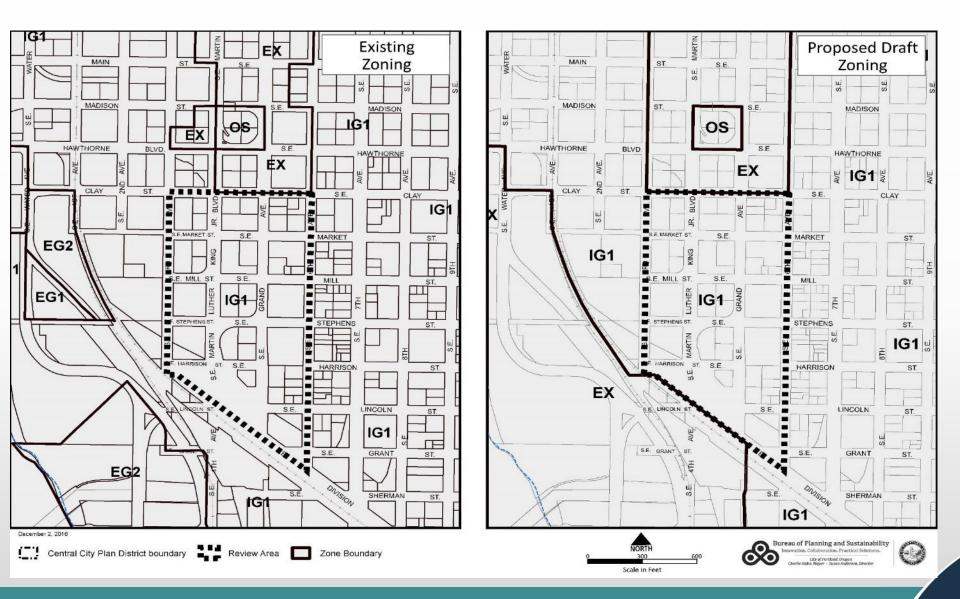
## L1: MLK/Grand Corridor, south of SE Clay







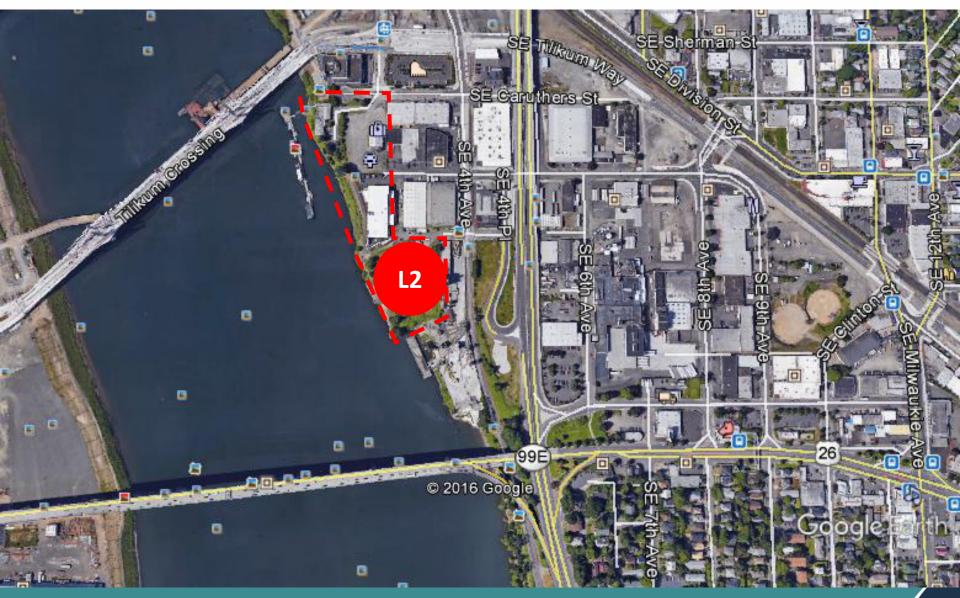
## L1: MLK/Grand Corridor, south of SE Clay







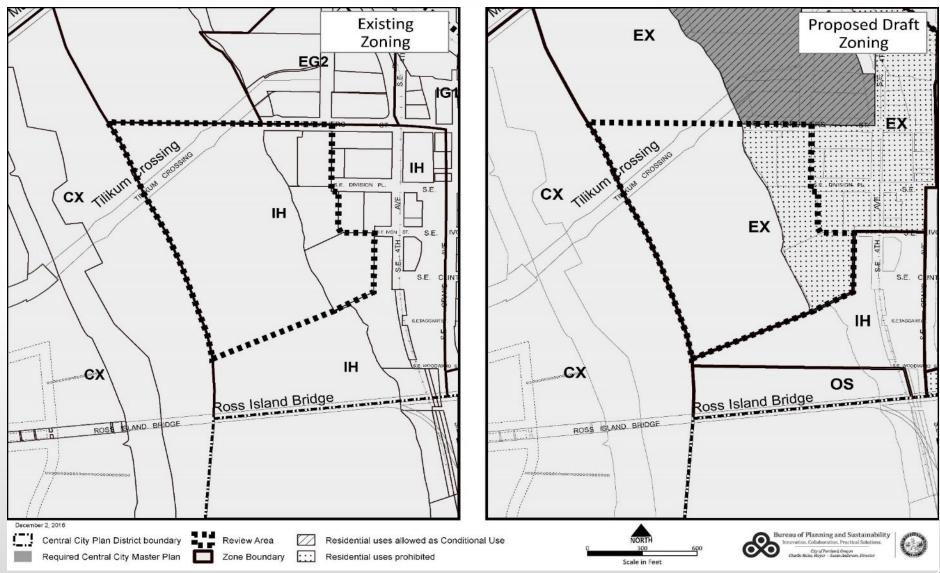
#### L2: Area South of OMSI Station Area







#### L2: Area South of OMSI Station Area



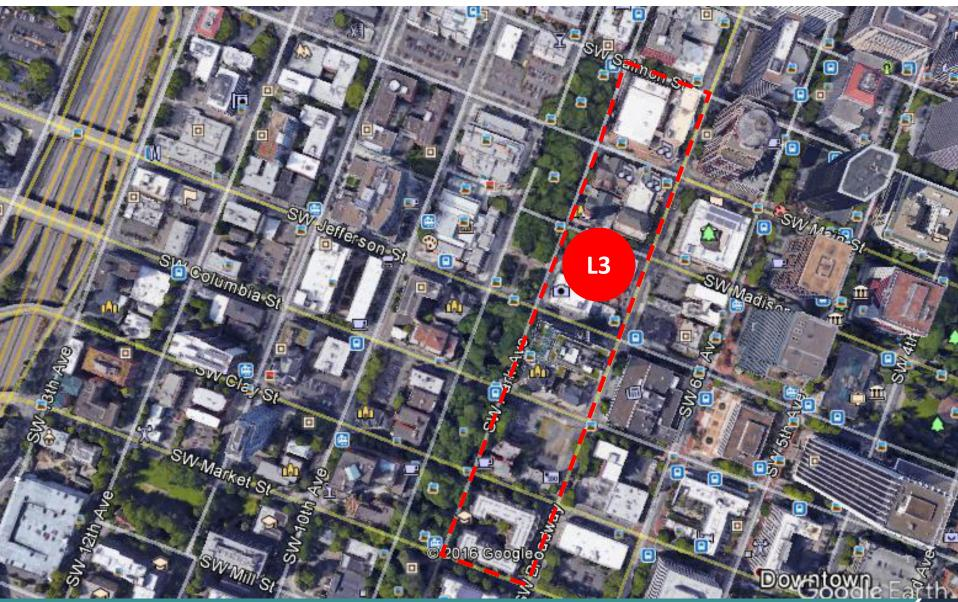


Bureau of Planning and Sustainability Innovation. Collaboration. Practical Solutions.



5

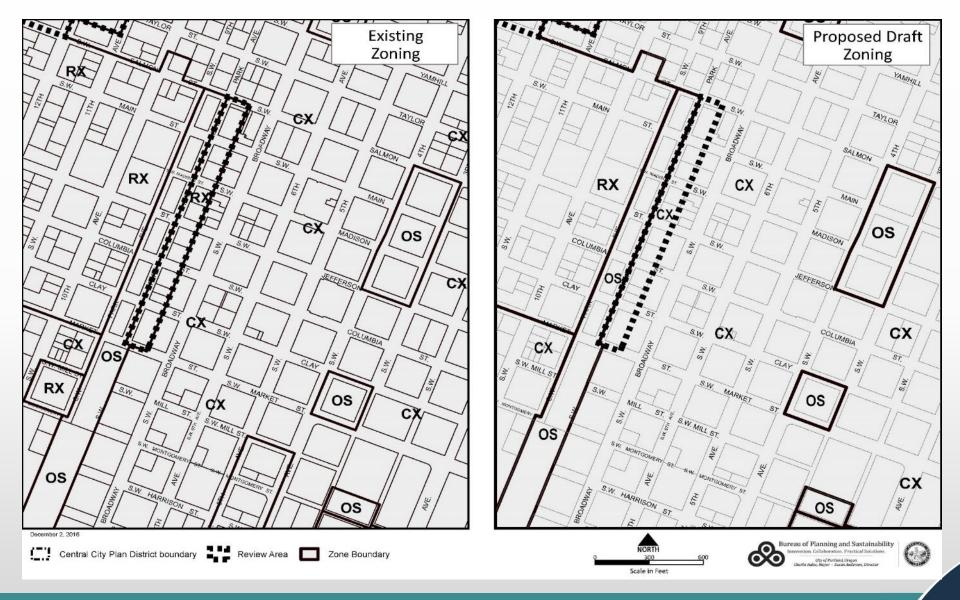
## L3: Half blocks east of South Park Blocks







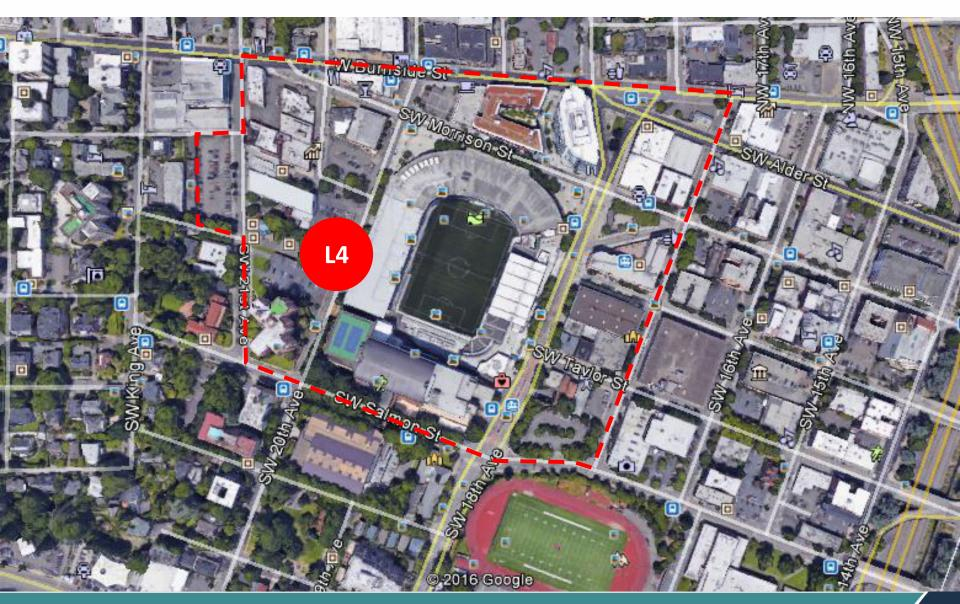
#### L3: Half blocks east of South Park Blocks





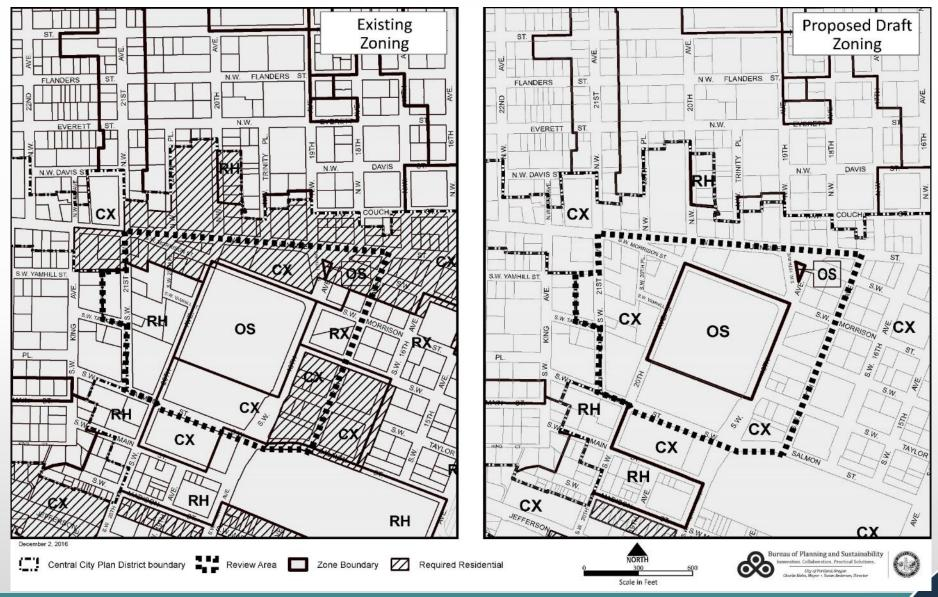


#### L4: Blocks east and west of Providence Park



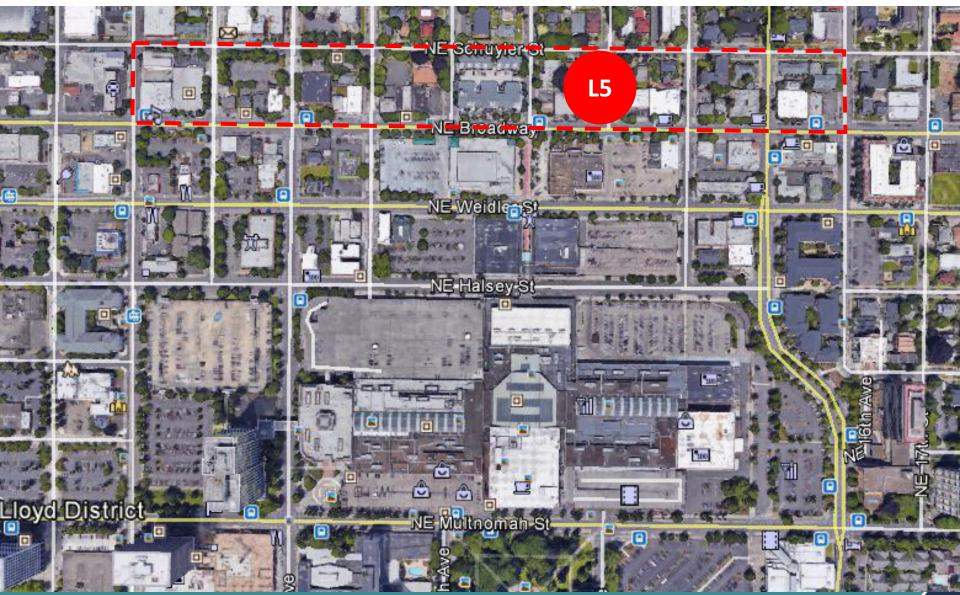


#### L4: Blocks east and west of Providence Park





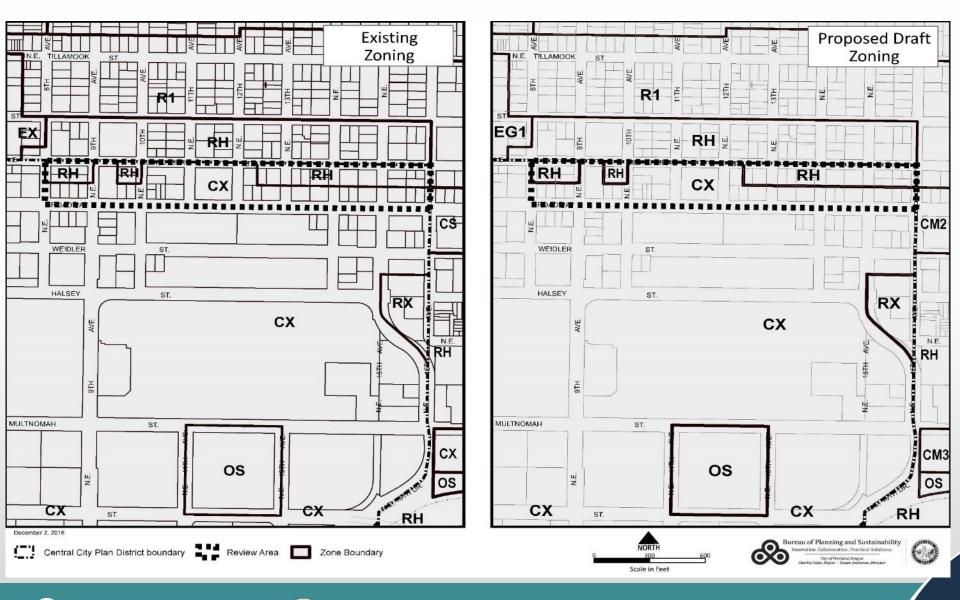
## L5: Edge between Lloyd District and Irvington







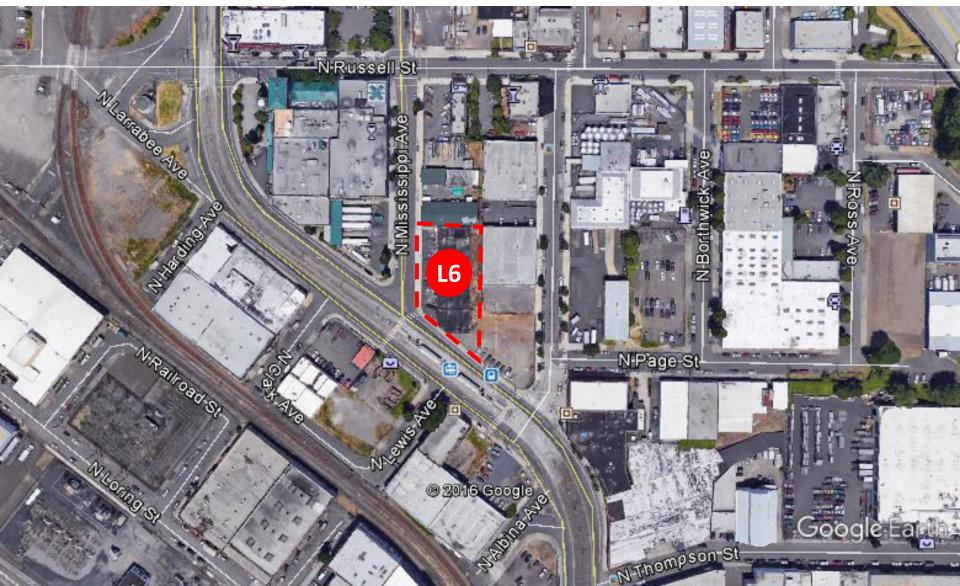
## L5: Edge between Lloyd District and Irvington







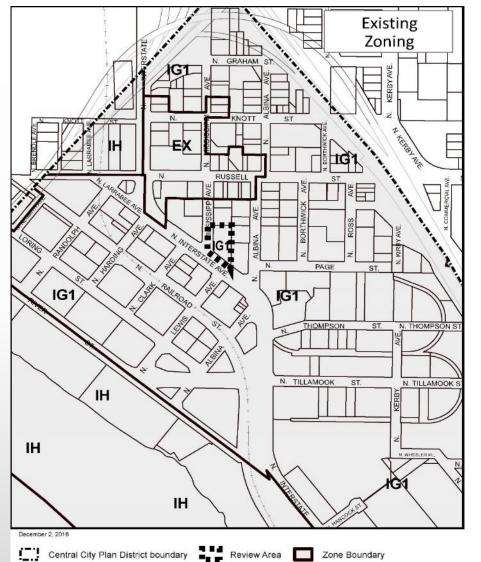
## L6: Parcel near NE Mississippi MAX Station in Lower Albina

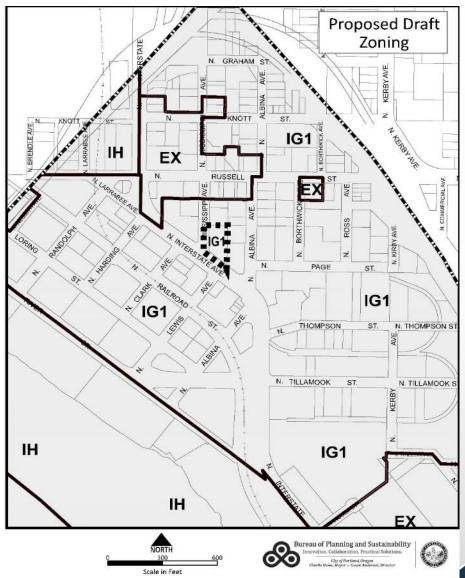






## L6: Parcel near NE Mississippi MAX Station in Lower Albina

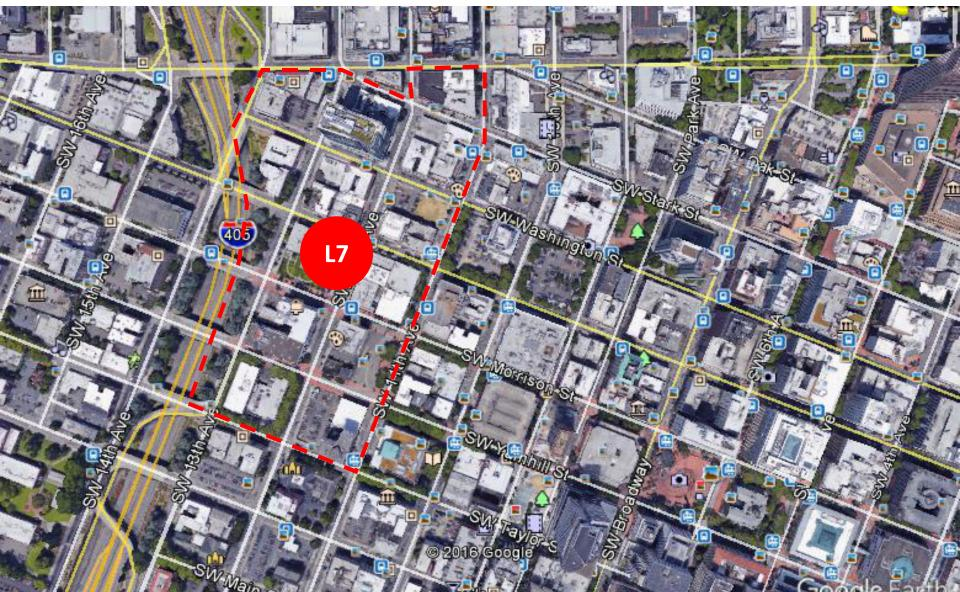








#### **L7: Northern section of West End District**







#### **L7: Northern section of West End District**

