CENTRALCITY 2035

Packet K: FAR Requests PSC Work Session 3 – 1/10/2017



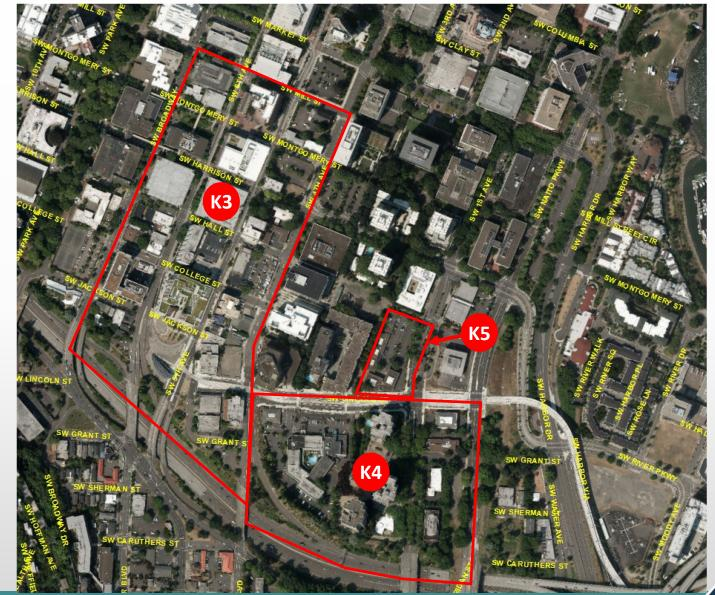
K3-K5: University District/South Downtown

Discussion Items

K3: South Transit Mall

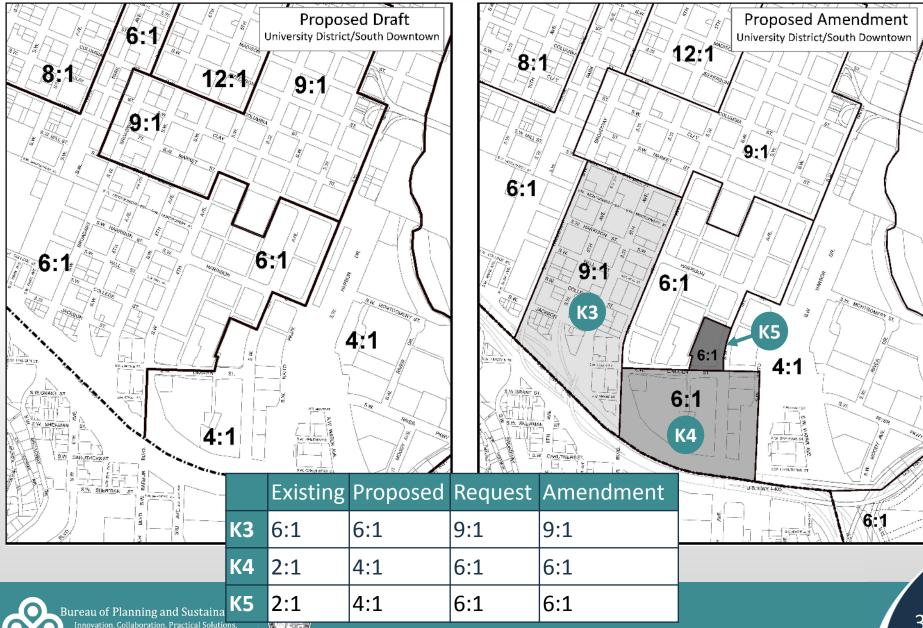
K4: Lincoln Station Area

K5: SW 1st and Lincoln

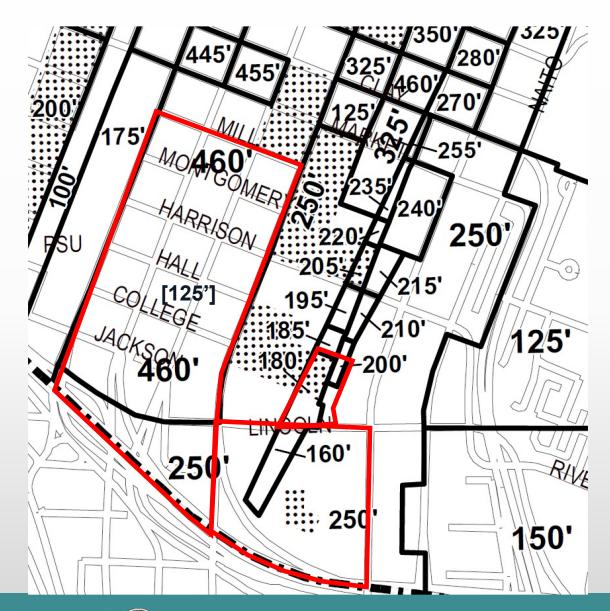




K3-K5: University District/South Downtown



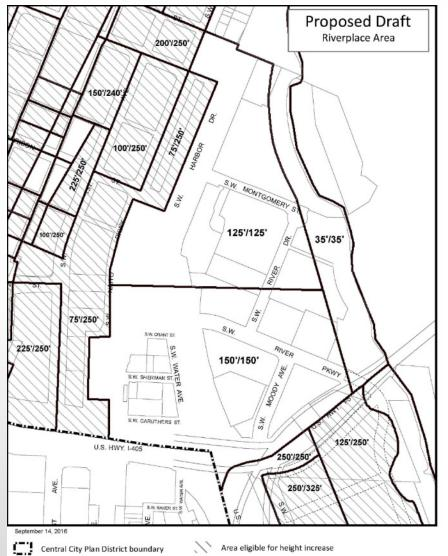
K3-K5: University District/South Downtown—Maximum Heights

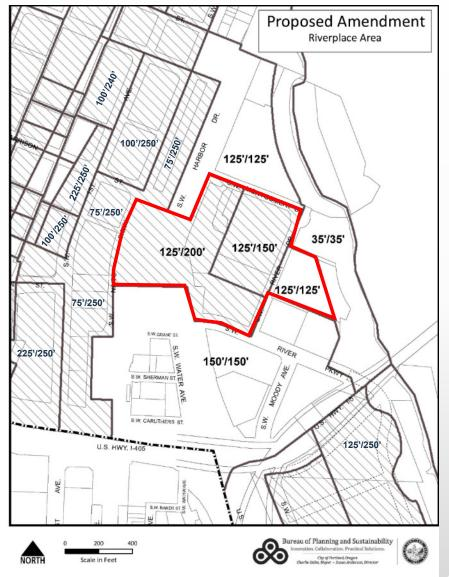


Bureau of Planning and Sustainability Innovation. Collaboration. Practical Solutions.



C3: University District/South Downtown





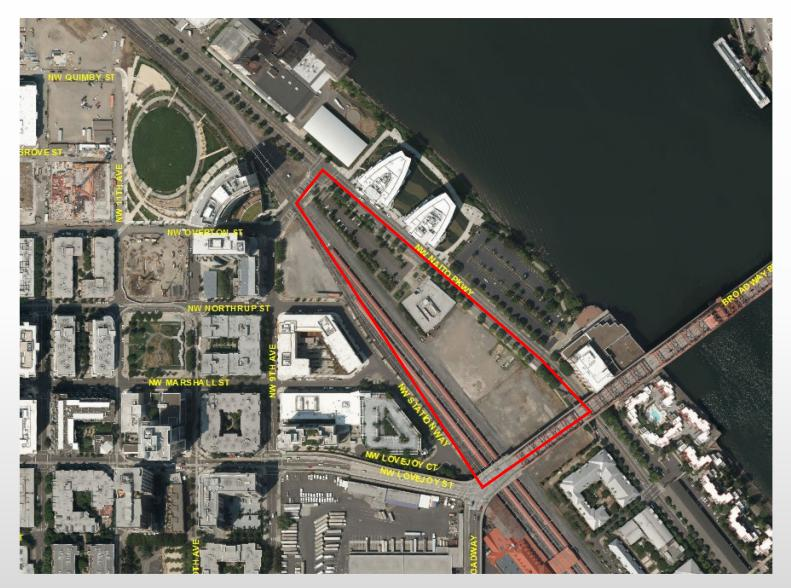
Bureau of Planning and Sustainability Innovation. Collaboration. Practical Solutions.

Base/Maximum Heights Boundary



Areas where height is determined by base zone

K6: Pearl District

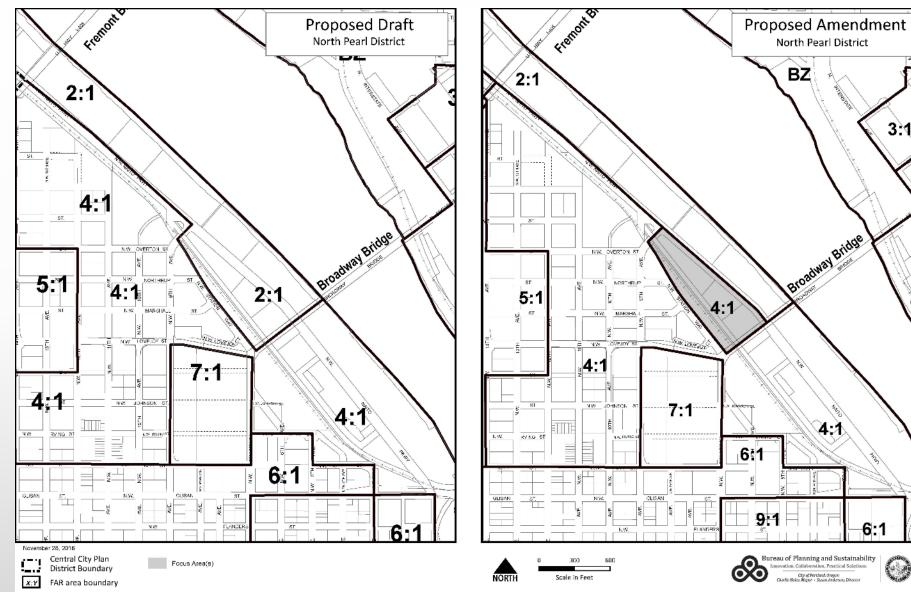




Bureau of Planning and Sustainability Innovation. Collaboration. Practical Solutions.



K6: Pearl District



Bureau of Planning and Sustainability Innovation. Collaboration. Practical Solutions.



4