37254

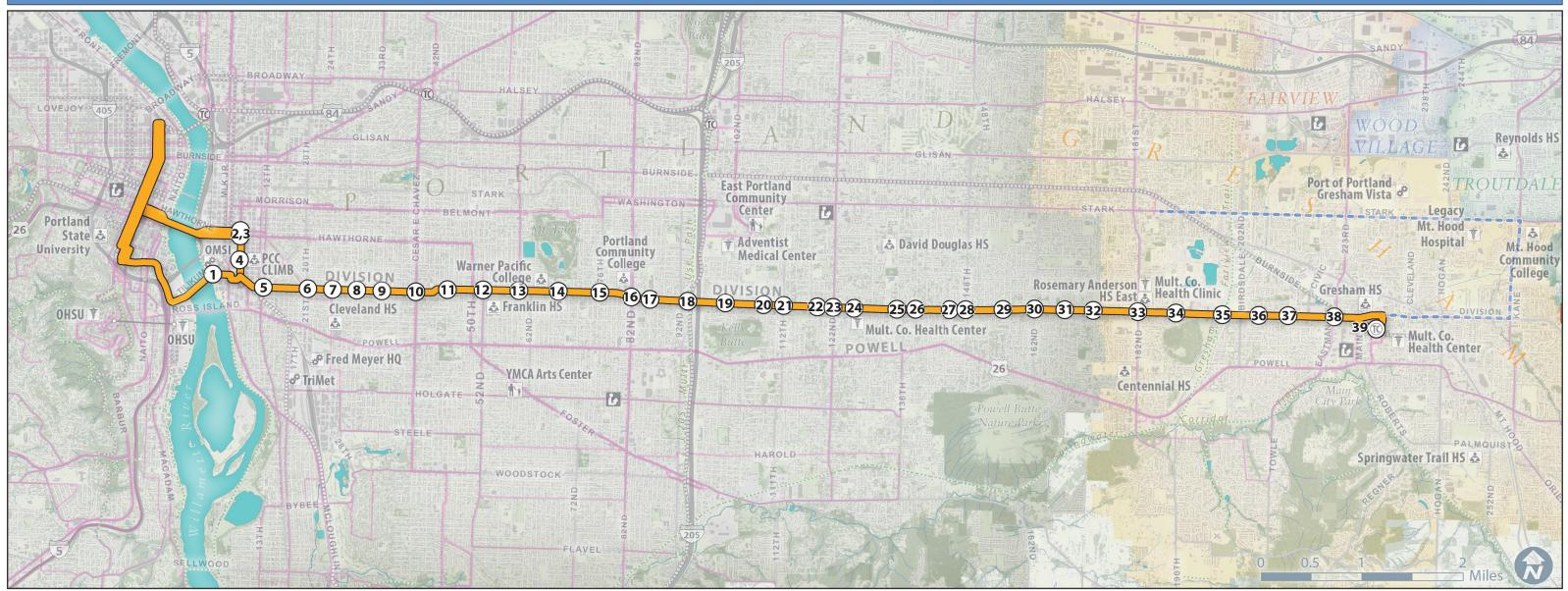
EXHIBIT A

POWELL-DIVISION TRANSIT and DEVELOPMENT PROJECT

LPA DESCRIPTION


On November 7, 2016, the Powell-Division Steering Committee recommended the 2016 Powell Division Transit and Development Project LPA. The recommended Locally Preferred Alternative for high capacity transit in the Powell-Division corridor is bus rapid transit with stations at the locations indicated on the attached map (Exhibit B), operating between downtown Portland and the Gresham Transit Center. The route will operate on the transit mall (5th and 6th avenues) in downtown Portland, cross the Willamette River, and run on Division Street from SE 8th Avenue in Portland to the Gresham Transit Center.

Powell-Division Transit and Development Project: Proposed Locally Preferred Alternative



Мар Кеу	Station Location	Мар Кеу	Station Location	Мар Кеу	Station Location	Мар Кеу	Station Location
1	OMSI	11	Division & 45th	21	Division & 112th	31	Division & 167th
2	Madison & 7th	12	Division & 51st	22	Division & 119th	32	Division & 174th
3	Hawthorne & 7th	13	Division & 60th	23	Division & 122nd	33	Division & 182nd
4	Harrison & 7th	14	Division & 68th	24	Division & 127th	34	Division & 190th
5	Division & 12th	15	Division & 76th	25	Division & 135th	35 D	ivision & Gresham-Fairview Trail
6	Division & 20th	16	Division & 82nd	26	Division & 139th	36	Division & Bella Vista
7	Division & 26th	17	Division & 85th	27	Division & 145th	37	Division & Wallula/212th
8	Division & 30th	18	Division & MAX	28	Division & 148th	38	Division & Eastman
9	Division & 34th	19	Division & 101st	29	Division & 156th	39	Gresham Transit Center
10	Division & Chavez	20	Division & 109th	30	Division & 162nd		
						Note: 1	Two stations in East Portland were

shifted as requested by east county steering committee members.



Elements of the Proposed Locally Preferred Alternative



Bus Rapid Transit Alignment (River crossing to be determined)



Approximate station location

Line 20 connection to Mount Hood Community College

	Light rail
	Streetcar
o0	Aerial tran

 Frequent bus
 Standard bus
 Regional trail

November 3, 2016 37254

Powell-Division Transit and Development Project Division BRT Locally Preferred Alternative Conditions of Approval November 28, 2016

TriMet, Metro and the City of Portland jointly recognize the importance of mobility, housing and economic development for the livability of the City of Portland.

Implementation of *Powell-Division Transit and Development Project - Portland Local Action Plan* and delivery of Division BRT project will bring substantial improvements to the communities in the corridor and in East Portland. The corridor, and East Portland especially, need better access to jobs, education, other opportunities, and daily needs including more affordable housing. The Division BRT project will substantially improve transit service along high-ridership Division Street and will connect to key institutions such as Portland Community College. It will improve pedestrian crossings, access, and bicycle access, especially in East Portland.

For the greater Powell-Division corridor, project partners developed a Powell-Division Corridor-Wide Strategy (Exhibit D to the Locally Preferred Alternative) that represents commitments to pursue a coordinated set of actions that improve transit, safety, bicycle and pedestrian access, housing and equitable development. This includes transit, bike and pedestrian improvements on Division Street, on Powell Boulevard and on connecting north/south streets, as well as programs to support affordable housing and economic development.

Staff from the Portland Bureau of Transportation (PBOT), the Portland Housing Bureau (PHB) the Portland Development Commission (PDC), TriMet and Metro met with community representatives from the project's Steering Committee to discuss concerns associated with the Division BRT project. These Conditions of Approval serve to document and memorialize commitments to actions by the agencies to address community concerns as the project moves forward in implementation.

The Portland City Council will receive future updates on the Division BRT project and documentation on the progress towards the actions and items listed in these Conditions of Approval at these key project milestones:

- Completion of NEPA and submittal of materials to FTA for a project rating currently anticipated in Summer/Fall 2017; and
- Completion of funding plan commitments for the project for City Council approval, and submittal for an FTA construction grant agreement, currently anticipated in mid-2018.

Community Engagement

Community Advisory Committee: Following the adoption of the Locally Preferred Alternative, TriMet will lead community engagement for the transit project and establish a Community Advisory Committee (CAC). This committee will meet monthly to advise TriMet and City of Portland on project design, final station locations, implementation of TriMet's DBE Contracting and workforce development programs, development of a Conduct of Construction, planning for related bus service, and other project elements. TriMet will seek representatives who ride transit, live, work or own property in the Division Corridor and wear multiple hats including: business associations, NPIs, community-based organizations and neighborhood coalitions; advocates for seniors and people with disabilities; advocates for safe walking and biking; health and education institutions; and local businesses.

The CAC will provide advice and recommendations to the Policy & Budget Committee. Two members of the CAC will serve on the project's Policy & Budget Committee to represent the voice of the CAC to discussions with elected officials and agency leaders.

Business Outreach: TriMet will launch an outreach program to share plans and gather feedback, including a focus on establishing and continuing relationships with businesses adjacent to construction areas. Staff will meet regularly with business owners and associations and maintain a robust online presence with information and opportunities for feedback. Staff will offer and provide language interpretation to encourage direct dialogue with all Division Street business owners.

Portland Housing Bureau Memorandum of Understanding: The purpose of the Memorandum of Understanding (MOU) is to outline agreements between the affected community and PHB regarding future affordable housing investments. It is anticipated the MOU will provide for methods by which the community can provide input into projects generally, encourage a sense of partnership between PHB and the community in identifying project opportunities, and help establish specific project goals. The MOU will also identify means for the community to navigate PHB to provide potential leads on available properties and plan for future affordable housing investments. PHB will work with community representatives beginning in early 2017 to outline the process to create the MOU along with its overall structure. Included in the MOU will be methods for PHB to report on its activities in the corridor and East Portland generally.

Affordable Housing Investment Strategy

New Affordable Housing Construction in the Powell-Division Corridor: The Portland Housing Bureau (PHB) commits to make investments in new affordable housing construction in the Powell-Division Corridor. The commitments range from approximately 300-600 affordable dwelling units in total. East Portland would receive approximately 20-25% of the total affordable housing investment estimated for the BRT corridor under the commitments outlined below. Any or all of the following funding sources that may be used include:

- General Obligations bonds
- General Fund backed bonds
- Interim credit facilities/lines of credit (backed by General Fund)
- Transit Lodging Tax (or bonds backed by this source)
- Community Development Block Grant (or loans backed by this source)
- HOME
- Housing Investment Fund (HIF)
- Central Eastside Urban Renewal Area (CESURA) Tax Increment Financing (available only in CESURA)
- **East Portland:** Up to two (2) projects of 125 units or one (1) project of 80-120 units are contemplated in this segment of the corridor. The site(s) may either be on land procured from

private property owners or from vacant and underutilized public land. The actual sites are yet to be determined.

- Jade District: SE 82nd. One (1) project consisting of 47 units sponsored by Rose CDC at the Furniture Store site at 82nd Ave and Division Street which was procured by Metro specifically to facilitate equitable Transit Oriented Development (ETOD) in the heart of the Jade District. Metro will continue to work with ROSE CDC on the redevelopment of the site with the possibility for community space owned and operated by the Asian Pacific American Network of Oregon (APANO). The project is anticipated to be completed by early 2019.
- **Caesar Chavez:** Generally located between SE 30th and SE 50th. One (1) project of 100-300 units is contemplated in this segment of the corridor. Land will be procured from private property owners and sites are currently on offer.
- **Clinton Triangle:** In the Central Eastside Urban Renewal Area adjacent to the MAX Orange Line Clinton/SE 12th Ave Station. One (1) project of 70-120 units is contemplated in this segment of the corridor. The land is currently controlled by Portland Fire & Rescue.

Other Affordable Housing Projects Anticipated in East Portland that can serve the Corridor:

- Affordable Housing Preservation:
 - Small Rental Rehabilitation Program: PHB is in the process of rolling out a rental rehabilitation program that will rehabilitate 300 rental units in East Portland between 2017 and 2022 using an annual allocation of \$1.5 million in general fund resources. The program includes working directly with the Bureau of Development Services through their complaint-driven system to identify properties and landlords that may be candidates for the program.
 - **Manufactured Housing**: PHB does not currently have a program focused specifically on manufactured home parks. However, PHB will explore opportunities to include manufactured home parks as a component of a broader affordable housing preservation strategy.
- Affordable Housing Mandated by Inclusionary Housing: If enacted by the City Council, private development of 20 units or more will specifically be required to provide some portion of their units, currently 20% of the units at 80% of the Area Median Income or 10% of units at 60% of the Area Median Income. In either instance, some offsets will be offered consistent with state law. The source of the offsets may include direct financing utilizing Construction Excise Tax (CET) revenue, property tax abatement and bonus density incentives, System Development Charge (SDC) waivers and property tax abatement to offset the costs of compliance as appropriate.

Equitable Housing Initiative: Metro's Equitable Housing Initiative is focusing on local, regional and statewide policy solutions and is convening partners in a research and engagement process to evaluate opportunities and solutions for regional land banking and collaborative public-private funding solutions to expand the development of affordable housing choices in places that provide access to transit, opportunities, and amenities. Components of this work will include developing a market typology, and inventory of publicly-owned lands, a resource inventory and gap analysis, and an opportunity analysis.

The Metro Council through Metro's Equitable Housing Initiative committed \$500,000 in Construction Excise Tax (CET) revenue to provide grants in 2016-17 to carry out work that

Division BRT Locally Preferred Alternative Conditions of Approval page 3 of 6 November 28, 2016 eliminates barriers to equitable housing development in our region. These grants were available to cities and counties within the Portland regional urban growth boundary, either solely or in partnership with other government entities, nonprofit organizations, or businesses. While these Equitable Housing Grants were a regional pilot program, Metro is committed to continuing to promote equitable housing in our region and will engage with the community if more grant opportunities arise.

Metro Transit Oriented Development: The mission of Metro's TOD program is to increase opportunities for people of all incomes to live and work in areas with high capacity and high frequency transit. Projects qualify for funding based on transit ridership generated compared to a base case with special consideration given to projects in high cost areas that provide long term affordability. In a typical year the TOD program is able to support between two and six projects region-wide with typical contributions of between \$200,000 and \$500,000.

Metro's TOD program will continue to pursue opportunities to support eligible projects along the Division BRT, particularly those with an affordable component.

Economic Development and Business Mitigation

Construction Mitigation and Business Technical Support: TriMet expects to utilize design and construction practices that focus on minimizing impacts for adjacent businesses. PDC is committed to being a partner to the project and will continue to work closely with community partners and TriMet to discuss project impacts and programing to support and strengthen businesses in the transit corridor.

- TriMet Community Affairs Representatives will serve as full-time liaisons between community members, project staff and the construction contractor, with particular focus on businesses adjacent to construction areas. Each business will have a single point of contact for all project-related concerns. Representatives will offer and provide language interpretation, and will communicate with businesses in their preferred language and format (e.g., verbal, written/handout or email, etc).
- During the design phase, TriMet staff will gather information to inform design (including existing driveways, parking, and landscaping) and construction planning (including access needs, business hours, and noise or vibration concerns). During this phase, input from businesses and residents will be incorporated into the project's design.
- TriMet staff will work with the contractor to develop a Conduct of Construction a set of guidelines for sequencing construction, focusing on a "get-in-and-get-out" approach. The Conduct of Construction will identify approximate durations of potentially disruptive activities and specify requirements for business access, advance notification for major activities, and construction site housekeeping.
- During the construction phase, TriMet staff will continue to visit businesses regularly and work with the contractor to maintain business access and adjust construction sequencing to minimize construction impacts.
- TriMet will provide customized signage, maps and other tools to help businesses stay accessible and visible, including signs in the primary language of the business.
- PDC is committed to supporting small businesses in East Portland in partnership with local community partners and TriMet. PDC's Small Business Development Program will continue to

deliver tailored business technical assistance to meet the unique needs of the businesses in the Neighborhood Prosperity Initiative (NPI) service areas.

• The PDC will also continue to pursue funding from Portland City Council and philanthropic partners to implement the economic development actions outlined in the Portland Local Action Plan (July 2016). These activities include: promoting business competitiveness and retention through increased technical assistance resources, business training, one on one business support and working capital loan funds.

Disadvantaged Business Contracting and Local Hiring: Continuing TriMet's model for inclusive contracting, construction tasks will be broken into smaller packages to encourage hiring of Disadvantaged Business Enterprise firms (DBEs). Bid documents will require DBE subcontracting plans, along with local supplier plans and workforce training plans. Workforce training plans will encourage contractors to reach out to pre-apprenticeship and existing apprenticeship programs to support new people entering the construction trades, with targeted outreach in the project corridor. TriMet will also reach out to regional DBEs including those in the corridor, provide them with technical assistance, and host events to help introduce these subcontractors to prime contractors. As part of the outreach process, TriMet will partner with community-based organizations that serve residents in or near the area to ensure the opportunities are communicated to area residents, and those who have been displaced.

TriMet will track and report regularly on its efforts and achievements in DBE contracting, local hiring and apprenticeships.

Career Training: TriMet will partner with MHCC (which serves East Portland) and PCC to create clear pathways for students into careers at TriMet. This may include collaboration on short-term trainings, internships, new program development and/or advisory board participation.

Workforce Navigation and Development Services: PDC is committed to pursuing funding from Portland City Council and philanthropic partners to hire a workforce navigator for the East Portland corridor.

Transit Service Enhancements

Enhanced Frequency on Line 20: Subject to review and approval by TriMet's Board of Directors consistent with the TriMet Code and Title VI equity analysis, TriMet commits to making enhancements in weekday frequency on Line 20, which services E. Burnside and SE Stark, so that buses will arrive about every 15 minutes from the AM peak through to the PM peak in two steps: one in Spring 2017 and the remainder in Fall 2017.

Transit Service Planning: TriMet intends to reallocate vehicle hours made available from the replacement of Line 4-Division by the bus rapid transit project instead of using those hours from Line 4-Division to operate the BRT service. These hours (approximately 1,400 weekly vehicle hours) would therefore be available to increase service on existing lines or inaugurate new lines within the corridor at the time that the Powell-Division project opens for service, currently scheduled for Fall 2021. This remains TriMet's intention and barring any unforeseen changes in the economy or major funding sources, TriMet plans to deliver this substantial reinvestment in service to the corridor. If any unforeseen changes do occur, TriMet will consult with the community about how to prioritize service needs before any service changes or reductions are made. As with all service planning

decisions, TriMet would use the five priority considerations defined in TriMet's Service Guidelines Policy (Board Resolution #14-12-60) to inform the decision: equity, demand, productivity, connections, and growth.

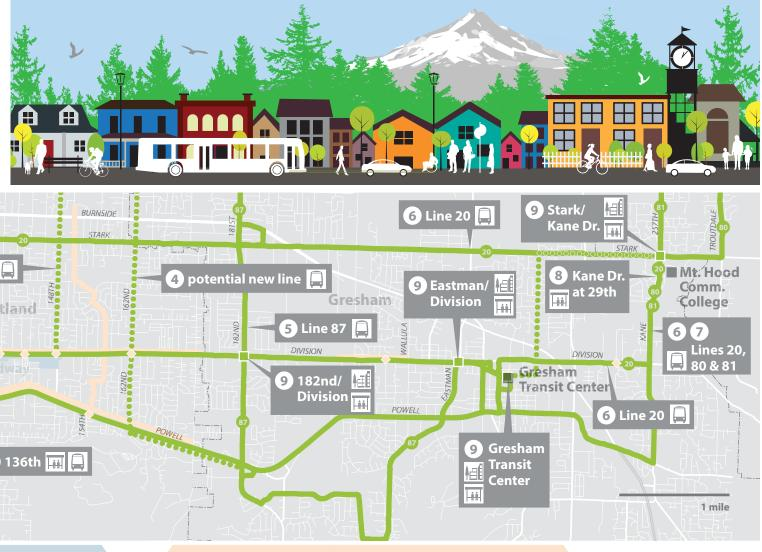
TriMet will work with the community to determine the best opportunities for redeploying these service hours. TriMet commits to consulting with representatives from EPAP, Division-Midway, APANO, Jade District and OPAL, as well as riders and others from communities in East Portland, to create a plan to reallocate the approximately 1,400 existing service hours on the Line 4. Potential routes include new north-south bus service on 148th and 162nd, as well as the desire for more service on 181st/182nd (Line 87). TriMet intends to include north-south service in the proposed service hours reallocation with details to be refined after a public process and a Title VI analysis.

Project and outreach staff will begin discussions with the community about how this service is allocated about 18 months before project opening (Spring 2020) with the intention of getting to a preferred scenario about a year before opening (Fall 2020) which will provide time for preparing for new service including any new bus stop work needed on new lines.

Annual Service Plan Enhancements: TriMet will continue to consult with representatives from EPAP, Division-Midway, APANO, Jade District and OPAL, as well as riders and others from communities in East Portland in determining future Annual Service Plan service enhancements.

Future Powell Boulevard High Capacity Transit Project: Metro does not consider the implementation of the Division BRT line to disqualify Powell Boulevard as a potential future High Capacity Transit (HCT) Project. Metro will advance the Powell Boulevard corridor for regional consideration and prioritization as one of the potential HCT corridors in the development of the Regional Transit Strategy as part of the Regional Transportation Plan (RTP) update.

POWELL-DIVISION CORRIDOR TRANSPORTATION AND DEVELOPMENT STRATEGY





Changes to bus service

HI Bus stop improvements

E Support for businesses near transit

Powell

Potential (1) Line 9-Powell Blvd transit service improvements. Possible options include additional service in peak-hours and limited stop service (TriMet)

Advancing Powell Blvd for regional consideration and prioritization within the **High Capacity Transit planning process**, and amending the Regional Transportation Plan to assert continued need for Powell Blvd transit improvements (Metro)

Bus stop improvements on (2) Powell at 39th, 82nd, 122nd, 136th (ODOT, TriMet)

Divison

3 **Division BRT:** provide faster, more reliable bus service with new, longer buses that carry more people and spend less time stopped. Upgrade bus stop amenities, including weather protection at every station (TriMet)

Construct pedestrian crossing improvements, sidewalk improvements, and new **ADA-compliant curb ramps** to improve safety and access to transit stations (TriMet)

Other transit service enhancements

Line 4-Division service hours (TriMet)

- North/south service:
- MHCC service:

Gresham Action Plan will focus on **placemaking and design upgrades to transit** stations, and support local businesses and business associations around key transit stations: 9 182nd/Division, Eastman/Division, Gresham Transit Center, and near MHCC at Stark/Kane Drive (Gresham)

EXHIBIT D - PAGE 1 OF 3

Bus service improvements from Service Enhancement Plans (TriMet, ongoing)

New and/or improved service connections within the corridor, reinvesting former

- Promising routes for **potential service enhancements** include:
- New service on (4) 148th Ave or 162nd Ave
- Upgrade frequency of service on (5) Line 87-Airport Way/181st

• Upgrade frequency of service on 6 Lines 20-Burnside/Stark, 7 80-Kane/ Troutdale Rd and 81-Kane/257th

Improvements at MHCC bus stops on (8) Kane Dr. at 29th. Improvements could include larger shelters with more seating and weather protection, etc. (TriMet)

POWELL-DIVISION CORRIDOR TRANSPORTATION AND DEVELOPMENT STRATEGY

The Powell-Division Corridor-Wide Strategy represents the commitments of project partners to pursue a coordinated set of actions that improve transit, safety, bicycle and pedestrian access, housing and equitable development in the greater Powell-Division Corridor. While a federally-funded BRT project on Division Street is a key element, additional coordinated investments are necessary to achieve the larger vision for the corridor. This includes transit, bike and pedestrian improvements on Powell Boulevard and connecting north/south streets, as well as programs to support affordable housing and economic development. Printed September 22, 2016





Affordable housing

Export local businesses

Placemaking , housing and job development

Portland

Maintain and enhance the Neighborhood Prosperity Initiative (NPI) work, including **hiring a Community Outreach Coordinator** (City of Portland, ongoing)

Track and better understand community impacts and change over a multi-year period (City of Portland, 2016-2018)

Business competitiveness and property development program: **provide assistance** to increase the competitiveness of existing businesses and property owners in the **1** Jade and Division-Midway NPIs (City of Portland, 2016-2023)

Support the production of more and a variety of types of affordable housing: secure funding for 300 new affordable rental housing units for households earning up to 60% of area median income (AMI) (City of Portland, through 2021)

Use existing and new programs and resources to help **preserve affordability in** 100 housing units serving families up to 80% AMI (includes both ownership and rental) (City of Portland, through 2021)

Develop small rental rehabilitation program to improve multi-dwelling standards in East Portland (City of Portland, 2017)

Stronger tenant protections: continue development and advocacy for just-cause eviction and other protections for tenants citywide (City of Portland, ongoing)

Gresham

Expand opportunity and increase the supply of jobs and housing in Gresham; Implement Gresham Action Plan with updated design standards, placemaking and development work (City of Gresham)

2 Focus on 182nd/Division, Eastman/Division, Gresham Transit Center, Stark and Kane (City of Gresham)

Metro, TriMet

Community partnership to **redevelop affordable housing** at **3** SE 82nd and Division (Metro, 2016-2018)

Visibility and access for businesses impacted by transit construction: work closely with Division Street businesses to maximize access and visibility during construction. Seek opportunities to **buy local** and **do business with small** businesses in the corridor (TriMet)

EXHIBIT D - PAGE 2 OF 3

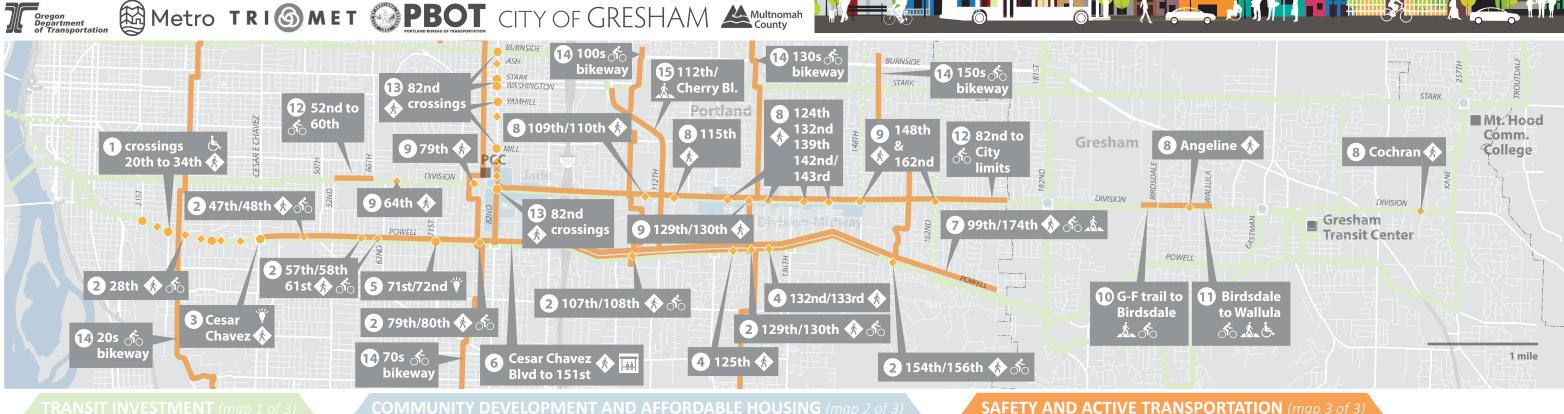
Disadvantaged Business Enterprise (DBE) and workforce development:

Outreach to local, minority and women contractors to participate in transit project construction; Promote apprenticeship opportunities for people of color, women, and economically disadvantaged workers in the construction trades (TriMet)

POWELL-DIVISION CORRIDOR TRANSPORTATION AND DEVELOPMENT STRATEGY

The Powell-Division Corridor-Wide Strategy represents the commitments of project partners to pursue a coordinated set of actions that improve transit, safety, bicycle and pedestrian access, housing and equitable development in the greater Powell-Division Corridor. While a federally-funded BRT project on Division Street is a key element, additional coordinated investments are necessary to achieve the larger vision for the corridor. This includes transit, bike and pedestrian improvements on Powell Boulevard and connecting north/south streets, as well as programs to support affordable housing and economic development. Printed September 22, 2016





🚯 Pedestrian crossings, rapid flash beacons, intersection improvements 🛛

Powell

Pedestrian crossing and intersection safety improvements 1 including ADA ramps at 21st, 24th, 26th, 31st, 33rd, and 34th (ODOT, 2016-2017)

Improve bicycle and pedestrian crossings on Powell at 2 28th, 47th/48th, 57th/58th. 61st. 79th/80th. 107th/108th. 129th/130th. 154th/156th (PBOT. TriMet. 2016-18)

Powell high crash area **safety improvements**: **illumination** and **right turn/bus** lane at (3) Cesar Chavez Blvd, enhanced pedestrian crossings at (4) 36th, 125th, and 132nd/133rd, illumination at 5 71st/72nd (ODOT)

Pedestrian crossing and bus stop improvements at selected locations from 6 Cesar Chavez Blvd to 151st (ODOT, 2016-2017)

More than **10 intersections** will receive **traffic signal safety upgrades** (ODOT, 2016-2017)

Reconstruct Powell from **7** 99th to 174th to one lane in each direction with center turn lane, enhanced bicycle facilities, landscape strip, lighting, pedestrian crossings, and sidewalks, 122nd to 136th funded (PBOT, ODOT)

Two fixed speed safety cameras on Powell (PBOT, 2018)

Division

් Bicycle facilities

Install rapid flash beacons at 8 109th/110th, 115th, 124th, 132nd, 139th, 142nd/143rd, Angeline, and Cochran (TriMet, PBOT, 2017)

Construct **crossing improvements** at 9 64th, 79th, 129th/130th, 148th, and 162nd (PBOT, TriMet, 2016-2018)

📩 Sidewalks

Two fixed speed safety cameras east of 122nd Ave. (PBOT, 2017)

b ADA ramps

Construct sidewalk and bike lane from the 10 Gresham-Fairview Trail to Birdsdale Ave. (City of Gresham, 2017-2018)

Pursue grant funding to construct new bicycle, pedestrian, and ADA improvements between **11** Birdsdale and Wallula. (City of Gresham)

Development of a citywide Gresham Active Transportation Plan (City of Gresham)

Construct pedestrian crossing and sidewalk improvements, and new ADA-compliant curb ramps to improve safety and access to transit stations (TriMet, 2019-2021)

Improve existing bike lanes along this High Crash Corridor; Install buffered/separated bike lanes between 12 52nd and 60th and between 82nd and Portland City limits (PBOT, 2016-2026)

Bus stop improvements

North/South

Pedestrian crossings along 82nd at **13** Ash, Salmon, and PCC and intersection safety improvements at Burnside, Stark, Washington, Yamhill, Mill, and Division (ODOT, 2016-2017)

Pursue funding to construct additional **safety and access improvements** in the 82nd Ave of the Roses Implementation Plan (ODOT, 2016-2021)

Pursue funding to plan and build **local street safety** and **sidewalk improvements** in the Jade District and East Portland, including 130th between Division and Stark (PBOT, 2016-2026)

(PBOT, 2016-2021)

(PBOT, 2017)

EXHIBIT D - PAGE 3 OF 3

Illumination

Neighborhood Greenway bicycle improvements to 14 20s, 70s, 100s, 130s, 150s.

Construct sidewalks on **15** 112th/Cherry Blossom between Powell and Stark



Memo

Date:	November 7, 2016
То:	Powell-Division Transit & Development Project Steering Committee
From:	Neil McFarlane, General Manager
CC:	Bernie Bottomly, Alan Lehto
Subject:	Reallocation of Line 4 Service Hours with Powell-Division Project Opening

The Powell-Division Project Steering Committee is close to deciding on a Locally Preferred Alternative (LPA) recommendation for the region's first corridor-based bus project and the important infrastructure and access improvements that go along with an investment of this size.

BRT service will represent a substantial increase in weekly vehicle hours. Throughout our conversations about the project, TriMet staff and leadership have been clear about our intention to reallocate weekly vehicle hours made available from the replacement of Line 4 by the bus rapid transit project instead of using those hours from Line 4 on the BRT service. These hours would therefore be available to increase service on existing lines or inaugurate new lines within the corridor at the time that the Powell-Division project opens for service, currently scheduled for Fall 2021. This remains our intention and barring any unforeseen changes in the economy or major funding sources, we plan to deliver this substantial reinvestment in service to the corridor.

We have heard a clear desire from groups representing East Portland such as EPAP, Division Midway, APANO, and Jade District for new north-south bus service, on 148th and 162nd as well as the desire for more service on 181st/182nd (Line 87). I commit TriMet to consulting with representatives from these groups as well as riders and others in the communities in East Portland. We have also heard strong interest from other communities within Portland for additional service on Powell Blvd and other north-south connections in east Multnomah County. Attached are several different scenarios for how the hours from 4-Division could be reallocated to other and new service. One of the reallocated service hours scenarios that was presented to the steering committee and interested members of the public in April was adding 30 minute service to both 148th and 162nd as well as increasing service on line 87 on 181st (Scenario B in the attached). This scenario would likely utilize all existing reallocated service hours. As you can see, all the scenarios include some version of enhancements to north-south service. TriMet intends to include north-south service in the proposed service hours reallocation with details to be refined after a public process and a Title VI analysis.

EXHIBIT E - page 2 of 5

As TriMet has successfully done in realigning bus service when opening light rail projects, the agency will work with the community to determine the best opportunities for redeploying these service hours. Project and outreach staff will begin discussions with the community about how this service is allocated about 18 months before project opening (Spring 2020) with the intention of getting to a preferred scenario about a year before opening (Fall 2020) which will provide time for preparing for new service including any new bus stop work needed on new lines.

Both this project and the reallocation of service hours are a substantial increase in total service hours for this area of the region and will provide great benefit to the community—I look forward to a successful project opening and a broad service increase like those depicted in the attachment in Fall 2021.

Representative Service Options with Powell-Division Transit and Development Project Updated: 11/6/2016

	Current (2016)	
	Approx.	
	Approx. Weekly	
	Vehicle	Number
	Hours	of Buses
4-Division	1400	17

Options for Reallocating Service Resour Connecting service identified in Eastside SEP 148th Ave new service 30 min headways all day 15 min peak; 30 min midday, evenings and weeken 162nd Ave new service 30 min headways all day 15 min peak; 30 min midday, evenings and weeken 182nd Ave service increase Line 87 upgrade to Frequent Service Line E - 223rd - Troutdale new service 30 min headways all day 15 min peak; 30 min midday, evenings and weeken Line 21 - Hogan-Sandy increase 15 min weekday midday and peaks Powell Blvd Additional peak-only peak-direction limited stop sv Other Options not shown on map could include more 82nd Ave, new Line "Y" north-south service or othe identified in Service Enhancement Plan Visions

EXHIBIT E - page 3 of 5

rces			
	Approx.		
	Weekly		
	Vehicle		
)	Hours	Buses	
	400	3	
nds	500	6	
	400	3	
nds	500	6	
	650	5	
	500	4	
nds	650	7	
	250	4	
vc	150	4	
e north-south service on			
er ptenti	al enhance	ements	

<u>Scenario A</u>

Start Division HCT service

Then make the following changes in other service...

Starting budget (Hours from replacing 4-Division)	Weekly Vehicle Hours 1400	Buses 17
Add 148th 30 min svc	- 400	- 3
Add 162nd 30 min svc	- 400	- 3
Add 223rd - Troutdale 30 min svc	- 500	- 5
	= 100	= 6
(remainder can	be used on other smaller svc enhnac	ements in the area)



<u>Scenario B</u>

Start Division HCT service Then make the following changes in other service...

	Weekly		1
	Vehicle Hours	Buses	C
Starting budget (Hours from replacing 4-Division)	1400	17	
			 114
Upgrade 181st-182nd to almost Frequent Service	- 650	- 5	
Add 148th 30 min svc	- 400	- 3	4
Add 162nd 30 min svc	400	- 3	101
	= -50	= 6	D
			/



EXHIBIT E - page 4 of 5



Division HCT service New or enhanced bus service



Division HCT service New or enhanced bus service

<u>Scenario C</u>

Start Division HCT service

Then make the following changes in other service...

Vehicle Hours	Buses
1400	17
_ 250	_ 4
_ 400	_ 3
_ 500	_ 6
150	4
= 100	= 0
	1400 - 250 - 400 - 500 - 150

(remainder can be used on other smaller svc enhnacements in the area)

<u>Scenario D</u>

Start Division HCT service

Then make the following changes in other service...

	Weekly	
	Vehicle Hours	Buses
Starting budget (Hours from replacing 4-Division)	1400	17
Add 148th 15 pk/ 30 min midday svc	_ 500	_ 6
Add Line E - 223rd-Troutdale	_ 650	_ 7
Add Powell Blvd peak only svc	150	4
	= 100	= 0
(remainde	r can be used on other smaller syc enhnace	ments in the area)

(remainder can be used on other smaller svc enhnacements in the area)





EXHIBIT E - page 5 of 5



Division HCT service New or enhanced bus service

Division HCT service New or enhanced

bus service