CENTRALCITY 2035

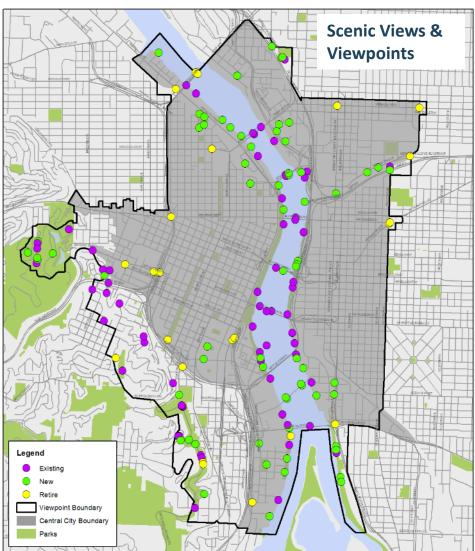
Decision Packet B: Scenic Resources

PSC Work Session 1 – 9/27/2016









 \cap

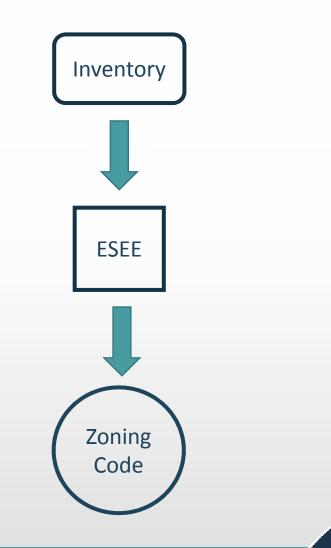


Scenic Resources

Statewide Planning Goal 5 requires a specific process.

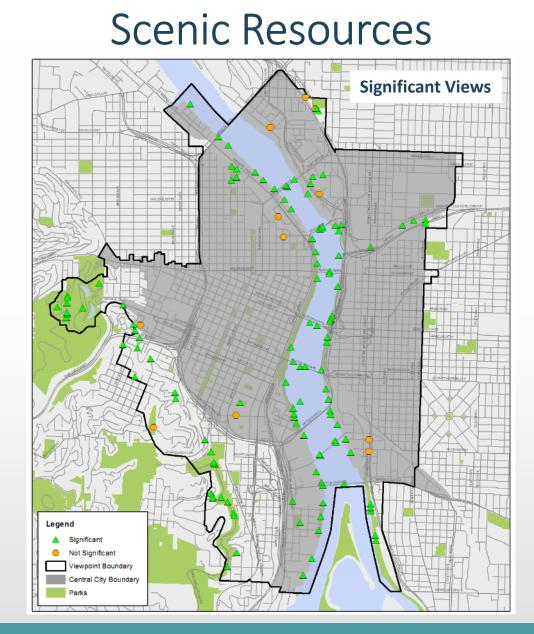
Goal 5 does not prescribe an outcome to the process.

Jurisdictions have flexibility to make policy choices.





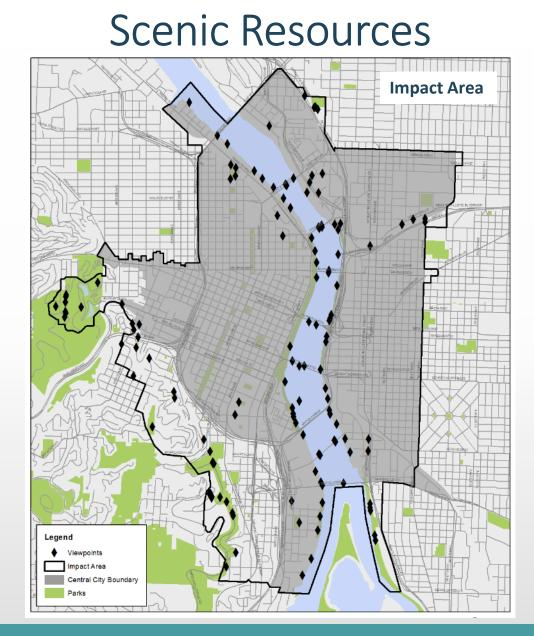




 \cap

O

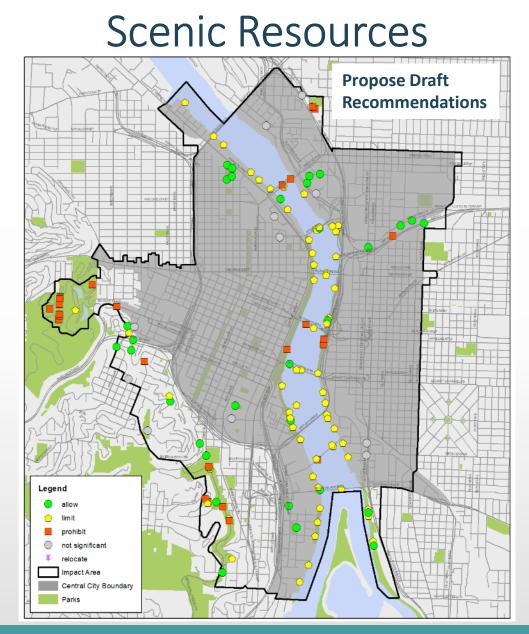




 \cap

O







Discussion Packet B: Scenic Resources

B1: View of Mt Hood from the Japanese Garden

B2: View of the Vista Bridge from Jefferson St

B3: View of Mt Hood from Salmon Springs












B1: View of Mt Hood from Japanese Garden





Staff Recommendation: Retain the Proposed Draft version (left photo)













Proposed Draft Heights






Staff Recommendations:

- 1. Amend the heights along Jefferson St to 75ft
- 2. Add a new viewpoint at Collins Circle
- 3. Add actions to develop the viewpoint at Collins Circle and improve pedestrian connectivity



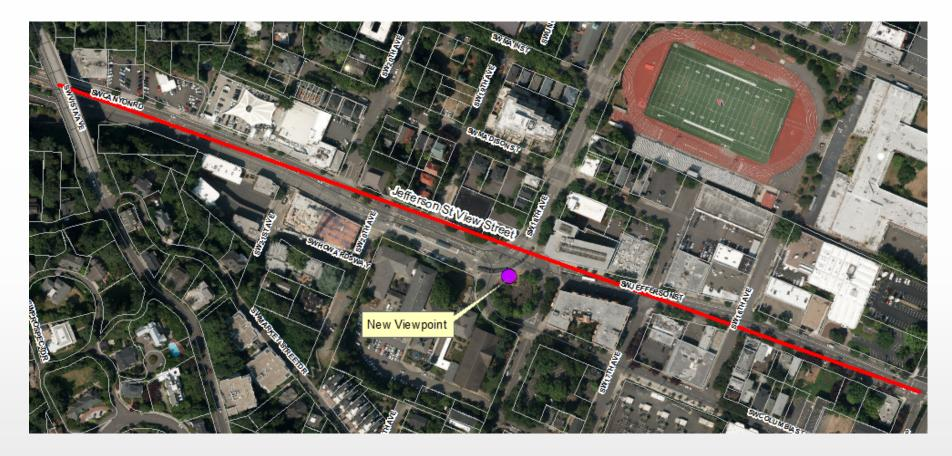




1. Amend the heights along Jefferson St to 75ft







2. Add a new viewpoint at Collins Circle









3. Develop a formal viewpoint and improve pedestrian connectivity





Staff Recommendations:

- 1. Amend the heights along Jefferson St to 75ft
- 2. Add a new viewpoint at Collins Circle
- 3. Add actions to develop the viewpoint at Collins Circle and improve pedestrian connectivity















Existing Base Heights

Proposed Draft Bonus Heights





MARKE



<u>Staff Recommendation</u>: Amend the view corridor by narrowing it and by raising the bottom elevation



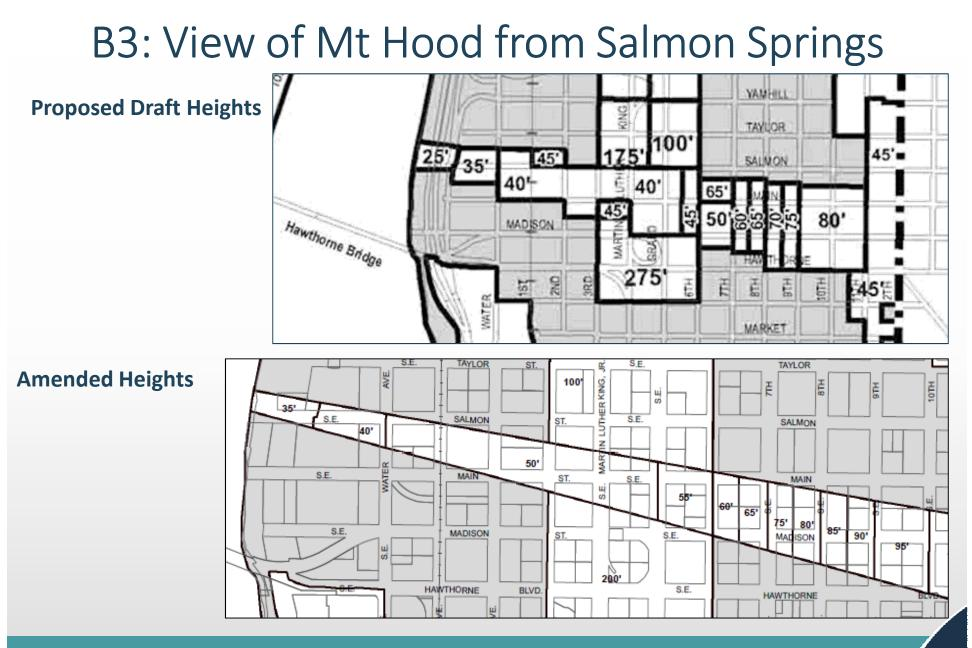




Bureau of Planning and Sustainability Innovation. Collaboration. Practical Solutions.



19









Zone: IG1(EX) Current Code: 6-8 stories Amended Code: 3-4 stories



Zone: IG1(EX) Current Code: 7-9 stories Amended Code: 3-4 stories









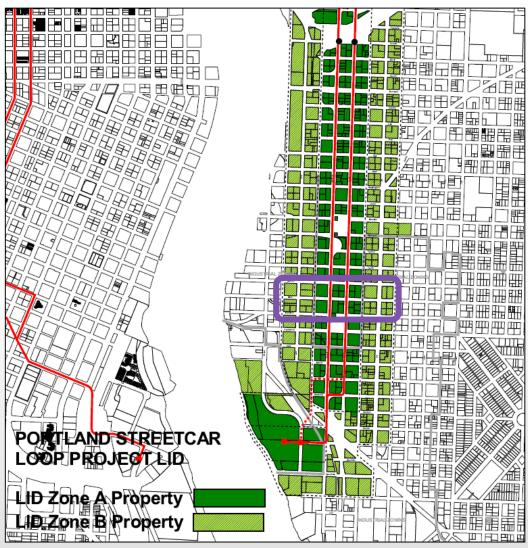
Zone: IG1 Current Code: 6-7 stories Amended Code: 3-4 stories



Zone: EX Current Code: 9-11 stories Amended Code: 3-4 stories











<u>Staff Recommendation</u>: Amend the view corridor by narrowing it and by raising the bottom elevation

