2035 TSP Bureau Draft Recommendations

Planning and Sustainability Commission Hearing

February 24, 2015

WE KEEP PORTLAND MOVING.



What We'll Cover

- A. Policies, Projects, and Programs
- B. Financial Plan
- C. Analysis, Public Involvement, Next Steps



Transportation Policies

- Transportation Polices are primary in Chapter 9 of the Proposed Comp Plan. Greater emphasis on safety, accessibility, equity, health, and prosperity in the goals and policies.
- Additional uses of the right of way (ROW) and street design policies are in **Chapters 3, 4 and 8**. These policies recognize that one size or one approach does not fit all types of streets in Portland.
- ☐ Transportation demand management, parking and finance policy updates highlight our need to efficiently manage physical and fiscal resources.
- ☐ The multi-modal transportation hierarchy policy and implementation are being discussed with the chairs and vice chairs of the modal advisory committees.




Caveats

Technical Update

- Projects from existing plans
- New projects from plans in next TSP
 Project descriptions too vague
- "Economic Benefit" too vague
- Extremely limited funding





Major Projects + Citywide Programs

Outcome-Based Plan: Five Steps

- 1. Identify key outcomes
- 2. Develop candidate list
- 3. Develop, test and apply evaluation criteria
- 4. Match projects & revenues
 - 5. Model **Performance**



1. Identify Key Outcomes













Transportation Planning Rule

The Seven Outcomes:

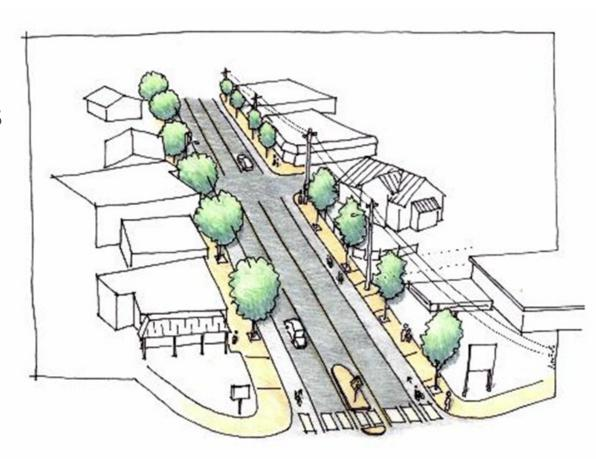
- 1 Improve access to daily needs, such as jobs, schools, grocery stores, health care
- 2 Reduce/eliminate transportation fatalities and injuries
- 3 Improve health by increasing walking and bicycling
- Increase economic benefits, such as access to family wage jobs and freight access
- Ensure disadvantaged communities benefit as much or more than non-disadvantaged communities
- Reduce global warming pollution from transportation
- 7 Prioritize the most cost-effective projects



2. Develop Candidate List

Candidate List

- 2007 TSP unfinished projects
- 2014 RTP
- Major Projects from 19 adopted plans
- Citywide Programs (smaller projects) from 19 adopted plans






Proposed Citywide Programs

Strengthen Programs:

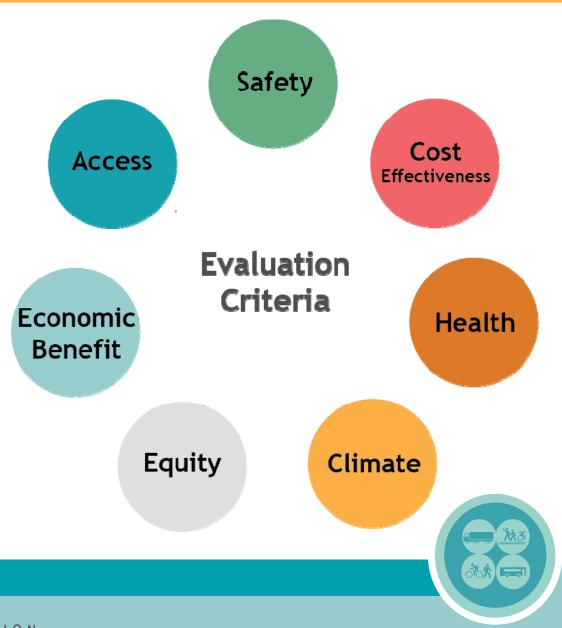
- Many small projects languish
- Seek ongoing funding
- Improve competitiveness for grant funding
- Consistent with Out Streets
- Citywide Programs project lists will be included in the TSP



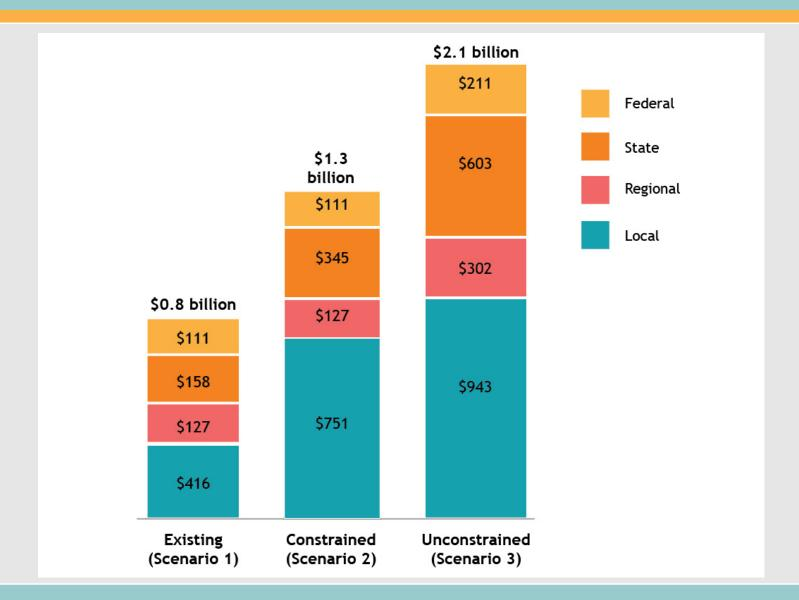
3. Develop, Test, Apply Criteria

Based on:

- Achieving 7 outcomes
- Incorporates strengthened outcomes: equity, climate, economic benefit, health
- Community support
- Vetted process



4. Match Projects to Revenue Sources



Result: TSP Project + Program Tiers





Results: Major Project examples (partial)

NE/SE 122nd Avenue Corridor Improvements Outer Division Streetscape Improvements SW Barbur Corridor Improvements Stark/Washington Streetscape Improvements North Lombard Corridor Improvements Sandy Boulevard Corridor Improvements, phase 2 Gateway Street Improvements, phase 2 Capitol Highway Safety Improvements Central City Multimodal Safety Project



Results: Major Freight Projects (partial)

I-405 Corridor ITS Improvements Central City Transportation System Management Southern Triangle Circulation Improvements Columbia Blvd/Railroad Bridge Replacement Marine Drive ITS Improvements Columbia Blvd/Columbia Way Bridge Replacement NE 47th Ave Corridor Improvements Airport Way ITS Rivergate Boulevard Overcrossing



Results: Draft Citywide Programs

Pedestrian Network
Completion
\$63m

Safe Routes to School \$78m

High Crash Corridors \$64m

Bikeway Network Completion \$24m

Transit Priority \$9.5m

Transportation & Parking Demand Management \$19.5m

Neighborhood Greenways \$19m

Freight Priority \$9.5m Transportation
System
Management
\$9.5m

5. Model Performance

Baseline

- Run 1. Model comprehensive plan changes
- Run 2. Model draft TSP Major Projects
 - + Adjustments for Citywide Programs
 - + Policy changes
- Run 3. Recommended projects, programs, policies



TSP Financial Plan

Financial Plan Process

Step One

Identified revenue sources

17 Existing Funding Sources

10 New Funding Sources Step Two

Developed 3 Revenue Forecasts

Existing Revenues

Constrained Revenues

Unconstraine d Revenues

Step Three

Identified Funding Restrictions

Local Control

Development

Multimodal

Freight

Streetcar

Step Four

Used evaluation criteria to prioritize projects and programs

> Constrained Projects & Programs

Unconstrained
Projects &
Programs

We Are Here



Step Five (ongoing)

Refine project & program lists and revenues

Analysis & Modeling

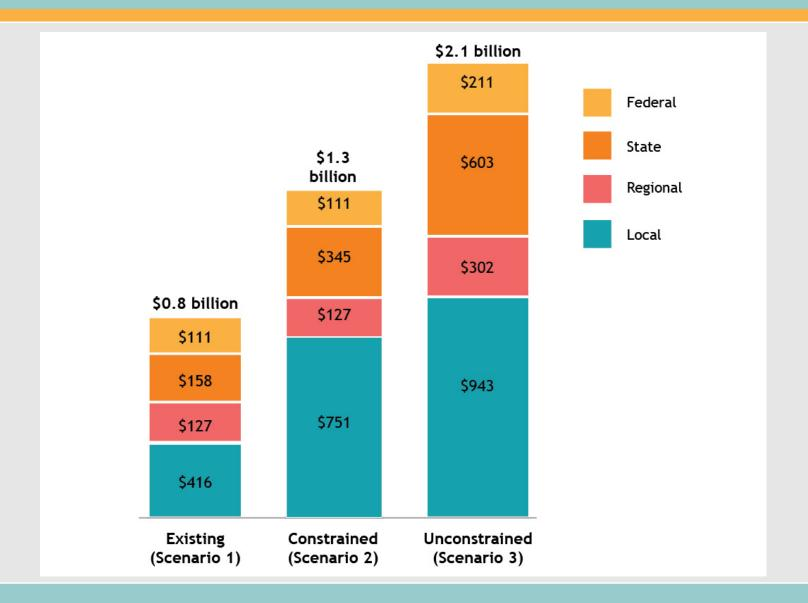
Public /
Agency
Comments

Planning & Sustainability Commission

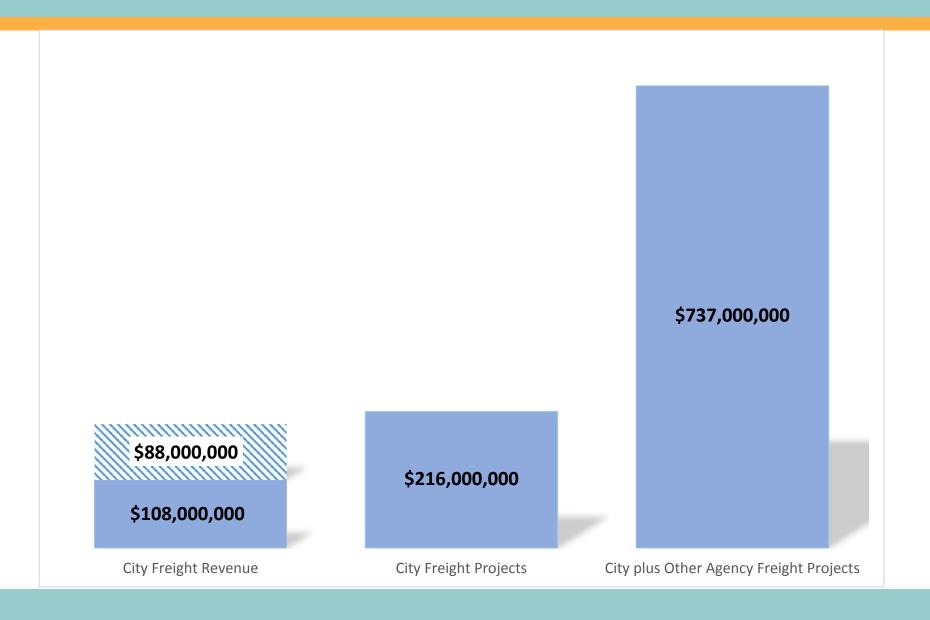
In spring 2015

Updated Major Project & Citywide Program Lists Years 1-5, 6-10, 11-20

Revenue Scenarios (Capital, City-Led)

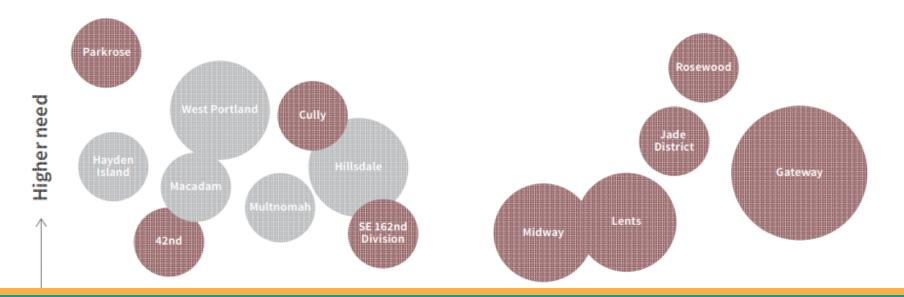


Freight Revenue & Constrained Costs



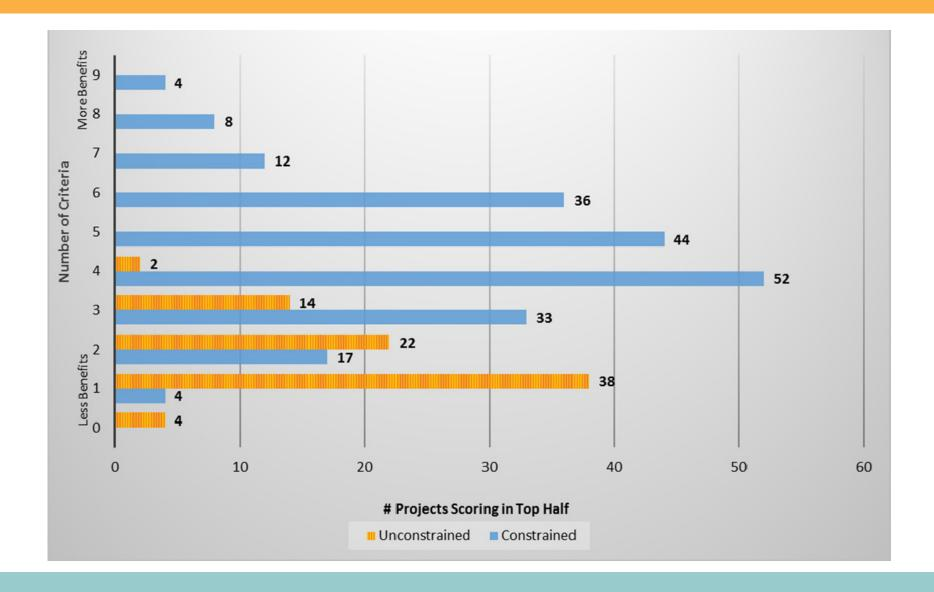
Invest to reduce disparities

2 Invest to enhance neighborhoods and accommodate growth



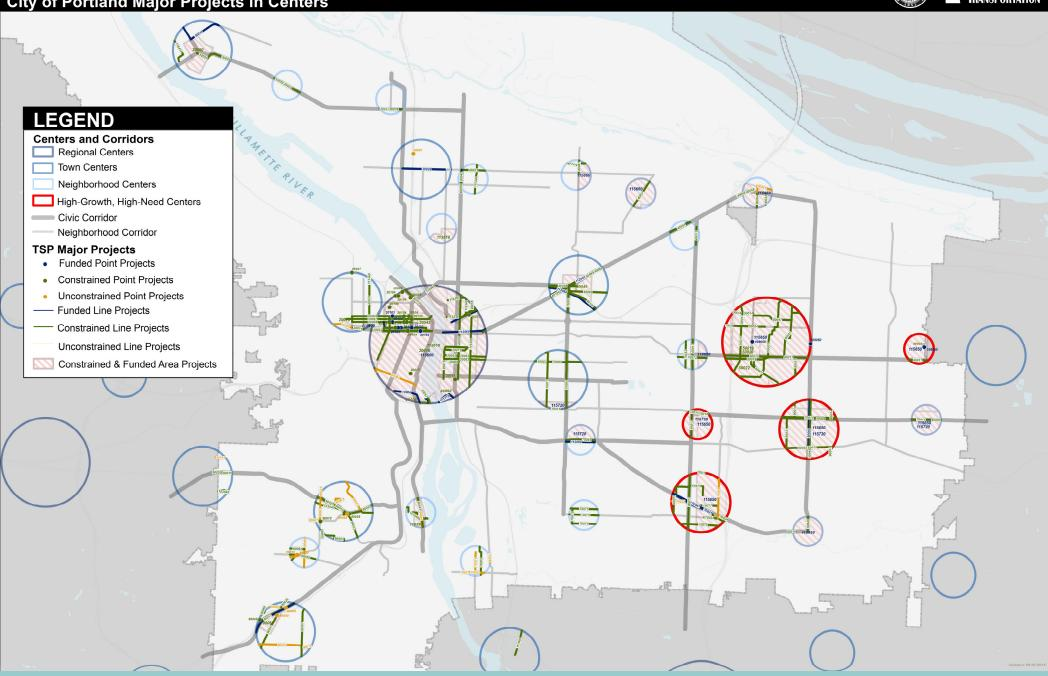
Analysis

Major Project & Citywide Programs in Top Half of Evaluation Criteria



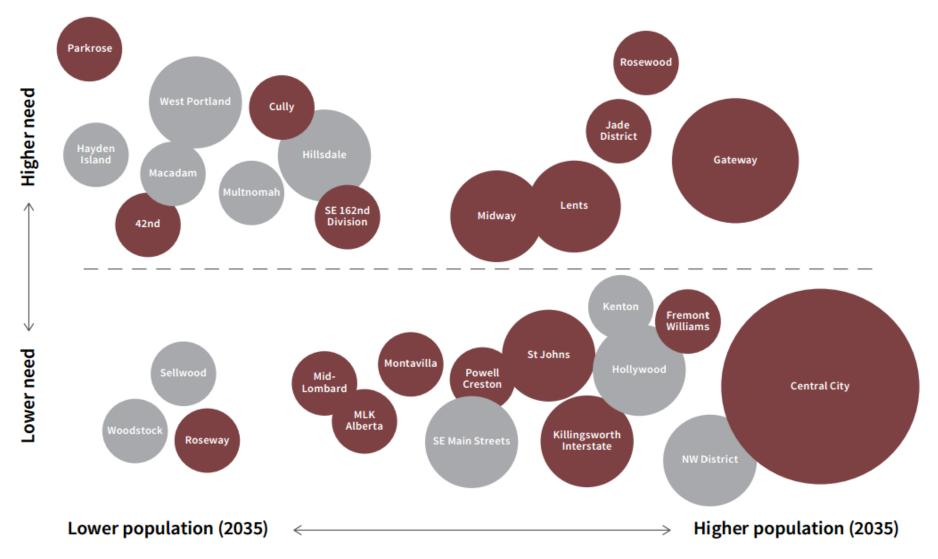
TRANSPORTATION SYSTEM PLAN City of Portland Major Projects in Centers





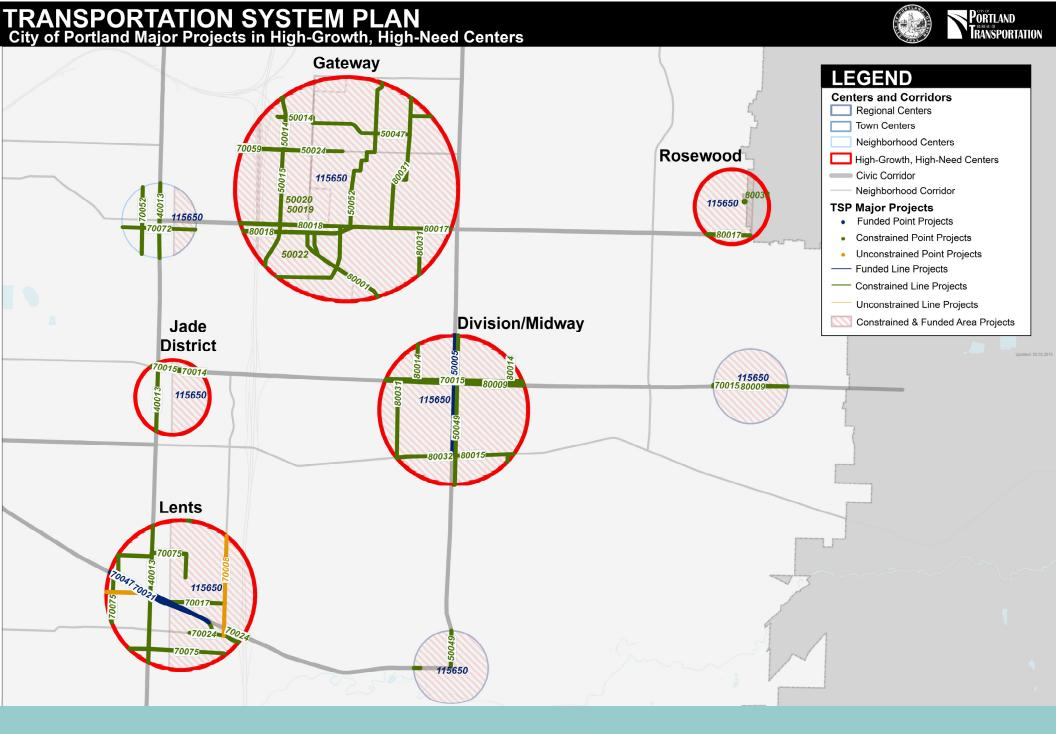
1. Invest to reduce disparities

2. Invest to enhance neighborhoods and accommodate growth



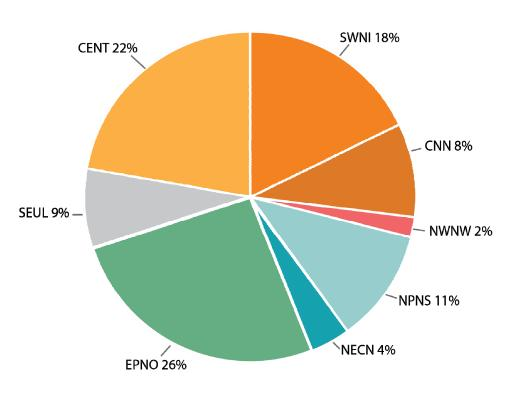
3. Respond to opportunities and maintain existing services

4. Fill service gaps and accommodate growth



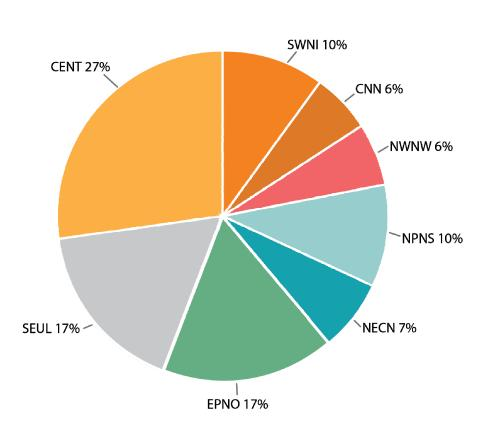
Geographic Constrained Spending & 2035 Growth

Share of Constrained Spending* (~ \$1 Billion) Allocated by Geography



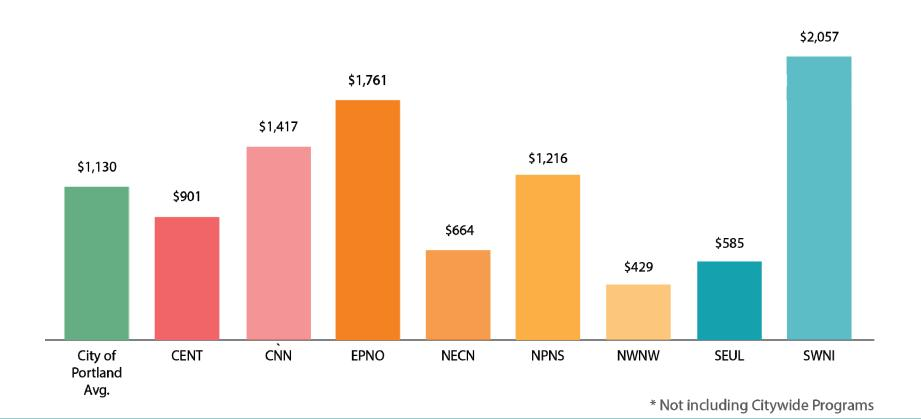
^{*} Not including Citywide Programs

Share of Projected 2035 Households & Jobs by Geography

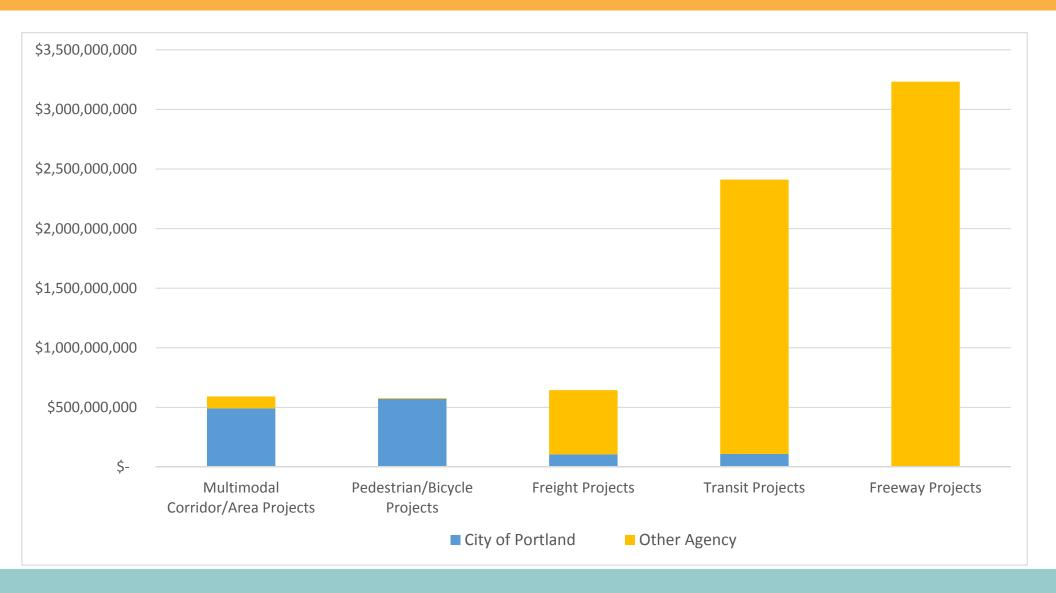


Geographic Constrained Spending Per User

Constrained Spending* Allocation Per User (Projected 2035 Households + Jobs) by Geography



Constrained Investments by Mode & Agency



TRANSPORTATION SYSTEM PLAN City of Portland Freight-Beneficial Projects PORTLAND TRANSPORTATION **LEGEND TSP Major Freight Projects** Funded Point Projects Constrained Point Projects **Unconstrained Point Projects** Funded Line Projects Constrained Line Projects Unconstrained Line Projects Constrained Area Projects

Results: Supporting Comp Plan Outcomes

Policies

Stronger Land Use and Transportation Focus

"Design for All"
ages/abilities/modes of
transportation, local
context along street
length.

Investments and policies to meet industrial and land use goals

New "transportation hierarchy" supporting multimodal transportation system.

Projects

Eastside MAX Station
Pedestrian
Improvements

I-405 Safety and Operational Improvements

NW Naito Multimodal Safety Improvements

Foster Road Streetscape Improvements

Programs

Safe Routes to School

Transit Priority

Freight Priority

Neighborhood Greenways

High Crash Corridors

Pedestrian Network Completion

Outcomes

Safety

Equity

Health

Economic Benefit

Climate

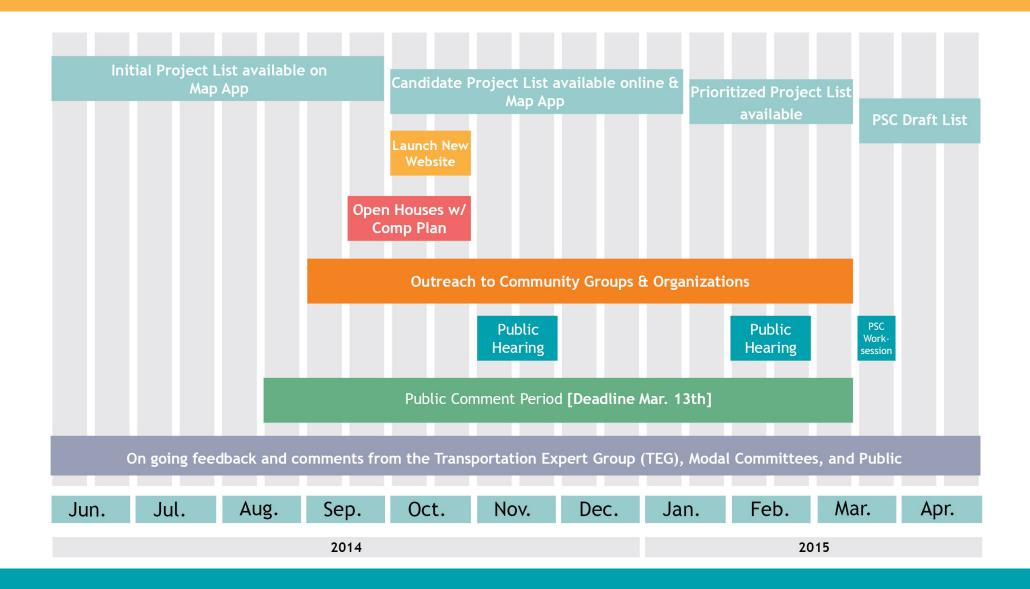
Access

Cost Effectiveness




Public Involvement

Public Involvement: Timeline



Public Involvement



- 16 Outreach Events(Neighborhood Coalitions + Business Partners)
- Website updates (Jan. 30th) − Staff
 Report, Recommendations list,
 and TSP Online Open House
- 4 Committee feedback events –
 TEG, BAC, PFC, PAC
- Over 900 letters and comments from the public

What We Heard

Policies

 Strengthen safety policies and investments
 Remove freight from hierarchy

 Major projects

 Broad support for projects in 1 – 10 year tier
 Some constrained and unconstrained need phasing or re-scoping
 Is there enough freight investment?
 Is there enough investment in low growth areas with gaps & deficiencies

 Citywide Programs

 Broad support for stronger programs
 How will we adequately fund programs?

Process Develop process for evaluating new projects in next TSP, e.g. SWIM

Short turn-around

Have received project recommendations from 23 organizations

What criteria and process(es) will we use to prioritize small projects?



Next Steps...

Current Phase

- 3/10 PSC Work Session
- 3/13 Public Comment Deadline
- 3/24 PSC Work Session
- April Revisions to Policies,
 Projects, Programs
- Modeling results

Next Phase

- Implementation strategies
- Modal Plans
- Modify Street Classifications
- Citywide Parking Toolkit
- Transportation Demand Management
- District Policies
- Other Compliance Elements
- Online/Web Integration
- New Project Tracking Interface





Thank You

For more information please contact:

Courtney Duke - Policy/Process/Public Involvement Courtney. Duke@portlandoregon.gov 503-823-7265

Peter Hurley - Projects/Programs/Performance Peter.T.Hurley@portlandoregon.gov 503-823-5007