

2035 Comprehensive Plan Work Session

November 18, 2014



Bureau of Planning and Sustainability Innovation. Collaboration. Practical Solutions.



Today's Agenda

- CIC Update
- Bureau Observations
- Work Session Schedule
- Commissioner Observations





Plan Elements





The Facts

- Buildable Lands Inventory (BLI)
- Infrastructure Condition and Capacity
- Housing Needs Analysis
- Economic Opportunities Analysis (EOA)*
- Natural Resources Inventory (NRI)

* The EOA has been withdrawn and will be revised in 2015



THE PORTLAND PLAN

Prosperous. Educated. Healthy. Equitable.

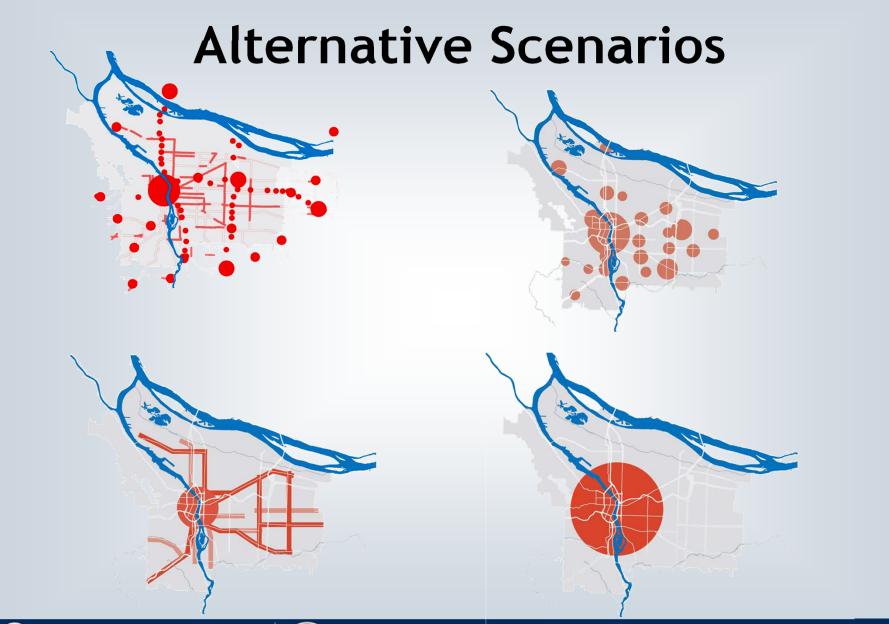


Performance Measures

Complete Neighborhoods	Tree Canopy
Access to Frequent Transit	Watershed Health
Access to Family Friendly Bike Network	Vehicle Miles Traveled
Housing Mix	Mode Split
Housing Affordability	Carbon/GHG Emissions
Risk of Displacement/Gentrification	Access to Family Wage Jobs
Parks & Natural Area Access	









Comparing Growth Patterns



Default Growth Scenario

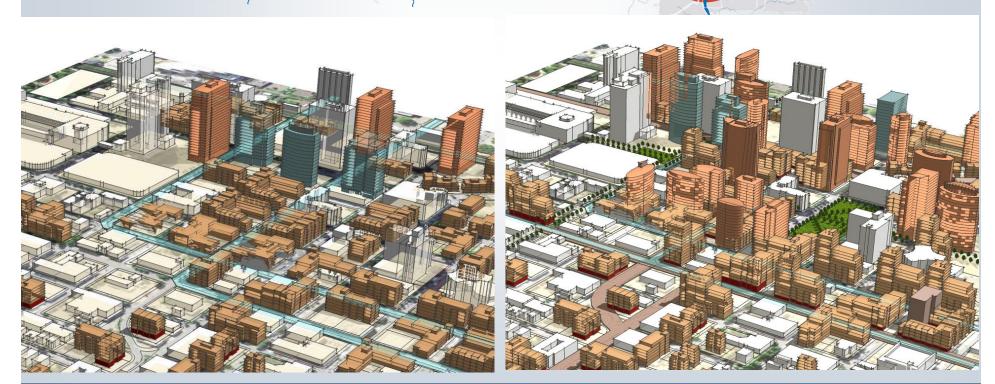
Corridor Growth Scenario

Hubs Growth Scenario





Comparing Growth Patterns





Bureau of Planning and Sustainability Innovation. Collaboration. Practical Solutions.



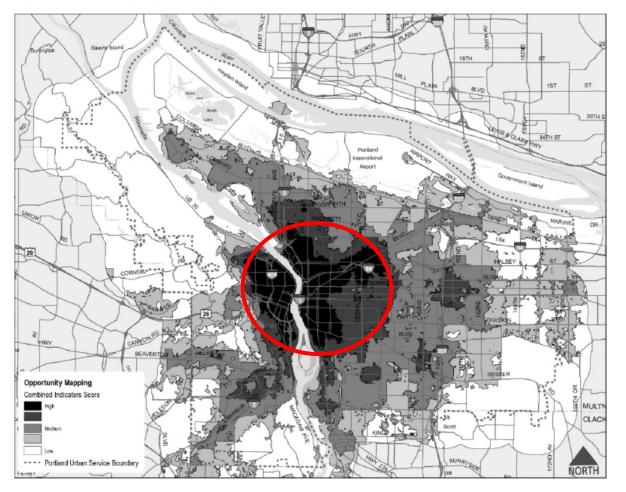
Legacy Development Pattern

0



Access to Opportunity

Figure 5-1. Housing Opportunity Map




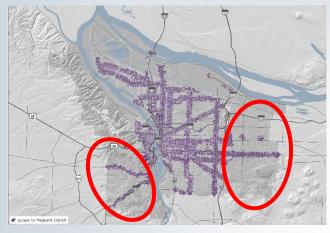


Bureau of Planning and Sustainability Innovation. Collaboration. Practical Solutions.

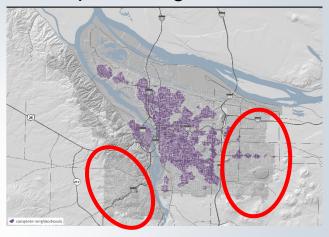


Gaps

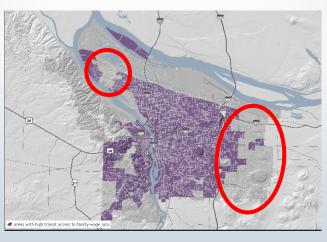




Complete Neighborhoods



Access to Jobs





Seven Key Directions

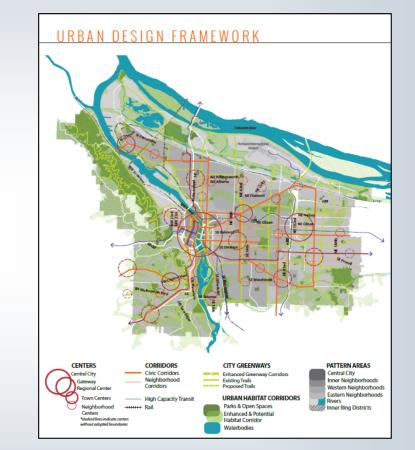
- 1. Create complete neighborhoods
- 2. Encourage job growth
- 3. Create a low-carbon community
- 4. Protect natural areas and open spaces
- 5. Provide reliable infrastructure that equitably serves all parts of the city
- 6. Improve Resiliency
- 7. One size does not fit all





Urban Design Terms

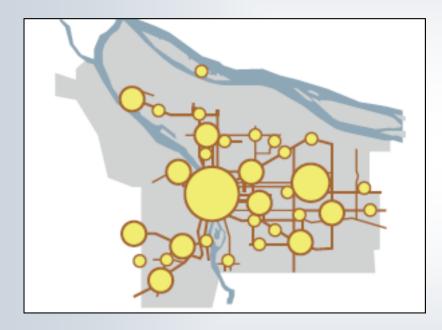
- Town Centers
- Civic Corridors
- Neighborhood Centers
- Station Areas
- Greenways and Habitat
 Corridors
- Employment Districts



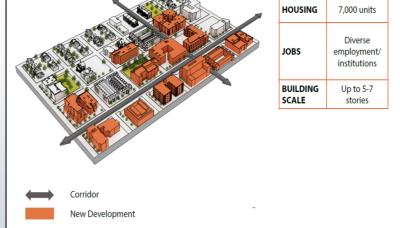
Pattern Areas – Inner, East, West, River



Centers and Corridors Typology



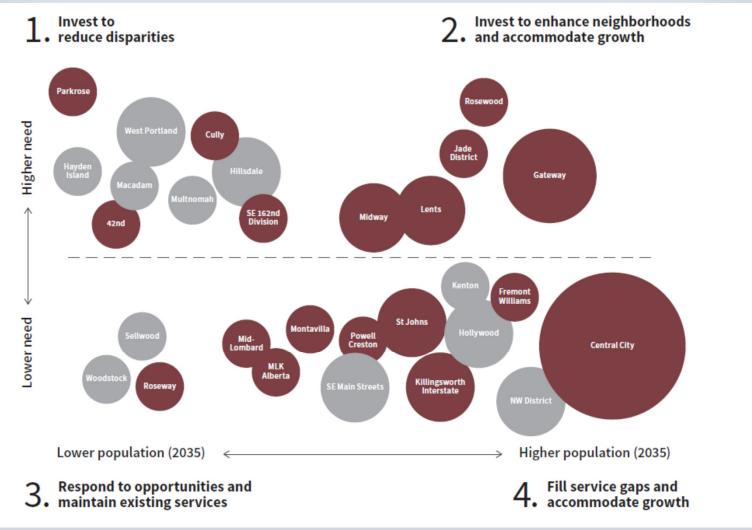








Investment Strategy

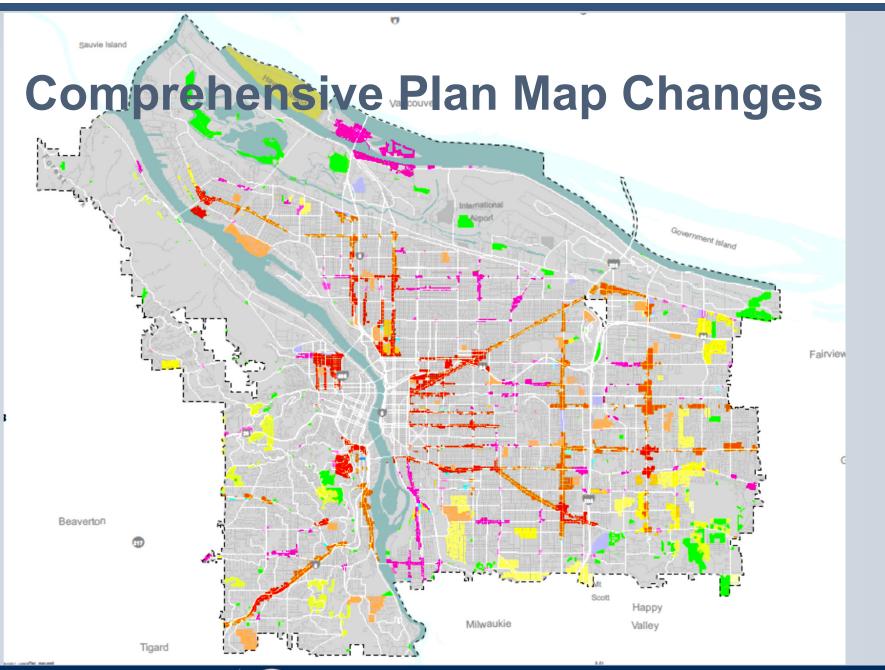




Periodic Review

- Task 1- Community Involvement Plan (acknowledged 2010)
- Task 2 Inventory and Analysis (acknowledged 2014)
- Task 3 Consideration of Alternatives
- Task 5 Implementation (coming in 2015)





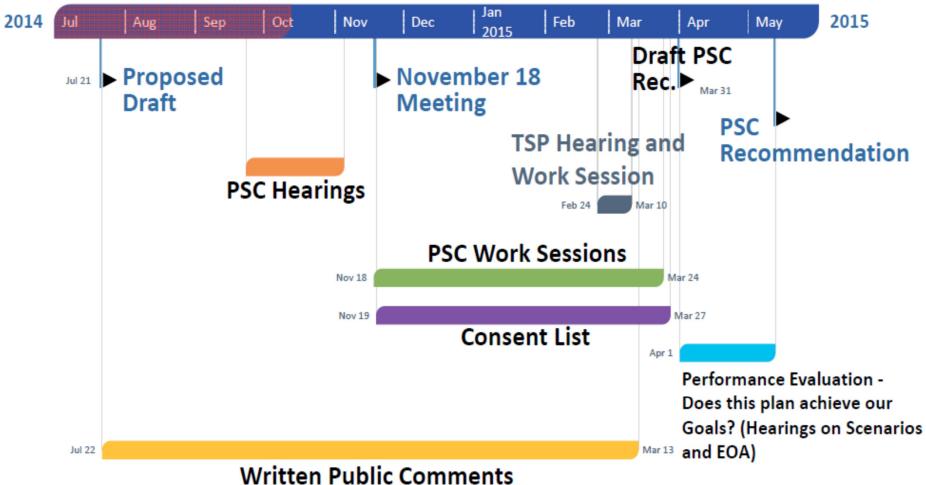
Work Sessions

- November 18, 2014
 - 1. CIC Report
 - 2. Staff Recommendations Memo
 - 3. Other City Bureau Observations
- More Work Sessions in January March
- Additional TSP Hearing in February
- Performance Evaluation Does the plan meet our goals? Employment Opportunities Analysis (EOA) and Growth Scenario Addendum



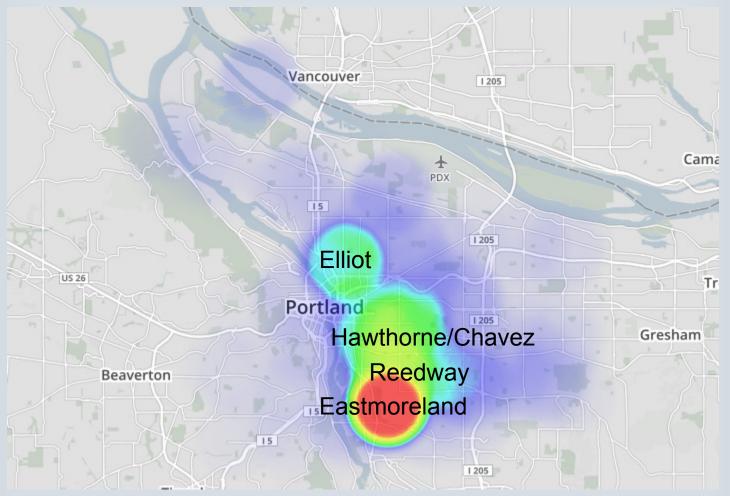


PSC Comprehensive Plan Sequence

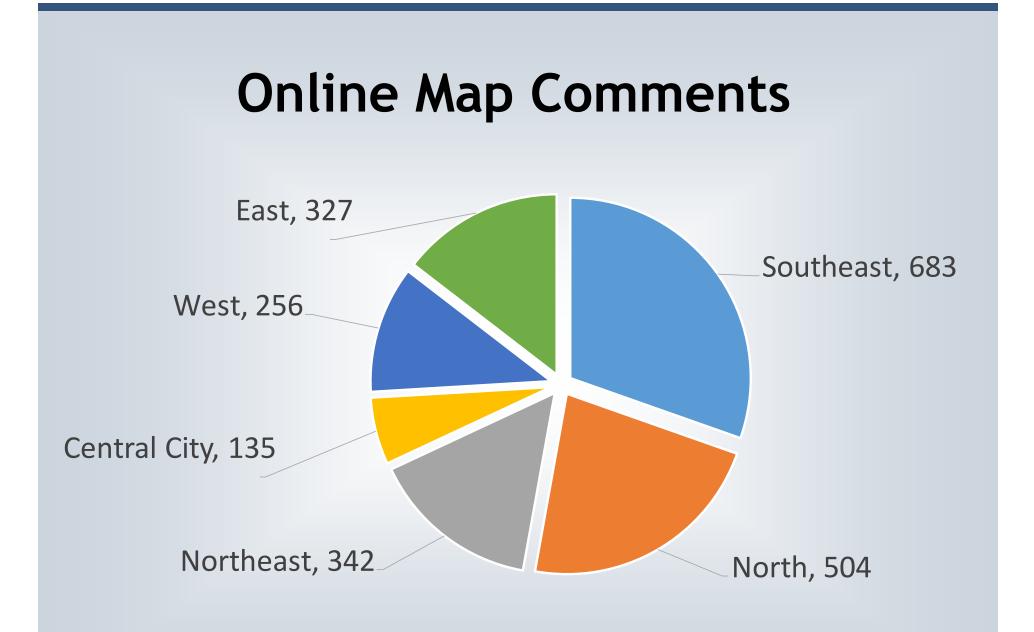




Online Map Comments





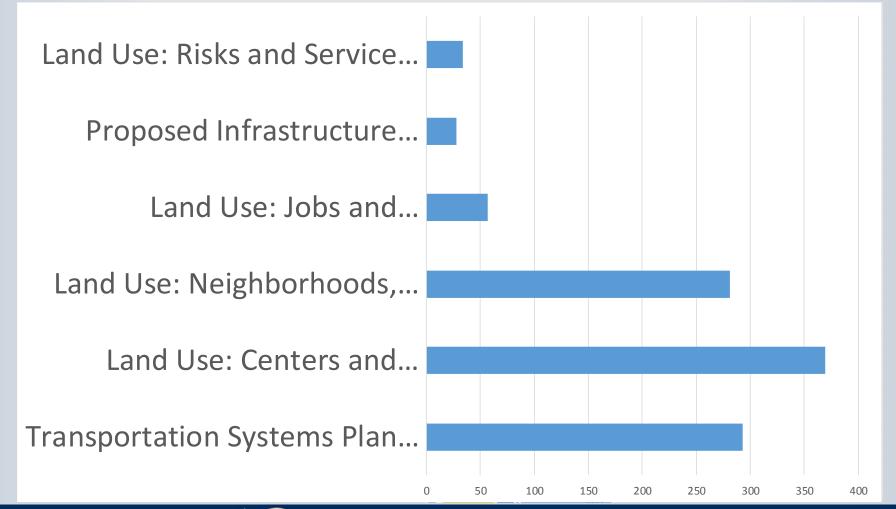






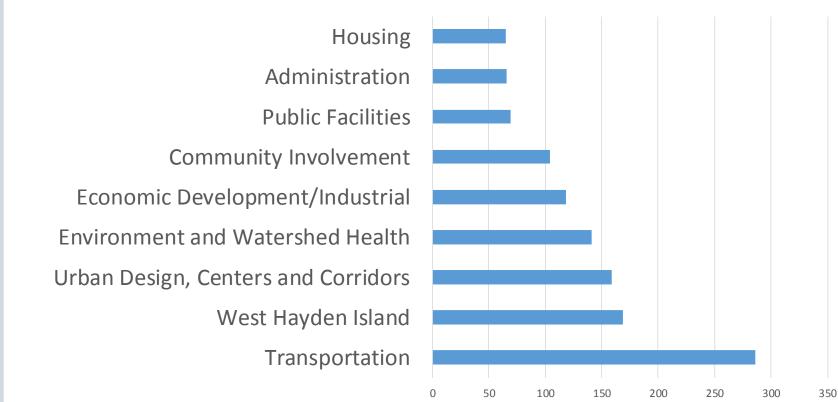
2035 Comprehensive Plan | 22

Online Map Comments





Policy Comments



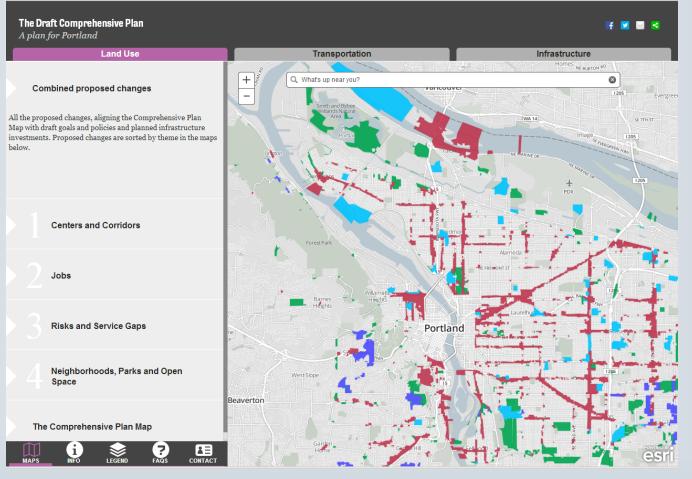


The Map App (Comments)

🗱 Comprehensive Plan 🗄 x 🚱 Task 2. Inventory and x 🕻 🇱 Comprehensive Plan 🗄 x 🏹 🏭 Comprehensive Plan 🗄 x 🏹 🚱 Centers and Corridona x 🎢 🎇 Comprehensive Plan 🗄 x 👘 💷 💷 💷 💷

← → C [test.portlandmaps.com/bps/cpmapp2/

💠 🔛 Apps 🛛 Suggested Sites 🗀 Imported From IE





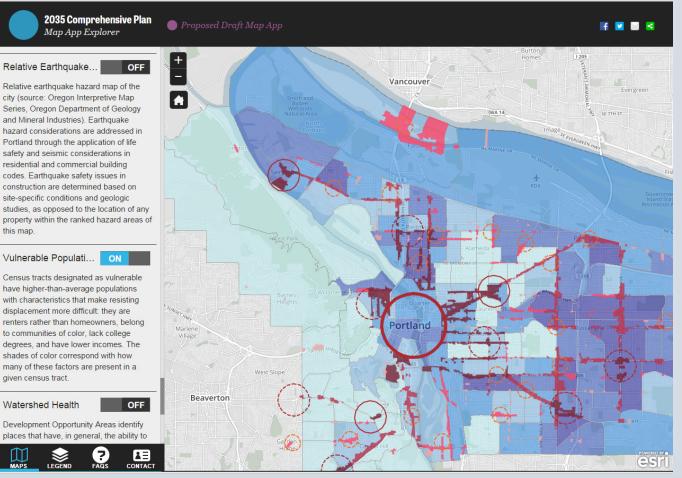
☆ =

The Map App (Explorer)

😧 GIS ar 🛛 🔞 Eastsic 🗴 🌀 trimet. × 🔇 trimet. × 🚷 People × 🌘 2035 i × 🚱 Get In × 🌘 Two M × 🚱 Chartii × 🌚 Mixed - × 🌚 Kevent. × 🖉 Map Ai × 🛄

← → C 🗋 www.portlandmaps.com/bps/MapAppExplorer/

🗰 Apps 🚺 Suggested Sites 🗀 Imported From IE





Bureau of Planning and Sustainability Innovation. Collaboration. Practical Solutions.



☆ 〓

Your input matters!

- <u>Through the Map App:</u> <u>www.portlandoregon.gov/bps/mapapp</u> (the maps and projects)
- By email: psc@portlandoregon.gov with "Comprehensive Plan Testimony" in the subject line
- By mail: Send a letter to the PSC, 1900 SW 4th Avenue, Portland, OR 97201-5380



Questions?

Website:

www.portlandoregon.gov/bps/pdxcompplan

Help Line:



Questions about how the Proposed Draft may affect your property or neighborhood? Call 503-823-0195



