

Comprehensive Plan Update PSC

June 25, 2013



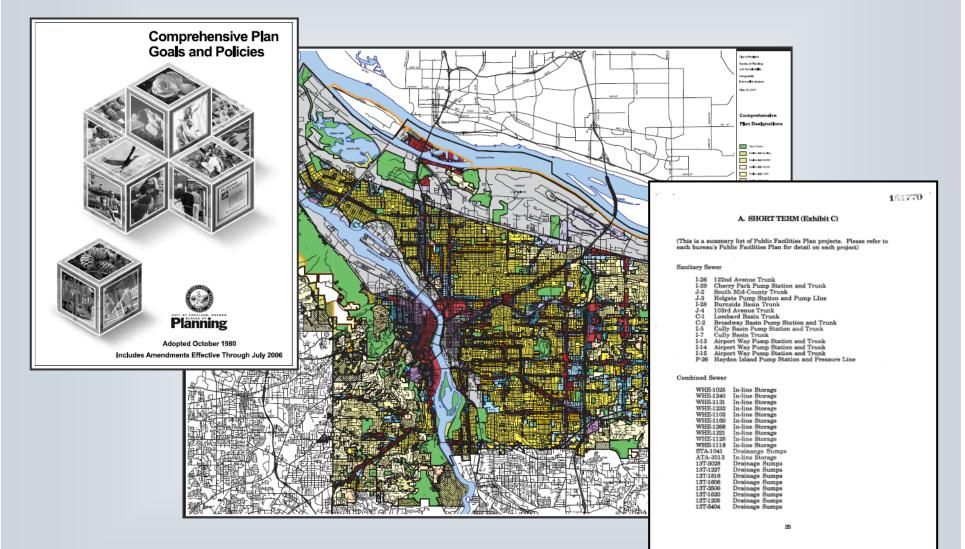


Portland's Comprehensive Plan

- State-mandated, long-range plan
- prepare for and manage growth
- plan and coordinate major investments
- guide decision-making on land use, transportation, parks, sewer and water systems, natural resources, etc.




Comprehensive Plan Components





Background Reports





PORTLAND PLAN BACKGROUND REPORT FALL 2009

PORTLAND PLAN

PLANNING AND SUSTAINABILITY COMMISSION RECOMMENDED DRAFT DECEMBER 14, 2010



City of Portland Bureau of Planning and Sustainability Sam Adams, Mayor I Susan Anderson, Director






Working Draft Part 1

COMPANION GUIDE

to the Comprehensive Plan Working Draft Part 1

This Companion Guide is designed to help you navigate through the Working Draft Part 1 of the Comprehensive Plan. It introduces the main ideas of the plan, and provides a place to jot down notes and comments as you review the draft.



Portland is a prosperous, educated, healthy, equitable and resilient city where everyone has access to opportunity and is engaged in shaping the decisions that affect their lives. Our thriving economy supports the prosperity of our diverse population. Portlanders are connected to their city, their communities, and nature and the city sustains healthy neighborhoods, watersheds and families. Our distinct neighborhoods and vibrant downtown are safe, energizing ciric and cultural spaces. Our diverse population, in novative businesses and forward-thinking leaders work together to ensure livebility for all.

Portland's Comprehensive Plan Update For more information, visit: www.portlandoregon.gov/bps/pdxcompplan



CITY OF PORTLAND Comprehensive Plan

Prosperous | Educated | Healthy | Equitable | Resilient

Working Draft

PART 1 JANUARY 2013






Urban Design Framework







Growth Scenarios Report



- Starting point for community discussion on how and where Portland will accommodate future growth.
- Evaluates different patterns of growth against
 performance measures from the Portland Plan.
- Provides information and methodology to help identify 'preferred' growth pattern.

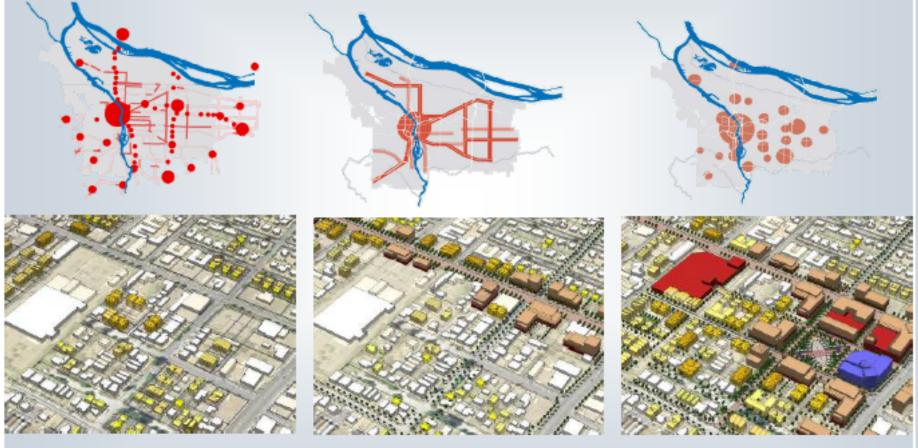


Performance Measures

Complete Neighborhoods	Tree Canopy
Access to Frequent Transit	Watershed Health
Access to Family Friendly Bike Network	Vehicle Miles Traveled
Housing Mix	Mode Split
Housing Affordability	Carbon/GHG Emissions
Risk of Displacement/Gentrification	Access to Family Wage Jobs
Parks & Natural Area Access	



Comparing Growth Patterns



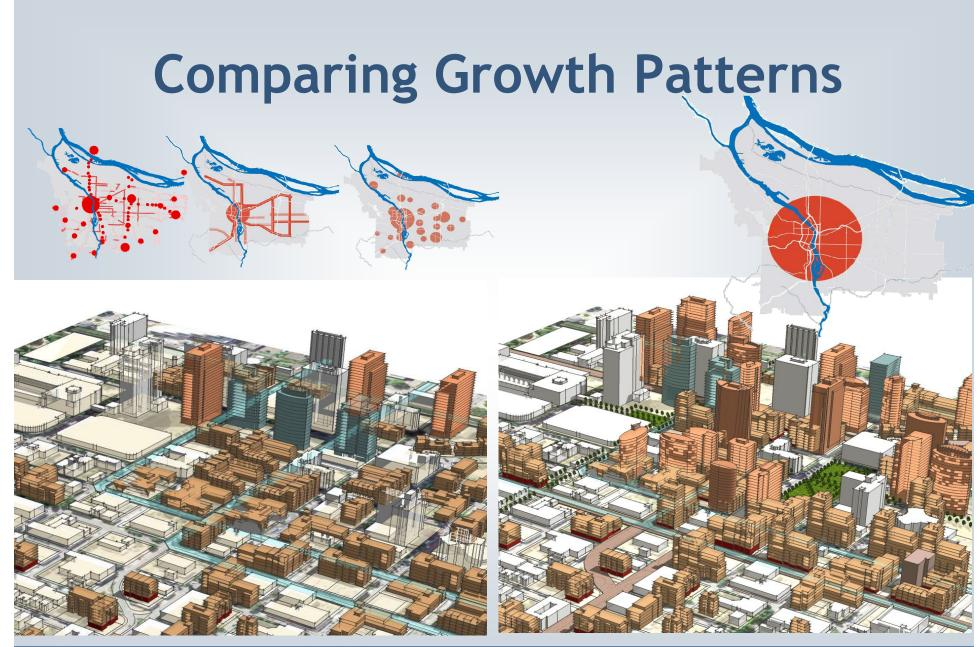
Default Growth Scenario

Corridor Growth Scenario

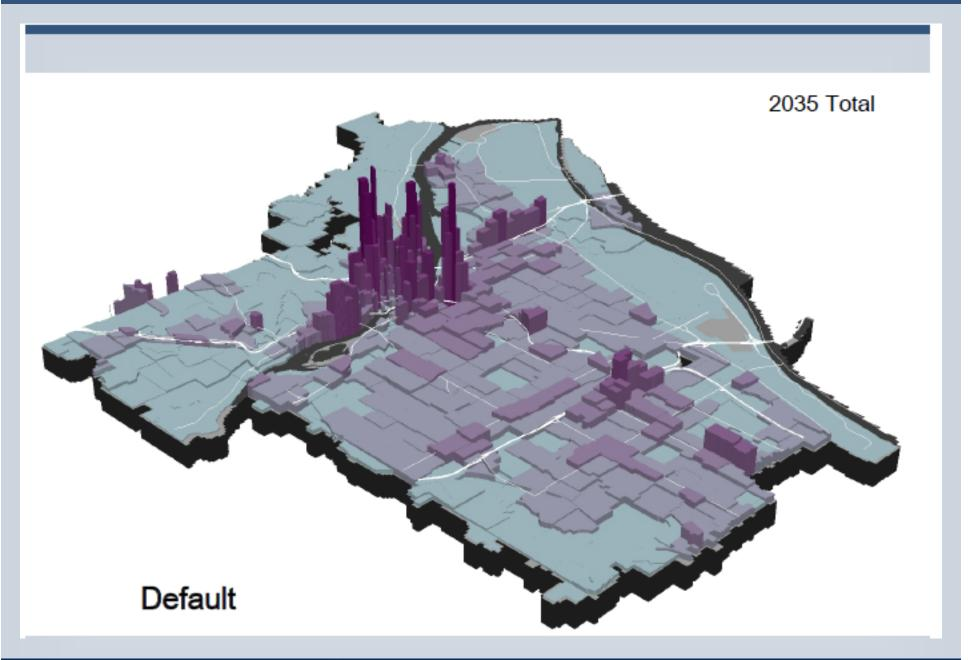
Hubs Growth Scenario









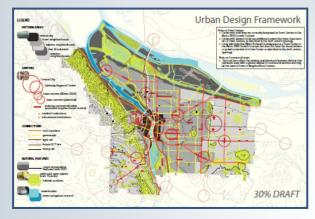




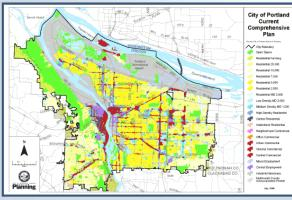


Working Draft Part 2

Draft updates to:



Urban Design Framework




Land Use Map*



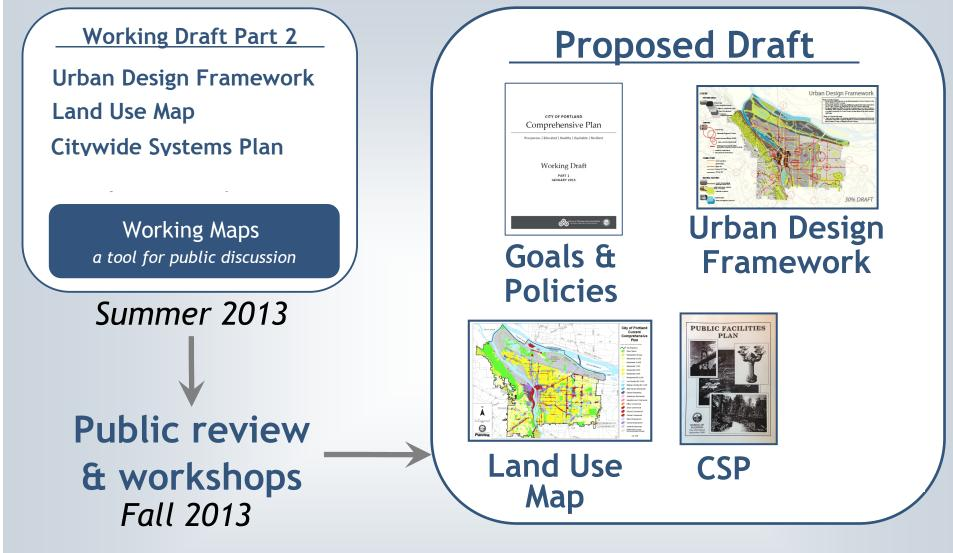
Bureau of Planning and Sustainability Innovation. Collaboration. Practical Solutions.





Citywide Systems Plan


Working Maps a tool for public discussion



Winter 2013/14



Citywide Systems Plan & List of Significant Projects



Long-term plan for meeting the **infrastructure needs** of residential and employment growth.

Updates the City's Public Facilities Plan.

The City's existing public facilities plan, adopted in 1989.





What <u>must</u> be included in a public facilities plan?



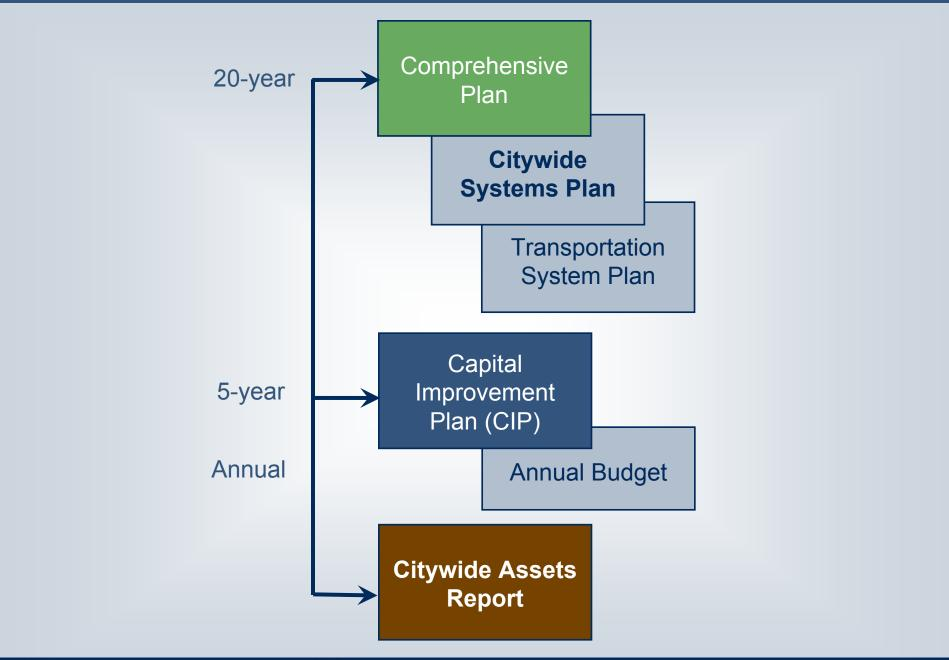
Water

Sewer (sanitary and storm) **Transportation**

Facilities needed to support designated land uses.



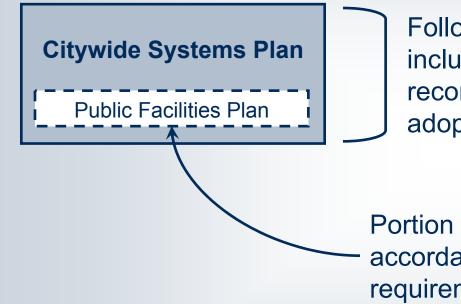




Bureau



The technical details..



Follows Comprehensive Plan process, including public review, PSC recommendation and City Council adoption.

Portion submitted to state in accordance with periodic review requirements.





Questions?



